
PLANNING

NEIGHBORHOOD OVERVIEW WHAT IS IN THE NEIGHBORHOOD



WHAT'S IN A PLAN?



WHAT ARE THE POTENTIAL ELEMENTS OF A PLAN?

PLANNING



SOUTHERN BOULEVARD NEIGHBORHOOD STUDY PLANNING STUDY PROCESS & TIMELINE



DCP convened several meetings with the Planning Partners, a diverse group of local stakeholders and leaders, to help drive community participation, give input about the planning process, and share what they know about the neighborhood based on their planning and work in the area.



Building upon the recommendations of the Planning Partners, DCP Bronx engaged in small group meetings with a variety of different community groups, seeking to meet residents and stakeholders where they are. These ranged from very broad to very topic-focused conversations, and were an opportunity for stakeholders to shape the planning process and ensure their local knowledge informs the study.

Banana Kelly Resident Leadership Mtg **Casa Boricua Senior Center** Southern Boulevard BID Fannie Lou Hamer Freedom HS PTA Mtg **Community Board 2 Community Board 3 CM Salamanca Housing Roundtable**



What Creates Health?

Department of Health and Menta Hygiene (DOHMH), in partnership with Urban Health Plan and the Bronx Neighborhood Health Action Center, hosted "What Creates Health?" workshops for agency and community partners.

Tenant Resources

Housing Preservation & Development (HPD) hosted Tenant Resource Fairs in Community Districts 2 & 3, sponsored by Councilmember Salamanca and Community Boards 2 & 3.

Commercial District Needs Small Business Service (SBS) is currently working in partnership with local community-based organizations WHEDco, Youth Ministries for Peace and Justice (YMPJ) and the Southern Boulevard BID to complete a **Commercial District Needs** Assessment that takes a closer look at business, retail and commercial activity in the study area.

Listen + Learn **Stakeholder Building & Existing Conditions**

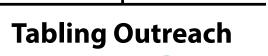
As recommended by the Planning Partners, DCP Bronx went to events and festivals in the communities around Southern Boulevard listening, engaging, and learning from residents about their neighborhoods. DCP had the opportunity to introduce stakeholders to the study and gain local insight through visioning and mapping exercises.

Urban Health Plan

Bronx Rising!: Afro-Latino Identities Bronx Music Heritage Center Lab Sheridan Teen Summit YMPJ/The POINT/FLHFHS South Bronx Culture Trail Festival Casita Maria Bronx Summer Fest WHEDco Fiesta de San Juan Urban Health Plan 5k Conoe Challenge Bronx River Alliance South Bronx Rising Together Education Summit Casita Maria BLITZ Casa Boricua Community Fair **CB2 Back to School Event Clinton East Block Party/Community Day Community Rowing** Rocking the Boat Fannie Lou Hamer Freedom HS Open House

As recommended by the Planning Partners, DCP Bronx created a Community Survey (paper and online, in English and Spanish) to identify many of the larger issues and gather baseline information from people who live and work in the areas around Southern Boulevard. Launched November, 2016

Community Survey





The Southern Boulevard Neighborhood Study is a comprehensive planning approach in which DCP and other agencies work collaboratively with communities, stakeholders, and elected officials to collectively develop a plan for your community's future.

We are committed to a public process that is:

- Transparent, open, and responsive to community needs
- Accessible and available to the community using a variety and range of methods, including online and inperson in order to reach the community where they are most comfortable
- Outcome-oriented: the input received through the public engagement process directly influences the plan Note: As the process responds to community feedback, we will provide updates and changes to the timeline.

TOPIC



Community Input Booklet

The booklet describes information and input provided to date. It summarizes what people like about their neighborhood and what they think needs improvement, including direct quotes and some general take-aways. The document is only a snapshot of what we've heard so far and is meant as a start to the conversation.

Released May, 2018 www.nyc.gov/southern Goal Setting, Visioning, Developing Strategies & Recommendations

This collectively developed framework will reflect the results of workshops with city agencies, residents, business owners and other stakeholders. The planning framework will be the result of more detailed and meaningful discussions and a future vision for the communities around Southern Boulevard.



Vision + Plan

Implement

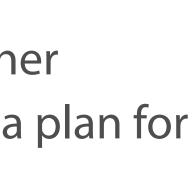
Planning Framework

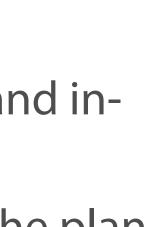
Draft Plan

The draft plan will summarize the planning process and include draft strategies and recommendations to achieve the planning goals and vision for the Southern Boulevard communities.

Capital Improvements Program Development ULURP











WHY STUDY SOUTHERN BLVD?

Continue Planning from Sheridan Expressway – Hunts Point Land Use and Transportation Study

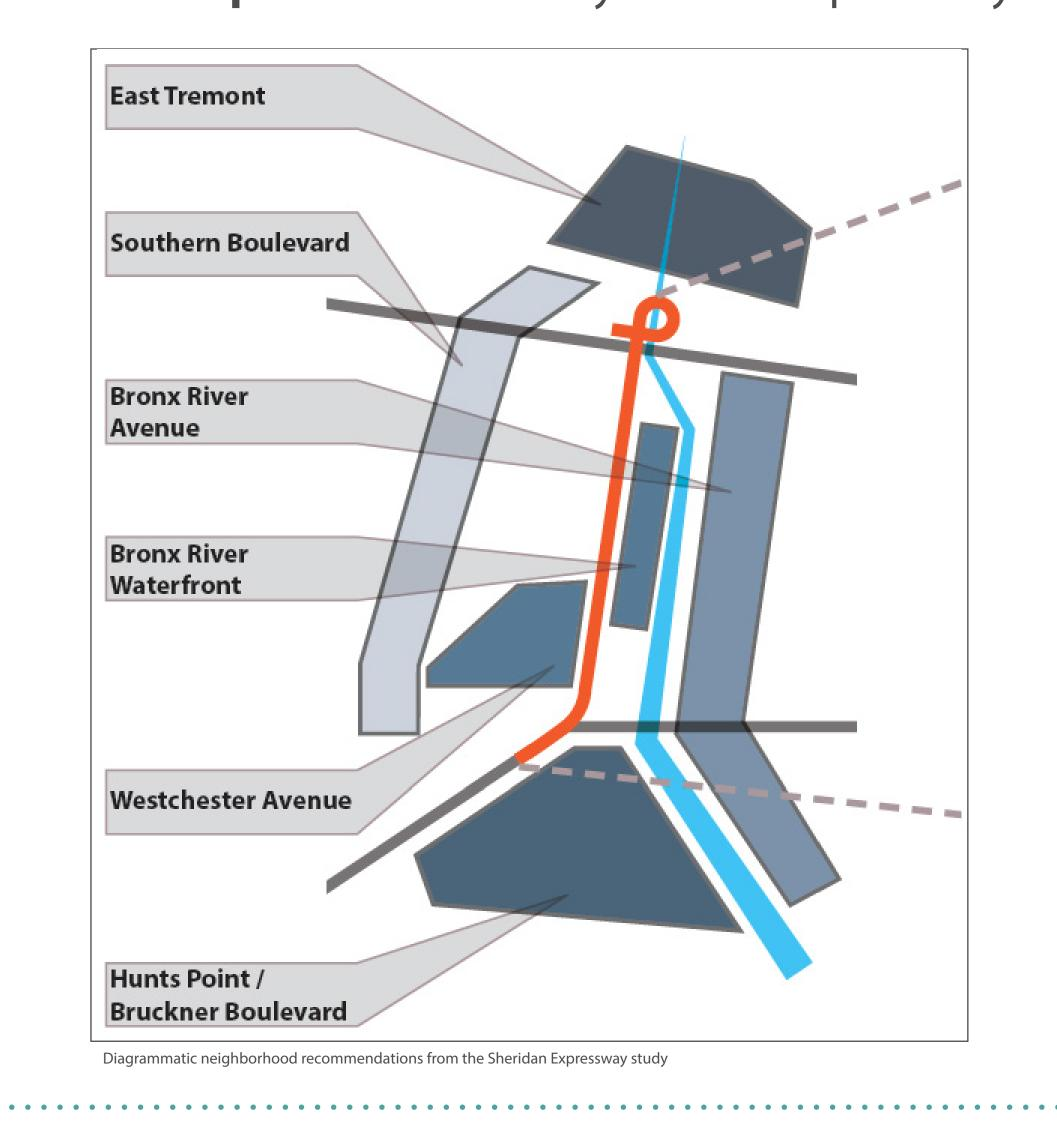
As part of the **decades-long community-led movement** to reconnect neighborhoods to the Bronx River waterfront, from

Tie together Multiple Plans and create a unified vision

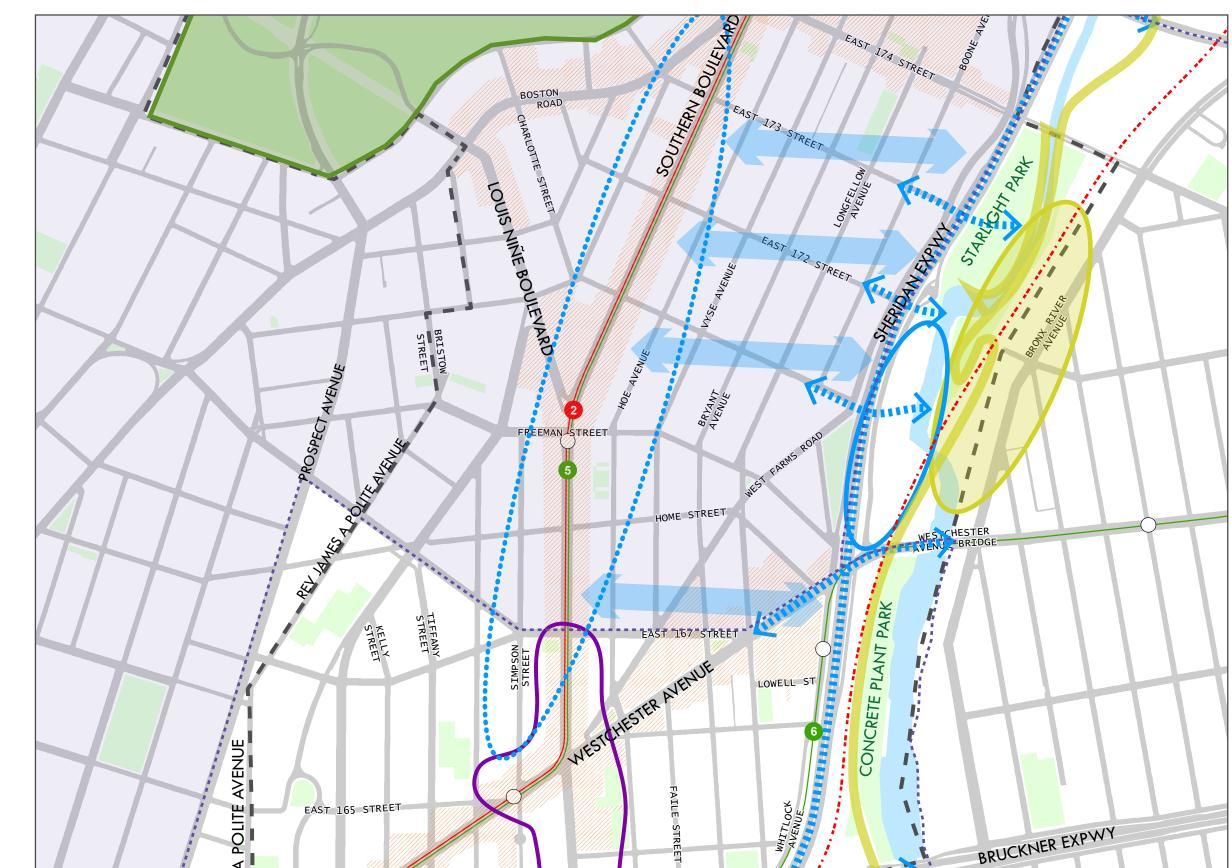
PLANNING

The community organizations and residents of Crotona Park East, Longwood, Charlotte Gardens, Southern Boulevard and

2010-2013, agencies worked with local stakeholders on a study of the Sheridan Expressway. Through that process, stakeholders agreed that the areas around Southern Boulevard, other key corridors, and the Bronx River waterfront deserved a **more detailed plan** that looks beyond the expressway.



Bronx River have long been engaged in local planning. The Southern Boulevard Neighborhood Study is an opportunity to tie together these many plans and diverse work of the community and set a unified vision for the future.



163rd STREET

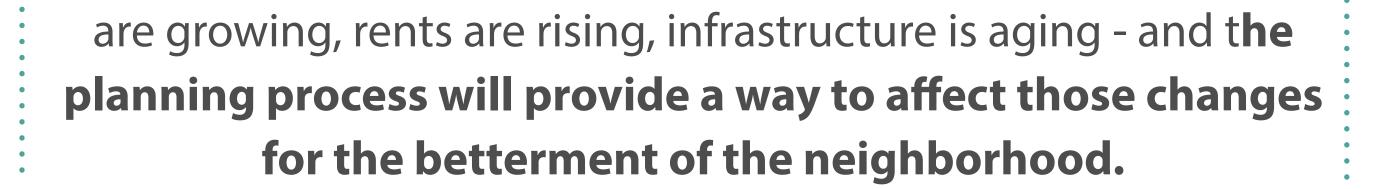
Preserve Assets and Address Challenges



The study will **support the many assets** around Southern Boulevard, especially the people, culture, and music heritage and help address long-term challenges including health, safety, poverty, vacant storefronts, and limited access to parks, jobs, and community services. The city is changing – populations

Build Consensus and Focus Resources

A neighborhood study provides an **opportunity for neighbors and city agencies to develop a plan for the future together.** An effective neighborhood plan allows community members to prioritize needs and advocate to ensure the city is making **the right investments in their neighborhoods**. The study is an opportunity to **build consensus across the area, coordinate agency responses, and prioritize capital investments.**





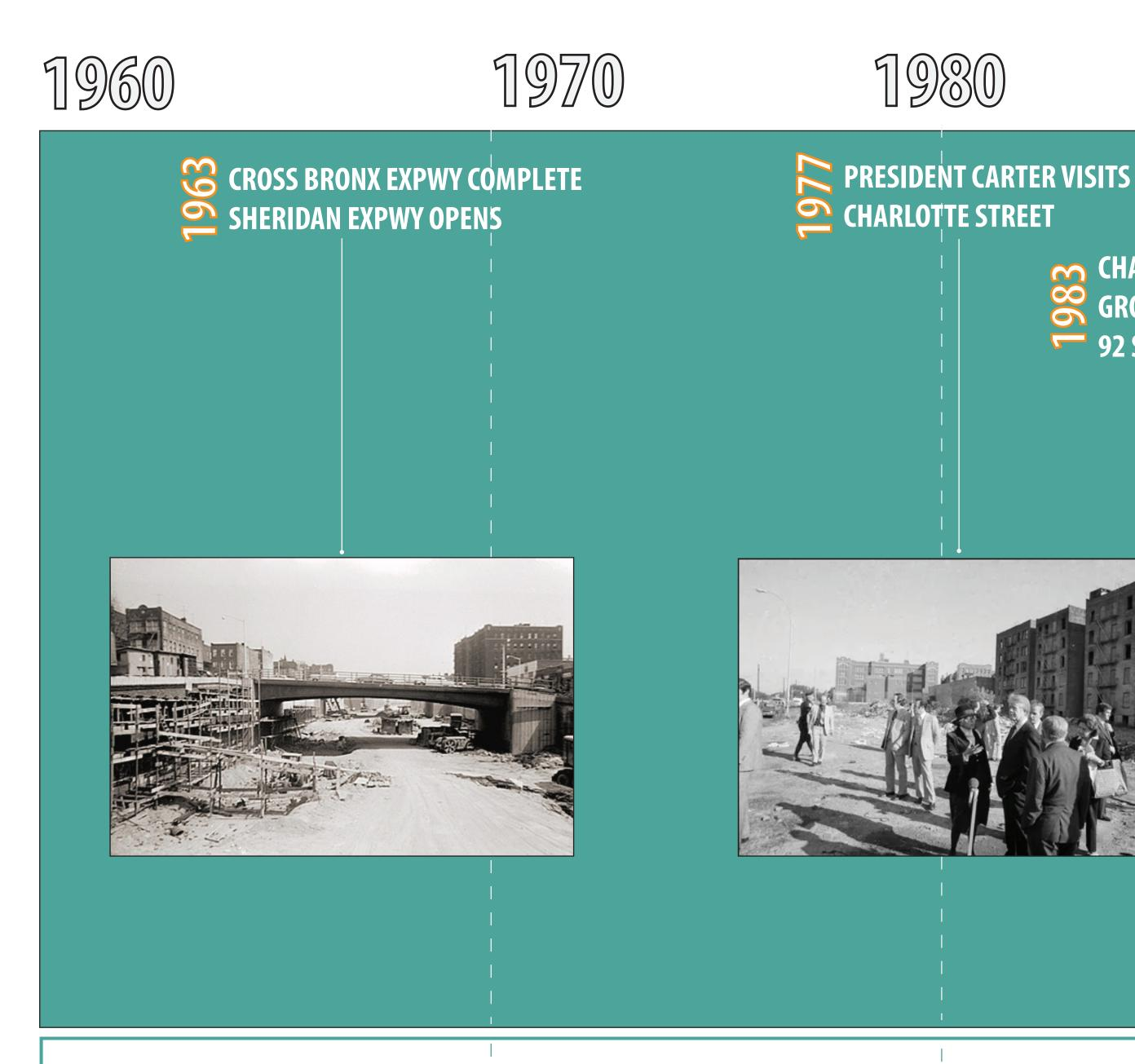


Photo credits: Teresa Zabala/The New York Times, Bronc Community College CUNY., NY Daily News (SHOWALTER FOR NEWS).

SOUTHERN BOULEVARD NEIGHBORHOOD STUDY **COMMUNITY SNAPSHOT** HISTORY OF PLANNING 1990 2000 2010 **BRONX RIVER COMMUNITY BOARD 3 GREENWAY PLAN 197-A PLAN** CROTONA PARK EAST PLAN CHARLOTTE GARDENS SOUTHERN BRONX RIVER WATERSHED **GROUNDBREAKING TO BUILD ALLIANCE COMMUNITY PLAN 92 SINGLE FAMILY HOMES** (\$32 MILLION INVESTMENT) STARLIGHT PARK

UNTOLD STORIES REFLECTIONS **MISSING EVENTS**

PLANNING



CONCRETE PLANT PARK OPENS



CROTONA PARK EAST / **WEST FARMS REZONING**



SHERIDAN – HUNTS POINT

E LAND USE AND **TRANSPORTATION STUDY**

> CROTONA PARK **MASTER PLAN**





SDOT ANNOUNCES

A SNAPSHOT OF PAST PLANS

Goals:

1) To reestablish the Community Board 3 district as a dynamic, viable community 2) To increase the population in the district to 100,000 by the year 2000 3) To provide a viable economic base for the community through the provision of job training and the creation of labor intensive opportunities 4) To maintain, develop and expand the supporting infrastructure of the district 5) To maintain the parks and recreation areas throughout the district

Accomplishments:

• CD3 population increased from approximately 57,000 residents in 1990 to 83,000 residents in 2014 • Many vacant lots were turned into green spaces or developed into housing, retail, or community facilities • The elevated 2/5 subway was repainted in 2015

When: **1995** By: mbd Community Housing Corporation

When: **1993**

By: CB 3

197-a Plan

e

Crotona Park

East Plan

This quality-of-life physical plan is to inform future revitalization efforts neighborhood by organizations and institutions as part of a comprehensive Revitalization Community **Program**(CCRP).

CB3 created a comprehensive

plan to reestablish their district

as 'a dynamic, viable com-

munity'. This was the 1st

community district plan in the

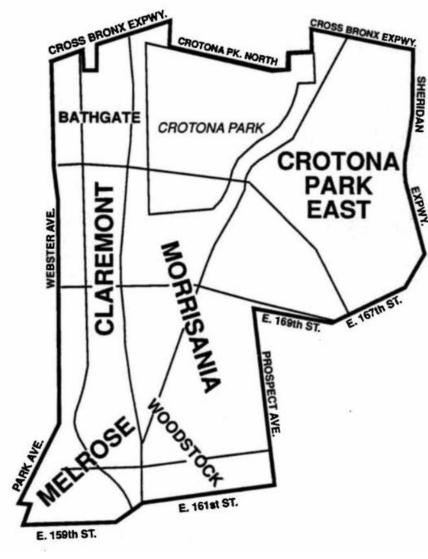
City.

Goals:

1) Vacant lots developed for housing 2) Create a vital neighborhood with safe and usable open space and recreational facilities 3) The neighborhood should be clean, attractive and safe

Accomplishments:

• Shopping Center and Rock Garden Park completed • Many vacant lots highlighted in the plan were developed into housing, retail, or community facilities Advocated for homeownership and health care facilities





				- I Star
Bronx River Greenway Plan	When: 2006 By: Bronx River Alliance	A projects-based plan to create a Bronx River greenway that restores the river and creates a "vibrant, sustainable, and beautiful watershed".	Goals: 1) Complete projects along the Greenway such as: construct Concrete Plant Park, reconstruct Starlight Park and construct a river house Accomplishments: • Concrete Plant Park (2009) • Starlight Park Reconstruction (2012) • River House and Boat Facility (2018 anticipated) • Greenway Extension with bridges across the Bronx River (in progress)	FORDHAM BELMONT BELMONT BELMONT EAST TREMONT EAST TREMONT EAST TREMONT BELMONT EAST TREMONT ETTERTOOR AVE West Freeman Sta Bronx Tremont Ave Tremont Ave Tremot Ave Tr
SBRWA Community Plan	When: 2006 By: Southern Bronx River Watershed Alliance	Worked together to design a more economically and ecologically sensible solution to local traffic and land use problems associated with the Sheridan Expressway.	Goals: Providing access from the Bruckner Expressway to Hunts Point at Leggett Avenue Removing the Sheridan Elevating portions of the Bruckner to improve safety Accomplishments: Became an advocacy document and tool that influenced the Sheridan Expressway-Hunts Point Land Use and Transportation Study 	Image: Status Brancher Highney Access to Hunts Port Status Image: Status Brancher Highney Access to Hunts Port Status Image: Status Brancher Highney Access to Hunts Port Status Image: Status Brancher Highney Access to Hunts Port Status Image: Status Brancher Highney Access to Hunts Port Status Image: Status Brancher Highney Access to Hunts Port Status Image: Status Brancher Highney Access to Hunts Port Status Image: Status Brancher Highney Access to Hunts Port Status Image: Status Brancher Highney Access to Hunts Port Status Image: Status Brancher Highney Access to Hunts Port Status Image: Status Brancher Highney Access to Hunts Port Status Image: Status Brancher Highney Access to Hunts Port Status Image: Status Brancher Highney Access to Hunts Port Status Image: Status Brancher Highney Access to Hunts Port Port Port Port Port Port Port Port
Sheridan-Hunts Point Land Use & Transportation Study	Southern Bronx River Watershed Alliance, The Point	A community-led effort to reconnect the communities around the Bronx River to its waterfront by converting the Sheridan into a boulevard.	Goals: 1) Improve Connectivity & Accessibility 2) Improve Sustainability & Environmental Health 3) Neighborhood Vitality Accomplishments: • SDOT is in the process of implementing the conversion of the expressway into a boulevard as well as ramps directly into Hunts Point (in progress) • The elevated 2/5 subway was repainted in 2015 • The pedestrian crossings at Freeman St and Southern Blvd were redesigned in 2015 • Part of Manufacturing zone along Whitlock Avenue was rezoned for mixed-used affordable housing by a private developer in 2017	
Crotona Park Master Plan	Den	A long-term capital improvement plan to "make Crotona Park a vital part of its community as well as the City's most scenic small park".	Goals: 1) Nature and Landscape Beauty 2) Circulation and Safety 3) Recreation and New Facilities 4) Social Life, Culture, and Education Accomplishments: • Programming is on the rise with festivals, movie nights, concerts, and more in the park! • Several capital projects recommended are currently underway, including: Ballfield 5, playground bathroom, Ballfield 1 sports lighting, Nature Center, Playground 8, and zone maintenance	
Bes	1) Connecting or re existing or new gre parks	een spaces and peo	2) Designing safer 3) Providing more destrian experiences opportunities for job training, edu- cation, and volunteering	4) Creating more opportunities for housing and home ownership



curring The

J





and nome ownership

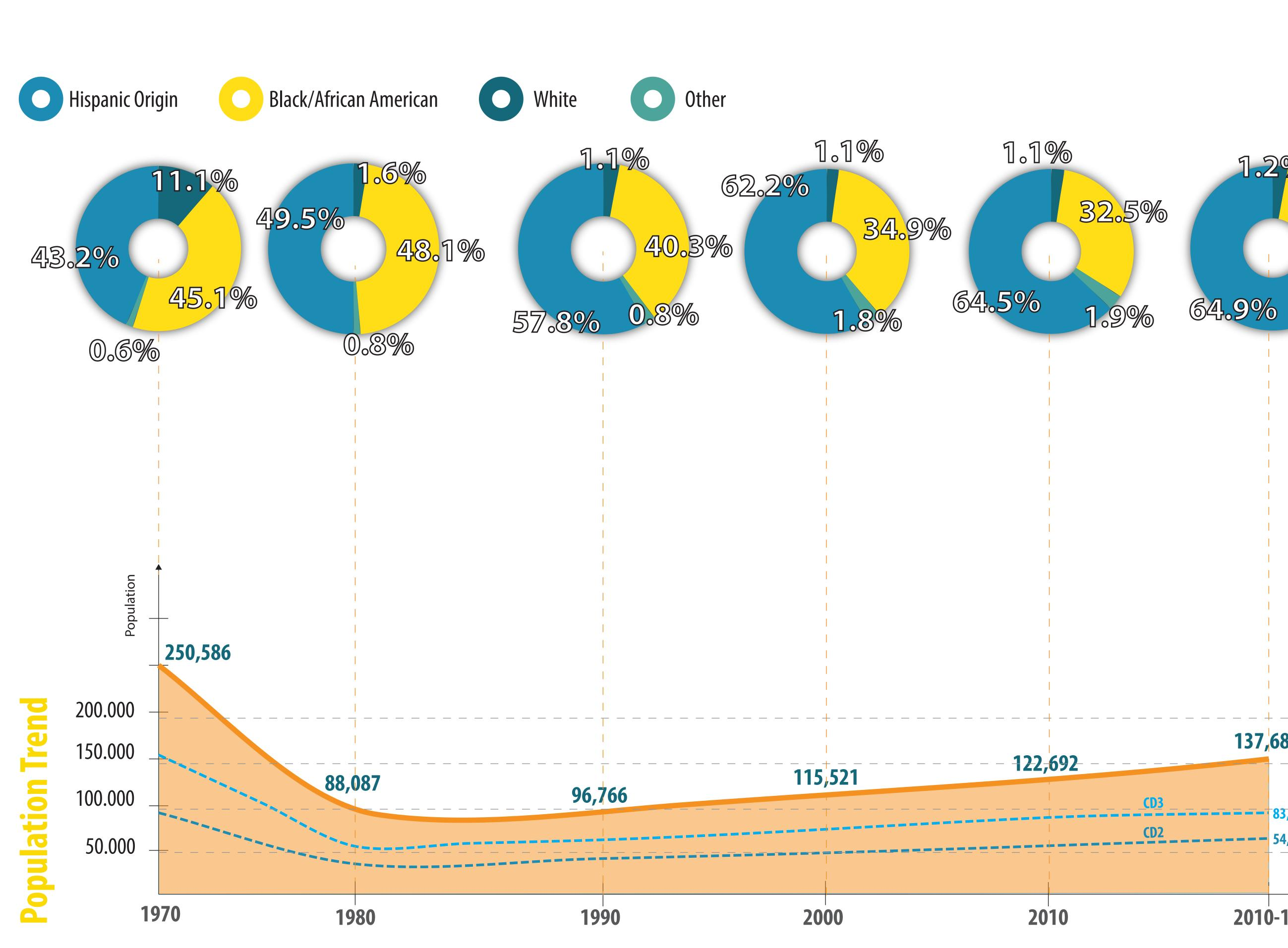


SOUTHERN BOULEVARD NEIGHBORHOOD STUDY PLANNING

A COMMUNITY THAT PLANS TOGETHER

organizations and residents of and Longwood have long been





SOUTHERN BOULEVARD NEIGHBORHOOD STUDY **COMMUNITY SNAPSHOT** POPULATION CHANGE

DID **YOU KNOW**?

Since 1970, residents of Hispanic origin in the Southern Boulevard study area have grown from **43% to 65%** in 2010. Meanwhile, the African **American** population declined, from 45% to 32%.

DID **YOU KNOW?**

Community Districts 2 & 3 **lost** about 65% of their population between 1970 and 1980. Since then, population has steadily increased by about 36% but is about 113,000 people fewer than the population of 1970.

¹ Sources: 2010-2014 American Community Survey

DID **YOU KNOW?** 67.6% of the population in the Study Area were born in the United States or Puerto Rico. 32.4% of residents in the Study Area are **foreign-born**, and of these, **40%** are naturalized U.S. citizens.¹



1.2%

32.1%

1.8%


54,218

2010-14* Years

CENSUS DATA (1970-2014) FOR COMMUNITY DISTRICTS 2 AND 3**: **CD 2 Census Tracts:** 93: 117, 115.02, 119, 159, 89, 87, 85, 121.02, 83, 127.01, 129.01, 131 **CD 3 Census Tracts:** 121.01, 125, 143, 153, 135, 151, 149, 185, 145, 147.01, 147.02, 169, 167, 155, 157, 123, 161, 163, 133, 141

> ** The area analyzed here includes the entire CD2 and 3 and it's bigger than the Study Area

US Census Bureau 1970, Second and Fourth counts as published in Community Portfolio: Fact Book, 1977, Department of City Planning NYC Department of City Planning Community District Statistics: Portrait of New York City 1980 Census, 1984 U.S. Census Bureau, 2000 Census SF3, 1990 Census STF1, STF3, STF4 Population Division - New York City Department of City Plan ning (August 2004) 2000 Census SF1, 1990 Census STF1, STF2, STF4 Population Division - New York City Department of City Planning (October 2004) U.S. Census Bureau, 2000 and 2010 Censuses SF1 Population Division – New York City Department of City Planning (January 2017) U. S. Census Bureau, 2010-2014 American Community Survey 5-Year Estimates – Summary File Population Division – New York City Department of City Planning (January 2017)

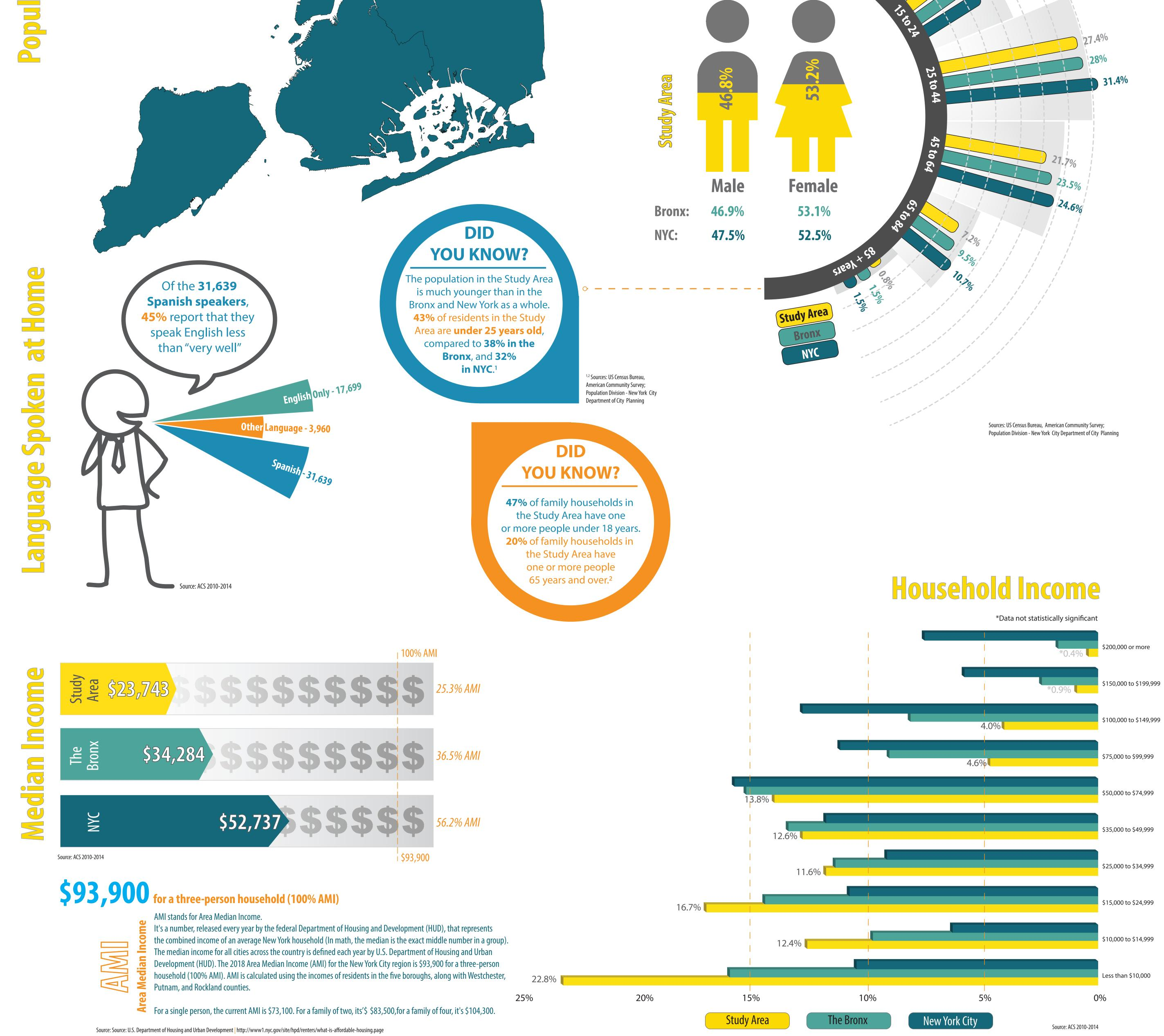


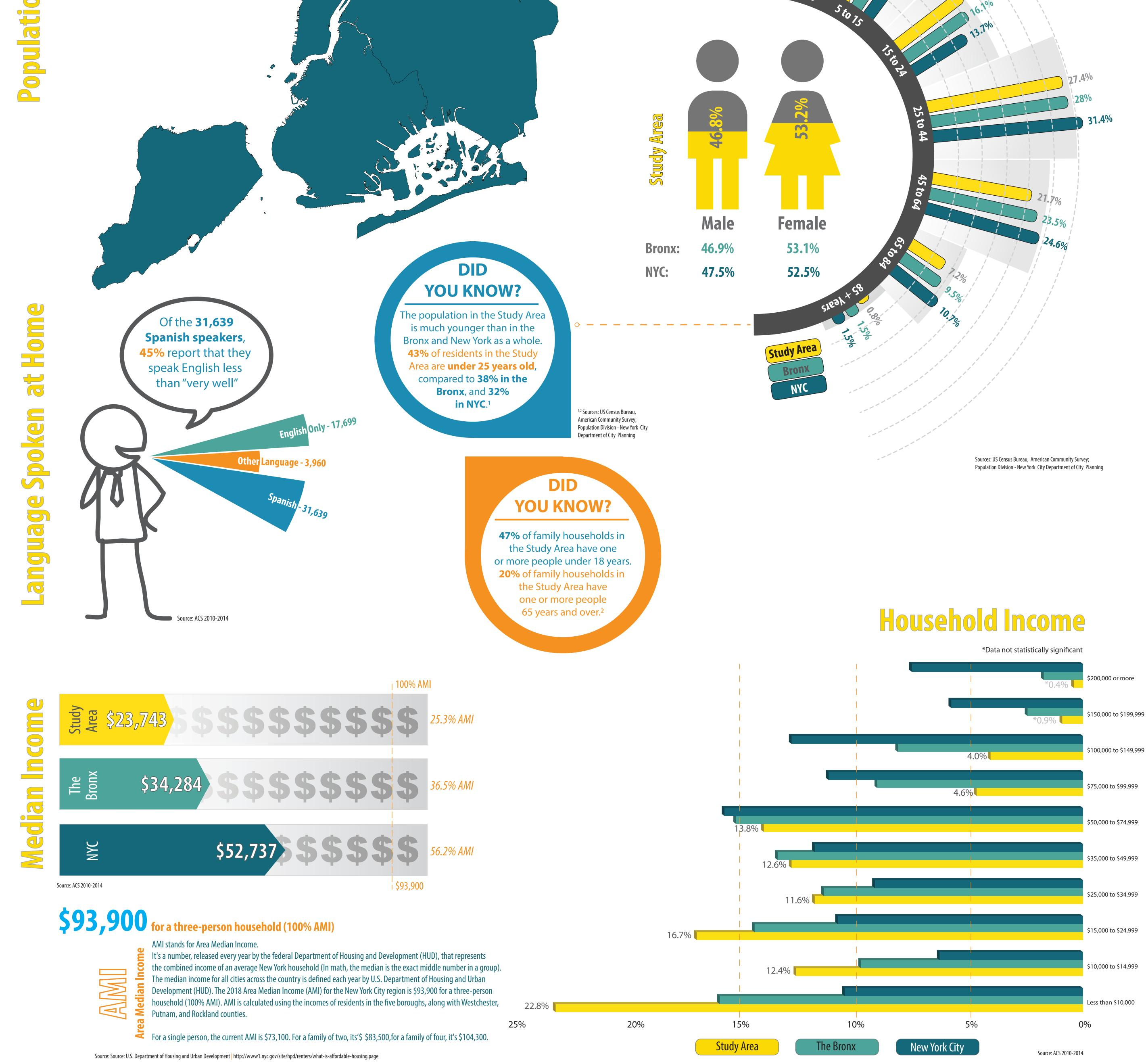
Sources: *US Census ACS Data Estimates

COMMUNITY SNAPSHOT WHO LIVES HERE?



<mark>at</mark>







PLANNING

COMMUNITY SNAPSHOT JOBS AND COMMUTING TO WORK

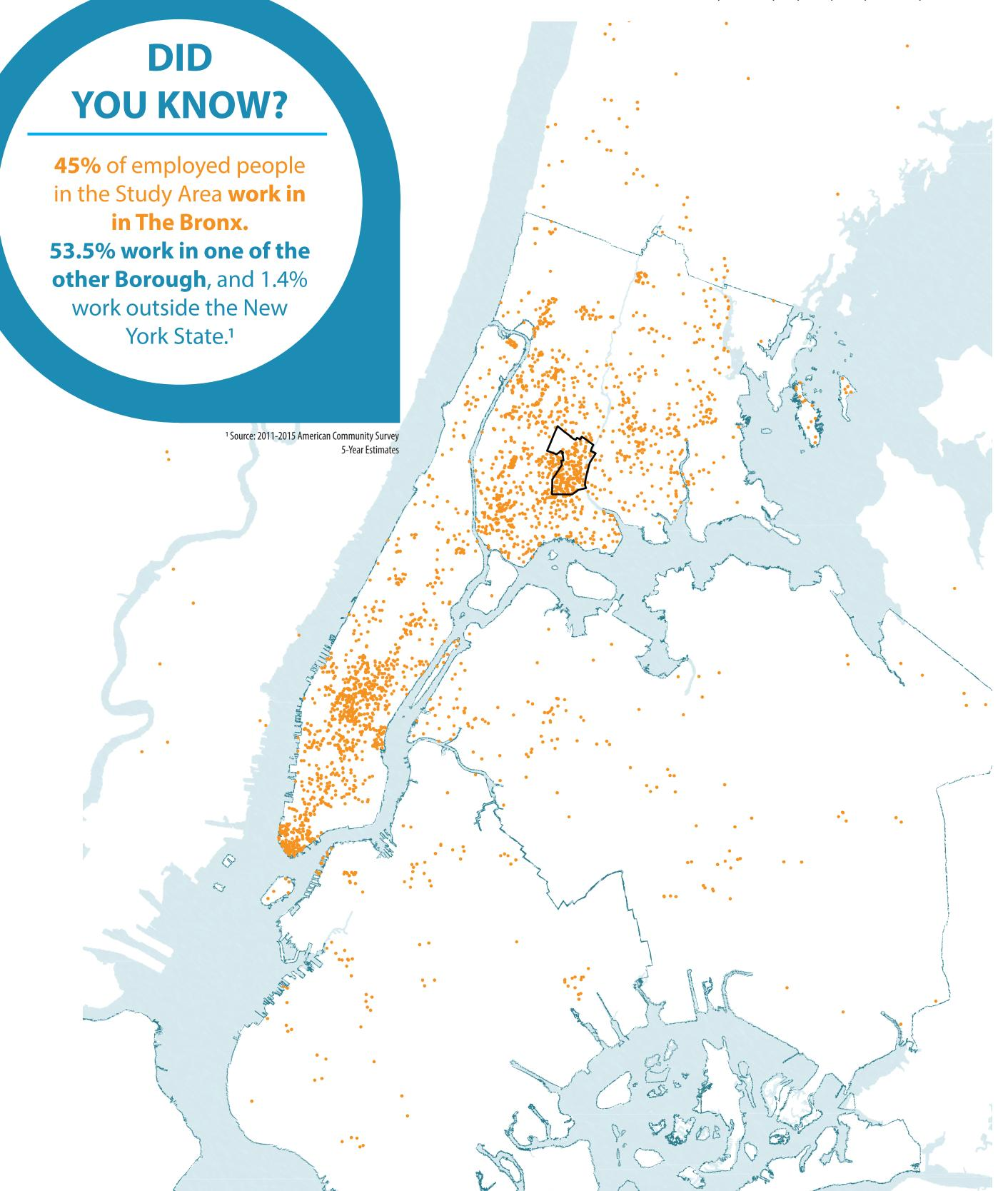
According to newly-released statistics from the New York State Department of Labor (NYSDOL),

unemployment in **The Bronx** fell to **5.7%** in **March 2017**

(4.4% in NYC), its lowest number ever recorded in the modern era*.

*Data available at Borough wide level only

Source: New York State Department of Labor, Division of Research and Statistics



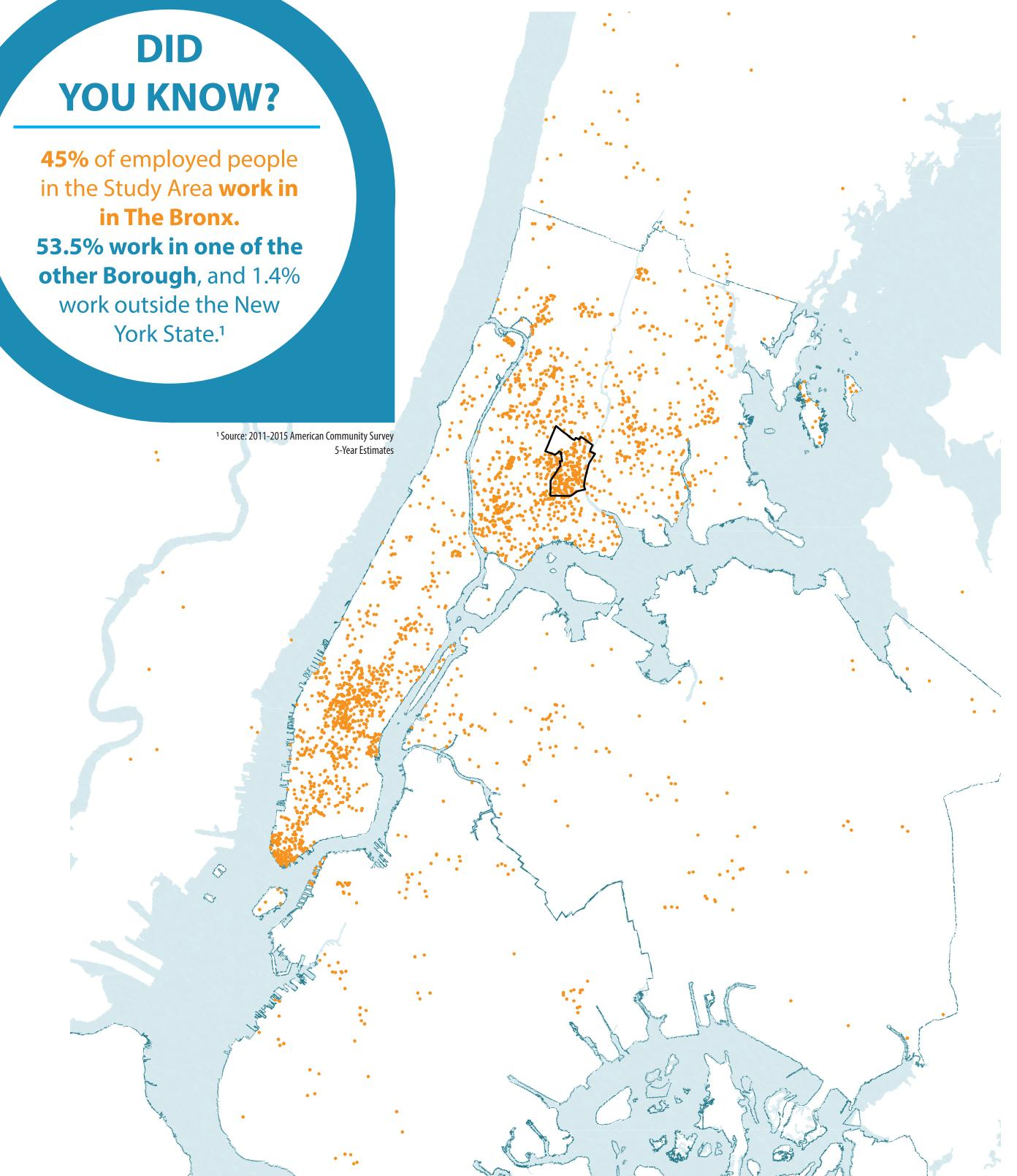
The Study Area includes the following census tracts: 163, 153, 155, 161, 157, 123, 121.01, 125, 151, 131, 129.01, 87, 159, 119, 121.02, 127.01

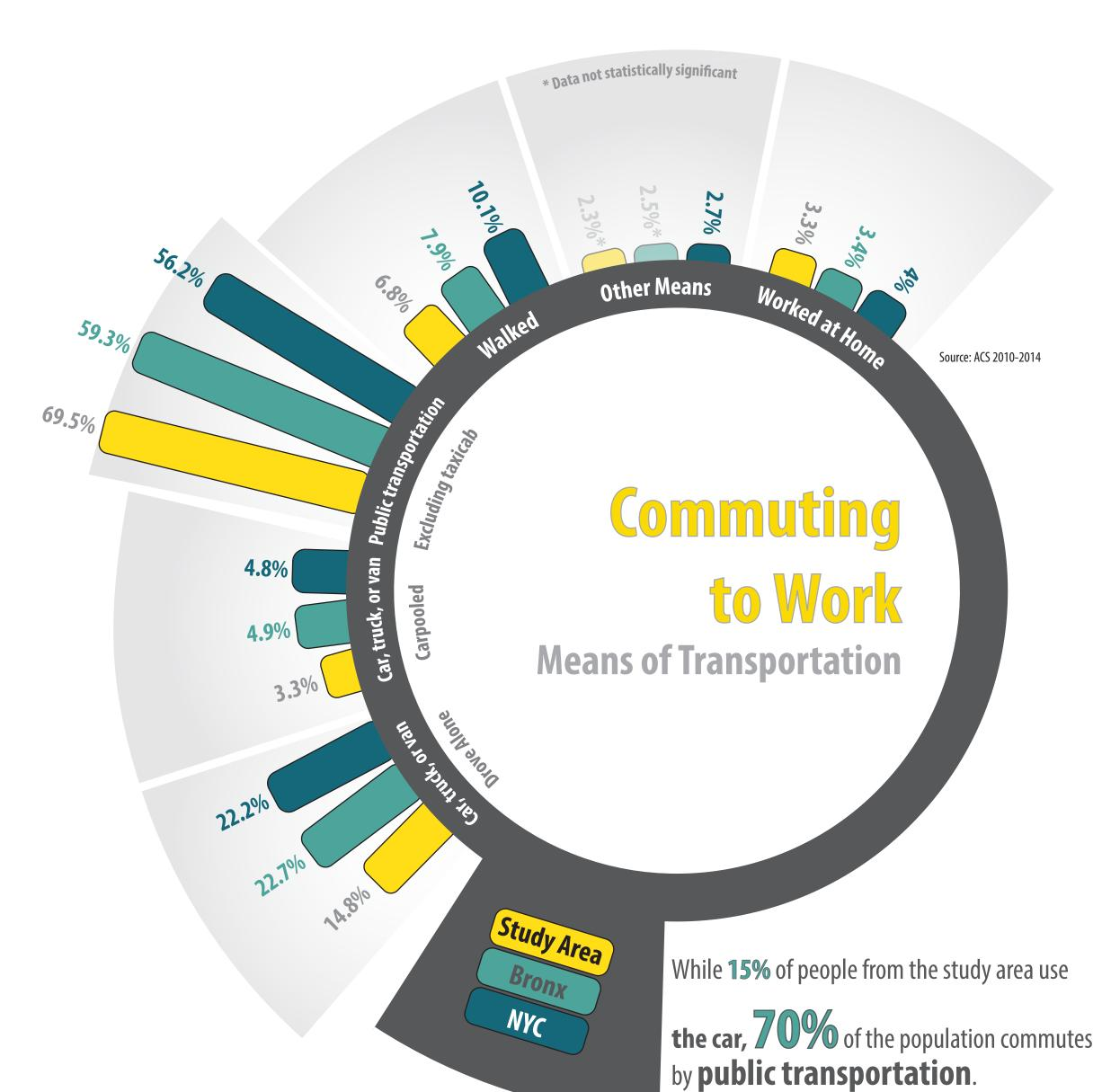
● 1 Dot = 20 Residents

1. American Community Survey 2006-2010 Five-year Estimates Census Transportation Planning Products

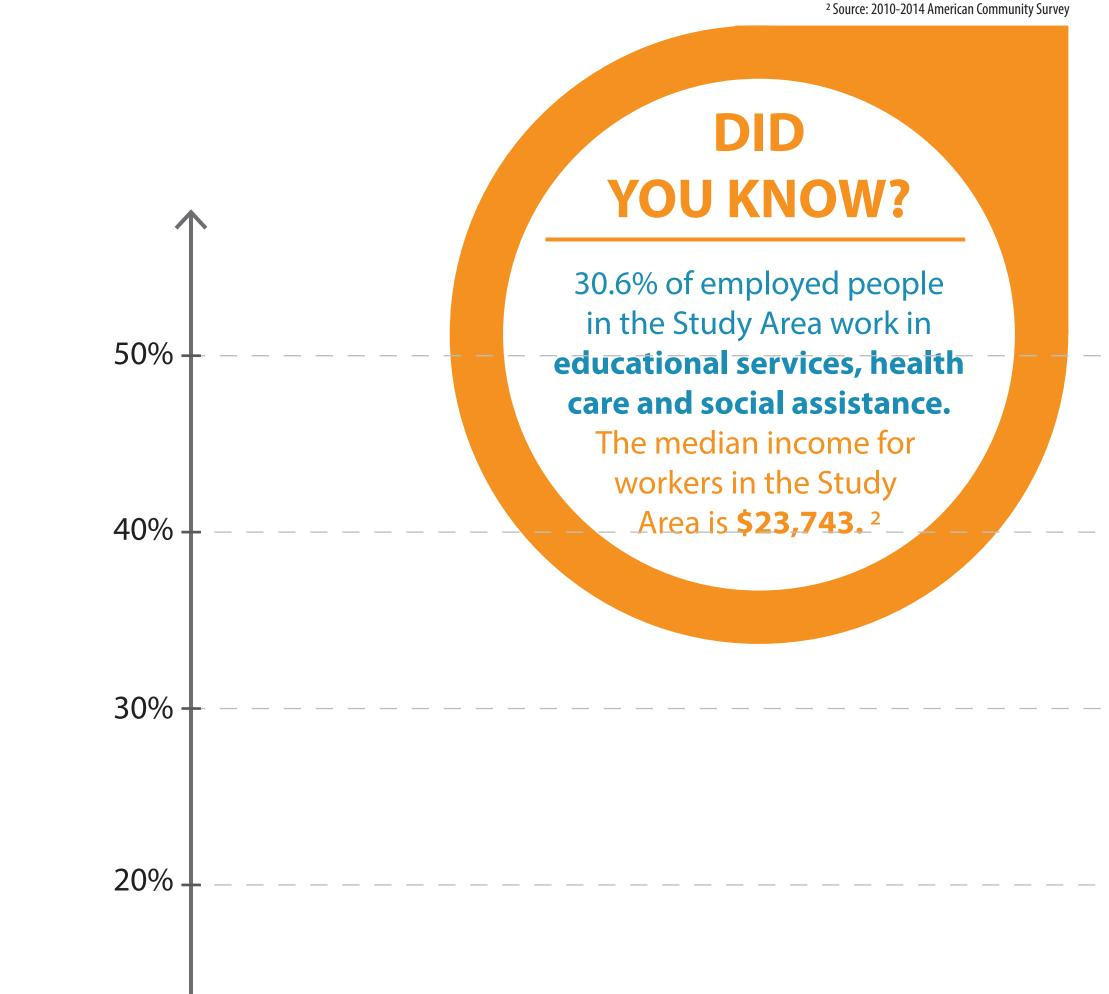
Data Source:

PLANNING









2. Longitudinal Employer-Household Dynamics Origin-Destination Employment Statistics 2006-2015 (Census Tract 87, 119, 121.01, 121.02, 123, 125, 127.01, 129.01, 131, 151, 153, 155, 157, 159, 161, and 16 Where do residents of the Southern Blvd study area commute to work?

