What is the Gowanus Neighborhood Planning Study?

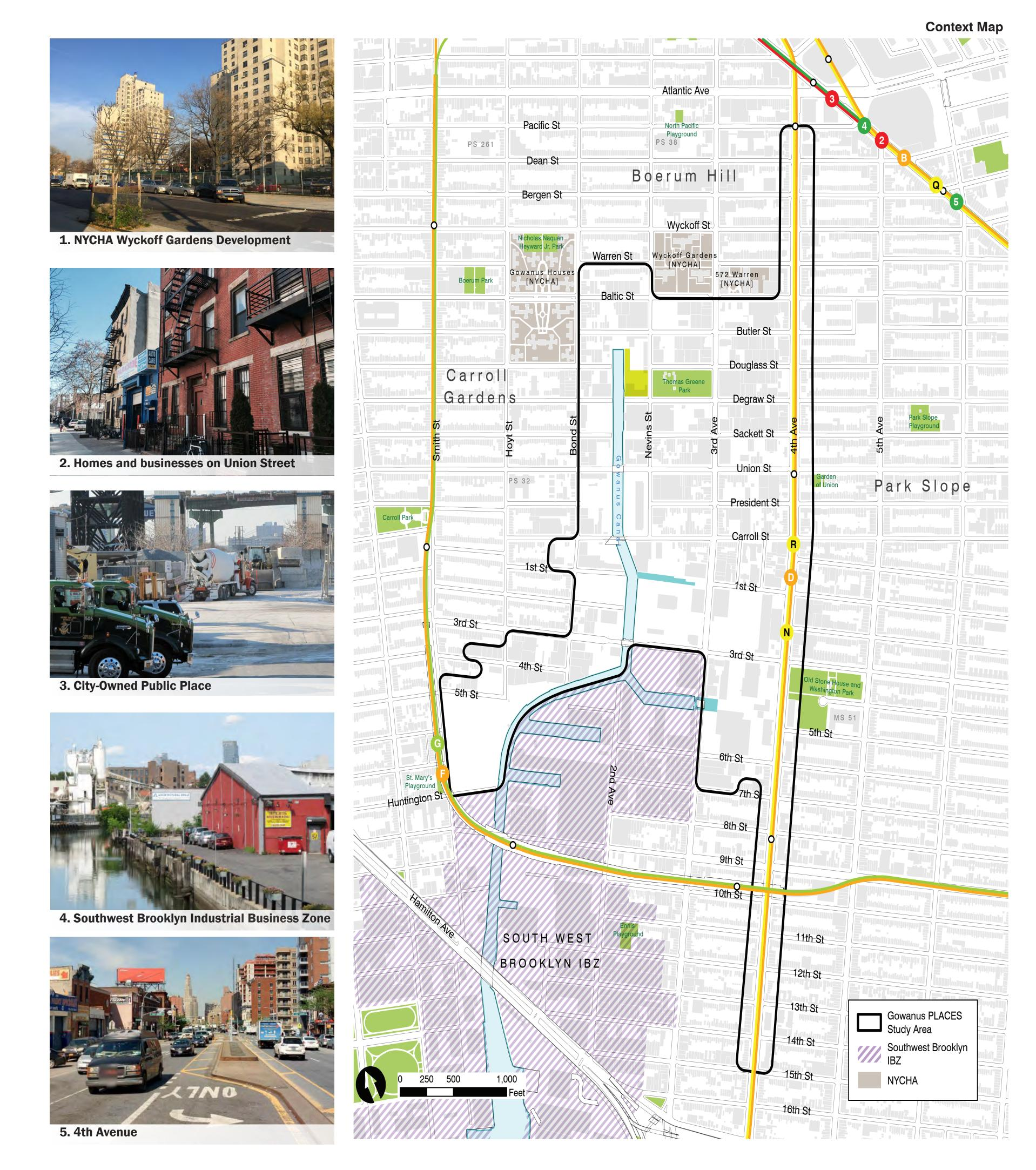
The Gowanus Neighborhood Planning Study

seeks to foster a thriving neighborhood by reinforcing and encouraging a robust local economy anchored by a mix of uses and businesses, while creating opportunities for new housing with affordable housing in appropriate locations.

Study Goals

The study will examine ways to balance the range of issues and needs in Gowanus by seeking to:

- encourage and expand neighborhood services and amenities
- improve streetscapes and pedestrian safety
- explore incentives to preserve and develop space for jobgenerating uses, including arts, cultural and creative sectors
- promote opportunities for new housing with affordable housing and protect residential tenants against harassment and displacement
- coordinate necessary infrastructure improvements throughout the area to support the continued cleanup of the Gowanus Canal and to accommodate existing and future needs



Stay in Touch!



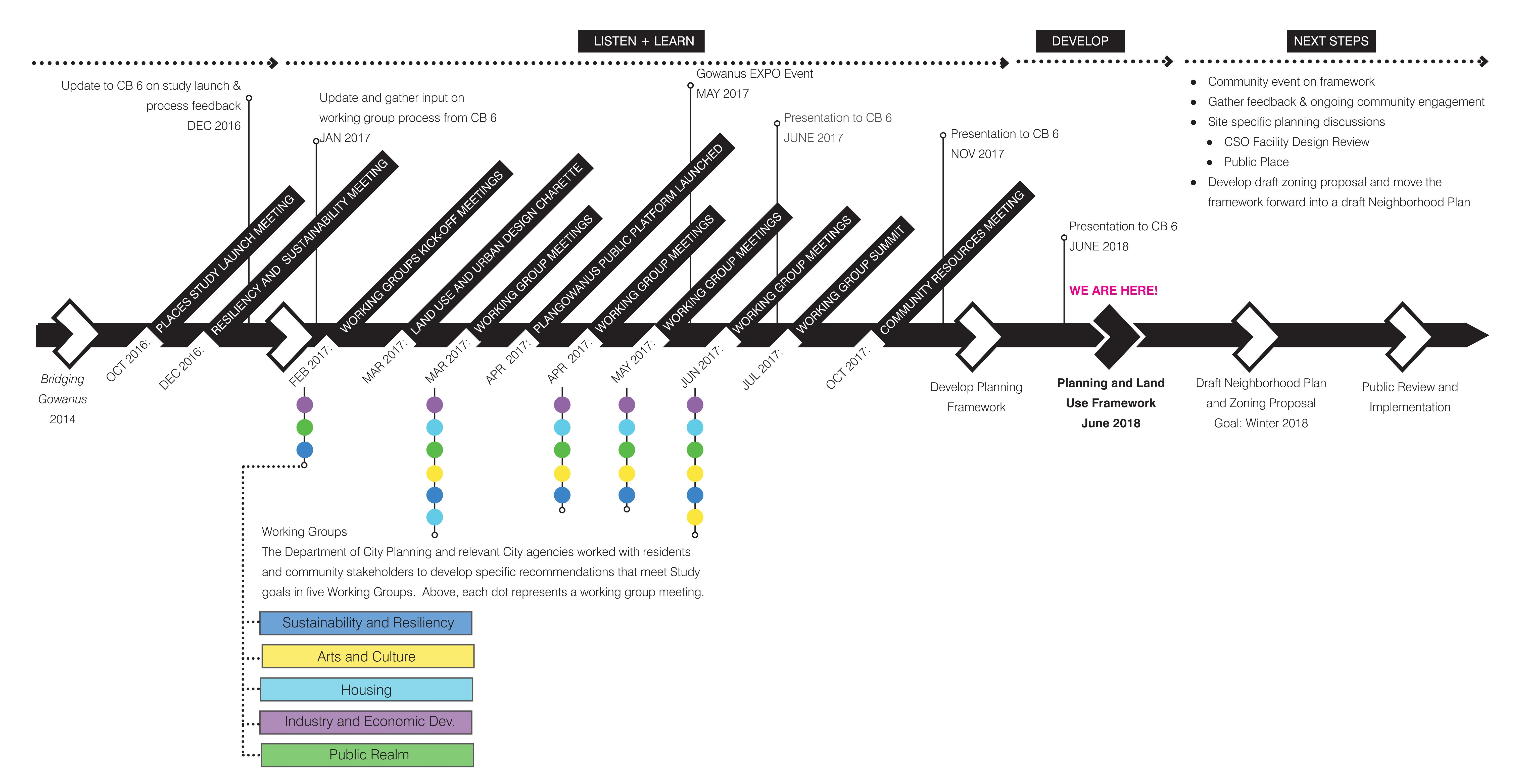
Email: gowanus@planning.nyc.gov

Phone: 718-780-8280 Website: nyc.gov/gowanus

About the Department of City Planning

The Department of City Planning (DCP) is New York City's primary land use agency and is instrumental in designing the City's physical and socioeconomic framework. DCP's ambition is to make all of New York a better place to live, to maintain what works and improve what doesn't.

Gowanus Timeline and Process



GOWAINUS:

A Framework for a Sustainable, Inclusive, Mixed-use Neighborhood

The framework is a road map for Gowanus to become a sustainable, model green neighborhood where a wholly unique resource – the Canal – can thrive and play an active role in promoting equitable and sustainable growth.

- Promoting a more resilient future, where buildings and infrastructure are designed to manage flood risk today and into the future
- Increasing public open space that is green and resilient along the Canal and capitalizing on opportunities to green public spaces throughout the area
- Creating new job-generating space and fostering a mix of uses within the neighborhood so that residents can live, work, create, play and shop, and all users can reach their destinations by walking, bicycling or other means
- Promoting new, denser housing creating and preserving affordable housing
 and improving public housing near public transit will reduce energy use and carbon footprint
- Improving access to new jobs, training opportunities and other resources that support social, economic and environmental resiliency in the community
- Improving mobility and safety for pedestrians, cyclists and drivers on streets and public areas
- Planning for meeting the infrastructure and community resources needs of a growing neighborhood

'Plan Gowanus' Online Engagement Platform

What is Plan Gowanus?

In April 2017, the Department of City Planning (DCP) piloted an **online engagement platform** called Plan Gowanus to **broaden public participation** through interactive tools and a user-friendly interface. Input provided on the website, together with feedback gathered through public meetings and other outreach, was used by DCP and other city agencies to create the planning and land use framework.

In addition to the framework, the site contains sub-pages for each of the working groups and the documents that were shared, summaries of past public meetings and general information about the study and its goals. As of June 2018, the site has received nearly **12,500 total page visits** with an **average of 30-40 daily visitors.**

Thank you to everyone who participated in the engagement tools. We want to hear your ideas and feedback on the framework! In conjunction with the framework release, visit Plan Gowanus to provide input using the 'Ideas' tool.

- Do you have ideas and suggestions to improve the framework? What goals and strategies would you change, add or remove?
- How can we implement these specific goals and strategies? What partnerships would make Gowanus more of an inclusive, mixed use neighborhood?



Spotlight: Map Your Neighborhood Tool

Among the different interactive tools is 'Map Your Neighborhood' which allows users to place pins on a map and add comments for what they like or what needs improvement in Gowanus and the nearby area. Since launching, **85 contributors** have placed **221 pins and comments** on the interactive maps.

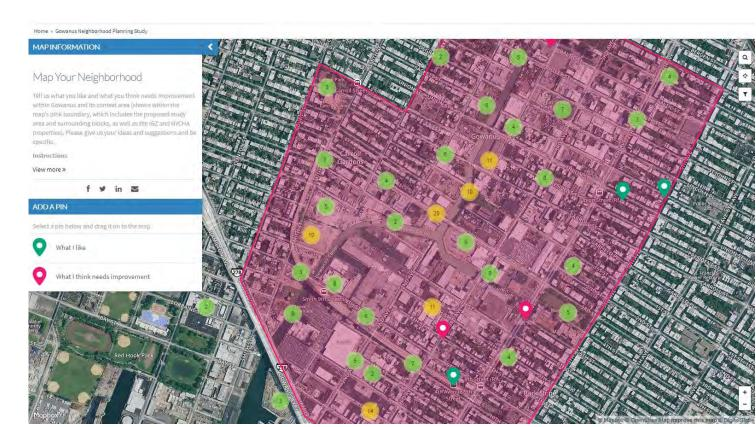
nade: it's crappy enough that

it doesn't draw attention to

itself and provides a nice

spot to sit and watch the

recycling sorting across the



Screenshot of Mapping Tool

tuff happens here.

corner is always

backed up during

rain storms."

foot artist owned glass studio, a

unique resource for artists and

area, promoting glass blowing,

of this in Gowanus please!"

craftsmen working in New York City

neon, lampworking, fusing... More

Here's a sample of thoughts and ideas we've heard...



green roof or both...'