# HUNTS POINT STATION AREA



# CONTENTS

# 1.VIBRANT COMMUNITIES

- A. LAND USE AND PLACEMAKING
- **B. STATION AREA AND ACCESS**
- C. PARKS AND OPEN SPACE
- D. COMMUNITY RESOURCES

Vibrant Communities, which relates to how we plan for growth while celebrating who we are

# 2.WORKING COMMUNITIES

- A. CONNECTING TO THE REGION
- **B. SUPPORTING LOCAL BUSINESSES AND JOBS GROWTH**
- C. JOB PREPAREDNESS

# 3.CONNECTED COMMUNITIES

- A. VEHICULAR ACCESS
- **B. PEDESTRIAN AND BICYCLE ACCESS**



# PLANNING WORK IN PANDEMIC

COVID-19 has changed the world. The Bronx has been particularly affected, and our health and economy are suffering. As we continue to fight back COVID-19, we seek to make the City a hub for public health research, create high-quality jobs, and make New York the fairest city in America. New Metro North service in the Bronx can support economic recovery of the borough and the city in the wake of the pandemic, and station-area planning can bring much needed amenities and services to the neighborhoods of the East and South Bronx.

However, as the City and MTA face extreme financial challenges, stakeholders of all kinds – elected officials, community residents, businesses, institutions - must continue to advocate for the regional rail stations and service to support New York City's recovery. The new stations can be critical to kickstarting the recovery of the borough and city's economy by thoughtfully and pro-actively planning for job growth, supporting existing commercial corridors, and working to get New Yorkers back to work in the Bronx, the city, or the wider region.

The draft recommendations shared in this remote open house are a first attempt at understanding how we move forward amidst the current health, social, and financial crises. Your guidance and feedback on the recommendations in the coming weeks will be fundamental to the plan's success as we seek to understand and respond to changing priorities during COVID.

Through the public planning process, you and your neighbors have already helped develop planning objectives that have only grown in importance as we confront COVID. These include:

- Create new or expanded open spaces where people can relax, play, and enjoy the outdoors.
- Help residents of the Bronx access opportunities for jobs in the borough, the city, and the region.
- Ensure affordable homes are available across the East and South Bronx.
- Help address longstanding health inequities, which have exacerbated the pandemic's impact on Bronxites, by working to reduce systemic barriers to good health. To address this we must plan for:
  - Access to transit that reduces reliance on automobile use and the pollution that comes with it.
  - Expanded healthy food options.
  - Convenient mixed-use neighborhoods that allow residents to accomplish their daily tasks within walking distance from home.

After you have viewed the recommendations, we encourage you to join the conversation, share your priorities, and provide your own guidance as a member of the community.



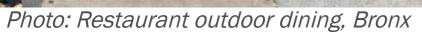




Photo: Food distribution center, Bronx



# HOW TO READ THE RECOMMENDATION BOARDS?

#### 1. NAVIGATION BAR:

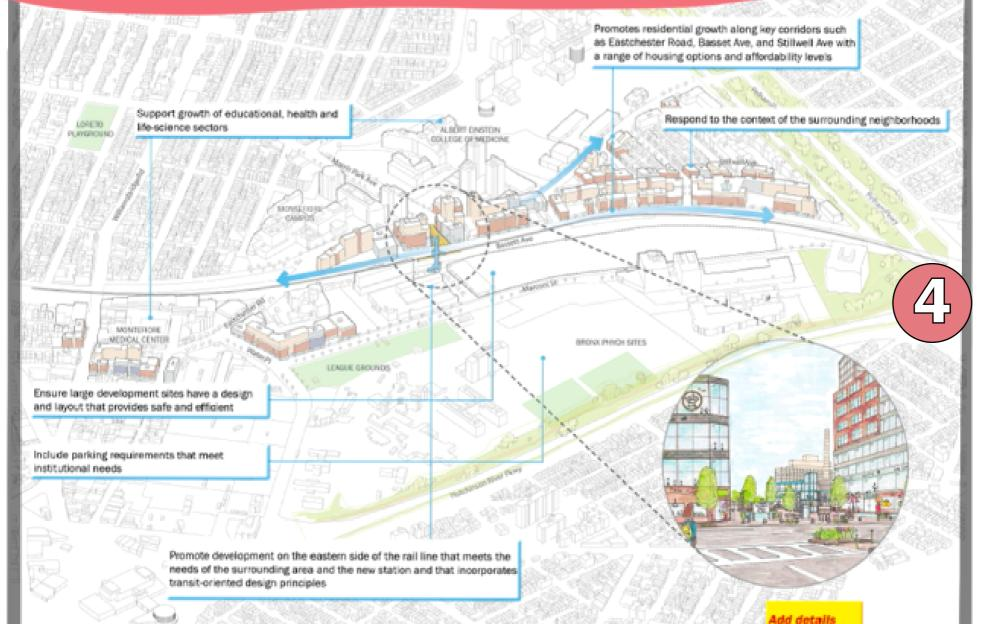
This text tells you where you are. For instance, this is the "Land Use and Placemaking: Neighborhood Center" category of the Vibrant Communities section.

#### 3. OBJECTIVE:

The objectives state what we are trying to accomplish with each set of recommendations and are a response to the issue/ opportunity identified.

# LAND USE AND PLACEMAKING | NEIGHBORHOOD CENTER

OBJECTIVE: Create a neighborhood center and sense of place around the new station that supports transit-oriented development as well as institutional and job growth Part 2



# **5. IMPLEMENTATION:**

This section identifies how and by whom the above recommendations might be addressed

3

# 6. PROGRESS TO DATE:

2. ISSUE/OPPORTUNITY:

This text explains the issue or

opportunity to be addressed

by each set of objectives and

recommendations. These

came out of conversations

with the community.

4. RECOMMENDATIONS:

These are the

recommendations for how

to carry out the objective

identified above

This section identifies the progress to date the city has made, over the course of study, to advance certain recommendations.



PROGRESS TO DATE:

Draft zoning framework

Bronx Psychiatric Center General Project Plan comments

6

#### 7. SECTION TITLE:

This bar identifies which of the three major categories or recommendations (Vibrant Communities, Working Communities, or Connected Communities) you're in. Each of these categories is also associated with its own color (blue, purple, and orange, respectively)

#### **ACRONYMS**

**HPD** - Housing Preservation and Development

DPR - Department of Parks and Recreation

DOT - Department of Transportation MIH - Mandatory Inclusionary Housing

**TOD - Transit Oriented Development** 

**BID** - Business Improvement District

FDNY - Fire Department NYPD - Police Department

DCLA - Department of Cultural Affairs

MTA - Metropolitan Transportation Authority FEMA - Federal Emergency Management Agency

IMPLEMENTATION TOOLS

ZCFR - Zoning for Coastal Flood Resiliency

# VIBRANT COMMUNITIES HUNTS POINT

## **OBJECTIVES:**

- 1.Coordinate with and support the work of ongoing and past studies in the area
- 2.Encourage welcoming public connections throughout the neighborhood and better connect to existing open spaces
- 3. Make new stations a part of the neighborhood
- 4. Improve and better connect to existing open spaces
- 5. Promote fair, transit-oriented development that benefits all residents
- 6. Honor the area's history and promote public art
- 7. Encourage and promote retail close to station area

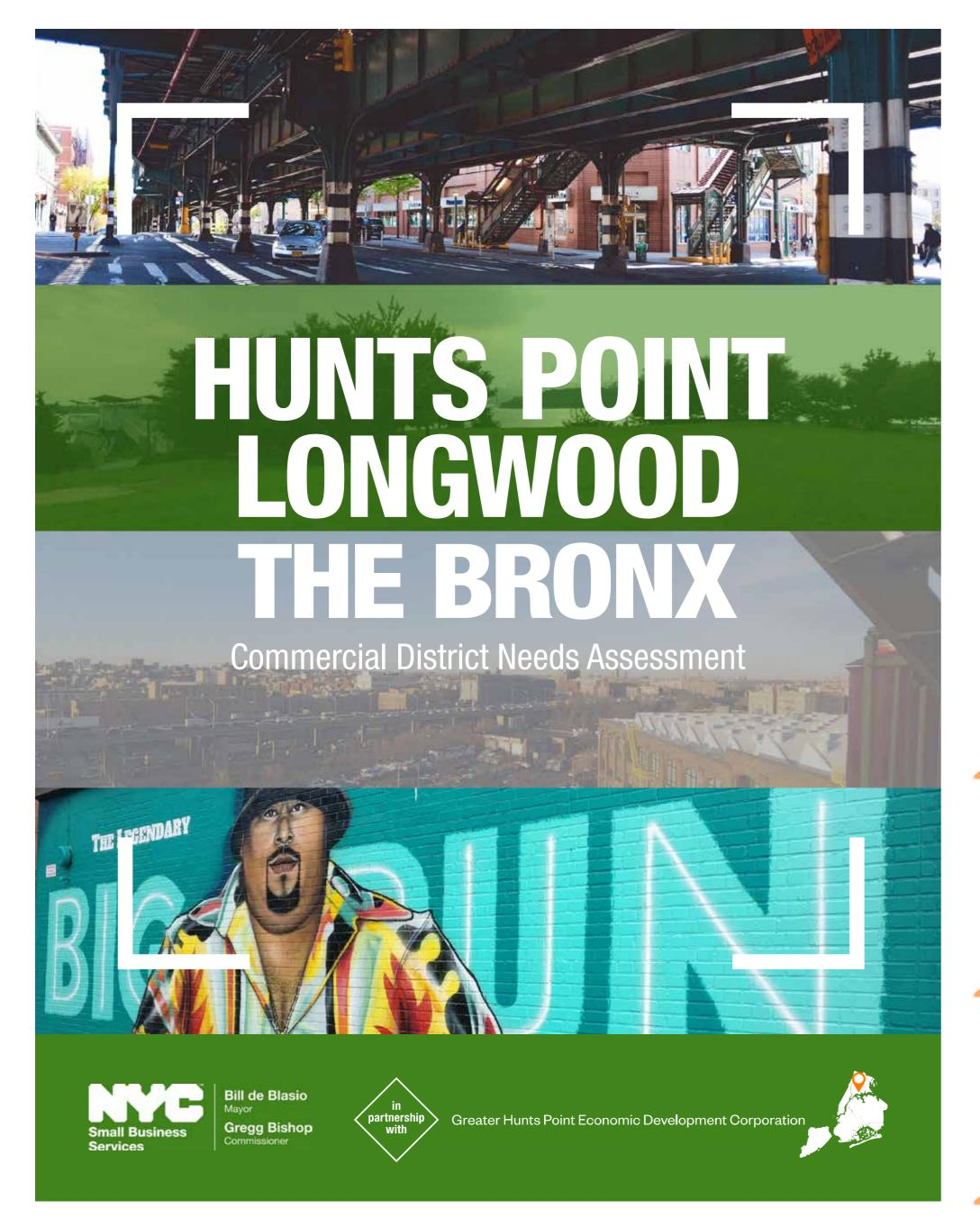


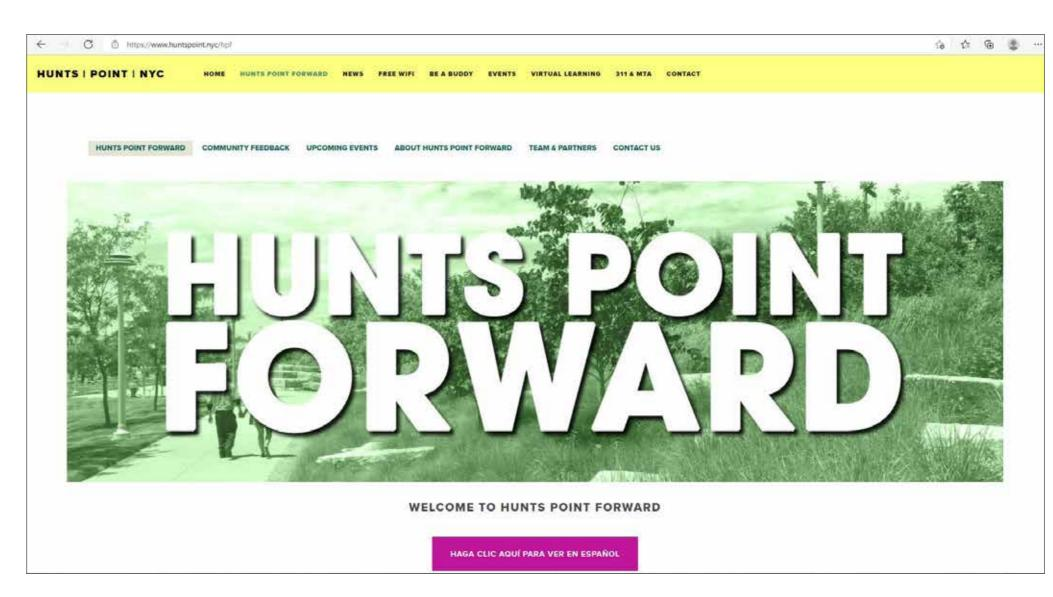
# LAND USE AND PLACEMAKING | COORDINATE WORK

## **Issue/Opportunity:**

The Hunts Points station area has been the subject of past and ongoing neighborhood planning work. It's important that new station work and access improvements related to the Metro-North study are coordinated with past and ongoing work, such as the Hunts Point Forward vision planning work.

# OBJECTIVE: Coordinate and support the work of ongoing and past studies in the area





Work with EDC to ensure that the work of Hunts Point Forward reflects neighborhood priorities raised as part of Bronx Metro-North outreach

Ensure that future projects, such as the reconstruction of Del Valle Square, reflect the future needs of the station area and are informed by this planning study

Coordinate planning work with the Hunts Point/Longwood Commercial District Needs Assessment (CDNA)

#### **IMPLEMENTATION TOOLS:**

- Urban Design Guidelines
- Special Zoning rules
- DOT Street Design Manual
- City street mapping

### **PLANNING TEAM PROGRESS TO DATE:**

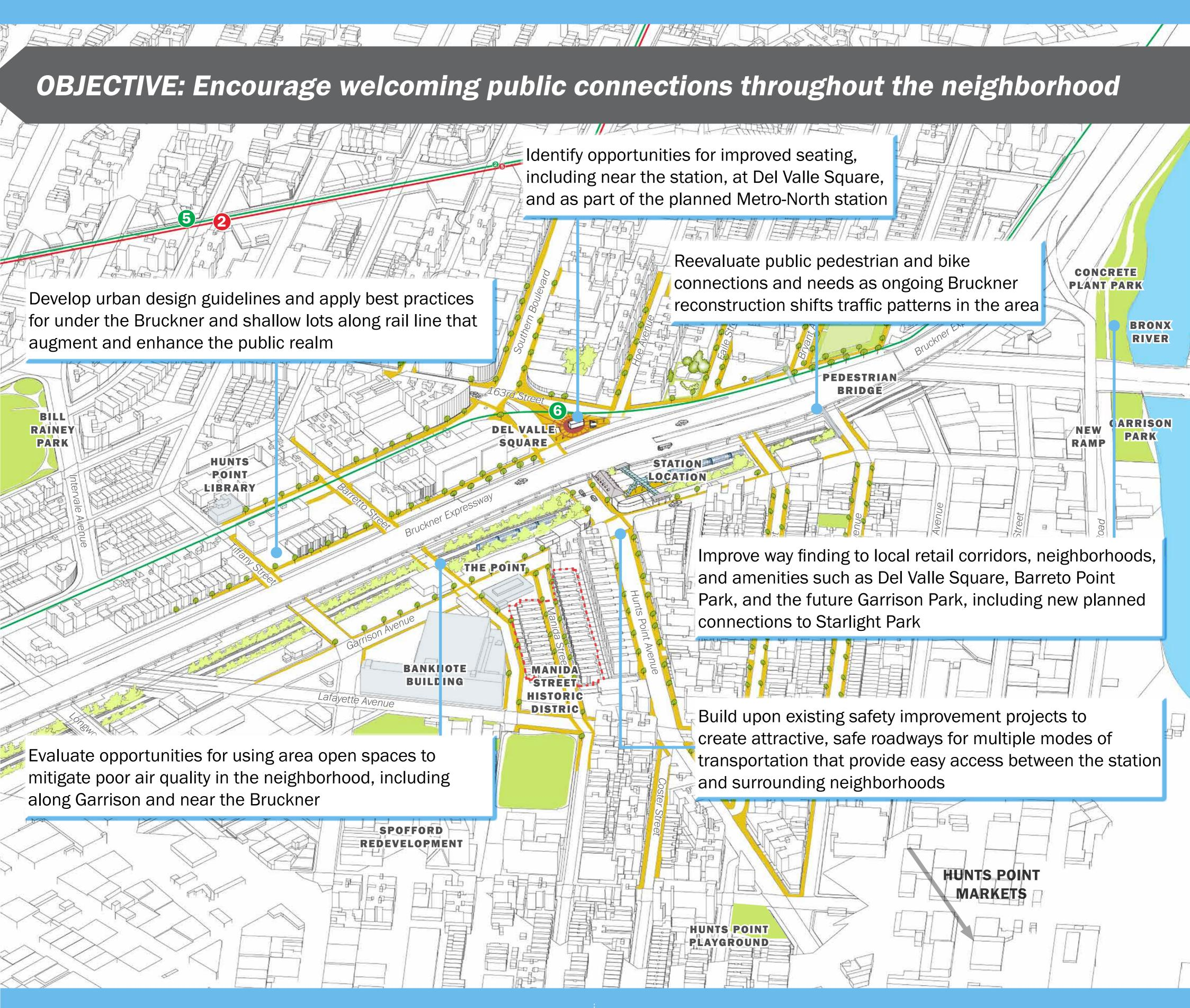
- Held series of public meetings that included interactive exercises around transportation and access to develop circulation plan
- Reconstruction of Garrison Park and Starlight Park
- Planning around reconstruction of Del Valle Square



# LAND USE AND PLACEMAKING | PUBLIC REALM

### **Issue/Opportunity:**

Bruckner Blvd acts as a barrier between the Hunts Point Peninsula and the neighborhoods to the north and west, including connections to the Hunts Point station of the 6 train at Del Valle Square.



#### **IMPLEMENTATION TOOLS:**

- Urban Design Guidelines
- DOT Street Design Manual
- City street mapping

## **PLANNING TEAM PROGRESS TO DATE:**

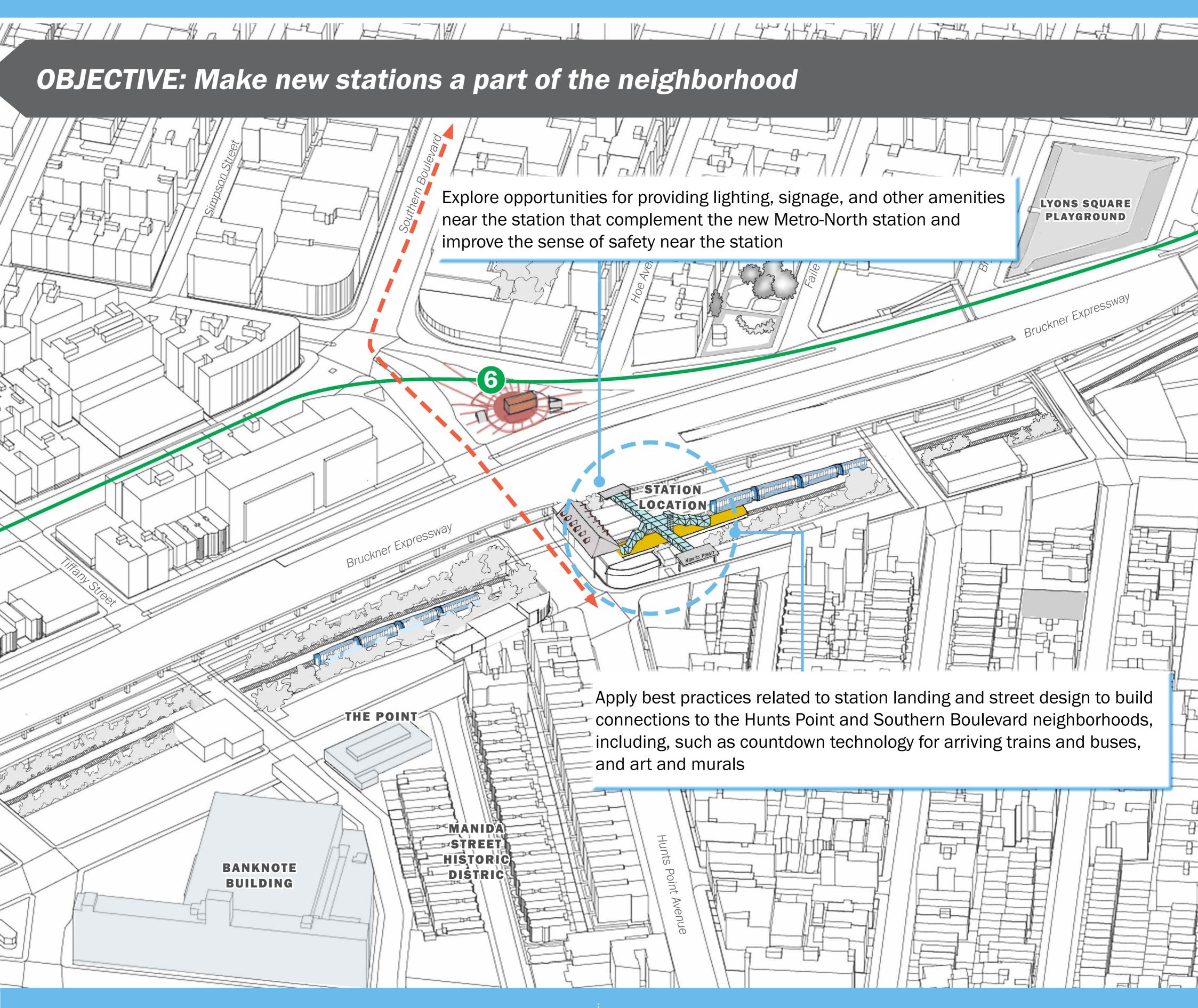
- Held series of public meetings that included interactive exercises around transportation and access to develop circulation plan
- Construction of Garrison Park and expansion of Starlight Park
- Planning around reconstruction of Del Valle Square



# STATION AREA AND ACCESS | STATION CONNECTIONS AND AMENITIES

#### **Issue/Opportunity:**

Constraints along Hunts Point Ave create access and visibility challenges for the new station, but the design of the new station provides an opportunity to better connect the station to surrounding neighborhoods and provide comfortable waiting area and efficient pick-up and drop-off for passengers.



## **IMPLEMENTATION TOOLS:**

- Coordination of MTA station design and City station-area planning
- MTA design work and guidelines
- DOT Street Design Manual and toolkit

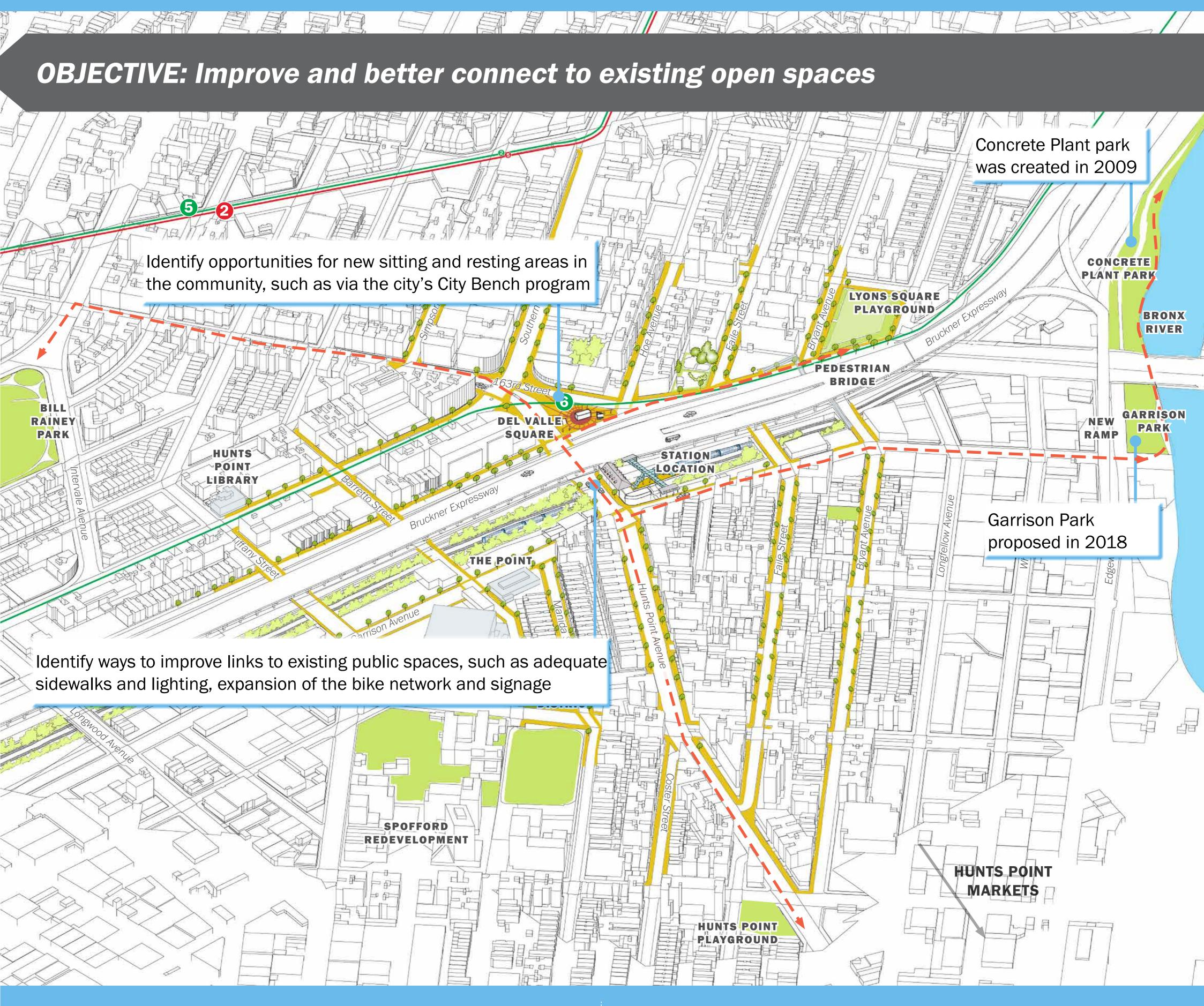
## **PLANNING TEAM PROGRESS TO DATE:**

 Influence preliminary stations design by MTA which included feedback from planning process

# PARKS AND OPEN SPACE | OPEN SPACES AND CONNECTIONS

# Issue/Opportunity:

There are many open spaces already in the area, but difficult connections under the Bruckner and throughout Hunts Point make it difficult to access them. Additionally, new planned open spaces for the community should be better connected to the surrounding communities.



### **IMPLEMENTATION TOOLS:**

- DOT Street Design Manual and toolkit
- Bike network and facilities improvements
- WalkNYC and other wayfinding signage
- Pedestrian-level lighting in new developments

### **PLANNING TEAM PROGRESS TO DATE:**

 Ongoing coordination with city agencies, including the Department of Transportation and Department of Parks and Recreation

# **COMMUNITY RESOURCES | EQUITABLE TRANSIT-ORIENTED DEVELOPMENT**

# **Issue/Opportunity:**

Currently, the station area lacks regional rail transit, limiting access to important job centers and employment opportunities north of the Bronx and in the region. Recent studies show that households in areas with new transit-oriented development (TOD) projects had access to almost two times more jobs than households in areas with no TOD activity. When centered on racial inclusion and community wealth building, TOD can be a driver of positive transformation for more vibrant, prosperous, and resilient neighborhoods connected to opportunities throughout the city and region.

# OBJECTIVE: Promote equitable transit-oriented development that benefits all residents, regardless of income, race, ethnicity, age, gender, immigration status, and ability



Photo taken along Hunts Point ave

Subway

Hunts Point MTA Subway station

Inventory current sidewalk infrastructure to prioritize needed improvements in pedestrian infrastructure around new stations

Improve visibility and accessibility of transit signage and way finding, especially for people with disabilities or for whom English is not their first language

Increase access to alternative forms of transportation for community members, including bike-share, e-bikes, and e-scooters

Work with elected official and local stakeholders to advocate for prioritization of MTA funding to make area subway stations fully accessible to people with disabilities

Work with elected officials and local stakeholders to advocate to MTA to provide frequency that is sufficient for communities and job centers

Work with NYC Transit to optimize bus service to and from new Metro-North stations and along major corridors

Prioritize high-quality bicycle infrastructure, such as protected bike lanes, connecting people to each other, resources, opportunities, and assets, including the stations

#### **IMPLEMENTATION TOOLS:**

- MTA station design guidelines
- NYC Transit bus redesign
- Public realm design guidelines

## PLANNING TEAM PROGRESS TO DATE:

- MTA preliminary station design, which is fully ADA accessible
- Ongoing work with City agencies to develop plan for connecting Bronxites to jobs

# COMMUNITY RESOURCES | AREA HISTORY

## **Issue/Opportunity:**

: Hunts Point and the surrounding areas have a unique history, and public art celebrating its history should be incorporated into the station, surrounding streets, and new developments as possible

# OBJECTIVE: Honor the area's history through public art and design



Art mural on the facade of The Point



Manida Street Historic District decleared in 2020

Work with local community organizations to identify opportunities for historical markers, murals, or public art elements that pay homage to the area's history

Incorporate the area's history into parks and public spaces, including public spaces created near the station or as part of the station plaza

Incorporate the area's history into area wayfinding

Identify and cultivate open space and art maintenance partners

Identify opportunities for incorporation of venues for live music and entertainment that honor the area's unique and rich musical history

Continue to support the work of neighborhood organizations working to recognize and protect the neighborhood's identity, such as via the recent designation of Manida Street as a historic district

#### **IMPLEMENTATION TOOLS:**

- MTA Percent for Arts
- DOT Art and Event Programming
- DPR Art in the Parks Program
- Collaboration with DCLA

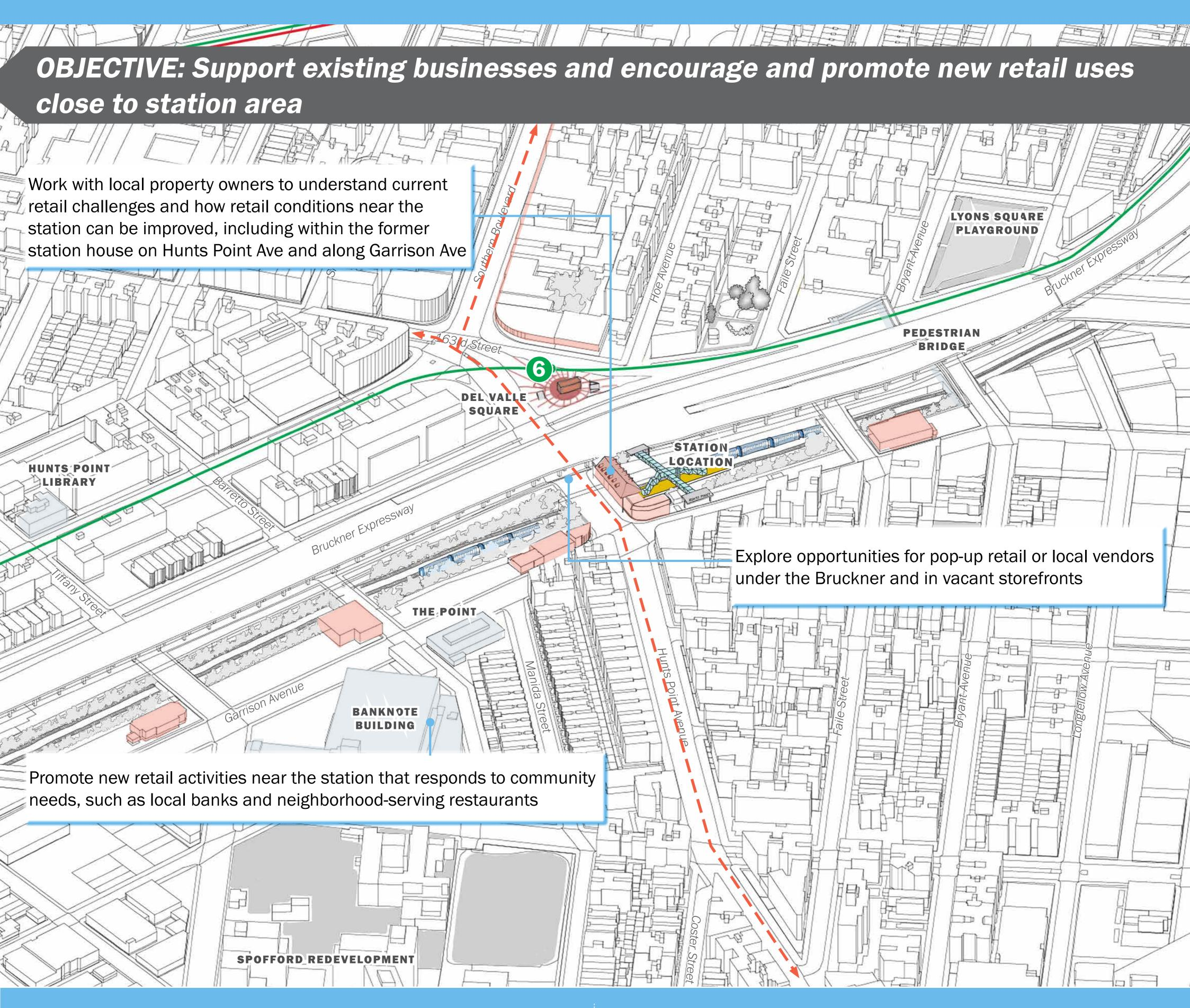
#### PLANNING TEAM PROGRESS TO DATE:

• Engaged the community during public workshops to understand the history of the area

# COMMUNITY RESOURCES | STATION RETAIL

# **Issue/Opportunity:**

The new station offers an opportunity to enliven a struggling retail node at Hunts Point Ave and Garrison Ave



## **IMPLEMENTATION TOOLS:**

Coordination with the <u>Hunts Point Forward</u> planning work

## **PLANNING TEAM PROGRESS TO DATE:**

 Ongoing coordination with the Economic Development Corporation's Hunts Point Forward planning process To voice your opinion on these recommendations, click here

To see how the study seeks to make Hunts Point :

Connected Community, <u>click here: [links to pdf]</u>
Working Community, <u>click here: [links to pdf]</u>

To return to the Remote Open House, click here

