




Atlantic Avenue Mixed Use Plan Working Groups Round One

Economic Development, Human Capital, and Services



- 1. Meeting Objectives
- 2. Planning Process

Kickoff: What we Heard

- 3. Today's Focus Area
- **4. Table Introductions**Get Refreshments
- 5. Background + Context
 City Agency Presentations
- **6. Table Discussion**Share Back
- 5. Next Steps


Meeting Objectives


- Share an overview of the plan process and timeline.
- Present synthesized information gathered at the initial Public Kickoff meeting
- Develop a set of key themes and opportunity statements for today's focus area
- Share the tools the City has available to support the local economy and connect residents to employment and services

3 Atlantic Avenue Mixed Use Plan Council Member Crystal Hudson NYC DCP



Today's Meeting Format

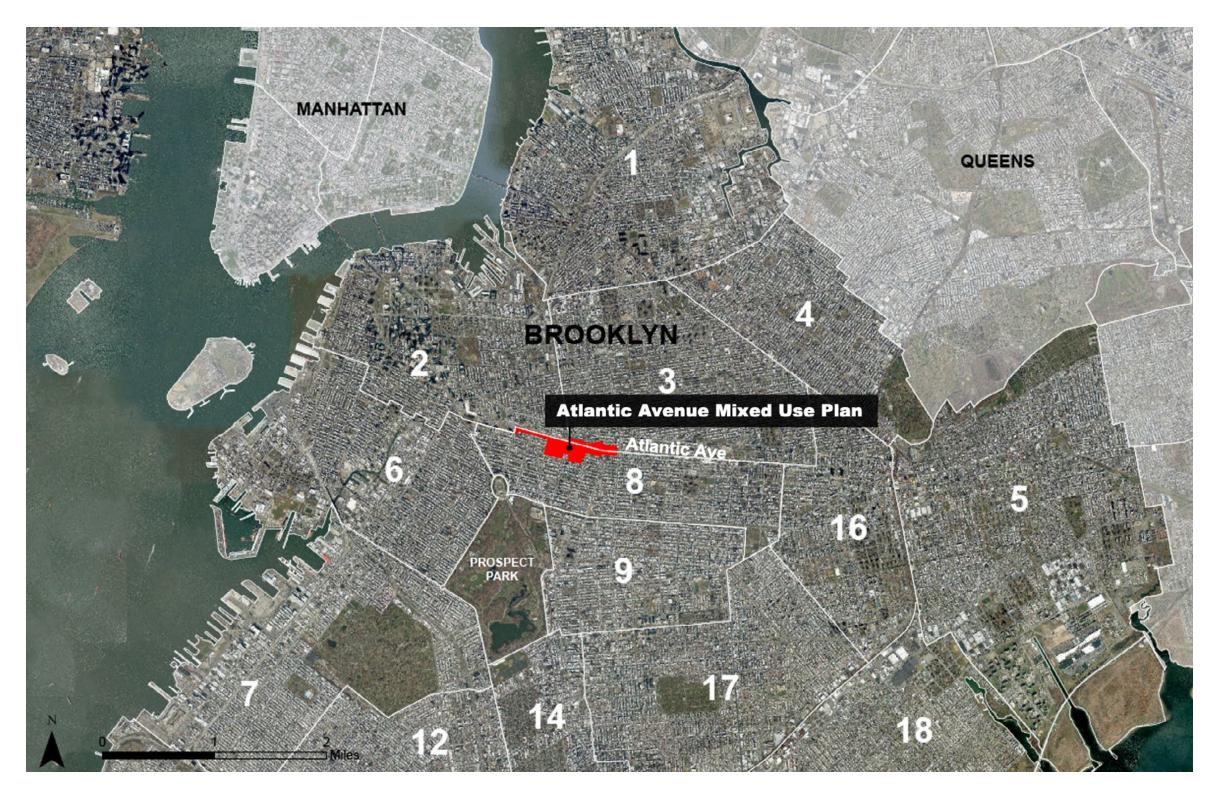




Presentation

Discussion

Project Area: Community Districts



Atlantic Avenue Mixed Use Plan 6 Council Member Crystal Hudson NYC DCP WXY

Project Area: Neighborhood Context



Atlantic Avenue Mixed Use Plan 7 Council Member Crystal Hudson NYC DCP WXY

What's in Our Community Plan for Atlantic Avenue?

Focus Area A

Streetscape, Physical Infrastructure, and Open Space

- Transportation + Street Safety
- Accessibility
- Green + Open Spaces
- Climate Change
 Mitigation + Resilience

Focus Area B

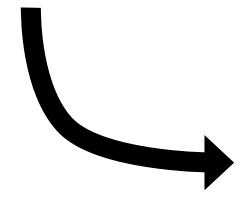
Economic Development, Human Capital, and Services

- Economic Development
- Job Creation + Training
- Schools and Childcare
- Libraries and Community Spaces
- City Services

Focus Area C


Land Use, Density, and Housing

- Affordable Housing
- Land Use + Zoning
- Neighborhood Amenities





Atlantic Avenue
Mixed Use Plan
Vision and Priorities



Planning Process Goals



Gather Information

Collect and organize community challenges, opportunities, and ideas in order to inform the community plan



Community Organizing and Engagement

Strengthen ties between community members and City agencies and demonstrate a successful model for community planning



Develop Recommendations

recommendations
that reflect community
hopes for the future
while building on
past and present
planning efforts

9

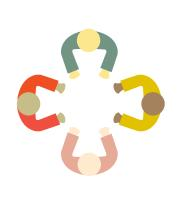


Model Community Planning

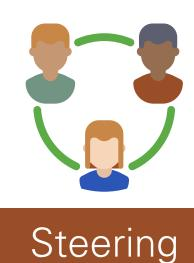
Build a base of engaged residents to advocate for community needs, and define shared priorities and goals across various stakeholders

Who's Part of the Process?





Working Groups



Committee





10

Facilitators

PLANNING PROCESS

Why is This Happening Now?

WHO

The **Atlantic Avenue Mixed Use Plan (AAMUP)** process is a next step following years of work by Community Board 8, and its Land Use and M-CROWN sub-committees started in 2013.

WHY

The community identified that the existing zoning restricts new housing and jobs, and saw opportunity to create new homes with permanently affordable housing to address rising rents, and expand job opportunities that pay livable wages.

WHAT NOW?

To date, the NYC Department of City Planning has worked with these local leaders to develop a land use framework, and the next step is this community planning process.

11

Atlantic Avenue Mixed Use Plan

Planning Process

Community
Defined
Needs

Community
Recommendations
Community
Recommendations
Community
Defined
Solutions

Community
Recommendations
Application
Land
Use Review

Environmental
Review

Atlantic Avenue Mixed Use Plan

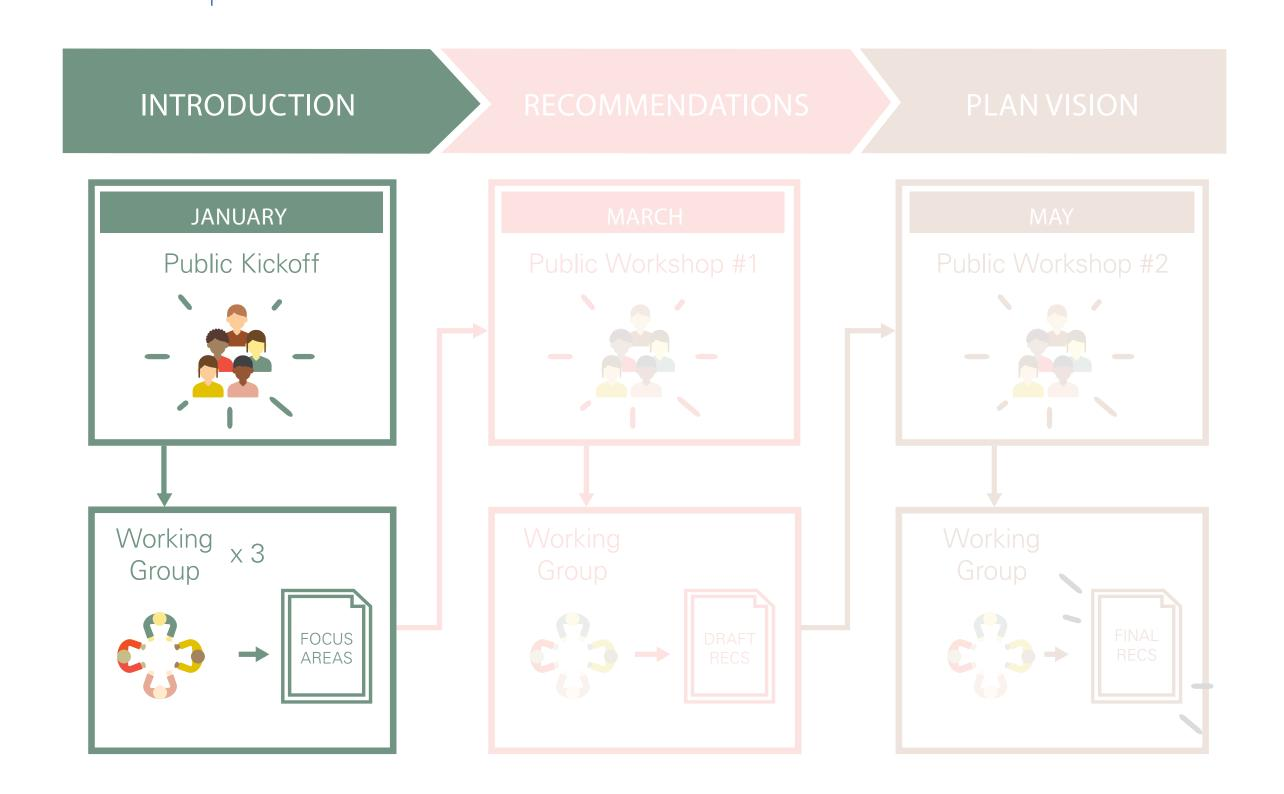
"M-Crown"

CB8 / DCP

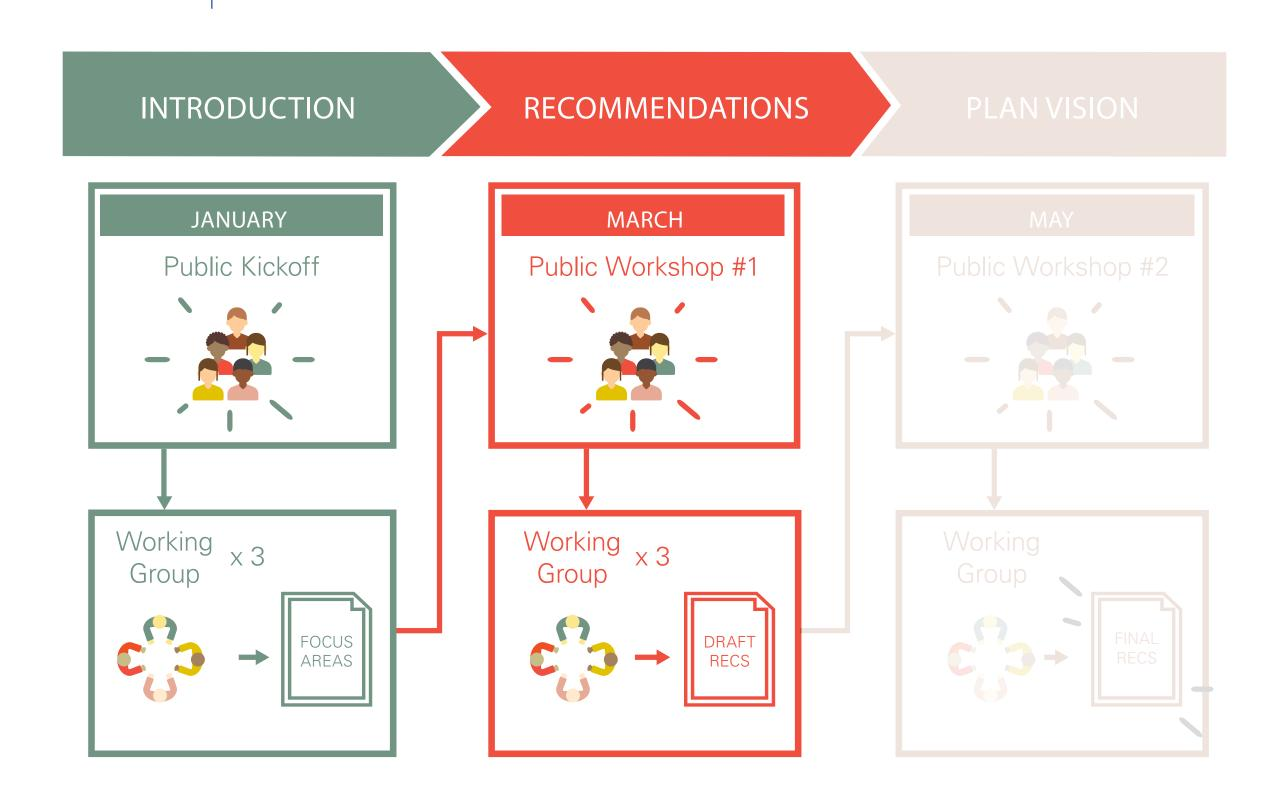
Land Use

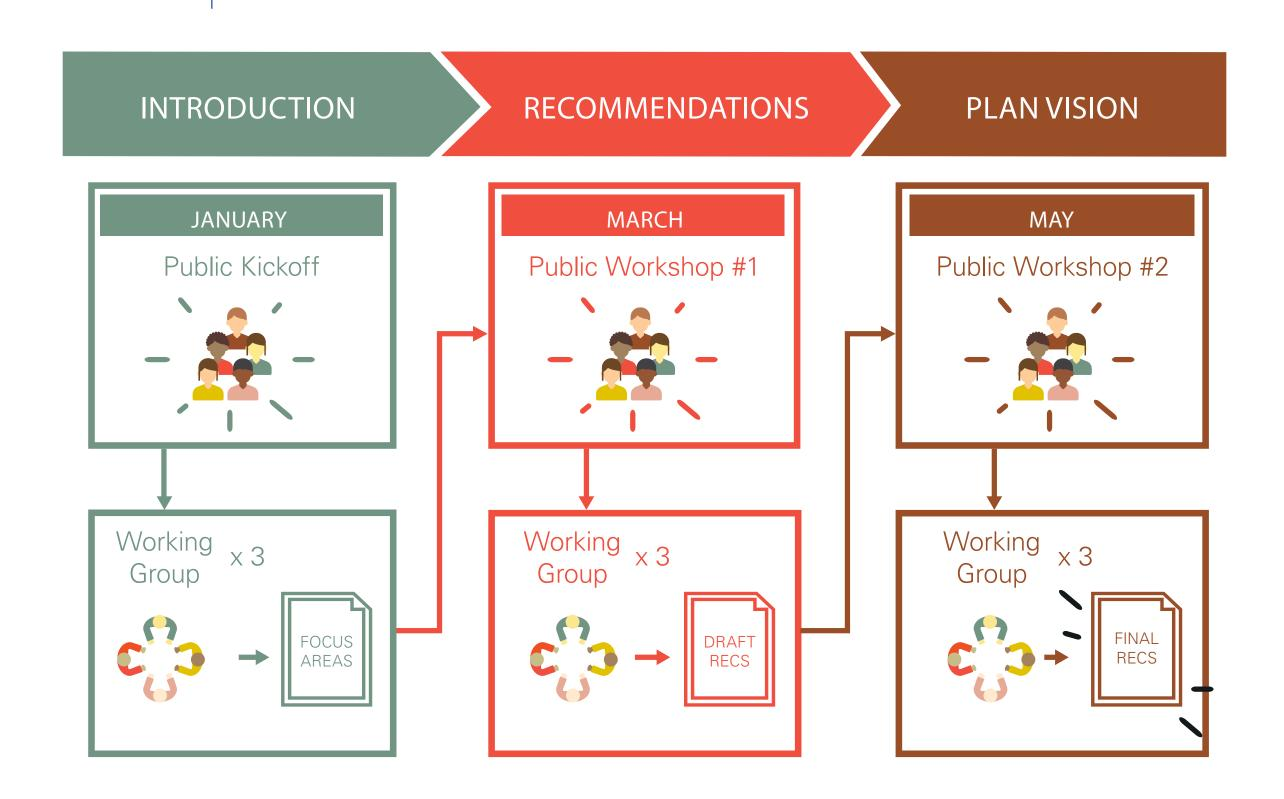
Planning Process

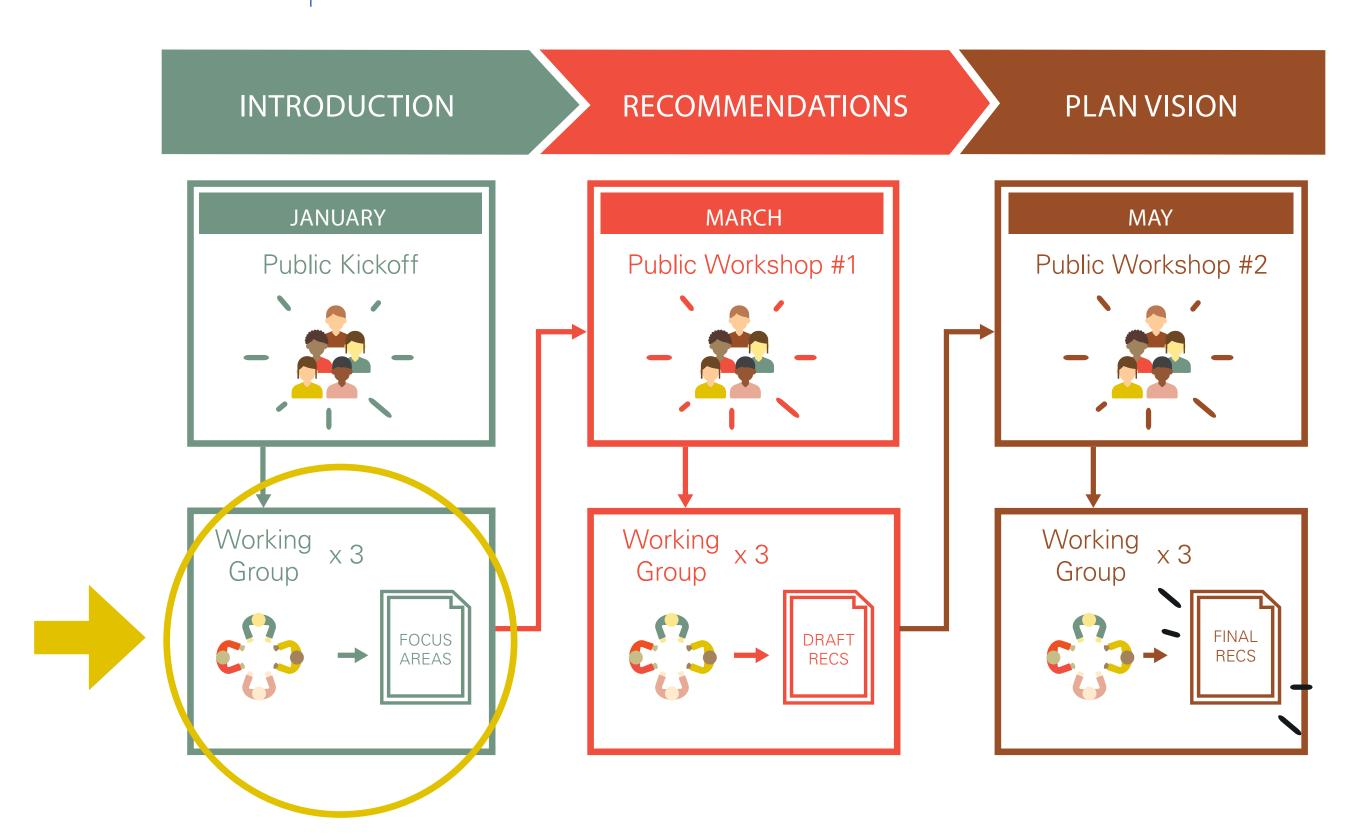




Atlantic Avenue Mixed Use Plan 14 Council Member Crystal Hudson NYC DCP WXY





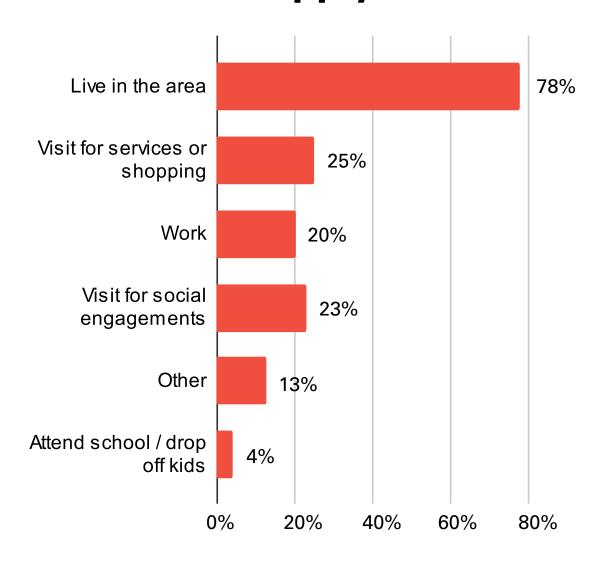


 $\mathbf{W} \times \mathbf{Y}$

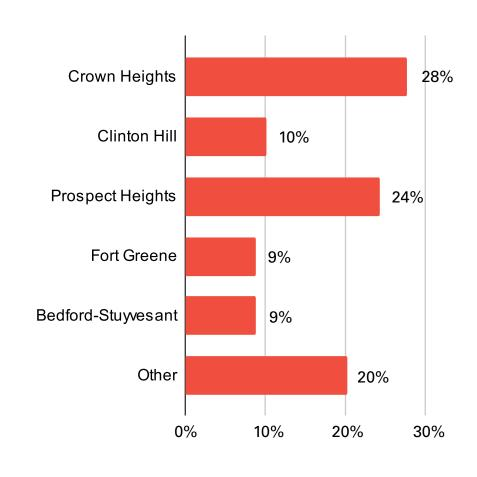
Kickoff: Participant Profile

- Virtual public meeting on January 17th, 6-8pm
- 253 attendees
- 13 Polls
- 11 Discussion Groups

Relationship to the project area (all that apply)



Residential neighborhood



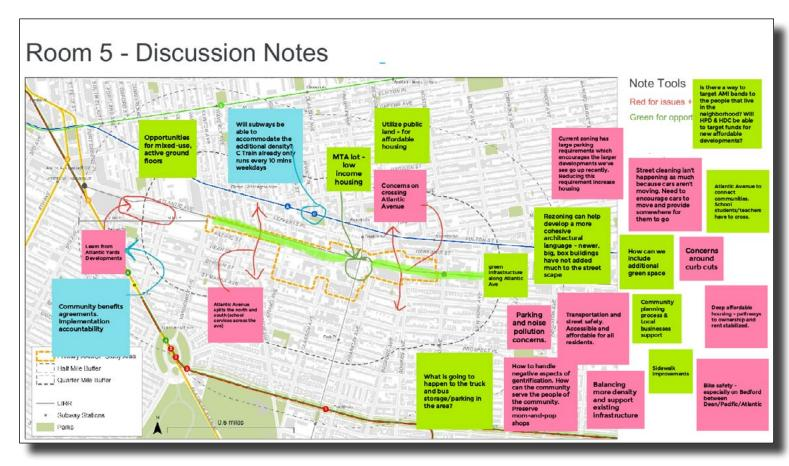
Atlantic Avenue Mixed Use Plan

Kickoff: Engagement Methods

One word to describe Atlantic Avenue today



11 Discussion Groups



Atlantic Avenue Mixed Use Plan 19 Council Member Crystal Hudson NYC DCP WXY

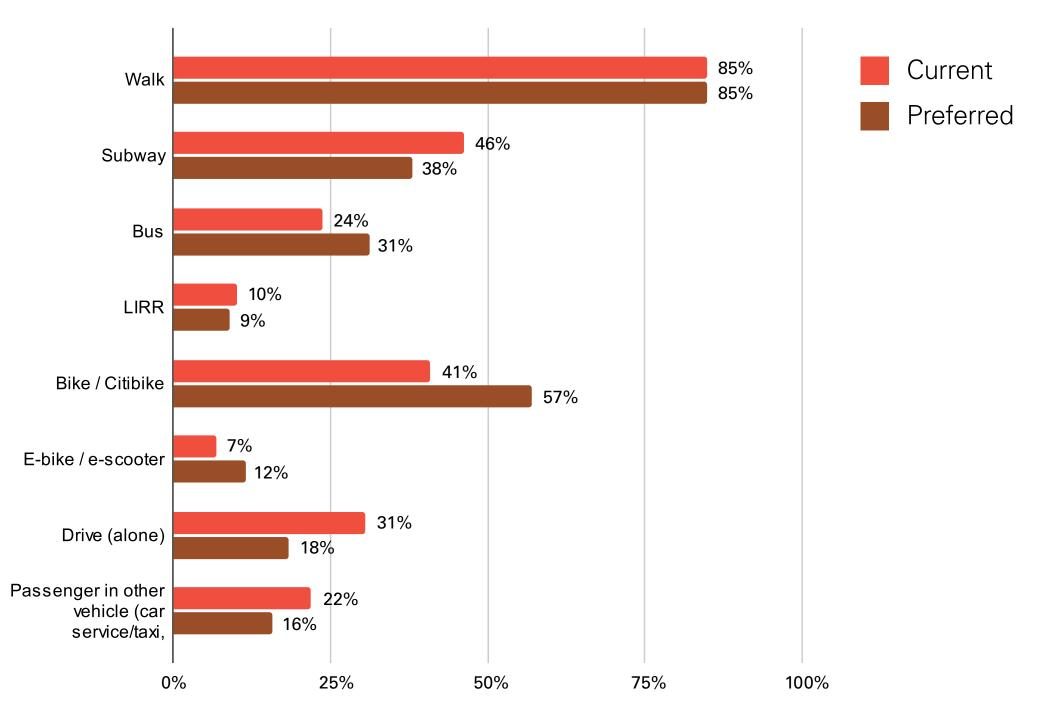
What We Heard: Travel Behaviour

- Most participants (57%) frequently cross Atlantic Avenue on north-south trips
- The majority (45%) crossed at least two times a week, 25% crossed every day

Key Issues and Concerns

- Dangerous street crossings for pedestrians and bicyclists
- Poor sidewalk condition (often used by industrial uses for parking)
- Underutilized car/truck storage
- Reduce cars lanes to accommodate protected bus lanes and protected bike lanes

Current and Preferred Mode of Travel

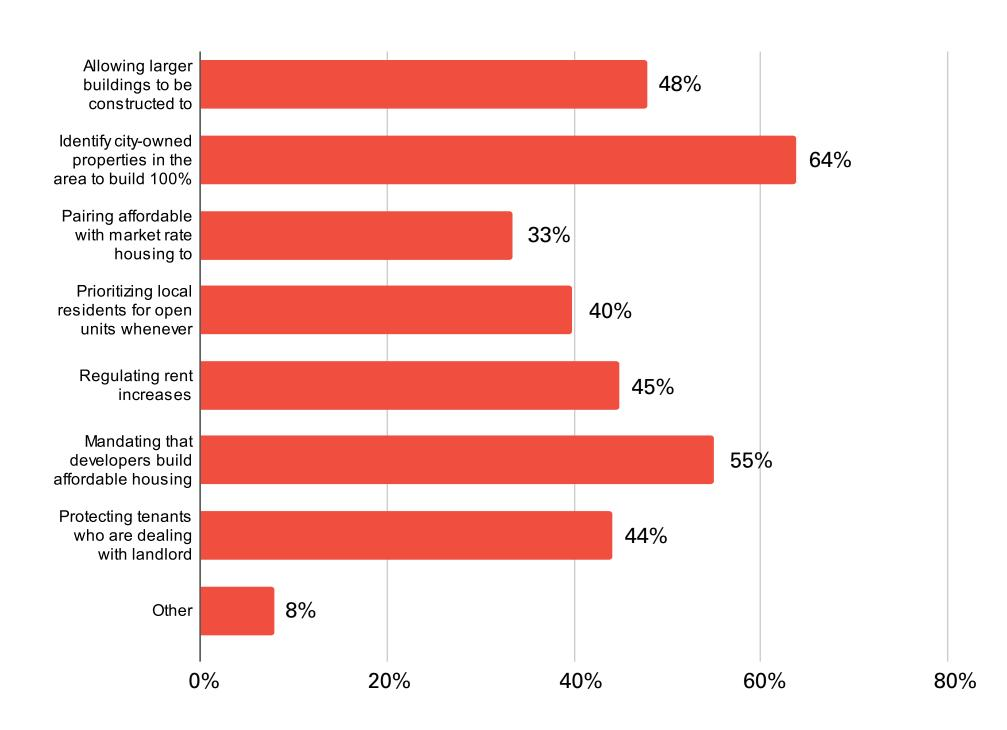


What We Heard: Housing

Key Issues and Opportunities

- Redefine affordability to specify who is being catered and how
- Use publicly owned and underutilized land to create deeply affordable housing
- "Abundant housing is the best protection against displacement."
- Need for permanent and supportive housing for the homeless population
- Harassment, denial of repairs, illegal deregulation, and overcharge faced by tenants
- Displacement of BIPOC residents and businesses.
- Restricted rezoning area.

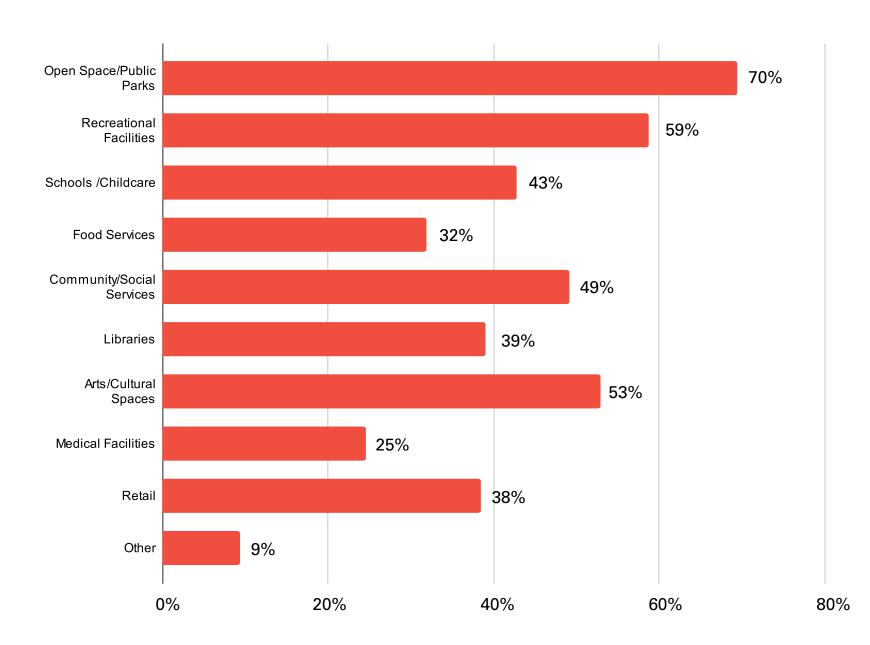
Preferred Strategies to Keep Housing Affordable



What We Heard: Community Facilities

In addition to housing and homelessness support (82%), other most desired community resources include elder care (69%) and health and nutrition (68%).

Desired Neighborhood Amenities





Working Group Focus Areas



Streetscape, Physical Infrastructure, and Open Space



Economic
Development,
Human Capital,
and Services



Land Use, Density, and Housing

Atlantic Avenue Mixed Use Plan 24 Council Member Crystal Hudson NYC DCP WXY

Today's Focus Area



Streetscape, Physical Infrastructure, and Open Space



Economic
Development,
Human Capital,
and Services



Land Use, Density, and Housing

FOCUS AREA B: ECON DEV, HUMAN CAPITAL, SERVICES

Focus Area B Toolkit Sample



Workforce Development



Arts & Culture Programs



Health & Wellness



Food/ Grocery/ Retail



Childcare/Schools



Renewed Local Economy

 $\mathbf{W} \times \mathbf{Y}$

Atlantic Avenue Mixed Use Plan 26 Council Member Crystal Hudson NYC DCP




Discussion Community Agreements

- Share the air time —work together to make sure everyone gets a chance to speak
- Respect the diverse viewpoints and experiences in the group — together, we know a lot; alone, we won't know it all; Please keep an open mind
- Use "I" statements share from your own experience and avoid generalizations
- Check your negativity bias focus on constructive discussion instead of what you dislike

Atlantic Avenue Mixed Use Plan 28 Council Member Crystal Hudson NYC DCP **W**X**Y**

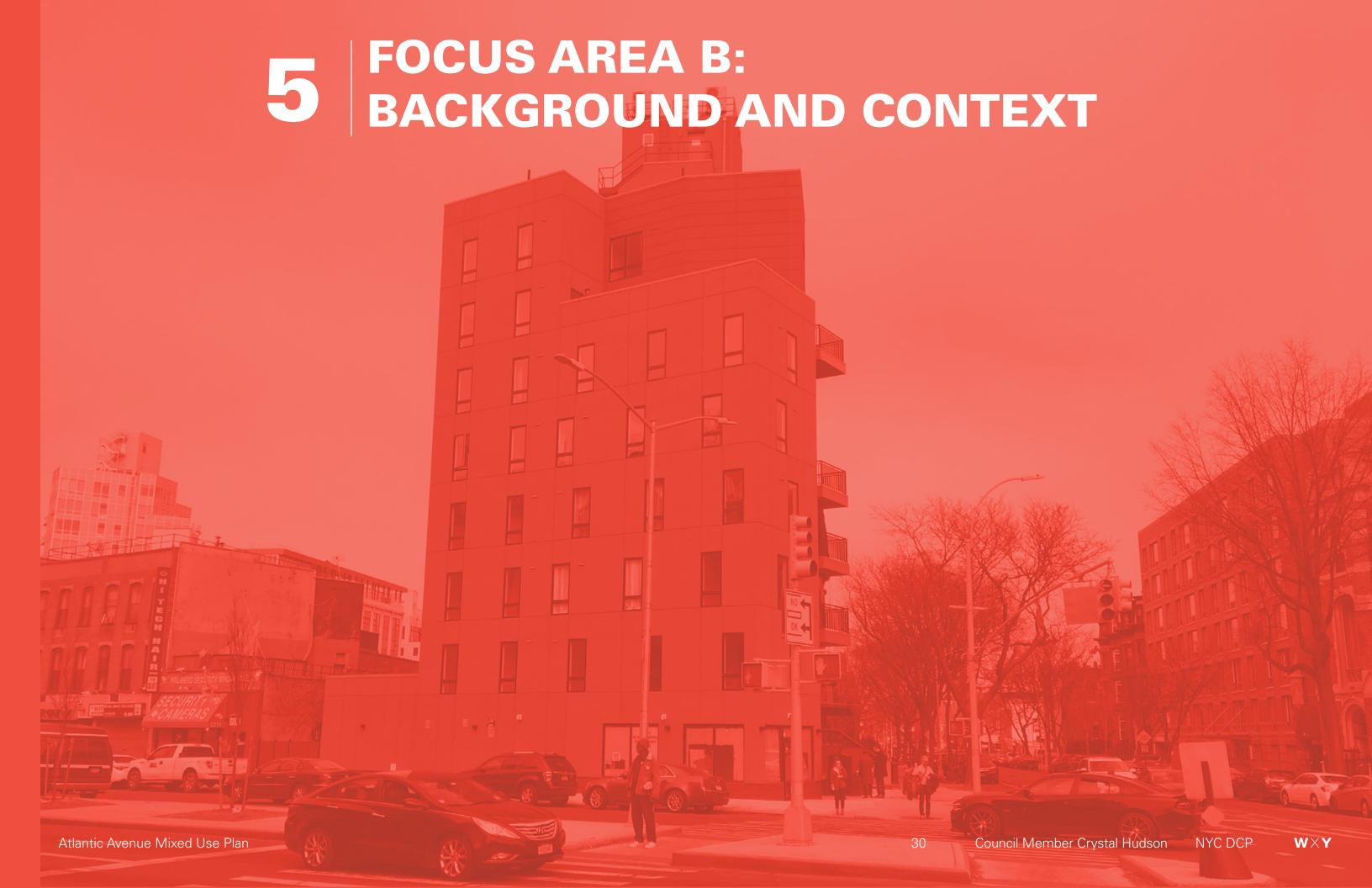
Group Introductions



Introductions + Icebreaker Activity

Atlantic Avenue Mixed Use Plan

WXY

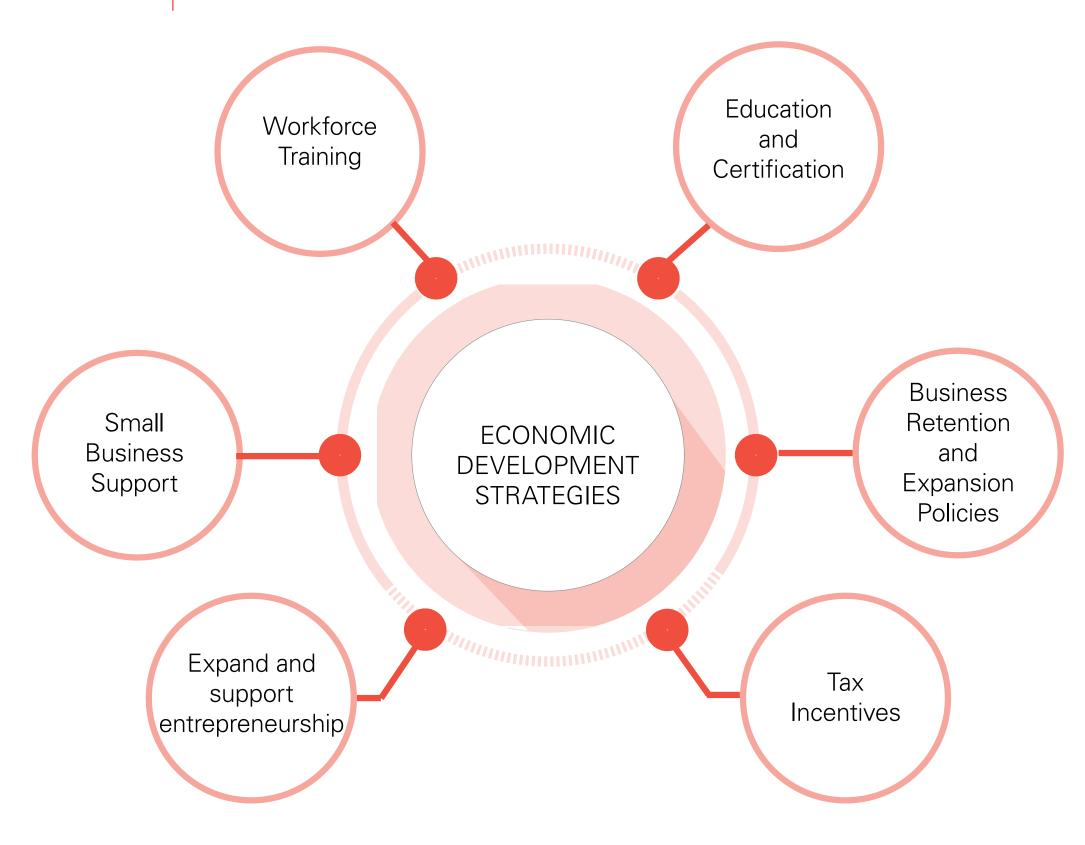


Economic Development



Atlantic Avenue Mixed Use Plan 31 Council Member Crystal Hudson NYC DCP WXY

Economic Development Strategies





Community Plan Precedent: Workforce1 Career Center

Where: East New York

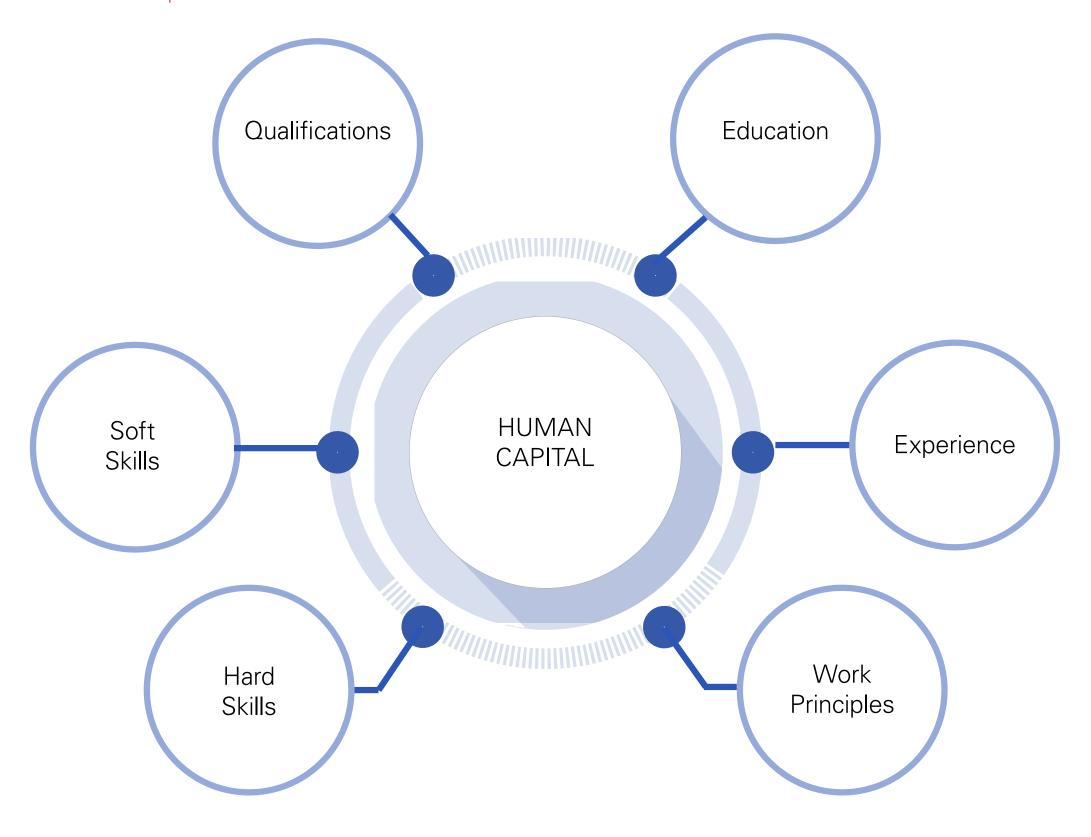
Agency: SBS

Status: Completed

- Provides career services for area residents
- Workshops for out-ofschool, out-of-work youth and individuals formerly acquainted with the criminal legal system
- SBS worked with 14+ local community-based organizations on a custom suite of services to support jobseekers and employers
- Partner of the American Job Center Network



Human Capital Development



Atlantic Avenue Mixed Use Plan 34 Council Member Crystal Hudson NYC DCP WXY

Related City Services



Atlantic Avenue Mixed Use Plan 35 Council Member Crystal Hudson NYC DCP WXY



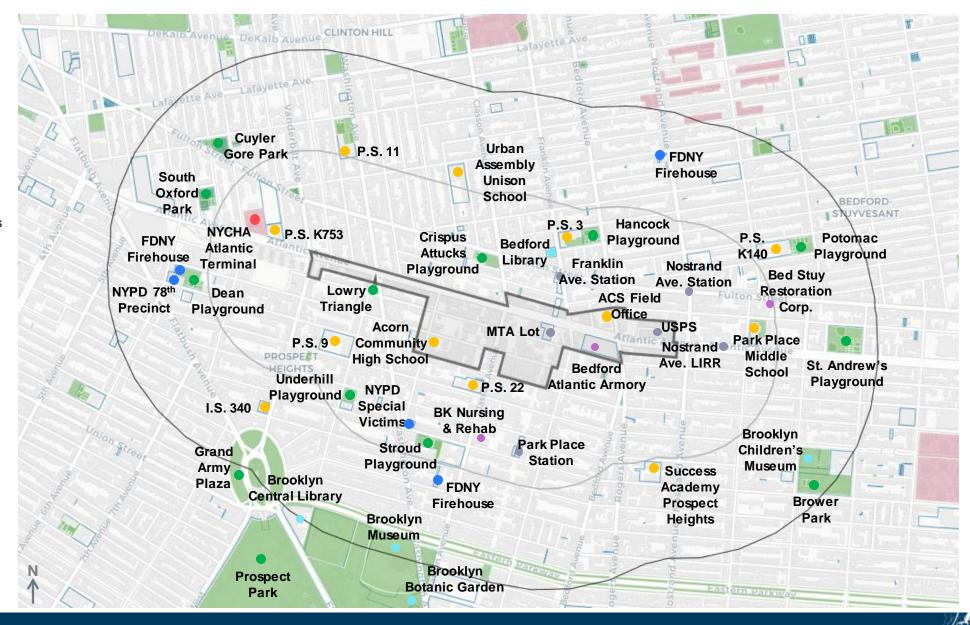
Agenda

- 1. City agency team introduction
- 2. Overview of city facilities and institutions in and around AAMUP
- 3. Planning for job growth and economic development
- 4. M-Crown framework
- 5. Crown Heights Commercial District Needs Assessment
- 6. School capacity planning and environmental review




Neighborhood Institutions, Facilities, and City-owned lots

- Primary AAMUP Area
- ½ mile radius
- 1/2 mile radius
- Parks, Gardens, and Historical Sites
- Health and Human Services
- Residential
- Libraries and Cultural Programs
- Core Infrastructure and Transportation
- Education, Child Welfare, and Youth Services
- Public Safety and Emergency Services
- NYCHA Developments
- City-owned lots







CAN INDUSTRIAL MIXED-USE BUILDINGS WORK IN NYC?

November 2



2018

NYC Workers without a Bachelor's Degree

Workers without a bachelor's degree represent half of NYC workers, but they face challenges in an economy where the greatest growth has been in high-skill professional and low-paying service jobs. This into brief shows that workers without a bachelor's are often competing with degree-holding workers for jobs within the same occupations, and explores which occupations and industries may provide their best earnings opportunities in

PLANNING

Workers without a bachelor's degree make up while most occupations (62%) typically do not redue to the city's highly skilled workforce, 17% degree but work in occupations that typically do

Worker Education by Typical Occupat

Occupations of NYC Workers Without a i •672k, or 28%, of all workers without a bachelor' \$50k annually in NYC. Of those, 31% work in p 30% in industrial, 22% in sales and office, and 1

- Median earnings of workers without a bachel across occupations and is often relative to req professionals without a degree, those in office in have the highest earnings and may possess cer
 The lowest earnings are in the growing service.
- workers and require little experience.

 Industrial occupations tend to pay better than s
 Workers in construction, installation, maintens
 occupations, but often require more experience

TOTAL V

O

Management

Healthcare practitioners and technical

Business and financial operations

At, design, entertainment, sports, media

Computer and mathematical

Education, training, and library

Community and social service of Construction and extraction Transportation and material moving Installation, maintenance, and repair Production

Office & administrative support Sales and related

Sales and related

Protective service

Building, grounds cleaning, maintenance

Food preparation and serving related

Personal care and service

Healthcare sunnord

Source: IPUMS USA, www.ipums.org: 2015-2017 ACS samples, Occupations with fewer than 5,000 workers without a bachelor's components may not sum to lotals because of rounding.

NYC Planning | April 2019 | Workers w.

2019

Rebuild, Renew, Reinvent:

A Blueprint for New York City's Economic Recovery



2022

Background

- Related citywide plans and research
- Key considerations
 - City's economic recovery and future of work
 - Existing and future business needs
 - Demand for space and feasibility
 - Zoning and non-zoning tools
 - Job access and workforce development





Making

New Yorl

Work for

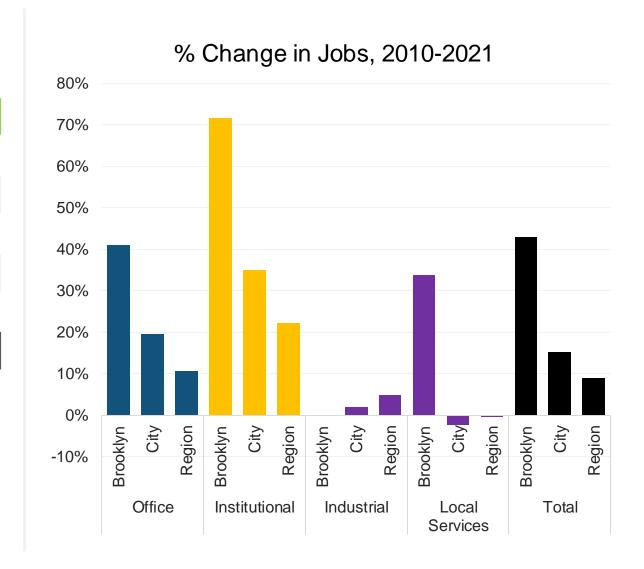
Everyone

Regional, Citywide & Brooklyn Employment Trends by Macro Sector

Jobs by Macro Sector, 2022 Q2

	Brooklyn	NYC	Region
Office	110k	1.40M	2.78M
Institutional	328k	1.02M	2.20M
Industrial	92,930	447k	1.67M
Local Services	175k	879k	2.38M
Government	120k	556k	1.44M
Total	826k	4.30M	10.5M

- Despite the pandemic, Brooklyn outpaced NYC and regional job growth substantially from 2010 to 2021
- The borough's Institutional sector, notably Health Care & Social Services, grew the fastest



Employment Trends within Primary Planning Area

	Ann	ual Aver	age	Q1-Q2 Avg
Macro Sector & Industry	2000	2010	2021	2022
Industrial	334	Х	257	232
Construction	102	134	174	150
Manufacturing	132	63	28	28
Transportation and Warehousing	42	Χ	24	24
Wholesale Trade	57	79	32	30
Institutional	X	Χ	X	
Educational Services	Χ	Χ	Χ	
Health Care and Social Assistance	Х	Χ	54	50
Office-based	20	20	183	173
Professional, Scientific, and Technical Services	Χ	X	87	94
Administrative and Support, and Waste Management and Remediation Services	X	X	24	27
Information	Χ	Χ	Χ	28
Real Estate and Rental and Leasing	Χ	7	14	19
Finance and Insurance	Χ	Χ	Χ	X
Management of Companies and Enterprises	Χ	Χ	Χ	Χ
Local Services	212	195	268	314
Other Services (except Public Admin)	80	76	106	122
Accommodation and Food Services	Χ	101	105	110
Arts, Entertainment, and Recreation	Χ	X	15	18
Retail Trade	65	12	31	46
Unclassified	10	Χ	11	18
Total Private-Sector Jobs	566	578	765	772

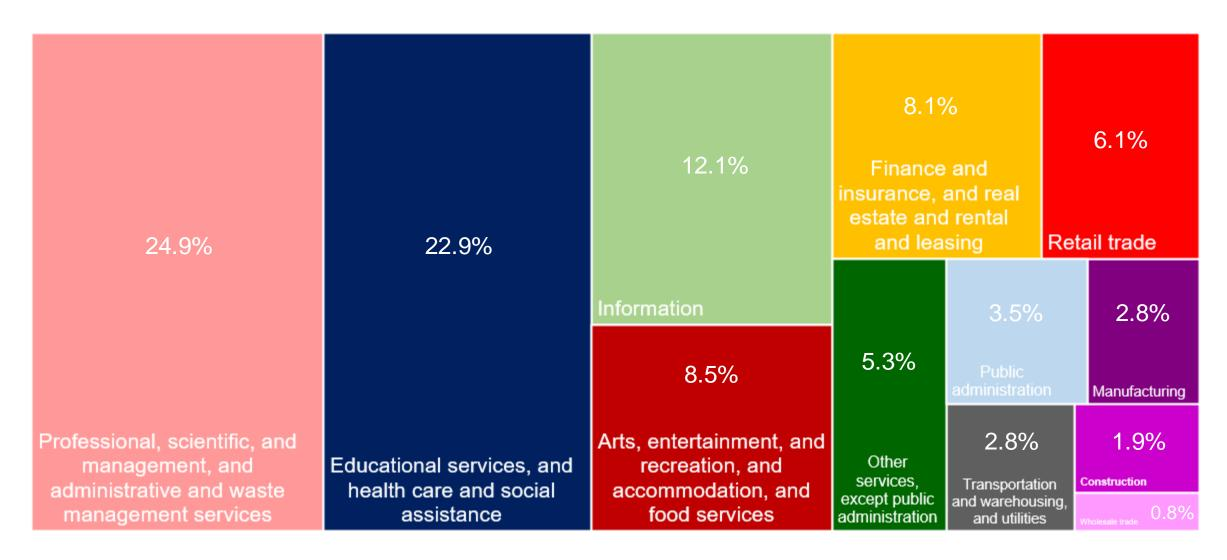
- There are nearly 9 times more office jobs today vs. in 2010
- Local services, which declined in many parts of the city due to the pandemic, grew by 60% since 2010
- Industrial employment has declined by 31%, primarily due to Manufacturing, while Construction has grown.

Please note: "x" = the data cannot be disclosed, or the sector does not exist in the geography; employment represents unemployment-insurance covered jobs only (i.e., does not include contractors or self-employed) and may represent headquarters employment (not necessarily job site location), which tends to be the case for industries like Construction.





Occupations of Residents within 1/4 Mile Context Area - 2017-2021 American Community Survey (ACS)

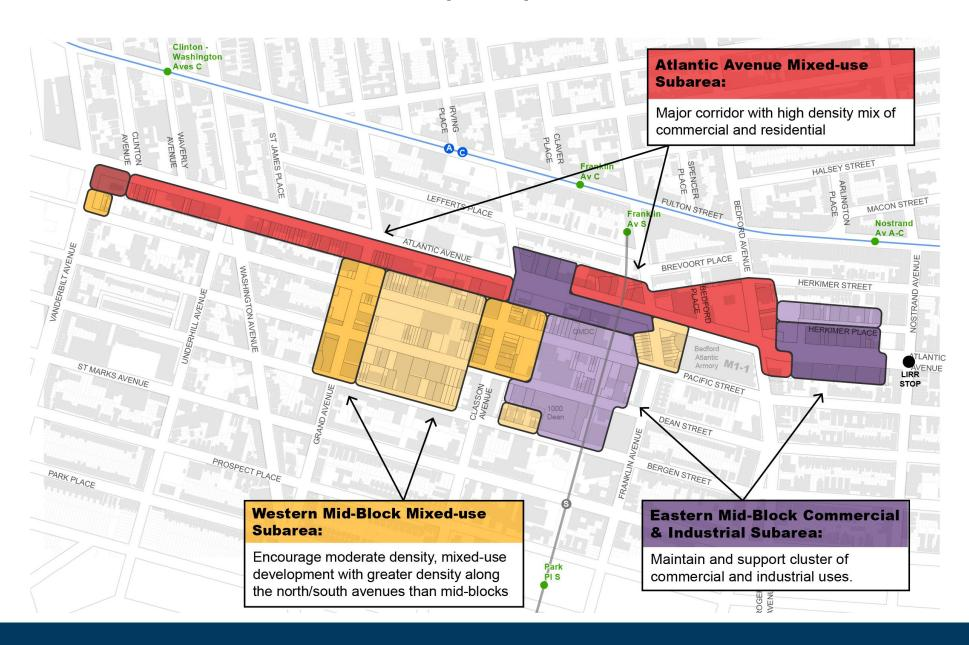


Note: Civilian employed population 16 years and over. Graphic omits "Agriculture, forestry, fishing and hunting, or mining," 0.2%. Source: 2017-2021 5-year American Community Survey (ACS), Table DP03; Brooklyn Census Tracts 161, 163, 179, 199, 201, 203, 205, 221, 227, 247, 305, 315





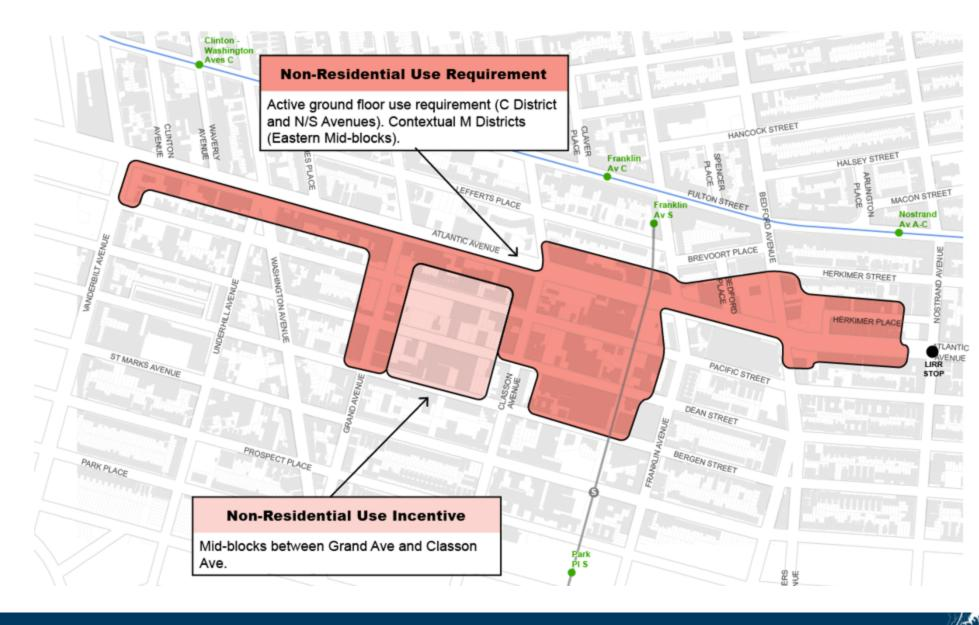
DCP M-Crown Land Use Framework (2018)





DCP M-Crown Mixed Use Approach (2019)

- 1.Moderate density **contextual industrial districts**
- 2.Enhanced
 Commercial District
 (active ground
 floor use requirement
 along Atlantic Ave,
 Classon Ave and
 Grand Ave)
- 3.Non-residential incentive for mid-blocks between Grand Ave and Classon Ave





Crown Heights Commercial District Needs Assessment


The CDNAs highlight a neighborhood's existing business landscape and consumer characteristics and equip grantees to:


- Identify strengths, challenges and opportunities of the commercial district
- ► Engage the community for additional feedback and buy-in
- ► Prioritize needed investments, programming, and services

Through our Avenue NYC and N360 grant programs, SBS has published **35 CDNA reports** to date, with 4 more in progress














CDNA Reports






Commercial District Needs Assessment – Crown Heights



Crown Heights CDNA Study Area Map

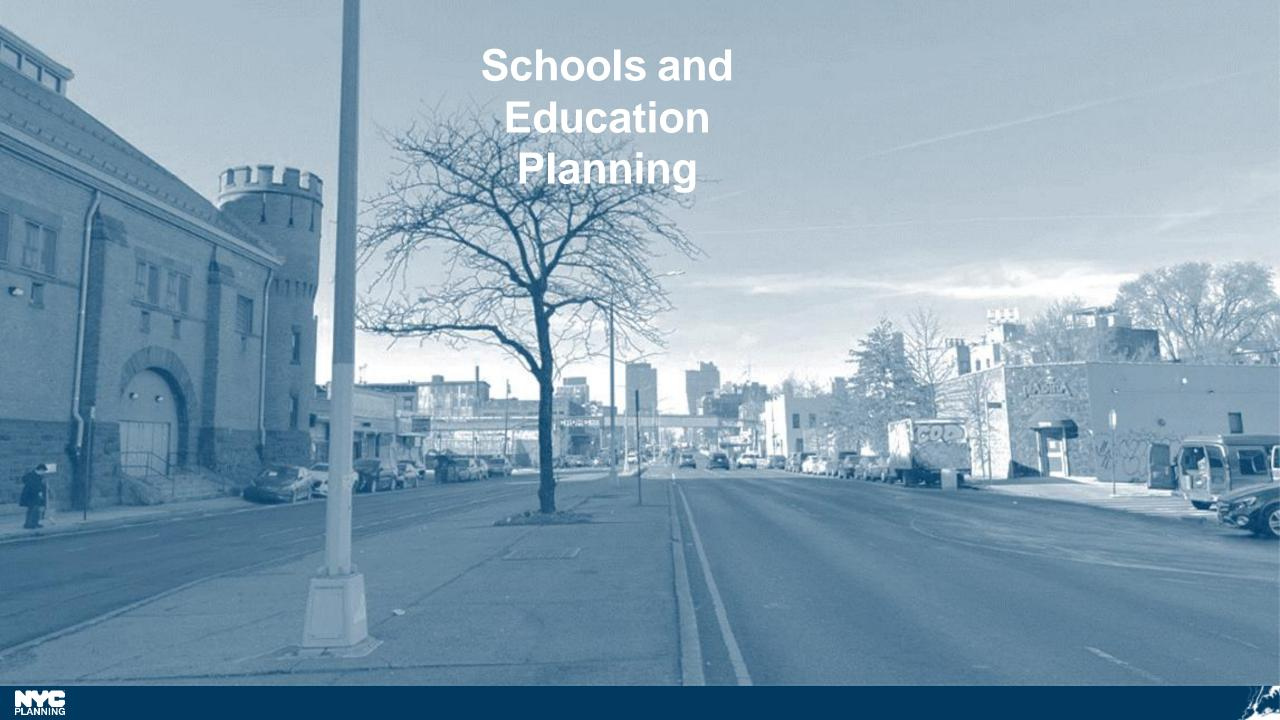




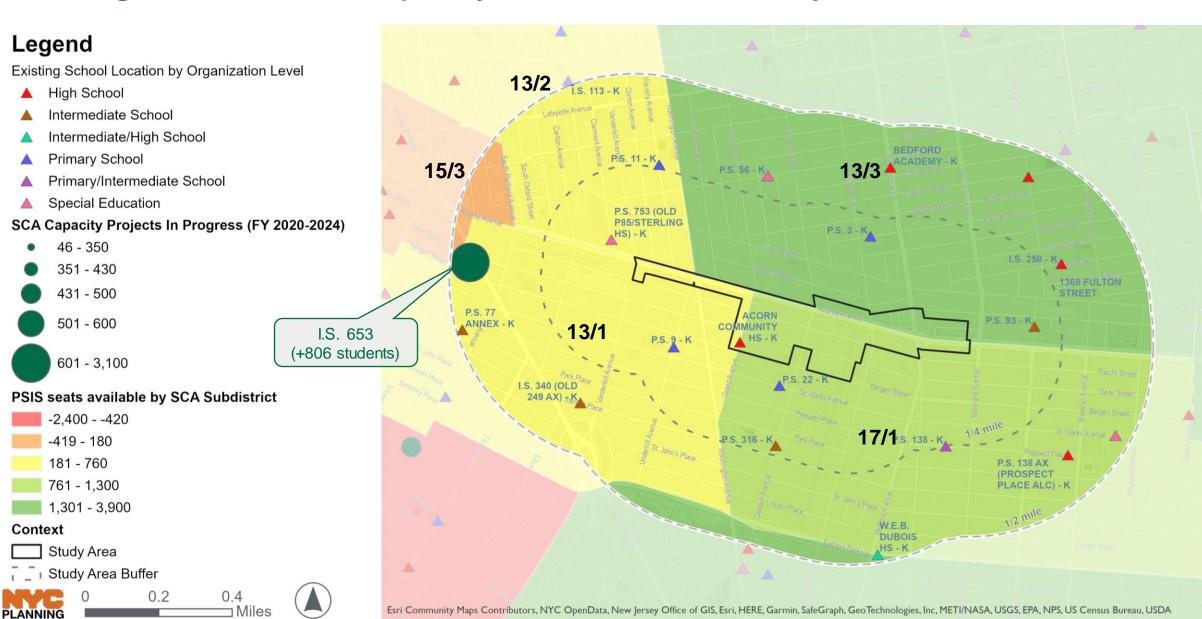
Top businesses on Atlantic	
Auto Repair Shops/Auto Parts Stores	19
Construction, Manufacturing, Warehousing, and Wholesale	5
Gas Stations	5
Hotels	5
Hardwares and Home Goods Stores	3
Professional Services	3
Self-Storage Facilities	3
Bodega/Deli/Convenience Stores	2
Check Cashing, Money Transfer Services & Pawn Shops	2
General Merchandise Stores	2

Vacancy Rate on Atlantic				
Occupied	79%			
Vacant	21%			





Existing Public School Capacity and Enrollment Analysis








Breakout Discussion Format

- Each breakout table will have one facilitator, and one notetaker
- We will discuss:
 - » Mapped feedback
 - » Key themes + Opportunity statements
- Table Materials (Please mark them up!)
 - » Project area map
 - » Example toolkits
 - » Key themes + opportunity statements

Working Group B Draft Key Themes



Small existing business support


Leverage government programs

Workforce development

Information campaigns

Quality education

Group Discussion



Opportunity Mapping Key Themes + Opportunity Statements

Y ZONIFICACIÓN NEXT STEPS





Planning Process Resources

- Visit the project website at <u>https://nyc.gov/AtlanticAvenue</u>
 for the latest updates
- Sign-up for email updates about the process and upcoming meetings on the website
- If you have questions or would like to submit written comments for consideration in the community planning process, please email AtlanticPlan@planning.nyc.gov

Atlantic Avenue Mixed Use Plan 42 Council Member Crystal Hudson NYC DCP **W**X**Y**

Community Resources

Council Member Hudson's Office can connect you with City and nonprofit resources if you are experiencing...

- Housing insecurity or tenant harassment
- Food insecurity
- Challenges accessing healthcare, mental health resources, or other City services

To be connected, please contact: <u>District35@council.nyc.gov</u> or 718-260-9191

Upcoming Public Workshop

Atlantic Avenue Mixed Use Plan next public workshop details:

Sunday, March 12 Afternoon, (Time to be confirmed, 2 - 5pm window)
In-person
Location TBA - in the area

Check the project website for the latest information: https://nyc.gov/AtlanticAvenue

Atlantic Avenue Mixed Use Plan 44 Council Member Crystal Hudson NYC DCP **W**X**Y**

