## M1 Hotel Text Amendment

Draft Final Scope of Work for an Environmental Impact Statement



New York City Department of City Planning CEQR No. 18DCP042Y ULURP No. N180349ZRY

PREPARED BY



VHB Engineering Surveying & Landscape Architecture PC One Penn Plaza Suite 715

New York, NY 10119 212.695.5858

April 23, 2018

i Final Scop of Work

### Introduction

As New York City's population and employment numbers hit record highs, competition for scarce buildable land is growing especially strong. Light manufacturing zoning districts (M1 zones) have emerged as areas of opportunity, presenting some of the city's last reservoirs of buildable land, and rules regulating land use and development in these districts have changed little since the city was comprehensively rezoned in 1961.

The City's 10-Point Industrial Action Plan, announced by Mayor de Blasio in November 2015, aims to support industrial job growth in Industrial Business Zones (IBZs), the city's most active manufacturing zones (NYC Office of the Mayor, 2015). The Plan's proposals included the creation of a new special permit for hotels, to preserve opportunities for industrial and manufacturing businesses in IBZs. However, comprehensive planning efforts are equally necessary to determine whether other M zones outside of IBZs, and particularly many M1 zones, may be better suited for the expansion of commercial and institutional uses, and in certain instances new housing development, to meet the needs of a growing city.

The Department of City Planning needs to ensure that sufficient opportunities to support industrial, commercial, residential and institutional growth remain, and believes it would be beneficial to revisit the zoning framework for M1 districts. In this context, the proliferation of hotels in M1 districts is seen as problematic. Hotels are currently permitted as-of-right in M1 districts, and hotel development in M1 districts has accelerated significantly since 2010. A combination of rapid growth in tourism in New York City ("NYC" or the "city") and the current zoning framework, which in M1 districts offers hotels a competitive advantage over most other permitted uses work well for hotels, have contributed to a significant increase in new hotel development in M1 districts, particularly in areas near transit. M1 districts require relatively little off-street parking for hotels-compared to other permitted as-of-right uses, and the height and setback regulations, which can limit building efficiency for other uses such as offices or warehouses, work well for the tall, slender hotels that have become more common in the city. Hotels also benefit from a business model that can maximize the value of permitted height and floor area ratios in M1 districts, giving such development an additional advantage over other uses permitted in M1 districts that are growing in the city, such as offices, warehouses, retail and ambulatory health care. Consequently, hotels have proven flexible enough to develop on more readily available smaller or constrained sites, <u>potentially</u> outbidding precluding other types of development that <u>may</u> rely on assemblages to create sites that support a development that complies with zoning requirements and provides a viable and marketable building.

Hotels may directly or indirectly detract from opportunities for other kinds of development, including industrial, residential, institutional, and other commercial uses, by occupying vacant or underdeveloped sites that <u>may be inappropriate because they create land use</u> <u>conflicts</u> could have been available to other uses better equipped to fulfill neighborhood development objectives and needs, or by driving the expansion of other tourism-oriented uses. Given the disparate characteristics of the city's M1 districts, the increasingly diminishing stock of buildable land in NYC and M districts' position as NYC's last land reservoirs, more careful thought about the trajectory of hotel development is appropriate.

Accordingly, the Department of City Planning proposes a zoning text amendment to establish a City Planning Commission special permit for new hotel development in M1 districts (<u>the "proposed action"</u>), which would allow for more balanced neighborhood growth, <u>prevent conflicts with facilitating the growth of</u> viable industrial businesses in core industrial areas, while <u>supporting the</u> encouraging growth of other kinds of commercial <u>uses</u>. and in limited instances residential, uses in other light manufacturing districts (the "Proposed Action").

The Department of City Planning has recognized that hotels in M1 districts have the potential to impair the growth and development of other uses, firstly by occupying sites that could be available to other uses better equipped to fulfill neighborhood development objectives, and secondly by changing neighborhood character. The Proposed Action to allow hotels in M1 districts only by special permit would allow for more balanced neighborhood growth, in some core industrial areas facilitating the growth of viable industry, while in other areas encouraging growth of other kinds of commercial uses

## **Required Approvals and Review Procedures**

The proposed Zoning Text Amendment encompasses a discretionary action that is subject to review under Section 200 of the City Charter, and the City Environmental Quality review (CEQR) process.

The Proposed Action is classified as Type I, as defined under 6 NYCRR 617.4 and 43 RCNY 6-15, subject to environmental review in accordance with CEQR guidelines. An Environmental Assessment Statement (EAS) was completed on September 25, 2017. A Positive Declaration, issued on September 25, 2017, established that the Proposed Action may have a significant adverse impact on the environment, thus warranting the preparation of an Environmental Impact Statement (EIS).

The CEQR scoping process is intended to focus the EIS on those issues that are most pertinent to the Proposed Action. The process allows other agencies and the public a voice in framing the scope of the EIS. The scoping document, which was published on September <u>25, 2017</u>, sets forth the analyses and methodologies that will be utilized to prepare the EIS. During the period for scoping, those interested in reviewing the Draft Scope of Work (Draft Scope) may do so and give their comments to the lead agency. The public, interested agencies, Community Boards, and elected officials <u>are were</u> invited to comment on the Draft Scope, either in writing or orally, at a public scoping meeting to be that was held on Thursday, October 26<sup>th</sup> at Spector Hall, 22 Reade Street, New York, New York 10007, starting at 2:00pm. Comments received during the Draft Scope's public hearing and written comments received until 5:00 pm on Monday, November 6<sup>th</sup>, 2017, <del>will be were</del> considered and <u>have been</u> incorporated as appropriate into the this Final Scope of Work (Final Scope) (see Appendix C, "Response to Comments"). The lead agency will oversee preparation of the Final Scope, and revises the extent or methodologies of the studies, as appropriate, in response to comments

made during scoping. The Draft EIS (DEIS) will be prepared in accordance with the Final Scope.

Once the lead agency is satisfied that the DEIS is complete, the document will be made available for public review and comment. A public hearing will be held on the DEIS in conjunction with the CPC hearing on the land use applications to afford all interested parties the opportunity to submit oral and written comments. The record will remain open for ten days after the public hearing to allow additional written comments on the DEIS. At the close of the public review period, a Final EIS (FEIS) will be prepared that will incorporate all substantive comments made on the DEIS, along with any revisions to the technical analysis necessary to respond to those comments. The FEIS will then be used by the decision makers to evaluate CEQR findings, which address project impacts and proposed mitigation measures, in deciding whether to approve the requested discretionary actions, with or without modifications.

# PURPOSE AND NEED

#### **Competition for Buildable Land**

#### **Accommodating Residential Demand**

The Mayor's Housing New York plan emphasized the need for additional housing to meet the demands of a growing population (NYC Office of the Mayor, 2014). Released in 2014, the plan sought to create or preserve 200,000 units of affordable housing through the development of several key policies and programs, including identifying opportunities for affordable housing in all five boroughs and the reformation of zoning, building and housing codes, and other regulations to lower costs and unlock development opportunities. To this end, the Department of City Planning's PLACES studies (Planning for Livability, Affordability, Community, Economic Opportunity and Sustainability) are designed to foster diverse, livable neighborhoods with mixed-income housing and supporting services by examining and addressing key land use and zoning issues in neighborhoods (DCP, 2017). Recommendations resulting from these studies respond principally to needs around affordable housing preservation and development, economic development, and investments in infrastructure and services. Two proposed adopted PLACES studies, the proposed Special Jerome Avenue District and the proposed East Harlem Rezoning, also include hotel special permit provisions. Other PLACES proposals, including LIC Core, Gowanus, Bay Street and Bushwick, are under review, including whether or not regulatory mechanisms affecting hotel development are warranted.

Growth, however, is constrained by a limited supply of developable land, and balancing the land use needs for housing and businesses is more difficult than ever before, as both jobs

and population are at record highs – outpacing early assumptions regarding the city's population capacity. In 1958, the Voorhees Walker Smith & Smith report that preceded the 1961 Zoning Resolution estimated a total maximum city population of 8,340,000 persons by 1975 and concluded "that the future land requirements of New York City will be determined less by overall growth than by internal re-distribution of existing people and jobs." (Voorhees Walker Smith & Smith, 1958, p.5). In fact, both the numbers of residents and jobs, and the locations where people live and work, have expanded significantly. As of July 2016, the U.S. Census Bureau has estimated New York City's population at over 8,500,000, and the city is expected to continue to grow – exceeding 9.16 million residents by 2050, according to New York Metropolitan Transportation Council (NYMTC) projections.1 Most of the city is residentially zoned and occupied by residences or active community facilities; thus, there is scarce usable residentially-zoned vacant land, and what land is available tends to come at a high cost and face development constraints.

Neighborhood rezonings have the potential to "unlock" additional development rights through increasing maximum allowable floor area or loosening bulk controls. Rezonings over the past decades, such as Astoria and in Greenpoint/Williamsburg, and areas included in the more recent PLACES studies (DCP, 2017), such as East New York and Jerome Avenue, aimed to create opportunities for additional residential growth where appropriate, and in some cases encompassed rezoning formerly M1 districts to facilitate new housing through these and other zoning mechanisms.

#### **Accommodating Commercial Demand**

A growing population generates an increased need for a wide range of commercial establishments and other businesses and services. These uses include critical retail outlets like grocery stores, drug stores and banks, service establishments including doctors' offices, medical facilities and day care facilities, other types of shops including clothing stores, book stores, coffee shops and restaurants, institutions such as schools, office buildings, recreational facilities such as gyms, nightclubs and music venues, and critical infrastructure components including gas stations, school bus parking, and auto repair shops.

NYC's employment base has also expanded and is expected to continue to grow. As highlighted in *New York Works*, Mayor De Blasio's 2017 plan for workforce expansion, the city's economy is thriving (NYC Office of the Mayor, 2017a). More than 300,000 jobs have been created since 2014, and unemployment is as low as 4 percent. These unprecedented employment increases have occurred through a more intensive use of existing office space and the creation of new space, but there continues to be demand for additional commercial square footage.

However, commercially-zoned land is limited in its ability to facilitate business growth, particularly regarding both Class A and Class B office space. Class A office space is concentrated in Manhattan's Central Business Districts but as early as 2001 with the "Group of 35" report<sup>2</sup>, it was recognized that few sites were available for development of Class A

<sup>&</sup>lt;sup>1</sup> New York Metropolitan Transportation Council 2050 SED Forecasts, <u>https://www.nymtc.org/DATA-AND-MODELING/SED-Forecasts/2050-Forecasts</u>

<sup>&</sup>lt;sup>2</sup> "Preparing for the Future: A Commercial Development Strategy for New York City," Group of 35 Final Report, June 2001

office space in areas where Class A office space traditionally existed. The Group of 35 report (2001) recommended rezoning Downtown Brooklyn, Long Island City in Queens, and Hudson Yards in Manhattan for future needed Class A office space, and the city subsequently rezoned all three areas. Downtown Brooklyn and Long Island City had unanticipated high levels of residential construction. Long Island City has seen new Class A office space but not as much as forecasted; only Hudson Yards has been successful as a growth area for Class A office space. In 2017, the city rezoned East Midtown to facilitate the creation of additional new Class A office space.

The supply of Class B office space, suitable for growing more price-sensitive sectors such as media and technology, is also limited. Regional C4 commercial districts are limited in their extent. Accordingly, businesses and institutions are increasingly looking to M zones, particularly those near public transit or highways. For example, the city rezoned Manhattanville in 2007 to facilitate the expansion of Columbia University and create more opportunities for operations associated with the university. Between 2008 and 2015, private sector employment in this area grew by nearly 29 percent, from 1,644 to 2,119 employees (Bureau of Labor Statistics, QCEW). Hutchinson Metro Center in the Bronx was repurposed from a former state institution into a commercial office and healthcare complex, and the city's 911 backup facility, on approximately 32 acres of property zoned M1. Between 2008 and 2015, private sector employment increased by 2,357 jobs, many of these in the health care and social assistance sector, as well as many office-based uses in the professional, scientific, and technical services sector (Bureau of Labor Statistics, QCEW). New office conversion markets have been emerging in manufacturing districts adjacent to residential neighborhoods with educated workforce populations, including in North Brooklyn, Fulton Ferry in DUMBO, and Long Island City.

#### **Accommodating Industrial Demand**

Over several decades, M zones have experienced an industrial decline, particularly reflected in a drop in employment in the manufacturing sector. But <u>recently</u>, as the city's population and employment have recently hit record highs, many M districts have emerged as important economic generators themselves. Since the year 2010, M districts outside Manhattan experienced an overall gain in firms and employees (DCP, 2016). As discussed later in this chapter, industrial growth has occurred since 2010 along with significantly larger growth in non-industrial employment, in the context of a healthy economy and an increase in population. The growing industrial sectors are tied to the local economy and not to national or global markets.

The City's 10-Point Industrial Action Plan, announced by Mayor de Blasio in November 2015, aims to support industrial job growth in Industrial Business Zones (IBZs), the city's most active manufacturing zones (Office of the Mayor, 2015). The Plan's proposals included the creation of a new special permit for tourist-hotels, to preserve opportunities for industrial and manufacturing businesses. Industrial businesses provide essential services such as building construction and maintenance; food and beverage distribution; bus, taxi and air transportation; freight management; and waste disposal and recycling services, which are generally considered to be incompatible with <u>other businesses or</u> housing and thus permitted only in the city's manufacturing districts. At the same time, a shifting economy

away from manufacturing towards "lighter" and less noxious industrial uses, and greater competition for developable space for uses directly serving nearby residents, are changing the development demands in the city's M districts – especially those closest to growing residential districts and thriving commercial corridors.

#### Limited Supply of Buildable Land

With the city's thriving employee and residential populations, competition for scarce buildable land is growing especially strong. NYC land area is zoned into residential, commercial, manufacturing and mixed-use districts. As shown in Table 1 below, Residence Districts are the most prevalent zoning districts in New York City, accounting for almost 60 percent of the city's buildable land, or lot area, which excludes impediments including streets and water. Residential districts do not permit new commercial or industrial uses, although some of these uses do exist as relics of pre-1961 (or more recent) zoning changes.

Zoning District and Land Use	Percent of Lot Area
Commercial (excl. Commercial Overlays)	4.34%
One & Two Family	1.95%
Multi-Family Walk-Up	2.49%
Multi-Family Elevator	5.14%
Mixed Residential & Commercial	14.39%
Commercial & Office	32.54%
Industrial & Manufacturing	2.61%
Transportation & Utility	5.14%
Public Facilities & Institutions	13.56%
Open Space & Outdoor Recreation	6.87%
Parking Facilities	5.19%
Vacant Land	9.36%
No data	0.77%

#### Table 1 Land Use Lot Area by Zoning District

Zoning District and Land Use	Percent of Lot Area
Manufacturing	13.66%
One & Two Family	1.03%
Multi-Family Walk-Up	0.58%
Multi-Family Elevator	0.33%
Mixed Residential & Commercial	0.85%
Commercial & Office	7.09%
Industrial & Manufacturing	20.49%
Transportation & Utility	44.65%
Public Facilities & Institutions	2.51%
Open Space & Outdoor Recreation	1.31%
Parking Facilities	4.72%
Vacant Land	13.56%
No data	2.88%
Mixed Use (MX)	0.35%
One & Two Family	4.52%
Multi-Family Walk-Up	7.81%
Multi-Family Elevator	10.74%
Mixed Residential & Commercial	16.34%
Commercial & Office	11.74%
Industrial & Manufacturing	21.58%
Transportation & Utility	4.51%
Public Facilities & Institutions	5.92%
Open Space & Outdoor Recreation	0.10%
Parking Facilities	7.77%
Vacant Land	7.07%
No data	1.89%

Zoning District and Land Use	Percent of Lot Area
Residential	57.85%
One & Two Family	46.68%
Multi-Family Walk-Up	12.05%
Multi-Family Elevator	8.49%
Mixed Residential & Commercial	4.24%
Commercial & Office	2.70%
Industrial & Manufacturing	0.51%
Transportation & Utility	1.57%
Public Facilities & Institutions	10.00%
Open Space & Outdoor Recreation	5.53%
Parking Facilities	0.97%
Vacant Land	6.95%
No data	0.32%
Other (Park, BPC, etc)	23.79%
Grand Total SOURCE: DCP PLUTO 16v2	100.00%

New York City's housing needs are substantial, as outlined in the Administration's housing plan (NYC Office of the Mayor, 2014), and there is an unwillingness to risk displacement of existing housing or residents to accommodate growing demand for other uses.

The city's Commercial districts today permit a wide range of uses, including residences and community facilities. However, commercially-zoned land represents only 4 percent of the city's lot area. Moreover, Commercial districts are increasingly densely developed: only 43 percent of lot area in Commercial districts is built to less than 0.5 FAR, as compared to 75 percent in manufacturing districts, according to an analysis of PLUTO data. This indicates that there may be less available opportunity in Commercial districts to accommodate the demand for new business development, generated by the needs of a growing population. Accordingly, manufacturing districts, representing almost 14 percent of the city's lot area (see Table 1), have emerged as areas of opportunity, presenting some of the city's last reservoirs of buildable land.

The Zoning Resolution defines three types of manufacturing districts. These are distinguished, principally, by the intensity (or performance standards) of allowable industrial activities permitted, and by the range of non-industrial activities permitted. The three district categories are:

M1 – Light Manufacturing Districts. M1 districts are designated for areas with light industries, a wide range of manufacturing, other industrial, commercial and community facility uses. With relatively high performance standards for their allowed industrial activities, M1 districts in some cases act as transition areas between residential areas and heavier manufacturing uses. M1 districts currently permit hotel development as-of-right.

- M2 Medium Manufacturing Districts. While generally regulated similarly to M3 districts, M2 districts have higher performance standards than M3 districts in some cases. Although not widely mapped, M2 districts are usually found in or near waterfront areas. These districts do not permit new hotels.
- M3 Heavy Manufacturing Districts. Designed to accommodate essential heavy manufacturing uses and facilities, such as power plants and foundries, which generate high amounts of noise, traffic and pollutants. Open industrial uses such as recycling facilities are usually found in M3 districts. These districts do not permit new hotels.

Manufacturing districts today represent the largest expanse of total land area with development opportunities for a wide array of commercial and industrial uses. M1 districts specifically are mapped across nearly 9 percent of the city (including streets, and including John F. Kennedy and LaGuardia airports). Excluding airport areas, M1 districts are mapped across 6 percent of the city.

#### Light Manufacturing Districts as NYC's Areas of Opportunity

M1 districts are broken into a number of individual districts that denote floor area ratio (FAR) and parking requirements based on the accompanying numerical suffix. Lots zoned M1-1 make up about one half of all lots with M1 zoning in the city. M1-1 Districts are widely mapped in all boroughs except for Manhattan, in areas with one-story industrial buildings, such as the Flatlands section of Brooklyn. These districts have a maximum Floor Area Ratio (FAR) of 1.0.

M1-2 and M1-4 Districts represent areas where two- to four-story industrial buildings predominate. M1-4 Districts are generally found close to transit, such as in East New York in Brooklyn, while M1-2 Districts are found farther from transit, such as in Hunt's Point in the Bronx. Similarly, M1-3 and M1-5 designations denote denser industrial areas with varied access to transit. M1-5 Districts are mainly found along the western edge of Manhattan, while M1-3 Districts are found in the other boroughs, such as Ravenswood in Queens. M1-6 Districts, which permit FARs of 10.0, are mainly found in central areas of Manhattan where multi-story manufacturing buildings originally developed.

Although more than one-quarter of the city's M1-zoned tax lots are in the Manhattan Central Business District, most of the M1-zoned tax lot area is in the other boroughs, as shown in Figure 1 below. Other M1 areas include the "Inner Ring" – a collection of transit-rich neighborhoods in Upper Manhattan, the Bronx, Western Queens and Brooklyn.



#### **Historical Context**

"Unrestricted Zones" were the precursors in the 1916 Zoning Resolution to present-day M zones. They permitted all uses and evolved to contain a mix of commercial and industrial uses, often with worker housing. In 1961, Manufacturing zones were established and codified today's separation of uses. The city largely mapped M1, M2 and M3 zones over existing Unrestricted Zones, designating the most noxious uses and the areas farthest from residences as M2 and M3 zones. M1 districts had a greater mix of uses and often buffered residence districts from M2 and M3 areas. All three M zones continued to allow a broad range of commercial uses.

As manufacturing declined drastically in the city and as other sectors of the economy grew, advocates for industry sought use restrictions as a means of keeping land costs affordable for industrial businesses. To that end, zoning was amended in 1974, placing size limitations and special permit requirements on certain retail and community facility uses in M zones. Other amendments, however, have responded to different economic and cultural forces, including the restoration of houses of worship as an as-of-right use in M1 districts in 2005, and the allowance of full-line grocery stores of up to 30,000 sq. ft. as-of-right in designated areas with poor access to food stores in 2009.

The creation of Mixed-Use districts, including Northside, Franklin Street, and Coney Island in Brooklyn, Hunter's Point in Queens, and Manhattan's Soho/Noho in the 1970s, Loft Zoning in 1981, M1-D districts in 1989, and the Special Lower Manhattan Mixed Use District (now Tribeca) in 1998, allowed for the coexistence of light industrial and residential uses within the same building. Elsewhere, neighborhood rezonings have replaced M districts with residential or commercial districts, enabling the expansion of housing and office development across the city.

However, little has changed about the way Manufacturing districts themselves are governed with respect to their underlying use, bulk, parking and loading regulations since the designation of M1, M2 and M3 districts in 1961. In addition to the zoning amendments discussed above, an important modification to the city's approach to industrial areas has been the designation of Industrial Business Zones (IBZs). Established in 2006, IBZs function as key industrial areas that accommodate and encourage a range of industrial jobs and activities, as well as other permitted business uses, and the IBZ boundaries define eligibility for certain tax incentives (NYC Office of the Mayor, 2005). Industrial and manufacturing businesses in IBZs are served by City-selected nonprofit organizations and may be eligible for tax incentives, financing tools, and workforce development programs. While, up to this point, no specific land use regulations have been tied to IBZs, the Bloomberg and de Blasio administrations committed to not rezoning these areas to permit residential use.

In November 2015, Mayor de Blasio announced a 10-point Industrial Action Plan (NYC Office of the Mayor, 2015), which aims to strengthen core industrial areas, invest in industrial and manufacturing businesses, and advance industrial-sector training and workforce development opportunities for New Yorkers. The Plan's proposals included zoning changes, infrastructure investments, loans and grants for mission-driven developers, and the establishment of an Advanced Manufacturing Center. The Plan also included the creation of a new special permit for hotels, to preserve opportunities for industrial and manufacturing

businesses. However, as work on the hotel special permit for Industrial Business Zones progressed, it became evident that a regulatory mechanism regarding hotel development was needed also in other, more mixed M zones outside of IBZs. In addition, as a consequence of the Industrial Action Plan, the Department of City Planning has proposed a Zoning Text Amendment to regulate the development of self-storage facilities in IBZs. This Text Amendment began the public review process in May 2017.

#### Uses and employment in M1 districts

As of 2014, the city's M districts supported an estimated 314,000 jobs in 17,000 firms (DCP, 2016). A substantial share of these jobs are in non-industrial sectors like food services, healthcare and retail. While M districts experienced an overall gain in firms and employment since the year 2000, non-industrial jobs grew consistently and at a higher rate than industrial employment (DCP, 2016). The three fastest growing sectors in M districts between 2010 and 2015, include professional, scientific, and technical services; accommodation and food services; and information, none of which represent industrial-sector jobs.

More recent employment trends in M1 districts, most notably in North Brooklyn and Long Island City, point to the development of office-based sectors<sup>3</sup> (Bureau of Labor Statistic, QCEW). These include traditional office users such as financial services, legal services, real estate, as well as other high-growth sectors that depend heavily on human capital and creativity, including technology, advertising, media, and information, often referred to with the acronym TAMI.<sup>4</sup> As is the case in many areas of Brooklyn and Queens, many companies in the TAMI sectors have chosen to locate in converted industrial buildings. This includes many mid-stage companies seeking affordable spaces, short-term leases, and floorplates that provide physical flexibility as the company matures.

Within M districts, employment in office-based firms increased by 17,000 jobs between 2010 and 2015, a 13 percent increase<sup>5</sup> (Bureau of Labor Statistics, QCEW). Jobs in companies within the TAMI sectors increased by approximately 16,000 during this same period, a 46 percent increase (Bureau of Labor Statistics, QCEW). These trends suggest that office-based jobs comprise a significant amount of employment growth in M districts citywide, and in particular, employment in the TAMI sectors is expanding rapidly. Office space trends also include increasing demand for co-working spaces for small startups and self-employed entrepreneurs.

Industrial employment<sup>6</sup> is still relevant, however, especially in IBZs. The distribution and density of industrial jobs varies across the city, with a greater share of industrial sector employment found in IBZs: over 68 percent of private sector jobs in IBZs and 46 percent in M districts beyond IBZs are industrial (DCP, 2016). This difference is mainly a consequence of how the IBZ boundaries were drawn; IBZs were created to encompass core industrial areas in New York City (NYC Office of the Mayor, 2005). The industrial sectors experiencing the greatest growth since 2010 include Specialty Trade Contractors, as mentioned, and Grocery

<sup>&</sup>lt;sup>3</sup> See Appendix for detailed definition of office-based sector.

<sup>&</sup>lt;sup>4</sup> See Appendix for detailed definition of TAMI sector.

<sup>&</sup>lt;sup>5</sup> See Appendix for detailed definition of office-based sector.

<sup>&</sup>lt;sup>6</sup> See Appendix for detailed definition of industrial sector.

and Related Product Merchant Wholesalers, which together amount to 26 percent of all industrial employment in IBZs.

Comparing 2008, the last peak in the economic cycle, with 2014 data from DCP's Employment in New York City's Manufacturing Districts report, most IBZs gained both industrial and non-industrial employment. Since 2008, industrial employment has grown the most in the Long Island City, JFK (excluding airport property) and Zerega IBZs, all gaining over 1,200 industrial employees (see Figure 2 for geographical reference). Meanwhile, industrial jobs declined substantially in the Flatlands/Fairfield IBZ (-1,440), and to a much lesser extent in the Jamaica, Ridgewood IBZs and the Southwest shore of Staten Island (Rossville IBZ). Non-industrial employment grew most in the Long Island City IBZ (+5,467), followed by Southwest Brooklyn, Zerega, and JFK (excluding airport property). A few IBZs lost non-industrial employment between 2008 and 2014; however, the job losses are quite moderate and do not exceed 250 jobs in any IBZ.

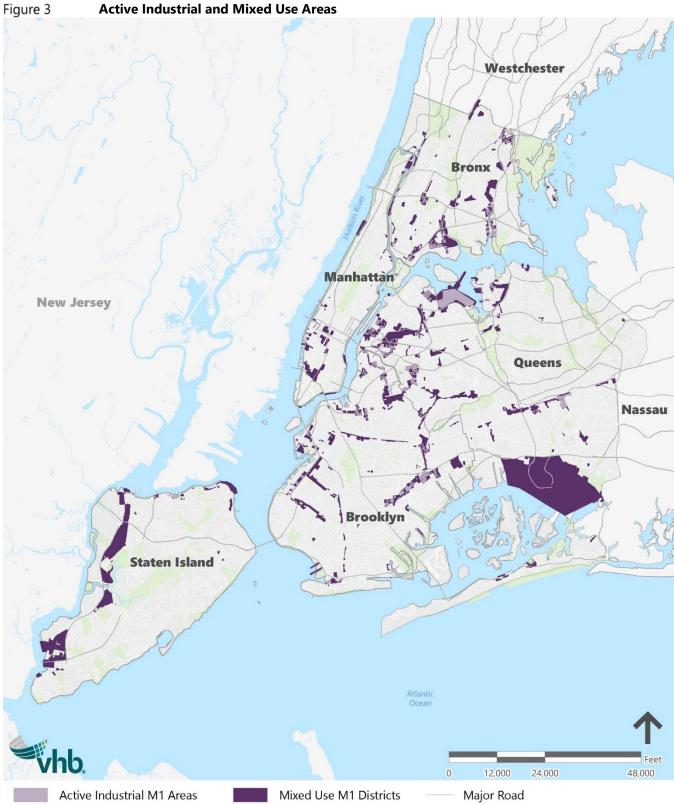




#### **M1 Districts: Areas with Varied Characteristics**

As shown by the designation of Industrial Business Zones, the density of industrial uses in Manufacturing districts varies by location. While most of the city's M districts retain some industrial activity, these districts are increasingly diverse in the types of businesses and

development occurring. For the purposes of this study, the city's M1 districts have been defined as either active industrial or mixed-use areas (see Figure 3).



These active industrial areas generally:

- have a high concentration of industrial employment, with more than 75 percent of block-level employment in industrial sectors;
- > have limited pre-existing residential development;
- > are comprised primarily of one- and two-story modern industrial buildings;
- > are proximate to highways; and
- > have a large number of properties appropriate for siting land- and truck-intensive industry.

Approximately 43 percent of the city's M1 districts, excluding airports, may be considered "active" industrial areas. DCP considers these areas as prime locations for the expansion of industrial uses. The remaining 57 percent of M1 districts, excluding airports, are typically more mixed-use in character. To a certain extent, the relatively mixed-use character of these areas is due to the historic roots of M districts: many were mapped in what were previously called "Unrestricted Zones" (as explained in Section C1), while others, especially in Manhattan, were business districts before being mapped for industrial uses and still retain many non-industrial activities. However, many other factors result in those Light Manufacturing districts often being desirable to other permitted, non-industrial uses. These include:

- > smaller lot sizes;
- > proximity to a non-industrial labor force;
- > adjacency to active commercial or residential uses;
- > development costs;
- > access to transit;
- > the presence of multistory buildings that can be converted to other uses; and
- > availability of development sites.

A qualitative assessment of NYC's M1 districts, completed by DCP, resulted in an even wider differentiation between the various M1 areas, ranging from active industrial areas as described above, to a variety of mixed-use areas, to neighborhoods with a commercial or even partially residential orientation.

#### **Areas of Opportunity**

As the character of the city's M1 districts vary, so, too, do development pressures. Manufacturing districts represent some of the last areas of the city with undeveloped or underbuilt land, with over 13 percent of total lot area zoned for manufacturing classified as vacant (as compared to approximately 7 percent for all other zoned land). These districts also tend to be relatively underbuilt when compared to the city's residential and commercial districts. An analysis of PLUTO data shows that 75 percent of lots in M1 districts are built to less than 0.5 FAR, regardless of their total permitted FAR. Many of these underbuilt lots are proximate to a subway station; 13 percent of total M1 lot area built to less than 0.5 FAR (excluding airports) is within one-quarter mile of a subway station. As the city and national economy shifted away from traditional manufacturing towards a more service-oriented economy, the demands on land in M zones changed, and recent development trends reflect these changes. However, since the designation of M1, M2 and M3 districts in 1961, little has changed about the way manufacturing districts themselves are governed with respect to their underlying use, bulk, parking and loading regulations.

The City must ensure that adequate building opportunities exist for commercial and industrial sectors, and others experiencing more modest growth, while also acknowledging the strength of non-industrial sectors and the desire for these businesses to locate proximate to workers and residents. In conjunction with the strengthening of the city's highest-performing industrial centers, comprehensive and in-depth planning efforts are required to determine whether some manufacturing zones may be better suited for the expansion of commercial uses or, in certain instances, housing development, which could only occur by rezoning.

As described in New York Works, the Administration's June 2017 plan to grow jobs in the city (NYC Office of the Mayor, 2017), certain outdated zoning regulations must be addressed to relieve unnecessary barriers to new commercial development or to allow for the expansion of existing businesses in manufacturing districts and elsewhere. Along with taking a closer look at M1-zoned areas, the Department has identified the need to:

- clarify and modernize use categories in certain districts to allow more flexible siting options for growing and evolving sectors;
- > create new mid-density (2-5 FAR) zoning districts that accommodate loft-like nonresidential buildings but do not allow housing;
- > modify height and set back rules to better accommodate new buildings;
- > reduce parking requirements for employment-generating business uses in certain districts; and
- > update loading requirements, so new buildings can accommodate modern trucks and existing buildings can more easily expand.

The Department of City Planning believes it is necessary to reevaluate the existing zoning framework for M1 districts to ensure that sufficient opportunities to support commercial, residential, industrial and institutional growth remain. In this context, the proliferation of hotels in M1 districts is seen as problematic. Hotels may directly or indirectly detract from opportunities for other kinds of development, including industrial, residential, institutional, and other commercial uses, by occupying vacant or underdeveloped sites that could have been available to other uses better equipped to fulfill neighborhood development objectives and needs, or by driving the expansion of other tourism-oriented uses. Given the disparate characteristics of the city's M1 districts, the increasingly diminishing stock of buildable land in NYC and M districts' position as NYC's last land reservoirs, more careful thought about the trajectory of hotel development is appropriate.

#### **Hotel Development in M1 districts**

#### **Growth of Tourism**

The New York City Department of City Planning (DCP) engaged a socioeconomics consultant team to produce a market analysis of the City's hotel conditions in both the past, current, and future context. This report is generally referred to as the Consultant Report, and most of the DCP's insights into the hotel and tourism industry in New York City stem from it. The report has been posted on the DCP's website, on the project page for the Proposed Action.

Alongside an increase in residential and commercial development, historically low crime rates and investments in cultural and recreational amenities, the number of tourists visiting New York City is at an all-time high. An unprecedented 60.7 million tourists spent time in New York City in 2016 (NYC & Co, 2017), representing a 30 percent increase over 2007. With this rise in tourism comes an increase in the number of hotel rooms to meet the demand.

While Manhattan's position as a global business and cultural center makes it one of the largest and most dynamic hotel markets in the world, the hotel markets of Brooklyn, Queens, and to some extent the Bronx and Staten Island are characterized by spillover demand, proximity to Manhattan, access to public transportation, lower room rates, and proximity to other specialized demand drivers (including airports<u>major transport hubs and institutions, a growing residential population, vibrant retail sectors</u> and business centers).

Over the past decade and especially since the end of the recession in 2010, the New York City hotel market has been in the midst of a substantial growth in supply. Between 2010 and 2017, over 32,400 new hotel rooms have been delivered through 200 new hotel properties. This represents an increase in 32 percent in the number of hotel rooms in New York City, with another 24,200 rooms in 170 hotels under construction as of June 2017. While the majority of these new hotel rooms are in Manhattan, the recent supply growth has also been characterized by a very significant increase in hotel development outside of Manhattan. Since 2010, there has also been rapid increase in hotels in M1 districts, particularly in areas near transit. Citywide, 13 percent of existing hotel rooms are in M1 districts, whereas 30 percent of hotel rooms in the pipeline are slated to be developed in M1 districts.

#### Hotels in M1 Zones – A Competitive Advantage

Light manufacturing districts have been instrumental in facilitating the expansion of hotels across New York City. Today, hotels represent one of the most competitive uses allowed in M1 districts and are thus flourishing in several of the city's M1-zoned areas – sometimes at the expense of other needed uses, or to the extent of generating conflicts with surrounding industrial uses.

Hotels may be developing in M1 districts because they are one of the uses that provide developers with the highest rate of return. Hotels compete with office, retail, mini-storage, ambulatory care, entertainment, industrial and several other use types for developable land. However, developers are typically unwilling to undertake these non-hotel developments due to several reasons, including high cost of construction, higher risk, and low demand for nonhotel uses. For example, developers are typically hesitant to take on office projects without an anchor tenant and may be required to contribute greater equity due to the perceived higher risk of this development program. In addition, many uses are not able to take advantage of permitted development rights, and as such, hotels are one of the highest – return uses for M1 sites. This is particularly true because parking requirements for hotels are generous relative to other uses and smaller sites developed as hotels can take advantage of bulk requirements and other favorable land use regulations.

Hotels have been a permitted as-of-right use in M1 districts since manufacturing districts were established in 1961. Moreover, hotels were initially also permitted in M2 and M3 districts. But in 1974, a zoning text amendment revised use regulations in M districts and eliminated certain non-manufacturing uses (such as hotels) and allowed others by special permit only, intending to protect manufacturing districts and ensuring that non-industrial establishments wouldn't impair the essential character or the future use of or development of the area (CPC report: CP 22683).

While hotels are also permitted in most commercial districts, several factors relating to the M1 zoning regulations result in advantages toward hotel development:

- 1. There are few uses allowed in M1 districts that are able to use the entirety of their permitted FAR on small lots; most industrial uses can be accommodated by zoning but cannot achieve their full FAR except on extremely large lots. M1 districts allow for tower development, but tall, slender buildings do not provide efficient layouts for most industrial and many commercial or institutional uses. However, unlike traditional manufacturing and industrial uses, hotels may operate successfully with very small footprints often on lots as small as 5000 sq. ft—because zoning allows for them to build tall, slender buildings. These lots are too small even for most new full-amenity commercial office buildings, which, On the other hand, based on a review of recent building applications, other uses often seek larger footprints of at least 10,000 sq. ft. and thus usually require assemblages of multiple sites to be feasible. The smaller footprint works well for hotels despite setback or yard requirement, and the ability of hotels to develop on smaller infill sites has enabled them to maximize the value of their floor area relative to other as-of-right uses.
- 2. <u>Although not intended, low parking and loading requirements for hotels relative to other uses provides another advantage for hotels. Where a factory in an M1-1 district would require 1 parking space for every 1,000 square feet or 3 employees, whichever is greater, and a supermarket in an M1-1 district would require one parking space per 200 sq. ft. of store area, a hotel only requires 1 space per 8 rooms. With a conservative average hotel room size of 300 square feet, this amounts to a much lower parking ratio per buildable floor area about 1 space per 2,400 square feet even before accounting for hotel common areas for which there is no parking requirement.</u>

The analysis below (see 0, 0, and Figure 4) illustrates the issues outlined how hotels are uniquely suited to the M1 zoning envelope, modeling <u>a three</u> development scenarios for a prototypical 5,000 square foot site (50' x 100') zoned M1-3, with a maximum allowable FAR of 5.0:

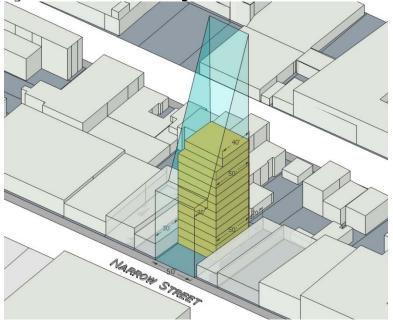
#### Figure 4 Modeled As-of-Right Warehouse

In the example shown in 0, an as-of-right warehouse is modeled. Despite the 5.0 FAR and 25,000 square feet of zoning floor area permitted, the parking requirements of 1 space per 2,000 square feet or 1 space per 3 employees limit likely development to two stories, or 4,892 square feet of warehouse space. Three parking spaces are provided in the rear of the building. A building footprint of 2,446 square feet is adequate for this type of use.

In the example shown on 0, an as-of-right office is modeled. Almost 83 parking spaces would be required in order for this use to build to its full permitted FAR, making such development very unlikely given the high cost of providing structured parking or the cost to acquire land for open parking. Instead, the model below shows a more reasonable scenario for office development; the office is built to 2 stories with a total of 4,378 square feet (0.9 FAR) and is able to waive out of its parking requirement because fewer than 15 spaces is required.

#### Figure 5 Modeled As-of-Right Office

In the example shown on Figure 4, an as-of-right hotel is modeled. Hotels, which can operate more efficiently with smaller footprints than can offices or warehouses, are better able to take advantage of the sky exposure plane governing these districts, and the hotel below maximizes the allowable 5.0 FAR under a usable floorplate and setback to provide parking within the front yard. The parking requirements for a hotel is 1 space per 8 guest rooms; in this case, 11 spaces would be required, but the hotel is able to fit 13 spaces in the front yard. The resulting hotel development scenario, though permitted as-of-right by the underlying zoning district, is out-of-context with the surrounding development in most M1 districts.





#### **Hotel Development Trends In M1 Districts**

Over the past ten years in New York City, there has been a marked trend of increased hotel development in M1 districts, as illustrated in Table 2 and Table 3. This is particularly true in the boroughs other than Manhattan, where 37 percent of the hotel rooms that have come online have been located in M1 districts. A much larger portion of new hotel development in Manhattan has been developed in light manufacturing districts than in previous years as well.

	M1	Other
Citywide	13%	87%
Manhattan	9%	91%
Other boroughs Source: STR, 2017	31%	69%

#### Table 2 Percentage of Hotel Rooms by Zoning District, All Inventory 2017

Table 3	Percentage of Hotel Rooms by Zoning District, All Inventory 2017 Inventory
	Built 2008-2017

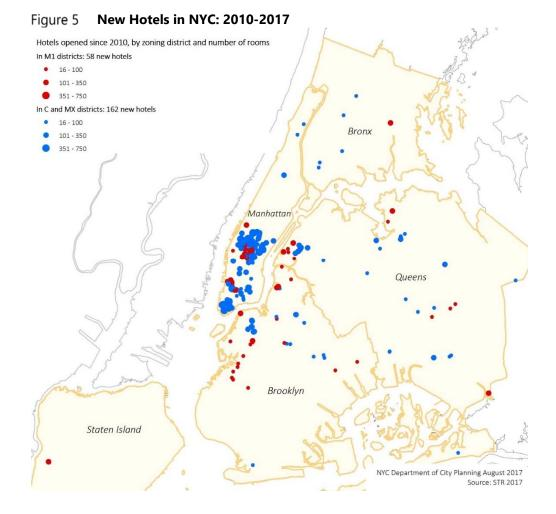
	M1	Other	
Citywide	24%	76%	
Manhattan	20%	80%	
Other boroughs	37%	63%	

Source: STR, 2017

Since the end of the recession in 2010, nearly one quarter of all new hotel rooms citywide have been developed in M1 zones (see Figure 5). In total, about 154 hotels operate in M1 districts today, with a total of 15,100 rooms.

Hotel clustering in M1 districts in boroughs other than Manhattan is noteworthy. Over 75 percent of the hotel rooms built in M1 districts outside Manhattan in the past ten years are located in just four clusters, excluding JFK Airport. These M1 hotel clusters are 1) Long Island City (Queens), 2) Jamaica (Queens), 3) North Brooklyn and 4) Gowanus (Brooklyn). While it is true that zoning in these areas facilitates the development of hotels, through lower parking requirements and height and setback regulations suited to hotels, developers are choosing to locate in these submarkets for multiple reasons, including their proximity to transportation, business centers and access to Manhattan.

Many of the largest new clusters of hotels in neighborhoods outside of Manhattan, such as Long Island City, Jamaica, Flushing, Gowanus, and Sunset Park, are within M1 or mixed-use zoning districts. Downtown Brooklyn, another significant hotel submarket outside Manhattan, does not include M1 zones, but the M1 corridors extending from Downtown, along Atlantic Avenue and 4th Avenue, have developed noteworthy clusters of hotel development, as depicted in Figure 5. On Staten Island, all three hotels built since 2010 have been built in M1 zones in the borough's West Shore neighborhood.



#### **Conflicts Posed by Hotel Development**

As discussed above, given that DCP needs to ensure that sufficient opportunities to support industrial, commercial, residential and institutional growth remain, and believes it would be beneficial to revisit the zoning framework for M1 districts, the proliferation of hotels in M1 districts is seen as problematic. Hotels in M1 districts have the potential to impede the growth and development of other uses, firstly by occupying sites that could be otherwise developed to better achieve neighborhood development goals and objectives, and secondly by changing neighborhood character. While hotels in and of themselves are not likely to conflict with nearby residential or worker populations, t-<u>T</u>he clustering of hotels in light manufacturing districts adjacent to residential and commercial districts may be problematic if, for example, they shift the local economy towards other businesses that cater to tourists and business travelers rather than local residential and workforce needs. In M1 districts that are designated as IBZs, there may be a greater potential for land use conflicts between the more active industrial uses that are common in IBZs and visitors and employees of hotels.

The Proposed Action would require specific site considerations for hotel development in M1 districts and allow for the consideration of appropriateness of hotel development in IBZs and other active industrial areas. The development of hotels in both active and mixed-use

industrial neighborhoods is often controversial because hotels are seen as interruptions to the purpose-built aesthetic of many industrial uses or in conflict with the urban design principles governing other types of development. The Department of City Planning completed a brief urban design analysis of three hotels that are generally representative of the types of hotels being developed in M1 districts. Some of the conclusions of the urban design analysis are as follows:

- > Unaligned street wall negatively impacts the pedestrian street experience.
- > Proximity to active industrial businesses and truck traffic creates unsafe pedestrian crossings and vehicular conflicts.
- > Hotel frontage parking and setback creates unsafe situations for pedestrians.
- > Non-transparent ground floor creates unpleasant contextualization streetscape with neighborhood, particularly in the more mixed-use areas.

Moreover, the Proposed Action would facilitate the discussion of permitted and desirable uses in active, more mixed-use M1 districts across the city, where the city may want to direct growth towards other growing employment sectors such as healthcare or retail or, in limited instances, housing.

#### **Hotels in Active Industrial Areas**

About one dozen hotels are located in areas classified as "active" industrial areas – IBZs and other industrial areas where at least 75 percent of jobs at the block-level are in industrial sectors, as shown in Figure 2. In these areas, hotels and active industrial uses are potentially incompatible. The development of hotels and the visitors they draw are often inappropriate at sites adjacent to heavy truck use and industrial loading activities. Industrial businesses generate, to varying degrees, noise, truck traffic, pollution and other irritants. These potentially conflict with hotels and their guests. Hotels produce increased foot and automobile traffic and nuisance-generated complaints, which have the potential to harm the activity and productiveness of industrial and manufacturing businesses.

The images below demonstrate the potential for conflicts surrounding a hotel in an actively industrial M1 district in the Long Island City IBZ (see Figure 6). This hotel is physically out of context with the surrounding neighborhood, since it is able to take advantage of bulk regulations that work for a hotel but are unlikely to produce floorplates suitable for most other non-industrial uses, like offices. The hotel is set among auto repair shops and other single story industrial uses that may present conflicts for visitors unfamiliar with the area.




Figure 6 Hotel in Active Industrial Area (LIC)

Source: ©2017 cyclomedia.com

Another example (see Figure 7 and Figure 8), a hotel at 833 820 39<sup>th</sup> Street in Brooklyn, illustrates potential conflicts between hotels and adjacent industrial uses. Heavy truck activity, sidewalk loading and storage, and open industrial uses create hazardous pedestrian conditions and present safety concerns – particularly for non-residents who may be unprepared for or unaware of the mix of uses to be expected nearby.




Figure 7 Figure 1: Hotel in Active Industrial Area (South Brooklyn)

Source: ©2017 cyclomedia.com



Figure 8 Hotel in Active Industrial Area (South Brooklyn)

Source: ©2017 cyclomedia.com

Site-specific concerns vary by location in industrial areas. The Proposed Action to allow hotels only by special permit in M1 districts would ensure that unique conditions associated with individual sites adjacent to or near active industrial uses are considered with each development.

#### Hotels in Mixed-Use M1 districts

Most hotels in M1 districts are located in more mixed-use M1 districts, with moderate or even no industrial activity. These districts often have active non-industrial uses, including retail, office, and residential uses. The proliferation of hotels, and the visitors they draw, may not present the same direct <u>land use</u> conflicts with the surrounding neighborhood as do hotels in active industrial areas, but their development may be at the expense of other uses that could better serve the surrounding community.

Many of the hotels in mixed-use industrial areas are located in Manhattan or other areas with a predominantly commercial character, despite their industrial zoning, as illustrated by the example of 80 Wythe in 0, below. These areas may be better suited for local services, offices, health care, education, as well as and residences. In these neighborhoods, which are often dense, pedestrian-oriented areas that lack the lower-scale industrial feel of most M1 districts, clusters of hotels may also result in conflicts with pedestrians pedestrian and vehicular traffic and conflict with neighborhood character.

#### Figure 11 Hotel in Mixed-Use and Emerging Commercial Area

#### Source: ©2017 cyclomedia.com

The remaining mixed-use M1 areas are typically found in Brooklyn, Queens and the Bronx, in neighborhoods that have evolved to meet the growing retail, office, and entertainment needs of the adjacent residential districts.

In these areas, the Proposed Action would facilitate a discussion around broader community needs and may result in a hotel design that includes elements that are more in context with the surrounding neighborhoods. In some cases, comprehensive study of certain neighborhoods may identify specific barriers to the development of other permitted and

necessary uses, such as office, retail or housing. In certain M1 districts in Brooklyn and Queens, there is increased activity in the office market; however, sites need to be available and zoning regulations aligned to support office development. Modifying zoning regulations to support office development, for example, may unlock the potential for existing sites to meet the needs of a growing commercial sector. Absent modifications, hotel development in these areas may result in a concentration of tourism-related uses in neighborhoods that could support a broader mix of uses, depriving the surrounding area of the diversity of business uses that may better serve the community.

Under the Proposed Action, the city and community would have an opportunity to determine whether a hotel makes the most sense at a particular location, or whether the underlying M1 zoning should be reconsidered to allow for additional types of development. Given the growing population and workforce in the vicinity, and the development of at least several recent hotels in the surrounding M1 districts, site-specific review would allow for more careful consideration of desirable uses on the limited development sites that remain. There is a need for diverse business uses in the neighborhood, and, absent the Proposed Action, a risk of creating an unduly uniform character of tourist uses in an area that should support a broader mix.

In <u>Figure 9</u>, a trio of hotels on West 28<sup>th</sup> street between 6<sup>th</sup> and 7<sup>th</sup> Avenues in Manhattan illustrates an example of hotel development in an M1 district characterized by commercial and other non-industrial uses. New development is constrained by existing zoning, limiting the range of uses likely to be introduced to the neighborhood as buildings and vacant sites are redeveloped over time. The Proposed Action would ensure that these districts would not be overwhelmed by hotel development, while the city considers whether underlying M1 zoning regulations remain appropriate in certain areas.



Figure 9 Concentration of Hotels

Photo source: Google Streetview

In contrast, some commercially-zoned neighborhoods like the Upper East Side of Manhattan and Downtown Brooklyn demonstrate a more harmonious mix of uses, including hotels, where non-industrial zoning regulations provide for a use, bulk, and parking framework that supports the development of a variety of uses.

## IV

## DESCRIPTION OF THE PROPOSED ACTION

DCP is proposing a zoning text amendment to require a City Planning Commission special permit ("CPC special permit") for new hotels in M1 districts citywide. The CPC special permit would be required for transient accommodations including hotels, motels and boatels.

#### **Current Zoning Regulations**

In the NYC Zoning Resolution, transient hotels are defined as a building or part of a building in which:

- > living or sleeping accommodations are used primarily for transient occupancy, and may be rented on a daily basis;
- > one or more common entrances serve all such living or sleeping units; and
- twenty-four-hour desk service is provided, in addition to one or more of the following services: housekeeping, telephone, or bellhop service, or the furnishing or laundering of linens.

Permitted accessory uses include restaurants, cocktail lounges, public banquet halls, ballrooms, or meeting rooms.

Transient hotels are classified as Use Group 5 and are permitted as-of right in the following zoning districts: C1 (except for C1-1, C1-2, C1-3 or C1-4 Districts), C2<sup>7</sup>, C4, C5, C6, C8 and M1. Hotels are also permitted in Mixed Use districts (MX) and paired M1/R districts. The map

<sup>&</sup>lt;sup>7</sup> In C2-1 through C2-4 Districts, transient hotels may be located only within a 1,000-foot radius of the entrance/exit of a limited-access expressway.

on the following page Figure 13 Figure 10, depicts the areas in NYC where hotel development may currently occur as-of-right.



In several areas in NYC as shown on Figure 11, hotels are permitted only by special permit. This is the case in R10-H Districts and several Special Purpose Districts. Special Purpose Districts have been established by the city to achieve specific planning and urban design objectives in defined areas with unique characteristics. While most Special Purpose Districts do not have specific controls regarding hotels, there are some exceptions. Hotel special permits exist in parts of Special Clinton, Hudson Square, Tribeca, and the Vanderbilt Corridor in Midtown. The Garment Center Special District prohibits conversion of hotels in what is known as Preservation Area 1, east of Eighth Avenue. In Preservation Area 2, between 35th and 40th Streets and Eighth and Ninth Avenues, new hotel construction is permitted though conversion of larger buildings to hotel use is permitted only by authorization of the City Planning Commission.



#### Figure 11 Areas with Existing Hotel Special Permit Provisions

Other forms of transient accommodations defined in the NYC Zoning Resolution are motels, tourist cabins, and boatels. These uses are classified as Use Group 7. Motels or tourist cabins are defined as a building or group of buildings which:

- > contains living or sleeping accommodations used primarily for transient occupancy; and
- > has individual entrances from outside the building to serve each such living or sleeping unit.

Boatels are defined as a building or group of buildings which:

- contains living or sleeping accommodations used primarily for transient occupancy; and
- > is immediately accessible by boat.

Motels, tourist cabins and boatels are permitted in C6<sup>8</sup>, C8 and M1 districts, in C2 districts within a 1,000-foot radius of the entrance/exit of a limited-access expressway, and in C3 districts by special permit. Neither motels, nor tourist cabins or boatels, are very common in NYC.

#### **Proposed Regulatory Mechanism**

DCP is proposing a zoning text amendment to require a City Planning Commission special permit ("CPC special permit") for new hotels, motels, tourist cabins and boatels in M1 districts citywide (see Figure 12 and Figure 13). By introducing a CPC special permit, the Department of City Planning proposes a case-by-case, site-specific review process to ensure that hotel development<sup>9</sup> occurs only on appropriate sites, based on reasonable considerations regarding opportunities for the future siting of a permitted use on the site and the achievement of a balanced mix of uses and jobs in the area.

A CPC special permit would allow for the consideration of appropriateness of hotel development<sup>10</sup> in both the actively industrial M1-zoned areas, where hotels and existing uses are potentially incompatible, and the more mixed-use M1-zoned areas, where the City may want to direct growth towards various other employment sectors, such as healthcare or retail, or additional housing. A CPC special permit would also still allow for hotels to serve the needs of the tourism industry when appropriate.

Any hotel existing within M1 districts on the date of adoption of the Proposed Action would be considered a conforming use, meaning that any <u>and some</u> enlargements or extensions of the hotel <u>would be permitted so long as the enlargement is less than 20% and the zoning lot</u>

<sup>&</sup>lt;sup>8</sup> Except in C6-1A

<sup>&</sup>lt;sup>9</sup> The Proposed Action also subjects motels, tourist cabins and boatels in M1 districts to the proposed special permit. The zoning definition of "motel or tourist cabin" requires that each sleeping unit have an exterior entrance, and the definition of "boatel" requires water access for boats. Since there are very few motels, tourist cabins or boatels in NYC, and because of these limiting factors, few if any are expected to be developed in the future, this EAS will use the term "hotel", but will by implication also refer to these other transient accommodations.

<sup>&</sup>lt;sup>10</sup> See above footnote.

is not enlarged. Larger enlargements or extensions may would not require the proposed special permit.

#### **Exemption for Transient Hotels Operated for a Public Purpose**

Transient hotels operated for a public purpose by the City of New York or organizations under contract with City will be exempt from the special permit requirement. Hotels operated for public purpose are primarily used to provide temporary housing assistance, or shelter, to homeless individuals and families. It is a legal obligation of the City to provide shelter to all eligible persons within the five boroughs, and the City must maintain the existing flexibility in zoning that permits temporary housing for the homeless in all M1 districts to ensure it has sufficient capacity to meet census demand for temporary accommodations. This is in line with the Administration's recently-released plan to address homelessness in the City, called "Turning the Tide," which involves a borough-based approach to shelter siting, as the City seeks to end shelter programs in cluster apartments and commercial hotels (NYC Office of the Mayor, 2017b).

Any hotel operated for a public purpose that exists within M1 districts on the date of adoption of the Proposed Action would be permitted to cease its public function and return to operating as a commercial hotel without seeking the proposed special permit.

#### **Geographic applicability**

The proposed CPC special permit would apply to all M1 districts, excluding MX or paired M1/R districts, except for:

- > M1 districts that include airport property and areas adjacent to airports. These M1 districts have a unique economic function in NYC and provide essential airport services, and options for accommodations are among those necessary services.
- > M1 districts with existing hotel special permit provisions, since appropriate controls for hotel development have already been implemented for these areas.

<u>Figure 12</u> illustrates the M1-zoned areas, which are exempt from the Proposed Action and where the proposed M1 hotel special permit would not apply. Figure 13 illustrates the M1 districts where the proposed M1 hotel special permit would apply.



#### Figure 12 M1 Areas Exempt from Proposed M1 Hotel Special Permit



#### Figure 13 Proposed Hotel Special Permit Areas of Applicability

#### **Ongoing neighborhood planning efforts**

The Proposed Action is one proposal to regulate hotel development in NYC. There are, however, other ongoing efforts that either include hotel Special Permit provisions in Commercial districts or are studying the feasibility of pursuing such efforts. Based on various neighborhood considerations and planning objectives, two of DCP's PLACES studies include hotel special permits in Commercial districts, such as the proposed Special Jerome Avenue District and the proposed East Harlem Rezoning. Both of these rezonings are in the public review process at the time of writing and have not yet have been adopted.

Other PLACES proposals, including LIC Core, Gowanus, Bay Street and Bushwick, are under review, including whether or not regulatory mechanisms affecting hotel development are warranted. Should any neighborhood rezonings with hotel special permits enter the public review process throughout the completion of the environmental review of the Proposed Action, the environmental analyses of the Proposed Action will be updated. The analysis as put forth includes only DCP PLACES studies that are currently in the public review process and which are known to include hotel Special permit provisions (East Harlem and Jerome Ave) based on their stated goals and objectives. This initiative has a citywide purpose and need with respect to M1 districts that some neighborhood studies may not have considered as part of their specific objectives and, for developing studies, may not be considering. The Proposed Action, therefore, would apply to such areas.

## V ANALYTIC FRAMEWORK

## Executive Summary

Developing the analytic framework for the Proposed Action begins with identifying existing conditions regarding the zoning framework for as-of-right hotel development and the accommodations and tourism industries in New York City (NYC). Existing conditions then serve as the baseline to project hotel development in the foreseeable future of a No-Action Condition and With-Action Condition, when it can be expected that the full effects of the Proposed Action will be realized, resulting an analysis year of 2028. The increment between the No-Action and With-Action Conditions provides the basis for the environmental assessment.

The principal effect of the Proposed Action is to affect the location, but not the amount or type, of future hotel development. Because the proposed zoning text amendment introduces a discretionary approval process via a CPC special permit for new hotels within M1 districts, the Department of City Planning (DCP) expects fewer hotels in M1 districts in the foreseeable future. The Proposed Action would result in a reduction of 45 percent of the lot area, where as-of-right hotel development is permitted, and a reduction of 25 percent in terms of the permitted floor area. Because the Proposed Action introduces a discretionary approval process via a CPC special permit for hotel development within M1 districts, DCP projects less hotel development in M1 districts under the With-Action Condition than the No-Action Condition. Generally, it is projected that the Proposed Action would restrain the development of some of the hotel rooms slated for M1 districts that are currently in the preconstruction process, and would result in a shift of hotel development to areas where hotel development could still occur as-of-right, in commercial and mixed-use districts within the same geographic submarket.

#### **Analytic Framework**

A Reasonable Worst Case Development Scenario (RWCDS) is broadly defined as the potential development under both the future No-Action and With-Action Conditions that is used as the basis for analysis of the change in permitted development created by a discretionary action. The RWCDS takes existing conditions and adds to it known or projected changes in order to arrive at a reasonable estimate of future conditions in both the No-Action and With-Action Conditions.

The first step in constructing the RWCDS for the Proposed Action is to estimate projected hotel development in the future without the proposed text amendment (No-Action Condition) for both the directly affected areas and indirectly affected areas. For this proposal, the directly affected areas are the City's M1 districts, where a new CPC special permit would be required for new hotel development. The indirectly affected areas are all zoning districts that would continue to allow new hotels as-of-right. For the purpose of this analytic framework, these areas will be referred to as "As-of-Right Areas". The citywide perspective allows for an assessment of the hotel industry in a comprehensive manner, including the wider implications of the proposed zoning text amendment, which may have environmental effects beyond the directly affected areas.

After the future absent the proposed zoning text amendment is determined, the future conditions with the proposed zoning text amendment are estimated (With-Action Condition). The RWCDS then compares the No-Action Condition to the With-Action Condition and the increment between the two provides the basis of the environmental assessment. This framework is intended for analytical purposes <u>only</u> and cannot precisely capture the character or totality of future hotel development, which is to a large extent unknown.

The Proposed Action would establish a new CPC special permit for new hotels<sup>11</sup> in M1 districts citywide (with a few exceptions, as described in the Project Description). The Proposed Action exempts transient hotels operated for a public purpose from the special permit requirement.<sup>12</sup> Since the Proposed Action is a citywide action and has broad applicability, it is difficult to predict the universe of sites where development would be affected by the Proposed Action. For this reason, the Proposed Action is analyzed in this

<sup>&</sup>lt;sup>11</sup> The Proposed Action also subjects motels, tourist cabins and boatels in M1 districts to the proposed special permit. The zoning definition of "motel or tourist cabin" requires that each sleeping unit have an exterior entrance, and the definition of "boatel" requires water access for boats. Since there are very few motels, tourist cabins or boatels in NYC, and because of these limiting factors, few if any are expected to be developed in the future, this document will use the term "hotel", but will by implication also refer to these other transient accommodations.

<sup>&</sup>lt;sup>12</sup> Hotels being operated for a public purpose are primarily used to provide temporary housing assistance, or shelter, to homeless individuals and families. It is a legal obligation of the City to provide shelter to all eligible persons within the five boroughs, and the City must maintain the existing flexibility in zoning that permits temporary housing in all M1 districts to ensure it has sufficient capacity to meet the census demand for temporary accommodations. Since hotels being operated for a public purpose are as-of-right under the current zoning and will remain as-of-right with the Proposed Action, the future No-Action and With-Action Conditions for these facilities would be the same. The Administration recently released a plan to address homelessness in the City, called "Turning the Tide," and the proposed Special Permit for hotels would not affect the demand for or supply of temporary accommodation for the homeless in transient hotels in M1 districts. Analysis of the Use Group 5 transient accommodations that are not affected by the Proposed Action is thus not warranted.

environmental review as a "generic action". Generic actions are programs and plans that have wide application or affect the range of future alternative policies.

DCP cannot predict with certainty where hotels will locate in the future. Hotels and the zoning districts that permit them are relatively dispersed within NYC, and the siting of hotels is demand-driven. As such, this is a generic, city-wide action and the potential impacts <u>possible effects</u> of hotel development in the future No-Action and With-Action Condition will be analyzed by means of a prototypical analysis as detailed below, which will be based on existing trends and reasonable projections for the future.

The Proposed Action is not development-inducing as its principal effect would be to affect the location, but not the amount or type, of future hotel development in the City. The Proposed Action solely aims to ensure that the appropriateness of hotel development can be considered both the actively industrial M1- where hotels and existing uses are potentially incompatible, and the more mixed-use M1-zoned areas, where the City may want to direct growth towards various other employment sectors, such as offices, healthcare or retail, or additional housing. The Proposed Action would also still allow for hotels to serve the needs of the tourism industry when appropriate.

This analytic framework describes the parameters of the analysis, and then presents Existing Conditions, the No-Action and With-Action Conditions in detail. The perspective in each of these conditions is two-pronged: first, the zoning framework and land area for hotel development under each condition is considered; second, the hotel and tourism industries are analyzed. This serves as the basis for the identification of the prototypical sites for analysis.

As the Proposed Action would create a new special permit to allow new hotels within M1 districts, an assessment of the potential environmental impacts that could result from a hotel development in a M1 district pursuant to the special permit is needed. However, because it is not possible to predict whether a special permit would be pursued on any one site in the future, the RWCDS for the Proposed Action does not include consideration of specific development that would utilize the new special permit. Instead, a conceptual analysis will be provided to understand how the new special permit could be utilized and to generically assess the potential environmental impacts that could result from a hotel development in a M1 district pursuant to the special permit.

#### **Analysis Year**

CEQR requires analysis of the project's effects on its environmental setting. For those projects that would be implemented in relatively short order following approval, the current conditions would be the appropriate environmental setting. However, proposed projects typically are completed and become operational at a future date, and therefore, the environmental setting is the environment as it would exist at project completion and operation. Therefore, future conditions must be projected. This prediction is made for a particular year, generally known as the "analysis year" or the "build year," which represents when a proposed project would be substantially operational.

For some generic actions, where the build-out depends on market conditions and other variables, the build year cannot be determined with precision. In these cases, a build year of

ten (10) years in the future is considered reasonable, as it captures a typical cycle of market conditions and represents a timeframe within which predictions of future development may be made without a high degree of speculation. This is a typical time frame for area-wide rezonings not associated with a specific development, since it is assumed to be the length of time over which developers would act on the change in zoning and the effects of the Proposed Action would be experienced. Therefore, an analysis year of 2028 will be used for this environmental review.

# VI

### REASONABLE WORST CASE DEVELOPMENT SCENARIO (RWCDS)

In order to understand future conditions in the hotel and tourism industries, DCP first completed an analysis of existing conditions and that information helped to develop the RWCDS. DCP engaged a socioeconomics consultant team to produce a market analysis of the City's hotel conditions in both the past, current, and future context. This report is generally referred to as the Consultant Report in this document. The Consultant Report is available under the Plans/Studies section of the DCP's website<sup>13</sup>, and this document section contains some of the report's findings where appropriate.

#### **Existing Conditions**

#### Zoning framework and land area for hotel development

The zoning text amendment as proposed, would create a new CPC special permit for new hotels, motels, tourist cabins and boatels within light manufacturing (M1) districts. The Proposed Action would not apply to special mixed-used (MX) districts or paired light manufacturing/residential (M1/R) districts, or to M1 districts that include airport property and <u>non-residential</u> areas adjacent to <u>airports or those with existing hotel special permit</u> <u>provisions, since appropriate controls for hotel development have already been</u>

<sup>&</sup>lt;sup>13</sup> http://www1.nyc.gov/site/planning/plans/proposals-studies.page http://www1.nyc.gov/assets/planning/download/pdf/plans-studies/m1-hotel-text/nyc-hotel-market-analysis.pdf?r=1

<u>implemented for these areas</u>, as described in the Proposed Action. For details, please see Section IV Description of the Proposed Action.

In order to determine the Proposed Action's impact on hotel siting opportunities, a siting analysis was completed that took into account the actual reduction in land where hotels could potentially locate as-of-right. The analysis is not a soft site analysis, meaning that it does not consider the extent to which there are existing buildings on any given lot, but just considers zoning and excludes certain types of ownership and uses. The analysis was based on Primary Land Use Tax Lot Output (PLUTO 16v2) data, which consists of extensive land use, geographic and zoning data at the tax lot level derived from data files maintained by several New York City agencies. The analysis was performed in an ArcGIS environment.

All tax lots currently zoned to allow hotel development as-of-right or by a special permit were selected. In order to provide a more realistic assessment of land where hotels could potentially locate, certain tax lots were excluded from this analysis:

- > Unbuildable land, such as parks and transportation infrastructure and other utilities, since those tax lots do not reasonably present development opportunities.
- > All publicly-owned tax lots and other fully tax-exempt property, based on ownership code or owner name, since those tax lots also do not usually present development opportunities.

As illustrated in Table 4, almost 496 million square feet (11,400 acres) in NYC are currently zoned to permit as-of-right hotel development. Another 8.7 million square feet (200 acres) allow hotel development by special permit<sup>14</sup>. The permitted floor area calculation takes into account the permitted commercial Floor Area Ratio (FAR), which is multiplied by the zoning lot area, to show the hypothetical permitted floor area that is zoned to allow for hotel development in NYC. This is relevant because the permitted density, rather than lot area, usually determines the size of hotels. This influences the room count and the extent to which sites can satisfy demand. In terms of the overall permitted floor area for hotel development, a theoretical 1.4 billion square feet are as-of-right and another 97 million by special permit only.

#### Table 4 Zoning Framework and Land Area for Hotel Development (sf, in thousands)

Existing Conditions	As-of-Right	by Special Permit <sup>15</sup> :
Lot area	496,166	8,679
Permitted floor area	1,440,274	97,451

The analysis shows that a large portion of the City permits hotel development as-of-right compared to the area where hotels are only permitted by special permit. Figure 10 above illustrates the areas where hotel development is as-of-right in NYC.

#### Figure 14 Zoning Districts with As-of-Right Hotel Development

<sup>&</sup>lt;sup>14</sup> This Existing Conditions analysis framework does not take into account DCP PLACES studies that are currently in the public review process and which are proposed to include hotel special permit provisions, since those neighborhood rezonings have not yet been adopted.

<sup>&</sup>lt;sup>15</sup> See above footnote.

Although the proposed zoning text amendment would apply only to M1 districts, it would potentially affect every community district within the City since all community districts contain zoning districts that permit as-of-right hotel development, either in the form of light manufacturing districts, commercial districts or mixed use districts.

The Consultant Report evaluated hotel development and tourism in New York City as a whole and in each of the five boroughs individually. Manhattan, Brooklyn and Queens were furthermore distinguished into geographic submarkets, generally based on major existing tourism markets, or in the cases of Brooklyn and Queens, where recent hotel development clusters have arisen (see Figure 15 Figure 14). The differentiation into the various geographic submarkets was completed in order to better understand existing hotel markets and to facilitate the analysis of the potential effects of the Proposed Action.

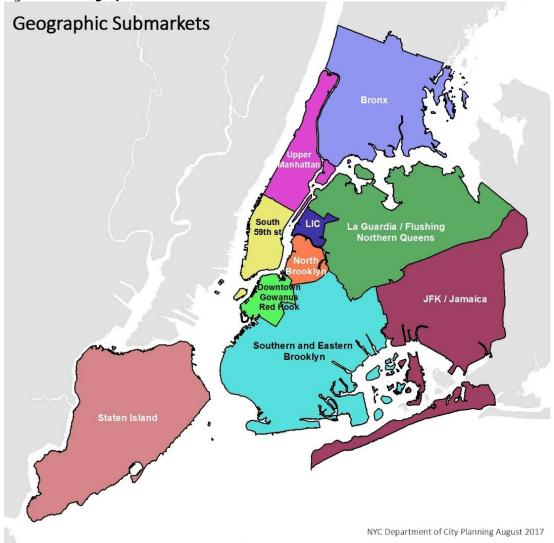


Figure 14 Geographic Submarkets

In Manhattan, two geographic submarkets were defined, consisting of the areas above and below 59th Street. In Brooklyn, one submarket was defined as being Downtown/Gowanus/Red Hook (Community Districts 2 and 6), a second as North Brooklyn (Community District 1), and a third comprised the southern and eastern portions of the borough. In Queens, one submarket was defined as Long Island City (LIC), a second comprised Northern Queens with LaGuardia and Flushing, and a third was Southern Queens with Jamaica and JFK.

Table 5 below shows the lot area where hotel development can currently occur as-of-right by each of the above geographic submarkets and by zoning district, following the same methodology as described for Table 4.

Submarket/Zoning District         Manhattan – Below 59th Street         C         M1         MX         Manhattan - Uptown         C         M1         Bronx         C         M1         MX	(sf in thousands) 71,735 11,043 57	(sf in thousands) <sup>16</sup> 531,553
C M1 MX Manhattan - Uptown C M1 Bronx C M1 MX Brooklyn – Downtown/Gowanus/Red Hook C M1	11,043	
M1 MX Manhattan - Uptown C M1 Bronx C M1 MX Brooklyn – Downtown/Gowanus/Red Hook C M1	11,043	
MX Manhattan - Uptown C M1 Bronx C M1 MX Brooklyn – Downtown/Gowanus/Red Hook C M1		74 200
Manhattan - Uptown C M1 Bronx C M1 MX Brooklyn – Downtown/Gowanus/Red Hook C M1	57	74,390
C M1 Bronx C M1 MX Brooklyn – Downtown/Gowanus/Red Hook C M1		286
M1 Bronx C M1 MX Brooklyn – Downtown/Gowanus/Red Hook C M1		
Bronx C M1 MX Brooklyn – Downtown/Gowanus/Red Hook C M1	32,059	112,269
C M1 MX Brooklyn – Downtown/Gowanus/Red Hook C M1	1,219	1,820
M1 MX Brooklyn – Downtown/Gowanus/Red Hook C M1		
MX Brooklyn – Downtown/Gowanus/Red Hook C M1	35,859	87,399
Brooklyn – Downtown/Gowanus/Red Hook C M1	35,184	50,131
C M1	4,445	11,013
M1		
	6,341	45,142
MX	9,204	13,938
	1,721	3,206
Brooklyn – North		
С	5,404	14,649
M1	14,438	22,301
MX	6,823	13,645
Brooklyn – Southern and Eastern Brooklyn		
C	30,469	74,483
M1	43,823	56,025
MX	1,584	3,026
Queens – Long Island City		
C	1,629	5,935
M1	15,633	39,882
МХ	7,252	32,227
Queens – LGA/Flushing/Northern Queens		
С	21,981	59,423
- M1	,	
MX	43,661	49,436

#### Table 5 Geographic Submarkets and Zoning Permitting

<sup>&</sup>lt;sup>16</sup> The permitted floor area calculation takes into account the permitted commercial Floor Area Ratio (FAR), which is multiplied by the zoning lot area, to show the hypothetical permitted floor area that is zoned to allow for hotel development in NYC. This is relevant because the permitted density, rather than lot area, usually determines the size of hotels.

Submarket/Zoning District	Lot Area (sf in thousands)	Permitted Floor Area (sf in thousands) <sup>16</sup>
Queens – Jamaica/JFK/Southern Queens		
С	15,643	41,991
M1	18,932	22,493
Staten Island		
С	26,371	38,265
M1	33,283	34,604
Grand Total	492,524	1,432,736

Note: MX stands for Special Mixed-Use districts or paired M1/R districts Source: PLUTO 16v2 and DCP.

#### Hotels and tourism citywide and by geographic submarket

As is explained in more detail in the Consultant Report, in 2016, the City received 60.7 million visitors, an increase of nearly 30 percent over the previous nine years. According to current figures, there are over 600 hotels across the five boroughs with nearly 116,000 hotel rooms between them. Hotel development outside of Manhattan has resulted in the creation of relatively small, though well-established, hotel submarkets in Brooklyn and Queens, primarily. The five most dominant submarkets are (1) Long Island City, (2) La Guardia/Flushing, (3) Jamaica/JFK, (4) Downtown Brooklyn/Gowanus, and (5) Williamsburg/Greenpoint. Combined, these five submarkets account for 70 percent of the hotels and 82 percent of the hotel rooms outside of Manhattan.

A significant share of the recent surge in hotel development has occurred in M1 districts. Currently, there are 15,100 hotel rooms in M1 districts across the City, which amounts to more than 13 percent of all hotel rooms (see Table 6). Hotel development in these districts has increased citywide over the last decade; most notably in areas outside of Manhattan. Since 2010, approximately one-quarter of new hotel rooms citywide have occurred in M1 districts. If Manhattan is excluded, the percent increase in the number of rooms added in M1 zones is nearly 50 percent.

As seen in Table 6, in Manhattan, only 9.2 percent of existing hotel rooms are in M1 districts, which are all located below 50th Street. Across Brooklyn, 36 percent of hotel rooms are in M1 zones. The largest concentration of hotels in M1 districts is in North Brooklyn, with 60 percent. Twenty-six percent of Queens' hotel rooms are in M1 districts, with the largest numbers in M1 districts in Long Island City and Jamaica/JFK (39 percent and 28 percent of hotel rooms), respectively. On Staten Island, 82 percent of hotel rooms are in M1 districts. There are only a handful of hotels on Staten Island, but they are highly concentrated on the West Shore. In the Bronx, 36 percent of hotel rooms are in M1 districts, but there are no specific concentrations.

Borough and Sub-market	Hotel Rooms in M1 Zones	Hotel Rooms, Total	M1 Rooms as Percent of Total
Manhattan	8,793	95,449	9.2%
Below 59th Street	8,793	89,412	9.8%
Uptown	0	6,037	0.0%
Bronx	392	1,088	36.0%
Brooklyn	2,150	5,953	36.1%
Downtown/Gowanus/Red Hook	670	3,230	20.7%
North Brooklyn	544	914	59.5%
Southern and eastern	936	1,809	51.7%
Queens	3,123	12,264	25.5%
Long Island City	1,159	2,980	38.9%
LGA/Flushing/North	702	4,786	14.7%
Jamaica/JFK/South	1,262	4,498	28.1%
Staten Island	639	778	82.1%
New York City, Total	15,097	115,532	13.1%

#### Table 6 M Zone Hotel Rooms as a Percent of Total Rooms by Submarket, 2017

Source: STR. 2017

As described in Table 7, there are currently nearly 38,000 hotel rooms in the hotel pipeline. The pipeline consists of hotel projects that are (1) currently under construction and (2) in pre-construction, with hotels in pre-construction encompassing both those projects that have filed an application with the Department of Buildings and those that are in pre-application. Hotels under construction (defined as hotel developments with permits issued from the Department of Buildings as of June 2017) are assumed to complete construction within the 2028 build year of the Proposed Action. Completion of projects in the pre-construction process is less certain, even when applications are filed, since several dynamic factors (global, national and local economies, trends in international and domestic tourism, obtaining of financing, etc.) may ultimately inform the decision to execute a project. Thus, not all rooms currently in the pre-construction pipeline are accounted for in the N-Action condition or would be completed by the 2028 build year.

Damanak	Hotel Rooms	Under Const	truction	Hotel Rooms i	n Pre-Constr	uction
Borough and Sub-market	M1 Districts	Total	% M1	M1 Districts	Total	% M1
Manhattan	3,000	14,100	21%	1,150	4,900	23%
Below 59th Street	3,000	1,400	21%	1,150	4,450	26%
Uptown	0	100	0%	0%	450	0%
Bronx	300	900	33%	0%	600	0%
Brooklyn	1,500	3,700	41%	1,400	3,000	47%
Downtown/Gowanus/ Red						
Hook	500	1,200	42%	800	1,100	73%
North Brooklyn	550	1,400	39%	200	800	25%
southern and eastern	450	1,100	41%	400	1,100	36%
Queens	2,350	5,200	45%	1,350	5,100	26%
Long Island City	2,300	2,900	79%	550	1,700	32%
LGA/Flushing/North	50	1,500	3%	100	300	33%
Jamaica/JFK/South	0	800	0%	700	3,100	23%
Staten Island	250	300	83%	200	200	100%
New York City, Total	7,400	24,200	31%	4,100	13,800	30%

#### Table 7 Hotel Pipeline – Rooms Under Construction and in Pre-Construction

Sources: New York City Department of Buildings, 2017; New York City Planning Department, 2017; NYC & Co., 2017; BAE, 2017.

Regarding the under construction pipeline, the majority of rooms scheduled are in Manhattan, followed in descending order by Queens, Brooklyn, the Bronx, and Staten Island. Citywide, 31 percent of hotel rooms under construction are in M1 districts. The projected distribution of hotels in the pipeline is similar to the distribution of existing hotel rooms, previously described. The greatest share of rooms in M1 zones are in Staten Island where 83 percent of hotel rooms are located predominantly in the West Shore. Forty-one percent of Brooklyn's under construction pipeline is in M1 districts, primarily in North Brooklyn. In Queens, 45 percent of the hotel rooms under construction are in M1 districts, with Long Island City containing the greatest share. Twenty-one percent of the Manhattan hotel rooms under construction are in M1 zones, which are all located below 59<sup>th</sup> Street. In the Bronx, 33 percent of the under construction pipeline hotel rooms are in M1 districts. These rooms are mostly scattered close to arterial highways across the borough's M1 districts. As previously explained, hotel rooms under construction can generally be regarded as certain to achieve completion within the next few years. Projects in the pre-construction process are less likely to go to completion.

#### **No-Action Condition**

A RWCDS must consider the likely future development scenarios both with, and without, implementation of the proposed action. In this section, an analysis of likely future conditions in New York City's hotel market without the implementation of the proposed hotel special

permit is provided. As noted earlier, the DCP engaged a socioeconomics consultant team to produce a market analysis of the City's hotel conditions in both the past, current, and future context.

## Zoning framework and land area for hotel development in No-Action Condition

As seen in Table 8 below, it is projected that by the 2028 build year, 493 million square feet (11,300 acres) in NYC would be available for as-of-right hotel development. Another 12 million square feet (280 acres) are projected to allow hotel development by special permit by the time of the build year<sup>17</sup>. In terms of the overall permitted floor area for hotel development, a theoretical 1.4 billion square feet would be as-of-right and another 105 million by special permit only. Regarding the zoning framework for as-of-right hotel development, the difference between the Existing Condition and the No-Action Condition are modest, and depend only on the adoption of the City's pending neighborhood rezonings, which include hotel special permit provisions and are currently in the public review process.

#### Table 8 Zoning Framework and Land Area for Hotel Development

Future – No Action	As-of-Right	by Special Permit <sup>18</sup>
Land area	492,524	12,255
Permitted floor area <sup>19</sup>	1,432,736	104,856

Table 9 below shows the lot area where in the No-Action Condition hotel development could occur as-of-right, by each of the geographic submarkets and by zoning district, following the same methodology as described for Table 4. Compared to the Existing Conditions, only the Bronx and the Manhattan Uptown geographic submarkets would see a slight reduction in the as-of-right lot area due to the possible adoption of pending zoning text amendments that would also only allow hotel development by special permit (currently proposed and in the public review process as part of the Special Jerome Avenue District and the East Harlem Rezoning).

<sup>&</sup>lt;sup>17</sup> This analysis framework only takes into account DCP PLACES studies that are currently in the public review process and which are known to include other hotel special permit provisions: these are the East Harlem and Jerome Avenue rezonings. There may be forthcoming DCP neighborhood rezonings that may include hotel special permit provisions, which are not yet known.

<sup>&</sup>lt;sup>18</sup> See footnote above.

<sup>&</sup>lt;sup>19</sup> The permitted floor area calculation takes into account the permitted commercial Floor Area Ratio (FAR), which is multiplied by the zoning lot area, to show the hypothetical permitted floor area that is zoned to allow for hotel development in NYC. This is relevant because the permitted density, rather than lot area, usually determines the size of hotels.

	Lot Area	Permitted Floor Area
Submarket/Zoning District	(sf in thousands)	(sf in thousands) <sup>20</sup>
Manhattan – Below 59th Street		
С	71,735	531,553
M1	11,043	74,390
MX	57	286
Manhattan - Uptown		
С	30,521	109,047
M1	1,108	1,598
Bronx		
С	34,211	83,993
M1	34,906	49,575
MX	4,445	11,013
Brooklyn – Downtown/Gowanus/Red Hook		
С	6,341	45,142
M1	9,204	13,938
MX	1,721	3,206
Brooklyn – North		
С	5,404	14,649
M1	14,438	22,301
MX	6,823	13,645
Brooklyn – Southern and Eastern Brooklyn		
С	30,469	74,483
M1	43,823	56,025
MX	1,584	3,026
Queens – Long Island City		
C	1,629	5,935
M1	15,633	39,882
MX	7,252	32,227

## Table 9Geographic Submarkets and Zoning Permitting – As-of-Right HotelDevelopment in the No-Action Condition

<sup>&</sup>lt;sup>20</sup> The permitted floor area calculation takes into account the permitted commercial Floor Area Ratio (FAR), which is multiplied by the zoning lot area, to show the hypothetical permitted floor area that is zoned to allow for hotel development in NYC. This is relevant because the permitted density, rather than lot area, usually determines the size of hotels.

Submarket/Zoning District	Lot Area (sf in thousands)	Permitted Floor Area (sf in thousands) <sup>20</sup>
Queens – LGA/Flushing/Northern Queens	(	
C	21,981	59,423
M1	43,661	49,436
MX	304	607
Queens – Jamaica/JFK/Southern Queens		
C	15,643	41,991
M1	18,932	22,493
Staten Island		
C	26,371	38,265
M1	33,283	34,604
Grand Total	492,524	1,432,736

#### Hotels and tourism citywide and by geographic submarket under No-Action Condition

In order to project hotel room demand and supply growth across the City, the Consultant Report relied on visitation and employment projection data, as well as national tourism demand trends and NYC hotel pipeline information. The analysis hypothesized that in 2028, an equilibrium between hotel room supply and demand would exist, meaning that the supply of hotel rooms in 2028 would match projected demand. The analysis supposed that today's hotel occupancy rates would remain stable.

In summary, the Consultant Report concluded that the current hotel development boom would not likely continue until the 2028 build year, even without the implementation of the Proposed Action. Research suggests that the recent surge in hotel development is a result of supply catching up with demand over the past ten years. It is projected that once supply and demand reach an equilibrium, there should be a deceleration in hotel development. New development is expected to be at a slower, more "organic" rate that is similar to U.S. travel demand growth and is based on the traditional hotel demand drivers; leisure travel and business travel.

The Consultant Report projected demand for nearly 143,600 rooms in New York City by 2028. Subtracting off the existing hotel supply (see Table 10) shows the gross unmet demand, or additional supportable rooms above the existing supply (not yet accounting for hotels in the development pipeline).

#### Table 10 Existing Hotel Supply, 2017

Borough and Sub-Market	Existing Hotel Supply
Manhattan	95,449
Below 59th Street	89,412
Uptown	6,037
Bronx	1,088
Brooklyn	5,953
Downtown/Gowanus/Red Hook	3,230
North Brooklyn	914
southern and eastern Brooklyn	1,809
Queens	12,264
Long Island City	2,980
LGA/Flushing/North	4,786
Jamaica/JFK/South	4,498
Staten Island	778
New York City, Total	115,532

Source: STR. 2017

Accounting for the existing room stock in 2017, the Consultant Report projected that future demand would be able to support approximately 28,100 rooms by 2028 (see Table 11).

#### Table 11 Unmet Demand / Additional Supportable Rooms Until Build Year

Future Room Demand	Existing Hotel Supply	Unmet Demand/Additional Supportable Rooms
143,600	115,532	28,100
Source: New York City Planning Departm	ent 2017 STR 2017 BAE 2017	

Source: New York City Planning Department, 2017; STR, 2017; BAE, 2017

Table 12, below, illustrates characteristics of the hotel pipeline. The total pipeline consists of hotels currently under construction, as well as hotels in various stages of pre-construction. Citywide, there are 38,000 rooms either under construction or in the pre-construction phase. The realization of the current hotel pipeline would represent an increase of 33 percent in the number of existing hotel rooms.

	Hotel Rooms	Under Const	truction	Hotel Rooms i	n Pre-Constru	iction
Borough and Sub-market	M1 Districts	Total	% M1	M1 Districts	Total	% M1
Manhattan	3,000	14,100	21%	1,150	4,900	23%
Below 59th Street	3,000	1,400	21%	1,150	4,450	26%
Uptown	0	100	0	0	450	0
Bronx	300	900	33%	0	600	0
Brooklyn	1,500	3,700	41%	1,400	3,000	47%
Downtown/Gowanus/Red Hook	500	1,200	42%	800	1,100	73%
North Brooklyn	550	1,400	39%	200	800	25%
Southern and Eastern	450	1,100	41%	400	1,100	36%
Queens	2,350	5,200	45%	1,350	5,100	26%
Long Island City	2,300	2,900	79%	550	1,700	32%
LGA/Flushing/North	50	1,500	3%	100	300	33%
Jamaica/JFK/South	0	800	0	700	3,100	23%
Staten Island	250	300	83%	200	200	100%
New York City, Total	7,400	24,200	31%	4,100	13,800	30%

#### Table 12 Rooms Under Construction and in Pre-Construction, June 2017

Sources: New York City Department of Buildings, 2017; New York City Planning Department, 2017; NYC & Co., 2017; BAE, 2017.

Given the projections in the Consultant Report and the hotel pipeline, estimated demand by 2028 and current pipeline are not aligned. There are currently more rooms in the pipeline than there are rooms estimated to be in demand by 2028, as shown in Table 13 below.

#### Table 13 Estimated Demand by 2028 Versus Current Pipeline

Unmet demand/ additional supportable rooms	28,100
Hotel Rooms in the pipeline	38,000

Sources: New York City Planning Department, 2017; BAE, 2017.

Since the analysis hypothesized that in 2028, an equilibrium between hotel room supply and demand would exist, meaning that the supply of hotel rooms in 2028 would match projected demand, it is projected that only a portion of the hotel rooms currently in the pipeline would actually be completed by the 2028 build year. Accordingly, it is expected that the projected lower demand for additional hotel rooms by 2028 would result in developers considering new projects as a high-risk investment.

It is plausible to assume that those hotel projects currently under construction (defined as hotel developments with permits issued from the Department of Buildings as of June 2017) would actually be completed and open by the time of the 2028 build year. Table 12 shows that 24,200 rooms are currently under construction. As such, the pipeline hotel rooms that exceed projected demand by 2028 are all be in the pre-construction phase.

The number of hotel rooms in the pre-construction phase amounts to about 14,000 rooms (see Table 12). Since after completion of the rooms under construction, the residual demand for hotel rooms by 2028 would only amount to another 3,900 rooms, 9,900 of the 14,000 hotel rooms in the pre-construction phase would not be expected to occur before the 2028 build year (see Table 14).

#### Table 14 Calculation for Demand by 2028, No-Action Condition

Unmet demand/ additional supportable rooms	Rooms under construction	Residual Demand after accounting for rooms under construction	Excess Rooms in Pre- Construction Pipeline (total 13,800)
28,100	24,200	3,900	9,900
Sources: New York City Planning Departr	nent, 2017; BAE, 2017		

Table 14 shows the portion of hotels under pre-construction that are projected to not come to fruition by the 2028 build year. The exact location or hotel development that would occur versus those that would not occur by the time of the build year cannot be determined with certainty. There are no data to indicate that a particular hotel typology, geographic submarket or zoning district would be more likely to develop or not. Many dynamic factors influence whether a hotel project is realized: global, national and local economies affect hotel development decisions, trends in international and domestic tourism, the access to equity, the ease of obtaining financing from institutional or individual investors and debt underwritten by investment banks, capital management firms and traditional lenders and also public policies. All of these factors may ultimately inform the decision to execute a project, and since these factors are dynamic and can change on a case-by-case basis, exact projections cannot be made.

The Consultant Report outlines the methodology that was used to project which geographic submarkets and zoning districts hotels would be developed. Based on the geographic distribution of hotel rooms in the pipeline, the proportional share of each borough was calculated and maintained constant to estimate the distribution of the projected demand of 3,900 rooms across the five boroughs by the build year. DCP further disaggregated these borough-wide demand projections by geographic submarket using the same method (assuming a constant proportion of each geographic submarket within each borough, based on the distribution of hotel rooms in the pipeline). Furthermore, demand projects were further estimated at the zoning district level within each geographic submarket, based on the hotel room market share of M1 districts in the total hotel pipeline (ratio as shown in Table 15).

Borough and Sub-Market Hotel Room Market Share of M1 Dist	
Manhattan	22%
Below 59th Street	22%
Uptown	0%
Bronx	0%
Brooklyn	43%
Downtown/Gowanus/Red Hook	57%
North Brooklyn	34%
Southern and Eastern Brooklyn	39%
Queens	36%
Long Island City	62%
LGA/Flushing/North	8%
Jamaica/JFK/South	18%
Staten Island	90%
New York City, Total	30%

#### Table 15 Proportion of Hotel rooms in M1 Districts (Total Hotel Pipeline)

Sources: New York City Department of Buildings, 2017; New York City Planning Department, 2017; NYC & Co., 2017; BAE, 2017.

Table 16 illustrates by geographic submarket the number of rooms in the pre-construction pipeline, the projected demand after completion of the under-construction pipeline, and the rooms in the pre-construction pipeline that are projected to exceed demand by 2028 and not come to fruition by the build year.

Borough and Sub-Market	Rooms in Pre- Construction	Residual Demand after accounting for rooms under construction	Excess Rooms in Pre- Construction Pipeline
Manhattan	4,900	1,900	3,000
Below 59th Street	4,450	1,850	2,600
Uptown	450	50	400
Bronx	600	150	450
Brooklyn	3,000	700	2,300
Downtown/Gowanus/Red Hook	1,100	240	860
North Brooklyn	800	230	570
southern and eastern	1,100	230	870
Queens	5,100	1,100	4,000
Long Island City	1,700	500	1,200
LGA/Flushing/North	300	200	100
Jamaica/JFK/South	3,100	400	2,700
Staten Island	200	50	150
New York City, Total	13,800	3,900	9,900

#### Table 16 Rooms in Pre-Construction, Demand, and Excess, by Geographic Submarket

Sources: New York City Department of Buildings, 2017; New York City Planning Department, 2017; NYC & Co., 2017; BAE, 2017.

Table 17 provides an overview of the projected hotel rooms by each geographic submarket and zoning district until the 2028 build year. After completion of the under-construction pipeline, Manhattan still has the largest residual demand with 1,900 rooms, followed by Queens with 1,100 rooms. Residual demand in Brooklyn is projected at 700 rooms, whereas both the Bronx and Staten Island are expected to have very little residual demand after completion of all projects currently under construction (amounting to an additional 24,000 rooms).

Borough and Sub-market	M1 Districts	Other Districts	Total
Manhattan	425	1,475	1,900
Below 59th Street	425	1,425	1,850
Uptown	0	50	50
Bronx	0	150	150
Brooklyn	300	400	700
Downtown/Gowanus/Red Hook	130	110	240
North Brooklyn	80	150	230
Southern and eastern	90	140	230
Queens	380	720	1,100
Long Island City	290	210	500
LGA/Flushing/North	20	180	200
Jamaica/JFK/South	70	330	400
Staten Island	45	5	50
New York City, Total	1,150	2,750	3,900

## Table 17Projected Residual Demand After Accounting for Rooms Under Construction, by Geographic<br/>Submarket and Zoning District

Sources: New York City Planning Department, 2017; BAE, 2017.

#### **No-Action Projections**

The No-Action Condition projects an addition of about 28,100 rooms by 2028 to NYC's already extensive hotel stock. About 8,550 of these hotel rooms are expected to be located in M1 districts (see Table 18). Of the projected 8,550 hotels rooms in M1 districts, 7,400 are already under construction (see Table 12). Another 1,150 hotel rooms from the pre-construction pipeline are projected to be realized by the time of the 2028 build year (see Table 17). This also means that many hotel projects in the current pre-construction pipeline are expected to be delayed beyond the build year or changed for other developments, due to the low projected demand for additional hotel rooms after completion of the under construction pipeline, accompanied by changing market conditions, the high costs of hotel development and the difficulty of obtaining financing.

Borough and Sub-Market	M1 Districts	Other Districts	Total, All Districts
Manhattan	3,425	12,575	16,000
Below 59th Street	3,425	12,425	15,850
Uptown	0	150	150
Bronx	300	750	1,050
Brooklyn	1,800	2,600	4,400
Downtown/Gowanus/Red Hook	630	810	1,440
North Brooklyn	630	1,000	1,630
Southern and Eastern	540	790	1,330
Queens	2,730	3,570	6,300
Long Island City	2,590	810	3,400
LGA/Flushing/North	70	1,630	1,700
Jamaica/JFK/South	70	1,130	1,200
Staten Island	295	55	350
New York City, Total	8,550	19,550	28,100

#### Table 18 Rooms Projected to Come Online in the No-Action Condition

Sources: New York City Planning Department, 2017; BAE, 2017.

#### **With-Action Condition**

The Proposed Action in this RWCDS is being analyzed as a "generic action" because the specific sites where hotel development would occur, as a result of the special permit, cannot be identified with certainty. Generic analyses must employ a methodology that identifies typical cases and a range of conditions, which this section seeks to do. This With-Action Condition builds on the No-Action Condition and describes in detail the analytical choices that are made to arrive at projections for the With-Action Condition. The zoning framework for as-of-right hotel development in the No-Action Condition and the With-Action condition are compared, as well as existing and projected demand and supply for hotel rooms. The With-Action Condition recognizes that demand projected until 2028 would partially be met by future hotel construction in M1 districts. The RWCDS describes the parameters that guided the choice of prototypical sites to be used to assess the potential impacts of the Proposed Action.

The Proposed Action introduces a discretionary approval process by CPC special permit for hotel development within M1 districts. CPC special permits generally present a disincentive to development that previously was as-of-right, since obtaining the special permit can add significant time, costs and uncertainty to a project. Accordingly, it is reasonable to assume that the proposed CPC special permit would have the effect of slowing the rate at which hotels would be developed in M1 districts and increasing the rate at which they would be developed in the areas of the City that hotels would remain as-of-right.

#### Zoning framework and land area for hotel development in With-Action Condition

In the future with the Proposed Action, as seen in Table 19, 273 million square feet (6,300 acres) in NYC would be available for as-of-right hotel development by the 2028 build year. With the implementation of the Proposed Action, another 232 million square feet (5,300 acres) are projected to allow hotel development by special permit by the time of the build year. In terms of the overall permitted floor area for hotel development, 1.08 billion square feet would remain as-of-right and 462 million square feet would be by special permit only.

#### Table 19 Zoning Framework and Land Area for Hotel Development: Future with the Action

As-of-right	by Special Permit
(sf, in thousands)	(sf, in thousands)
272,802	231,976
1,075,116	462,476
	(sf, in thousands) 272,802

Source: PLUTO 16v2 and DCP. Method excludes publicly owned lots (ownership=c, m, o or x), other institutional ownership such as LIRR, MTA, AMTRAK, and parkland

Compared to the No-Action Condition (see Table 20), the Proposed Action would entail a reduction of 45 percent in the available lot area for as-of-right hotel development (irrespective of whether a site can be considered soft for development), and a 25 percent reduction in permitted floor area for hotel development. The lot area where hotel development would only be permitted subject to special permit would increase from 232 million square feet in the No-Action Condition to 462 million square feet in the With-Action.

#### Table 20 As-of-Right Zoning for Hotel Development, Comparison of the Future With and Without the Action

	Lot area (sf, in thousands)	Permitted floor area (sf, in thousands)
Future No-Action	492,524	1,432,736
Future With- Action	272,802	1,075,116
Difference in square feet	-219,721	-357,620
Difference in percentage	-45%	-25%
Source: DCP 2017, analysis of	PLUTO 16v2	

Source: DCP 2017, analysis of PLUTO 16v2

Table 21 below shows the lot area where in the With-Action Condition hotel development could occur as-of-right, by each of the geographic submarkets and by zoning district, following the same methodology as described for Table 4 on page 43. Since the Proposed

<sup>&</sup>lt;sup>21</sup> The permitted floor area calculation takes into account the permitted commercial Floor Area Ratio (FAR), which is multiplied by the zoning lot area, to show the hypothetical permitted floor area that is zoned to allow for hotel development in NYC. This is relevant because the permitted density, rather than lot area, usually determines the size of hotels.

Action applies to all M1 districts (with some exceptions), the areas remaining as-of-right are either Commercial or Mixed-Use districts. Two geographic submarkets in Queens would continue to allow as-of-right hotel development in certain M1 districts, since the Proposed Action includes exemptions for M1 districts adjacent to airports.

	Lot Area (sf, in thousands)	Permitted Floor Area <sup>22</sup>
Manhattan - Below 59th Street		
C	71,735	531,553
MX	57	286
Manhattan - Uptown		
c	30,521	109,047
Bronx		
с	34,211	83,993
MX	4,445	11,013
Brooklyn - Downtown/Gowanus/Red Hook		
c	6,341	45,142
MX	1,721	3,206
Brooklyn - North		
С	5,404	14,649
MX	6,823	13,645
Brooklyn – Southern and Eastern Brooklyn		
С	30,469	74,483
MX	1,584	3,026
Queens - Long Island City		
с	1,629	5,935
MX	7,252	32,227
Queens - LGA/Flushing/Northern Queens		
с	21,981	59,423
M1	1,054	1,054
MX	304	607
Queens - Jamaica/JFK/Southern Queens		
С	15,643	41,991
M1	5,255	5,568
Staten Island		
С	26,371	38,265
<b>Grand Total</b> Note: MX stands for Special Mixed-Use districts or paired M1	272,802	1,075,116

## Table 21Geographic Submarkets and Zoning Permitting, As-of-Right Hotel Development in the<br/>With-Action Condition

Note: MX stands for Special Mixed-Use districts or paired M1/R districts. <u>Source: PLUTO 16v2 and DCP</u> Source: PLUTO 16v2 and DCP

<sup>&</sup>lt;sup>22</sup> See footnote above.

Figure 16 Figure 15 through Figure 20 Figure 19 illustrate the table content and show the areas where hotel development would still be allowed as-of-right, versus the areas affected by the Proposed Action proposed CPC special permit. Compared to the No-Action Condition, all geographic submarkets would see a substantial reduction in the as-of-right lot area (see Table 22). All geographic submarkets outside of Manhattan, with the exception of Jamaica/JFK, would see a reduction of about 50 percent or more in the lot area available to hotel development. In Northern Queens and Long Island City, the reduction is especially high, amounting to about 65 percent.

## Table 22 Reduction in As-of-Right Development Area due to the Proposed Action, by Geographic Submarket

Geographic Submarket	Net Reduction of Lot Area	Net Reduction of Permitted Floor Area	Percent Reduction in Lot Area	Percent Reduction in Permitted Floor Area
Manhattan - Below 59th Street	11,043	74,390	13%	12%
Manhattan - Uptown	1,108	1,598	4%	1%
Bronx	34,906	49,575	47%	34%
Brooklyn - Downtown/Gowanus/Red Hook	9,204	13,938	53%	22%
Brooklyn - North	14,438	22,301	54%	44%
Brooklyn – Southern and Eastern Brooklyn	43,889	56,158	58%	42%
Queens - Long Island City	15,633	39,882	64%	51%
Queens - LGA/Flushing/Northern Queens	42,607	48,382	65%	44%
Queens - Jamaica/JFK/Southern Queens	13,677	16,925	40%	26%
Staten Island	33,283	34,604	56%	47%
Grand Total	219,788	357,753	45%	25%

Source: PLUTO 16v2 and DCP

In terms of permitted commercial floor area, the percent reduction is generally much smaller. Many geographic submarkets in Queens, Brooklyn and Staten Island however still see a relative reduction of more than 40 percent in the floor area permitting as-of-right hotel development due to the Proposed Action. Many of these submarkets, however, have a relatively modest hotel presence.



#### Figure 15 Manhattan Zoning Framework for Hotel Development: With-Action Condition

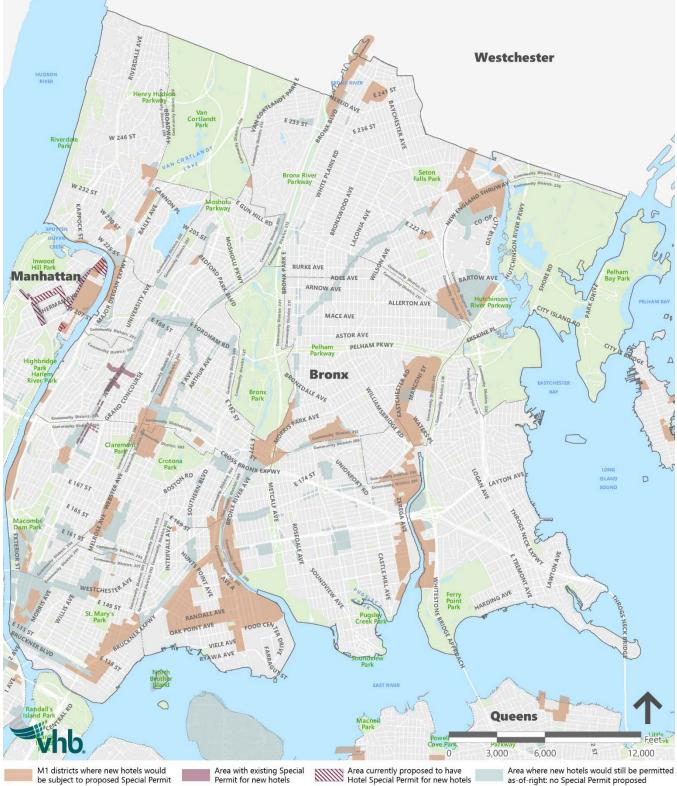


Figure 16 Bronx Zoning Framework for Hotel Development: With-Action Condition



Figure 17 Brooklyn Zoning Framework for Hotel Development: With-Action Condition



Figure 18 **Queens Zoning Framework for Hotel Development: With-Action Condition** 



Figure 19 Staten Island Zoning Framework for Hotel Development: With-Action Condition

#### Hotels and tourism citywide and by geographic submarket under With-Action Condition

Because the proposed action introduces a discretionary approval process via a CPC special Permit for hotel development within M1 districts, DCP projects less hotel development in M1 districts under the With-Action condition than the No-Action condition. It is reasonable to assume that a CPC special Permit would have the effect of slowing the rate at which hotels would be developed in M1 districts and increasing the rate at which they would be developed in the areas in which they would remain as-of-right.

The number of hotel facilities developed under the proposed action cannot be precisely determined. While there are areas with existing hotel special permit provisions in NYC, most of those provisions have been adopted relatively recently, and no applications for special permits have been processed in those cases. However, the lack of applications for those existing hotel special permits may not be relevant to this case. The proposed action covers a much broader area, and certain developments, particularly large projects near tourist attractions or in mixed use settings, would likely not be deterred by the existence of the hotel special permit. However, since this type of hotel development occurs relatively rarely, particularly in M1 districts, it is expected that only a few hotel special permits would be sought by the build year.

In terms of as-of-right development, it is expected that the proposed action would not affect all hotel developments in the pipeline, but only a certain proportion of them. Firstly, the proposed action proposes a hotel special permit only in M1 districts, meaning that hotels in the pipeline process in commercial or mixed-use (MX and M1/R) districts would not be affected. Furthermore, it is not expected that the proposed action would affect hotels currently under construction. Hotels with building permits issued at the Department of Buildings (referred to as "under construction") are either already well under construction, or are expected to begin construction and complete foundations before the adoption of the proposed action<sup>23</sup>. Although DCP cannot generally determine how much time may occur between obtaining permits and the completion of foundations, since many hotels have relatively singular trajectories that do not depend on public processes, it is likely that projects with issued permits would complete foundations. Accordingly, hotel projects with permits issued or under construction would most likely not be affected by the proposed action. As previously explained, the number of hotel rooms under construction amount to more than 24,000 rooms (see Table 12).

Regarding the pre-construction pipeline however, the expectations are much less certain. While it is possible that a project currently in the pre-construction pipeline could receive a building permit and complete its foundation before adoption of the proposed action, it would not be reasonable to assume these circumstances across the pipeline of hotel development. Many hotels have relatively singular trajectories, which are often more dependent on the availability of financing than the permitting process at the Department of Buildings. The most conservative position is to assume that none of the hotels in the preconstruction pipeline would vest.

<sup>&</sup>lt;sup>23</sup> The completion of foundations before a zoning change becomes effective Zoning Action usually determines whether a project vests.

The No-Action condition projects an addition of about 28,100 rooms by 2028 to NYC's already extensive hotel stock. About 8,550 of these hotels rooms are expected to be located in M1 districts (see Table 18). Of the 8,550 hotel rooms in M1 districts, 7,400 are already under construction, and would not be affected by the proposed action, as explained above (see Table 12). As shown by Table 17, another 1,150 hotels rooms from the M1 preconstruction pipeline are projected to be realized by the time of the 2028 build year.

Accordingly, in the With-Action condition, the proposed action would affect those hotel rooms in the pre-construction phase that are slated for M1 districts and that would be completed in the No-Action condition (see Table 23, column "M1 Districts").

## Table 23Projected No-Action Supply, After Accounting for Rooms Under Construction by GeographicSubmarket and Zoning District

Borough			
and Sub-market	M1 Districts	Other Districts	Total
Manhattan	425	1,475	1,900
Below 59th Street	425	1,425	1,850
Uptown	0	50	50
Bronx	0	150	150
Brooklyn	300	400	700
Downtown/Gowanus/Red Hook	130	110	240
North Brooklyn	80	150	230
southern and eastern	90	140	230
Queens	380	720	1,100
Long Island City	290	210	500
LGA/Flushing/North	20	180	200
Jamaica/JFK/South	70	330	400
Staten Island	45	5	50
New York City, Total	1,150	2,750	3,900

Sources: New York City Planning Department, 2017; BAE, 2017.

Since opportunities for as-of-right hotel development still exist in all geographic submarkets (see Figure 15 through Figure 19, and Table 21) and hotels are relatively flexible in terms of their siting requirements, it is expected that those hotel rooms originally slated for M1 districts would instead be developed elsewhere.

Hotels are flexible in the sense that they can be developed on many different lot sizes and configurations: hotels have been built on lots ranging from 1,300 sf to 100,000 sf. For small lots, hotel developers can often outbid other types of permitted development, because they do not rely on assemblages to create a viable, complying and marketable buildings. Hotels also benefit from a business model that can maximize the value of permitted height and floor area ratios, giving such development an additional advantage over some other permitted uses that rely on ground floor space, such as retail. Due to hotels' flexibility regarding lot size and configuration, it is projected that hotel developers will also find development opportunities in areas where hotels would remain as-of-right in the With-

Action condition. As such, a portion of the hotels that would be developed in M1 districts in the No-Action would instead develop in commercial and mixed-use districts in the With-Action condition.

Generally, it is expected that the proposed action would result in a shift of hotels and hotel rooms to areas where hotel development could still occur as-of-right (many commercial and mixed-use districts). Overall, such a shift would amount to approximately 1,150 hotel rooms: these are the number of rooms slated for M1 districts that would not be developed in M1 districts due to the proposed action, as shown in Table 23, and is thus the number that could be expected to be developed in as-of-right areas instead, since demand for these hotel rooms is still projected to exist.

Since geographic location plays an important role in driving hotel development, it is expected that any shift in development that would occur from M1 to other zoning districts would occur within the same geographic submarket. Therefore, it is projected that an increase in hotel development due to the proposed action may be expected in commercial and mixed-use districts in those geographic submarkets with more than 50 rooms slated for M1 districts in the No-Action condition.

- > Manhattan South of 59th street
- > Brooklyn Downtown Brooklyn
- > Brooklyn Williamsburg
- > Brooklyn Southern and Eastern Brooklyn
- > Queens Long Island City
- > Queens Jamaica/JFK

#### **With-Action Projections**

Overall, it is expected that the proposed action would not so much change the number of hotel rooms in NYC or in the geographic submarkets as it would result in a shift of a portion of future hotel development from M1 to commercial or mixed-use districts. Table 24 illustrates that in the No-Action Projection, the construction of a total of 28,100 rooms is expected by the 2028 build year and that this number is the same in the With-Action condition. However, the zoning districts where those hotel rooms are expected to be completed shifts to a certain extent from M1 to commercial or mixed-use districts. In the No-Action condition, about 8,500 new hotel rooms were expected in M1 districts, whereas in the With-Action condition, this number amounts to about 7,400 rooms. As such, the total shift affects approximately 1,150 rooms. As previously explained, the geographic submarkets where such a shift is expected to be somewhat more pronounced are the following:

- > Manhattan South of 59th street
- > Brooklyn Downtown Brooklyn
- > Brooklyn Williamsburg
- > Brooklyn Southern and Eastern Brooklyn
- > Queens Long Island City

	No-Action Pro	ojection	With-Action Projection			
Borough and Sub-Market	M1 Districts	Other Districts	Total	M1 Districts	Other Districts	Total
Manhattan	3,425	12,575	16,000	3,000	13,000	16,000
Below 59th Street	3,425	12,425	15,850	3,000	12,850	15,850
Uptown	0	150	150	0	150	150
Bronx	300	750	1,050	300	750	1,050
Brooklyn	1,800	2,600	4,400	1,500	2,900	4,400
Downtown/Gowanus/Red Hook	630	810	1,440	500	940	1,440
North Brooklyn	630	1,000	1,630	550	1,080	1,630
Southern and Eastern	540	790	1,330	450	880	1,330
Queens	2,730	3,570	6,300	2,350	3,950	6,300
Long Island City	2,590	810	3,400	2,300	1,100	3,400
LGA/Flushing/North	70	1,630	1,700	50	1,650	1,700
Jamaica/JFK/South	70	1,130	1,200	0	1,200	1,200
Staten Island	295	55	350	250	100	350
New York City, Total	8,550	19,550	28,100	7,400	20,700	28,100

#### Table 24 Comparison of No-Action and With-Action Projections

DCP has recognized that hotels in M1 districts have the potential to impede the growth and development of other uses, firstly by occupying sites that could be available to other uses better equipped to fulfill neighborhood development objectives, and secondly by changing neighborhood character. Since the proposed action is projected to prevent the completion of 1,150 rooms in M1 districts, and instead redirect this development to zoning districts that would still permit hotel development as-of-right, the Purpose and Need of the proposed action would largely be achieved.

#### **Analytical Approach**

Generally, it is expected that the proposed action would result in a shift of hotel rooms to areas where hotel development could still occur as-of-right (commercial and mixed-use districts). Overall, such a shift would amount to approximately 1,150 hotel rooms: these are the number of rooms in the pre-construction pipeline slated for M1 districts that would not be developed in M1 districts due to the proposed action, as shown in Table 23, and is subsequently the number that could be expected to be developed in as-of-right areas instead.

Since geographic location plays an important role in driving hotel development, it is expected that any shift in development that would occur from M1 to other zoning districts would occur within the same geographic submarket. Certain general locational criteria can be projected, based on general hotel development drivers that have been outlined in the Consultant Report, which are:

- > Proximity to Midtown and Downtown Manhattan
- > Access to direct subway service
- > Presence of services and amenities
- > Existing clusters of hotels

It is likely that this Action would shift hotel development to certain commercial and mixeduse areas with the above qualities, emphasize existing concentrations of hotels, where existing market conditions already demonstrate demand for hotel development, and perhaps create new concentrations in certain geographic submarkets (Brooklyn South, Brownsville, along Broadway and/ or Northern Crown Heights).

However, beyond the general selection of areas that fulfill the above criteria, the exact location of future hotel rooms cannot be projected. This depends on many factors outlined below, which could not be anticipated by DCP. Firstly, the size of hotels and the number of rooms they contain varies significantly. While the Consultant Report included averages and medians for the number of rooms by hotel typology and borough, most geographic submarkets contain a variety of hotel types and hotels of many different sizes. The analysis could not project the exact hotel type and size for each geographic submarket that would be developed in the With-Action condition, since this would be excessively speculative. Since the size of hotels cannot precisely be estimated, the number of potential hotel development sites can also not exactly be projected. Furthermore, areas where hotel development could occur in the With-Action condition are large and dispersed, and the number of potential development sites for hotels is very high. For these reasons, DCP cannot predict with certainty where hotels will locate in the future. Given There are numerous possibilities for future development of hotels a detailed, quantitative analysis of these potential developments and their environmental impacts in a site specific manner would be very speculative. Accordingly, this is a generic, city-wide action and the potential possible effect impacts of hotel development in the future No-Action and With-Action conditions will be analyzed by means of a prototypical analysis, which will be based on existing trends and reasonable projections for the future. Since the proposed action would not change any rules regulating as-of-right development outside of M1 districts, such effects would not be evaluated as or considered to be significant adverse impacts under CEQR.

The prototypical analysis will be completed for the geographic submarkets and locations where a shift in hotel development from M1 to commercial or mixed-use districts is most likely. The prototypical analysis will be representative of the various different options that could occur; generic prototypical sites will be selected for each of these geographic submarkets to illustrate the possible <u>impacts effects</u> of this potential shift. The analysis would be based on <u>six seven (7)</u> generic prototypical sites (<u>see Appendix B</u>), and each site will vary in terms of the hotel type, site size and zoning district analyzed. These three variables are understood as key variables that define the attributes of a hotel development and its <u>possible effects impacts</u>. Generally, the proposed variables will be differentiated as follows:

 Hotel type is either economy, midscale, or upscale and the type has implications for the number of rooms, number of employees, number of guests, parking requirements, and traffic conditions.

- Site size is either considered small (development site at or less than 5,000 sf), medium (5,001 to 14,999 sf), or large (greater than 15,000 sf). This size distribution was determined by analyzing the MapPLUTO database and hotel pipeline data based on Department of Buildings permit filings, which determined the smallest site in the pipeline of 240 projects to be 1,350 sf and the largest as 109,000 sf.
- > Zoning district conditions will have a fair amount of variation. For example, FAR ranges between two and ten depending on the geographic submarket. Parking requirements vary from zero to one per a prescribed number of guest rooms with many at zero (either outright or by waiver). In limited cases, there would be additional parking requirements for hotels with meeting spaces or restaurants.

The prototypical sites will have attributes to reflect the diversity of the above variables and ensure that the potential impacts of any development are entirely understood and analyzed.

In addition, as the proposed action would create a new special permit to allow new hotels within M1 districts, an assessment of the potential environmental impacts that could result from a hotel development in a M1 district pursuant to the special permit is needed. However, because it is not possible to predict whether a special permit would be pursued on any one site in the future, the RWCDS for the proposed action does not include consideration of specific development that would utilize the new special permit. Instead, a conceptual analysis will be provided to understand how the new special permit could be utilized and to generically assess the potential environmental impacts that could result from a hotel development in a M1 district pursuant to the special permit (see Appendix B).

# VII

## **Proposed Scope of Work for the DEIS**

#### **Task 1: Project Description**

The first chapter of the EIS introduces the reader to the proposed action and sets the context in which to assess <u>impactspossible effects</u>. This chapter will contain a description of the proposed action: its location; the background and/or history of the proposal; a statement of the purpose and need; a detailed description of the proposed action; and discussion of the approvals required, procedures to be followed, and the role of the EIS in the process. This chapter is the key to understanding the proposed action and its impact and gives the public and decision makers a base from which to evaluate the proposed action.

In addition, the project description chapter will present the planning background and rationale for the action being proposed and summarize the likely effects of the proposed action for analysis in the EIS. The section on approval procedure will explain the zoning text amendment processes, timing, and hearings before the Community Board, the Borough President's Office, the CPC, and the New York City Council. The role of the EIS as a full disclosure document to aid in decision-making will be identified and its relationship to the discretionary approvals and the public hearings described.

The introduction of a CPC special permit for new hotels in M1 districts could result in shifting hotel development from M1 districts to other locations where they will continue to be permitted as-of-right, but would not otherwise change any rules regulating development in these locations. Thus the possible effects of a shift in some hotel development from M1 districts in the future No-Action and With-Action conditions will be considered by means of a prototypical analysis.

In addition, as the proposed action would create a new special permit to allow new hotels within M1 districts, an assessment of the potential environmental impacts that could result from a hotel development in a M1 district pursuant to the special permit is needed. However, because it is not possible to predict whether a special permit would be pursued on any one site in the future, the RWCDS for the proposed action does not include consideration of specific development that would utilize the new special permit. Instead, a conceptual analysis of a prototypical site will be provided to understand how the new special permit could be utilized and to generically assess the potential environmental impacts that could result from a hotel development in a M1 district pursuant to the special permit.

#### Task 2: Land Use, Zoning, and Public Policy

A land use analysis characterizes the uses and development trends in the area that may be affected by a proposed action, and determines whether a proposed action is either compatible with those conditions or whether it may affect them. Similarly, the analysis considers the action's compliance with, and effect on, the area's zoning and other applicable public policies. This chapter will analyze the potential impacts of the proposed action on land use, zoning, and public policy, pursuant to the methodologies presented in the *CEQR Technical Manual*. Consistent with the Analytical Framework described above, the EIS will consider the proposed action's potential to adversely affect land use, zoning and public policy by assessing prototypical sites.

#### **Task 3: Socioeconomic Conditions**

The socioeconomic character of an area includes its population, housing, and economic activity. Socioeconomic changes may occur when a project directly or indirectly changes any of these elements. Although socioeconomic changes may not result in impacts under CEQR, they are disclosed if they would affect land use patterns, low-income populations, the availability of goods and services, or economic investment in a way that changes the socioeconomic character of the area. This chapter will assess the proposed action's potential effects on socioeconomic conditions.

The five principal issues of concern with respect to socioeconomic conditions are whether a proposed action would result in significant adverse impacts due to: (1) direct residential displacement; (2) direct business and institutional displacement; (3) indirect residential displacement; (4) indirect business and institutional displacement; and (5) adverse effects on specific industries, pursuant to the *CEQR Technical Manual*.

The proposed action is not anticipated to result in adverse impacts with respect to direct residential displacement, direct business and institutional displacement, indirect residential displacement, or indirect business and institutional displacement. Nonetheless, to be conservative, these areas will be analyzed in the DEIS per *CEQR Technical Manual* guidelines.

The proposed action does have the potential to result in adverse effects on specific industries, however, since it would introduce a CPC special permit for the development of hotels in M-1 Districts. The RWCDS projected less hotel development taking place in M-1

Districts in the With-Action condition than in the Without-Action condition, since the proposed action would present a disincentive to the development of hotels.

Based on the guidelines of the *CEQR Technical Manual*, a detailed assessment of adverse effects on specific industries is warranted, and will be explored in-depth in the EIS. This assessment will consider the directly affected areas as much as areas where hotel development will remain permitted as-of-right. Consistent with the Analytical Framework described above, the EIS will consider the proposed action's potential to adversely affect socioeconomic conditions by assessing prototypical sites.

#### **Task 4: Community Facilities and Services**

Community facilities, as defined under CEQR, include public or publicly funded schools, hospitals, libraries, day care centers, and fire and police protection. Direct effects occur when a proposed action physically alters or displaces a community facility. Indirect effects result when increases in population create additional demand on service delivery. The demand for community facilities and services is directly related to the type and size of the new population generated by a proposed action. New residential developments tend to affect facilities, such as public schools, day care centers, libraries, and hospitals. According to the *CEQR Technical Manual*, a detailed community facility analysis is conducted when a proposed action would have a direct or indirect effect on a community facility.

The proposed action would not result in any residential development. Nonetheless, for conservative purposes, a preliminary screening assessment of any potential impacts on community facilities and services will be performed for the EIS.

#### Task 5: Open Space

Open space is defined as publicly or privately-owned land that is publicly accessible and operates, functions, or is available for leisure, play, or sport, or set aside for the protection and/or enhancement of the natural environment. An analysis of open space is conducted to determine whether or not a proposed action would have direct effects resulting from the elimination or alteration of open space, increased noise or pollutant emissions, odors, or shadows on public open space; and/or an indirect effect resulting from overtaxing available open space. Based on the *CEQR Technical Manual*, an open space assessment is typically warranted if an action would directly affect an open space or if it would increase the population by more than:

- > 350 residents or 750 workers in areas classified as "well-served areas;"
- > 25 residents or 125 workers in areas classified as "underserved areas;"
- > 200 residents or 500 workers in areas that are not within "well-served" or "underserved areas."

The proposed action is a citywide action that will result in development that may have direct or indirect effects on open space. Consistent with the Analytical Framework described above, the EIS will consider the proposed action's potential to adversely affect open space by assessing prototypical sites.

#### **Task 6: Shadows**

The *CEQR Technical Manual* requires a shadows assessment for proposed actions that would result in new structures (or additions to existing structures) greater than 50 feet in height or located adjacent to or across the street from a sunlight-sensitive resource. Such resources include publicly accessible open spaces, important sunlight-sensitive natural features, or historic resources with sun-sensitive features.

It is not possible to evaluate the impacts of any specific development, as the specific location of future development projects is unknown. Therefore, a shadow assessment, using prototypical development scenario, will be provided to determine how project-generated shadows would affect sunlight-sensitive resources. The shadow assessment would be coordinated with the open space, historic and cultural resources, and natural resources analyses and would be conducted in accordance with *CEQR Technical Manual* methodologies.

#### **Task 7: Historic and Cultural Resources**

Historic and cultural resources include archaeological (buried) resources and architectural (historic standing structure) resources. The *CEQR Technical Manual* identifies historic and cultural resources as districts, buildings, structures, sites, and objects of historical, aesthetic, cultural, and archaeological importance. Historic and cultural resources include designated New York City Landmarks (NYCLs) and Historic Districts; properties calendared for consideration as NYCLs by the New York City Landmarks Preservation Commission (LPC) or determined eligible for NYCL designation (NYCL-eligible); properties listed on the State and National Register of Historic Places (S/NR) or formally determined eligible for S/NR listing (S/NR- eligible), or properties contained within a S/NR listed or eligible district; properties recommended by the New York State Board for listing on the S/NR; National Historic Landmarks (NHLs); and potential historic resources (i.e., properties not identified by one of the programs listed above, but that appear to meet their eligibility requirements).

According to the *CEQR Technical Manual*, a historic and cultural resources assessment is warranted if there is the potential to affect either archaeological or architectural resources. The proposed action could affect the type of development on sites within areas in manufacturing districts currently suitable for hotels, which could result in significant effects to historic and cultural resources.

The proposed action could result in new in-ground disturbance. Although it is not possible to evaluate the impacts of any specific development as the specific location of future development projects is unknown, the historic and cultural resources assessment will analyze the potential for significant adverse impacts based on prototypical sites.

#### **Task 8: Urban Design and Visual Resources**

An area's urban components and visual resources together define the look and character of the neighborhood. The urban design characteristics of a neighborhood encompass the various components of buildings and streets in the area. These include building bulk, use

and type; building arrangement; block form and street pattern; streetscape elements; street hierarchy; and natural features. An area's visual resources are its unique or important public view corridors, vistas, or natural or built features. For CEQR analysis purposes, this includes only views from public and publicly accessible locations and does not include private residences or places of business.

It is not possible to evaluate the impacts of any specific development, as the specific location of future development projects is unknown. Consistent with the Analytical Framework described above, the EIS will consider the proposed action's potential to adversely affect urban design and visual resources by assessing prototypical sites.

#### **Task 9: Natural Resources**

For CEQR purposes, a natural resource is defined as a plant or animal species as well as any area capable of providing habitat for plant and animal species or capable of functioning to support environmental systems and maintain the City's environmental balance. Such resources include surface and groundwater, wetlands, dunes and beaches, grasslands, woodlands, landscaped areas, gardens, and build structures used by wildlife. According to the *CEQR Technical Manual*, an assessment of natural resources is appropriate if a natural resource exists on or near the site of the proposed action, or if an action involves disturbance of that resource.

Since it is not possible to evaluate the impacts of any specific development as the specific location of future development projects is unknown, the natural resources assessment will be based on prototypical sites.

#### **Task 10: Hazardous Materials**

A hazardous materials assessment determines whether a proposed action may increase the exposure of people or the environment to hazardous materials, and, if so, whether this increased exposure would result in potential significant public health or environmental impacts. The potential for significant impacts related to hazardous materials can occur when: (a) elevated levels of hazardous materials exist on a site and the project would increase pathways to human or environmental exposures; (b) a project would introduce new activities or processes using hazardous materials and the risk of human or environmental exposure is increased; or (c) the project would introduce a population to potential human or environmental exposure from off-site sources.

The proposed action could affect the type of development on sites within M-1 Districts, which could result in increased ground disturbance in areas where hazardous materials may be present. Consistent with the Analytical Framework described above, the EIS will consider the proposed action's potential to result in adverse impacts related to hazardous materials by assessing prototypical sites.

#### **Task 11: Water and Sewer Infrastructure**

The *CEQR Technical Manual* requires an assessment of the potential effects of the proposed action on the City's water supply, wastewater treatment, and storm water management infrastructure to ensure that these systems have adequate capacity to accommodate land use or density changes. According to the *CEQR Technical Manual*, only projects that increase density or change drainage conditions on a large site require such an analysis.

Consistent with the Analytical Framework described above, the EIS will consider the proposed action's potential to adversely affect the City's water and sewer infrastructure by assessing prototypical sites.

#### **Task 12: Solid Waste and Sanitation Services**

A solid waste assessment determines whether an action has the potential to cause a substantial increase in solid waste production that may overburden available waste management capacity or otherwise be inconsistent with the City's Solid Waste Management Plan or with state policy related to the City's integrated solid waste management system.

The EIS will include a preliminary screening assessment of the proposed action's potential to affect solid waste and sanitation services. If warranted, a more detailed analysis will be provided. The assessment will be based on prototypical sites, since the specific locations of future development projects are unknown.

#### Task 13: Energy

According to the *CEQR Technical Manual*, an EIS must include a discussion of the effects of the proposed action on the use and conservation of energy, if applicable and significant. In most cases, an action does not need a detailed energy assessment, but its operational energy is projected. A detailed energy assessment is limited to actions that may significantly affect the transmission or generation of energy. For other actions, in lieu of a detailed assessment, the estimated amount of energy that would be consumed annually as a result of the day-to-day operation of the buildings and uses resulting from an action is disclosed, as recommended in the *CEQR Technical Manual*.

Although significant adverse energy impacts are not anticipated for the proposed action, the EIS will include a preliminary screening analysis based on prototypical sites to consider projected operational energy consumption.

#### **Task 14: Transportation**

The objective of a transportation analysis is to determine whether a proposed action may have a potential significant impact on traffic operations and mobility, public transportation facilities and services, pedestrian elements and flow, safety of all roadway users (pedestrians, bicyclists and vehicles), on- and off-street parking, or goods movement. The *CEQR Technical Manual* states that a quantified transportation analysis may be warranted if a proposed action results in 50 or more vehicle-trips and/or 200 or more transit/pedestrian trips during a given peak hour.

#### **Traffic and Parking**

The objective of traffic and parking analyses is to determine whether a proposed action is expected to have significant impacts on street and roadway conditions or on parking resources. This includes the sufficiency of street and highway elements to adequately process the proposed action's expected traffic flow and operating condition changes, and the effect of the proposed action on parking resources in the area. According to the *CEQR Technical Manual*, a preliminary trip generation analysis for a project will generally be appropriate to determine the volume of vehicular trips expected during the peak hours. In most areas of the City, if the proposed action is projected to result in 50 or more peak hour vehicular trip ends, a detailed traffic analysis may likely be warranted.

Consistent with the Analytical Framework described above, the EIS will consider the proposed action's potential to adversely affect traffic and parking conditions by assessing prototypical sites.

#### **Transit and Pedestrians**

The objective of transit and pedestrian analyses is to determine whether a proposed action would have a significant impact on public transit facilities and services and on pedestrian flows. According to the general thresholds used by the Metropolitan Transportation Authority and specified in the *CEQR Technical Manual*, if a proposed development would result in pedestrian elements with 200 or more pedestrian trips, 50 or more bus trips in a single direction on a single route, or 200 or more passengers at a subway station or on a subway line during any analysis peak hour, further detailed analysis may be needed for a particular technical area.

Consistent with the Analytical Framework described above, the EIS will consider the proposed action's potential to adversely affect transit and pedestrian conditions by assessing prototypical sites.

#### Task 15: Air Quality

Ambient air quality, or the quality of the surrounding air, may be affected by air pollutants produced by motor vehicles, referred to as "mobile sources;" by fixed facilities, usually referenced as "stationary sources;" or by a combination of both. Under *CEQR*, an air quality analysis determines whether a proposed action would result in stationary or mobile sources of pollutant emissions that could have a significant adverse impact on ambient air quality, and also considers the potential of existing sources of air pollution to impact the proposed uses.

Consistent with the Analytical Framework described above, the EIS will consider the proposed action's potential to adversely affect air quality by assessing prototypical sites.

#### Task 16: Greenhouse Gas Emissions and Climate Change

As noted in the *CEQR Technical Manual*, increased concentrations of greenhouse gases (GHGs) are changing the global climate, resulting in wide-ranging effects on the environment, including rising sea levels, increases in temperature, and changes in precipitation levels. Although this is occurring on a global scale, the environmental effects of climate change are also likely to be felt at the local level. Through *PlaNYC*, New York City's long-term sustainability program, the City advances sustainability initiatives and goals to both greatly reduce GHG emissions and increase the City's resilience to climate change. The New York City Climate Protection Act, enacted as Local Law 22 of 2008, established the goal to reduce citywide GHG emissions to 30 percent below 2005 levels by 2030 (the "GHG reduction goal"). This goal was developed for the purpose of planning for an increase in population of almost one million residents while achieving significant greenhouse gas reductions.

The EIS for the proposed action will include a preliminary screening assessment of greenhouse gas emissions, and, if warranted, a more detailed analysis will be provided. Prototypical sites will guide this assessment, because it is not possible to evaluate the impacts of any specific development, as specific locations of future development projects are unknown.

#### Task 17: Noise

The *CEQR Technical Manual* requires an assessment of the proposed action's potential effects on sensitive noise receptors (including residences, health care facilities, schools, open space, etc.) and the potential noise exposure at any new sensitive receptors introduced by the proposed action. Based on the projected likely effects of the proposed action, a noise assessment will be prepared in accordance with the *CEQR Technical Manual*.

Consistent with the Analytical Framework described above, the EIS will consider the proposed action's potential to adversely affect noise by assessing prototypical sites.

#### **Task 18: Public Health**

The *CEQR Technical Manual* defines as its goal with respect to public health, "to determine whether adverse impacts on public health may occur as a result of a proposed project, and if so, to identify measures to mitigate such effects." According to the *CEQR Technical Manual*, for most proposed projects, a public health analysis is not necessary. Where no significant unmitigated adverse impact is found in other CEQR analysis areas, such as air quality, water quality, hazardous materials, or noise, no public health analysis is warranted. If, however, an unmitigated significant adverse impact is identified in one of these analysis areas, the lead agency may determine that a public health assessment is warranted for that specific technical area.

Consistent with the Analytical Framework described above, the EIS will consider the proposed action's potential to adversely affect public health by assessing prototypical sites.

#### Task 19: Neighborhood Character

The *CEQR Technical Manual* defines neighborhood character as an amalgam of the various elements that give neighborhoods their distinct personality. These elements can include land use, socioeconomic conditions, open space, historic and cultural resources, urban design and visual resources, shadows, transportation and noise, but not all of these elements contribute to neighborhood character in all cases. For neighborhood character, *CEQR* considers how those elements combine to create the context and feeling of a neighborhood, and how an action would affect that context.

According to the *CEQR Technical Manual*, an assessment of neighborhood character may be appropriate if the proposed action impacts any of those individual elements within a neighborhood. It is also possible that several moderate changes in the elements that contribute to a neighborhood's character could lead to a significant impact on neighborhood character. Generally, neighborhood character impacts are rare, and it would be unusual that, in the absence of a significant adverse impact in any of the relevant technical areas, a combination of moderate effects to the neighborhood would result in an impact to neighborhood character. Moreover, a significant impact identified in one of the technical areas that contribute to a neighborhood's character is not automatically equivalent to a significant impact on neighborhood character, but rather serves as an indication that neighborhood character should be examined.

Methodologies outlined in the *CEQR Technical Manual* will be used to provide an assessment of neighborhood character. This assessment will take into account the directly affected areas as much as areas where hotel development will remain permitted as-of-right. Consistent with the Analytical Framework described above, the EIS will consider the proposed action's potential to adversely affect neighborhood character by assessing prototypical sites.

#### **Task 20: Construction**

Construction impacts, though temporary, can have a disruptive and noticeable effect on the adjacent community, as well as people passing through the area. Construction impacts are usually important when construction activity has the potential to affect transportation conditions, archaeological resources and the integrity of historic resources, community noise patterns, air quality conditions, and mitigation of hazardous materials.

This chapter of the EIS will provide a preliminary impact assessment following the guidelines in the *CEQR Technical Manual* and though not anticipated, if additional analysis is required, a detailed assessment will be conducted. The assessment will be guided by a prototypical analysis.

#### **Task 21: Mitigation**

Where significant adverse impacts have been identified in the analyses discussed above, measures will be assessed identified to mitigate those impacts, to the extent practicable and

feasible. Where impacts cannot be mitigated, they will be described as unavoidable adverse impacts.

#### **Task 22: Alternatives**

The purpose of an alternatives analysis is to examine reasonable and practicable options that avoid or reduce project-related significant adverse impacts while achieving the goals and objectives of the proposed action. The specific alternatives to be analyzed are typically finalized with the lead agency as project impacts become clarified. A No Action Alternative, which describes the conditions that would exist if the proposed action was not implemented, is required, and will be analyzed.

The alternatives analysis will be qualitative or quantitative as appropriate. Where actionrelated significant adverse impacts are identified, a quantitative assessment will be conducted. The level of analysis will depend on an assessment of project impacts determined by the analysis connected with the appropriate tasks.

#### **Task 22: Conceptual Analysis**

As noted above, the proposed action would create a new special permit to allow new hotels within M1 districts, an assessment of the potential environmental impacts that could result from a hotel development in a M1 district pursuant to the special permit is needed.

Because it is not possible to predict whether a special permit would be pursued on any one site in the future, the RWCDS for the proposed action does not include consideration of specific development that would utilize the new special permit. Therefore, a conceptual analysis will be provided to generically assess the potential environmental impacts that could result from development pursuant to the special permit. The conceptual analysis will consider the potential effects of establishing this new special permit and the potential environmental effects as compared to those described for the proposed action.

#### **Task 23: EIS Summary Chapters**

In accordance with CEQR guidelines, the EIS will include the following three summary chapters, where appropriate to the proposed action:

**Unavoidable Adverse Impacts** - which summarizes any significant adverse impacts that are unavoidable if the proposed action is implemented regardless of the mitigation employed (or if mitigation is not feasible).

**Growth-Inducing Aspects of the Proposed Action** - which generally refer to "secondary" impacts of a proposed action that trigger further development.

**Irreversible and Irretrievable Commitments of Resources** - which summarizes the proposed action and its impacts in terms of the loss of environmental resources (loss of vegetation, use of fossil fuels and materials for construction, etc.), both in the immediate future and in the long term.

#### Task 24: Executive Summary

The executive summary will utilize relevant material from the body of the EIS to describe the proposed action, <u>its potential</u> environmental <u>effects, mitigation</u> measures to mitigate those impacts, and alternatives to the proposed action.

### References

- DCP (2017). PLACES: Planning for livability, affordability, community, economic opportunity and sustainability. Retrieved from: http://www1.nyc.gov/site/planning/plans/places.page
- DCP (2016). Employment in New York City's Manufacturing Districts Employment trends in M districts outside Manhattan: 2000 – 2014. Retrieved from: <u>http://www1.nyc.gov/assets/planning/download/pdf/data-maps/nyc-economy/employment-nyc-manufacturing-zones.pdf</u>

Group of 35 (2001). Preparing for the Future: A commercial development strategy for New York City. Retrieved from: https://www.scribd.com/document/118950748/Group-of-35-Report-June-2001

NYC & Co (2017).

- NYC Office of the Mayor (2017a). New York Works Creating Good Jobs. Retrieved from: https://newyorkworks.cityofnewyork.us/
- NYC Office of the Mayor (2017b). Turning the Tide on Homelessness in New York City. Retrieved from http://www1.nyc.gov/assets/dhs/downloads/pdf/turning-the-tide-on-homelessness.pdf
- NYC Office of the Mayor (2015). Mayor de Blasio and Speaker Mark-Viverito Unveil Action Plan to Grow 21st Century Industrial and Manufacturing Jobs in NYC. Retrieved from <a href="http://www1.nyc.gov/office-of-the-mayor/news/780-15/mayor-de-blasio-speaker-mark-viverito-action-plan-grow-21st-century-industrial-and#/0">http://www1.nyc.gov/office-of-the-mayor/news/780-15/mayor-de-blasio-speaker-mark-viverito-action-plan-grow-21st-century-industrial-and#/0</a>
- NYC Office of the Mayor (2014). Housing New York: A Five-Borough, 10-Year Plan. Retrieved from: http://www1.nyc.gov/site/housing/plan/download-the-plan.page
- NYC Office of the Mayor (2005). Industrial Policy: Protecting and Growing New York City's Industrial Job Base. Retrieved from http://www.nyc.gov/html/imb/downloads/pdf/whitepaper.pdf
- Voorhees Walker Smith & Smith (1958). Zoning New York City. Retrieved from: <u>https://archive.org/details/zoningnewyorkcit00voor</u>

## **Appendix A - NAICS Classification Codes**

NAICS 3- digit cod	Primary Industry	Industry Sub-Sector	Classification
481		Air Transportation	Industrial
482		Rail Transportation	Industrial
483	Transportation and Warehousing	Water Transportation	Industrial
484		Truck Transportation	Industrial
485		Transit and Ground Passenger Transportation	Industrial
486		Pipeline Transportation	Industrial
487	warehousing	Scenic and Sightseeing Transportation	Industrial
488		Support Activities for Transportation	Industrial
491		Postal Service	Industrial
492		Couriers and Messengers	Industrial
493		Warehousing and Storage	Industrial
511		Publishing Industries (except Internet)	Non-Industria
512		Motion Picture and Sound Recording Industries	Industrial
515		Broadcasting (except Internet)	Non-Industria
517	Information	Telecommunications	Industrial
518		Data Processing, Hosting and Related Services	Non-Industria
519		Other Information Services	Non-Industria
521		Monetary Authorities-Central Bank	Non-Industria
522		Credit Intermediation and Related Activities	Non-Industria
523	Finance and Insurance	Securities, Commodity Contracts, and Other Financial Investments and Related Activities	Non-Industria
524		Insurance Carriers and Related Activities	Non-Industria
525		Funds, Trusts, and Other Financial Vehicles	Non-Industria
531		Real Estate	Non-Industria
532	Real Estate and Rental and	Rental and Leasing Services	Non-Industria
533	Leasing	Lessors of Nonfinancial Intangible Assets (except Copyrighted Works)	Non-Industria
541	Professional, Scientific, and Technical Services		
551	Management of Companies and Enterprises	Management of Companies and Enterprises	Non-Industria
561	Administrative and Support and Waste Management	Administrative and Support Services	Non-Industria
562	and Remediation Services	Waste Management and Remediation Services Industrial	
511	Educational Services	Educational Services Non-Indu	
621		Ambulatory Health Care Services	Non-Industria

#### DCP Classification of NAICS Codes to Define Industrial Businesses and Uses

NAICS 3- digit code	Primary Industry	Industry Sub-Sector	Classification
622	Health Care and Social Assistance	Hospitals	Non-Industrial
623		Nursing and Residential Care Facilities	Non-Industrial
624		Social Assistance	Non-Industrial
711	Arts, Entertainment, and Recreation	Performing Arts, Spectator Sports, and Related Industries	Non-Industrial
712		Museums, Historical Sites, and Similar Institutions	Non-Industrial
713		Amusement, Gambling, and Recreation Industries	Non-Industrial
721	Accommodation and Food	Accommodation	Non-Industrial
722	Services	Food Services and Drinking Places	Non-Industrial
811		Repair and Maintenance	Industrial
812	Other Services (except Public Administration)	Personal and Laundry Services	Non-Industrial
813		Religious, Grantmaking, Civic, Professional, and Similar Organizations	Non-Industrial
814		Private Households	Non-Industrial
921		Executive, Legislative, and Other General Government Support	Non-Industrial
922		Justice, Public Order, and Safety Activities	Non-Industrial
923		Administration of Human Resource Programs	Non-Industrial
924	Public Administration	Administration of Environmental Quality Programs	Non-Industrial
925		Administration of Housing Programs, Urban Planning, and Community Development	Non-Industrial
926		Administration of Economic Programs	Non-Industrial
927		Space Research and Technology	Non-Industrial
928		National Security and International Affairs	Non-Industrial
999	Unclassified	Unclassified	

NAICS Codes	NAICS Title	
51	Information	
2111	Oil and Gas Extraction	
3332	Industrial Machinery Manufacturing	
3334	Ventilation, Heating, Air-Conditioning, and Commercial Refrigeration Equipment Manufacturing	
5418	Advertising & Related Services	
221114	Solar Electric Power Generation	
221115	Wind Electric Power Generation	
221116	Geothermal Electric Power Generation	
221117	Biomass Electric Power Generation	
221118	Other Electric Power Generation	
221119	Other Electric Power Generation	
323115	Digital Printing	
325180	Other Basic Inorganic Chemical Manufacturing	
325188	All Other Basic Inorganic Chemical Manufacturing	
325411	Medicinal and Botanical Manufacturing	
325412	Pharmaceutical Preparation Manufacturing	
325414	Biological Product (except Diagnostic) Manufacturing	
325520	Adhesive Manufacturing	
325910	Printing Ink Manufacturing	
325998	All Other Miscellaneous Chemical Product and Preparation Manufacturing	
326199	All Other Plastics Product Manufacturing	
332212	Hand and Edge Tool Manufacturing	
332216	Saw Blade and Handtool Manufacturing	
332618	Other Fabricated Wire Product Manufacturing	
333242	Semiconductor Machinery Manufacturing	
333314	Optical Instrument and Lens Manufacturing	
333315	Photographic and Photocopying Equipment Manufacturing	
333316	Photographic and Photocopying Equipment Manufacturing	
333318	Other Commercial and Service Industry Machinery Manufacturing	
333319	Other Commercial and Service Industry Machinery Manufacturing	
333912	Air and Gas Compressor Manufacturing	
333993	Packaging Machinery Manufacturing	
333999	All Other Miscellaneous General Purpose Machinery Manufacturing	
334111	Electronic Computer Manufacturing	
334112	Computer Storage Device Manufacturing	

### DCP Classification of NAICS Codes to Define TAMI Businesses and Uses

NAICS Codes	NAICS Title	
334118	Computer Terminal and Other Computer Peripheral Equipment Manufacturing	
334119	Other Computer Peripheral Equipment Manufacturing	
334220	Radio and Television Broadcasting and Wireless Communications Equipment Manufacturing	
334290	Other Communications Equipment Manufacturing	
334310	Audio and Video Equipment Manufacturing	
334412	Bare Printed Circuit Board Manufacturing	
334413	Semiconductor and Related Device Manufacturing	
334416	Electronic Coil, Transformer, and Other Inductor Manufacturing	
334417	Electronic Connector Manufacturing	
334419	Other Electronic Component Manufacturing	
334510	Electromedical and Electrotherapeutic Apparatus Manufacturing	
334511	Search, Detection, Navigation, Guidance, Aeronautical, and Nautical System and Instrument Manufacturing	
334512	Automatic Environmental Control Manufacturing for Residential, Commercial, and Appliance Use	
334513	Instruments and Related Products Manufacturing for Measuring, Displaying, and Controlling Industrial Process Variables	
334515	Instrument Manufacturing for Measuring and Testing Electricity and Electrical Signals	
334519	Other Measuring and Controlling Device Manufacturing	
334611	Software Reproducing	
334613	Magnetic and Optical Recording Media Manufacturing	
335122	Commercial, Industrial, and Institutional Electric Lighting Fixture Manufacturing	
335313	Switchgear and Switchboard Apparatus Manufacturing	
335999	All Other Miscellaneous Electrical Equipment and Component Manufacturing	
336412	Aircraft Engine and Engine Parts Manufacturing	
336413	Other Aircraft Parts and Auxiliary Equipment Manufacturing	
339112	Surgical and Medical Instrument Manufacturing	
339113	Surgical Appliance and Supplies Manufacturing	
443120	Computer and Software Stores	
454112	Electronic Auctions	
541330	Engineering Services	
541420	Industrial Design Services	
541511	Custom Computer Programming Services	
541512	Computer Systems Design Services	
541513	Computer Facilities Management Services	
541519	Other Computer Related Services	

NAICS Codes	NAICS Title	
541710	Research and Development in the Physical, Engineering, and Life Sciences	
541711	Research and Development in Biotechnology	
541712	Research and Development in the Physical, Engineering, and Life Sciences (except Biotechnology)	
561499	All Other Business Support Services	
621511	Medical Laboratories	
621512	2 Diagnostic Imaging Centers	

#### DCP Classification of NAICS Codes to Define Office-Based Businesses and Uses

3-Digit NAICS	Primary Industry	2007 NAICS US Title
511	Information	Publishing Industries (except Internet)
515	Information	Broadcasting (except Internet)
518	Information	Data Processing, Hosting and Related Services
519	Information	Other Information Services
521	Finance and Insurance	Monetary Authorities-Central Bank
522	Finance and Insurance	Credit Intermediation and Related Activities
523	Finance and Insurance	Securities, Commodity Contracts, and Other Financial Investments and Related Activities
524	Finance and Insurance	Insurance Carriers and Related Activities
525	Finance and Insurance	Funds, Trusts, and Other Financial Vehicles
531	Real Estate and Rental and Leasing	Real Estate
532	Real Estate and Rental and Leasing	Rental and Leasing Services
533	Real Estate and Rental and Leasing	Lessors of Nonfinancial Intangible Assets (except Copyrighted Works)
541	Professional, Scientific, and Technical Services	Professional, Scientific, and Technical Services
551	Management of Companies and Enterprises	Management of Companies and Enterprises
561	Administrative and Support and Waste Management and Remediation Services	Administrative and Support Services
813	Other Services (except Public Administration)	Religious, Grantmaking, Civic, Professional, and Similar Organizations
921	Public Administration	Executive, Legislative, and Other General Government Support
922	Public Administration	Justice, Public Order, and Safety Activities
923	Public Administration	Administration of Human Resource Programs
924	Public Administration	Administration of Environmental Quality Programs
925	Public Administration	Administration of Housing Programs, Urban Planning, and Community Development
926	Public Administration	Administration of Economic Programs
927	Public Administration	Space Research and Technology
928	Public Administration	National Security and International Affairs

## Appendix B – Prototypical Sites

Subsequent to publication of the Draft Scope of Work, DCP completed an analysis for the geographic submarkets and to determine the locations where a shift in hotel development from M1 to commercial or mixed-use districts is most likely; based on this analysis, DCP identified the following prototypical sites:

- Manhattan (See Figure 1) The prototypical site is located in a C5-3 zoning district and has a lot area of 1,998 sf. The site currently consists of an approximately 45-foot-tall mixed-use building, with 2,049 sf of residential space and 1,000 sf of commercial space. The building is not rent-stabilized. Under the No-Action condition, the site would be developed with an approximately 45-foot-tall building consisting of 2,049 sf of residential space, 2,000 sf of community facility space, and 762 sf of local retail. The built FAR would be 2.4. Under the With-Action condition, the site would be developed with a 355-foot-tall, 30,000 sf hotel (91 rooms) with an FAR of 15.0.
- Long Island City (See Figure 2) The site consists of two lots with a total area of 12,195 sf and is situated within a M1-5/R7-3 zoning district. Lot 17 contains an approximately 16-foot-tall, 6,000-square-foot single-story warehouse and Lot 15 consists of a 27-foot-tall, 8,560-square-foot single-story warehouse and small office building. Under the No-Action condition, the site would be developed with a 60,975-square-foot office building with a height of 105 feet and would have a built FAR of 5.0. Under the With-Action condition, the site would be improved with a 60,975-square-foot hotel (203 rooms) with a height of 75 feet and an FAR of 5.0.
- Jamaica (See Figure 3) The three prototypical sites consist of five lots > totaling 37,645 sf. Lots 10 and 12 are Site 3a, Lot 16 is Site 3b, and Lot 7 and 18 are Site 3c. The three sites are situated within a C6-3 zoning district. The lots contain a mix of warehouses, parking lots, and a store building and multi-story retail, with 12,848 sf dedicated to local retail and office space and 25,960 of warehouse space. Heights for the warehouses and store building range from approximately 16 feet to 28 feet. Under the No-Action condition, each site would be developed with a residential building containing retail space – a 145-foot-tall building on Ste 3a, a 135-foot-tall building on Site 3b, and a 230-foot-tall building on Site 3c. In total, the built FAR would be 8.0 and there would be 278,512 sf of residential space (279 market rate units, 70 voluntary affordable units), 22,648 sf of retail space, and 260 parking spaces. The With-Action condition would result in the development of three hotels totaling 225,870 sf, with 66 parking spaces. Sites 3a and 3b would each consist of a 125-foot-tall hotel development and Site 3c would consist of a 155-foot-tall hotel. The With-Action FAR would be 6.0.
- South Slope (See Figure 4) The prototypical site is located within a R6A zoning district and has a lot area of 3,512 sf. There is currently a 3,500-square-foot, one-story retail building occupying the site. The building has a height of approximately 10 feet. Under the No-Action condition, the site

would be developed into a 50-foot-tall, mixed-use building with 9,186 sf of residential space (11 market rate units, 3 voluntary affordable units), 1,350 sf of local retail, and 14 parking spaces. The built FAR would be 3.0. Under the With-Action condition, the site would be improved with a 30-foot-tall hotel totaling 7,024 sf (23 rooms) and 2 parking spaces. The With-Action FAR would be 2.0.

- Downtown Brooklyn (See Figure 5) The site is situated in a C6-4 zoning district and has a lot area of 4,640 sf. An approximately 28-foot-tall, multi-story retail building totaling 11,904 sf of commercial space currently exists on the site. Under the No-Action condition, a 205-foot-tall, 55,598-square-foot (66 units) residential building would be developed. The built FAR would be 12.0. In the With-Action condition, a 30-foot-tall, 46,400-square-foot hotel would be developed (155 rooms, 2 parking spaces). The With-Action FAR would be 2.0.
- Brownsville (See Figure 6) The site consists of two lots with a total area of 7,500 sf. The lots are in a C4-3 zoning district and contain an approximately 14-foot-tall retail building on Lot 228 and a 35-foot-tall mixed-use (retail and residential) building on Lot 230 totaling 9,450 sf of development. The built FAR is 1.0. There would be no change between the existing and No-Action conditions. The With-Action condition would result in the development of a 85-foot-tall, 25,500-square-foot hotel totaling 85 rooms. The With-Action FAR would be 3.4.
- Williamsburg (See Figure 7) The site consists of five lots situated in a M1-2/R6A zoning district with a lot area of 25,000 sf. Each lot contains a warehouse between approximately 18 to 22 feet tall, totaling 25,000 sf of industrial space. Under the No-Action condition, the site would be developed into a 75-foot-tall, 75,000-square-foot residential building containing 78 units and 47 parking spaces. The built FAR would be 3.0. Under the With-Action condition, the existing buildings would be converted into a 55-foot-tall, 50,000-square-foot hotel with 167 rooms and 21 parking spaces. The With-Action FAR would be 2.0.

In addition, DCP identified one conceptual site, which would be located in a M1-5M zoning district in Manhattan's Union Square area (see Figure 8). The site (Block 844, Lot 35) is currently used as a parking lot and has a lot area of 9,200 sf. There would be no change between the existing and No-Action conditions. Under the With-Action condition, a 95-foot-tall, 46,000-square-foot hotel would be developed, which would contain 139 rooms and have a FAR of 5.0.



Figure 1-1 Manhattan Prototypical Site Location Map

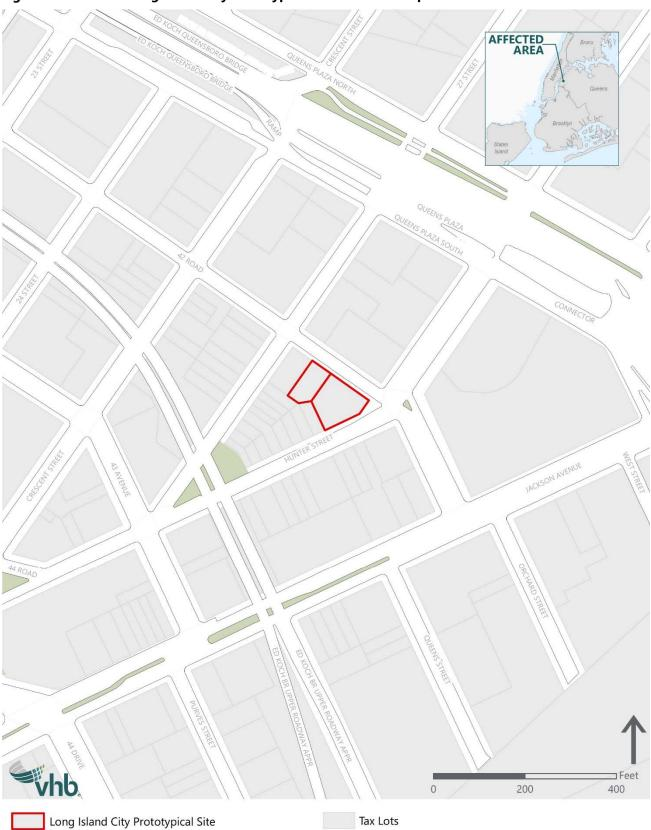


Figure 1-2 Long Island City Prototypical Site Location Map



Figure 1-3 Jamaica Prototypical Site Location Map

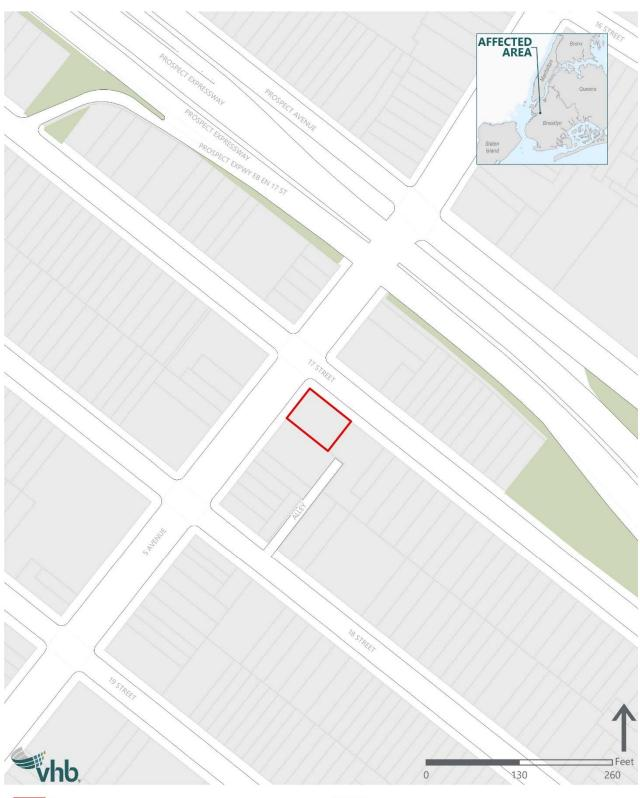
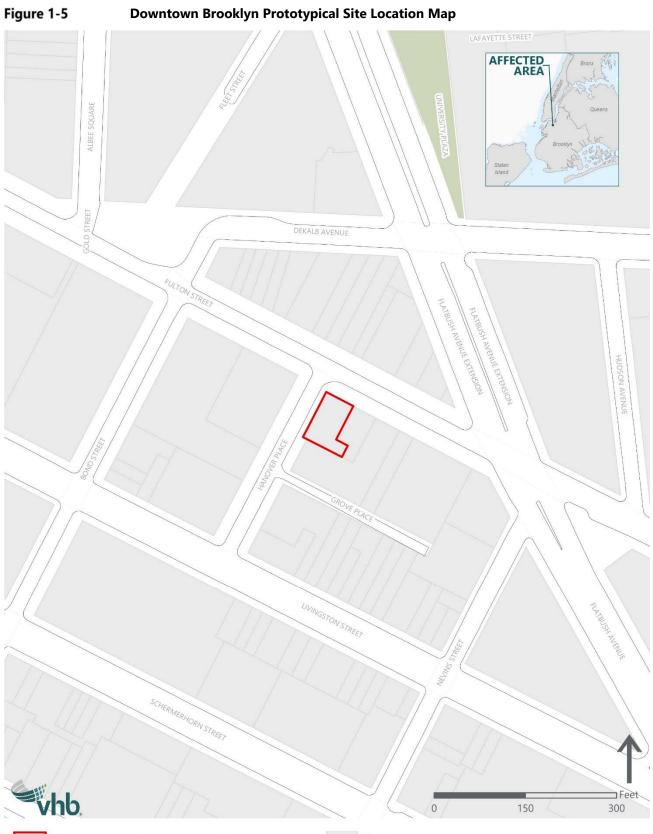


Figure 1-4 South Slope Prototypical Site Location Map

South Slope Prototypical Sites

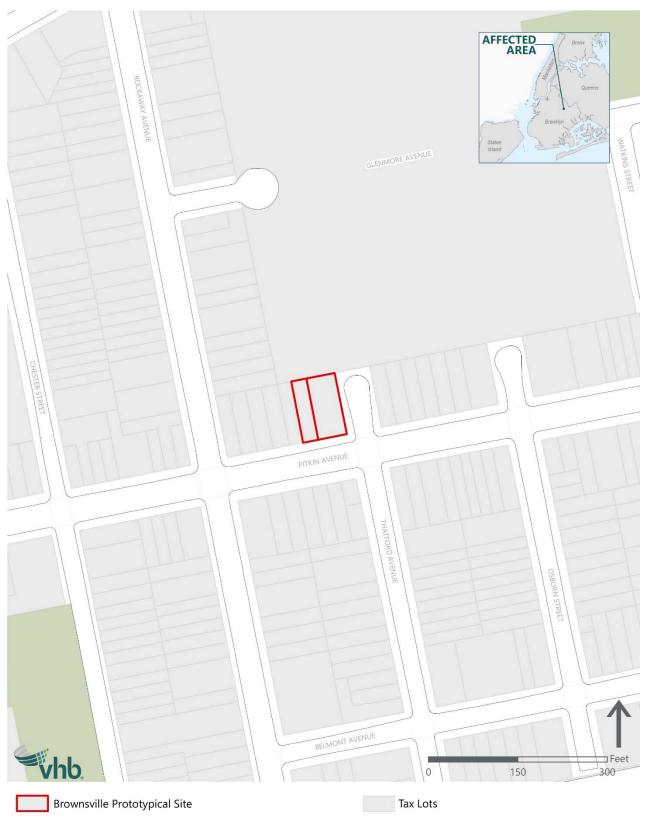
Tax Lots



Downtown Brooklyn Prototypical Site

Tax Lots





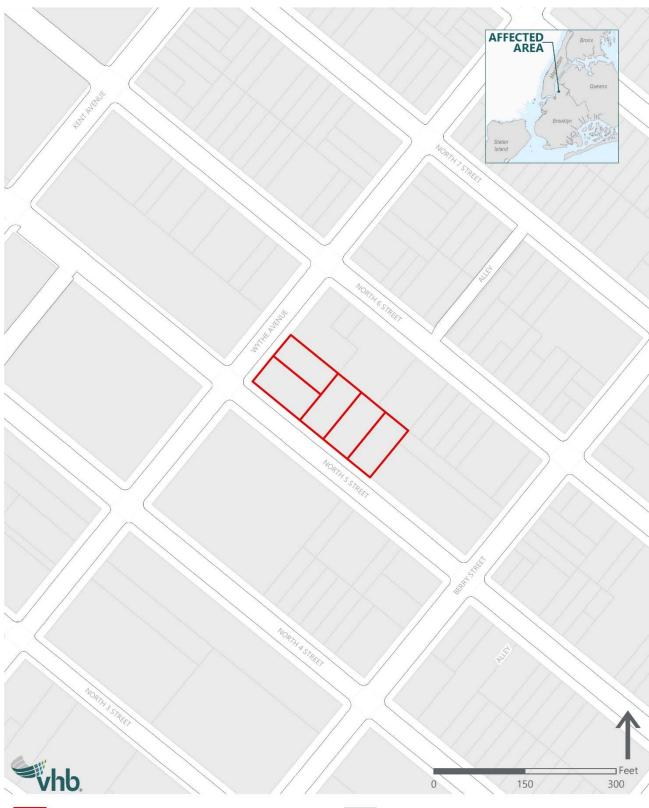


Figure 1-7 Williamsburg Prototypical Site Location Map

Williamsburg Prototypical Site

Tax Lots



Figure 1-8 Manhattan Conceptual Site Location

## Appendix C – Response to Comments

## M1 Hotel Text Amendment

## Final Scope of Work Response to Comments



New York City Department of City Planning CEQR No. 18DCP042Y ULURP No. N180349ZRY

PREPARED BY



VHB Engineering Surveying & Landscape Architecture PC

One Penn Plaza Suite 715 New York, NY 10119 212.695.5858

April 23, 2018

## 1.1

## Introduction

This document summarizes and responds to comments on the Draft Scope of Work, issued on September 25, 2017 for the Draft Environmental Impact Statement (DEIS) for the M1 Hotel Text Amendment project.

City Environmental Quality Review (CEQR) requires a public scoping meeting as part of the environmental review process. Oral and written comments were received during the public scoping meeting held by the New York City Department of City Planning on October 26, 2017. Written comments were accepted from issuance of the Draft Scope through the close of the public comment period, which ended at 5:00 PM on November 6, 2017. Appendix C contains the written comments received on the Draft Scope of Work.

**Section 1.2** lists the elected officials, organizations, and individuals that provided relevant comments on the Draft Scope of Work. **Section 1.3** contains a summary of these relevant comments and a response to each. These summaries convey the substance of the comments made, but do not necessarily quote the comments verbatim. Comments are organized by subject matter and generally parallel the chapter structure of the Draft Scope of Work. Where more than one commenter expressed similar views, those comments have been grouped and addressed together.

## 1.2

### List of Elected Officials, Organizations, and Individuals who commented on the Draft Scope of Work

#### **Elected Officials**

- 1. Jefferson Mao, on behalf of Manhattan Borough President Gale Brewer, oral comments received October 26, 2017 (Brewer)
- 2. Marty Algaze, on behalf of 75h District Assembly Member Richard Gottfried and 27th State Senate District Senator Brad Hoylman, oral comments received October 26, 2017 (Hoylman and Gottfried)
- 3. Catherine Nolan, State Assembly of New York, written statement dated October 31, 2017 (Nolan)

#### **Community Board**

- 4. Clive Williams, Queens Community Board 13, oral comments received October 26, 2017 (Williams)
- 5. Brooklyn Community Board 7, written statement dated November 6, 2017 (Brooklyn CB7)
- 6. Queens Community Board 1, written statement dated October 24, 2017 (Queens CB1)

- 7. Manhattan Community Board 5, written statement dated November 6, 2017 (Manhattan CB5)
- 8. Manhattan Community Board 4, written statement dated November 6, 2017 (Manhattan CB4)

### **Organizations and Interested Public**

- 9. April Finkelstein, written comments dated November 6, 2017 (Finkelstein)
- Jenady Garshofsky, on behalf of Pratt Center for Community Development Director Adam Friedman, oral comments received and written statement dated October 26, 2017 (Friedman)
- 11. Brian Gordon, written comments dated November 6, 2017 (Gordon)
- Armando Moritz-Chapelliquen, Campaign Coordinator for Equitable Economic Development with the Association for Neighborhood and Housing Development (ANHD), oral comments received and written statement dated October 26, 2017 (ANHD)
- 13. Pat Kirshner, oral comments received October 26, 2017 (Kirshner)
- 14. Sueanne Kim, on behalf of the Garden Lofts Corp. and the Flower District Association, oral comments and written statement dated November 6, 2017 (Kim)
- Justin Collins, Director of Strategic Partnerships and Development in the Southwest Brooklyn Industrial Development Corporation (SBIDC), oral comments received October 26, 2017 (Collins)
- 16. Paimaan Lodhi, on behalf of the Real Estate Board of New York, oral comments received October 26, 2017; written comments from REBNY dated November 6, 2017 (REBNY)
- 17. Judy Batalion, oral comments and written comments dated October 25, 2017 (Batalion)
- 18. Karen Rolnick, oral comments received October 26, 2017 (Rolnick)
- 19. Michael Sillerman (Kramer Levin Naftalis & Frankel LLP), on behalf of RP 1185 LLC, written statement dated November 6, 2017 (Sillerman)
- 20. Aaron Kurlander, on behalf of the Greater Jamaica Development Corporation (GJDC), written statement dated October 31, 2017 (Greater Jamaica Development Corporation)
- 21. Peter Elbaor, on behalf of the Flower District Association of New York, written statement dated November 6, 2017 (Flower District Association)
- 22. Akash Patel, written statement dated October 30, 2017
- 23. Michael Fogel, written statement dated October 12 and 13, 2017
- 24. Jai Patel, written statement dated October 24, 2017

# 1.3

### **Summary of Substantive Comments**

This section summarizes and provides a response to the substantive comments received on the Draft Scope of Work.

### **Purpose and Need**

c.1 The impact of new hotel construction is a threat to light manufacturing and other small businesses and encourages property owners to build hotels and not new permanent housing. (Hoylman and Gottfried)

*Response:* Comment noted. As discussed in the Purpose and Need section of the Scope of Work, the proposed action would allow for more balanced neighborhood growth. Subjecting hotels to a Special Permit would limit hotel construction in M1 districts to help encourage light manufacturing and other permitted uses.

c.2 We support the proposed text amendment. The proliferation of new hotels in the West 20s has had a horribly adverse effect on the neighborhood, eroding the community of residents and local businesses. Traffic congestion is terrible during construction and then again during operation of the hotels, with all the car, taxi and tour bus drop-offs and pick-ups. Outdoor patios with loud music at the hotels negatively affect life, as do the screams of drunken travelers. Hotels also pose a security threat and can be targets for terrorism. Air quality is compromised because of traffic and smokers. Most hotels are built quickly and inexpensively, with aesthetics as an after-thought. The hotels also block light in the neighborhood. (Batalion, Finkelstein, Gordon) We are greatly in support of the hotel special permit, out of concern for the population density, the

congestion, the effect on the cityscape and the quality of life and work. (Batalion, Finkelstein, Gordon, Kim, Kirshner)

Response: Comment noted.

c.3 Manhattan CB5 notes that M1 districts prohibit residential development and questions the goals and purpose of the zoning text amendment. Manhattan CB5 wishes to fully understand the mechanisms under which DCP and the current administration expect to fulfill these stated goals and purposes. Manhattan CB5 is concerned that any residential development will place an undue burden to our district, including our school system and our transit system. (Manhattan CB5)

*Response*: The proposed action would subject hotels in M1 districts to a site-specific special permit review. This would ensure that any land use conflicts created by a potential hotel are minimized. Introducing residential uses in M1 districts is not part of this action.

c.4 The proposed action is an unnecessary constraint on the rights of property owners to address a market condition that needs no correction, and appears to be motivated by factors unrelated to sound planning. The articulated Purpose and Need for the proposed action is that hotels have an advantage over [other] uses. However, no examples have been offered, and the problems encountered by other uses are largely a function of the zoning (e.g., excessive parking requirements for manufacturing uses).

The City claims that the zoning in M1 districts gives hotels a competitive advantage over most other permitted uses and detracts from opportunities for other kinds of development, including industrial, residential, institutional and other commercial uses. There is insufficient data to support those claims, and in fact the market shows that this is not the case. There has been virtually no construction of buildings designed for manufacturing uses, the demand for Class A office spaces is not in the areas where M1 districts are located, and the market is not constructing new Class B or C office space. The City should study reforms to the manufacturing district regulations that would eliminate or significantly relieve the burdens zoning places on the manufacturing uses, rather than restrict hotels. (REBNY)

*Response:* The scope of the proposed action is limited to requiring a special permit for new hotels within M1 districts. This would allow consideration of the appropriateness of proposed hotels in these areas. Given the disparate characteristics of M1 districts, the increasingly diminishing stock of buildable land in NYC and the availability of such land in these districts, more careful thought about hotel development is warranted at this time.

### **Proposed Action**

c.5 We are concerned about the proposal by CPC to approve special permits for new hotel construction on a case-by-case, site-specific basis. What criteria will be used for approving or denying these special permits? The language in the scoping document is vague. (Hoylman and Gottfried) Question is, how are you going to roll out these permits? Are there going to be strict requirements for the rolling out of these permits? (Williams) How can the special permit encourage architectural designs that are both progressive and distinctive as well as conform to the local aesthetic? (Kim) How can

the special permit guide new developments to create a more unified neighborhood through street furniture, street trees and publicly owned private spaces? How can a Special Permit preserve the diversity of ground-level retail uses? (Kim) How can the special permit mitigate traffic and parking issues (e.g. perhaps through shared nostanding zones during non-peak hours)? (Flower District Association) How can the special permit encourage mixed-use hotel development that preserves ground-level retail space and Class B and Class C space? How can the special permit encourage new developments to preserve the Flower District as a unique microdistrict? How can the special permit guide the look and feel of new development to retain traditional characteristics of the streetwall while encouraging innovative and quality architecture? (Flower District Association) (Manhattan CB5) The proposed action should include analysis of the standards and findings considered to revise land use controls that will create more contextual development. (Brooklyn CB7)

*Response:* The Special Permit will require the CPC to find that the project will not create potential conflicts with the surrounding area and will not impair neighborhood character. These decisions will be made after careful consideration based upon public review and recommendations received through the ULURP process. Measures to mitigate any identified impacts may be incorporated as conditions to the approval.

c.6 The proposed zoning would include a provision that, on the date of adoption, any existing hotel would be considered a conforming use, and any enlargement or extension of such hotel would not require the proposed special permit. We request that the zoning text provide a mechanism like the one in the recently adopted East Midtown zoning, which specifically allows for the vesting of hotel developments if an application of a building permit was filed and a partial permit issued by dates certain. We also request that existing hotels, including vested hotels, are allowed to further expand after the date of adoption of the zoning text, both through the transfer of floor area through zoning lot mergers, or through the plaza bonus. (Sillerman)

Response: Comment noted.

As indicated in the Final Scope of Work, a hotel existing within an M1 district on the date of adoption of the proposed action would be considered a conforming use, and a modest enlargement or extension of such hotel (less than 20% of hotel floor area) would not require the proposed special permit.

c.7 What is the timeline for the text amendment? If I am currently building a hotel in an M zone, can I continue as normal? Would a special permit be required to continue building once the new law is adopted? (Various) What is the anticipated timing of the adoption of these amendments? (Fogel, J. Patel) Is there a moratorium in place while this amendment is in place? (Fogel) At what point will hotel development in M1 zones no longer be as-of-right? (A. Patel) Would I require any special permit to continue building the structure once foundation is in and new law gets adopted? (J. Patel) How could the hotel special permit guidelines, if passed, influence projects that have already broken ground or that are in progress, such as 144 West 28th Street, which will be over forty stories high? (Kim)

*Response*: The timeline for any adoption of the proposed zoning text amendment, including any modifications thereto, is subject to a variety of factors that make an accurate estimation

impossible. Hotels currently under construction in M1 districts that have the necessary permits and have reached the requisite construction stage may continue to develop as per approved building plans. The zoning text amendment language that is ultimately adopted will determine the extent to which hotel developments in progress will be vested.

#### c.8 Does the special permit require union labor for construction and operations? (J. Patel)

*Response*: Zoning is based upon land use considerations, not the level of unionization. The proposal addresses only the potential land use and planning concerns associated with new hotel development and cannot address labor practices.

c.9 There is no data presented in the Draft Scope of Work that suggest it is necessary to continue to allow hotel development in the M1 areas near both JFK and LaGuardia airports as-of-right. For this reason, we urge the City apply the special permit across M1 areas, including the M1 sites in the proximity of JFK and La Guardia airports. These areas are also part of the City's 21 Industrial Business Zones, core industrial areas that play a crucial role in the broader city's industrial and manufacturing sector. We ask that the proposed special permit requirement include the off-airport JFK Industrial Business Zone (IBZ) territory in Springfield Gardens, Queens, just north of JFK airport. (Greater Jamaica Development Corporation)

To further understand the relationship between hotels in M1 areas and city airports, it is worth considering the following questions: One, what are the current occupancy levels at hotels in M1 areas around city airports? Two, how many hotel rooms in said M1 areas are utilized for public purposes? And three, is there a projected need for more hotels around JFK and LaGuardia? Does the current supply of hotels around airports meet current or projected demand? If the answer is "No," would the special permit prevent that gap from being met by the City's own stated analysis year of 2028? (ANHD)

*Response:* The proposed action seeks to allow for more balanced neighborhood growth within M1 districts that would assist to ensure opportunities for growth of viable industrial businesses in core industrial areas, while encouraging growth of other kinds of permitted uses in the rest of the district. Airport property and areas adjacent to airports provide essential airport services, and options for accommodations are among those necessary services. Thus, these areas are proposed to be exempt from the proposed action and would not be directly affected by the proposed action.

The Scope of Work refers to a study of the hotel industry, commissioned by DCP and prepared by economic consultant BJH Advisors. This study, referred to in the Scope of Work as the Consultant Report, is available from the DCP website at:

> www1.nyc.gov/assets/planning/download/pdf/plans-studies/m1-hotel-text/nychotel-market-analysis.pdf?r=a

The Consultant Report found that airports remain an important driver for hotel demand in the Borough of Queens.

c.10 I ask that portions of the Long Island City mixed-use area be designated as hotel-free zones to preserve the mixed-use nature of these communities. If they are not included,

as currently proposed, these areas will likely see an even greater increase in hotel uses. This is completely unacceptable and against previously stated New York City Planning Policies. DCP should work with Community Boards 1 and 2 in Queens to protect the manufacturing and commercial zones in these areas. (Nolan)

*Response:* The City is comfortable putting some limitations on hotel location and growth. It cannot limit all hotel growth without consequences. Hotels otherwise need to be able to freely locate throughout the City. The proposed special permit creates a reasonable balance between imposing limitations on hotels while continuing to allow them in appropriate locations.

c.11 As proposed, the new special permit will not apply in special districts. That is a problem. The EIS must address the need to control the proliferation of hotels more generally in the subarea of Manhattan below 59th Street. ...given trends they [hotels] will continue to be built in subareas below 59th Street. (Brewer)

*Response:* As indicated in the Scope of Work, "the proposed CPC special permit would apply to all M1 districts, excluding MX or paired M1/R districts, except for...:

> M1 districts with existing hotel special permit provisions, since appropriate controls for hotel development have already been implemented for these areas"

Travel and Tourism is very important to New York City. Tourism has become a major City industry. Last year New York City attracted over 63 million visitors, more visitors than Las Vegas, Orlando, or Los Angles. In 2016, it is estimated that visitors spent about \$43 billion supporting 384,000 jobs and generating \$11.5 billion in City and State taxes. As a major industry that is important to the City's economy, the City must be cautious about where to impose additional limitations on hotel development. Hotels are an appropriate use in most commercial districts, particularly in Manhattan, which receives the majority of both leisure and business visitation.

C.12 Queens CB1 voted to recommend that the scope of the DEIS be changed to apply the same special permit process to hotels proposed in commercial districts as well as in M1 zoning districts. If the proposed special permit process is limited to M1 districts, hotel development will shift to other commercial districts that now serve surrounding residential neighborhoods. (Queens CB1) In Queens Community District 1, most commercial corridors were rezoned to C4-2A and C4-3 districts that now permit hotels as-of-right, and plans were filed in September 2017 for a new hotel on 31st Street at 30th Avenue. The intent of rezoning these streets to mixed-use and higher density districts was to direct growth along these streets, encouraging mixed-use buildings with housing above continuous ground-floor local retail uses. Permitting hotels along local commercial streets without considering neighborhood context or compatibility with established retail uses causes conflicts with new residential development already taking place in these areas. (Queens CB1)

*Response:* The proposed action is limited to M1 districts and seeks to allow for more balanced neighborhood growth, facilitating the growth of viable industrial businesses in core industrial areas, while encouraging growth of other kinds of permitted uses in the rest of the M1 districts. As such, expanding the proposed text amendment to limit hotels outside of M1 districts as well is beyond the scope of the proposed action. The Final Scope of Work,

however, does reflect that the EIS will analyze the anticipated shift of hotel development to commercial and mixed-use districts through seven prototypical sites located within certain geographic submarkets, including Long Island City and Jamaica in Queens; the exact locations of future as-of-right hotel development is unknown.

c.13 These conditions (potential for encouraging new light manufacturing/commercial uses) do not apply in Manhattan where M1 Districts have higher densities. Additionally, the Hotel Study states that Manhattan has reached saturation in hotel development due to the recent hotel boom. A hotel special permit in Manhattan seems unnecessary and should be excluded. (REBNY) We fail to see any merit in requirement a special permit for hotels in any of the M1 districts in Manhattan, given the absence of active industrial uses in Manhattan, and the appropriateness of locating hotels in high density commercial areas that are typical of Manhattan's M1 districts. (Sillerman)

#### Response: Comment noted.

c.14 We urge you to exempt the M1-6 district in NoMad from the special permit requirement. Hotels in this area have contributed to this area's successful revitalization, with many including a lively restaurant scene in their ground floors. The stated reasons for pursuing the special permit do not apply to NoMad: there are virtually no industrial uses within the M1-6 NoMad district and very little residential use. Hotels in NoMad have complemented the high density, lively mix of uses in NoMad. Further, the urban design concerns—that hotels are set back from the street line and out of context—have not been an issue in NoMad, where both the older and newer hotels are located in building built to the streetline. (Sillerman)

*Response:* Hotels may directly or indirectly detract from opportunities for other kinds of development by occupying vacant or underdeveloped sites that could have been available to other uses better equipped to fulfill neighborhood development objectives and needs. They may accelerate neighborhood change with the expansion of tourism-oriented uses. Given the varying characteristics of the city's M1 districts and the increasingly diminishing stock of buildable land in NYC, more careful thought about hotel development in these areas is appropriate.

c.15 The City should exclude areas that have special zoning provisions that already consider and address location-specific conditions and needs. This would capture Special Districts like Long Island City, SoHo, West Chelsea, and the Garment District, as well as M1-5A and M1-5B areas. (REBNY)

*Response*: As provided in the Scope of Work, the proposed special permit would not apply within M1 districts with existing hotel special permit provisions, since appropriate controls for hotel development have already been implemented for these areas. Otherwise, the proposed special permit is warranted within M1-zoned areas of existing special districts to ensure more thoughtful consideration of the appropriateness of hotels in these areas.

c.16 With regards to the public purpose exemption for hotels that will be used as temporary homeless shelters, how are these facilities defined? Will a hotel that contains 50 rooms and only allocates five rooms to house homeless individuals be considered to have met this requirement? (Collins) It is unclear whether any amount of rooms being used for a public purpose would exempt a hotel from the proposed special permit. (ANHD)

How many of the existing hotels in IBZs and M1 Zones would satisfy this public purpose exemption? (Collins) How many existing hotels in M1 areas allocate any percentage of their rooms for a public purpose? How large are the hotels that allocate any portion of their rooms for a public purpose? Are there specific areas of the city that have a higher concentration of hotels that use a portion of their rooms for a public purpose? (ANHD)

How will the City enforce the public purpose exemption? What will be done to ensure that a particular hotel has allocated and specified a percentage of rooms to housing homeless individuals? (Collins) How many hotels indicate during pre-development that some portion of their rooms will be used for a public purpose and is there an enforcement mechanism that ensures this use actually occurs post-development? (ANHD)

*Response:* Hotels developed "as-of-right" after the adoption of the proposed text amendment may only be operated for a public purpose and must have a contract with an oversight agency, typically the Department of Social Services (formerly Department of Homeless Services). If the owner of the property decided to change the use to a commercial hotel for the general public, it would need to seek a special permit to operate as a commercial hotel. The NYC Department of Buildings is the agency charged with enforcing the provisions of the NYC Zoning Resolution.

Developers of all hotels built in M1 district should be subject to the special permit C.17 process, and the proposed exemption for PPHs should be eliminated. (Manhattan CB4) Developing a zoning mechanism that assumes the public purpose/homeless facility use in the absence of a natural emergency is problematic. This exemption could be leveraged in future developments, making the text amendment largely ineffective at curbing hotel development in core industrial areas. (ANHD) We request clarification on the issue of the transition of hotels operated for a public purpose (PPH) to commercial hotels. We fear that a developer could build a PPH in an M1 district without going through a special permit process and then transition to operating as a commercial hotel, again without going through the special permit process. Once a PPH has been built in an M1 district, there will be a strong argument that there is no suitable use for the building other than as a commercial hotel. (Manhattan CB4) What happens after the homeless boom? There's always going to be homeless but what happens to these hotels who are now just primarily dedicated to housing the homeless? What happens when that boom kind of drops? What are they going to be converted to? (Williams) We are inviting you to talk to some concerned citizens, primarily in the Jamaica/Springfield area, to get some feedback as to the impact on their lives. (Williams)

*Response*: As indicated in the Scope of Work, since hotels operated for a public purpose are as-of-right and permitted under the current zoning; they would remain as-of-right with the proposed action and the future No-Action and With-Action conditions, and since these facilities would remain the same, no impact analysis is warranted. The Scope of Work notes that "any hotel operated for a public purpose that exists within M1 districts on the date of

adoption of the proposed action would be permitted to cease its public function and return to operating as a commercial hotel without seeking the proposed special permit." However, any new commercial hotel development in an M1 district that occurs after the date of adoption would be required to seek the proposed CPC special permit. The proposed zoning text amendment would continue to allow transient facilities exclusively for homeless families, but such new facilities could not also operate as a commercial hotel or operate as such when the homeless facility has ceased operating without first obtaining a special permit. The proposal is intended to address land use concerns associated with new commercial hotels but is neutral with regard to current policies for siting shelters. Additionally, the Scope of Work references the Administration's recently-released plan to address homelessness in the City, called "Turning the Tide," which involves a borough-based approach to shelter siting, as the City seeks to end shelter programs in cluster apartments and commercial hotels (NYC Office of the Mayor, 2017).

c.18 The number of hotels in Brooklyn CB7 has significantly increased in the past 10 years, with several converted or having rooms rented by the City's Department of Homeless Services to house homeless client populations from around the city. Brooklyn CB7 does not believe this type of emergency shelter is in the best interest of the homeless population; in addition, the existence of these facilities in Brooklyn CB7 will lead to conversion of existing transient hotels into public purpose exemptions, further increasing the numbers of homeless with the district beyond its fair share. (Brooklyn CB7)

It would be helpful to provide analysis of a prototypical hotel site with regard to the public purpose exemption if turned into housing for the homeless. This scenario is the Brooklyn CB7's worst-case scenario and should be considered in the EIS. (Brooklyn CB7)

Response: See Response to comment C.17.

Because of the public purpose exemption for transient hotels, which would bring a C.19 sizable new population into the area and cause increased demand for community facilities and services, the EIS should assess the impact of these facilities [homeless facilities] on educational facilities, libraries, health care facilities, day care centers and police and fire stations. An analysis of the public purpose exemption (using hotels as shelters) in the district should be provided, both in terms of departmental cost and city personnel required to accomplish it. (Brooklyn CB7) Hotels in Sunset Park and Greenwood Heights are being used for public purpose homeless shelters far in excess of its population when compared to the city as a whole. There has been a lack of transparency from DHS and HRA in notifying the community of shelter openings and room rentals in existing hotels. The Board has been made aware of violence in the facilities requiring police intervention, panhandling and quality of life offences, in addition to impacts on adjacent schools and parks. As these impacts result from the public purpose exemption, they must be analyzed as part of the EIS with regard to Fair Share criteria. (Brooklyn CB7)

*Response:* The proposed action would require a CPC special permit for new commercial hotels within M1 districts. Hotels used for a public purpose are currently permitted as-of-right and would continue to be permitted as of right in the With-Action condition—no

change is proposed. Therefore, an analysis of the potential impact of hotels operated for a public purpose is not warranted. See also response to comment C.17.

c.20 We have no problem with the number of rooms and the expansion that is taking place. It is where it's taking place and how it's taking place. We have seen a tendency of hotels just springing up in our communities that are simply putting up a structure and waiting on a contract. They wait on that contract to begin to satisfy the need of the homeless....it does drive this new industry of building hotels in certain communities. So our concern is in addressing this issue, have you taken into consideration requiring permits based on performance? (Williams) I'm all for providing shelter for homeless people, but we can't do it in this way. Just randomly, hotels going up and then they are converting to homeless shelters (Rolnick)

*Response:* See Responses to comments C.16 and C.17.

c.21 The EIS should study the unintended consequences of the proposed citywide zoning text amendment to BSA variance issuance from zoned use in M1 districts: Currently the hotel as-of-right use has been an important factor when we recommend denial of BSA variances to allow residential development; if a hotel use is no longer as-of-right, hardship cases may be easier to get approved, dangerously depriving the community of an opportunity to mitigate impact of residential development. (Manhattan CB5)

*Response*: BSA variances are discretionary actions, and in both the No-Action condition and the With-Action condition, BSA would continue to be able to use discretion to determine where such development may be appropriate. The community may comment on any application that is before BSA.

c.22 How can a special permit preserve the ability of property owners to seek the most economically productive uses of the assets while respecting needs of the commercial tenants and residents? (Flower District Association) We ask that the City evaluate mechanisms that preserve property owners' ability to seek the best and highest use of their property during property transactions and redevelopments. (Kim) As an example, a mixed-use hotel development may be an appropriate alternative to an outright ban in some contexts. (Kim)

*Response*: The proposed CPC special permit would require new commercial hotels in M1 districts to undergo a public review as part of the CPC special permit process. The needs of commercial tenants and residents can be expressed through the public review process and will be taken into consideration by the CPC when considering a special permit application. Should a property owner determine that a commercial hotel would be the most economically productive use for a property, the special permit process will provide discretion for the CPC to respond to these concerns; currently, hotels can be developed without discretionary approval (as-of-right) in M1 districts.

### **Analysis Framework and RWCDS**

c.23 The geographic submarkets for Brooklyn are currently divided into North Brooklyn, Downtown, Gowanus, Red Hook, and South and East Brooklyn. We ask that you consider separating Sunset Park from the rest of southeast Brooklyn for purposes of this analysis, as it contains a unique industrial area and a concentration of significant hotel construction within a small radius. If possible, we would also support the examination of the Southwest Brooklyn IBZ as one cohesive unit, including Sunset Park, Red Hook, and Gowanus and analyze the impact of hotels both existing and future in this area as a whole. (Collins)

*Response*: Comment noted. The Final Scope of Work reflects that the EIS will include an analysis of seven prototypical sites for the development of hotels outside of M1-districts, including one in South Slope, Brooklyn, near Sunset Park. The exact locations of future as-of-right hotels is unknown.

C.24 The Draft Scope of Work states that the proposed action will limit as-of-right hotel development by 45% in land area (Table 20). However, Table 24 states that the projected number of hotel rooms to be built is the same with and without action because the location of those hotel rooms would shift to remaining as-of-right areas. This analysis is incorrect because the Analytical Approach is flawed. The Draft Scope of Work's With-Action condition did not conduct a simple soft-site analysis to determine whether or not the remaining as-of-right land area could accommodate more development. The City should study in greater detail the availability of soft-sites outside of the proposed M1 restricted area. (REBNY)

*Response*: DCP commissioned economic consultant BJH Advisors to conduct a study of the Hotel Industry. Their study is available on the DCP Web page at:

http://www1.nyc.gov/assets/planning/download/pdf/plans-studies/m1-hoteltext/nyc-hotel-market-analysis.pdf?r=a

The study found that the Hotel Industry has greatly expanded over the last 10 years, adding almost 42,000 hotel rooms as the number of visitors to the City exploded. It is unlikely that this level of growth will continue. The study concluded that there would be a shift in hotel development from M1 districts to other zoning districts as a result of the creation of a special permit. The study did conclude that the ability of the City hotel market to continue to absorb new hotel rooms at the same rate at as has happened in the past is limited. The projected number of new hotel projects that are predicted to shift is not expected to be significant. Since the number of relocated projects is expected to be small due to limited market demand a soft site analysis was not viewed as appropriate. Further, as described in the *CEQR Technical Manual*, the proposed text amendment is a generic action—one that has wide application and covers an area so large that site-specific description is not appropriate.

For zoning text amendments that seek to limit existing uses permitted as-of-right and have wide applicability such as the proposed action, a series of representative sites that demonstrate the likely effects of the proposed zoning text amendment is more appropriate. As such, the analysis would be based on seven (7) generic prototypical sites, and each site will vary in terms of the hotel type, site size, and zoning district analyzed.

### **Specific EIS Impact Categories**

c.25 Hotels set back from the street create pedestrian quality of life issues in non-M1 districts as much as they do in the M1 districts. Therefore, an analysis framework that

doesn't address this spillover from M1 districts to adjacent ones in the Borough of Manhattan is missing a significant adverse impact. This bill should be considered under public policy, construction and socioeconomic conditions. (Brewer) Study the impact on residential and commercial uses in the area surrounding the M1 district. Study the impact on neighborhood character both within the M1 district and in the area surrounding the M1 district. (Manhattan CB4)

*Response:* The directly affected area is limited to M1 districts. Streetwall requirements of non-M1 districts that permit hotels vary based on the underlying zoning district requirements (and provisions of a special purpose district, if applicable). All new hotel development outside of the directly affected area will be required to meet the relevant provisions of the zoning district(s) and applicable special purpose district(s), if any. As indicated in the Final Scope of Work, the EIS will analyze seven prototypical sites outside of M1 districts within commercial and mixed-use districts, and it will provide a conceptual analysis of a site within an M1 district seeking the proposed special permit.

### c.26 The Scope of Work should address the proposed action's relationship and coordination with the following community based and city planning initiatives:

- > New Connections/New Opportunities: Sunset Park 197-a Plan
- > Southwest Brooklyn Industrial Business Zone;
- > Vision 2020 Comprehensive Waterfront Plan-DCP;
- > Sunset Park Waterfront Vision Plan NYC EDC;
- > NYCDEP Green Infrastructure Plan; PlaNYC-DCP;
- > DOT 10 Year Capital Plan;
- > Vision Plan for 4th Ave Corridor BBPO;
- > Brooklyn Waterfront Greenway;
- > NYC Special Initiative for Rebuilding and Resiliency;
- > South Brooklyn Marine Terminal;
- > Citywide Ferry Service;
- > Brooklyn Queens Streetcar;
- > Made in NY Campus at Bush Terminal NYC EDC;
- > Turing the Tide on Homelessness –NYC Mayor's Office. (Brooklyn CB7)

How does the proposed action take into account Brooklyn CB7's statements of district needs and budget priorities?

List all other federal, state or city planning initiatives, procedures and/or studies within 1 mile of the project site that may have an effect on the project's impact. (Brooklyn CB7)

*Response:* As provided in the Scope of Work, the EIS will include an analysis of the potential for a significant adverse impact to applicable City public policies as part of the Land Use, Zoning, and Public Policy analysis.

c.27 The impact on business, both hotel and adjacent industrial uses should be quantified. The impact on Sunset Park employment should be reviewed, in particular any possible

### effects on immigrant labor and local employment for people of color. (Brooklyn CB7) Study the impact to jobs, in terms of quantity but also quality, when hotels do get approved for development. (Manhattan CB5)

*Response:* As provided in the Scope of Work, the Socioeconomic Conditions chapter of the EIS will evaluate the potential for the proposed action to result in direct and indirect business and institutional displacement as well as adverse effects on specific industries.

C.28 Of great concern to us and our colleagues is the survival of another industry—the Flower District. There has been an enormous increase of new hotel construction in the Flower District. The development has dramatically reshaped the wholesale blocks of the area. Most of the hotels are very tall and very narrow buildings and are leading to the decline of the flower market by real estate interests that pay exorbitant costs to demolish the old industrial buildings and construct hotels in their place that, with asof-right privilege, can double and sometimes triple in height when compared to other buildings on the block. The hotels are also threatening the number of Class B and C commercial spaces in the area. They also adversely affect parking and traffic patterns in the district. The wholesale industry depends on deliveries, and the traffic combined with the increase in parking tickets has made doing business in the area untenable. (NYS Legislature/Hoylman and Gottfried) We are on the stupidest-looking block you've ever seen. And that is sort of on a character of the neighborhood point. (Kirshner)

*Response:* The proposed action would require any new commercial hotel proposed in M1 districts within the Flower District to apply for the proposed CPC special permit. CPC special permits provide the CPC with the authority to approve all or portions of a site plan, and respond to any conditions that arise during the environmental review process that is required as part of the special permit review process (i.e. potential impacts transportation, neighborhood character and air quality).

In conjunction with the grant of a hotel special permit, the proposed action would permit the CPC to prescribe conditions and safeguards, as it deems necessary in the specific case, in order to minimize the adverse effects of such hotel upon other property and the community at large.

As set forth in the Scope of Work, the EIS will analyze the potential effects of the proposed action on socioeconomic conditions, urban design, neighborhood character and transportation, among others, in accordance with the analysis guidance set forth in the *CEQR Technical Manual*.

#### c.29 Study the impact to the Flower District. (Manhattan CB5)

*Response*: The proposed action would require a site by site review for new hotels in the Flower District. It does not generally address potential impacts to the Flower District. See also response to C.28.

### c.30 Specifically study the impact to the Garment District that is in large part in a M1 Zone. (Manhattan CB5)

*Response:* The proposed action would require a site by site review for new hotels in the Garment District. It does not generally address potential impacts to the Garment District. See also response to comment C.28.

### c.31 One of the biggest problems facing the industry is the proliferation of new hotels in the streets that make up the historic garment industry. One of the recommendations in the report is to institute hotel restrictions as part of the new Special Garment Center District zoning changes. (Hoylman and Gottfried)

*Response:* The Special Garment Center District is part of a separate, unrelated planning effort. The proposed action would ensure that in the event any new hotel is proposed within an M1 district, including in the Special Garment Center District, the CPC would have discretion to grant a special permit and would be permitted to prescribe conditions and safeguards, as it may deem necessary in the specific case, to minimize the adverse effects of such hotel upon other property and the community at large.

### c.32 Study the impact of the proposed text amendment on C zoning districts within Manhattan CB5. (Manhattan CB5)

*Response*: The number of new hotel projects that are predicted to shift as a result of the proposed action is not expected to be significant. Since the number of relocated projects is expected to be small due to limited market demand, an analysis of hotel development in C districts in CB5 was not viewed as appropriate. As reflected in the Final Scope of Work, the EIS will include an analysis of seven prototypical sites for the development of hotels outside of M1 districts, including one in midtown Manhattan. The exact locations of future as-of-right hotels is unknown.

### c.33 Study the impact on schools given that the school district (Manhattan School District 2) serving Manhattan CB5 is already catastrophically overcrowded. (Manhattan CB5)

*Response:* As reflected in the Scope of Work, the EIS will evaluate the possible effects of the proposed action on schools in accordance with the guidelines set forth in the *CEQR Technical Manual* as part of the community facilities analysis.

#### c.34 Study the impact to the already overburdened transit system (Manhattan CB5)

*Response:* As reflected in the Scope of Work, the EIS will evaluate the possible effects of the proposed action on transportation, including transit services, in accordance with the guidelines set forth in the *CEQR Technical Manual* as part of the transportation analysis.

### c.35 Study the impact to urban design and more specifically to the neighborhood character, as well as street activation (setback rules, retail). (Manhattan CB5)

*Response*: As indicated in the Scope of Work, the EIS will analyze the potential for land use/zoning, urban design and neighborhood character impacts, among others, in accordance with the guidelines set forth in the *CEQR Technical Manual*.

### c.36 Study and anticipate the type of development (e.g., manufacturing, commercial class B, C office space) that M1 districts will most likely see with the proposed zoning text amendment (Manhattan CB5)

*Response:* As indicated in the Scope of Work, the proposed hotel special permit in M1 districts would allow for more balanced neighborhood growth, facilitating the growth of viable industrial businesses in core industrial areas, while encouraging growth of other kinds of commercial, and in limited instances residential, uses in other light manufacturing districts. Many hotels in M1 districts are located in more mixed-use M1 districts, with moderate or very limited industrial activity. These districts often have active non-industrial uses, including retail, office, and even some non-conforming residential uses. The proliferation of hotels, and the visitors they draw, may not present the same direct conflicts with the surrounding neighborhood as do hotels in active industrial areas, but their development may be at the expense of other uses that could better serve the surrounding community.

Many of the hotels in mixed-use industrial areas are located in Manhattan or other areas with a predominantly commercial character, despite their industrial zoning. These areas may be better suited for local services, offices, health care, or education. Accordingly, the proposed action would simply enable the kinds of uses that could otherwise locate in these areas as-of-right to continue to do so but without having to compete with as-of-right hotel development.

### c.37 Consider the impact on the residents. Because in the areas of light manufacturing, there are going to be residents, and these residents are going to be directly impacted by the structures that are put there and by the residents that are going to be put there. And usually, it's a combination of some tourists and a lot of homeless people. (Williams) [Land Use, Zoning and Public Policy, Neighborhood Character]

*Response:* Residential development is currently not allowed as-of-right in M1 zoning districts. Hotels operated for a public purpose are currently permitted as-of-right within M1 districts and would continue to be permitted in the With-Action condition. After the adoption of the proposed action, if a hotel in a M1 district constructed and operated for a public purpose later wishes to convert to a commercial hotel, a special permit would be required, as described in the Scope of Work. If a hotel operated for a public purpose existing on the date the proposed action is adopted ceases its public function, the hotel could operate as a commercial hotel without a special permit, as described in the Scope of Work.

Further, as indicated in the Scope of Work, the EIS will analyze the potential for land use/zoning/public policy and neighborhood character impacts, among others, in accordance with the guidance set forth in the *CEQR Technical Manual*.

c.38 While hotel development has implications for uses beyond manufacturing, the City should examine the use of special permits in non-manufacturing areas. That should not delay the currently proposed special permit. (Friedman)

*Response*: The requested study is beyond the scope of the proposed action.

## c.39 Our questions and concerns focus on three areas: Potential for industrial business displacement, logistical impacts of hotels on business operations and the exemption of facilities used as temporary homeless shelters. (Collins)

*Response:* The proposed action would introduce new requirements for hotels to develop on land within M1 zoning districts, thereby better preserving land zoned for other uses permitted as-of-right in M1 districts such as commercial and/or industrial businesses, as described in the Scope of Work.

The EIS will analyze the potential for the proposed action to result in significant adverse socioeconomic impacts related to direct and indirect industrial business displacement. The potential logistical impacts of hotels on adjacent properties within M1 districts will be considered in the Conceptual Analysis section of the EIS.

With respect to temporary homeless shelters, see response to comment C.17.

c.40 We ask the City to study the specific existing impact of the construction of hotels in areas with a concentration of M1 properties such as 39th Street in Brooklyn, with regard to both logistical challenges such as truck access, mobility, conflicts with nonindustrial traffic and increases in rent. (Collins)

*Response:* The EIS will examine seven generic prototypical sites that will be used to analyze the shift of new hotel development from M1 to commercial and mixed-use districts. One of these prototypical sites will be from the Southern and Eastern Brooklyn geographic submarket. One additional prototypical site will be selected for conceptual analysis of a hotel in an M1 district that would require a special permit in the With-Action condition.

c.41 Since the Draft Scope of Work assumes that hotel development will move to other commercial districts, the City should study how that may negatively impact the availability of Class B/C office space as well as housing, since residential is allowed in several commercial districts. In addition, as the City anticipates that the proposed action will funnel all future hotel development into the remaining districts, an area that is half as large as the current footprint, the City should study the impact that this will have on the character of those neighborhoods in the future. (REBNY)

*Response*: As provided in the Scope of Work, the EIS will analyze the potential for the proposed action to result in a significant adverse impact to socioeconomic conditions and neighborhood character, among others impact categories, in accordance with the guidelines set forth in the *CEQR Technical Manual*.

c.42 The proposed action would severely constrict where as-of-right development can occur, and it is reasonable to expect hotel room rates to increase or for hotel development to shift to New Jersey to meet the steady demand. The City should study the broader economic impacts to the tourism industry as a result of the proposed action. (REBNY)

*Response:* As indicated in the Scope of Work, the EIS will assess the potential for the proposed action to result in a significant adverse impact on land use and socioeconomic conditions in accordance with the guidelines set forth in the *CEQR Technical Manual*. It should be noted that, in the study commissioned by DCP, referred to in the Scope of Work

as the Consultant Report (see response to comment C.9) the inventory of new hotels has greatly expanded over the last 10 years, adding almost 42,000 hotel rooms. It is unlikely that this level of growth will continue. The study did conclude that the ability of the City hotel market to continue to absorb new hotel rooms at the same rate at as has happened in the past is limited. The projected number of new hotel projects that are predicted to shift from M1 districts to other districts that allow hotels as-of-right is not expected to be significant.

c.43 The City needs to study the impact of the proposed action on short-term rentals, whether the demand would be a catalyst for more conversions to transient use, and the possible loss of affordable housing units. (REBNY) Study the impact on Airbnb and similar short-term, non-hotel rentals throughout the City, and on the potential loss of housing units because of the expansions of these uses due to a supply of hotel rooms that lags demand. (Manhattan CB4)

*Response*: As stated above, the City has added 42,000 hotel rooms in the last ten years. The demand for new hotel rooms is not expected to exceed supply. The proposed action is not likely to affect short-term non-hotel rentals.

- c.44 The EIS should study how developing a hotel in an M1 district may result in impacts as follows:
  - > The displacement from an M1 district of manufacturing or industrial uses not permitted in other nearby districts.
  - > The impact on neighborhood character both within the M1 district and in the area surrounding the M1 district.
  - > The impact on pre-existing residential and commercial uses in the M1 district.
  - > The impact on future affordable housing planned for development in a M1 district. (Manhattan CB4)

*Response:* As reflected in the Final Scope of Work, the EIS will include a conceptual analysis of a special permit site which will evaluate the potential for the proposed action to result in significant adverse impacts to land use, zoning and public policy, socioeconomic conditions and neighborhood character, among other impact categories, in accordance with the guidelines set forth in the *CEQR Technical Manual*.

# c.45 With constant construction in the district, how can a special permit encourage developments to work with the community to set and enforce noise and work rules that correspond with the localized characteristics of the neighborhood? (Kim)

*Response:* The proposed action would not induce new demand for construction, but may have the potential to shift commercial hotel construction that would occur in M1 districts in the No-Action condition to districts where commercial hotels would continue to be permitted as-of-right under the With-Action condition. As such, as provided in the Scope of Work, the EIS will assess the potential for the proposed action to result in significant adverse construction impacts, including construction-induced noise.

It should also be noted that the proposed action would permit the CPC to prescribe conditions and safeguards in conjunction with the grant of special permits as it deems

necessary in the specific case, in order to minimize the adverse effects of such special permit upon other property and the community at large.

C.46 Given NoMad's successful revitalization, due in large part to the opening of new hotels, the City's proposal to require a special permit for hotels in M1 zoning district, which would apply to a significant portion of NoMad, is a grievous error. The cost and lengthy process involved in applying for a special permit, and the unpredictability for success, would most surely deter property owners from further converting existing, underused buildings into hotels, or in constructing new hotels. The renaissance of NoMad would be halted as a result. That potential adverse impact should be studied. (Sillerman)

*Response*: The general area around Madison Square Park is zoned with C5 and C6 districts, which are districts that would continue to permit transient hotels on an as-of-right basis. As indicated in the Scope of Work, the EIS will analyze the potential impacts of the proposed action on land use, zoning and public policy and socioeconomic conditions, among others.

# c.47 Please provide analysis of how the text of the proposed action will discourage hotel construction and if there are other zoning and/or land use alternatives that would achieve the same goal. (Brooklyn CB7)

*Response*: As described in the Scope of Work, the proposed action would allow new hotel construction in M1 districts only with discretionary approval from the CPC. Other permitted uses within M1 districts would continue to be permitted as-of-right without required discretionary CPC approval. Alternatives will be discussed and evaluated in the EIS.

#### c.48 Study the impact of hotel plaza bonuses in M1 districts on neighborhood character. (Manhattan CB4)

*Response*: Under the proposed action new hotels in M1 districts will be subject a site-specific special permit review. The potential effects of a proposed hotel on neighborhood character will be considered as part of the special permit review, which will also be subject to its own environmental review. As reflected in the Scope of Work, the EIS will include a conceptual analysis to understand how the new special permit could be utilized and to generically assess the potential environmental impacts that could result from a hotel development in a M1 district pursuant to the special permit, including impacts to neighborhood character.

c.49 The urban design impact of hotels is based on outdated height and bulk controls that discourage street wall alignment and enable out-of-scale height factor development. The No Action analysis in the EIS should focus on the impact of continued hotel development on the dense urban character of Brooklyn CB7. (Brooklyn CB7)

*Response:* Studying the effects of existing zoning on hotel development and form is beyond the scope of the proposed action. See also response to comment C.28.

### **Alternatives**

### c.50 Alternative options should be added that explore a more expansive application of the hotel special permit. (Brewer)

*Response:* As reflected in the Scope of Work, alternatives to the proposed action will be discussed and evaluated in the EIS. The purpose of an alternatives analysis is to examine reasonable and practicable options that avoid or reduce project-related significant adverse impacts while achieving the goals and objectives of the proposed action. See also response to comment C.12.

# c.51 The City should study an alternative based on the number of room keys. There is likely some linkage between the number of keys and the effect on neighborhood character, which is a consideration for the proposed action. (REBNY)

*Response:* This proposed alternative would not be consistent with the purpose and need of the proposed action since recent development in M1 zones includes a range of both small and large hotels and a concentration of small hotels could have similar land use effects as a large hotel.

### c.52 Once supply and demand reaches equilibrium, hotel growth can be expected to grow at an organic rate. The City should study an Alternative that limits the applicability of the hotel special permit to a certain period of time. (REBNY)

*Response:* If it is determined that a CPC Special Permit is no longer an effective tool for the regulation of hotels in M1 districts or is otherwise no longer warranted, the CPC can initiate a zoning text amendment to remove the special permit at that time.