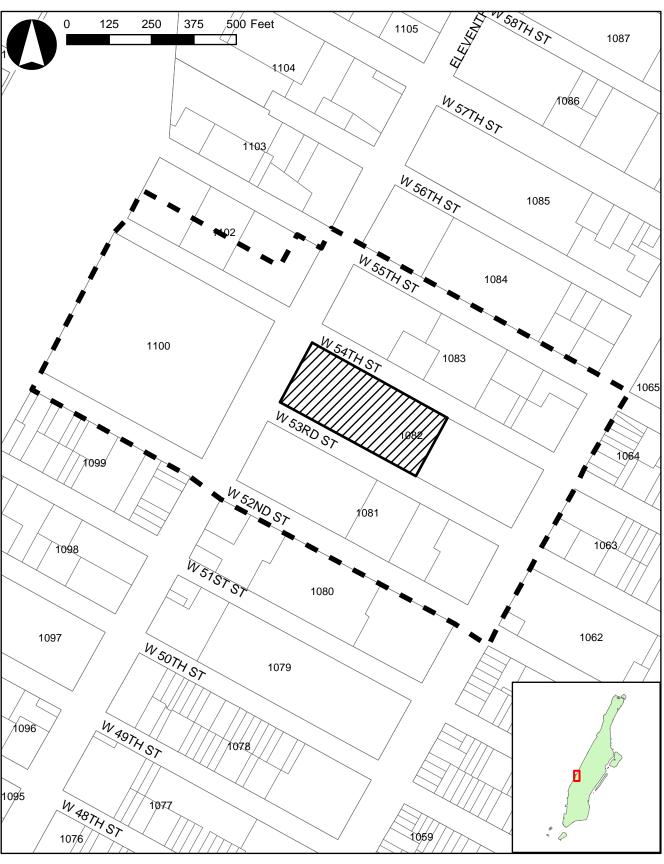
Urban Design and Visual Resources Study Area



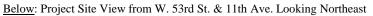




Above: Project Site View from W. 53rd St. Looking Northwest




Above: Project Site View from W. 54th St. Looking Southwest





Below: Project Site View from W. 54th St. & 11th Ave. Looking Southeast



770 Eleventh Avenue Mixed-use Development Rezoning EIS



<u>Above</u>: AT&T Switching Tower along 10th Ave. View from 10th Ave. & W. 53rd St.

<u>Below</u>: AT&T Switching Tower along W. 54th St. View from Harborview Terrace Houses parking lot on W. 54th St.





<u>Above</u>: AT&T Switching Tower View from W. 53rd St. East of 10th Ave

<u>Below</u>: AT&T Switching Tower View from 11th Ave. Project Site in the foreground



770 Eleventh Avenue Mixed-use Development Rezoning EIS



<u>Above</u>: W. 55th St. north side from midblock toward 11th Ave. Harborview Terrace Houses basketball court (foreground); Cadillac building (background).

<u>Below</u>: W. 55th St. south side from midblock toward 11th Ave. Archstone West 54th north building (foreground); Harborview Terrace Houses south tower (mid); Clinton Towers (background).





<u>Above</u>: W. 55th St. north side from midblock toward 10th Ave. Harborview Terrace Houses north tower (foreground); The Westport (background).

<u>Below</u>: W. 55th St. south side from midblock toward 10th Ave. Harborview Terrace Houses south tower (foreground); Archstone West 54th north building (mid); walkup buildings (background).



770 Eleventh Avenue Mixed-use Development Rezoning EIS



<u>Above</u>: W. 54th St. north side from midblock toward 10th Ave. Harborview Terrace Houses (foreground); commercial buildings (mid); Archstone West 54th (background)



<u>Above</u>: W. 54th Street north side from 11th Ave. toward midblock Clinton Towers (foreground); Centro Maria (background)

Below: W. 54th St. north side, Centro Maria (opposite project site)



Below: W. 54th St. north side, Clinton Towers (opposite project site)



770 Eleventh Avenue Mixed-use Development Rezoning EIS



<u>Above</u>: W. 53rd St. south side from midblock toward 10th Ave. TanaSaybert Printing facility (foreground); Archstone Clinton, north tower (mid-ground); Archstone Clinton theatre portion (background)

Below: W. 53rd St. south side, Flats and Old School (opposite project site)



<u>Above</u>: W. 53rd St. south side from midblock toward 11th Ave. Parking lot (foreground); Flats and Old School (background)

Below: W. 53rd St. south side, TanaSaybert Printing facility, parking lot



770 Eleventh Avenue Mixed-use Development Rezoning EIS



<u>Above</u>: W. 52nd St. north side from midblock toward 11th Ave. TanaSaybert Printing building (foreground partially shown); midblock commercial buildings (mid); Clinton Parkview (background).

 $\underline{Below} \colon W.$ 52nd St. south side from midblock toward 11th Ave. Clinton Manor (foreground); walkup buildings (background)





<u>Above</u>: W. 52nd St. south side from 10th Ave. toward midblock. 501 W. 52nd St. (foreground); Archstone Clinton north tower (mid); TanaSaybert Printing building (background).

<u>Below</u>: W. 52nd St. south side from midblock toward 10th Ave. Clinton Manor (foreground); Archstone Clinton south tower (mid); 2 6-story buildings (background)



770 Eleventh Avenue Mixed-use Development Rezoning EIS



<u>Above</u>: 10th Ave. west side looking north from W. 52nd St. 5-story brick building and low-rise portion of Archstone Clinton; AT&T Switching Tower (background).



<u>Above</u>: 10th Ave. west side looking south from W. 55th St. 5-story brick building and Archstone West 54th south building; AT&T Switching Tower (background).

Below: 10th Ave. east side looking south from W. 53rd St. PS 111 playground



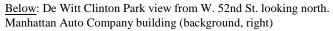
Below: 10th Ave. east side looking north from W. 54th St. 1- to 7-story buildings.



770 Eleventh Avenue Mixed-use Development Rezoning EIS



<u>Above</u>: De Witt Clinton Park: view from northeast corner of W. 53rd St. & 11th Ave. (adjacent to the project site)



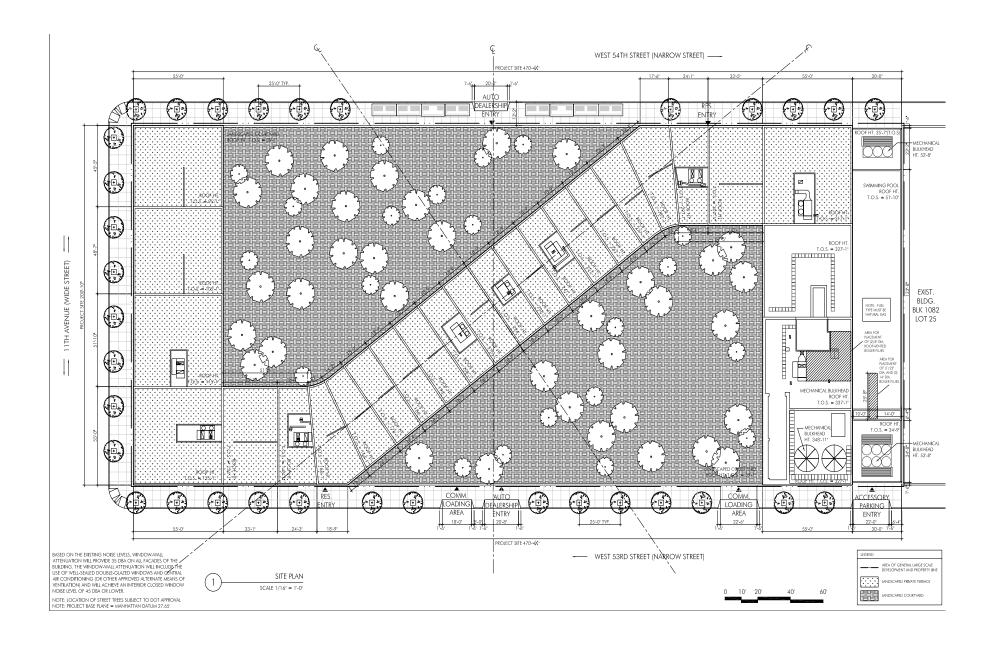


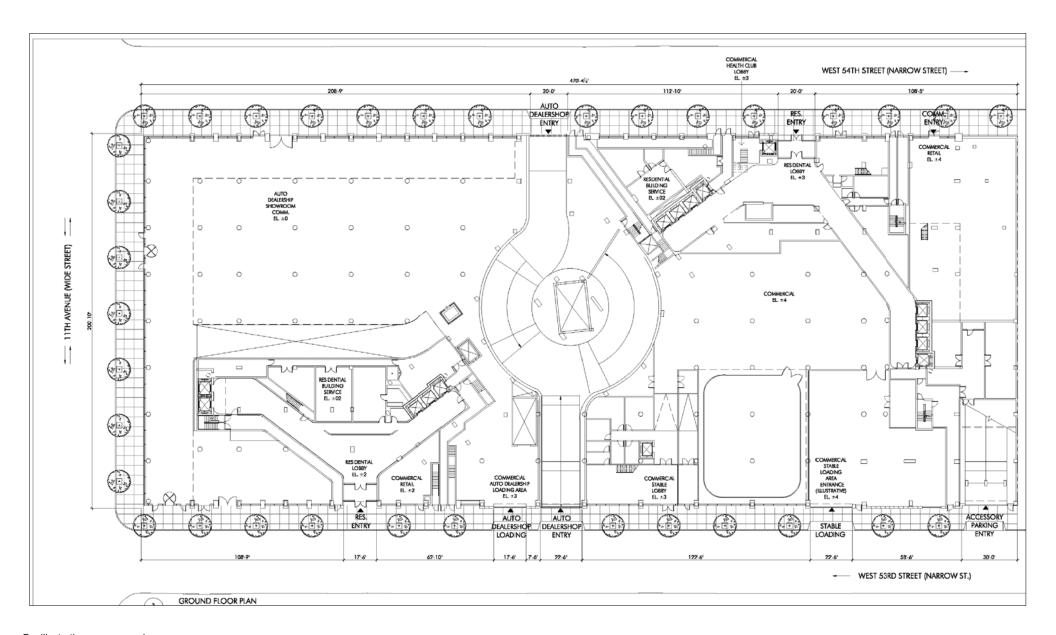
Above: De Witt Clinton Park view from W. 54th St. looking east

Below: De Witt Clinton Park view from W. 54th St. looking south.




770 Eleventh Avenue Mixed-use Development Rezoning EIS






For illustrative purposes only





770 Eleventh Avenue Mixed-use Development Rezoning EIS



770 Eleventh Avenue Mixed-use Development Rezoning EIS

Figure 8-12b





For illustrative purposes only

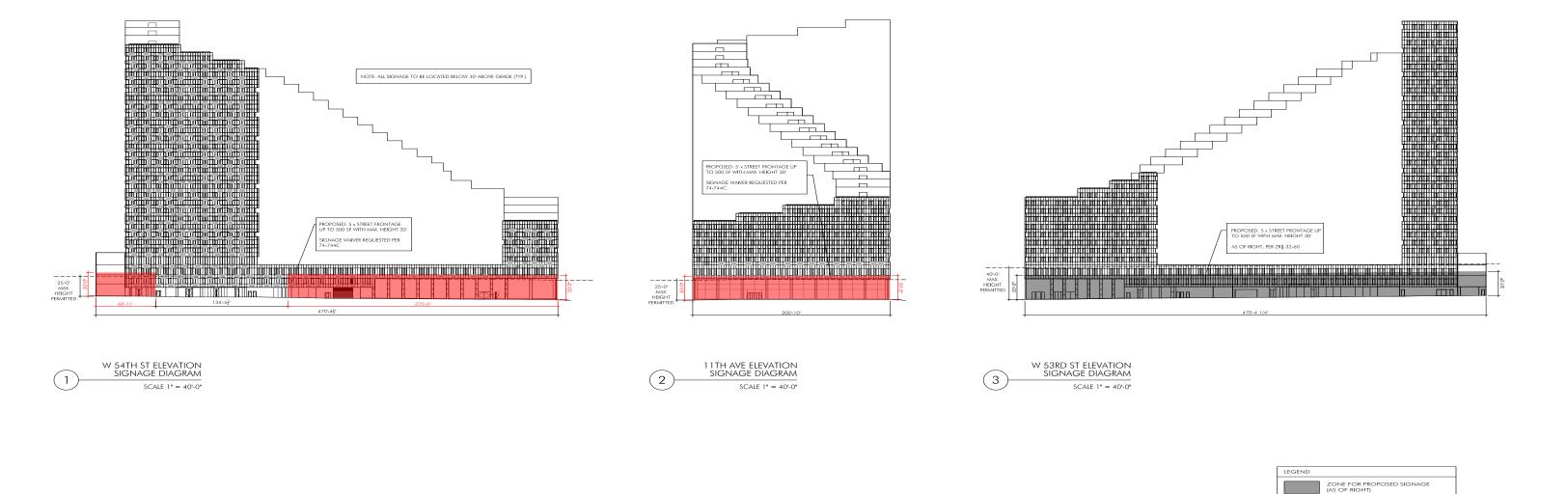




54TH ST. VIEW LOOKING WEST



53RD ST. VIEW AT STABLES



NOTE: PROJECT BASE PLANE = MANHATTAN DATUM 27.65'



Note: For Illustrative Purposes Only