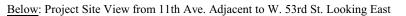


Above: Project Site View from W. 53rd St. Looking Northwest





<u>Above</u>: Project Site View from W. 53rd St. Adjacent to 11th Ave., Looking North

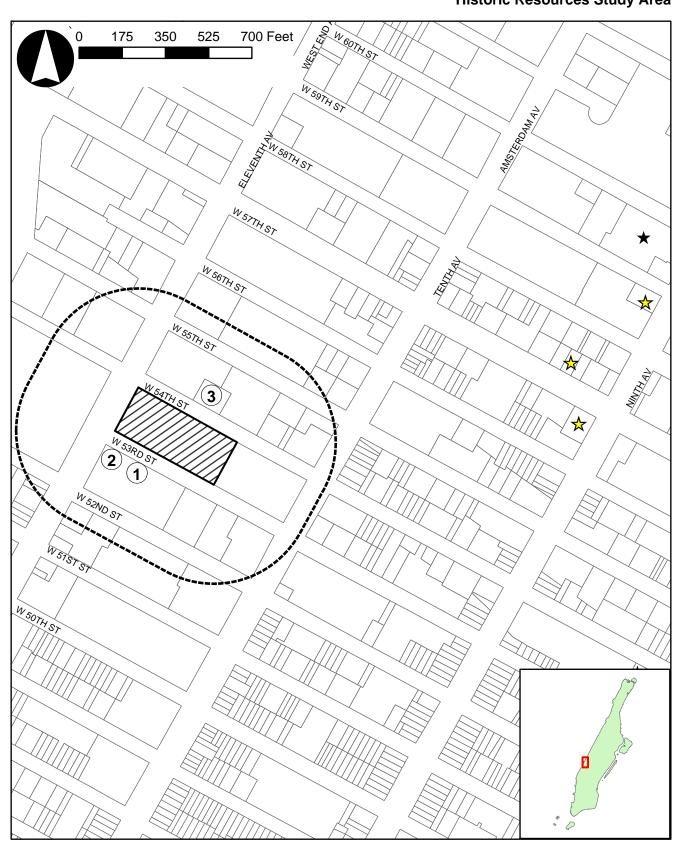


770 Eleventh Avenue Mixed-use Development Rezoning EIS

Below: Project Site View from W. 54th St. & 11th Ave. Looking Southeast



Figure 7-1 Project Site (Summer 2007)



Legend	2	Study Area Eligible Historic Resource (See Table 7-1)
Project Site	*	State/National Register of Historic Places
400-foot Radius	☆	NYC Designated Landmark



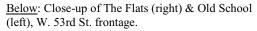
<u>Above</u>: formerly The Emerson, now The Flats, 554 W. 53rd St. Frontage along 11th Ave., 7-story building at the left (building at the right is Clinton Parkview, building at far left is Clinton Towers)



Above: formerly St. Ambrose Church, now Centro Maria, 539 W. 54th St.



<u>Above</u>: formerly The Emerson, now The Flats, 554 W. 53rd St. (right) & the former 53rd St. Industrial School, now the Old School, 552 W. 53rd St. (left), as seen from the project site.





770 Eleventh Avenue Mixed-use Development Rezoning EIS

Below: Close-up of The Old School (Flats at far right)



Figure 7-3 Eligible Historic Resources: 552 & 554 W. 53rd St. and 539 W. 54th St. (Summer 2007)