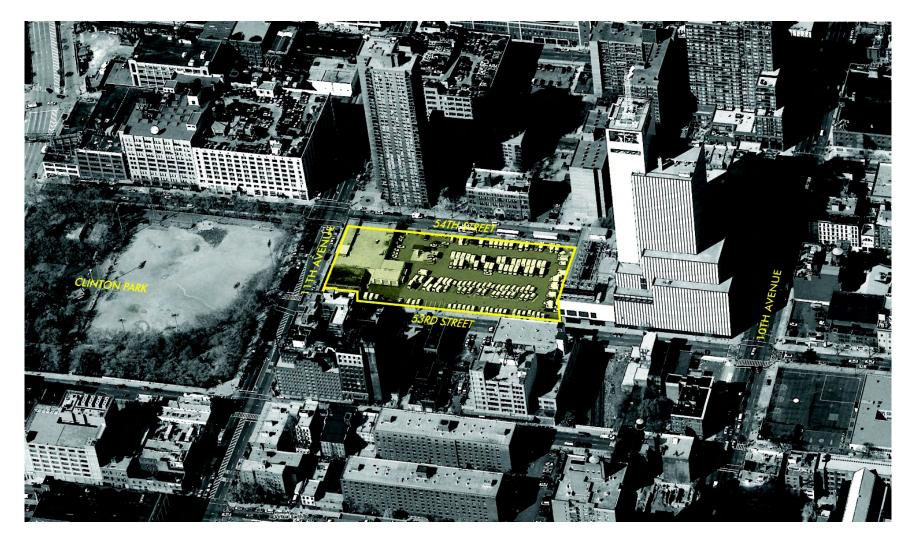
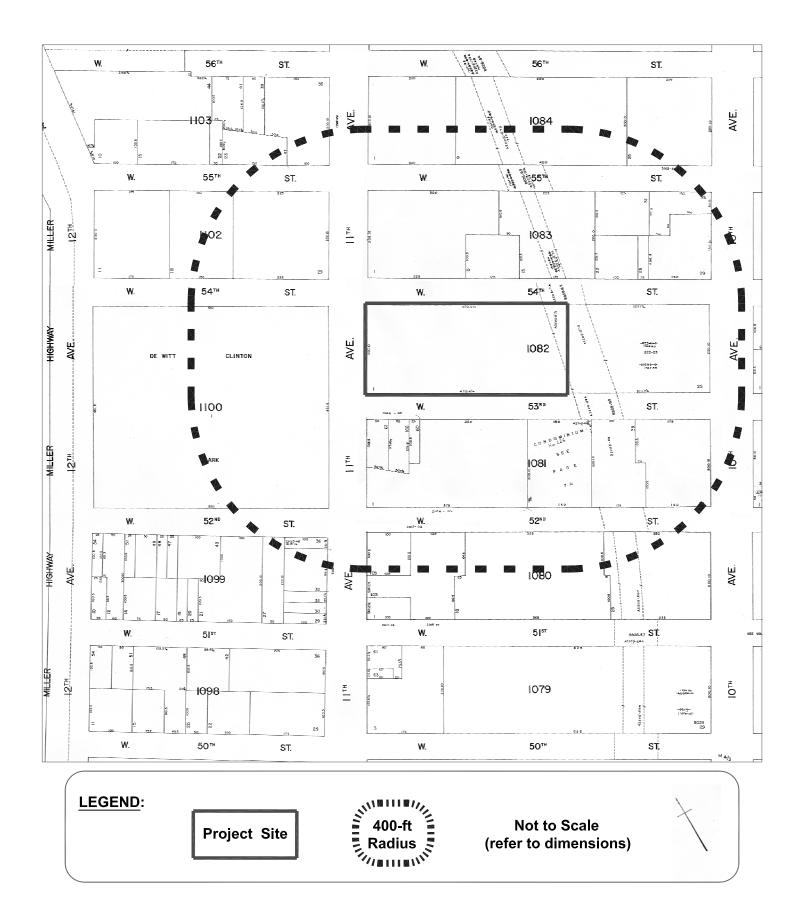
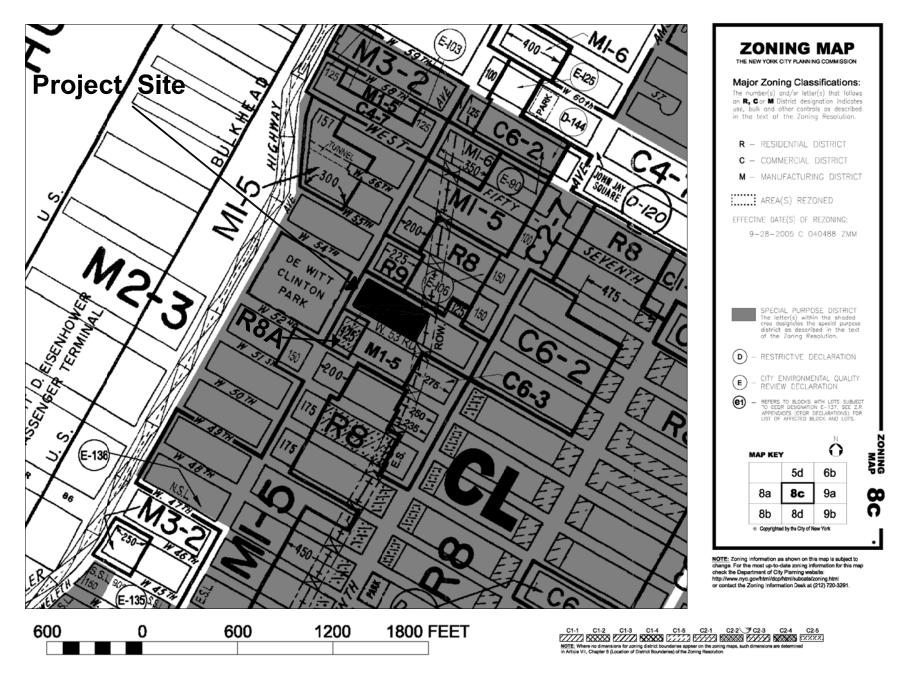


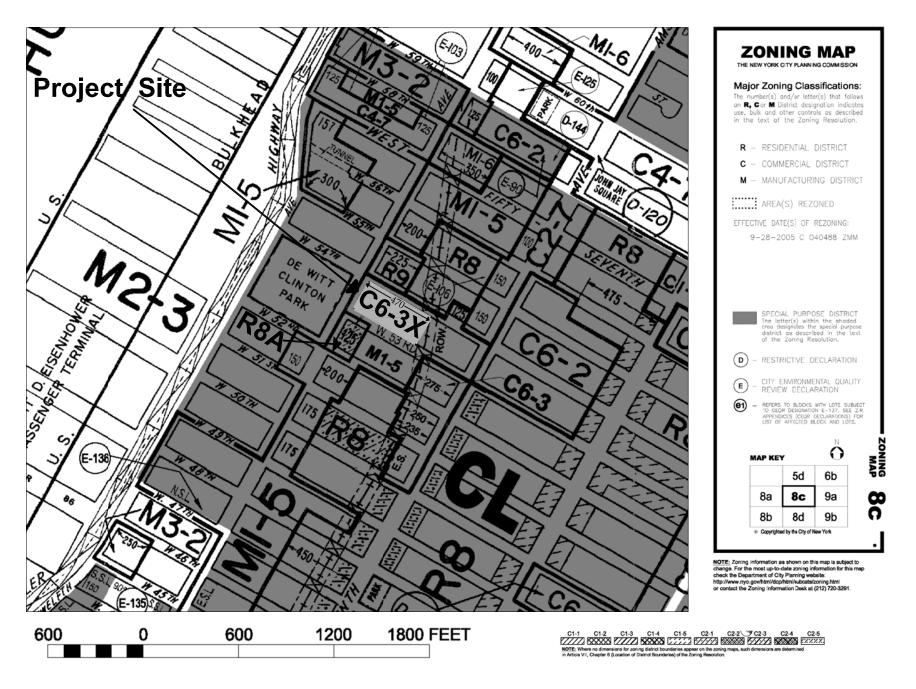
770 Eleventh Avenue Mixed-use Development Rezoning EIS

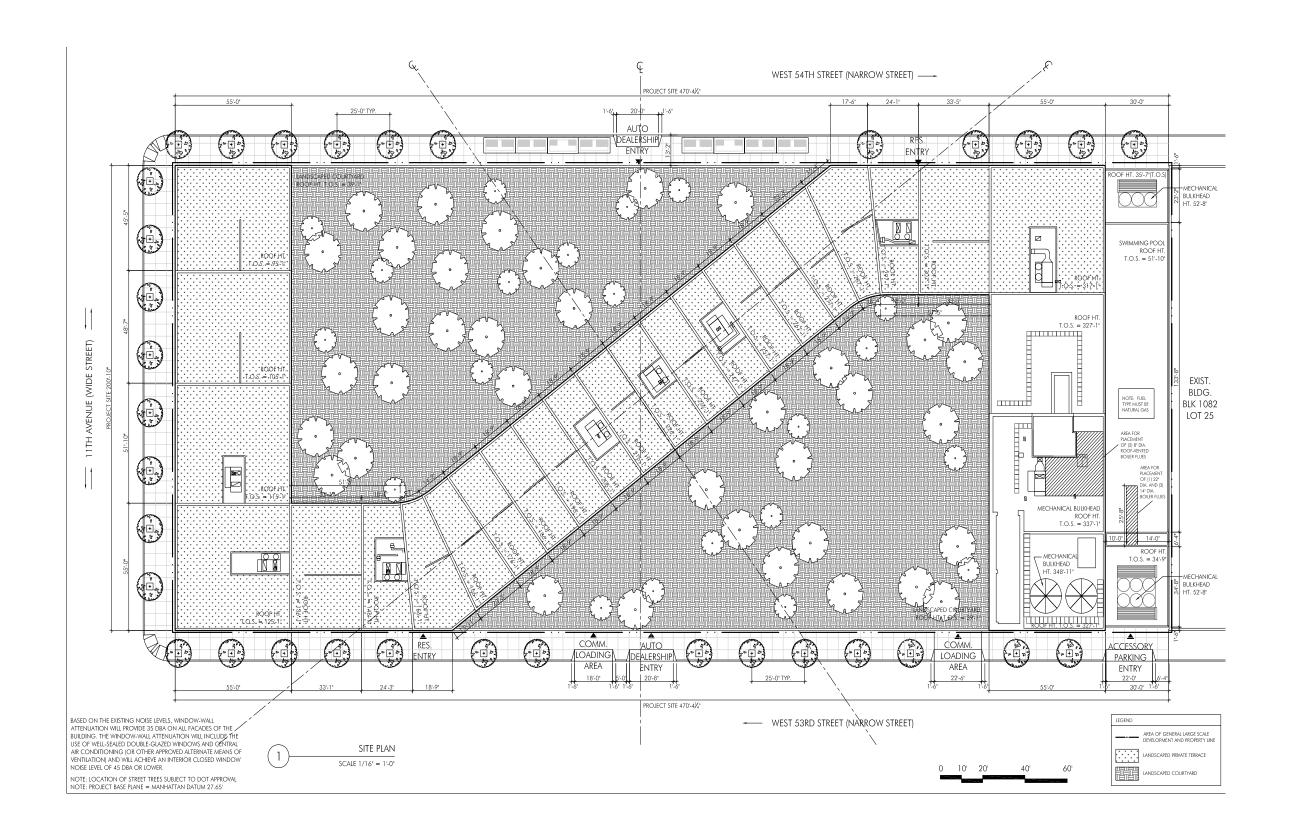


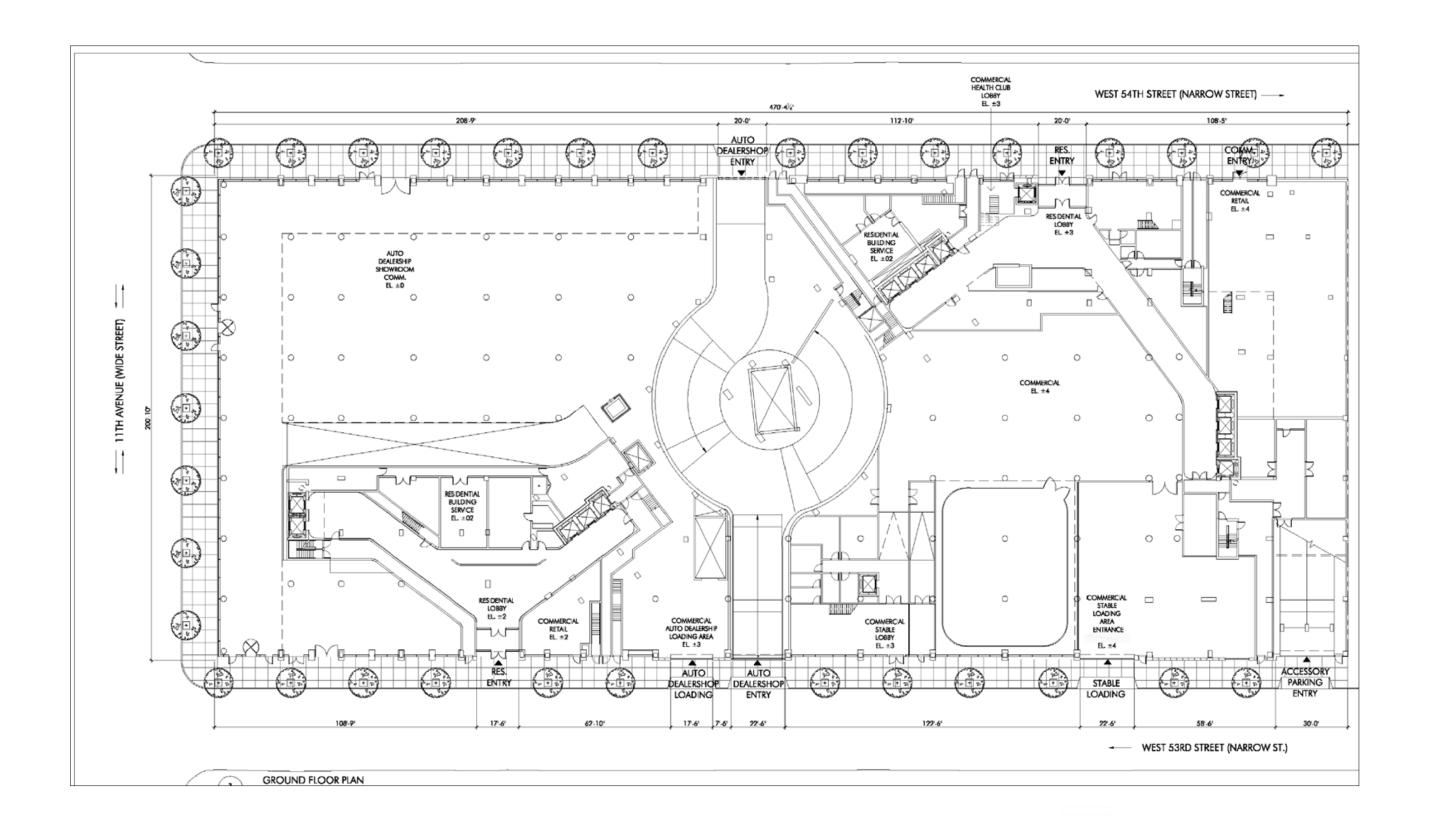
Note: Project Site (as visible from this view) is shaded in yellow. The site perimeter is rectangular. Photo taken during occupancy of the site by Verizon, which ended in May 2007.













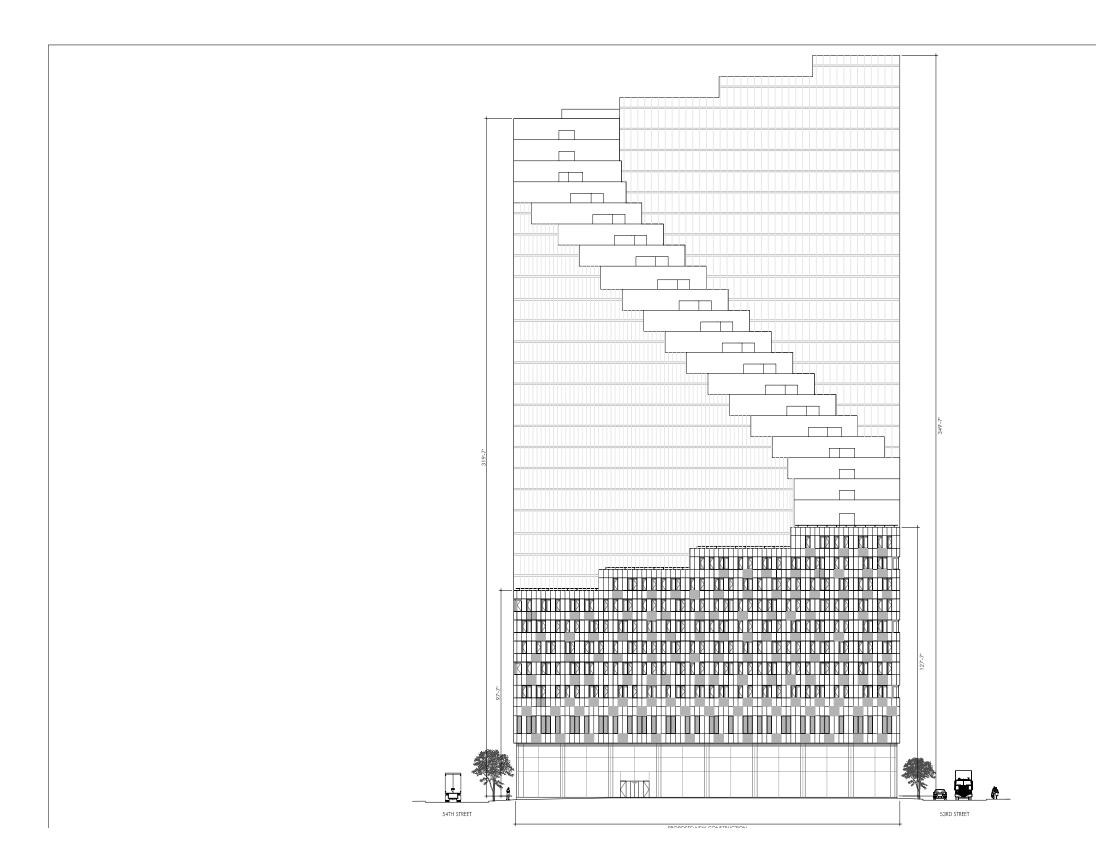
770 Eleventh Avenue Mixed-use Development Rezoning EIS

Figure 1-8a



770 Eleventh Avenue Mixed-use Development Rezoning EIS

Figure 1-8b







W53rd & 11TH AVENUE VIEW (DUSK)



W53rd & 11TH AVENUE VIEW (DAY)

For illustrative purposes only

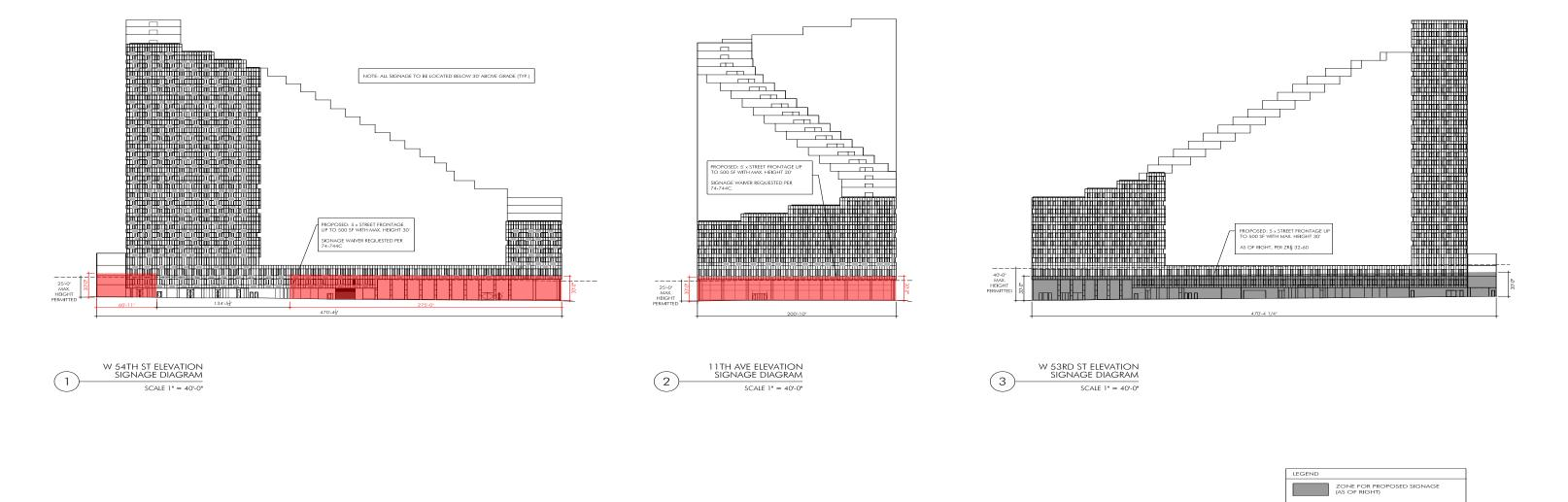




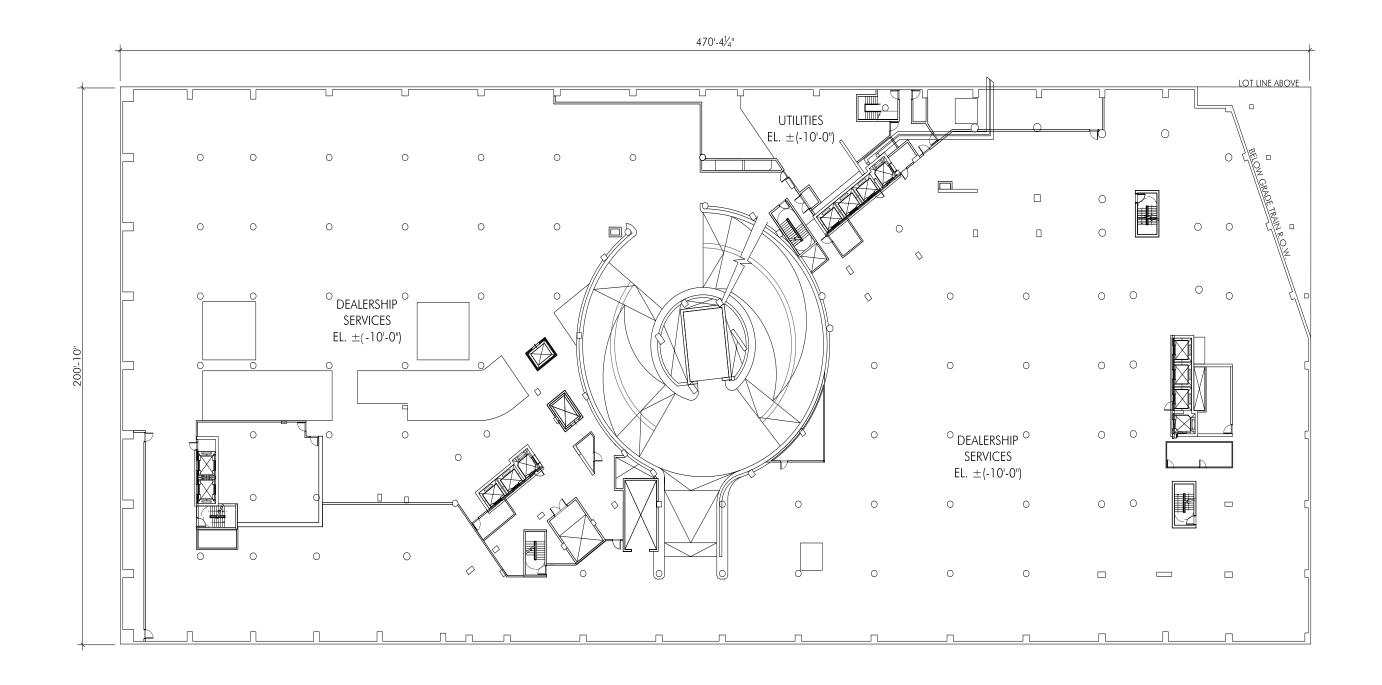
54TH ST. VIEW LOOKING WEST

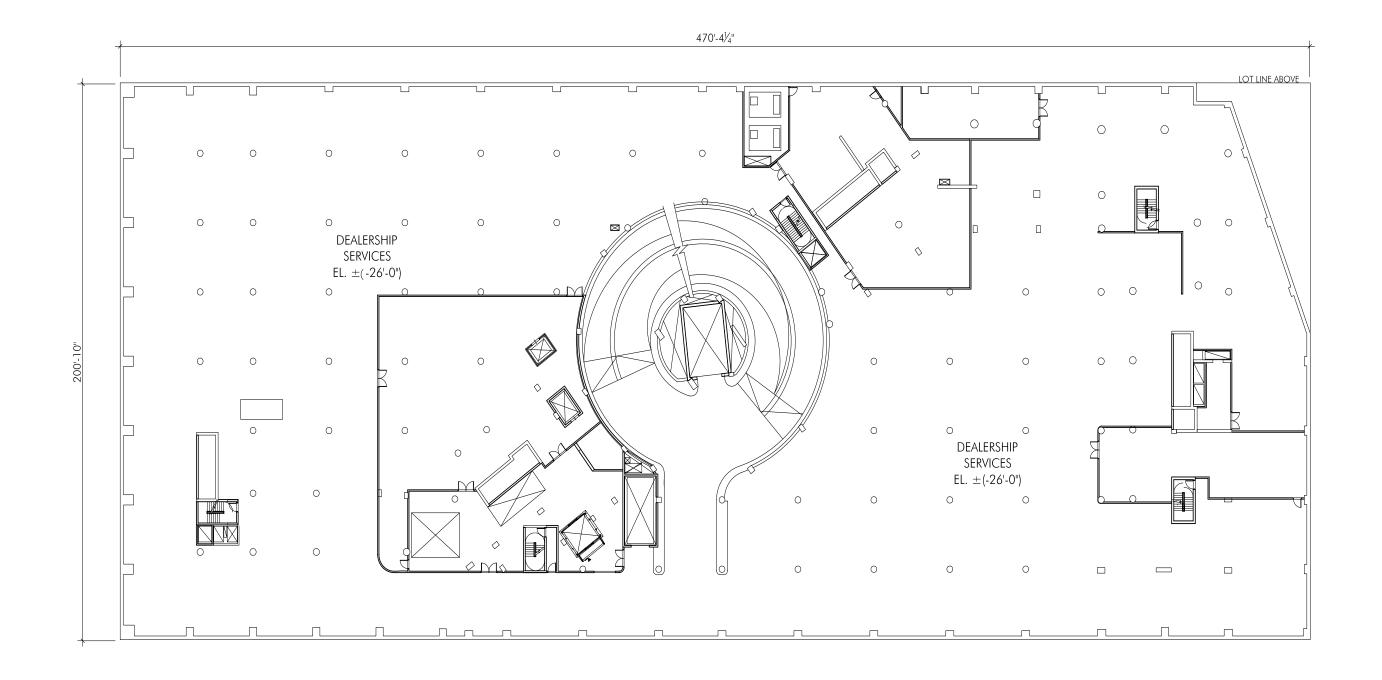


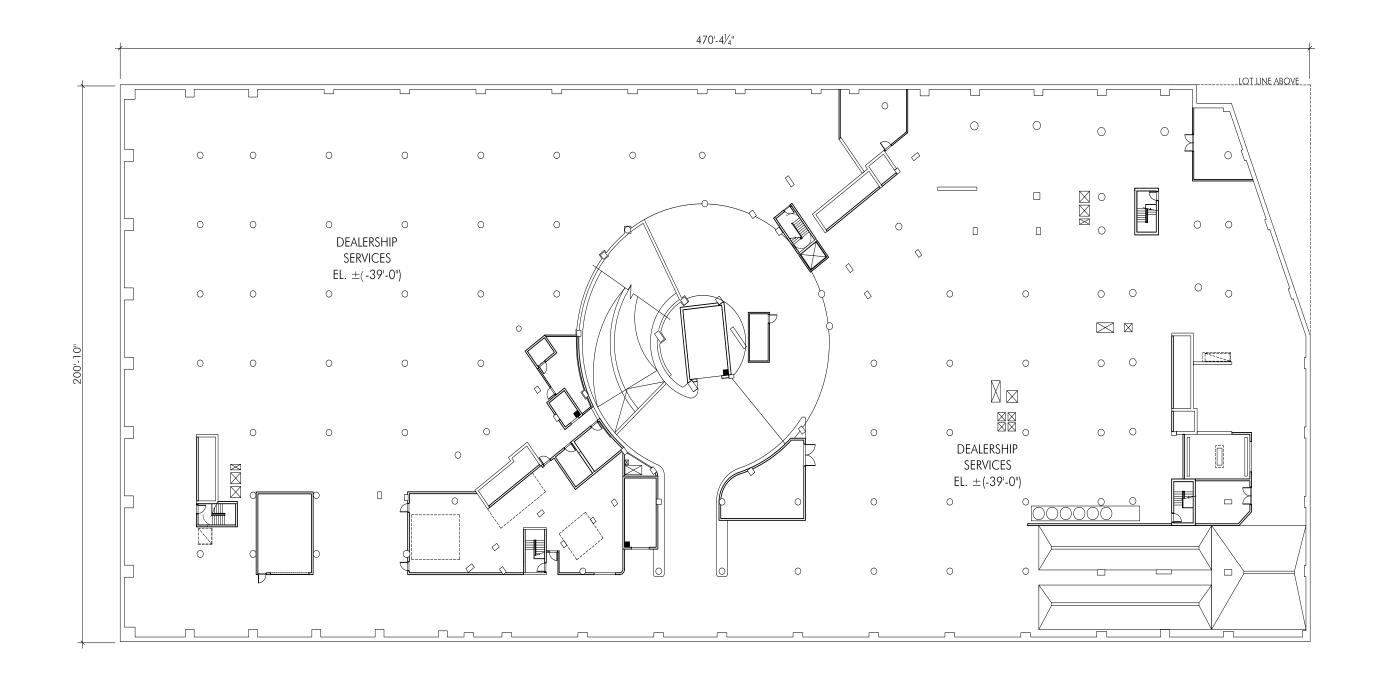
53RD ST. VIEW AT STABLES

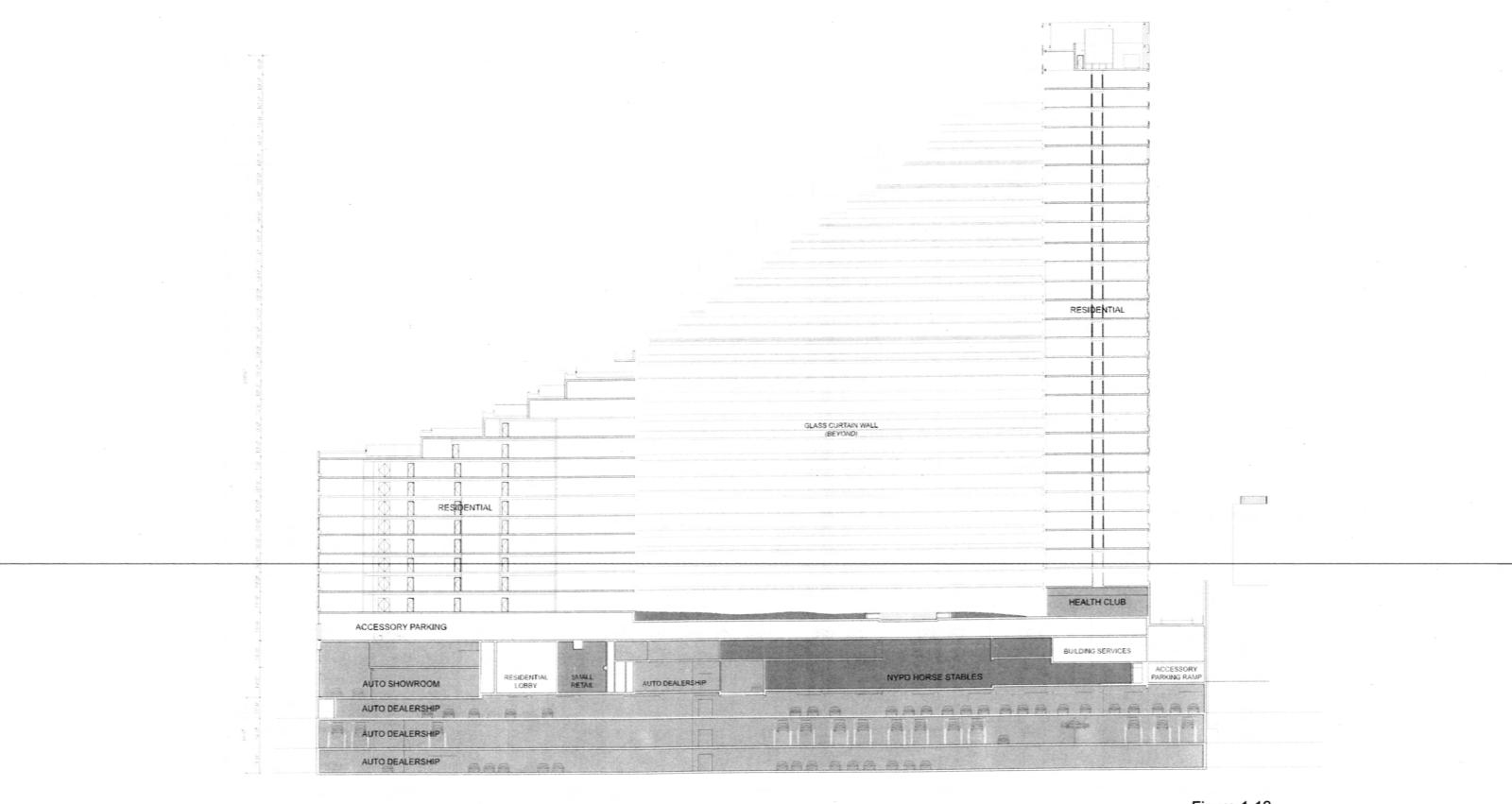


NOTE: PROJECT BASE PLANE = MANHATTAN DATUM 27.65'



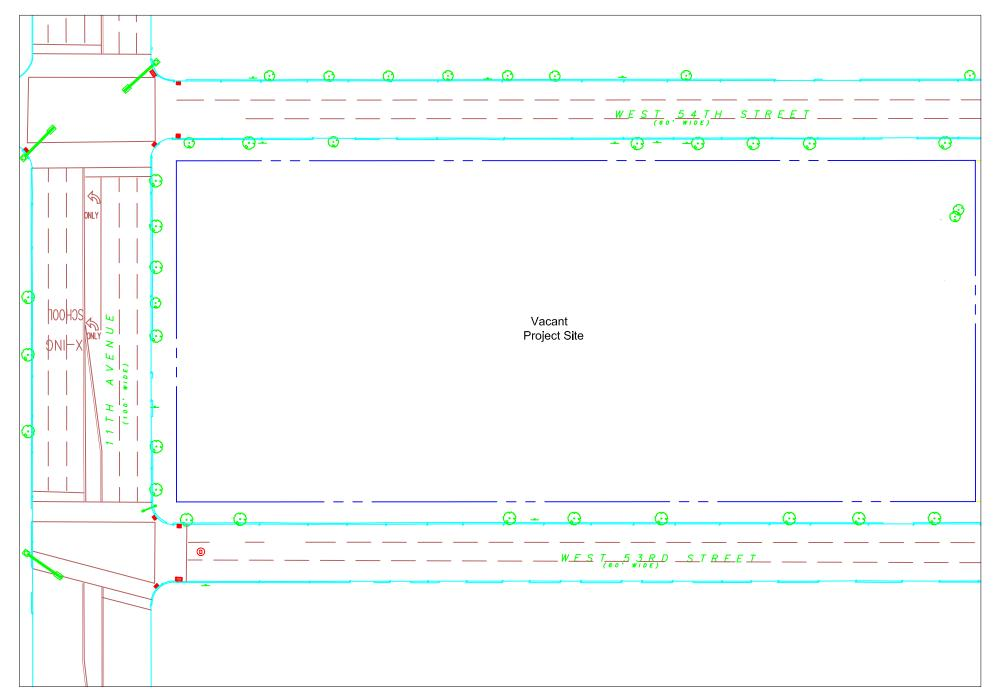








Note: For Illustrative Purposes Only



770 Eleventh Avenue Mixed-use Development Rezoning EIS