

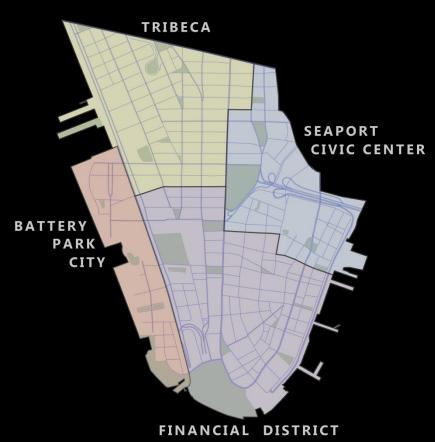
### The City of New York

## Manhattan Community Board 1

# Monthly Board Meeting Tuesday, May 28, 2019 6:00 PM

Borough of Manhattan Community College 199 Chambers Street, Richard Harris Terrace (Photo ID is required to enter building)

Anthony Notaro, Jr., Chairperson
Lucian Reynolds, District Manager
Lucy Acevedo, Community Coordinator
Diana Switaj, Director of Planning and Land Use
Ramesh Beharry and Jennifer Maldonado, Consultants



## **COMMUNITY BOARD 1'S OFFICE CONTACT**



Manhattan Community Board 1 1 Centre Street, Room 2202 North New York, NY 10007 Tel: (212) 669-7970

Website: <a href="mailto:nyc.gov/mcb1">nyc.gov/mcb1</a>

Email: Man01@cb.nyc.gov

# Manhattan Community Board 1 Public Session

Comments by members of the public (6 PM to 7 PM)

(Please limit to 1-2 minutes per speaker to allow everyone to voice their opinions)

# Manhattan Community Board 1 Business Session

- Adoption of April 2019 minutes
- District Manager's Report L. Reynolds
- Chairperson's Report A. Notaro, Jr.

# MANHATTAN COMMUNITY BOARD 1

# DISTRICT MANAGER'S REPORT

# MANHATTAN COMMUNITY BOARD 1

CHAIRPERSON'S REPORT May 28, 2019

## Chair Report – What's Happening

- Borough of Manhattan Community College (BMCC)
  - Interim President Karrin E. Wilks
  - 26,500 students
  - Forge a stronger partnership
  - Share resources
- Five new MCB1 members
  - Vickie Cameron
  - Betty Kay
  - Brittney Wade
  - Dennis Mihalsky
  - Vishwaa Sofat

## Chair Report – What's Happening

- Manhattan Paper Challenge
  - Pratt Industries
  - NYC paper mill
  - Year over year increase
  - Quarterly and year end prizes
- US Decennial Census
- Church Street School of Music now on White St
- Partner with Nadler's office on Victim Compensation Fund in the works
- Traffic Calming for Millennium High School
  - Thanks to Tricia

## Chair Report – Priorities

- Aligning & Tracking Budget Requests for Results
- Resiliency
- School Crossings Guards
- Charter Revision
- MBPO Community Board Training and Reception
  - -Wednesday, May 29th at 6:00pm
  - -American Museum of Natural History (Central Park West and 79th Street), Hall of Ocean Life, in the Whale Room

# Chair Report –

## 9/11 Memorial Glade May 30 Opening



# Chair Report –


# Live Nation or Preservation?



## Chair Report – West Thames Bridge



## Chair Report – Pier 40 Future



## Chair Report – 250 Water Street



## Chair Report – Gateway Plaza (BPC)

**GATEWAY PLAZA TENANTS ASSOCIATION** 

## RALLY

FIGHT FOR

RENT STABILIZATION

FOR <u>ALL</u> GATEWAY TENANTS

SUNDAY, JUNE 2<sup>nd</sup> 5PM-6PM

**RAIN OR SHINE** 

AT THE VOLLEYBALL COURT

(ESPLANADE BY THE MARINA NEAR GATEWAY)

**HEAR FROM** 

US Congressman Jerry Nadler
NYS Comptroller Scott Stringer
Manhattan Borough President Gale Brewer
NYS Senator Brian Kavanagh
NYS Assembly Member Yuh-Line Niou
NYC Council Member Margaret Chin

## Chair Report – Integrity



## Chair Report – Resiliency (Peristence)



Alida Camp Chair

Will Brightbill District Manager



505 Park Avenue, Suite 620 New York, N.Y. 10022-1106 (212) 758-4340 (212) 758-4616 (Fax) www.cb8m.com – Website info@cb8m.com – E-Mail

#### The City of New York Community Board 8 Manhattan

#### Women and Families Committee Public Forum

#### Crackdown on Sexual Harassment: What You Need To Know Now

#### Featuring:

Cyrus Vance Jr., Manhattan District Attorney

**Dana Sussman**, Deputy Director, NYC Commission on Human Rights

Rick Rossein, Law Professor, CUNY School of Law and expert on combatting sexual harassment

Date: Thursday, June 13, 2019

Time: 6:30 P.M.

Place: The Metropolitan Museum of Art

Entrance at Fifth Avenue and East 81<sup>st</sup> Street 1000 Fifth Avenue, Bonnie J. Sacerdote Lecture Hall

Ground Level, Uris Center

P. Gayle Baron and Margaret Price, Co-Chairs

Co-Sponsors: Congresswoman Carolyn Maloney, Manhattan Borough President Gale Brewer, State Senators Liz Krueger and Jose Serrano, Assembly Members Dan Quart and Rebecca Seawright, Council Members Ben Kallos and Keith Powers, and Carnegie Hill Neighbors THE WOMEN AND FAMILIES COMMITTEE OF COMMUNITY BOARD 8 MANHATTAN INVITES YOU TO A SPECIAL PUBLIC FORUM:



## CRACKDOWN ON SEXUAL HARASSMENT: WHAT YOU NEED TO KNOW NOW

#### **FEATURING**

CYRUS VANCE JR.
MANHATTAN DISTRICT ATTORNEY

**DANA SUSSMAN** 

DEPUTY DIRECTOR, NYC COMMISSION ON HUMAN RIGHTS

#### **RICK ROSSEIN**

PROFESSOR, CUNY LAW SCHOOL & EXPERT ON COMBATTING SEXUAL HARASSMENT



THURSDAY, JUNE 13TH, 6:30 PM
THE METROPOLITAN MUSEUM OF ART
ENTRANCE AT FIFTH AVENUE AND EAST 81ST ST

#### CO-SPONSORED BY

Congress Member Carolyn Maloney, NY State Senators Liz Krueger and José Serrano, NY State Assembly Members Dan Quart, Rebecca Seawright, Manhattan Borough President Gale Brewer, NY City Council Members Ben Kallos and Keith Powers, and Carnegie Hill Neighbors, and Community Boards 1, 6, 7

No registration required for this free event, info@CB8M.com

# Manhattan Community Board 1 Committee Reports


### Land Use Zoning & Economic Development – P. Kennell

1) Borough Based Jail System Plan & Manhattan Detention Complex Uniform Land Use Review Procedure (ULURP) application – Resolution


2) 121 Chambers Street, Uniform Land Use Review Procedure (ULURP) application for a special permit to modify height regulations – Resolution

## 121 Chambers St / 103 Reade St

(Through block building / 2 Facades)









Present

Post Restoration

Present

**Post Restoration** 



## Introduction

- Application for special permit under ZR 74-711
- Waiver of ZR 111-20(c)(2)
  - Allow for one additional story
  - 3'-3" increase in height over as-of-right enlargement
- Building constructed in 1860, occupies entire lot
- LPC Certificate of Appropriateness 19-26119 issued 01/28/2019
- Appropriate for historical context and today's neighborhood



### **ULURP ACTIONS**

CITYWIDE AND BOROUGH-SPECIFIC ACTIONS

# 'Systemwide' Actions Site Selection for Borough-Based Jails Text Amendment to create Borough-Based Jail System special permit

Bronx Special Permit

- FAR
- Other Bulk
- Acc Parking
- Acc Loading

Mixed-Use Site
Zoning Map Change
Text - MX and MIH
HPD Disposition

Brooklyn

**Special Permit** 

- FAR
- Other Bulk
- Acc Parking
- Acc Loading
- Ground Floor Use

City Map Change

Manhattan

**Special Permit** 

- FAR
- Other Bulk
- Acc Loading

City Map Change

Acquisition

Queens


Special Permit

- FAR
- Other Bulk
- Acc Parking
- Acc Loading
- Public Parking

City Map Change



Existing Conditions View 23 - East view from Lafayette Street and White Street



East view from Lafayette Street and White Street







Note: Illustrative building massing indicates a conceptual building, which may be located anywhere within the maximum zoning envelope. Portions of the illustrative building massing that extend above the maximum zoning envelope represent illustrative mechanical bulkheads that could be located on the rooftop of the proposed building.

With Action Conditions: Illustrative Massing Manhattan Site - 124-125 White Street

# Manhattan Community Board 1 Committee Reports

### **Environmental Protection – A. Blank**

- 1) Environmental Toxins Report
- 2) 250 Water Street Brownfield Cleanup Program Report
- 3) The Battery resiliency proposal Report

# Mercury Chemistry

ANTHONY CARPL 5.20.2019

## Mercury Behavior



### Mercury Salts

Some water solubility
Lower Toxicity



### Elemental Mercury

Volatile

Toxicity associated with inhalation



### Organic Mercury

Exposure through fish consumption

Highly toxic

## Elemental Mercury



- Exposure Pathways
  - Outdoor volatilization for soil
  - ▶ Transfer of contaminated soil to internal environments
- ▶ Volatilization Drivers:
  - Concentration
  - ▶ Form of mercury present
  - Temperature
  - Soil characteristics





### The Battery - Existing Conditions

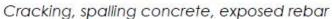


Promenade area open to the public

- Historic waterfront park
- 1/3 mile-long wharf and promenade along the water
- Several waterfront investigations revealed deteriorating condition of wharf structure and the need to rebuild it
- EDC-led emergency repairs currently under way

### The Battery - Existing Conditions - Topside







Open sinkhole – repair complete

### The Battery - Existing Conditions - Underwater



View from water showing deteriorated wall conditions



Deteriorating timber pile caps



### The Battery – Project Goals

- Full reconstruction of wharf structure to address deteriorating condition, including tie-in to BPCA project
- Elevate wharf to address sea level rise in 2100
- Close coordination with project stakeholders and Battery Park
   City Authority
- Procurement underway for multi-disciplinary design team
- Kick-off Project Design in Fall 2019


# Manhattan Community Board 1 Committee Reports

### Executive – A. Notaro, Jr.

- 1) 108-110 Franklin Street application for replacement windows Resolution
- LMCC's Arts Center at Governors Island approval for exterior signage Resolution
- 3) 100 Church Street, application for liquor license for IfNotNow LLC, d/b/a TBD Resolution
- 4) One World Trade Center, 64th Floor, application for liquor license for WTC Tower 1, LLC and Convene One World, LLC d/b/a TBD Resolution
- 5) 120 Broadway, application for liquor license for Great Performances/Artists as Waitresses d/b/a TBD Resolution
- 6) Special election Report
- 7) 7 Hanover Square proposed arcade infill Report

# 108-110 Franklin Street -

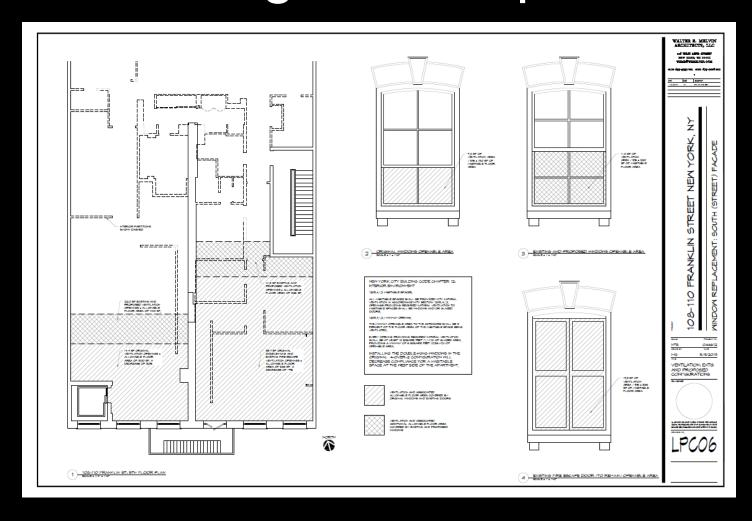
# Historic and Existing Conditions



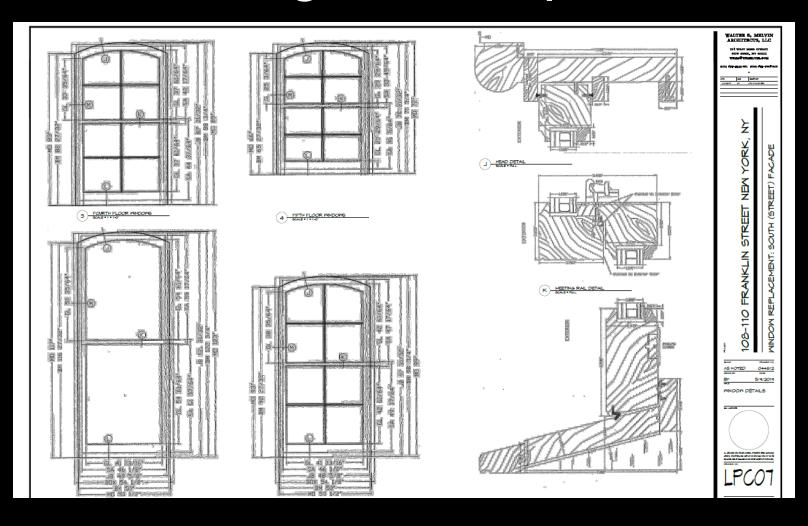
# 108-110 Franklin Street – Exisiting and Proposed




# 108-110 Franklin Street – Exisiting and Proposed

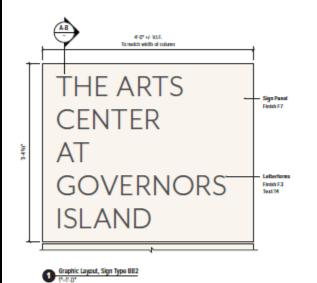



# 108-110 Franklin Street – Exisiting and Proposed

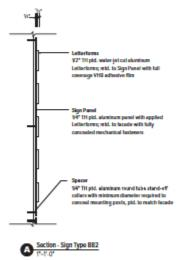


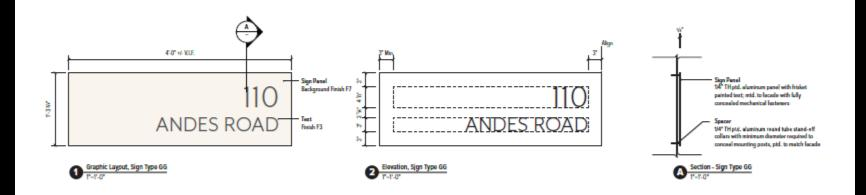














#### **100 PEARL STREET**

COMMUNITY BOARD 1 EXECUTIVE COMMITTEE MEETING 05.15.2019

**S9**ARCHITECTURE











EXISTING PROPOSED RENDERINGS FOR ILLUSTRATIVE PURPOSES ON



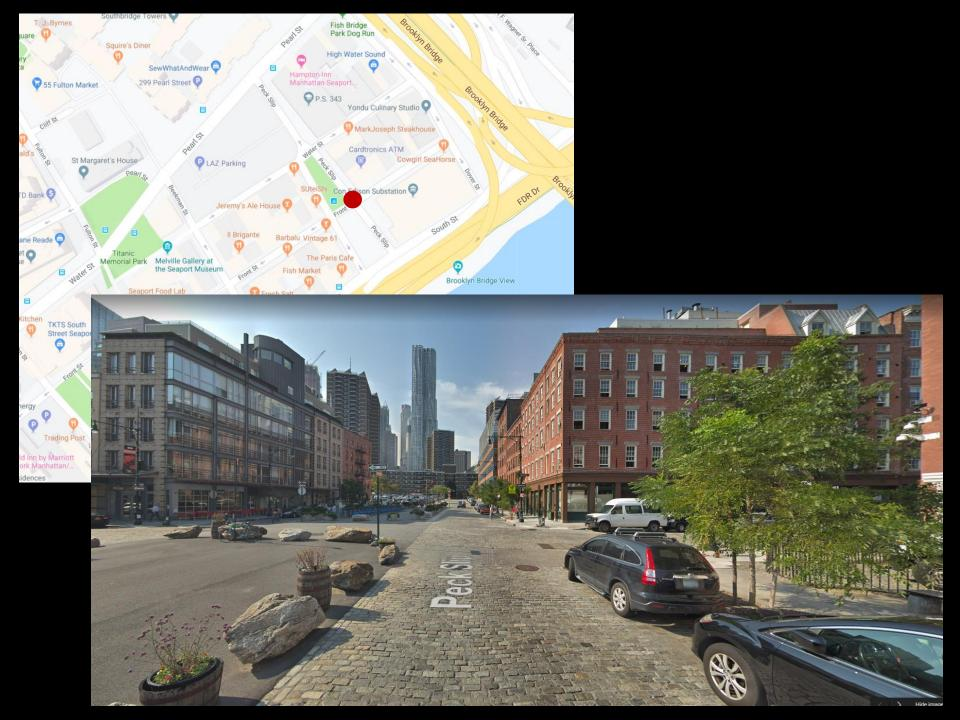


### Personnel – E. Lewinsohn


- 1) Public Membership Applications Report
- 2) Part Time Employee Job Description Report

### **Transportation & Street Activity Permits - R. Thomas**

- 1) Stop Sign Request for Peck Slip & Front Street Resolution
- 2) Street Co-Naming Working Group Resolution
- 3) Make Way For Lower Manhattan/Slow Streets proposal Report
- 4) Lafayette Bike Lane proposal Report
- 5) Congestion Pricing Report



## Make Way



for Lower Manhattan

### A Dedicated Bike Lane along Lafayette Street

(From Grand Street to Brooklyn Bridge)









### <u>Licensing & Permits – J. Ehrlich</u>

#### Seaport/Civic Center area

- 1) 89 South Street, application for liquor license for VB Pier 16 LLC, d/b/a TBD Resolution
- 33 Peck Slip, application for sidewalk café permit for HHC 33 Peck Slip Holdings LLC, d/b/a Bellini Resolution

#### Tribeca area

- 1) 45 Murray Street, application for liquor license for Benares Fine Cuisine Inc, d/b/a TBD Resolution
- 2) 57 Murray Street, application for alteration of liquor license for Murray 57 LLC, d/b/a TBD Resolution
- 3) 1 White Street, application for liquor license for Nutopian Embassy LLC d/b/a One White Street Resolution
- 112 Reade Street, application for sidewalk café permit for Mac 1 Food and Beverage LLC, d/b/a Holy Ground – Resolution

### <u>Licensing & Permits – J. Ehrlich</u>

#### **Financial District area**

- 517 Clayton Road, application for liquor license for Belgo Mobile LLC, d/b/a Perros y Vainas – Resolution
- 2) 10 South Street, application for catering establishment license for 10 South Street LLC, d/b/a TBD Resolution

### Waterfront, Parks & Cultural – P. Goldstein

- 1) Barnett Newman Triangle Resolution
- 2) 9/11 Memorial Glade Report
- 3) City Hall Park Temporary public art Report



### **BARNETT NEWMAN TRIANGLE**


## TRIBECA & CITIZEN

Developer Files Plans for Church Street Pocket Park

November 20, 2014 • Community News, Real Estate



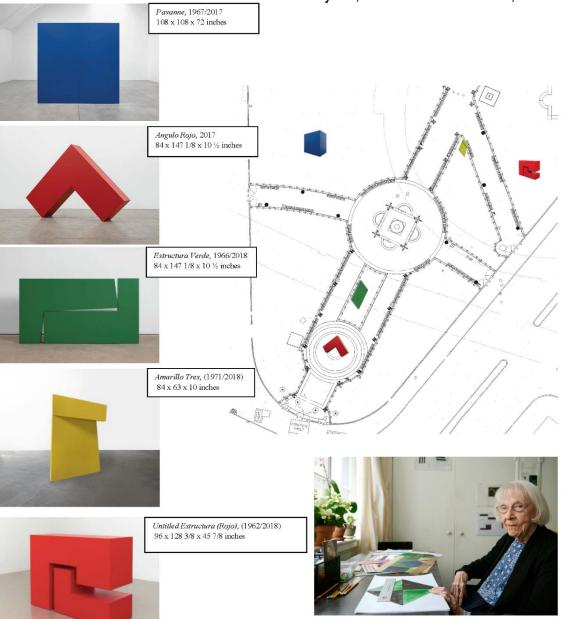




9/11 MEMORIAL GLADE

#### Carmen Herrera in City Hall Park

July 11, 2019 - November 8, 2019




Carmen Herrera, 2015 @ Jason Schmidt. Courtesy Lisson Gallery

#### **Landmarks & Preservation – B. Ehrmann**

1) 1 Broadway application for roof top addition – Resolution

## One Broadway – Historic

#### **ONE BROADWAY | HISTORY**



### One Broadway – Historic

"WASHINGTON BUILDING" | 1882-1885 DESIGNED BY EDWARD HALE KENDALL



1898 | IRVING UNDERHILL



PRIOR TO 1998 | MUSEUM OF THE CITY OF NEW YORK

# One Broadway – Existing Condition

#### **ONE BROADWAY | SITE PHOTOS**





Alt M. d.







WEWST

Gensler | MAY 2015

5

CB1MEETINGS / LPC HEARING | ONE BROADWAY

## One Broadway – Existing Condition

#### **EXISTING CONDITIONS | ROOF**














Gensler | MAY 2019 CB1MEETINGS / LPC HEARING | ONE BROADWAY

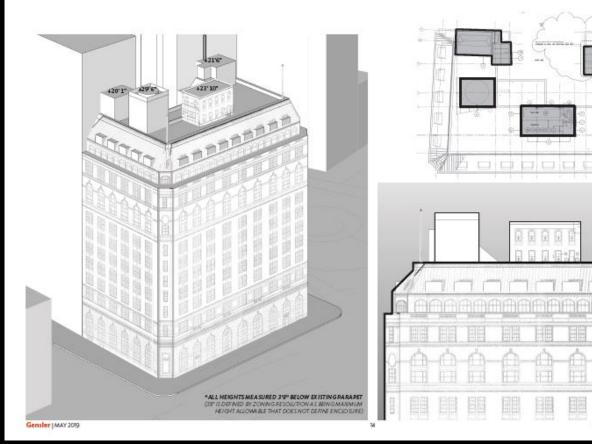
# One Broadway – Proposed Condition



## One Broadway – Existing Condition


CB1 MEETINGS / LPC HEARING | ONE BROADWAY

#### **EXISTING BUILDING**

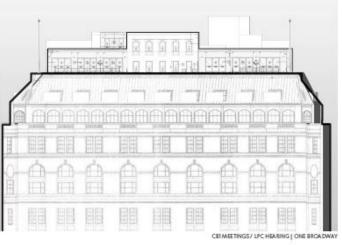


# One Broadway – Previously Approved

#### PREVIOUSLY APPROVED ADDITION | COFA 06-2019 (2005)

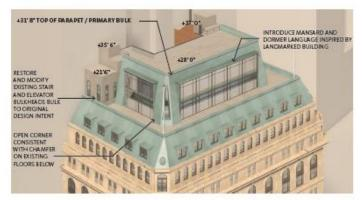




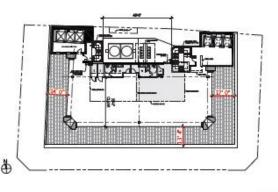


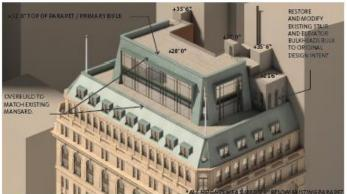
# One Broadway – Proposed Condition

#### PROPOSED MASSING



ALL HEIGHTS MEA SURED 38" BELOW EXISTING PARAPET (38" ISDEFINED BY ZONING RESOLUTION AS BEING MAXIMUM HEIGHT ALLOWABLE THAT DOES NOT DEFINE EN CLOSURE)









Gensler | MAY 2019

CB1 MEETINGS / LPC HEARING | ONE BROADWAY

# One Broadway – Existing and Proposed Conditions

VISIBILITY | VIEW C

EXISTING VIEW - MOCK-UP

PROPOSED RENDERING





### Battery Park City – T. Meltzer


- 1) West Thames Bridge and Rector Street Restoration Project Report
- 2) Brookfield Place Summer Event Series and Other Events Report
- 3) Allied Universal Report, Update on SPO Report
- 4) BPCA Report Report

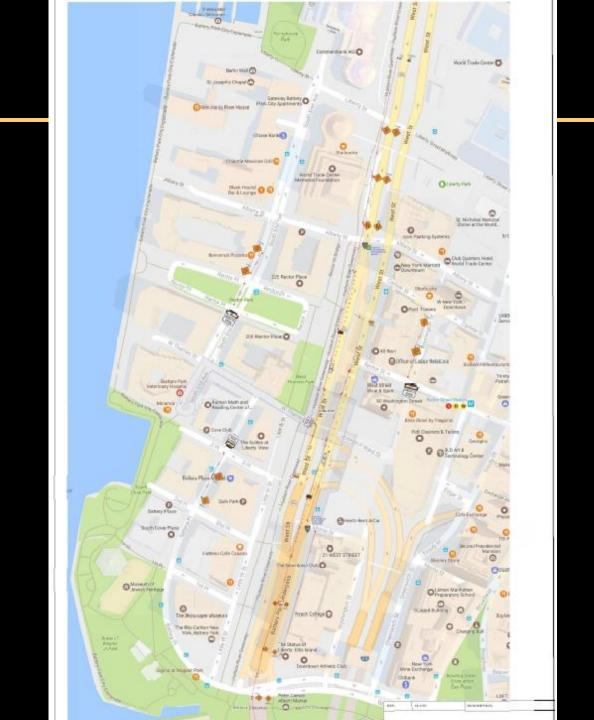
## WEST THAMES STREET PEDESTRIAN BRIDGE May 1, 2019



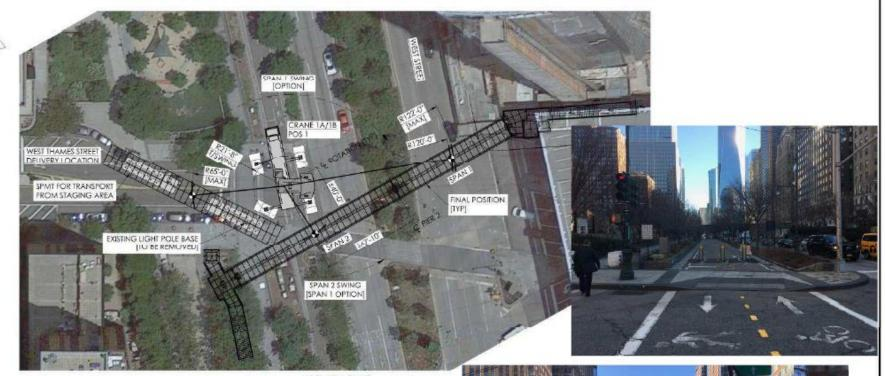
#### STREET VIEW LOOKING WEST FROM EAST LANDING











CRANE PLAN 0 20 40



#### Q2 2019

- DELIVER ASSEMBLED BRIDGE SPANS TO NY METRO AREA BARGE
- OFFSITE INSTALLATION OF ARCHITECTURAL AND ELECTRICAL ELEMENTS ON BRIDGE SPANS COMPLETED
- COMMENCE ERECTION OF APPROACH STAIRS / PLATFORMS / HANDRAILS / GUARD RAILS / CLADDING
- DELIVER AND ERECT BRIDGE SPANS ACROSS WEST STREET
- TRAFFIC SIGNAL ALTERATIONS AS PER CITY DOT REQUIREMENTS TO ACCOMMODATE SETTING OF BRIDGE
- COMPLETE ELECTRICAL AND PLUMBING CONNECTIONS BETWEEN SPANS AND EAST/WEST APPROACH
- ENERGIZE WEST APPROACH PERMANENT POWER (FED FROM EAST APPROACH ACROSS BRIDGE)
- COMMENCE INSTALLATION OF GLASS ROOF PANELS AFTER SPANS ARE SET

#### Q3 2019

- COMPLETE APPROACH STAIRS / PLATFORMS / HANDRAILS / GUARD RAILS / CLADDING
- COMPLETE INSTALLATION OF GLASS ROOF PANELS
- ANTICIPATED BRIDGE COMPLETION / OPEN TO PUBLIC
- REMAINING SITE RESTORATION / LANDSCAPE WORK (SEASONAL PLANTINGS FALL 2019)

WEST THAMES PEDESTRIAN BRIDGE

#### RECTOR STREET DEMOLITION / RESTORATION

3/26/18: ISSUE INVITATION TO BID FOR CONSTRUCTION CONTRACT

5/8/2018: BID PROPOSALS RECEIVED

Q2 2019

- ISSUE AWARD FOR CONSTRUCTION CONTRACT
- ANTICIPATED START OF CONSTRUCTION / DEMOLITION UPON WTPB COMPLETION
- RECTOR BRIDGE WILL CONTINUE TO REMAIN OPEN UNTIL WEST THAMES BRIDGE OPENS TO PUBLIC
- •EXISTING BRIDGE IS INSPECTED REGULARLY BY NYSDOT
- PREVIOUS PUBLIC PROCESS IDENTIFIED WEST THAMES AS MOST DESIRABLE LOCATION FOR REPLACEMENT BRIDGE WHICH INCLUDED THE DESIRE TO RESTORE PARK, COMMUNITY GARDEN, AND BASKETBALL COURTS ALONG WITH THE INSUFFICIENT SPACE ON EAST LANDING TO MEET SIDEWALK AND ADA STANDARDS
- PUBLIC DESIGN COMMISSION APPROVAL OF NEW BRIDGE WAS CONTINGENT UPON REMOVAL OF EXISTING BRIDGE

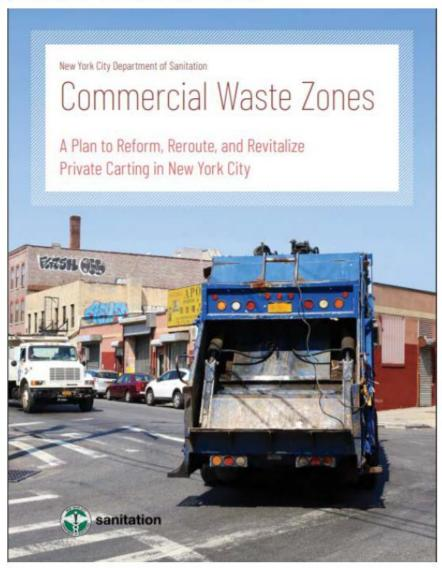
# Manhattan Community Board 1 Committee Reports

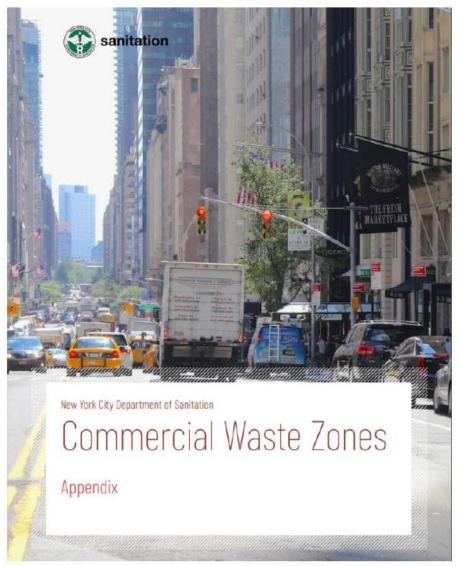
### **Quality of Life & Service Delivery – P. Moore**

- 1) 253 Broadway Sanitation Issues Resolution
- 2) Aggressive Ticket Sellers Report
- 3) Sanitation Special Districts Report
- 4) Commercial Waste Carting Zones Report

### Plan Released

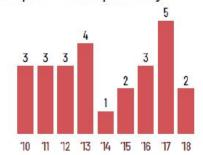
#### nyc.gov/commercialwaste



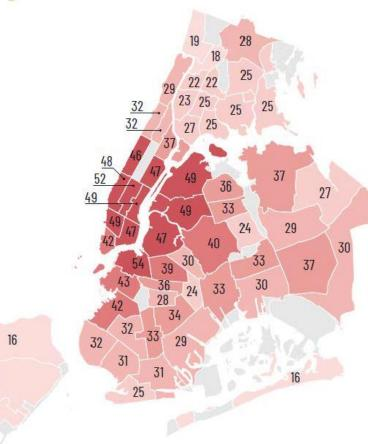


## Challenges with the Existing System

- Approximately 90 carters collecting putrescible waste and recycling (excludes construction and demolition waste, medical, grease, landscapers, junk-removers, and self-haulers)
- Operations overlap throughout the city. Routes are regularly over 100 miles long. Many city blocks see 50+ trucks pass through daily.
- Business Integrity Commission licenses companies – difficult enforcement landscape on issues beyond organized crime
- Current system hinders progress on safety, recycling, fleet and infrastructure investment, and price transparency



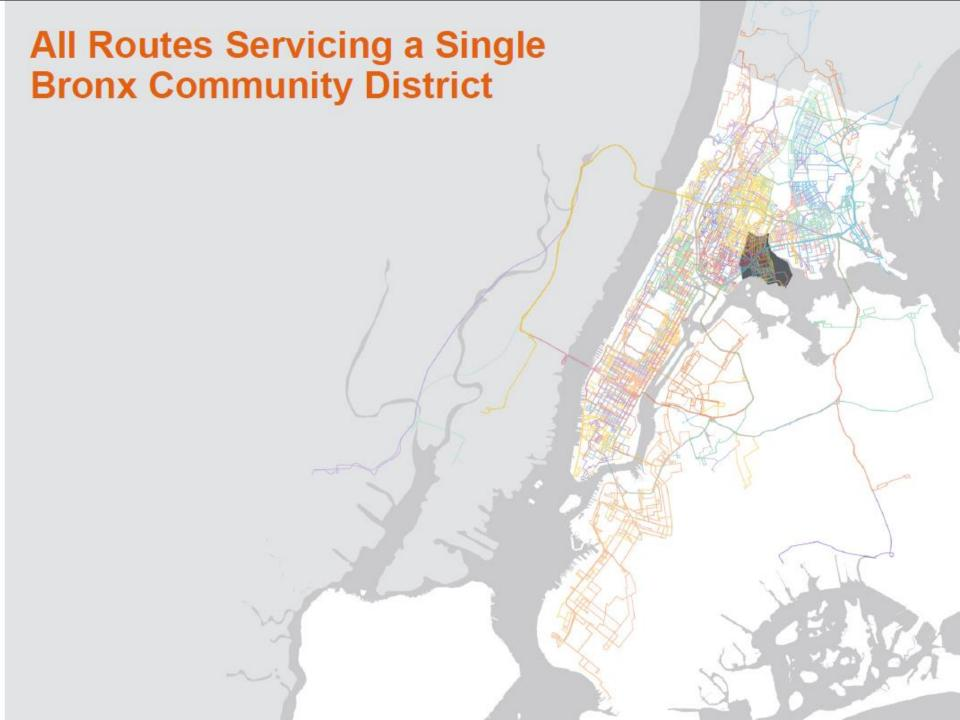
Fatal crashes involving private putrescible waste hauling trucks in NYC



Number of carters operating

in each community district

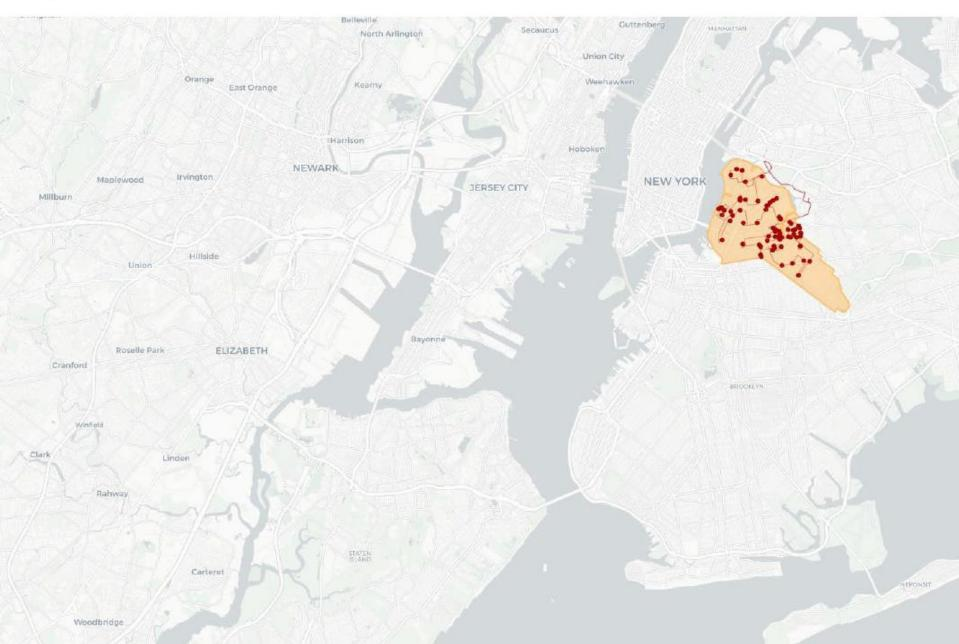
15



## One Route - Before



## One Route - After



## **Program Goals**

## **Pricing:** Provide fair, transparent billing with low prices for businesses both large and small

- Carters will bid a rate cap, customers can negotiate price and service below the cap
- Low pricing scored with greatest weight in competitive billing process
- · Require itemized billing and phase out cash payment

#### Customer Service: Improve service quality and establish accountability

- Require written service agreements between carters and customers
- · Carters cannot refuse service to any customer in zone that requests it
- Baseline customer service standards established by City, customers can negotiate more specialized requirements
- Carters must have call center, in-person customer service and website

#### **Diversion:** Reduce commercial waste disposal and incentivize recycling

- Carters must provide recycling and offer organics collection to every customer
- · Recycling and organics collection offered at a lower price than refuse collection
- · Customers have right to third party audit/assessments prior to transition
- · Commitments to zero waste through partnerships, programs, and investments scored favorably

## **Program Goals**

**Safety and Labor:** Improve training and safety standards to make commercial waste collection safer for workers and the public

- Standards for safety programs, equipment and workplace conditions required by contract
- Require commitment to safer, cleaner fleets
- Evaluate past safety and labor record in procurement process
- Contracts safeguard against wage theft and excessive hours worked

**Environment and Infrastructure:** Prioritize investments in modern fleets and facilities

- RFP will encourage investments in new and modern recycling and disposal facilities
- Ensure adequate and resilient capacity for waste disposal
- Support investments in alternative fuel fleets and emissions reduction beyond City mandate

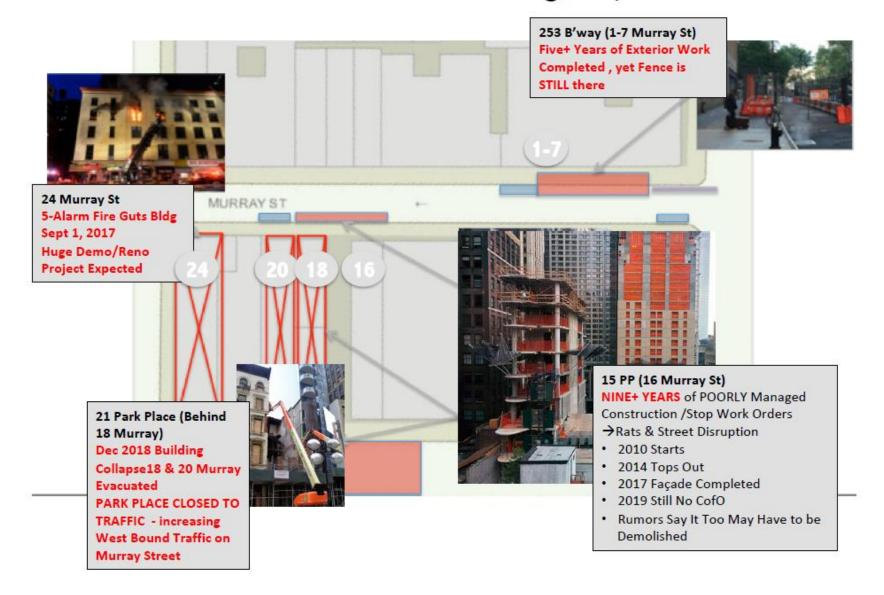
A Robust, Competitive Industry: Create a system that works for carters of all sizes and prevent overreliance on any single company

- A single carter can hold contracts in no more than 15 zones
- 68 total awards sized to allow smaller companies to be viable
- Broker bidding, subcontracting, and partnering permitted in circumstances that align with other program goals


## Murray Street Traffic Issues

Persistent Garbage, Excess Noise, Traffic Congestion Issues – More Expected

#### More Than Its Fair Share of Challenges w/More to Come



### Despite this, CITY Privilege/Permits Go On Unabated



## 253 Broadway: 18 Years of Disruption



scaffold. With exterior repairs completed, it was finally removed this month – workers stated it would be there **another FIVE years for interior renovation**.

- November 2001 115' of Heavy duty scaffold permit (never signed off)
- November 2005 -15 Scaffold (signed off Jan 2006)
- October 2006 118 Temp Heavy duty scaffold (signed off Aug 2007)
- June 2010 -Pipe scaffold permit (not signed off)
- October 2015 Heavy Duty sidewalk shed signed off May 2019

Parant No.	M022019135E33								
Skirke	006 ISSUED & PRINTED		Se	arch Result					
Nave Date	5/15/2019 5 57:26 PM	bee	On	Erom Street	To	Work	Work End	Type	Description
Emergency Issue	,	£.	MURRAY STREET	BROADWAY	CHURCH STREET	3/7/2019 5:47:43 PM	5/28/2019 11:59:50	02 BUILDING OPERATION PERMET	OCCUPANCY OF SIDEWALK AS STIPULATED
Specific Location									
Specific Purpose									
	377								

DOT Sidewalk/Street Construction Fence Permit Renewed May 15, 2019 The construction barricade/fence takes up 25% of the street – convenient 'holding' area for the perpetual periodic interior remodeling work → mostly we see contractors using it to park their business & personal vehicles, sometimes some rolling dumpsters.

What other building in NYC would be granted this long-term privilege?

# Manhattan Community Board 1 Committee Reports

### Health, Human Services Sub - F. Curtis

- 1) Federal and State Legislative Outlook Report
- 2) Rent and Property Tax Assistance for Seniors Report

# Manhattan Community Board 1 Old Business

## Manhattan Community Board 1 New Business

### **Executive - A. Notaro, Jr.**

1) Appeal for an increase to Community Boards budget – Resolution

# Manhattan Community Board 1 Adjournment

## Thank you and goodnight