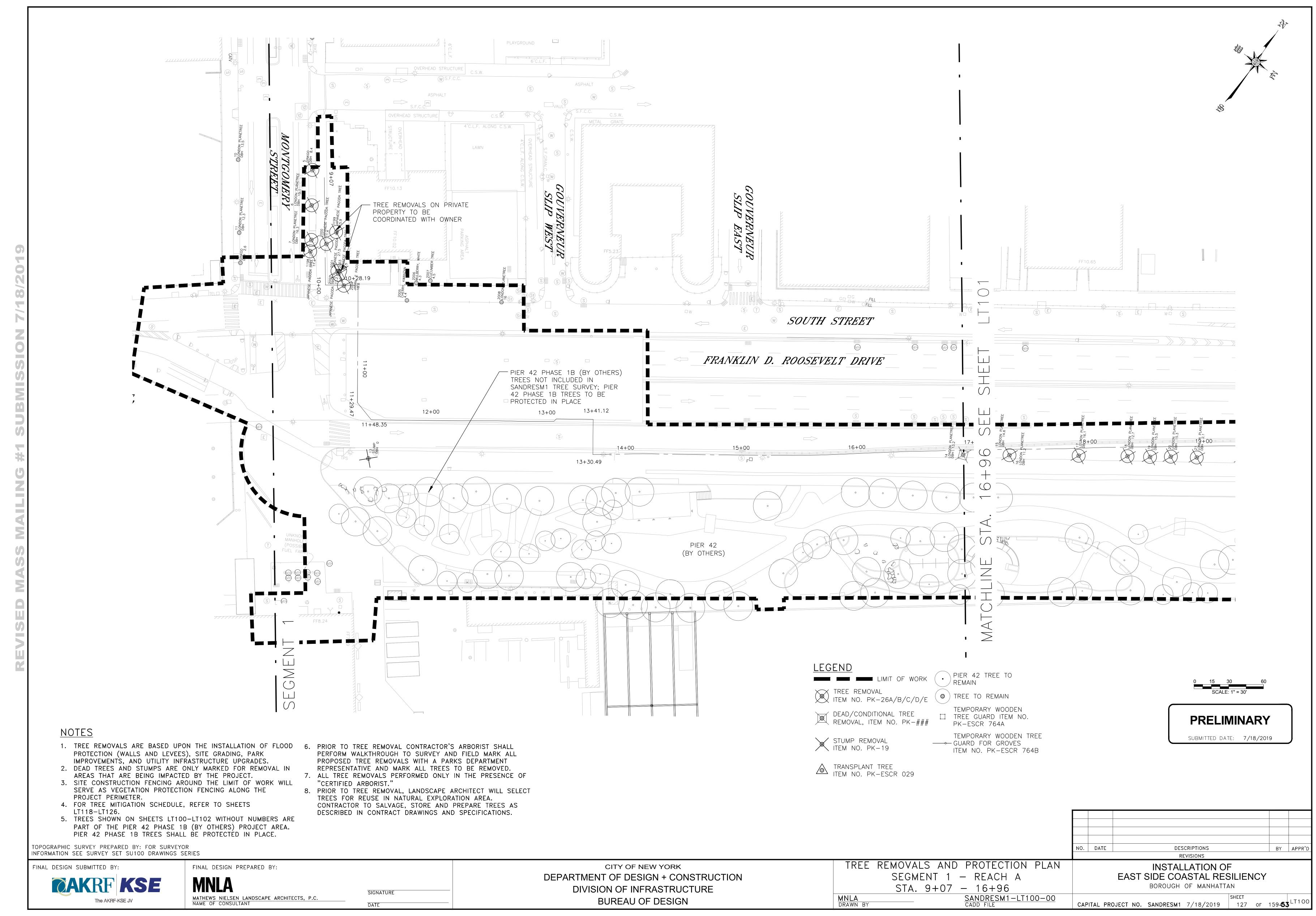
Appendix C1m Preferred Alternative - Tree Removal and Protection Plan

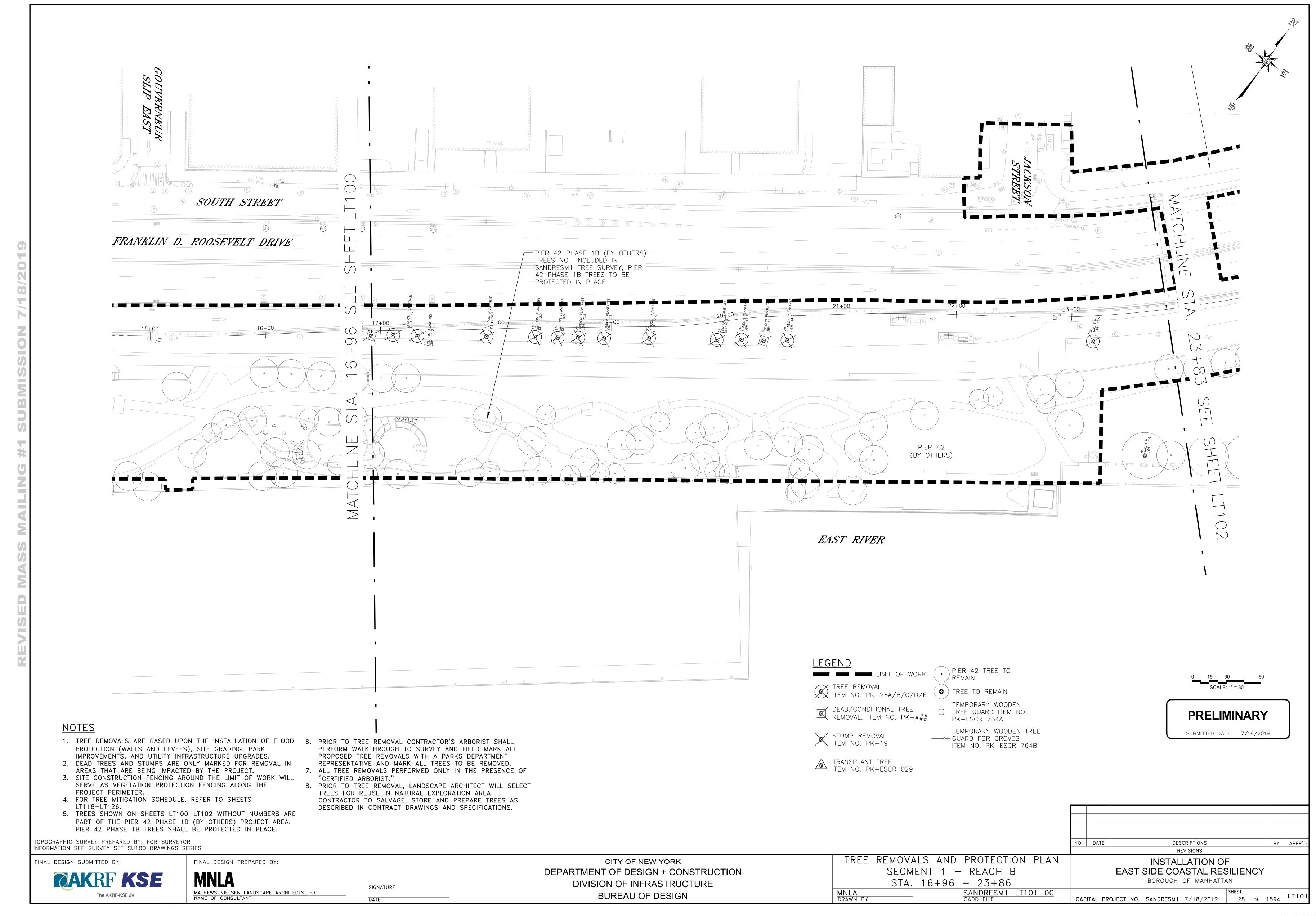
East Side Coastal Resiliency Project New York City Department of Design and Construction 7/18/2019

Appendix C1m Tree Removal and Protection Plan

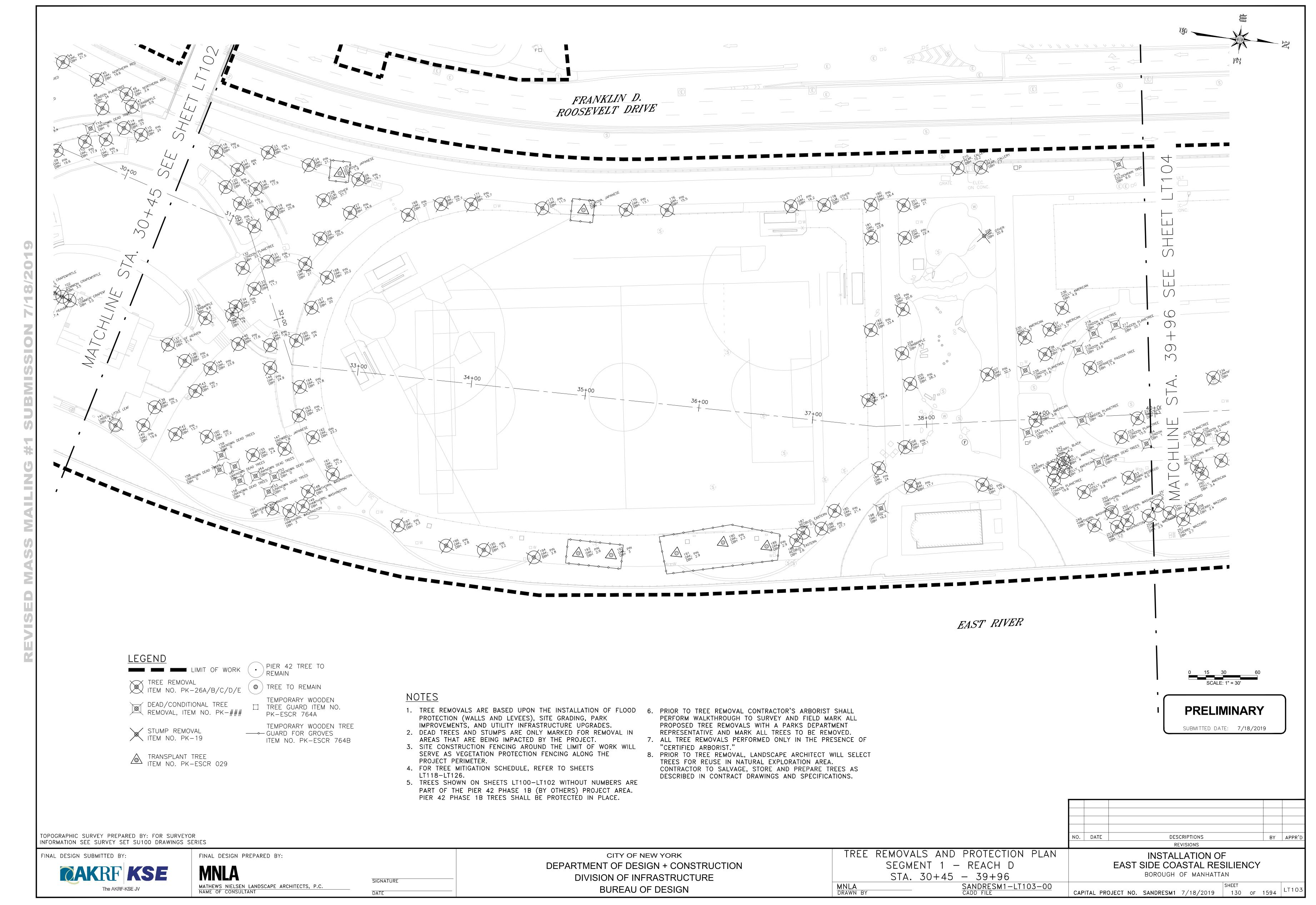
TABLE OF CONTENTS

SHEET NO.	DRAWING NO.	SHEET TITLE
LT100	SANDRESM1-LT100-00.DWG	TREE REMOVALS AND PROTECTION PLAN SEGMENT 1 - REACH A STA. 9+07 - 16+96
LT101	SANDRESM1-LT101-00.DWG	TREE REMOVALS AND PROTECTION PLAN SEGMENT 1 - REACH B STA. 16+96 - 23+86
LT102	SANDRESM1-LT102-00.DWG	TREE REMOVALS AND PROTECTION PLAN SEGMENT 1 - REACH C STA. 23+83 - 30+45
LT103	SANDRESM1-LT103-00.DWG	TREE REMOVALS AND PROTECTION PLAN SEGMENT 1 - REACH D STA. 30+45 - 39+96
LT104	SANDRESM1-LT104-00.DWG	TREE REMOVALS AND PROTECTION PLAN SEGMENT 2 - REACH E STA. 39+96 - 49+91
LT105	SANDRESM1-LT105-00.DWG	TREE REMOVALS AND PROTECTION PLAN SEGMENT 2 - REACH F STA. 49+91 - 58+94
LT106	SANDRESM1-LT106-00.DWG	TREE REMOVALS AND PROTECTION PLAN SEGMENT 2 - REACH G STA. 58+94 - 69+61
LT107	SANDRESM1-LT107-00.DWG	TREE REMOVALS AND PROTECTION PLAN SEGMENT 2 - REACH H STA. 69+61 - 77+86
LT108	SANDRESM1-LT108-00.DWG	TREE REMOVALS AND PROTECTION PLAN SEGMENT 3 - REACH STA. 77+86 - 86+97
LT109	SANDRESM1-LT109-00.DWG	TREE REMOVALS AND PROTECTION PLAN SEGMENT 3 - REACH J STA. 86+97 - 91+88
LT110	SANDRESM1-LT110-00.DWG	TREE REMOVALS AND PROTECTION PLAN SEGMENT 4 - REACH K STA. 91+88 - 99+33
LT111	SANDRESM1-LT111-00.DWG	TREE REMOVALS AND PROTECTION PLAN SEGMENT 4 - REACH L STA. 99+33 - 106+51
LT112	SANDRESM1-LT112-00.DWG	TREE REMOVALS AND PROTECTION PLAN SEGMENT 4 - REACH M STA. 106+51 - 113+69
LT113	SANDRESM1-LT113-00.DWG	TREE REMOVALS AND PROTECTION PLAN SEGMENT 5 - REACH N STA. 113+69 - 209+16
LT114	SANDRESM1-LT114-00.DWG	TREE REMOVALS AND PROTECTION PLAN SEGMENT 5 - REACH O STA. 209+16 - 217+13
LT115	SANDRESM1-LT115-00.DWG	TREE REMOVALS AND PROTECTION PLAN SEGMENT 6 - REACH Q STA. 217+13 - 224+51
LT116	SANDRESM1-LT116-00.DWG	TREE REMOVALS AND PROTECTION PLAN HIGHWAY PLAN - CORLEARS HOOK
LT117	SANDRESM1-LT117-00.DWG	TREE REMOVALS AND PROTECTION PLAN HIGHWAY PLAN - DELANCEY STREET
LT118	SANDRESM1-LT118-00.DWG	TREE REMOVALS AND PROTECTION PLAN HIGHWAY PLAN - 10TH STREET





DATE



DATE

