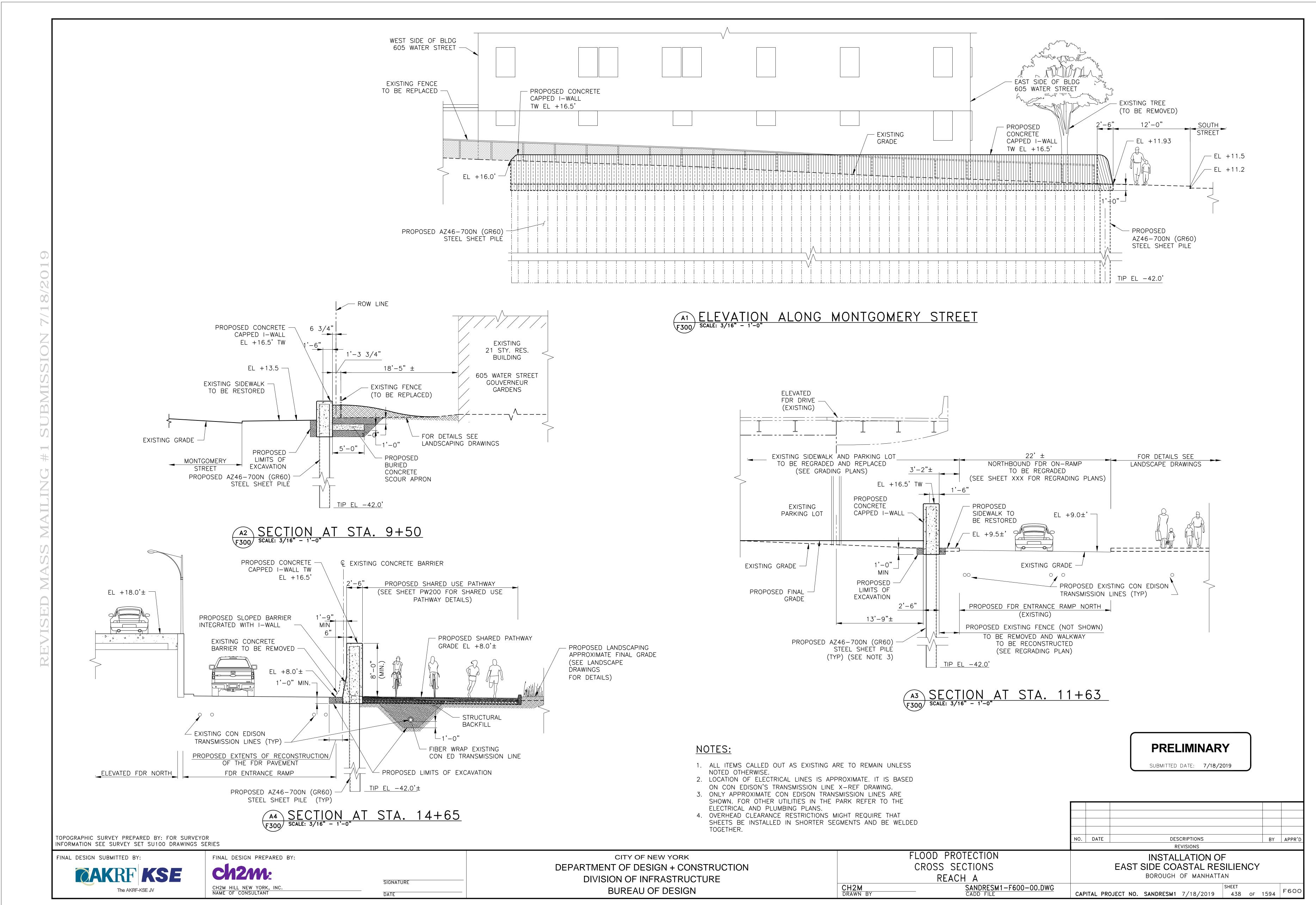
Appendix C1f Preferred Alternative - Flood Protection Cross Sections

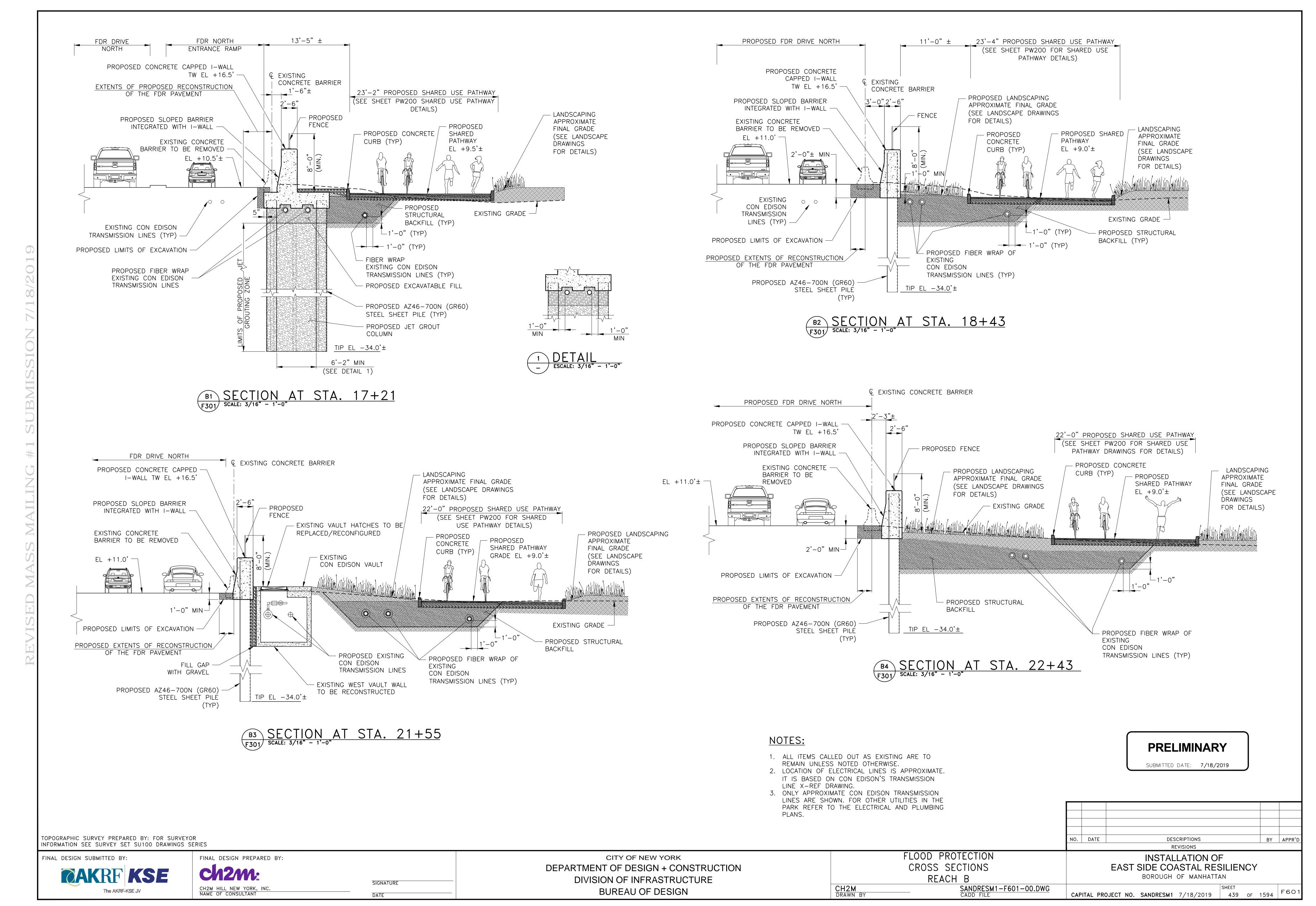
East Side Coastal Resiliency Project New York City Department of Design and Construction 7/18/2019

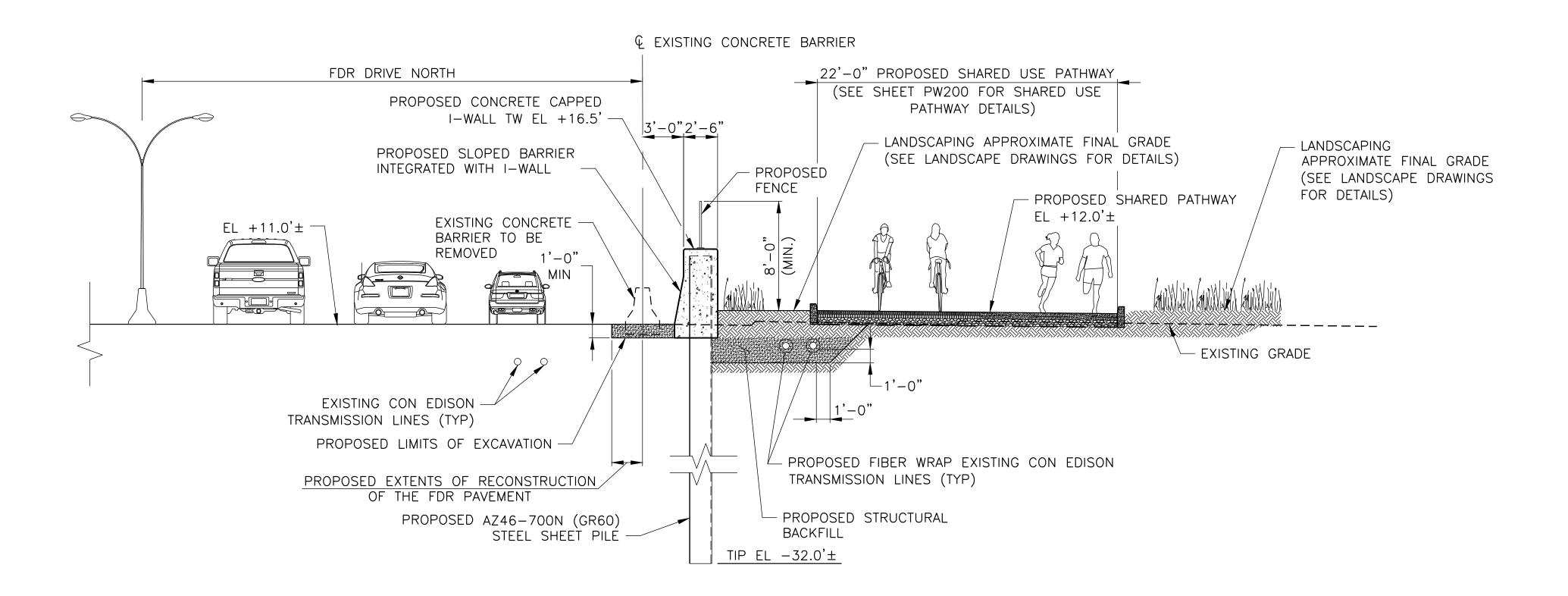
Appendix C1f Flood Protection Cross Sctions

TABLE OF CONTENTS

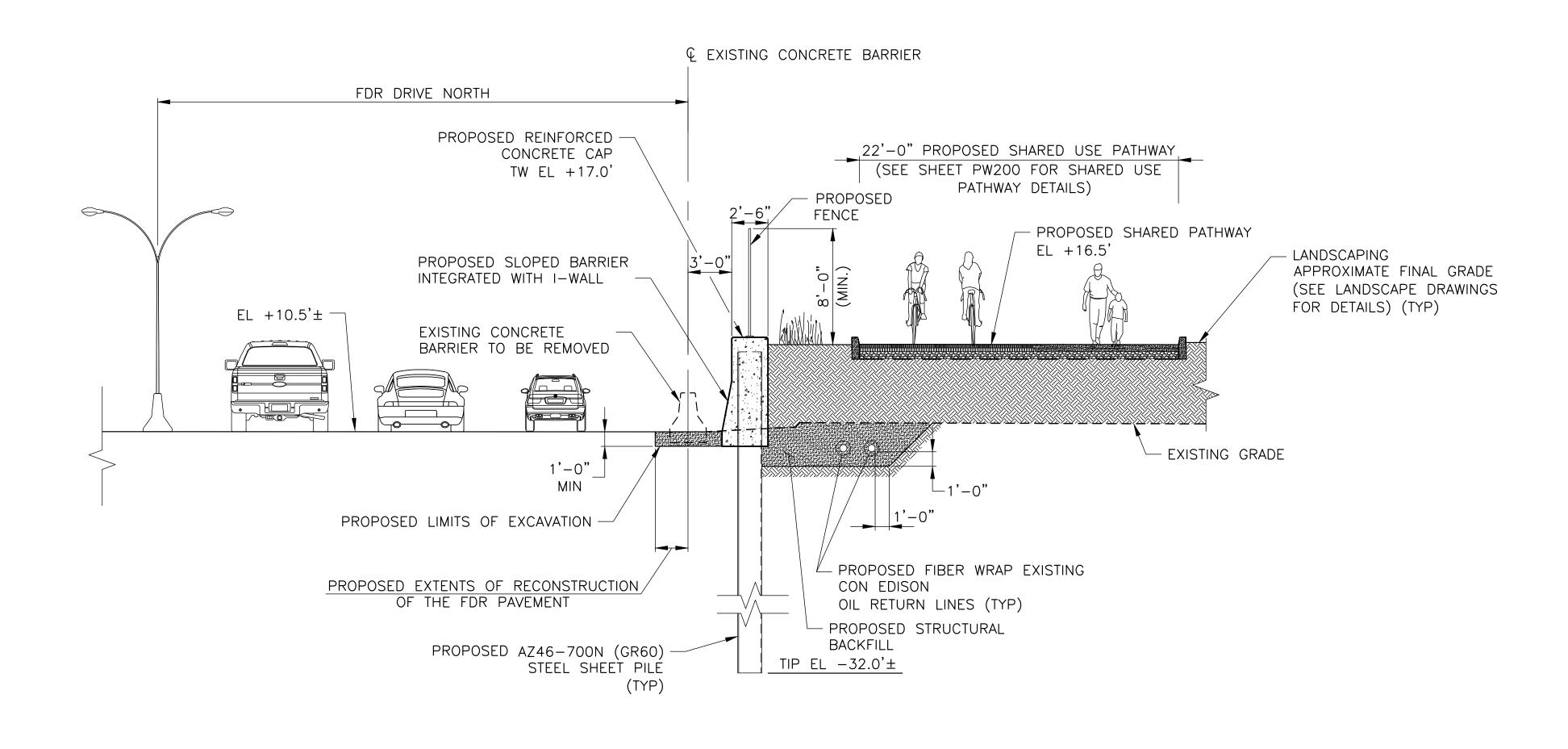
SHEET NO.	DRAWING NO.	SHEET TITLE	
F600	SANDRESM1-F600-00.DWG	FLOOD PROTECTION CROSS SECTIONS REACH A	
F601	SANDRESM1-F601-00.DWG	FLOOD PROTECTION CROSS SECTIONS REACH B	
F602	SANDRESM1-F602-00.DWG	FLOOD PROTECTION CROSS SECTIONS REACH C	
F610	SANDRESM1-F610-00.DWG	FLOOD PROTECTION CROSS SECTIONS REACH K	
F611	SANDRESM1-F611-00.DWG	FLOOD PROTECTION CROSS SECTIONS REACH L	
F612	SANDRESM1-F612-00.DWG	FLOOD PROTECTION CROSS SECTIONS REACH M	
F613	SANDRESM1-F613-00.DWG	FLOOD PROTECTION CROSS SECTIONS REACH N SHEET 1 OF 2	
F614	SANDRESM1-F614-00.DWG	FLOOD PROTECTION CROSS SECTIONS REACH N SHEET 2 OF 2	
F615	SANDRESM1-F615-00.DWG	FLOOD PROTECTION CROSS SECTIONS REACH O	
F616	SANDRESM1-F616-00.DWG	FLOOD PROTECTION CROSS SECTIONS REACH Q	







C1 SECTION AT STA. 25+09 F302 SCALE: 3/16" - 1'-0"



C2 SECTION AT STA. 26+71 F302 SCALE: 3/16" - 1'-0"

NOTES:

- 1. ALL ITEMS CALLED OUT AS EXISTING ARE TO
- REMAIN UNLESS NOTED OTHERWISE.

 2. LOCATION OF ELECTRICAL LINES IS APPROXIMATE.

 IT IS BASED ON CON EDISON'S TRANSMISSION

 LINE X-REF DRAWING AND TEST PIT DATA NEAR

 THE AMPHITHEATER.
- ONLY APPROXIMATE CON EDISON TRANSMISSION LINES ARE SHOWN. FOR OTHER UTILITIES IN THE PARK REFER TO THE ELECTRICAL AND PLUMBING PLANS.

PRELIMINARY

SUBMITTED DATE: 7/18/2019

TOPOGRAPHIC SURVEY PREPARED BY: FOR SURVEYOR DATE DESCRIPTIONS BY APPR'C INFORMATION SEE SURVEY SET SU100 DRAWINGS SERIES REVISIONS FLOOD PROTECTION **INSTALLATION OF** FINAL DESIGN PREPARED BY: FINAL DESIGN SUBMITTED BY: CITY OF NEW YORK CROSS SECTIONS EAST SIDE COASTAL RESILIENCY DEPARTMENT OF DESIGN + CONSTRUCTION OAKRF KSE BOROUGH OF MANHATTAN REACH C DIVISION OF INFRASTRUCTURE SIGNATURE SANDRESM1-F602-00.DWG CH2M DRAWN BY CH2M HILL NEW YORK, INC.
NAME OF CONSULTANT BUREAU OF DESIGN CAPITAL PROJECT NO. SANDRESM1 7/18/2019 440 OF 1594 F602 DATE

