Official Journal of The City of New York

THE CITY RECORD

Printed on paper containing 40% post-consumer material

VOLUME CXXXVIV NUMBER 150

FRIDAY, AUGUST 3, 2012

PRICE \$4.00

| | PROPERTY DISPOSITION | Employees Retirement System | AGENCY PUBLIC HEARINGS |
|---|--|--|--------------------------------------|
| TABLE OF CONTENTS | Citywide Administrative Services2149 | Environmental Protection | Design and Construction |
| PUBLIC HEARINGS & MEETINGS | Office of Citywide Purchasing2149 | Wastewater Treatment | Fire |
| City Planning Commission | Police | Health and Hospitals Corporation2150 | Information Technology and |
| Franchise and Concession Review | PROCUREMENT | Health and Mental Hygiene | Telecommunications |
| | Administration for Children's Services .2149 | Agency Chief Contracting Officer2150 | Sanitation |
| Committee | Chief Medical Examiner | Human Resources Administration2150 | Transportation |
| Information Technology and | City University | Agency Chief Contracting Officer/Contracts2150 | SPECIAL MATERIALS |
| Telecommunications | Citywide Administrative Services2149 | Police | Citywide Administrative Services2151 |
| Landmarks Preservation Commission $$ 2138 | Office of Citywide Purchasing2149 | Equipment Section2150 | Office of the Mayor |
| COURT NOTICE | Municipal Supply Services | School Construction Authority | Changes in Personnel |
| Supreme Court | Vendor Lists | Contract Administration | LATE NOTICE |
| Queens County | Design and Construction | Contract Services | School Construction Authority |
| Court Notice Maps2154-2155 | Contract | Procurement | READER'S GUIDE |
| | | | |

THE CITY RECORD MICHAEL R. BLOOMBERG, Mayor

EDNA WELLS HANDY, Commissioner, Department of Citywide Administrative Services. ELI BLACHMAN, Editor of The City Record.

Published Monday through Friday, except legal holidays by the Department of Citywide Administrative Services of the City of New York under Authority of Section 1066 of the New York City Charter.

Subscription-\$500 a year; daily, \$4.00 a copy (\$5.00 by mail) Periodicals Postage Paid at New York, N.Y. POSTMASTER: Send address changes to THE CITY RECORD, 1 Centre Street, 17th Floor, New York, N.Y. 10007 - 1602 **Editorial Office** Subscription Changes/Information The City of New York Home Page provides Internet access via the world wide web to THE DAILY CITY RECORD

1 Centre Street, 17th Floor New York N.Y. 10007-1602 Telephone (212) 669-8252

1 Centre Street, 17th Floor New York N.Y. 10007-1602 Telephone (212) 669-8252

> to Section 74-902 of the Zoning Resolution to modify the requirements of Section 24-111 (Maximum floor area ratio for certain community facility uses) to permit the allowable community facility floor area ratio of Section 24-11 (Maximum Floor Area Ratio and Percentage of Lot Coverage) to apply to a proposed 8-story 298-bed nursing home on property located on the easterly side of Parsons Boulevard between 71st and 72nd Avenue (Block 6797, p/o Lot 30), in an R6 District.

http://www.nyc.gov/cityrecord

Plans for this proposal are on file with the City Planning Commission and may be seen in Room 3N, 22 Reade Street, New York, NY, 10007.

No. 5 11-20 131ST STREET REZONING C 120138 ZMQ

CD 7 IN THE MATTER OF an application submitted by Frank Marando Landscape Inc. pursuant to Sections 197-c and 201 of the New York City Charter for an amendment of the Zoning Map, Section No. 7b, by changing from an R4A District to an M1-1 District property bounded by 11th Avenue, 131st Street, a line 200 feet southerly of 11th Avenue, and a line midway between 130th Street and 131st Street, as shown on a diagram (for illustrative purposes only) dated June 4, 2012.

BOROUGH OF STATEN ISLAND No. 6

TODT HILL ROAD REALIGNMENT C 120003 MMR

CD 2 IN THE MATTER OF an application submitted by the Department of Transportation and the Department of Design and Construction pursuant to Sections 197-c and 199 of the New York City Charter for an amendment to the City Map involving the re-alignment, by widening, of a portion of Todt Hill Road between Cliffwood Avenue and Merrick Avenue, including authorization for any disposition or acquisition of real property related thereto, in accordance with Map No. 4225, dated July 11, 2011 and signed by the Borough President.

| 2150 | School Construction Authority |
|------|---|
| 2150 | READER'S GUIDE |
| | |
| | Marcy Avenue- Rev. Dr. Gardner C. Taylor Boulevard, a line midway between Martin Luther King Jr. Place and Stockton Street, a line 235 feet easterly of Marcy Avenue- Rev. Dr. Gardner C. Taylor Boulevard, Stockton Street, and Marcy Avenue- Rev. Dr. Gardner C. Taylor Boulevard; |
| b. | a line 100 feet northerly of Myrtle Avenue, Bedford Avenue, a line 150 feet southerly of Myrtle Avenue, and Kent Avenue; |
| c. | a line 150 feet northerly of De Kalb Avenue, Taaffe Place, De Kalb Avenue, and Classon Avenue; |
| d. | a line 150 feet northerly of De Kalb Avenue, Bedford Avenue, Kosciuszko Street, a line 150 feet easterly of Bedford Avenue, Lafayette Avenue, a line midway between Bedford Avenue and Skillman Street, a line 150 feet southerly of De Kalb Avenue, and Franklin Avenue; |
| e. | Myrtle Avenue, a line 150 feet easterly of Nostrand Avenue, Willoughby Avenue, and Nostrand Avenue; |
| f. | Vernon Avenue, a line 150 feet easterly of Marcy Avenue- Rev. Dr. Gardner C. Taylor Boulevard, Pulaski Street, and Marcy Avenue- Rev. Dr. Gardner C. Taylor Boulevard; |
| g. | Stockton Street, Tomkins Avenue, Myrtle Avenue, Marcus Garvey Boulevard, a line midway between Myrtle Avenue and Vernon Avenue, a line 150 feet easterly of Tomkins Avenue, De Kalb Avenue, a line 150 feet westerly of Tomkins Avenue, a line midway between Vernon Avenue and Myrtle Avenue, a line 355 feet westerly of Tomkins Avenue, a line midway between Myrtle Avenue and Stockton Street, and a line 150 feet westerly of Tomkins Avenue; |
| h. | Clifton Place, a line 150 feet easterly of |

- Nostrand Avenue, Quincy Street, and a line 150 feet westerly of Nostrand Avenue:
- Pulaski Street, a line 150 feet easterly of i. Throop Avenue, a line midway between

PUBLIC HEARINGS AND MEETINGS

See Also: Procurement; Agency Rules

CITY PLANNING COMMISSION

PUBLIC HEARINGS

NOTICE IS HEREBY GIVEN THAT RESOLUTIONS Have been adopted by the City Planning Commission Scheduling public hearings on the following matters to be held at Spector Hall, 22 Reade Street, New York, NY, on Wednesday, August 8, 2012 at 10:00 A.M.

BOROUGH OF THE BRONX No. 1

MARCONI STREET GRADE CHANGES C 110401 MMX **CD 11** IN THE MATTER OF an application submitted by the

Department of Design and Construction pursuant to Sections 197-c and 199 of the New York City Charter for an amendment to the City Map involving the establishment of legal grades in Marconi Street north of Waters Place in accordance with Map No. 13133, dated January 11, 2012 and signed by the Borough President.

> **BOROUGH OF MANHATTAN** No. 2 CIVIC CENTER PLAN

CD 1 C 120267 PPM IN THE MATTER OF an application submitted by the NYC Department of Citywide Administrative Services (DCAS), pursuant to Section 197-c of the New York City Charter, for the disposition of 22 Reade Street (Block 154, p/o Lot 23) and 49-51 Chambers Street (Block 153, Lot 1), pursuant to zoning.

BOROUGH OF QUEENS Nos. 3 & 4 BROOKHAVEN REHABILITATION AND HEALTH CARE No. 3

CD 8

C 110163 ZSQ

CD 3

IN THE MATTER OF an application submitted by Utopia Realty LLC pursuant to Sections 197-c and 201 of the New York City Charter for the grant of a special permit pursuant to Section 74-90 of the Zoning Resolution to allow a 298-bed nursing home use within a proposed 8-story building on property located on the easterly side of Parsons Boulevard between 71st and 72nd Avenue (Block 6797, p/o Lot 30), in an R6 District, Borough of Queens, Community District 8.

Plans for this proposal are on file with the City Planning Commission and may be seen in Room 3N, 22 Reade Street, New York, NY, 10007.

No. 4

C 110164 ZSQ 2.

CD 8 IN THE MATTER OF an application submitted by Utopia Realty LLC pursuant to Sections 197-c and 201 of the New York City Charter for the grant of a special permit pursuant

BOROUGH OF BROOKLYN Nos. 7, 8 & 9 BEDFORD-STUYVESANT NORTH REZONING No. 7

C 120294 ZMK

j.

3.

4.

IN THE MATTER OF an application submitted by the Department of City Planning pursuant to Sections 197-c and 201 of the New York City Charter for an amendment of the Zoning Map, Section Nos. 12d, 13b, 16c, and 17a:

- 1. eliminating from within an existing R5 District a C1-3 District bounded by:
 - Greene Avenue, a line 200 feet easterly of a. Tomkins Avenue, Lexington Avenue, and Tomkins Avenue; and
 - Kosciuszko Street, a line 150 feet easterly b. of Marcus Garvey Boulevard, Lexington Avenue, a line 150 feet westerly of Marcus Garvey Boulevard, Lafayette Avenue, and Marcus Garvey Boulevard;
 - eliminating from within an existing R6 District a C1-3 District bounded by:
 - Ellery Street, a line 150 feet westerly of a.

Pulaski Street and De Kalb Avenue, a line 150 feet westerly of Marcus Garvey Boulevard, Pulaski Street, a line 150 feet easterly of Marcus Garvey Boulevard, Kosciuszko Street, Marcus Garvey Boulevard, a line midway between Kosciuszko Street and Lafayette Avenue, a line 150 feet westerly of Marcus Garvey Boulevard, a line midway between Kosciuszko Street and De Kalb Avenue, and Throop Avenue;

- Lexington Avenue, a line 150 feet easterly of Tomkins Avenue, Quincy Street, and a line 150 feet westerly of Tomkins Avenue; and
- Lexington Avenue, a line 150 feet easterly k. of Marcus Garvey Boulevard, Quincy Street, and a line 150 feet westerly of Marcus Garvey Boulevard;
- eliminating from within an existing R5 District a C2-3 District bounded by Lafayette Avenue, a line 150 feet easterly of Throop Avenue, Van Buren Street, and Throop Avenue;
- liminating from within an existing R6 District a C2-3 District bounded by:
 - a line 100 feet northerly of Myrtle a.

e.

Avenue, Kent Avenue, a line 150 feet southerly of Myrtle Avenue, Taaffe Place, Myrtle Avenue, and Classon Avenue;

- b. Lafayette Avenue, a line 150 feet easterly of Bedford Avenue, Quincy Street, and a line 150 feet westerly of Bedford Avenue;
- c. Pulaski Street, a line 150 feet easterly of Nostrand Avenue, De Kalb Avenue, a line 290 feet easterly of Nostrand Avenue, Kosciuszko Street, a line 150 feet easterly of Nostrand Avenue, Clifton Place, a line 150 feet westerly of Nostrand Avenue, Kosciuszko Street, and Nostrand Avenue;
- d. Flushing Avenue, Throop Avenue, a line midway between Flushing Avenue and Hopkins Street, the southeasterly centerline prolongation of Harrison Avenue, Hopkins Street, the westerly boundary lines of Broadway Triangle Park and its northerly and southerly prolongation, Ellery Street, a line 150 feet easterly of Tompkins Avenue, Park Avenue, a line 150 feet westerly of Tompkins Avenue, Ellery Street, and Tompkins Avenue:
- e. De Kalb Avenue, Throop Avenue, a line midway between De Kalb Avenue and Kosciuszko Street, a line 150 feet easterly of Throop Avenue, Lafayette Avenue, Throop Avenue, Kosciuszko Street, and a line 150 feet westerly of Throop Avenue;
- f. Pulaski Street, a line 150 feet easterly of Lewis Avenue- Dr. Sandy F. Ray Boulevard, Kosciuszko Street, and Lewis Avenue- Dr. Sandy F. Ray Boulevard; and
- Ellery Street, Broadway, Van Buren g. Street, Patchen Avenue, Lafayette Avenue, a line 300 feet westerly of Patchen Avenue and its northerly prolongation, Kosciuszko Street, a line 150 feet southwesterly of Broadway, a line 150 feet easterly of Malcolm X. Boulevard, the northerly and westerly boundary of a playground and its southerly prolongation, Lafayette Avenue, a line 150 feet easterly of Malcolm X. Boulevard, Van Buren Street, Malcolm X. Boulevard, Lafayette Avenue, a line 150 feet westerly of Malcolm X. Boulevard, Pulaski Street, a line 150 feet southwesterly of Broadway, Stuyvesant Avenue, Vernon Avenue, a line 150 feet southwesterly of Broadway, a line midway between Vernon Avenue and Myrtle Avenue, a line 100 feet southwesterly of Broadway, a line midway between Myrtle Avenue and Stockton Street, and a line 150 feet southwesterly of Broadway;
- changing from an R5 District to an R6A District property bounded by:

5.

- a. Lafayette Avenue, a line 100 feet easterly of Tompkins Avenue, Greene Avenue, a line 150 feet easterly of Tomkins Avenue, Lexington Avenue, and Tompkins Avenue;
- b. Kosciuszko Street, a line 100 feet easterly of Marcus Garvey Boulevard, Lexington Avenue, Marcus Garvey Boulevard, Van Buren Street, a line 100 feet westerly of Marcus Garvey Boulevard, Lafayette Avenue, and Marcus Garvey Boulevard; and
- c. Lafayette Avenue, Stuyvesant Avenue, Greene Avenue, and a line 100 feet westerly of Stuyvesant Avenue;
- 6. changing from an R6 District to an R6A District

Willoughby Avenue, Nostrand Avenue, a line midway between Hart Street and Pulaski Street, a line 100 feet easterly of Nostrand Avenue, a line midway between De Kalb Avenue and Pulaski Street, a line 100 feet westerly of Marcy Avenue-Rev. Dr. Gardner C. Taylor Boulevard, De Kalb Avenue, Marcy Avenue- Rev. Dr. Gardner C. Taylor Boulevard, Lafayette Avenue, a line 100 feet easterly of Nostrand Avenue, Quincy Street, a line 100 feet westerly of Nostrand Avenue, a line midway between Greene Avenue and Lexington Avenue, Nostrand Avenue, Clifton Place, a line 100 feet westerly of Nostrand Avenue, Kosciuszko Street, Nostrand Avenue, a line 360 feet northerly of De Kalb Avenue, Sanford Street and its southerly prolongation at the cul-de-sac, Willoughby Avenue, and Nostrand Avenue;

8.

9.

10.

- a line midway between Myrtle Avenue and Vernon Avenue, a line 100 feet easterly of Tomkins Avenue, a line midway between Pulaski Street and De Kalb Avenue, a line 100 feet westerly of Throop Avenue, a line midway between Myrtle Avenue and Vernon Avenue, a line 100 feet easterly of Throop Avenue, Pulaski Street, a line 250 feet westerly of Marcus Garvey Boulevard, Hart Street, a line 100 feet westerly of Marcus Garvey Boulevard, a line midway between Myrtle Avenue and Vernon Avenue, Marcus Garvey Boulevard, Willoughby Avenue, a line 100 feet easterly of Marcus Garvey Boulevard, Pulaski Street, Marcus Garvey Boulevard, De Kalb Avenue, a line 230 feet westerly of Lewis Avenue-Dr. Sandy F. Ray Boulevard, Kosciuszko Street, Marcus Garvey Boulevard, Lafayette Avenue, a line 230 feet easterly of Throop Avenue, Kosciuszko Street, a line 100 feet westerly of Marcus Garvey Boulevard, a line midway between Kosciuszko Street and De Kalb Avenue, a line 100 feet easterly of Tomkins Avenue, Lafayette Avenue, a line 100 feet westerly of Tompkins Avenue, a line midway between Kosciuszko Street and De Kalb Avenue, a line 100 feet easterly of Marcy Avenue- Rev. Dr. Gardner C. Taylor Boulevard, a line midway between Pulaski Street and De Kalb Avenue, a line 100 feet westerly of Tompkins Avenue, Willoughby Avenue, a line 100 feet easterly of Marcy Avenue- Rev. Dr. Gardner C. Taylor Boulevard, Vernon Avenue, and a line 100 feet westerly of Tomkins Avenue;
- f. Lexington Avenue, a line 150 feet easterly of Tomkins Avenue, Quincy Street, and a line 100 feet westerly of Tompkins Avenue;
- g. Lexington Avenue, a line 100 feet easterly of Marcus Garvey Boulevard, Quincy Street, Marcus Garvey Boulevard, a line midway between Quincy Street and Lexington Avenue, and a line 100 feet westerly of Marcus Garvey Boulevard;
- Willoughby Avenue, a line 250 feet h. easterly of Stuyvesant Avenue, Hart Street, a line 100 feet easterly of Stuyvesant Avenue, Lafayette Avenue, a line 100 feet westerly of Malcolm X Boulevard, Pulaski Štreet, Malcolm X. Boulevard, De Kalb Avenue, a line 200 feet easterly of Malcolm X. Boulevard, a line midway between Kosciuszko Street and De Kalb Avenue, a line 75 feet easterly of Malcolm X. Boulevard, a line 50 feet southerly of De Kalb Avenue, Malcolm X Boulevard, Lafayette Avenue, a line 100 feet easterly of Malcolm X. Boulevard, Lexington Avenue, a line 100 feet westerly of Malcolm X. Boulevard, a line 100 feet northerly of Greene Avenue, a line 100 feet easterly of Stuyvesant Avenue, Lexington Avenue, Stuyvesant Avenue, Quincy Street, a line 225 feet westerly of Stuyvesant Avenue, Lexington Avenue, a line 100 feet westerly of Stuyvesant Avenue, Greene Avenue, Stuyvesant Avenue, Lafayette Avenue, a line 100 feet westerly of Stuyvesant Avenue, a line midway between Lafayette Avenue and Kosciuszko Street, a line 200 feet westerly of Stuyvesant Avenue, Kosciuszko Street, Lewis Avenue- Dr. Sandy F. Ray Boulevard, De Kalb Avenue, and Stuyvesant Avenue; and

Ralph Avenue, Gates Avenue, a line 170 feet westerly of Ralph Avenue, a line midway between Gates Avenue and Quincy Street, and a line 150 feet westerly of Ralph Avenue; and

 a line midway between Greene Avenue and Lexington Avenue, the northerly prolongation of a line 280 feet westerly of Ralph Avenue, and a line 150 feet southwesterly of Broadway;

changing from a C8-2 District to an R6A District property bounded by:

- a. Van Buren Street, a line 200 feet easterly of Patchen Avenue, a line midway between Greene Avenue and Van Buren Street, and a line 100 feet easterly of Patchen Avenue; and
- b. Greene Avenue, a line 350 feet easterly of Patchen Avenue, a line midway between Greene Avenue and Lexington Avenue, a line 150 feet southwesterly of Broadway, a line 280 feet westerly of Ralph Avenue and its northerly prolongation, a line midway between Lexington Avenue and Quincy Street, a line 250 feet easterly of Patchen Avenue, Lexington Avenue, a line 200 feet easterly of Patchen Avenue;
- changing from an R5 District to an R6B District property bounded by:
 - a. Lafayette Avenue, Tompkins Avenue, Greene Avenue, and Marcy Avenue- Rev. Dr. Gardner C. Taylor Boulevard;

 Lafayette Avenue, a line 100 feet westerly of Marcus Garvey Boulevard, Van Buren Street, Marcus Garvey Boulevard, Lexington Avenue, a line 150 feet easterly of Tompkins Avenue, Greene Avenue, and a line 100 feet easterly of Tompkins Avenue; and

c. Kosciuszko Street, Lewis Avenue- Dr. Sandy F. Ray Boulevard, Lafayette Avenue, a line 100 feet westerly of Stuyvesant Avenue, Greene Avenue, Lewis Avenue- Dr. Sandy F. Ray Boulevard, Lexington Avenue, and a line 100 feet easterly of Marcus Garvey Boulevard; and

changing from an R6 District to an R6B District property bounded by:

- a. a line 100 feet southerly of Myrtle Avenue, Kent Avenue, Willoughby Avenue, and Classon Avenue;
 - a line 100 feet southerly of Myrtle Avenue, a line midway between Skillman Street and Bedford Avenue, Willoughby Avenue, a line midway between Skillman Street and Bedford Avenue, a line 320 feet southerly of Willoughby Avenue, Bedford Avenue, a line 100 feet northerly of De Kalb Avenue, Franklin Avenue, Willoughby Avenue, a line 100 feet easterly of Kent Avenue, a line 210 feet southerly of Myrtle Avenue, and a line 100 feet westerly of Franklin Avenue;
- c. a line 100 feet southerly of De Kalb Avenue, a line midway between Skillman Street and Bedford Avenue, Lafayette Street, a line 100 feet westerly of Bedford Avenue, Quincy Street, a line 100 feet easterly of Franklin Avenue, Lafayette Avenue, and Franklin Avenue;
- d.

e.

f.

b.

Willoughby Avenue, Walworth Street, a line 108 feet northerly of De Kalb Avenue, a line midway between Walworth Street and Spencer Street, a line 133 feet northerly of De Kalb Avenue, Spencer Street, a line 100 feet northerly of De Kalb Avenue, and a line midway between Bedford Avenue and Spencer Street;

- property bounded by:
 - a. Willoughby Avenue, Franklin Avenue, a line 100 feet northerly of De Kalb Avenue, and Kent Avenue;
 - b. Ellery Street, a line 100 feet easterly of Marcy Avenue- Rev. Dr. Gardner C. Taylor Boulevard, Park Avenue, Tomkins Avenue, Stockton Street, a line 100 feet westerly of Tompkins Avenue, a line midway between Myrtle Avenue and Stockton Street, a line 100 feet easterly of Marcy Avenue- Rev. Dr. Gardner C. Taylor Boulevard, Stockton Street, and Marcy Avenue- Rev. Dr. Gardner C. Taylor Boulevard;
 - c. Flushing Avenue, Throop Avenue, Park Avenue, Tompkins Avenue, a line midway between Ellery Street and Park Avenue, a line 100 feet westerly of Throop Avenue, a line midway between Flushing Avenue and Hopkins Street, and Tompkins Avenue;
 - d.
- a line midway between Myrtle Avenue and Vernon Avenue, a line 100 feet easterly of Nostrand Avenue, a line midway between Hart Street and
- Van Buren Street, a line 100 feet easterly of Patchen Avenue, Greene Avenue, a line 200 feet easterly of Patchen Avenue, Lexington Avenue, Patchen Avenue, Quincy Street, a line 100 feet westerly of Patchen Avenue, a line midway between Lexington Avenue and Greene Avenue, and Patchen Avenue;
- 7. changing from a C4-3 District to an R6A District property bounded by:

i.

a. Quincy Street, a line 100 feet easterly of

- Kosciuszko Street, a line 100 feet westerly of Nostrand Avenue, Clifton Place, Nostrand Avenue, a line midway between Greene Avenue and Lexington Avenue, a line 100 feet westerly of Nostrand Avenue, Quincy Street, Bedford Avenue, a line midway between Quincy Street and Lexington Avenue, and a line 100 feet easterly of Bedford Avenue;
- a line midway between Myrtle Avenue and Vernon Avenue, a line 100 feet westerly of Marcy Avenue- Rev. Dr. Gardner C. Taylor Boulevard, Hart Street, Marcy Avenue- Rev. Dr. Gardner C. Taylor Boulevard, Pulaski Street, a line 100 feet westerly of Marcy Avenue-Rev. Dr. Gardner C. Taylor Boulevard, a line midway between De Kalb Avenue and Pulaski Street, a line 100 feet easterly of Nostrand Avenue, a line midway between Pulaski Street and Hart Street, Nostrand Avenue, a line midway between Willoughby Avenue and Hart Street, and a line 100 feet easterly of Nostrand Avenue;

- Lafayette Avenue, Marcy Avenue- Rev. g. Dr. Gardner C. Taylor Boulevard, Greene Avenue, Tompkins Avenue, Lexington Avenue, a line 100 feet westerly of Tompkins Avenue, Quincy Street, and a line 100 feet easterly of Nostrand Avenue;
- a line midway between Flushing Avenue h. and Hopkins Street, a line 100 feet westerly of Throop Avenue, a line midway between Park Avenue and Ellery Street, Tompkins Avenue, Park Avenue, a line 100 feet easterly of Marcy Avenue- Rev. Dr. Gardner C. Taylor Boulevard, Ellery Street, and Tompkins Avenue;
- a line midway between Myrtle Avenue i. and Vernon Avenue, a line 100 feet westerly of Tompkins Avenue, Vernon Avenue, and a line 100 feet easterly of Marcy Avenue- Rev. Dr. Gardner C. Taylor Boulevard;

Willoughby Avenue, a line 100 feet j. westerly of Tompkins Avenue, a line midway between Pulaski Street and De Kalb Avenue, and a line 100 feet easterly of Marcy Avenue- Rev. Dr. Gardner C. Taylor Boulevard;

- a line midway between De Kalb Avenue k. and Kosciuszko Street, a line 100 feet westerly of Tompkins Avenue, Lafayette Avenue, Marcy Avenue- Rev. Dr. Gardner C. Taylor Boulevard, a line midway between Lafavette Avenue and Kosciuszko Street, and a line 100 feet easterly of Marcy Avenue- Rev. Dr. Gardner C. Taylor Boulevard;
- a line midway between Myrtle Avenue 1. and Vernon Avenue, a line 100 feet westerly of Throop Avenue, a line midway between Pulaski Street and De Kalb Avenue, and a line 100 feet easterly of Tompkins Avenue;
- a line midway between De Kalb Avenue m. and Kosciuszko Street, a line 100 feet westerly of Marcus Garvey Boulevard, Kosciuszko Street, a line 230 feet easterly of Throop Avenue, Lafayette Avenue, and a line 100 feet easterly of Tompkins Avenue;
- Lexington Avenue, a line 100 feet n. westerly of Marcus Garvey Boulevard, a line midway between Quincy Street and Lexington Ävenue, Marcus Garvey Boulevard, Quincy Street, and a line 150 feet easterly of Tomkins Avenue;
- a line midway between Myrtle Avenue о. and Vernon Avenue, a line 100 feet westerly of Marcus Garvey Boulevard, Hart Street, a line 250 feet westerly of Marcus Garvey Boulevard, Pulaski Street, and a line 100 feet easterly of Throop Avenue;
- a line midway between Myrtle Avenue p. and Vernon Avenue, a line 110 feet westerly of Stuyvesant Avenue, Vernon Avenue, Stuyvesant Avenue, Hart Street, Lewis Avenue- Dr. Sandy F. Ray Boulevard, Pulaski Street, a line 100 feet easterly of Marcus Garvey Boulevard, Willoughby Avenue, a line 100 feet westerly of Lewis Avenue- Dr. Sandy F. Ray Boulevard, Vernon Avenue, and a line 200 feet westerly of Lewis Avenue-Dr. Sandy F. Ray Boulevard;
- Kosciuszko Street, a line 200 feet westerly q. of Stuyvesant Avenue, a line midway between Kosciuszko Street and Lafayette Avenue, a line 100 feet westerly of Stuyvesant Avenue, Lafayette Avenue, and Lewis Avenue- Dr. Sandy F. Ray Boulevard;

its northerly prolongation, Lafayette Avenue, Patchen Avenue, a line midway between Greene Avenue and Lexington Avenue, a line 100 feet westerly of Patchen Avenue, Quincy Street, Stuyvesant Avenue, Lexington Avenue, and a line 100 feet easterly of Stuyvesant Avenue; and

16.

18.

19.

c.

c.

d.

e.

f.

- Lexington Avenue, a line 200 feet easterly u. of Patchen Avenue, a line midway between Quincy Street and Lexington Avenue, a line 150 feet westerly of Ralph Avenue, Quincy Street, and Patchen Avenue;
- 11. changing from a C4-3 District to an R6B District property bounded by a line midway between Lexington Avenue and Quincy Street, a line 100 feet westerly of Ralph Avenue, Quincy Street, and a line 150 feet westerly of Ralph Avenue;
- changing from a C8-2 District to an R6B District 12. property bounded by Lexington Avenue, a line 250 feet easterly of Patchen Avenue, a line midway between Lexington Avenue and Quincy Street, and a line 200 feet easterly of Patchen Avenue;
- changing from an R6 District to an R7A District 13. property bounded by:
 - a line 100 feet northerly of Myrtle a. Avenue, Bedford Avenue, Willoughby Avenue, a line midway between Bedford Avenue and Spencer Street, a line 100 feet northerly of De Kalb Avenue, a line 50 feet easterly of Spencer Street, De Kalb Avenue, Nostrand Avenue, Kosciuszko Street, a line 100 feet easterly of Bedford Avenue, a line midway between Lexington Avenue and Quincy Street, Bedford Avenue, Quincy Street, a line 100 feet westerly of Bedford Avenue, Lafayette Avenue, a line midway between Skillman Street and Bedford Avenue, a line 100 feet southerly of De Kalb Avenue, Franklin Avenue, De Kalb Avenue. Classon Avenue, Willoughby Avenue, Kent Avenue, a line 100 feet northerly of De Kalb Avenue, Bedford Avenue, a line 320 feet southerly of Willoughby Avenue, a line midway between Bedford Avenue and Skillman Street, Willoughby Avenue, a line midway between Bedford Avenue and Skillman Street, a line 100 feet southerly of Myrtle Avenue, a line 100 feet westerly of Franklin Avenue, a line 210 feet southerly of Myrtle Avenue, a line 100 feet easterly of Kent Avenue, Willoughby Avenue, Kent Avenue, a line 100 feet southerly of Myrtle Avenue, and Classon Avenue; and;
 - a line midway between Myrtle Avenue b. and Vernon Avenue, a line 100 feet easterly of Marcy Avenue- Rev. Dr. Gardner C. Taylor Boulevard, a line midway between Lafayette Avenue and Kosciuszko Street, Marcy Avenue- Rev. Dr. Gardner C. Taylor Boulevard, De Kalb Avenue, a line 100 feet westerly of Marcy Avenue- Rev. Dr. Gardner C. Taylor Boulevard, Pulaski Street, Marcy Avenue- Rev. Dr. Gardner C. Taylor Boulevard, Hart Street, and a line 100 feet westerly of Marcy Avenue- Rev. Dr. Gardner C. Taylor Boulevard;
- changing from an R6 District to an R7D District 14. property bounded by:
 - Stockton Street, a line 100 feet easterly of a. Marcy Avenue- Rev. Dr. Gardner C. Taylor Boulevard, a line midway between Stockton Street and Myrtle Avenue, a line 100 feet westerly of Tompkins Avenue, Stockton Street, Tompkins Avenue, Myrtle Avenue, Marcus Garvey Boulevard, a line midway between Myrtle Avenue and Vernon Avenue, Nostrand Avenue, Mvrtle Avenue, and Marcy Avenue- Rev. Dr. Gardner C. Taylor Boulevard; and

Avenue, Willoughby Avenue, Stuyvesant Avenue, Vernon Avenue, a line 110 feet westerly of Stuyvesant Avenue, a line midway between Vernon Avenue and Myrtle Avenue, a line 100 feet southwesterly of Broadway, a line midway between Myrtle Avenue and Stockton Street, and Lewis Avenue- Dr. Sandy F. Ray Boulevard;

changing from a C4-3 District to a C4-4L District property bounded by:

- Broadway, Ellery Street, and Marcus a. Garvey Boulevard; and
- Broadway, Howard Avenue, Monroe b. Street, a line 150 feet easterly of Ralph Avenue, Gates Avenue, a line 100 feet easterly of Ralph Avenue, Quincy Street, a line 100 feet westerly of Ralph Avenue, a line midway between Quincy Street and Lexington Avenue, a line 150 feet westerly of Ralph Avenue, Lexington Avenue, a line 150 feet southwesterly of Broadway, and Greene Avenue;
- 17. changing from a C8-2 District to a C4-4L District property bounded by:
 - a line midway between Stockton Street a. and Myrtle Avenue, a line 100 feet southwesterly of Broadway, a line midway between Vernon Avenue and Myrtle Avenue, and Lewis Avenue- Dr. Sandy F. Ray Boulevard;
 - b. Van Buren Street, Broadway, Greene Avenue, a line feet 150 feet southwesterly of Broadway, a line midway between Greene Avenue and Lexington Avenue, a line 350 feet easterly of Patchen Avenue, Greene Avenue, a line 100 feet easterly of Patchen Avenue, a line midway between Van Buren Street and Greene Avenue, and a line 200 feet easterly of Patchen Avenue: and
 - a line 150 feet southwesterly of c. Broadway, Lexington Avenue, a line 150 feet westerly of Ralph Avenue, a line midway between Lexington Avenue and Quincy Street, and a line 280 feet westerly of Ralph Avenue and its northerly prolongation;
 - establishing within an existing R6 District a C2-4 District bounded by:
 - a line 100 feet northerly of Myrtle a. Avenue, Throop Avenue, Myrtle Avenue, and Tompkins Avenue;
 - Park Avenue, Broadway, Lewis Avenueb. Dr. Sandy F. Ray Boulevard, the westerly centerline prolongation of Stockton Street, a line 100 feet westerly of Lewis Avenue- Dr. Sandy F. Ray Boulevard, and a line 100 feet southwesterly of Broadway;
 - Vernon Avenue, a line 100 feet easterly of Marcus Garvey Boulevard, Willoughby Avenue, and Marcus Garvey Boulevard;
 - d. Pulaski Street, a line 100 feet easterly of Marcus Garvey Boulevard, De Kalb Avenue, and Marcus Garvey Boulevard; and
 - Pulaski Street, a line 100 feet easterly of e. Lewis Avenue- Dr. Sandy F. Ray Boulevard, De Kalb Avenue, and Lewis Avenue- Dr. Sandy F. Ray Boulevard;

establishing within a proposed R6A District a C2-4 District bounded by

Flushing Avenue, Throop Avenue, a line a. midway between Flushing Avenue and Street, and To

r.

t.

- Greene Avenue, a line 100 feet westerly of Stuyvesant Avenue, Lexington Avenue, a line 225 feet westerly of Stuyvesant Avenue, Quincy Street, a line 100 feet easterly of Marcus Garvey Boulevard, Lexington Avenue, and Lewis Avenue-Dr. Sandy F. Ray Boulevard;
- Hart Street, a line 30 feet southwesterly s. of Broadway, a line 170 feet westerly of Malcolm X. Boulevard and its northerly prolongation, Pulaski Street, a line 100 feet westerly of Malcolm X. Boulevard, Lafayette Avenue, and a line 100 feet easterly of Stuyvesant Avenue;
 - a line 100 feet northerly of Greene Avenue, a line 100 feet westerly of Malcolm X. Boulevard, Lexington Avenue, a line 100 feet easterly of Malcolm X. Boulevard, Lafayette Avenue, Malcolm X. Boulevard, a line 50 feet southerly of De Kalb Avenue, a line 75 feet easterly of Malcolm X. Boulevard, a line midway between De Kalb Avenue and Kosciuszko Street, a line 315 feet easterly of Malcolm X. Boulevard, Kosciuszko Street, a line 30 feet southwesterly of Broadway, a line 175 feet westerly of Patchen Avenue and
- b. Myrtle Avenue, Lewis Avenue- Dr. Sandy F. Ray Boulevard, a line midway between Myrtle Avenue and Vernon Avenue, and a line 200 feet westerly of Lewis Avenue-Dr. Sandy F. Ray Boulevard;
- changing from an R6 District to a C4-4L District 15. property bounded by:

b.

- Ellery Street, Broadway, Park Avenue, a. and Marcus Garvey Boulevard; and
 - Broadway, Van Buren Street, Patchen Avenue, Lafayette Avenue, a line 175 feet westerly of Patchen Avenue and its northerly prolongation, a line 30 feet southwesterly of Broadway, Kosciuszko Street, a line 315 feet easterly of Malcolm X. Boulevard, a line midway between De Kalb Avenue and Kosciuszko Street, a line 200 feet easterly of Malcolm X. Boulevard, De Kalb Avenue, Malcolm X. Boulevard, Pulaski Street, a line 170 feet westerly of Malcolm X. Boulevard and its northerly prolongation, a line 30 feet southwesterly of Broadway, Hart Street, a line 250 feet easterly of Stuyvesant

- Hopkins Street, Throop Avenue, Park b. Avenue, and a line 100 feet westerly of Throop Avenue;
 - Vernon Avenue, a line 100 feet easterly of Nostrand Avenue, Willoughby Avenue, and Nostrand Avenue;
 - a line midway between Hart Street and Pulaski Street, a line 100 feet easterly of Nostrand Avenue, De Kalb Avenue, a line 200 feet easterly of Nostrand Avenue, Kosciuszko Street, a line 100 feet easterly of Nostrand Avenue, Quincy Street, a line 100 feet westerly of Nostrand Avenue, a line midway between Greene Avenue and Lexington Avenue, Nostrand Avenue, Clifton Place, a line 100 feet westerly of Nostrand Avenue, Kosciuszko Street, and Nostrand Avenue:
 - Ellery Street, a line 100 feet easterly of Marcy Avenue- Rev. Dr. Gardner C. Taylor Boulevard, Stockton Street, and Marcy Avenue- Rev. Dr. Gardner C. Taylor Boulevard:
 - Park Avenue, Tompkins Avenue, Martin Luther King Jr. Place, and a line 100 feet westerly of Tompkins Avenue;

- g. a line midway between Myrtle Avenue and Vernon Avenue, a line 100 feet easterly of Tompkins Avenue, Pulaski Street, Tompkins Avenue, De Kalb Avenue, a line 100 feet westerly of Tompkins Avenue, Willoughby Avenue, Tompkins Avenue, Vernon Avenue, and a line 100 feet westerly of Tompkins Avenue;
- h. a line midway between Myrtle Avenue and Vernon Avenue, a line 100 feet easterly of Throop Avenue, Willoughby Avenue, Throop Avenue, a line midway between Vernon Avenue and Willoughby Avenue, and a line 100 feet westerly of Throop Avenue;
- i. Willoughby Avenue, Throop Avenue, a line midway between Willoughby Avenue and Hart Street, and a line 100 feet westerly of Throop Avenue;
- j. Vernon Avenue, Marcus Garvey Boulevard, Hart Street, and a line 100 feet westerly of Marcus Garvey Boulevard;
- k. Pulaski Street, a line 100 feet easterly of Throop Avenue, a line midway between Pulaski Street and De Kalb Avenue, a line 100 feet westerly of Marcus Garvey Boulevard, Pulaski Street, Marcus Garvey Boulevard, De Kalb Avenue, a line 100 feet easterly of Marcus Garvey Boulevard, Quincy Street, Marcus Garvey Boulevard, a line midway between Quincy Street and Lexington Avenue, a line 100 feet westerly of Marcus Garvey Boulevard, Lexington Avenue, Marcus Garvey Boulevard, Van Buren Street, a line 100 feet westerly of Marcus Garvey Boulevard, Lafayette Avenue, Marcus Garvey Boulevard, a line midway between Lafayette Avenue and Kosciuszko Street, a line 100 feet westerly of Marcus Garvey Boulevard, a line midway between De Kalb Avenue and Kosciuszko Street, a line 100 feet easterly of Tompkins Avenue, a line midway between Pulaski Street and De Kalb Avenue, and Throop Avenue;
- l. Lexington Avenue, a line 100 feet easterly of Tompkins Avenue, Quincy Street, and a line 100 feet westerly of Tompkins Avenue;
- m. De Kalb Avenue, a line 100 feet easterly of Lewis Avenue- Dr. Sandy F. Ray Boulevard, Kosciuszko Street, and Lewis Avenue- Dr. Sandy F. Ray Boulevard;
- n. Kosciuszko Street, Stuyvesant Avenue, Lafayette Avenue, and a line 100 feet westerly of Stuyvesant Avenue;
- o. Van Buren Street, Stuyvesant Avenue, Greene Avenue, and a line 100 feet westerly of Stuyvesant Avenue,
- p. Pulaski Street, Malcolm X. Boulevard, De Kalb Avenue, a line 200 feet easterly of Malcolm X. Boulevard, a line midway between De Kalb Avenue and Kosciuszko Street, a line 75 feet westerly of Malcolm X. Boulevard, a line 50 feet southerly of De Kalb Avenue, Malcolm X. Boulevard, Lafayette Avenue, and a line 100 feet westerly of Malcolm X. Boulevard,
- q. Lafayette Avenue, a line 100 feet easterly of Malcolm X. Boulevard, Van Buren Street, and Malcolm X. Boulevard,
- r. Greene Avenue, Malcolm X. Boulevard, Lexington Avenue, and a line 100 feet westerly of Malcolm X. Boulevard,
- s. a line midway between Greene Avenue and Lexington Avenue, a line 280 feet westerly of Ralph Avenue and its

- Avenue, a line 50 feet easterly of Spencer Street, De Kalb Avenue, a line 300 feet easterly of Spencer Court, a line 100 feet southerly of De Kalb Avenue, Bedford Avenue, Kosciuszko Street, a line 100 feet easterly of Bedford Avenue, a line midway between Lexington Avenue and Quincy Street, Bedford Avenue, Quincy Street, a line 100 feet westerly of Bedford Avenue, Lafayette Avenue, a line midway between Bedford Avenue and Skillman Street, a line 100 feet southerly of De Kalb Avenue, Franklin Avenue, De Kalb Avenue, and Classon Avenue;
- d. a line midway between Myrtle Avenue and Vernon Avenue, a line 100 feet easterly of Marcy Avenue- Rev. Dr. Gardner C. Taylor Boulevard, Pulaski Street, Marcy Avenue- Rev. Dr. Gardner C. Taylor Boulevard, Hart Street, and a line 100 feet westerly of Marcy Avenue-Rev. Dr. Gardner C. Taylor Boulevard; and
- e. De Kalb Avenue, a line 100 feet easterly of Marcy Avenue- Rev. Dr. Gardner C. Taylor Boulevard, a line midway between Kosciuszko Street and Lafayette Avenue, and Marcy Avenue- Rev. Dr. Gardner C. Taylor Boulevard;
- 22. establishing within a proposed R7D District a C2-4 District bounded by:
 - a. Stockton Street, a line 100 feet easterly of Marcy Avenue- Rev. Dr. Gardner C. Taylor Boulevard, a line midway between Stockton Street and Myrtle Avenue, a line 100 feet westerly of Tompkins Avenue, Stockton Street, Tompkins Avenue, Myrtle Avenue, Marcus Garvey Boulevard, a line midway between Myrtle Avenue and Vernon Avenue, Nostrand Avenue, Myrtle Avenue, and Marcy Avenue- Rev. Dr. Gardner C. Taylor Boulevard; and
 - Myrtle Avenue, Lewis Avenue- Dr. Sandy
 F. Ray Boulevard, a line midway between Myrtle Avenue and Vernon Avenue; and a line 200 feet westerly of Lewis Avenue-Dr. Sandy F. Ray Boulevard;
- 23. establishing a Special Enhanced Commercial District (EC-4) bounded by Broadway, Howard Avenue, a line 30 feet southwesterly of Broadway, and Marcus Garvey Boulevard;

as shown on a diagram (for illustrative purposes only) dated May 7, 2012, and subject to the conditions of CEQR Declaration E-285.

No. 8 CD 3 N 120295 ZRK IN THE MATTER OF an application submitted by the Department of City Planning, pursuant to Section 201 of the New York City Charter, for an amendment of the Zoning Resolution of the City of New York, relating to Article I,

Department of City Planning, pursuant to Section 201 of the New York City Charter, for an amendment of the Zoning Resolution of the City of New York, relating to Article I, Chapters I and II, Article II, Chapter III, Article III, Chapters III, IV, V, and VI, Article VI, Chapter II, and Article XIII, Chapter II.

Matter in <u>underline</u> is new, to be added; Matter in strikeout is old, to be deleted; Matter within # # is defined in Section 12-10; * * * indicate where unchanged text appears in the Zoning Resolution

* * * Article I General Provisions Chapter 1 Title, Establishment of Controls and Interpretation of Regulations

11-122

Districts established

In order to carry out the purposes and provisions of this Resolution, the following districts are hereby established:

* *

In order to carry out the special purposes of this Resolution as set forth in Article XIII, Chapter 2, the #Special Fourth Avenue Enhanced Commercial District# is hereby established.

* * * 12-10 Definitions

* * *

Special Enhanced Commercial District The "Special Enhanced Commercial District" is a Special Purpose District designated by the letters "EC" in which special regulations set forth in Article XIII, Chapter 2 apply.

Special Fourth Avenue Enhanced Commercial District-

The "Special Fourth Avenue Enhanced Commercial District" is a Special Purpose District designated by the letters "EC" in which special regulations set forth in Article XIII, Chapter 2 apply.

* * * * Chapter 4 Sidewalk Cafe Regulations

Sidewalk Cafe Regulations

* * 14-44

Special Zoning Districts Where Certain Sidewalk Cafes are Permitted

| * * * <u>Brooklyn</u> | <u>#Enclosed</u> Sidewalk Cafe# | <u>#Unenclosed</u> Sidewalk Cafe# |
|--|------------------------------------|--------------------------------------|
| Fourth Avenue Enhanced Commercial District | No | Yes |
| Bay Ridge District | No | Yes |
| Coney Island District | No | Yes |
| Coney Island Mixed Use District Downtown Brooklyn District | Yes Yes | Yes Yes |
| Enhanced Commercial District <u>1 (Fourth Avenue)</u> | <u>No</u> | Yes |
| Enhanced Commercial District X (Broadway, Bedford- Stuyvesant) | No | Yes |

ARTICLE II

RESIDENCE DISTRICT REGULATIONS

Chapter 3

Bulk Regulations for Residential Buildings in Residence Districts

* * 23-144

In designated areas where the Inclusionary Housing Program is applicable

In #Inclusionary Housing designated areas#, as listed in the table in this Section, the maximum permitted #floor area ratios# shall be as set forth in Section 23-952 (Floor area compensation in Inclusionary Housing designated areas). The locations of such areas are specified in APPENDIX F (Inclusionary Housing Designated Areas) of this Resolution.

| Community District | Zoning District |
|---------------------------------|----------------------|
| | |
| Community District 1, Bronx | R6A R7-2 R7A R7X R8A |
| Community District 4, Bronx | R8A R9D |
| Community District 7, Bronx | R7D |
| Community District 1, Brooklyn | R6 R6A R6B R7A R7-3 |
| Community District 2, Brooklyn | R7A R8A R9A |
| Community District 3, Brooklyn | <u>R7A</u> R7D |
| Community District 6, Brooklyn | R7-2 |
| Community District 7, Brooklyn | R7A R8A |
| Community District 14, Brooklyn | R7A |
| Community District 3, Manhattan | R7A R8A R9A |
| Community District 6, Manhattan | R10 |
| Community District 7, Manhattan | R9A R10 |
| Community District 1, Queens | R7A |
| Community District 2, Queens | R7X |
| * * * | |

ARTICLE III

| northerly prolongation, a line midway between Lexington Avenue and Quincy | Commer * * | rcial 1 |
|---|------------------------|-------------------|
| Street, a line 250 feet easterly of Patchen Avenue, Lexington Avenue, and a line 100 feet easterly of Patchen Avenue; and | C4-4 C4-4A C4-4D | Gei Gei Gei |
| Quincy Street a line 100 feet easterly of | $\frac{C4-4L}{C4.5}$ | Gei |

- t. Quincy Street, a line 100 feet easterly of Ralph Avenue, Gates Avenue, and Ralph Avenue;
- 20. establishing within a proposed R6B District a C2-4 District bounded by a line midway between De Kalb Avenue and Kosciuszko Street, a line 100 feet easterly of Throop Avenue, Van Buren Street, and a line 100 feet westerly of Throop Avenue;
- 21. establishing within a proposed R7A District a C2-4 District bounded by:
 - a. a line 100 feet northerly of Myrtle Avenue, Bedford Avenue, a line 100 feet southerly of Myrtle Avenue, and Classon Avenue;
 - Willoughby Avenue, Bedford Avenue, a line 320 feet southerly of Willoughby Avenue, and a line midway between Skillman Street and Bedford Avenue;
 - c. a line 100 feet northerly of De Kalb

 *
 *

 4-4
 General Commercial District

 4-4A
 General Commercial District

 4-4D
 General Commercial District

 4-4L
 General Commercial District

 4-5
 General Commercial District

 *
 *

$\underset{*}{\overset{\text{Special Purpose Districts}}{\overset{\text{Special Purpose Dis$

Establishment of the Special Downtown Jamaica District In order to carry out the special purposes of this Resolution as set forth in Article XI, Chapter 5, the #Special Downtown Jamaica District# is hereby established.

Establishment of the Special Enhanced Commercial District

In order to carry out the special purposes of this Resolution as set forth in Article XIII, Chapter 2, the #Special Enhanced Commercial District# is hereby established.

Establishment of the Special Forest Hills District

In order to carry out the special purposes of this Resolution as set forth in Article VIII, Chapter 6, the #Special Forest Hills District# is hereby established.

Establishment of the Special Fourth Avenue Enhanced Commercial District AKTICLE III COMMERCIAL DISTRICT REGULATIONS * * * Chapter 3 Bulk Regulations for Commercial or Community Facility Buildings in Commercial Districts * * * 33-122 Commercial buildings in all other Commercial Districts C1-6 C1-7 C1-8 C1-9 C2-6 C2-7 C2-8 C3 C4 C5 C6 C7 C8

In the districts indicated, the maximum #floor area ratio# for a #zoning lot# containing only #commercial uses# shall not exceed the #floor area ratio# set forth in the following table:

| Districts | Maximum #Floor Area Ratio# |
|---|----------------------------|
| C3 | 0.50 |
| C4-1 C8-1 | 1.00 |
| C1-6 C1-7 C1-8 C1-9 C2-6 C2- C2-8 C7 C8-2 C8-3 | 7 2.00 |
| C4-2A C4-3A | 3.00 |
| C4-2 C4-2F C4-3 C4-4 C4-4D C4-6 | C4-5 3.40 |
| C4-4A <u>C4-4L</u> C4-5A C4-5X C5 | -1 4.00 |

| C4-5D | 4.20 |
|-------------------------------|-------|
| C8-4 | 5.00 |
| C6-1 C6-2 C6-3 | 6.00 |
| C6-3D | 9.00 |
| C4-7 C5-2 C5-4 C6-4 C6-5 C6-8 | 10.00 |
| C5-3 C5-5 C6-6 C6-7 C6-9 | 15.00 |
| | |

33-123

Community facility buildings or buildings used for both community facility and commercial uses in all other Commercial Districts C1-6 C1-7 C1-8 C1-9 C2-6 C2-7 C2-8 C3 C4 C5 C6 C8

In the districts indicated, the maximum #floor area ratio# for a #zoning lot# containing #community facility uses#, or for a #zoning lot# containing both #commercial# and #community facility uses#, shall not exceed the #floor area ratio# set forth in the following table:

| Districts | Maximum #Floor Area Ratio# |
|--|----------------------------|
| C3 | 1.00 |
| C4-1 | 2.00 |
| C8-1 | 2.40 |
| C4-2A C4-3A | 3.00 |
| C1-6A C2-6A C4-4A <u>C4-4L</u> C4 | -5A 4.00 |
| C4-5D | 4.20 |
| C4-2 C4-3 C8-2 | 4.80 |
| C4-5X | 5.00 |
| C6-1A | 6.00 |
| C1-6 C1-7 C2-6 C4-2F C4-4 C4 C4-5 C6-1 C6-2 C8-3 C8-4 | 4-4D 6.50 |
| C1-8A C2-7A C6-3A | 7.50 |
| C1-8X C2-7X C6-3D C6-3X | 9.00 |
| C1-8 C1-9 C2-7 C2-8 C4-6 C4- C5-1 C5-2 C5-4 C6-3 C6-4 C6- C6-8 | |
| | |
| C5-3 C5-5 C6-6 C6-7 C6-9 | 15.00 |
| * * * | |

33-432

In other Commercial Districts

C1-6A C1-7A C1-8A C1-8X C1-9A C2-6A C2-7A C2-7X C2-8A C4-2A C4-3A C4-4A C4-4D C4-4L C4-5A C4-5D C4-5X C4-6A C4-7A C5-1A C5-2A C6-2A C6-3A C6-3D C6-3X C6-4A C6-4X

(b) In the districts indicated, the height and setback regulations of Sections 33-43 through 33-457, inclusive, shall not apply. In lieu thereof, the provisions of Section 35-24 (Special Street Wall Location and Height and Setback Regulations in Certain Districts) shall apply.

33-493

Special provisions along certain district boundaries

C1-6A C1-7A C1-8A C1-9A C2-6A C2-7A C2-7X C2-8A C4-2A C4-3A C4-4A C4-4D <u>C4-4L</u> C4-5A C4-5D C4-5X C4-6A C4-7A C5-1A C5-2A

C6-2A C6-3A C6-3D C6-3X C6-4A C6-4X

In the districts indicated, and in C1 and C2 Districts mapped within R6A, R7A, R7B, R7D, R7X, R8A, R8B, R8X, R9A, R9D, R9X, R10A or R10X Districts, the #development# or #enlargement# of a #building#, or portions thereof, within 25 feet of an R1, R2, R3, R4, R5 or R6B District shall comply with the requirements for R6B Districts in Section 23-633 (Street wall location and height and setback regulations in certain districts).

the #bulk# regulations for C4-4L Districts in Article III, Chapter 5 (Bulk Regulations for Mixed Buildings in Commercial Districts), shall apply to #residential buildings#.

Existing #buildings or other structures# that do not comply with one or more of the applicable #bulk# regulations are #non-complying buildings or other structures# and are subject to the regulations set forth in Article V, Chapter 4.

Special regulations applying only in Special Purpose Districts are set forth in Articles VIII, IX, X, XI, XII and XIII.

All C6-1A Districts shall comply with the regulations of C6-1 $\,$ Districts except as set forth in Section 34-112.

In Manhattan Community Districts 1, 2, 3, 4, 5 and 6, Brooklyn Community Districts 1, 2, 6 and 8, and Queens Community Districts 1 and 2, the #conversion# of non-#residential floor area# to #residences# in #buildings# erected prior to December 15, 1961, or January 1, 1977, as applicable, shall be subject to the provisions of Article 1, Chapter 5 (Residential Conversions within Existing Buildings), unless such #conversions# meet the requirements for new #residential development# of Article II (Residence District Regulations)

Special regulations applying in the #waterfront area# are set forth in Article VI, Chapter 2.

34-011 **Quality Housing Program**

In C1 and C2 Districts mapped within #Residence (a) Districts# with a letter suffix, and in C1-6A, C1-7A, C1-8A, C1-8X, C1-9A, C2-6A, C2-7A, C2-7X, C2-8A, C4-2A, C4-3A, C4-4A, C4-4D, <u>C4-4L</u>, C4-5A, C4-5D, C4-5X, C4-6A, C4-7A, C5-1A, C5-2A, C6-2A, C6-3A, C6-3D, C6-3X, C6-4A or C6-4X Districts, #residential buildings# shall comply with all of the requirements of Article II, Chapter 8 (Quality Housing Program).

* **Chapter 5**

Bulk Regulations for Mixed Buildings in Commercial Districts

- *
- 35-011

Quality Housing Program

- In C1 and C2 Districts mapped within R6 through (a) R10 Districts with a letter suffix, and in C1-6A, C1-7A, C1-8A, C1-8X, C1-9A, C2-6A, C2-7A, C2-7X, C2-8A, C4-2A, C4-3A, C4-4A, C4-4D, C4-4L, C4-5A, C4-5D, C4-5X, C4-6A, C4-7A, C5-1A, C5-2A, C6-2A, C6-3A, C6-3D, C6-3X, C6-4A or C6-4X Districts, any #residential# portion of a #building# shall comply with all of the regulations of Article II, Chapter 8 (Quality Housing Program), and the entire #building# shall comply with the provisions of Sections 28-33 (Planting Areas) and 28-50 (PARKING FOR QUALITY HOUSING). In C1 and C2 Districts mapped within R5D Districts, only those regulations of Article II, Chapter 8, as set forth in Section 28-01 (Applicability of this Chapter), shall apply.
- * 35-23

Residential Bulk Regulations in Other C1 or C2 Districts or in C3, C4, C5 or C6 Districts

C1-6A C1-7A C1-8A C1-8X C1-9A C2-6A C2-7A C2-7X C2-8A C4-2A C4-3A

C4-4A C4-4D $\underline{\text{C4-4L}}$ C4-5A C4-5D C4-5X C4-6A C4-7A C5-1A C5-2A C6-2A C6-3A

C6-3D C6-3X C6-4A C6-4X

In the districts indicated, the #bulk# regulations for (b) #residential# portions of #buildings# are the #bulk# regulations for the #Residence Districts# set forth in the following table. However, the height and setback regulations of Sections 23-60 through 23-65, inclusive, shall not apply. In lieu thereof, Section 35-24 shall apply.

Applicable #Residence District District#

this Section. The height of all #buildings or other structures# shall be measured from the #base plane#.

Permitted obstructions (a)

> C1-6A C1-7A C1-8A C1-8X C1-9A C2-6A C2-7A C2-7X C2-8A C4-2A C4-3A C4-4A C4-4D $\underline{\text{C4-4L}}$ C4-5A C4-5D C4-5X C4-6A C4-7A C5-1A C5-2A C6-2A C6-3A C6-3D C6-3X C6-4A C6-4X

In the districts indicated, and in other $\mathrm{C1}\xspace$ or $\mathrm{C2}\xspace$ Districts when mapped within R6A, R6B, R7A, R7B, R7D, R7X, R8A, R8B, R8X, R9A, R9D, R9X, R10A or R10X Districts, and for #Quality Housing buildings# in other #Commercial Districts#, the provisions of Section 33-42 shall apply to any #building or other structure#. In addition, a dormer may be allowed as a permitted obstruction pursuant to paragraph (c) of Section 23-621 (Permitted obstructions in certain districts), and an elevator shaft and associated vestibule may be allowed as a permitted obstruction, pursuant to paragraph (f) of Section 23-62.

#Street wall# location

(b)

C1-6A C2-6A C4-2A C4-3A C4-4A C4-5A C4-5X

(1)In the districts indicated, and in C1 or C2 Districts when mapped within R6A, R6B, R7A, R7B or R7X Districts, and for #Quality Housing buildings# in other #Commercial Districts# with a residential equivalent of an R6 or R7 District, at least 70 percent of the #aggregate width of street walls# shall be located within eight feet of the #street line# and shall extend to at least the minimum base height specified in Table A of this Section for #buildings# in contextual districts, or Table B for #buildings# in non-contextual districts, or the height of the #building#, whichever is less. The remaining 30 percent of the #aggregate width of street walls# may be located beyond eight feet of the #street line#.

> Existing #buildings# may be horizontally #enlarged# without regard to #street wall# location provisions, provided the amount of new #floor area# does not exceed 50 percent of the amount of #floor area# existing on June 29, 1994, and the #enlarged# portion of the #building# does not exceed one #story# or 15 feet in height, whichever is less.

For #zoning lots# bounded by more than one #street line#, these #street wall# location provisions shall be mandatory along only one #street line#.

Where only one #street line# is coincident with the boundary of a #Commercial District# mapped along an entire #block# front, the #street wall# location provisions shall apply along such coincident #street line#. For all other #zoning lots#, the #street wall# location provisions shall apply along at least one #street line#.

C1-7A C1-8A C1-8X C1-9A C2-7A C2-7X C2-8A C4-4D C4-5D

- (2)In the districts indicated, and in C1 or C2 Districts when mapped within R7D, R8A, R8B, R8X, R9A, R9D, R9X, R10A or R10X Districts, and for #Quality Housing buildings# in other C1 or C2 Districts with a residential equivalent of an R8, R9 or R10 District, the following #street wall# location provisions shall apply along #wide streets# and along #narrow streets# within 50 feet of their intersection with a #wide street#:
 - (i) The #street wall# shall be located on the #street line# and

Chapter 4 Bulk Regulations for Residential Buildings in **Commercial Districts**

34-00 APPLICABILITY AND DEFINITIONS

34-01 Applicability of this Chapter

The #bulk# regulations of this Chapter apply to any #zoning lot# containing only #residential buildings# in any #Commercial District# in which such #buildings# are permitted. Where a #residential building# and one or more #buildings# containing non-#residential uses# are on a single #zoning lot#, the #bulk# regulations of Article III, Chapter 5, shall apply. In addition, the #bulk# regulations of this Chapter or of specified Sections thereof also apply in other provisions of this Resolution where they are incorporated by cross reference.

However, in C3A Districts, the #bulk# regulations of this Chapter shall not apply to any #residential building#. In lieu thereof, the #bulk# regulations for R3A Districts of in Article II, Chapter 3 (Bulk Regulations for Residential Buildings in Residence Districts), shall apply to #residential buildings#.

In C4-4L Districts, the #bulk# regulations of this Chapter shall not apply to any #residential building#. In lieu thereof,

| R6A | C4-2A C4-3A |
|------|--------------------------------------|
| R7A | C1-6A C2-6A C4-4A <u>C4-4L</u> C4-5A |
| R7D | C4-5D |
| R7X | C4-5X |
| R8A | C1-7A C4-4D C6-2A |
| R9A | C1-8A C2-7A C6-3A |
| R9D | C6-3D |
| R9X | C1-8X C2-7X C6-3X |
| R10A | C1-9A C2-8A C4-6A C4-7A |
| | C5-1A C5-2A C6-4A |
| R10X | C6-4X |
| | |

35-24

Special Street Wall Location and Height and Setback Regulations in Certain Districts

C1-6A C1-7A C1-8A C1-8X C1-9A C2-6A C2-7A C2-7X C2-8A C4-2A C4-3A C4-4A C4-4D <u>C4-4L</u> C4-5A C4-5D C4-5X C4-6A C4-7A C5-1A C5-2A C6-2A C6-3A C6-3D C6-3X C6-4A C6-4X

In the districts indicated, and in other C1 or C2 Districts when mapped within R6A, R6B, R7A, R7B, R7D, R7X, R8A, R8B, R8X, R9A, R9D, R9X, R10A or R10X Districts, for all #buildings or other structures#, and for #Quality Housing buildings# in other #Commercial Districts#, #street wall# location and height and setback regulations are set forth in

extend along the entire #street# frontage of the #zoning lot# up to at least the minimum base height specified in Table A of this Section for #buildings# in contextual districts, or Table B for #buildings# in non-contextual districts, or the height of the #building#, whichever is less. To allow articulation of #street walls# at the intersection of two #street lines#, the #street wall# may be located anywhere within an area bounded by the two #street lines# and a line connecting such #street lines# at points 15 feet from their intersection.

In C1 or C2 Districts when mapped within R9D Districts, to allow articulation of #street walls# at the intersection of two #street lines#, up to 50 percent of the area bounded by the two #street lines# and lines parallel to and 50 feet from such #street lines# may be unoccupied by a #building#. However, where one such #street line# fronts an elevated rail line, a minimum of

25 percent and a maximum of 50 percent of the area bounded by the two #street lines# and lines parallel to and 50 feet from such #street lines# shall be unoccupied by a #building#.

(ii) Recesses, not to exceed three feet in depth from the #street line#, shall be permitted on the ground floor where required to provide access to the #building#.

> Above a height of 12 feet above the #base plane#, up to $30\,$ percent of the #aggregate width of street walls# may be recessed beyond the #street line#, provided any such recesses deeper than 10 feet along a #wide street#, or 15 feet along a #narrow street#, are located within an #outer court#. Furthermore, no recesses shall be permitted within 30 feet of the intersection of two #street lines# except to articulate the #street walls# as set forth in paragraph (b)(2)(i) of this Section.

(iii) Where a continuous sidewalk widening is provided along the entire #block# frontage of a #street#, the boundary of the sidewalk widening shall be considered to be the #street line# for the purposes of this Section.

No #street wall# location rules shall apply along #narrow streets# beyond 50 feet of their intersection with a #wide street#.

C4-6A C4-7A C5-1A C5-2A C6-2A C6-3A C6-3D C6-3X C6-4A C6-4X

(3)In the districts indicated, and for #Quality Housing buildings# in other C4, C5 or C6 Districts with a residential equivalent of an R8, R9 or R10 District, the #street wall# location requirements shall be as set forth in paragraph (b)(2), inclusive, of this Section, except that a $\# {\it street wall} \#$ with a minimum height of 12 feet shall be required on a #narrow street line# beyond 50 feet of its intersection with a #wide street#, and shall extend along such entire #narrow street# frontage of the #zoning lot#.

> In C6-4X Districts, <code>#public plazas#</code> are only permitted to front upon a #narrow street line# beyond 50 feet of its intersection with a #wide street line#. The #street wall# location provisions of this Section shall not apply along any such #street line# occupied by a #public plaza#.

In C6-3D Districts, to allow articulation of #street walls# at the intersection of two #street lines#, up to 50 percent of the area bounded by the two #street lines# and lines parallel to and 50 feet from such #street lines# may be unoccupied by a #building#.

However, where one such #street line# fronts an elevated rail line, a minimum of 25 percent and a maximum of 50 percent of the area bounded by the two #street lines# and lines parallel to and 50 feet from such #street lines# shall be unoccupied by a #building#.

<u>C4-4L</u>

<u>(4)</u> In C4-4L Districts, the #street wall# location provisions of paragraph, (b)(1), of this Section shall apply along any #street# that does not contain an elevated rail line. For #zoning lots# bounded by a #street# containing an elevated rail line, the

and extend to at least the minimum base height, or the height of the #building#, whichever is less, up to the maximum base height.

Setback regulations (c)

> C1-6A C1-7A C1-8A C1-8X C1-9A C2-6A C2-7A C2-7X C2-8A C4-2A C4-3A C4-4A C4-4D <u>C4-4L</u> C4-5A C4-5D C4-5X C4-6A C4-7A C5-1A C5-2A C6-2A C6-3A C6-3D C6-3X C6-4A C6-4X

In the districts indicated, and in C1 or C2 Districts when mapped within R6A, R6B, R7A, R7B, R7D, R7X, R8A, R8B, R8X, R9A, R9D, R9X, R10A or R10X Districts, for all #buildings#, and for #Quality Housing buildings# in other #Commercial Districts#, setbacks are required for all portions of #buildings or other structures# that exceed the maximum base height specified in the table in this Section. Such setbacks shall be provided in accordance with the following regulations:

- (1) At a height not lower than the minimum base height or higher than the maximum base height specified in Table A of this Section for #buildings# in contextual districts, and Table B for #buildings# in non-contextual districts, a setback with a depth of at least 10 feet shall be provided from any #street wall# fronting on a #wide street#, and a setback with a depth of at least 15 feet shall be provided from any #street wall# fronting on a #narrow street#, except such dimensions may include the depth of any permitted recesses in the #street wall#.
- (2)These setback provisions are optional for any #building# wall that is either located beyond 50 feet of a #street line# or oriented so that lines drawn perpendicular to it in plan would intersect a #street line# at an angle of 65 degrees or less. In the case of an irregular #street line#, the line connecting the most extreme points of intersection shall be deemed to be the #street line#. Furthermore, dormers provided in accordance with the provisions of paragraph (a) of this Section may penetrate a required setback area.
- In C6-3D Districts, for #buildings or other (3)structures# on #zoning lots# that front upon an elevated rail line, at a height not lower than 15 feet or higher than 25 feet, a setback with a depth of at least 20 feet shall be provided from any #street wall# fronting on such elevated rail line, except that such dimensions may include the depth of any permitted recesses in the #street wall# and the depth of such setback may be reduced by one foot for every foot that the depth of the #zoning lot#, measured perpendicular to the elevated rail line, is less than 110 feet, but in no event shall a setback less than 10 feet in depth be provided above the minimum base height.
 - The setback provisions of (i) paragraph (c) of this Section are optional where a #building# wall is within the area bounded by two intersecting #street lines# and lines parallel to and 70 feet from such #street lines#.
 - Where such #building# is adjacent to a #public park#, such setback may be provided at grade for all portions of #buildings# outside of the area bounded by two intersecting #street lines# and lines parallel to and 70 feet from such #street lines#, provided that any area unoccupied by a #building# shall be improved to Department of Transportation standards for

this Section for contextual districts, or Table B for non-contextual districts, except as provided in this paragraph, (d), inclusive:

C6-3D C6-4X

- In the districts indicated, any #building# <u>(1)</u> or #buildings#, or portions thereof, which in the aggregate occupy not more than 40 percent of the #lot area# of a #zoning lot# (or, for #zoning lots# of less than 20,000 square feet, the percentage set forth in the table in Section 33-454) above a height of 85 feet above the #base plane#, is hereinafter referred to as a tower. Dormers permitted within a required setback area pursuant to paragraph (a) of this Section shall not be included in tower #lot coverage#. Such tower or towers may exceed a height limit of 85 feet above the #base plane#, provided:
 - at all levels, such tower is set (1)(i) back from the #street wall# of a base at least 15 feet along a #narrow street#, and at least 10 feet along a #wide street#, except such dimensions may include the depth of any permitted recesses in the #street wall#;
 - the base of such tower complies (2)(ii) with the #street wall# location provisions of paragraph (b) of this Section, and the setback provisions of paragraph $\left(c\right)$ of this Section; and

(3)(iii) the minimum coverage of such tower above a height of 85 feet above the #base plane# is at least 33 percent of the #lot area# of the #zoning lot#; however, such minimum coverage requirement shall not apply to the highest 40 feet of such tower.

In C6-3D Districts, the highest four #stories#, or as many #stories# as are located entirely above a height of 165 feet, whichever is less, shall have a #lot coverage# of at least 50 percent of the #story# immediately below such #stories#, and a maximum #lot coverage# of 80 percent of the #story# immediately below such #stories#. Such reduced #lot coverage# shall be achieved by one or more setbacks on each face of the tower, where at least one setback on each tower face has a depth of at least four feet, and a width that, individually or in the aggregate, is equal to at least 10 percent of the width of such respective tower face. For the purposes of this paragraph, each tower shall have four tower faces, with each face being the side of a rectangle within which the outermost walls of the highest #story# not subject to the reduced #lot coverage# provisions have been inscribed. The required setbacks shall be measured from the outermost walls of the #building# facing each tower face Required setback areas may overlap.

In C6-3D Districts, for towers fronting on elevated rail lines, the outermost walls of each #story# located entirely above a height of 85 feet shall be inscribed within a rectangle. The maximum length of any side of such rectangle that is parallel or within 45 degrees of being parallel to such elevated rail line shall be 125 feet, or 75 percent of the frontage of the #zoning lot# along such elevated rail line, whichever is less.

<u>C4-4L</u>

<u>(2)</u>

(ii)

(4)

(d)

following regulations shall apply along the frontage facing the elevated rail line:

(i) a sidewalk widening shall be provided along the entire #zoning lot# frontage of such <u>#street# containing an elevated</u> rail line. Such sidewalk widening shall have a depth of five feet, shall be improved to **Department of Transportation** standards for sidewalks, shall be at the same level as the adjoining public sidewalk, and shall be accessible to the public at all times. A line parallel to and five feet from the #street line# of such #street# containing an elevated rail line, as measured within the #zoning lot#, shall be considered the <u>#street line# for the purpose of</u> applying all regulations of this Section, 35-24, inclusive.

<u>(ii)</u>

 $\underline{at \ least \ 70 \ percent \ of \ the}$ $\underline{\texttt{#aggregate width of street}}$ walls# shall be located at the #street line# of the #street# containing the elevated rail line

sidewalks, shall be at the same level as the adjoining public sidewalks, and shall be accessible to the public at all times.

- In C4-4L Districts, for #zoning lots# bounded by a #street# containing an elevated rail line, the setback provisions of this paragraph (c) are modified as follows:
 - a setback with a depth of at <u>(i)</u> least 15 feet from the #street line# of the #street# containing the elevated rail line shall be provided at a height not lower than the minimum base height of either 30 feet or three #stories#, whichever is less, and not higher than the maximum base height of either 65 feet or six #stories#, whichever is less; and <u>(ii)</u> dormers shall not be a
 - permitted obstruction within such setback distance.

Maximum #building# height No #building or other structure# shall exceed the maximum #building# height specified in Table A of

In C4-4L Districts, for #zoning lots# bounded by a #street# containing an elevated rail line and within 125 feet of such #street#, the maximum #building# height shall be 100 feet or ten #stories#, whichever is less.

(e) Additional regulations

> C1-6A C1-7A C1-8A C1-8X C1-9A C2-6A C2-7A C2-7X C2-8A C4-2A C4-3A C4-4A C4-4D <u>C4-4L</u> C4-5A C4-5D C4-5X C4-6A C4-7A C5-1A C5-2A C6-2A C6-3A C6-3D C6-3X C6-4A C6-4X

In the districts indicated, and in C1 or C2 Districts when mapped within R6A, R6B, R7A, R7B, R7D, R7X, R8A, R8B, R8X, R9A, R9D, R9X, R10A or R10X Districts, and for #Quality Housing buildings# in other #Commercial Districts#, the following additional provisions shall apply:

- Existing #buildings# may be vertically (1)enlarged by up to one #story# or 15 feet without regard to the #street wall# location requirements of paragraph (b) of this Section.
- (2)On #through lots# that extend less than 180 feet in maximum depth from #street#

(3)

(4)

(5)

(6)

(7)

THE CITY RECORD

2135

| | et#, the #street wall# location | C4-5D | | 60 | 85 | 100 | Ι |
|--------------------------------|--|---|---|---------------------------|-------------------------|---|---|
| mandat | ments of paragraph (b) shall be ory along only one #street# | <u>C4-4L</u> | | <u>40</u> | <u>65</u> | <u>80</u> | |
| such #s | e. <u>However, in C4-4L Districts,</u> treet wall# location regulations pply along the frontage of any | C1 or C2 r C4-5X | napped in R7X | 60 | 85 | 125 | |
| | # containing an elevated rail line. | C1 or C2 r | napped in R8B | 55 | 60 | 75 | |
| base he shall no | reet wall# location and minimum ight provisions of paragraph (b) ot apply along any #street# | C1 or C2 r C1-7A C4- | napped in R8A 4D C6-2A | 60 | 85 | 120 | |
| #buildi | e of a #zoning lot# occupied by ngs# whose #street wall# heights ns will remain unaltered. | C1 or C2 r | napped in R8X | 60 | 85 | 150 | |
| The min paragra | nimum base height provisions of ph (b) shall not apply to #buildings | | napped in R9A** C2-7A** C6-3A** | 60 | 95 | 135 | |
| 2, 2011 base he | ed# or #enlarged# after February , that do not exceed such minimum ights, except where such | | mapped in R9A* 2-7A* C6-3A* | 60 | 102 | 145 | |
| with m which i | ngs# are located on #zoning lots# altiple #buildings#, one or more of s #developed#, #enlarged# or after February 2, 2011, to a height | C1 or C2 r C6-3D | napped in R9D | 60 | 85**** | *** | |
| exceedi | ng such minimum base heights. y Planning Commission may, upon | | mapped in R9X** 22-7X** C6-3X** | 60 | 120 | 160 | |
| applicat require | d #street wall# location of a pment# or #enlargement# if the | | napped in R9X* 2-7X* C6-3X* | 105 | 120 | 170 | |
| Commis or exist #buildin | sion finds that existing #buildings#, ing open areas serving existing ngs# to remain on the #zoning lot#, | | napped in R10A** C2-8A** C4-6A** | | | | |
| location #develo | e adversely affected by the of the #street walls# of the pment# or #enlargement# in the | C4-7A** C C6-4A** | C5-1A** C5-2A** | 60 | 125 | 185 | |
| For any | r prescribed in this Section. #zoning lot# located in a Historic designated by the Landmarks | C1-9A* C2 | napped in R10A* 2-8A* C4-6A* 5-1A* C5-2A* | | | | |
| Preserv base he | ation Commission, the minimum ight and #street wall# location | C6-4A* | | 125 | 150 | 210 | |
| in any a | ions of this Section, or as modified applicable Special District, shall be d as follows: | C1 or C2 r C6-4X | napped in R10X | 60 | 85 | *** | |
| (i) | The minimum base height of a #street wall# may vary between | | ers to that portion t of a #wide street# | | ct which i | s within 100 | |
| | the height of the #street wall# of an adjacent #building# before setback, if such height is lower than the minimum base height | exc | fers to that portion ept within a distan h a #wide street# | | | | |
| | required, up to the minimum base height requirements of this Section, or as modified in any applicable Special District. | | uildings# may exce t in accordance wit | | | | |
| (ii) | The maximum base height of a #street wall# may vary between | an e | • #developments# o elevated rail line, t feet. | 0 | | - | |
| | the height of the #street wall# of an adjacent #building# before setback, if such height is higher | * * <u>35-32</u> | ation of Lot Cove | arage Reg | rulations | | |
| | than the maximum base height allowed, and the maximum base height requirements of this Section, provided that such height not exceed 150 feet and provided that such #zoning lot# | In C4-4L provision and 23-14 | Districts, the max as of Sections 23-14 47 (For non-profit : as follows: | imum #re 5 (For Qu | sidential ality Hou | <u>lot coverage#</u> sing buildings) | |
| | is located within the area bounded by West 22nd Street, a line 100 feet west of Fifth Avenue, a line midway between West 16th Street and West 17th | <u>For #thre</u> the maxi #Corner | ough lots# with a n mum #residential lots# shall not be s | lot covera ubject to a | ge# shall l a maximu | be 80 percent. | |
| | Street, and a line 100 feet east of Sixth Avenue. | <u>10t covera</u> | age# where such #6 | | | | |
| (iii) | The location of the #street wall# of any #building# may vary | <u>(b)</u> | 7,500 square feet #street lines# tha | or less in | area and | | |
| | between the #street wall# location requirements of this Section, or as modified in any applicable Special Dictrict and | | than 65 degrees, v an elevated rail li | where one | | | |
| | applicable Special District, and the location of the #street wall# of an adjacent #building# fronting on the same #street line#. | * * 35-50 MODIFI | * ICATION OF YAI | RD RECH | ILATION | S | |
| In C6-3 | Tronting on the same #street line#. | 35-53 | * | w negl | | ~ | |
| an adja | cent #zoning lot# has #dwelling indows located within 30 feet of a | Modifica | ation of Rear Yaı 3 C4 C5 C6 | rd Requi | rements | | |

Food stores with 2,000 or more square feet of #floor area# per establishment. #Uses# in PRC-A in Use Group 6 C1-5 C1-6 C1-7 C1-8 C1-9 C2-5 C2-6 None required -C2-7 C2-8 C4-5 C4-5A C4-5X C4-4A $\underline{C4-4L}$ C4-6 C4-7 C5 C6 C8-4 1 per 100 sq. ft. of #floor area # - C1-1 C2-1 C4-1 1 per 200 sq. ft. of #floor area# - C1-2 C2-2 C4-2 C8-1 1 per 300 sq. ft. of #floor area # - C1-3 C2-3 C4-2A C4-3 C7 C8-2 1 per 1,000 sq. ft. of #floor area# - C1-4 C2-4 C4-4 C4-5D C8-3 General retail or service #uses#. Food stores with less than 2,000 square feet of #floor area#. #Uses# in PRC-B in Use Group 6, 8, 9, 10 or 12 or when permitted by special permit; or #uses# in PRC-B1 in Use Group 6, 7, 8, 9, 10, 11, 13, 14 or 16 None required - $\rm C1\text{-}5\ C1\text{-}6\ C1\text{-}7\ C1\text{-}8\ C1\text{-}9\ C2\text{-}5\ C2\text{-}6$ C2-7 C2-8 C4-4A $\underline{C4-4L}$ C4-5 C4-5A ${\rm C4\text{-}5X}\ {\rm C4\text{-}6}\ {\rm C4\text{-}7}\ {\rm C5}\ {\rm C6}\ {\rm C8\text{-}4}$ 1 per 150 sq. ft. of #floor area# 1 - C1-1 C2-1 C3 C4-1 1 per 300 sq. ft. of #floor area# 1 - C1-2 C2-2 C4-2 C8-1 1 per 400 sq. ft. of #floor area# 1 - C1-3 C2-3 C4-2A C4-3 C7 C8-2 1 per 1,000 sq. ft. of #floor area# - C1-4 C2-4 C4-4 C4-5D C8-3 Low traffic generating #uses#. #Uses# in PRC-C in Use Group 6, 7, 9, 12, 13, 14 or 16 or when permitted by special permit $\rm C1\text{-}5\ C1\text{-}6\ C1\text{-}7\ C1\text{-}8\ C1\text{-}9\ C2\text{-}5\ C2\text{-}6$ None required -C2-7 C2-8 C4-4A $\underline{\text{C4-4L}}$ C4-5 C4-5A C4-5X C4-6 C4-7 C5 C6 C8-4 1 per 400 sq. ft. of #floor area# - C1-1 C2-1 C3 C4-1 1 per 600 sq. ft. of #floor area# - C1-2 C2-2 C4-2 C8-1 1 per 800 sq. ft. of #floor area# - C1-3 C2-3 C4-2A C4 - C1-3 C2-3 C4-2A C4-3 C7 C8-2 1 per 1,000 sq. ft. of #floor area # - C1-4 C2-4 C4-4 C4-5D C8-3 Court houses C1-5 C1-6 C1-7 C1-8 C1-9 C2-5 C2-6 None required -C2-7 C2-8 C4-4A $\underline{\rm C4-4L}$ C4-5 C4-5A C4-5X C4-6 C4-7 C5 C6 C8-4 1 per 500 sq. ft. of #floor area # - C1-1 C2-1 C3 C4-1 1 per 800 sq. ft. of #floor area# - C1-2 C2-2 C4-2 C8-1 1 per 1,000 sq. ft. of #floor area# - C1-3 C2-3 C4-2A C4-3 C8-2 1 per 2,000 sq. ft. of #floor area # - C1-4 C2-4 C4-4 C4-5D C8-3 Places of assembly. #Uses# in PRC-D in Use Group 6, 8, 9, 10, 12, 13 or 14 or when permitted by special permit None required - $\rm C1\text{-}5\ C1\text{-}6\ C1\text{-}7\ C1\text{-}8\ C1\text{-}9\ C2\text{-}5\ C2\text{-}6$ C2-7 C2-8 C4-4A C4-4L C4-5 C4-5A C4-5X C4-6 C4-7 C5 C6 C8-4 1 per 4 persons rated capacity - C1-1 C2-1 C3 C4-1 1 per 8 persons rated capacity - C1-2 C2-2 C4-2 C8-1 1 per 12 persons rated capacity - C1-3 C2-3 C4-2A C4-3 C7 C8-2 1 per 25 persons rated capacity - C1-4 C2-4 C4-4 C4-5D C8-3 * Storage or miscellaneous #uses#. #Uses# in PRC-G in Use Group 10 or Use Group 16, or when permitted by special permit, and with a minimum of 10,000 square feet of #floor area# or 15 employees C4-4A $\underline{\mathrm{C4-4L}}$ C4-5
 C4-5A C4-5X C4-6 None required -C4-7 C5 C6 C8-4 1 per 2,000 sq. ft. of #floor area#³, or 1 per 3 employees, whichever will require a lesser number of spaces C4-1 C4-2 C4-3 C4-4 C4-5D C8-1 C8-2 C8-3 Hotels (a) For that #floor area# used for sleeping accommodations C1-5 C1-6 C1-7 C1-8 C1-9 C2-5 C2-6 C2-7 None required -C2-8 C4-4A $\underline{C4-4L}$ C4-5 C4-5A C4-5X C4-6 C4-7 C5 C6 C8-4 1 per 4 guest rooms or suites - C2-1 C4-1 1 per 8 guest rooms or suites - C2-2 C4-2 C8-1 1 per 12 guest rooms or suites - C2-3 C2-4 C4-2A C4-3 C4-4 C4-5D C8-2 C8-3

(b) For that #floor area# used for meeting halls, auditoriums, eating or drinking places, wedding chapels or banquet halls, or radio or television

line# with a minimum width of 15 feet shall be provided. Such open area may be obstructed only by the permitted obstructions set forth in Section 33-23 (Permitted Obstructions in Required Yards or Rear Yard Equivalents).

#side lot line# of the #development# or

#enlargement#, an open area extending

along the entire length of such #side lot

(8) For the purposes of applying the #street wall# location regulations of paragraph (b), any #building# wall oriented so that lines perpendicular to it would intersect a #street line# at an angle of 65 degrees or less shall not be considered a #street wall#.

TABLE A HEIGHT AND SETBACK FOR BUILDINGS IN CONTEXTUAL DISTRICTS

| District | Minimum Base Height | Maximum Base Height | Maximum Building Height |
|---|---------------------------|---------------------------|-------------------------------|
| C1 or C2 mapped in R6B | 30 | 40 | 50 |
| C1 or C2 mapped in R6A | 40 | 60 | 70 |
| C4-2A C4-3A | | | |
| C1 or C2 mapped in R7B | 40 | 60 | 75 |
| C1 or C2 mapped in R7A C1-6A C2-6A C4-4A C4-5A | 40 | 65 | 80 |
| a. a. 1. p.p. | | | |

C1 or C2 mapped in R7D

be provided at the floor level of the lowest #story# used for #dwelling units# or #rooming units#, where any window of such #dwelling units# or #rooming units# faces onto such #rear yard#.

#mixed building#, the required #residential rear vard# shall

In the districts indicated, for a #residential# portion of a

<u>35-531</u>

Residential rear yard equivalents in certain districts

In C4-4L Districts, for #through lots# that have a maximum depth of 180 feet or less and are bounded by a #street# containing an elevated rail line, no #residential rear yard equivalent# shall be required.

36-20 **REQUIRED ACCESSORY OFF-STREET PARKING** SPACES FOR COMMERCIAL OR COMMUNITY FACILITY USES

36-21

General Provisions

REQUIRED OFF-STREET PARKING SPACES FOR COMMERCIAL OR COMMUNITY FACILITY USES Type of #Use#

Parking Spaces Required in Relation to Specified Unit of Measurement

Districts

studios

C1-5 C1-6 C1-7 C1-8 C1-9 C2-5 C2-6 C2-7 None required -C2-8 C4-4A $\underline{C4-4L}$ C4-5 C4-5A C4-5X C4-6 C4-7 C5 C6 C8-4

1 per 4 persons-rated capacity - C2-1 C4-1 1 per 8 persons-rated capacity - C2-2 C4-2 C8-1 1 per 12 persons-rated capacity - C2-3 C4-2A C4-3 C8-2 1 per 25 persons-rated capacity - C2-4 C4-4 C4-5D C8-3 Post offices

C1-5 C1-6 C1-7 C1-8 C1-9 C2-5 C2-6 None required -C2-7 C2-8 C4-4A $\underline{\mathrm{C4-4L}}$ C4-5 C4-5A C4-5X C4-6 C4-7 C5 C6 C8-4

1 per 800 sq. ft. of #floor area# - C1-1 C2-1 C3 C4-1 1 per 1,200 sq. ft. of #floor area# - C1-2 C2-2 C4-2 C8-1 1 per 1,500 sq. ft. of #floor area# - C1-3 C2-3 C4-2A C4-3 C8-2 1 per 2,000 sq. ft. of #floor area# - C1-4 C2-4 C4-4 C4-5D C8-3

Funeral establishments

 $\begin{array}{c} \text{C1-5 C1-6 C1-7 C1-8 C1-9 C2-5 C2-6} \\ \text{C2-7 C2-8 C4-4A} \\ \underline{\text{C4-4L}} \\ \text{C4-5 C4-5A} \end{array}$ None required -C4-5X C4-6 C4-7 C6 C8-4

1 per 200 sq. ft. of #floor area # - C1-1 C2-2 C4-1 1 per 400 sq. ft. of #floor area# - C1-2 C2-2 C4-2 C8-1 1 per 600 sq. ft. of #floor area# - C1-3 C1-4 C2-3 C2-4 C4-2A C4-3 C4-4 C4-5D C8-2 C8-3

FOR COMMERCIAL USES

FOR COMMUNITY FACILITY USES (b) in #Special Enhanced Commercial District# X, to enhance the vitality of commercial districts by Ambulatory diagnostic or treatment health care facilities limiting the ground floor presence of inactive #street wall# frontage; and listed in Use Group 4 None required - C1-5 C1-6 C1-7 C1-8 C1-9 C2-5 C2-6 C2-7 to limit the number of curb cuts along Fourth C2-8 C4-4A C4-4L C4-5 C4-5A C4-5X C4-6 C4-7 C5 C6 C8-4 Avenue in order to minimize conflicts between vehicles and pedestrians; and Hospitals and related facilities⁴ 1 per 5 beds - C1-1 C1-2 C2-1 C2-2 C3 C4-1 C4-2 C8-1 1 per 8 beds - C1-3 C1-4 C2-3 C2-4 C4-2A C4-3 C4-4 C4-5D (c) to promote the most desirable use of land in the area and thus preserve, protect and enhance the Č8-2 Č8-3 value of land and buildings and thereby protect 1 per 10 beds - C1-5 C1-6 C1-7 C1-8 C1-9 C2-5 C2-6 C2-7 City tax revenues. C2-8 C4-4A C4-4L C4-5 C4-5A C4-5X C4-6 C4-7 C5 C6 C8-4 * * 132-01 36-52 **Definitions** Size, Location and Identification of Spaces Ground floor level * For the purposes of this Chapter, "ground floor level" shall 36-522 mean a #building's# lowest #story# located within 30 feet of Location of parking spaces in certain districts the Fourth Avenue #street wall# of the #building#. C1-6A C1-7A C1-8A C1-8X C1-9A C2-6A C2-7A C2-7X C2-8A 132-10 C4-2A C4-3A C4-4A C4-4D C4-4L C4-5A C4-5D C4-5X C4-6A GENERAL PROVISIONS C4-7A C5-1A C5-2A C6-2A C6-3A C6-3D C6-4A C6-4X The provisions of this Chapter shall apply to all #buildings# In the districts indicated, and in C1 and C2 Districts mapped with Fourth Avenue #street# frontage along a #designated within R5D, R6A, R6B, R7A, R7B, R7D, R7X, R8A, R8B, commercial street#. R8X, R9A, R9D, R9X, R10A and R10X Districts, and for #Quality Housing buildings# in C1, C2, C4, C5 and C6 The regulations of all other Chapters of this Resolution are applicable, except as superseded, supplemented or modified by the provisions of this Chapter. In the event of a conflict Districts without a letter suffix, all #accessory# off-street parking spaces shall comply with the provisions of this between the provisions of this Chapter and other regulations of this Resolution, the provisions of this Chapter shall control. Section. * <u>132-11</u> Article VI Special Enhanced Commercial Districts Specified **Special Regulations Applicable To Certain Areas** The #Special Enhanced Commercial District# is mapped in * * the following areas: Chapter 2 Special Regulations Applying in the Waterfront Area <u>(a)</u> #Special Enhanced Commercial District# 1: (11/29/2011)* The #Special Enhanced Commercial District# 1 is 62-34 Height and Setback Regulations On Waterfront Blocks established on the following #designated commercial streets# as indicated on the #zoning maps#: * * Fourth Avenue, in the Borough of 62-341 Brooklyn, generally between 24th Street **Developments on land and platforms** and Atlantic Avenue. * #Special Enhanced Commercial District# X: (date <u>(b)</u> Medium and high density contextual districts (d) of adoption) R6A R6B R7A R7B R7D R7X R8A R8B R8X R9A The #Special Enhanced Commercial District# X is **R9X R10A** C1-6A C1-7A C1-8A C1-8X C1-9A C2-6A C2-7A established on the following #designated commercial streets# as indicated on the #zoning maps#: C2-7X C2-8A C4-2A C4-3A C4-4A <u>C4-4L</u> C4-5A C4-5D C4-5X C4-6A Broadway, in the Borough of Brooklyn, on the south side of the #street# generally between Sumner Place and Monroe Street. C4-7A C5-1A C5-2A C6-2A C6-3A C6-4A In the districts indicated, and in C1 and C2 Districts mapped <u>132-12</u> within such #Residence Districts#, the height and setback **Definitions** regulations of Sections 23-60, 24-50 and 35-24 shall not apply. In lieu thereof, the following regulations shall apply: Ground floor level For the purposes of this Chapter, "ground floor level" shall mean a #building's# lowest #story# located within 30 feet of the #building's street wall# along a #designated commercial * TABLE C HEIGHT AND SETBACK FOR ALL BUILDINGS IN street#. MEDIUM AND HIGH DENSITY CONTEXTUAL Designated commercial street DISTRICTS Minimum Maximum Maximum Height For the purposes of this Chapter, a "designated commercial Base Height Base Height of #Buildings or street" shall be the portions of those #streets# specified in Section 132-11 (Special Enhanced Commercial Districts other Structures# District Specified). R6B 132-13 C1 or C2 mapped within R6B 30 40 50 Applicability of Special Use, Transparency and **Parking Regulations** R6A C1 or C2 mapped within R6A C4-2A C4-3A 40 60 70

The special #use#, transparency and parking regulations of this Chapter shall apply to #buildings# in #Special Enhanced Commercial Districts# as designated in the following Table, except as otherwise provided in Sections 132-21, 132-31, and 132-41 (Applicability). 3333 × ×

3

132-20 SPECIAL USE REGULATIONS

The special #use# regulations of this Section shall apply to the Fourth Avenue #street walls# of #developments# #buildings enlarged# on the #ground floor level#, where such #ground floor lovel# fronts upon Fourth Avenue. For uildings# fronting along multiple #streets#, the required entage of #ground floor level street wall# allocated to certain #uses#, as set forth in this Section, shall apply only the portion of the #building's ground floor level# fr ng n Fourth Avenue.

The following shall be exempt from the #use# provisions of this Section:

- #buildings# located in #Commorcial Districts# on a #zoning lot# with a width of less than 20 feet. as measured along the Fourth Avenue #street line#, provided such #zoning lot# existed on (date of adoption); and
- any #community facility building# used exclusively (b) for either a #school#, as listed in Use Group 3, or a house of worship, as listed in Use Group 4.

The special #use# regulations of this Section, inclusive, shall apply to #buildings# in the #Special Enhanced Commercial Districts# designated in Section 132-13 (Applicability of Special Use, Transparency and Parking Regulations), except as otherwise provided in Section 132-21 (Applicability of Use Regulations).

In all #Special Enhanced Commercial Districts#, the finished floor of the #ground floor level#:

- for #developments# or #ground floor level (a) enlargements#, shall be located not higher than two feet above nor lower than two feet below the asbuilt level of the adjacent sidewalk along a #designated commercial street#; and
- (b) where regulations apply to existing #buildings# constructed prior to (date of adoption), shall be located not higher than five feet above nor lower than five feet below the as-built level of the adjacent sidewalk along a #designated commercial street#.

132-21

Applicability of Use Regulations Special Ground Floor Level Use Requirements in **Commercial Districts**

In #Commercial Districts#, the following #use# provisions shall apply to the #ground floor level# of a #building#. In addition to these provisions, permitted #uses# shall comply with the provisions of Sections 132-30 (SPECIAL TRANSPARENCY REGULATIONS), and 132-40 (SPECIAL PARKING REGULATIONS).

Mandatory commercial uses for a pertion of the #ground floor level#

> Mandatory #commercial use# regulations shall apply to an area of a #building's ground floor lovel# defined by an aggregate width equal to at least 50 at of a #building's# Fourth Avenue #street wall# and a depth equal to at least 30 feet, as measured from the Fourth Avenue #street wall#. Such an area on the #ground floor level# shall be occupied by #commercial uses# listed in Use Groups 5, 6A, 6C excluding banks and lean offices, 7B, 8A, 8B, and 9A.

Remaining portion of #ground floor level# (b)

> The remaining portion of the #ground floor level# shall be occupied by any non #residential use# permitted by the underlying district regulations, except that:

#residential# lobbics, and an associated (1) vertical circulation core shall be permitted in such remaining area, provided that the #street wall# width of such lobbics shall not exceed 25 feet, as measured along the Fourth Avenue #street line#. In addition, the 30 foot depth requirement for #commercial uses#-pursuant to paragraph (a) of this Section may be encreached

R7B

R7A

2136

| C1 or C2 mapped within | R7D | | | |
|--|-----|----|-----|--|
| C4-5D | 60 | 85 | 100 | |
| R7X | | | | |
| C1 or C2 mapped within | R7X | | | |
| C4-5X | 60 | 85 | 125 | |
| * * * | | | | |
| Article XIII - Special Purpose Districts | | | | |
| | | | | |

60

65

75

80

Chapter 2 Special Fourth Avenue Enhanced Commercial District

132-00 GENERAL PURPOSES

C1 or C2 mapped within R7B 40

C1-6A C2-6A C4-4A C4-4L C4-5A 40

C1 or C2 mapped within R7A

The #Special Fourth Avenue Enhanced Commercial District#, in the Borough of Brooklyn, established in this Chapter of the Resolution is designed to promote and protect public health, safety and general welfare. These general goals include, among others, the promotion and maintenance of a lively and engaging pedestrian experience along commercial avenues as follows: the following specific purposes:

in #Special Enhanced Commercial District# 1, to (a) enhance the character vitality of emerging commercial districts the area by ensuring that a majority of the ground floor space within buildings is occupied by <u>commercial</u> establishments <u>that</u> enliven the pedestrian experience along the street that promote a lively and engaging pedestrian experience along Fourth Avenue;

| SPECIAL REGULATIONS FOR ENHANCED COMMERCIAL DISTRICTS | Transarcact Parkiae Resulations Resulation | | | Ground Floor Parking Transparency Spaces (132-32) (132-42) | X | X |
|---|---|---|--|--|-------------------------|-----------------------------|
| ANDERG | | | | Ground Transur (132-32) | × | x |
| HANCED CON | | | Meximum | Width Rentrictions (132-23) | X | X |
| ONS FOR EN | | leor Une | Other Permitted | #Unce# (132-22, (c)) | X | X |
| LEGULATIC | ations | Ground F | Non- #Residen tial | Unce# (132-22. (b)) | | X |
| SPECIAL B | #Uset Rezulations | Mandatory Ground Floor Uses (Section 132-22) | Minimum Percentage of #Commerci | al Unerff (132-22. (a)) | X | |
| - | | #Special | Enhanced Commerc Diameter | | EC -1 Avenue. BK) | EC -X (Brondwa v. BK) |

upon where necessary to accommodate a vortical circulation care accoriated with such #residential# lobby; and

off street parking spaces and entrances to such spaces shall comply with the provisions of Section 132-40 (SPECIAL PARKING RECULATIONS).

tion of #ground floor level#

(2)

The finished fleer of the #ground fleer level# shall be located not higher than two feet above nor lower than two feet below the as built level of the adjacent Fourth Avenue public sidewalk.

In #Special Enhanced Commercial Districts# the applicable special #use# provisions set forth in Section 132-13 (Applicability of Special Use, Transparency and Parking Regulations) shall apply as follows.

In the #Commercial Districts# located within the #Special Enhanced Commercial Districts#, the applicable special #use# provisions indicated in the Table in Section 132-13 shall apply to #developments# and to #buildings enlarged# on the #ground floor level#, where such #ground floor level# fronts upon a #designated commercial street#, except that such provisions shall not apply to #zoning lots# with a width of less than 20 feet, as measured along the #street line# of the #designated commercial street#, provided such #zoning lot# existed on:

- November 29, 2011 for #Special Enhanced <u>(a)</u> Commercial District# 1; and
- <u>(b)</u> (date of adoption) for #Special Enhanced Commercial District# X.

In addition, the applicable special #use# provisions indicated in the Table in Section 132-13 shall not apply to any #community facility building# used exclusively for either a #school#, as listed in Use Group 3, or a house of worship, as listed in Use Group 4.

132-22

Mandatory Ground Floor Uses Special Ground Floor Level Use Requirements in **Residence Districts**

In #Residence Districts#, all #uses# permitted by the underlying district regulations are permitted on the #ground floor level#, provided such #uses# comply with the provisions of Sections 132-30 (SPECIAL TRANSPARENCY REGULATIONS), where applicable, and 132-40 (SPECIAL PARKING REGULATIONS).

In the applicable #Special Enhanced Commercial Districts# indicated in the Table in Section 132-13 (Applicability of Special Use, Transparency and Parking Regulations), the following provisions shall apply to the #ground floor level street walls# of #buildings# fronting along a #designated commercial street#. For #buildings# fronting along multiple #streets#, the required percentage of #ground floor level street wall# allocated to certain #uses#, as set forth in this Section, shall apply only to the portion of the #building's ground floor level# fronting upon a #designated commercial street#.

<u>(a)</u> Minimum percentage of #commercial uses#

> In the applicable #Special Enhanced Commercial Districts#, mandatory #commercial use# regulations shall apply to an area of a #building's ground floor level# defined by an aggregate width equal to at least 50 percent of a #building's street wall# along a #designated commercial street# and a depth equal to at least 30 feet, as measured from the #street wall# along the #designated commercial street#. Such an area on the #ground floor level# shall be occupied by #commercial uses# listed in Use Groups 5, 6A, 6C excluding banks and loan offices, 7B, 8A, 8B, or 9A.

> The remaining portion of the #ground floor level# shall be occupied by any non-#residential use# permitted by the underlying district regulations, or by other uses permitted pursuant to paragraph (c) of this Section.

<u>(b)</u> Mandatory non-#residential uses#

> In the applicable #Special Enhanced Commercial Districts#, the #ground floor level# of a #building# fronting along a #designated commercial street# shall be occupied by any non-#residential use# permitted by the underlying district regulations or by other #uses# permitted pursuant to paragraph (c) of this Section.

<u>(c)</u> Other permitted #uses#

In the applicable #Special Enhanced Commercial Districts#, the following #uses# shall be permitted on the #ground floor level# of a #building# along a #designated commercial street#, only as follows:

- <u>(1)</u> #residential# lobbies, and an associated vertical circulation core shall be permitted on the #ground floor level#, provided that such lobbies comply with the maximum width provisions of paragraph (c) of Section 132-24 (Maximum Width Restrictions). In addition, the 30 foot depth requirement for #commercial uses#
- (2)set forth in paragraph (a) of this Section, where applicable, may be encroached upon where necessary to accommodate a vertical circulation core associated with

Avenue. For #buildings# fronting along multiple #streets#, the required percentage of #ground floor level street wall# allocated to transparent materials, as set forth in this Section, shall apply only to the portion of the #building's ground floor level# fronting upon Fourth Avenue.

The following shall be exempt from the transparency provisions of this Section:

- #buildings# in #Residence Districts# where the (a) #ground floor level# of such #buildings# contains #dwelling units# or #rooming units#; and
- #buildings# located in #Commercial Districts# on a #zoning lot# with a width of less than 20 feet, as measured along the Fourth Avenue #street line#, provided such #zoning lot# existed on (date of adoption); and

any #community facility building# used exclusively for either a #school# or a house of worship.

The special transparency regulations of this Section, inclusive, shall apply to #buildings# in the #Special Enhanced Commercial Districts# indicated in the Table in Section 132-13 (Applicability of Special Use, Transparency and Parking Regulations), except as otherwise provided in Section 132-31 (Applicability of Transparency Regulations).

132-31

(e)

Applicability of Transparency Regulations Special Ground Floor Level Transparency **Requirements**

The #ground floor level street wall# shall be glazed with transparent materials which may include show windows. transom windows or glazed portions of doors, provided such transparent materials have a minimum width of two feet. Such transparency shall occupy at least 50 percent of the surface area of each such #ground floor level street wall# between a height of two feet, and 12 feet, or the height of the ground floor ceiling, whichever is higher as measured from the adjoining sidewalk. The lowest point of any transparency that is provided to satisfy the requirements of this Section shall not be higher than two feet, six inches above the #eurb level#, with the exception of transom windows, or portions of windows separated by mullions or other structural dividers. In addition, the maximum width of a portion of the #ground floor level street wall# without transparency shall not exceed ten feet.

However, where an entrance to an off-street parking facility is permitted on Fourth Avenue in accordance with the provisions of Section 132-42 (Special Curb Cut Requirements), the transparency requirements of this Section shall not apply to the portion of the #ground floor level street wall# occupied by such entrance.

In #Special Enhanced Commercial Districts# the applicable special transparency provisions set forth in Section 132-13 (Applicability of Special Use, Transparency and Parking <u>Regulations</u>) shall apply as follows.

The special transparency provisions indicated in the Table in Section 132-13 shall apply to #developments# and to #buildings enlarged# on the #ground floor level#, where such #ground floor level# fronts upon a #designated commercial street#, except that such provisions shall not apply to:

- #zoning lots# in #Commercial Districts# with a (a) width of less than 20 feet, as measured along the #street line# of a #designated commercial street#, provided such #zoning lots# existed on:
 - (1) November 29, 2011 for #Special Enhanced Commercial District# 1; and
 - (date of adoption) for #Special Enhanced (2)Commercial District# X.
- any #community facility building# used exclusively (a) for either a #school#, as listed in Use Group 3, or a house of worship, as listed in Use Group 4.

In addition, in #Special Enhanced Commercial Districts# 1 and X, the special transparency provisions indicated in the Table in Section 132-13 shall not apply to #buildings# in #Residence Districts# where the #ground floor level# contains #dwelling units# or #rooming units#.

above the level of the adjoining sidewalk, with the exception of transom windows, or portions of windows separated by mullions or other structural dividers; and

- <u>(2)</u> have a minimum width of two feet; and
- (b) the maximum width of a portion of the #ground floor level street wall# without transparency shall not exceed ten feet.

However, where an entrance to an off-street parking facility is permitted on a #designated commercial street# in accordance with the provisions of Section 132-43 (Curb Cut Requirements), the transparency requirements of this Section shall not apply to the portion of the #ground floor level street wall# occupied by such entrance.

132 - 40

SPECIAL PARKING REGULATIONS The provisions of this Section shall apply to all #buildings#

with Fourth Avenue #street# frontage.

The special parking regulations of this Section, inclusive, shall apply to all #buildings# in the #Special Enhanced Commercial Districts# indicated in the Table in Section 132-13 (Applicability of Special Use, Transparency and Parking Regulations).

132-41

Applicability of Parking Regulations Special Location of Parking Spaces Requirements

All off street parking spaces shall be located within a #completely enclosed building#. Enclosed, off street parking spaces shall be permitted on the ground floor of a #building# only where they are located beyond 30 feet of such #building's# Fourth Avenue #street wall#. Entranced spaces along Fourth Avenue shall be permitted only where a curb cut is allowed in accordance with the provisions of Section 132-42 (Special Curb Cut Requirements).

In #Special Enhanced Commercial Districts#, the applicable special parking provisions indicated in the Table in Section 132-13 (Applicability of Special Use, Transparency and Parking Regulations) shall apply to all #buildings# with frontage along a #designated commercial street#.

132-42 Location of Parking Spaces Special Curb Cut Requirements

For #zoning lots# with frontage along Fourth Avenue and another #street#, eurb euts accessing off street parking spaces shall not be permitted along Fourth Avenu Curb cuts accessing off-street parking spaces shall be ermitted on Fourth Avenue only where such curb cut is located on a #zoning lot# that:

is an #interior lot# fronting along Fourth Avenue; (a)

existed on (date of adoption); (h)

has a width of at least 60 feet, as measured along (e) the Fourth Avenue #street line#; and

has a #lot area# of at least 5.700 square feet. (\mathbf{d})

In the applicable #Special Enhanced Commercial Districts#, as indicated in the Table in Section 132-13 (Applicability of Special Use, Transparency and Parking Regulations), the following provisions shall apply to the ground floor of all #buildings# with #street# frontage along a #designated commercial street#.

All off-street parking spaces shall be located within a #completely enclosed building#.

Enclosed, off-street parking spaces shall be permitted on the ground floor of a #building# only where they are located beyond 30 feet of such #building's street wall# along a #designated commercial street#. Entrances to such spaces along a #designated commercial street# shall be permitted unbergenerative allowed in corrections and the the only where a curb cut is allowed in accordance with the provisions of Section 132-43 (Curb Cut Requirements).

<u>132-43</u> <u>Curb Cut Requirements</u>

In the applicable #Special Enhanced Commercial Districts#, as indicated in the Table in Section 132-13 (Applicability of Special Use, Transparency and Parking Regulations), the following provisions shall apply to the ground floor of all #buildings# with #street# frontage along a #designated commercial attract#

such #residential# lobby; and

(2)#accessory# off-street parking spaces and entrances and exits thereto shall be permitted on the #ground floor level#, provided that such off-street parking spaces and associated entrances and exits comply with the provisions of Section 132-40 (SPECIAL PARKING REGULATIONS).

132-23 Maximum Width Restrictions

In the applicable #Special Enhanced Commercial Districts# indicated in the table in Section 132-13 (Applicability of Special Use, Transparency and Parking Regulations), the following provisions shall apply to the #ground floor level# of all #buildings# with #street# frontage along a #designated commercial street#. The maximum #street wall# width of any #ground floor level residential# lobby shall not exceed 25 feet, as measured along the #street line# of a #designated commercial street#.

132-30 SPECIAL TRANSPARENCY REGULATIONS

special transparency regulations of this Section shall apply to the Fourth Avenue #street walls# of #developments# and to portions of #buildings enlarged# on the #ground floor level#, where such #ground floor level# fronts upon Fourth

132-32 Ground Floor Level Transparency Requirements

In the applicable #Special Enhanced Commercial Districts#, as indicated in the Table in Section 132-13 (Applicability of Special Use, Transparency and Parking Regulations), the special transparency regulations of this Section shall apply to the #ground floor level street walls# of #buildings# fronting along a #designated commercial street#. For #buildings# fronting along multiple #streets#, the required percentage of #ground floor level street wall# allocated to transparent materials, as set forth in this Section, shall apply only to the portion of the #building's ground floor level# fronting upon a #designated commercial street#.

The #ground floor level street wall# shall be glazed with transparent materials which may include #show windows#, transom windows or glazed portions of doors. Such glazing may be provided anywhere on such #ground floor level street wall#, except that:

- transparent materials shall occupy at least 50 <u>(a)</u> percent of the surface area of such #ground floor level street wall# between a height of two feet and 12 feet, or the height of the ground floor ceiling, whichever is higher, as measured from the adjoining sidewalk. Transparent materials provided to satisfy such 50 percent requirement shall:
 - <u>(1)</u> not begin higher than 2 feet, 6 inches

commercial street#.

For #zoning lots# with frontage along a #designated commercial street# and another #street#, curb cuts accessing off-street parking spaces shall not be permitted along a #designated commercial street#.

<u>Curb cuts accessing off-street parking spaces shall be</u> permitted on a #designated commercial street# -only where such curb cut is located on a #zoning lot# that:

- <u>(a)</u> is an #interior lot# fronting along a #designated commercial street#;
- <u>(b)</u> existed on;

<u>(c)</u>

- November 29, 2011 for #Special Enhanced <u>(1)</u> Commercial District# 1; and
- (date of adoption) for #Special Enhanced Commercial District# X. <u>(2)</u>
- has a width of at least 60 feet, as measured along the #street line# of the #designated commercial street#; and
- has a #lot area# of at least 5,700 square feet. <u>(d)</u>

APPENDIX F INCLUSIONARY HOUSING DESIGNATED AREAS

The boundaries of #Inclusionary Housing designated areas# are shown on the maps listed in this Appendix F. The #Residence Districts# listed for such areas shall include

#Commercial Districts# where #residential buildings# or the #residential# portion of #mixed buildings# are governed by #bulk# regulations of such #residence districts#.

Table of Inclusionary Housing Designated Areas by Zoning Map

[ADD FOLLOWING TO TABLE]

<u>Map 12d</u> / <u>Brooklyn CD 3</u> / <u>Map 3</u> <u>Map 13b</u> / <u>Brooklyn CD 3</u> / <u>Map 3</u>, <u>Map 4, Map 5</u> Map 17a / Brooklyn CD 3 / Map 1, Map 2<u>, Map 3, Map 4, Map 5</u>

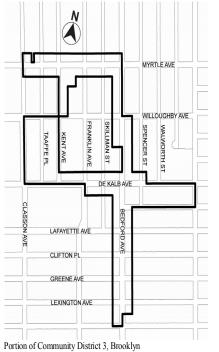
Brooklyn

• -

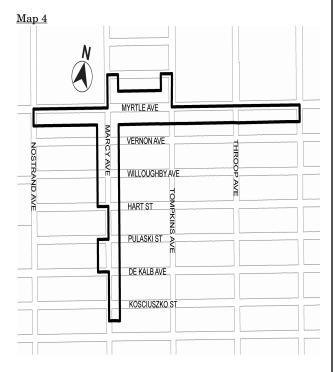
Brooklyn Community District 3

* * *

In the R7A Districts within the areas shown on the following Map 3:



In R7A and R7D Districts within the areas shown on the following Map 4:



Portion of Community District 3, Brooklyn

In R7A and R7D Districts within the areas shown on the following Map 5:

<u>Map 5</u>

No. 9CitywideN 120296 ZRYIN THE MATTER OF an application submitted by theDepartment of City Planning, pursuant to Section 201 of theNew York City Charter, for an amendment of the ZoningResolution of the City of New York, relating to III, Chapter II.

Matter in <u>underline</u> is new, to be added; Matter in strikeout is to be deleted; Matter with # # is defined in Section 12-10; * * * indicates where unchanged text appears in the Zoning Resolution

* * * ARTICLE III COMMERCIAL DISTRICT REGULATIONS

Chapter 2 Use Regulations

* * 32-434

Ground floor use in C4-5D and C6-3D Districts and in certain C2 Districts

C4-5D C6-3D

In the districts indicated and in C2 Districts mapped within R7D or R9D Districts, #uses# within #stories# that have a floor level within five feet of #curb level# shall be limited to non-#residential uses# which shall extend along the entire width of the #building#, and lobbies, entrances to subway stations and #accessory# parking spaces, provided such lobbies and entrances do not occupy, in total, more than 25 percent of the #street wall# width of the #building# or more than 20 linear feet of #street wall# frontage on a #wide street# or 30 linear feet on a #narrow street#, whichever is less. Such non-#residential uses# shall have a minimum depth of 30 feet from the #street wall# of the #building#. In C6-3D Districts, a vertical circulation core shall be permitted within such minimum 30 foot depth.

Enclosed parking spaces, or parking spaces within a #building#, including such spaces #accessory# to #residences#, shall be permitted to occupy #stories# that have a floor level within five feet of #curb level# provided they are located beyond 30 feet of the #street wall# of the #building#. However, loading berths serving any permitted #use# in the #building# may occupy up to 40 feet of such #street# frontage and, if such #building# fronts on both a #wide street# and a #narrow street#, such loading berth shall be located only on a #narrow street#.

In C6-3D Districts, each ground floor level #street wall# of a #commercial# or #community facility use# shall be glazed with materials which may include #show windows#, glazed transoms or glazed portions of doors. Such glazing shall occupy at least 70 percent of the area of each such ground floor level #street wall#, measured to a height of 10 feet above the level of the adjoining sidewalk, public access area or #base plane#, whichever is higher. Not less than 50 percent of the area of each such ground floor level #street wall# shall be glazed with transparent materials and up to 20 percent of such area may be glazed with translucent materials. However, where the #street wall# or portion thereof fronts an elevated rail line or is located within 50 feet of a #street wall# that fronts an elevated rail line, the glazing requirement of the area of the ground floor level #street wall# may be reduced from 70 percent to 50 percent, and not less than 35 percent of the area of each such ground floor level #street wall# shall be glazed with transparent materials and up to 15 percent of such area may be glazed with translucent materials. Furthermore, all security gates installed after September 30, 2009, that are swung, drawn or lowered to secure #commercial# or #community facility# premises shall, when closed, permit visibility of at least 75 percent of the area covered by such gate when viewed from the #street#, except that this provision shall not apply to entrances or exits to parking garages.

In C4-5D Districts, and in C2 Districts mapped within R7D or R9D Districts, #buildings# developed after (date of adoption) or for portions of #buildings enlarged# on the ground floor level after (date of adoption), shall comply with the glazing provisions set forth in Section 132-30 (SPECIAL TRANSPARENCY REGULATIONS), inclusive. Such provisions shall apply in such districts to #building# frontages on Fulton Street in the Borough of Brooklyn and to frontages on Webster Avenue in the Borough of the Bronx. However, these provisions shall not apply to #buildings# on #zoning lots# with a width of less than 20 feet, provided such #zoning lot# existed on (date of adoption).

INFORMATION TECHNOLOGY AND TELECOMMUNICATIONS

FRANCHISE ADMINISTRATION

PUBLIC HEARINGS

NOTICE OF A FRANCHISE AND CONCESSION REVIEW COMMITTEE PUBLIC HEARING to be held on Monday, August 6, 2012 commencing at 2:30 P.M. at 22 Reade Street, Borough of Manhattan in the matter of a proposed assignment of a public pay telephone franchise from the current franchisee, Comet Communications, Inc. ("Comet"), to Vector Telecom LLC. Vector Telecom, LLC is proposing to acquire Comet's interest in, and to assume Comet's obligations under, Comet's franchise agreement with the City of New York, which grants the non-exclusive right and consent to install, operate, repair, maintain, upgrade, remove and replace public pay telephones on, over and under the inalienable property of the City.

Copies of the proposed assignment and assumption agreement and the existing franchise agreement may be viewed at the Department of Information Technology and Telecommunications, 2 Metrotech Center, 4th Floor, Brooklyn, New York 11201, from July 13, 2012 through August 6, 2012, between the hours of 9:30 A.M. and 3:30 P.M., excluding Saturdays, Sundays and holidays. Hard copies of the proposed assignment and assumption agreement and existing franchise agreement may be obtained, by appointment, at a cost of \$.25 per page. All payments shall be made at the time of pickup by check or money order made payable to the New York City Department of Finance. The proposed assignment and assumption agreement and existing franchise agreement may also be obtained in PDF form at no cost, by email request. Interested parties should contact Roxanne Chambers at (212) 788-6610 or by email at RChambers@doitt.nyc.gov.

NOTE: Individuals requesting sign language interpreters at the public hearing should contact the Mayor's Office of Contract Services, Public Hearing Unit, 253 Broadway, 9th Floor, New York, New York 10007, (212) 788-7490, no later than SEVEN (7) BUSINESS DAYS PRIOR TO THE PUBLIC HEARING. TDD users should call Verizon relay service.

The Hearing may be cablecast on NYC Media Group channels.

jy13-a6

LANDMARKS PRESERVATION COMMISSION

PUBLIC HEARINGS

NOTICE IS HEREBY GIVEN that pursuant to the provisions of Title 25, chapter 3 of the Administrative Code of the City of New York (Sections 25-307, 25-308, 25,309, 25-313, 25-318, 25-320) (formerly Chapter 8-A, Sections 207-6.0, 207-7.0, 207-12.0, 207-17.0, and 207-19.0), on Tuesday, **August 7, 2012** at **9:30 A.M.** in the morning of that day, a public hearing will be held in the Conference Room at 1 Centre Street, 9th Floor, Borough of Manhattan with respect to the following properties and then followed by a public meeting. Any person requiring reasonable accommodation in order to participate in the hearing or attend the meeting should call or write the Landmarks Commission no later than five (5) business days before the hearing or meeting.

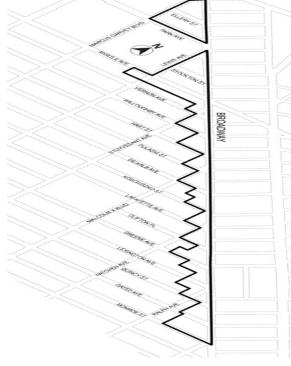
CERTIFICATE OF APPROPRIATENESS

BOROUGH OF QUEENS 12-9685 - Block 149, lot 150-39-38 47th Street – Sunnyside Gardens Historic District A brick rowhouse with Colonial Revival style details designed by Clarence Stein, Henry Wright and Frederick Ackerman and built in 1925. Application is to legalize the installation of a retaining wall at the front yard without Landmarks Preservation Commission permits. Community District 2.

CERTIFICATE OF APPROPRIATENESS

BOROUGH OF BROOKLYN 13-2546 - Block 255, lot 1-38-44 Court Street, aka 195-207 Joralemon Street – Borough Hall Skyscraper Historic District

A Beaux Arts style office building designed by George L. Morse and built in 1899-1901. Application is to alter the entryway and replace a door. Community District 2.



Portion of Community District 3, Brooklyn

YVETTE V. GRUEL, Calendar Officer City Planning Commission 22 Reade Street, Room 2E New York, New York 10007 Telephone (212) 720-3370

jy25-a8

FRANCHISE AND CONCESSION REVIEW COMMITTEE

MEETING

PUBLIC NOTICE IS HEREBY GIVEN THAT the Franchise and Concession Review Committee will hold a Public Meeting on Wednesday, August 8, 2012, at 2:30 P.M., at 22 Reade Street, Spector Hall, Borough of Manhattan.

NOTE: Individuals requesting Sign Language Interpreters should contact the Mayor's Office of Contract Services, Public Hearings Unit, 253 Broadway, 9th Floor, New York, NY 10007, (212) 788-7490, no later than SEVEN (7) BUSINESS DAYS PRIOR TO THE PUBLIC MEETING. TDD users should call VERIZON relay service. CERTIFICATE OF APPROPRIATENESS BOROUGH OF BROOKLYN 13-3267 - Block 2090, lot 17-237 Carlton Avenue – Fort Greene Historic District A Greek Revival style house constructed circa 1845. Application is to legalize the removal of a porch without Landmarks Preservation Commission permits and the construction of a rear deck. Community District 2.

CERTIFICATE OF APPROPRIATENESS

BOROUGH OF BROOKLYN 13-1964 - Block 2118, lot 33-308 Cumberland Street - Fort Greene Historic District An altered Italianate style rowhouse built in 1859 by Thomas Skelly. Application is to construct a rear yard addition. Community District 2.

CERTIFICATE OF APPROPRIATENESS

BOROUGH OF BROOKLYN 12-9625 - Block 1958, lot 19-54 Greene Avenue, aka 375 Adelphi Street - Fort Greene Historic District

A rowhouse built c.1868 and altered in the 20th century, and a garage. Application is to resurface and alter the facades and stoops, demolish the garage, and install balconies and fencing. Community District 2.

CERTIFICATE OF APPROPRIATENESS

BOROUGH OF BROOKLYN 13-1756 - Block 221, lot 29-70 Henry Street – Brooklyn Heights Historic District A one-story store building built in the 19th Century. Application is to demolish the existing building and construct a new five story building. Zoned R7-1, C1-5. Community District 2.

jy30-a8

285 Clinton Street - Cobble Hill Historic District A Greek Revival style rowhouse built between 1845 and 1854. Application is to legalize the construction of a rear yard addition without Landmarks Preservation Commission permits. Zoned R6. Community District 6.

CERTIFICATE OF APPROPRIATENESS

BOROUGH OF BROOKLYN 13-3398 - Block 323, lot 29-437 Henry Street - Cobble Hill Historic District A walled garden space. Application is to demolish the wall, construct a new building and a carriage house, and modify a fence. Zoned R-6, LH-1. Community District 6

CERTIFICATE OF APPROPRIATENESS

BOROUGH OF BROOKLYN 13-0961 - Block 1065, lot 23-854 Union Street - Park Slope Historic District A neo-Classical style rowhouse designed by Axel Hedman and built in 1902. Application is to construct rooftop additions and raise the parapet. Zoned R7B. Community District 6.

CERTIFICATE OF APPROPRIATENESS

BOROUGH OF MANHATTAN 13-1187 - Block 210, lot 7-334 Canal Street, aka 37 Lispenard Street – Tribeca East Historic District

A neo-Grec style store and loft building designed by William E. Bloodgood and built in 1881-1883. Application is to construct a rooftop bulkhead. Zoned C6-2A. Community District 1.

CERTIFICATE OF APPROPRIATENESS

BOROUGH OF MANHATTAN 13-0946 - Block 514, lot 10-152 Wooster Street – SoHo-Cast Iron Historic District A Classical Beaux-Arts style commercial building designed by J. Averit Webster and built in 1891. Application is to modify a loading dock to create a barrier-free access ramp. Community District 2.

CERTIFICATE OF APPROPRIATENESS

BOROUGH OF MANHATTAN 13-3149 - Block 512, lot 20-150-152 Mercer Street, aka 579-581 Broadway - SoHo-Cast Iron Historic District

One of three brick and iron storehouses with a common facade built c. 1860. Application is to install new storefront infill and modify the iron shutters at the second floor to install windows. Community District 2.

CERTIFICATE OF APPROPRIATENESS

BOROUGH OF MANHATTAN 13-3536 - Block 502, lot 25-430 West Broadway - SoHo-Cast Iron Historic District Extension

A contemporary building designed by Arpad Baksa & Associates and built in 1986. Application is to install storefront infill. Community District 2.

CERTIFICATE OF APPROPRIATENESS

BOROUGH OF MANHATTAN 13-0754 - Block 502, lot 33-422 West Broadway - SoHo-Cast Iron Historic District Extension

An Italianate style store building designed by John H. Whitenack and built in 1873-74. Application is to construct a rooftop addition. Zoned M1-5A. Community District 2.

CERTIFICATE OF APPROPRIATENESS BOROUGH OF MANHATTAN 13-3523 - Block 488, lot 30-382 West Broadway - SoHo-Cast Iron Historic District Extension

A one-story commercial building designed by Shapiro Lawn Associates and built in 1984. Application is to install a marquee and paint the facade. Zoned M1-5A. Community District 2.

CERTIFICATE OF APPROPRIATENESS BOROUGH OF MANHATTAN 13-3607 - Block 545, lot 15-

726 Broadway – NoHo Historic District A neo-Classical style garage, factory, and warehouse building built in 1917-19 designed by Wm. Steele and Sons Co. with a c.1980 rooftop addition. Application is to establish a Master Plan governing the future installation of roof-top mechanical equipment. Community District 2.

CERTIFICATE OF APPROPRIATENESS BOROUGH OF MANHATTAN 12-0275 - Block 532, lot 15-230 Mercer Street, aka 663-665 Broadway A neo-Gothic style store and loft building designed by V.

ancient Mesopotamian art, designed by H. Douglas Ives and Sloan & Robertson and built in 1926-27. Application is to install a canopy. Community District 5.

CERTIFICATE OF APPROPRIATENESS

BOROUGH OF MANHATTAN 13-2743 - Block 1379, lot 1-834 Fifth Avenue – Upper East Side Historic District A neo-Renaissance style apartment building designed by Rosario Candela and built in 1930. Application is to replace terrace railings. Community District 8

CERTIFICATE OF APPROPRIATENESS

BOROUGH OF MANHATTAN 13-3836 - Block 1412, lot 58-132 East 78th Street - Upper East Side Historic District neo-Federal style building built in 1923-24 designed by James W. O'Connor. Application is to replace the existing rooftop fence with a new fence and solar panels. Zoned R8, C1-8X. Community District 8.

CERTIFICATE OF APPROPRIATENESS BOROUGH OF MANHATTAN 13-4167 - Block 1390, lot 11-11 East 75th Street - Upper East Side Historic District A rowhouse designed by William E. Mowbray and built in 1887-89, modified in a neo-Federal style by Henry M. Polhemus in 1923. Application is to modify the front facade, install areaway fencing, modify the rear facade, and construct a rooftop addition. Zoned R8B (LH-1A). Community District 8.

CERTIFICATE OF APPROPRIATENESS

BOROUGH OF MANHATTAN 13-4168 - Block 1406, lot 54-150 East 72nd Street - Upper East Side Historic District Extension

A Renaissance Revival style apartment building designed by Schwartz & Gross and built in 1913-14. Application is to alter the entry steps, replace doors, install lighting, modify window opening and alter the service alley ramp and gate. Community District 8.

CERTIFICATE OF APPROPRIATENESS

BOROUGH OF MANHATTAN 13-2560 - Block 1125, lot 2-49 West 72nd Street - Upper West Side/Central Park West Historic District

A neo-Renaissance style apartment building designed by Margon & Holder and built in 1929-30. Application is to install a sidewalk canopy. Zoned C1-5, R10A. Community District 7.

jy25-a7

NOTICE IS HEREBY GIVEN that pursuant to the provisions of Title 25, chapter 3 of the Administrative Code of the City of New York (Sections 25-307, 25-308, 25,309, 25-313, 25-318, 25-320) (formerly Chapter 8-A, Sections 207-6.0, 207-7.0, 207-12.0, 207-17.0, and 207-19.0), on Tuesday, August 14, 2012 at 9:30 A.M. in the morning of that day, a public hearing will be held in the Conference Room at 1 Centre Street, 9th Floor, Borough of Manhattan with respect to the following properties and then followed by a public meeting. Any person requiring reasonable accommodation in order to participate in the hearing or attend the meeting should call or write the Landmarks Commission no later than five (5) business days before the hearing or meeting.

CERTIFICATE OF APPROPRIATENESS

BOROUGH OF BROOKLYN 12-9264 - Block 276, lot 13-181 Atlantic Avenue - Brooklyn Heights Historic District A late 19th-century/early 20th century commercial building altered c.1950. Application is to legalize the installation of a storefront, and rooftop HVAC equipment without Landmarks Preservation Commission permits. Community District 2.

CERTIFICATE OF APPROPRIATENESS BOROUGH OF BROOKLYN 13-4035 - Block 323, lot 39-6 Strong Place - Cobble Hill Historic District A transitional Greek Revival/Italianate style townhouse. Application is to alter the rear facade and parapet. Zoned R6. Community District 6.

CERTIFICATE OF APPROPRIATENESS

BOROUGH OF BROOKLYN 13-3663 - Block 300, lot 7-110-128 Congress Street - Cobble Hill Historic District A row of four Italianate style rowhouses built c. 1850s and altered for institutional use, and a two-story building built c. 1983. Application is to alter the front and rear facades of the rowhouses and construct rooftop additions, and to demolish the modern building and construct five rowhouses. Zoned R6. Community District 6.

CERTIFICATE OF APPROPRIATENESS

BOROUGH OF BROOKLYN 12-7271 - Block 297, lot 48-

100 Broadway - American Surety Company Building Individual Landmark

A neo-Renaissance style office building designed by Bruce Price and built in 1894-96, and enlarged in the 1920s with additions designed by Herman Lee Meader. Application is to alter the facade and install storefront infill and signage. Community District 1.

CERTIFICATE OF APPROPRIATENESS

BOROUGH OF MANHATTAN 13-1857 - Block 521, lot 13-307-309 Mott Street - NoHo East Historic District A pair of Italianate style tenement buildings, built c. 1867-68. Application is to legalize alterations to facade while a permit is pending, legalize the installation of entrances without Landmarks Preservation Commission permits, and to install light fixtures and new windows. Community District 2.

CERTIFICATE OF APPROPRIATENESS

BOROUGH OF MANHATTAN 13-3528 - Block 613, lot 44-227 Waverly Place, aka 184 7th Avenue South - Greenwich Village Historic District

An apartment house designed by Lafayette A. Goldstone and built in 1908. Application is to install storefront infill and replace a fence. Community District 2.

CERTIFICATE OF APPROPRIATENESS

BOROUGH OF MANHATTAN 13-3339 - Block 712, lot 26-407 West 14th Street - Gansevoort Market Historic District An Italianate style French flats and brewery building designed by John B. Snook and built c. 1876. Application is to install storefront infill and rooftop mechanical equipment. Community District 4.

CERTIFICATE OF APPROPRIATENESS

BOROUGH OF MANHATTAN 13-3129 - Block 743, lot 70-336 West 20th Street - Chelsea Historic District A Victorian Gothic style parish hall built in 1871. Application is install an illuminated sign. Community District 4.

CERTIFICATE OF APPROPRIATENESS

BOROUGH OF MANHATTAN 12-6033 - Block 719, lot 44-400 West 22nd Street, aka 195 9th Avenue - Chelsea Historic District

An Italianate style rowhouse built in 1865. Application is to install storefront infill and legalize the installation of a rooftop fence without Landmarks Preservation Commission permit(s). Community District 4.

CERTIFICATE OF APPROPRIATENESS

BOROUGH OF MANHATTAN 13-2891 - Block 829, lot 35 -234 Fifth Avenue - Madison Square North Historic District An Art Deco Style commercial building designed by Green & Kitzler and built in 1926. Application is to replace storefront infill, install signage, and paint the ground floor. Community District 5.

CERTIFICATE OF APPROPRIATENESS

BOROUGH OF MANHATTAN 13-3253 - Block 886, lot 21-160 Lexington Avenue - New York School of Applied Design for Women - Individual Landmark

A neo-Classical style institutional building designed by Harvey Wiley Corbett and built in 1908-09. Application is to alter an entrance and areaway and install a barrier-free access lift. Community District 5.

CERTIFICATE OF APPROPRIATENESS

BOROUGH OF MANHATTAN 13-1191 - Block 897, lot 16-15 Rutherford Place, aka 226 East 16th Street - Friends Meeting House and Friends Seminary- Individual Landmark-Stuyvesant Square Historic District

A Greek Revival style meeting house and seminary building designed by Charles Bunting and built in 1861. Application is to alter the areaway, install gates, a deck, and storage shed. Community District 6.

CERTIFICATE OF APPROPRIATENESS

BOROUGH OF MANHATTAN 13-4375 - Block 1260, lot 20-27-35 West 44th Street, aka 26-36 West 45th Street - The Harvard Club of New York City - Individual Landmark A neo-Georgian style clubhouse building, designed by McKim, Mead and White, with additions built in 1903, 1915, 1947, and early 21st century. Application is to construction additions. Zoned C6-4.5. Community District 5.

CERTIFICATE OF APPROPRIATENESS

BOROUGH OF MANHATTAN 13-1777 - Block 1126, lot 29-135 Central Park West - Upper West Side/West 73-74th Street Historic District - Upper West Side/Central Park West Historic District

A Beaux-Arts style apartment building designed by Clinton & Russell and built in 1904-07. Application is to replace steps and alter entrances. Community District 7.

Hugo Koehler and built in 1911-12. Application is to legalize the installation of banner poles and stretch banners without Landmarks Preservation Commission permits. Community District 2.

CERTIFICATE OF APPROPRIATENESS

BOROUGH OF MANHATTAN 13-0722 - Block 553, lot 11-58-60 West 8th Street - Greenwich Village Historic District A Greek Revival style double apartment house, built before 1854. Application is to replace a shopfront. Community District 2.

CERTIFICATE OF APPROPRIATENESS BOROUGH OF MANHATTAN 12-8461 - Block 619, lot 1-125 Christopher Street - Greenwich Village Historic District An apartment building designed by H.I. Feldman and built in 1944. Application is to construct a barrier-free access ramp. Community District 2.

CERTIFICATE OF APPROPRIATENESS BOROUGH OF MANHATTAN 13-1886 - Block 843, lot 37-18 East 16th Street – Ladies' Mile Historic District A Beaux-Arts style store and loft building designed by Benjamin Levitan and built in 1905-07. Application is to install storefront infill, signage, and an awning. Community District 5.

CERTIFICATE OF APPROPRIATENESS

BOROUGH OF MANHATTAN 13-3200 - Block 1281, lot 1-551 Fifth Avenue - Fred French Building - Individual Landmark

A proto-Art Deco style skyscraper with details inspired by

193 Congress Street - Cobble Hill Historic District A garage and carriage house. Application is to demolish a portion of the garage and stabilize structures, and install trellises and fence. Community District 6.

CERTIFICATE OF APPROPRIATENESS BOROUGH OF BROOKLYN 12-9123 - Block 286, lot 41-177 Pacific Street - Cobble Hill Historic District A stable and dwelling designed by George F. Rosen, and built in 1904. Application is to legalize alterations to the parapet and construction of a rooftop bulkhead without Landmark Preservation Commission permits and to install rooftop HVAC equipment and alter the facade. Community District 6.

CERTIFICATE OF APPROPRIATENESS

BOROUGH OF BROOKLYN 13-0876 - Block 1080, lot 57-491 4th Street - Park Slope Historic District A Romanesque Revival style rowhouse designed by R. Von Graff and built in 1891. Application is to install stoop, replace windows, and construct a rear yard addition. Zoned R6B. Community District 6.

CERTIFICATE OF APPROPRIATENESS

BOROUGH OF BROOKLYN 12-9418 - Block 1165, lot 49-154 Underhill Avenue - Prospect Heights Historic District A Renaissance Revival style rowhouse designed by Benjamin Driesler and built in 1906. Application is to replace windows and alter the rear facade. Community District 8.

CERTIFICATE OF APPROPRIATENESS BOROUGH OF MANHATTAN 13-0009 - Block 46, lot 3-

CERTIFICATE OF APPROPRIATENESS

BOROUGH OF MANHATTAN 13-1237 - Block 1218, lot 29-101 West 87th Street - Upper West Side/Central Park West Historic District

A Modern style apartment building designed by Judith Edelman and built in 1984-87. Application is to install telecommunications antenna and a screen wall. Community District 7.

CERTIFICATE OF APPROPRIATENESS

BOROUGH OF MANHATTAN 12-9646 -Block 140, lot 846-1032-1034 Lexington Avenue - Upper East Side Historic District Extension

An Italianate style rowhouse designed by John G. Prague and built in 1871-75, and altered in 1927 by Harry A. Jacobs. Application is to install storefront infill and paint the facade. Community District 8.

ADVISORY REPORT

BOROUGH OF MANHATTAN 13-1327 - Block 1502, lot 1-2 East 91st Street - Andrew Carnegie Mansion - Individual Landmark, Carnegie Hill Historic District A neo-Georgian style mansion with Beaux-Arts elements designed by Babb, Cook & Willard, and built in 1899-1903. Application is to install an electrical sidewalk vault. Community District 8.

CERTIFICATE OF APPROPRIATENESS

BOROUGH OF BRONX 13-2287 - Block 2829, lot 19-1989 Morris Avenue - Morris Avenue Historic District A brick rowhouse designed by John Hauser and built in 1906. Application is to legalize the replacement of the stoop, the construction of walls and a gate, and the installation of an areaway fence without Landmarks Preservation Commission permits. Community District 5.

a1-14

3.

COURT NOTICE

SUPREME COURT

NOTICE

QUEENS COUNTY IA PART 8 NOTICE OF PETITION INDEX NUMBER 14225/12

In the Matter of the Application of the CITY OF NEW YORK Relative to Acquiring Title where not heretofore acquired in Fee Simple to All or Parts of

Chandler Street from Nameoke Avenue to Battery Road, Nameoke Avenue from McBride Street to Chandler Street, Dix Avenue from Chandler Street to McBride Street, McBride Street from Nameoke Street to Mott Street

in the Borough of Queens, City and State of New York.

PLEASE TAKE NOTICE that the Corporation Counsel of the City of New York intends to make application to the Supreme Court of the State of New York, Queens County, IA Part 8, for certain relief.

The application will be made at the following time and place: At 88-11 Sutphin Blvd, Jamaica, New York, in the Borough of Queens, City and State of New York, on August 24, 2012, at 9:30 A.M., or as soon thereafter as counsel can be heard.

The application is for an order:

- 1) authorizing the City to file an acquisition map in the Office of the City Register;
- 2) directing that upon the filing of said map, title to the property sought to be acquired shall vest in the City;
- 3) providing that just compensation therefore be ascertained and determined by the Supreme Court without a jury; and
- 4) providing that notices of claim must be served and filed within one calendar year from the date of service of the Notice of Acquisition for this proceeding.

The City of New York, in this proceeding, intends to acquire title in fee simple absolute to certain real property where not heretofore acquired for the same purpose, to facilitate the installation of new storm and sanitary sewers, and the upgrading of existing water mains, in the Borough of Queens City and State of New York.

The description of the real property to be acquired is as follows:

Technical Description

In the matter of describing metes and bounds of real property to be acquired for storm and sanitary sewers located in the beds of Chandler Street (50 feet wide), Nameoke Avenue (irregular width), Dix Avenue (50 feet wide), McBride Street (50 feet wide), Battery Road (50 feet wide) and Mott Avenue (60 feet wide) in which all streets mentioned are as laid out on the "City Map" of the City of New York, Borough of Queens, follows:

Damage Parcel 1 Block 15652 Part of Lot 11

Beginning at a point on the intersection of the northerly line of the said Nameoke Avenue and the easterly line of the said Chandler Street;

1. Running thence northwardly, along the said easterly line of Chandler Street and across tax lot 11 in Queens tax block 15652, for 75.88 feet to a point on the northerly line of the said tax lot 11 in This damage parcel consists of part of tax lot 11 in Queens tax block 15652 as shown on the "tax map" of the City of New York, Borough of Queens, and comprises an area of 253 square feet or 0.00581 acres.

Damage Parcel 2 Block 15652 Part of Lot 13

Beginning at a point of intersection of the easterly line of the said Chandler Street and the southerly line of tax lot 13 in Queens tax block 15652, said point being distant 75.88 feet northerly from the intersection of the said easterly line of Chandler Street with the northerly line of the said Nameoke Avenue as measured along the said easterly line of Chandler Street;

- Running thence northwardly, along the said easterly line of Chandler Street and across the said tax lot 13 in Queens tax block 15652, for 21.49 feet to a point on the northerly line of the said tax lot 13 in Queens tax block 15652;
 Thence westwardly, through the bed of the said
 - Thence westwardly, through the bed of the said Chandler Street, forming an interior angle of 92°04'08" with the previous course and along the said northerly line of tax lot 13 in Queens tax block 15652, for 3.05 feet to a point on the westerly line of tax lot the said 13 in Queens tax block 15652;
 - Thence southwardly, through the bed of the said Chandler Street, forming an interior angle of 87°31'55" with the previous course and along the said westerly line of tax lot 13 in Queens tax block 15652, for 21.49 feet to a point on the said southerly line of tax lot 13 in Queens tax block 15652; Thence eastwardly, through the bed of the said
- Thence eastwardly, through the bed of the said Chandler Street, forming an interior angle of 92°28'05" with the previous course and along the said southerly line of tax lot 13 in Queens tax block 15652, for 2.90 feet back to the point of beginning;

This damage parcel consists of part of tax lot 13 in Queens tax block 15652 as shown on the "tax map" of the City of New York, Borough of Queens, and comprises an area of 64 square feet or 0.00147 acres.

Damage Parcel 3 Block 15652 Part of Lot 14

Beginning at a point of intersection of the easterly line of the said Chandler Street and the southerly line of tax lot 14 in Queens tax block 15652, said point being distant 97.37 feet northerly from the intersection of the said easterly line of Chandler Street with the northerly line of the said Nameoke Avenue as measured along the said easterly line of Chandler Street;

- 1. Running thence northwardly, along the said easterly line of Chandler Street and across the said tax lot 14 in Queens tax block 15652, for 21.49 feet to a point on the northerly line of the said tax lot 14 in Queens tax block 15652;
- 2. Thence westwardly, through the bed of the said Chandler Street, forming an interior angle of 92°04'08" with the previous course and along the said northerly line of tax lot 14 in Queens tax block 15652, for 3.20 feet to a point on the westerly line of the said tax lot 14 in Queens tax block 15652;
- 3. Thence southwardly, through the bed of the said Chandler Street, forming an interior angle of 87°31'55" with the previous course and along the said westerly line of tax lot 14 in Queens tax block 15652, for 21.49 feet to a point on the said southerly line of tax lot 14 in Queens tax block 15652;
- 4. Thence eastwardly, through the bed of the said Chandler Street, forming an interior angle of 92°28'05" with the previous course and along the said southerly line of tax lot 14 in Queens tax block 15652, for 3.05 feet back to the point of beginning;

This damage parcel consists of part of tax lot 14 in Queens tax block 15652 as shown on the "tax map" of the City of New York, Borough of Queens, and comprises an area of 67 square

Damage Parcel 4 Block 15652 Part of Lot 15

Beginning at a point of intersection of the easterly line of the said Chandler Street and the southerly line of tax lot 15 in Queens tax block 15652, said point being distant 118.86 feet northerly from the intersection of the said easterly line of Chandler Street with the northerly line of the said Nameoke Avenue as measured along the said easterly line of Chandler Street;

Running thence northwardly, along the said easterly line of Chandler Street and across the said

1.

 $\mathbf{2}$.

3.

4.

said Chandler Street and the southerly line of tax lot 16 in Queens tax block 15652, said point being distant 140.35 feet northerly from the intersection of the said easterly line of Chandler Street with the northerly line of the said Nameoke Avenue as measured along the said easterly line of Chandler Street;

1.

3.

4.

3.

3.

4.

- Running thence northwardly, along the said easterly line of Chandler Street and across the said tax lot 16 in Queens tax block 15652, for 21.49 feet to a point on the northerly line of the said tax lot 16 in Queens tax block 15652;
- 2. Thence westwardly, through the bed of the said Chandler Street, forming an interior angle of 92°04'08" with the previous course and along the said northerly line of tax lot 16 in Queens tax block 15652, for 3.49 feet to a point on the westerly line of the said tax lot 16 in Queens tax block 15652;
 - Thence southwardly, through the bed of the said Chandler Street, forming an interior angle of 87°31'55" with the previous course and along the said westerly line of tax lot 16 in Queens tax block 15652, for 21.49 feet to a point on the said southerly line of tax lot 16 in Queens tax block 15652; Thence eastwardly, through the bed of the said Chandler Street, forming an interior angle of 92°28'05" with the previous course and along the
 - said southerly line of tax lot 16 in Queens tax block 15652, for 3.34 feet back to the point of beginning;

This damage parcel consists of part of tax lot 16 in Queens tax block 15652 as shown on the "tax map" of the City of New York, Borough of Queens, and comprises an area of 73 square feet or 0.00168 acres.

Damage Parcel 6 Block 15652 Part of Lot 17

Beginning at a point of intersection of the easterly line of the said Chandler Street and the southerly line of tax lot 17 in Queens tax block 15652, said point being distant 161.84 feet northerly from the intersection of the said easterly line of Chandler Street with the northerly line of the said Nameoke Avenue as measured along the said easterly line of Chandler Street;

- 1. Running thence northwardly, along the said easterly line of Chandler Street and across the said tax lot 17 in Queens tax block 15652, for 55.59 feet to a point on the northerly line of the said tax lot 17 in Queens tax block 15652;
- 2. Thence westwardly, through the bed of the said Chandler Street, forming an interior angle of 92°04'08" with the previous course and along the said northerly line of tax lot 17 in Queens tax block 15652, for 3.88 feet to a point on the westerly line of the said tax lot 17 in Queens tax block 15652;
 - Thence southwardly, through the bed of the said Chandler Street, forming an interior angle of 87°31'55" with the previous course and along the said westerly line of tax lot 17 in Queens tax block 15652, for 55.61 feet to a point on the said southerly line of tax lot 17 in Queens tax block 15652;
- Thence eastwardly, through the bed of the said Chandler Street, forming an interior angle of 92°28'05" with the previous course and along the said southerly line of tax lot 17 in Queens tax block 15652, for 3.49 feet back to the point of beginning;

This damage parcel consists of part of tax lot 17 in Queens tax block 15652 as shown on the "tax map" of the City of New York, Borough of Queens, and comprises an area of 205 square feet or 0.00471 acres.

Damage Parcel 7 Block 15652 Part of Lot 19

Beginning at a point of intersection of the easterly line of the said Chandler Street and the southerly line of tax lot 19 in Queens tax block 15652, said point being distant 247.45 feet northerly from the intersection of the said easterly line of Chandler Street with the northerly line of the said Nameoke Avenue as measured along the said easterly line of Chandler Street;

- 1. Running thence northwardly, along the said easterly line of Chandler Street and across the said tax lot 19 in Queens tax block 15652, for 30.02 feet to a point on the northerly line of the said tax lot 19 in Queens tax block 15652;
- 2. Thence westwardly, through the bed of the said

Queens tax block 15652;

2.

3.

6.

- Thence westwardly, through the bed of the said Chandler Street, forming an interior angle of 92° 04'08" with the previous course and along the said northerly line of tax lot 11 in Queens tax block 15652, for 2.90 feet to a point on the westerly line of the said tax lot 11 in Queens tax block 15652; Thence southwardly, through the beds of the said
- Chandler Street and Nameoke Avenue, forming an interior angle of $87^{\circ}31'55''$ with the previous course and along the said westerly line of tax lot 11 in Queens tax block 15652, for 79.96 feet to a point on the southerly line of the said tax lot 11 in Queens tax block 15652;
- Thence eastwardly, through the beds of the said Chandler Street and Nameoke Avenue, forming an interior angle of 91°14'28" with the previous course and along the said southerly line of tax lot 11 in Queens tax block 15652, for 13.17 feet to an angle of point;
 Thence northwardly, through the bed of the said
 - Thence northwardly, through the bed of the said Nameoke Avenue, forming an interior angle of 89°45'31" with the previous course, across the said tax lot 11 in Queens tax block 15652, for 4.18 feet to a point on the northerly line of the said Nameoke Avenue;
 - Thence westwardly, along the said northerly line of the Nameoke Avenue, forming an interior angle of 89°19'06" with the previous course and across the said tax lot 11 in Queens tax block 15652, for 10.87 feet back to the point of beginning.

tax lot 15 in Queens tax block 15652, for 21.49 feet to a point on the northerly line of the said tax lot 15 in Queens tax block 15652:

Thence westwardly, through the bed of the said Chandler Street, forming an interior angle of 92°04'08" with the previous course and along the said northerly line of tax lot 15 in Queens tax block 15652, for 3.34 feet to a point on the westerly line of the said tax lot 15 in Queens tax block 15652; Thence southwardly, through the bed of the said Chandler Street, forming an interior angle of 87°31'55" with the previous course and along the said westerly line of tax lot 15 in Queens tax block 15652, for 21.49 feet to a point on the said southerly line of tax lot 15 in Queens tax block 15652; Thence eastwardly, through the bed of the said Chandler Street, forming an interior angle of 02°20'05" with the previous course and along the

92°28'05" with the previous course and along the said southerly line of tax lot 15 in Queens tax block 15652, for 3.20 feet back to the point of beginning;

This damage parcel consists of part of tax lot 15 in Queens tax block 15652 as shown on the "tax map" of the City of New York, Borough of Queens, and comprises an area of 70 square feet or 0.00161 acres.

Damage Parcel 5 Block 15652 Part of Lot 16

Beginning at a point of intersection of the easterly line of the

Chandler Street, forming an interior angle of 92°04'08" with the previous course and along the said northerly line of tax lot 19 in Queens tax block 15652, for 4.30 feet to a point on the westerly line of the said tax lot 19 in Queens tax block 15652; Thence southwardly, through the bed of the said Chandler Street, forming an interior angle of 87°31'55" with the previous course and along the said westerly line of tax lot 19 in Queens tax block 15652, for 30.03 feet to a point on the said southerly line of tax lot 19 in Queens tax block 15652; Thence eastwardly, through the bed of the said Chandler Street, forming an interior angle of 92°28'05" with the previous course and along the said southerly line of tax lot 19 in Queens tax block 15652, for 4.09 feet back to the point of beginning;

This damage parcel consists of part of tax lot 19 in Queens tax block 15652 as shown on the "tax map" of the City of New York, Borough of Queens, and comprises an area of 126 square feet or 0.00289 acres.

Damage Parcel 8 Block 15652 Part of Lot 21

Beginning at a point of intersection of the easterly line of the said Chandler Street and the southerly line of tax lot 21 in Queens tax block 15652, said point being distant 277.47 feet northerly from the intersection of the said easterly line of Chandler Street with the northerly line of the said Nameoke

1.

2.

Avenue as measured along the said easterly line of Chandler

- Street; 1. Running thence northwardly, along the said easterly line of Chandler Street and across the said tax lot 21 in Queens tax block 15652, for 30.02 feet to a point on the northerly line of the said tax lot 21 in Queens tax block 15652;
- 2. Thence westwardly, through the bed of the said Chandler Street, forming an interior angle of 92°04'08" with the previous course and along the said northerly line of tax lot 21 in Queens tax block 15652, for 4.51 feet to a point on the westerly line of the said tax lot 21 in Queens tax block 15652;
- 3. Thence southwardly, through the bed of the said Chandler Street, forming an interior angle of 87°31'55" with the previous course and along the said westerly line of tax lot 21 in Queens tax block 15652, for 30.03 feet to a point on the said southerly line of tax lot 21 in Queens tax block 15652;
- Thence eastwardly, through the bed of the said Chandler Street, forming an interior angle of 92°28'05" with the previous course and along the said southerly line of tax lot 21 in Queens tax block 15652, for 4.30 feet back to the point of beginning;

This damage parcel consists of part of tax lot 21 in Queens tax block 15652 as shown on the "tax map" of the City of New York, Borough of Queens, and comprises an area of 132 square feet or 0.00303 acres.

Damage Parcel 9 Block 15652 Part of Lot 23

Beginning at a point of intersection of the easterly line of the said Chandler Street and the southerly line of tax lot 23 in Queens tax block 15652, said point being distant 307.49 feet northerly from the intersection of the said easterly line of Chandler Street with the northerly line of the said Nameoke Avenue as measured along the said easterly line of Chandler Street;

- 1. Running thence northwardly, along the said easterly line of Chandler Street and across the said tax lot 23 in Queens tax block 15652, for 30.02 feet to a point on the southerly line of tax lot 23 in Queens tax block 15652;
- 2. Thence westwardly, through the bed of the said Chandler Street, forming an interior angle of 92°04'08" with the previous course and along the said southerly line of tax lot 23 in Queens tax block 15652, for 4.72 feet to a point on the westerly line of the said tax lot 23 in Queens tax block 15652;
- 3. Thence southwardly, through the bed of the said Chandler Street, forming an interior angle of 87°31'55" with the previous course and along the said westerly line of tax lot 23 in Queens tax block 15652, for 30.03 feet to a point on the said southerly line of tax lot 23 in Queens tax block 15652;
- 4. Thence eastwardly, through the bed of the said Chandler Street, forming an interior angle of 92°28'05" with the previous course and along the said southerly line of tax lot 23 in Queens tax block 15652, for 4.51 feet back to the point of beginning;

This damage parcel consists of part of tax lot 23 in Queens tax block 15652 as shown on the "tax map" of the City of New York, Borough of Queens, and comprises an area of 138 square feet or 0.00317 acres.

Damage Parcel 10 Block 15652 Part of Lot 24

Beginning at a point of intersection of the easterly line of the said Chandler Street and the southerly line of tax lot 24 in Queens tax block 15652, said point being distant 337.51 feet northerly from the intersection of the said easterly line of Chandler Street with the northerly line of the said Nameoke Avenue as measured along the said easterly line of Chandler Street;

- 1. Running thence northwardly, along the said easterly line of Chandler Street and across the said tax lot 24 in Queens tax block 15652 and through the said beds of Chandler Street and Battery Road, for 40.01 feet to a point on the northerly line of the said tax lot 24 in Queens tax block 15652;
- 2. Thence westwardly, through the bed of the said Battery Boulevard, forming an interior angle of 92°07'12" with the previous course and along the said northerly line of tax lot 24 in Queens tax block 15652, for 5.00 feet to a point on the westerly line of the said tax lot 24 in Queens tax block 15652;

Running thence northwardly, along the said easterly line of Chandler Street and across the said tax lot 118 in Queens tax block 15652, for 30.02 feet to a point on the southerly line of the said tax lot 118 in Queens tax block 15652;

- Thence westwardly, through the bed of the said Chandler Street, forming an interior angle of 92°04'08" with the previous course and along the said southerly line of tax lot 118 in Queens tax block 15652, for 4.09 feet to a point on the westerly line of the said tax lot 118 in Queens tax block 15652;
- 3. Thence southwardly, through the bed of the said Chandler Street, forming an interior angle of 87°31'55" with the previous course and along the said westerly line of tax lot 118 in Queens tax block 15652, for 30.03 feet to a point on the said southerly line of tax lot 118 in Queens tax block 15652;
- Thence eastwardly, through the bed of the said Chandler Street, forming an interior angle of 92°28'05" with the previous course and along the said southerly line of tax lot 118 in Queens tax block 15652, for 3.88 feet back to the point of beginning;

This damage parcel consists of part of tax lot 118 in Queens tax block 15652 as shown on the "tax map" of the City of New York, Borough of Queens, and comprises an area of 120 square feet or 0.00275 acres.

Damage Parcel 12 Block 15654 Part of Lot 1

Beginning at a point on the intersection of the northerly line of the said Nameoke Avenue and the westerly line of the said Chandler Street;

- 1. Running thence northwardly, along the said westerly line of Chandler Street and across tax lot 1 in Queens tax block 15654, for 27.56 feet to a point on the northerly line of the said tax lot 1 in Queens tax block 15654;
- Thence eastwardly, through the bed of the said Chandler Street, forming an interior angle of 90°23'57" with the previous course and along the said northerly line of tax lot 1 in Queens tax block 15654, for 7.44 feet to a point on the easterly line of the said tax lot 1 in Queens tax block 15654;
- 3. Thence southwardly, through the beds of the said Chandler Street and Nameoke Avenue, forming an interior angle of 90°00'00" with the previous course and along the said easterly line of tax lot 1 in Queens tax block 15654, for 30.82 feet to a point on the southerly line of the said tax lot 1 in Queens tax block 15654;
- 4. Thence westwardly, through the bed of the said Nameoke Avenue, forming an interior angle of 89°09'02" with the previous course and along the said southerly line of tax lot 1 in Queens tax block 15654, for 82.85 feet to a point on the westerly line of the said tax lot 1 in Queens tax block 15654:
- of the said tax lot 1 in Queens tax block 15654;
 5. Thence northwardly, through the bed of the said Nameoke Avenue, forming an interior angle of 89°15'30" with the previous course and along the said westerly line of the tax lot 1 in Queens tax block 15654, for 2.45 feet to a point on the said northerly line of Nameoke Avenue;
- 6. Thence eastwardly, along the said northerly line of Nameoke Avenue, forming an interior angle of 91°16'22" with the previous course and across the said tax lot 1 in Queens tax block 15654, for 75.14 feet back to the point of beginning.

This damage parcel consists of part of tax lot 1 in Queens tax block 15654 as shown on the "tax map" of the City of New York, Borough of Queens, and comprises an area of 443 square feet or 0.01017 acres.

Damage Parcel 13 Block 15654 Part of Lot 5

Beginning at a point of intersection of the northerly line of the said Nameoke Avenue and the easterly line of tax lot 5 in Queens tax block 15654, said point being distant 75.14 feet westerly from the intersection of the said northerly line of Nameoke Avenue with the westerly line of the said Chandler Street as measured along the said northerly line of Nameoke Avenue; 1. Running thence westwardly, along the said

Running thence westwardly, along the said northerly line of Nameoke Avenue and across the

2.

3.

4.

Queens tax block 15654, said point being distant 115.15 feet westerly from the intersection of the said northerly line of Nameoke Avenue with the westerly line of the said Chandler Street as measured along the said northerly line of Nameoke Avenue;

1.

2.

3.

1.

2.

3.

4.

- Running thence westwardly, along the said northerly lines of Nameoke Avenue and Nameoke Avenue prolongated westerly and across the said tax lot 7 in Queens tax block 15654, for 48.72 feet to a point on the westerly line of the said tax lot 7 in Queens tax block 15654;
- Thence southwardly, through the beds of the said Nameoke Avenue and McBride Street, forming an interior angle of 92°50'25" with the previous course and along the said westerly line of tax lot 7 in Queens tax block 15654, for 1.59 feet to a point on the southerly line of the said tax lot 7 in Queens tax block 15654;
- Thence eastwardly, through the bed of the said Nameoke Avenue, forming an interior angle of 87°44'08" with the previous course and along the said southerly line of tax lot 7 in Queens tax block 15654, for 48.75 feet to a point on the said easterly line of tax lot 7 in Queens tax block 15654;
 Thence northwardly, through the bed of the said Nameoke Avenue, forming an interior angle of 90°44'37" with the previous course and along the
 - 90°44'37" with the previous course and along the said easterly line of tax lot 7 in Queens tax block 15654, for 2.08 feet back to the point of beginning;

This damage parcel consists of part of tax lot 7 in Queens tax block 15654 as shown on the "tax map" of the City of New York, Borough of Queens, and comprises an area of 89 square feet or 0.00204 acres.

Damage Parcel 15 Block 15654 Part of Lot 25

Beginning at a point of intersection of the westerly line of the said Chandler Street and the southerly line of tax lot 25 in Queens tax block 15654, said point being distant 334.41 feet northerly from the intersection of the said westerly line of Chandler Street with the northerly line of the said Nameoke Avenue as measured along the said westerly line of Chandler Street;

- Running thence northwardly, along the said westerly line of Chandler Street, part of the distance through the bed of the said Battery Road and across the said tax lot 25 in Queens tax block 15654, for 45.02 feet to a point on the northerly line of the said tax lot 25 in Queens tax block 15654;
 Thence eastwardly, through the bed of the said Battery Road, forming an interior angle of
 - 87°52'49" with the previous course and along the said northerly line of tax lot 25 in Queens tax block 15654, for 5.00 feet to a point on the easterly line of the said tax lot 25 in Queens tax block 15654;
 - Thence southwardly, through the beds of the said Battery Road and Chandler Street, forming an interior angle of 92°31'09" with the previous course and along the said easterly line of tax lot 25 in Queens tax block 15654, for 45.00 feet to a point on the said southerly line of tax lot 25 in Queens tax block 15654;
- 4. Thence westwardly, through the bed of the said Chandler Street, forming an interior angle of 87°54'50" with the previous course and along the said southerly line of tax lot 25 in Queens tax block 15654, for 5.31 feet back to the point of beginning;

This damage parcel consists of part of tax lot 25 in Queens tax block 15654 as shown on the "tax map" of the City of New York, Borough of Queens, and comprises an area of 232 square feet or 0.00533 acres.

Damage Parcel 16 Block 15654 Part of Lot 26

Beginning at a point of intersection of the westerly line of the said Chandler Street and the southerly line of tax lot 26 in Queens tax block 15654, said point being distant 299.38 feet northerly from the intersection of the said westerly line of Chandler Street with the northerly line of the said Nameoke Avenue as measured along the said westerly line of Chandler Street;

Running thence northwardly, along the said westerly line of Chandler Street and across the said tax lot 26 in Queens tax block 15654, for 35.03 feet

- Thence southwardly, through the beds of the said Battery boulevard and Chandler Street, forming an interior angle of 87°28'51" with the previous course and along the said westerly line of tax lot 24 in Queens tax block 15652, for 40.02 feet to a point on the said southerly line of tax lot 24 in Queens tax block 15652;
- 4. Thence eastwardly, through the bed of the said Chandler Street, forming an interior angle of 92°28'05" with the previous course and along the said southerly line of tax lot 24 in Queens tax block 15652, for 4.72 feet back to the point of beginning;

This damage parcel consists of part of tax lot 24 in Queens tax block 15652 as shown on the "tax map" of the City of New York, Borough of Queens, and comprises an area of 194 square feet or 0.00445 acres.

Damage Parcel 11 Block 15652 Part of Lot 118

Beginning at a point of intersection of the easterly line of the said Chandler Street and the southerly line of tax lot 118 in Queens tax block 15652, said point being distant 217.43 feet northerly from the intersection of the said easterly line of Chandler Street with the northerly line of the said Nameoke Avenue as measured along the said easterly line of Chandler Street;

said tax lot 5 in Queens tax block 15654, for 40.01 feet to a point on the westerly line of the said tax lot 5 in Queens tax block 15654; Thence southwardly, through the bed of the said Nameoke Avenue, forming an interior angle of 91°16'21" with the previous course and along the said westerly line of tax lot 5 in Queens tax block 15654, for 2.08 feet to a point on the southerly line of the said tax lot 5 in Queens tax block 15654; Thence eastwardly, through the bed of the said Nameoke Avenue, forming an interior angle of 89°15'41" with the previous course and along the said southerly line of tax lot 5 in Queens tax block 15654, for 40.01 feet to a point on the said easterly line of tax lot 5 in Queens tax block 15654; Thence northwardly, through the bed of the said

Thence northwardly, through the bed of the said Nameoke Avenue, forming an interior angle of 90°44'20" with the previous course and along the said easterly line of tax lot 5 in Queens tax block 15654, for 2.45 feet back to the point of beginning;

This damage parcel consists of part of tax lot 5 in Queens tax block 15654 as shown on the "tax map" of the City of New York, Borough of Queens, and comprises an area of 91 square feet or 0.00209 acres.

Damage Parcel 14 Block 15654 Part of Lot 7

Beginning at a point of intersection of the northerly line of the said Nameoke Avenue and the easterly line of tax lot 7 in to a point on the northerly line of the said tax lot 26 in Queens tax block 15654;

- Thence eastwardly, through the bed of the said Chandler Street, forming an interior angle of 88°18'47" with the previous course and along the said northerly line of tax lot 26 in Queens tax block 15654, for 5.31 feet to a point on the easterly line of the said tax lot 26 in Queens tax block 15654; Thence southwardly, through the bed of the said Chandler Street forming an interior angle of
- Chandler Street, forming an interior angle of 92°05'10" with the previous course and along the said easterly line of tax lot 26 in Queens tax block 15654, for 35.04 feet to a point on the said southerly line of tax lot 26 in Queens tax block 15654;
- Thence westwardly, through the bed of the said Chandler Street, forming an interior angle of 87°56'00" with the previous course and along the said southerly line of tax lot 26 in Queens tax block 15654, for 5.55 feet back to the point of beginning;

This damage parcel consists of part of tax lot 26 in Queens tax block 15654 as shown on the "tax map" of the City of New York, Borough of Queens, and comprises an area of 190 square feet or 0.00436 acres.

Damage Parcel 17 Block 15654 Part of Lot 29

Beginning at a point of intersection of the westerly line of the said Chandler Street and the southerly line of tax lot 29 in

3.

1.

Queens tax block 15654, said point being distant 259.36 feet northerly from the intersection of the said westerly line of Chandler Street with the northerly line of the said Nameoke Avenue as measured along the said westerly line of Chandler Street;

- 1. Running thence northwardly, along the said westerly line of Chandler Street and across the said tax lot 29 in Queens tax block 15654, for 40.02 feet to a point on the northerly line of the said tax lot 29 in Queens tax block 15654;
- 2. Thence eastwardly, through the bed of the said Chandler Street, forming an interior angle of 88°19'57" with the previous course and along the said northerly line of tax lot 29 in Queens tax block 15654, for 5.55 feet to a point on the easterly line of the said tax lot 29 in Queens tax block 15654;
- 3. Thence southwardly, through the bed of the said Chandler Street, forming an interior angle of 92°04'00" with the previous course and along the said easterly line of tax lot 29 in Queens tax block 15654, for 40.02 feet to a point on the said southerly line of tax lot 29 in Queens tax block 15654;
- 4. Thence westwardly, through the bed of the said Chandler Street, forming an interior angle of 87°56'01" with the previous course and along the said southerly line of tax lot 29 in Queens tax block 15654, for 5.83 feet back to the point of beginning;

This damage parcel consists of part of tax lot 29 in Queens tax block 15654 as shown on the "tax map" of the City of New York, Borough of Queens, and comprises an area of 228 square feet or 0.00523 acres.

Damage Parcel 18 Block 15654 Part of Lot 31

Beginning at a point of intersection of the westerly line of the said Chandler Street and the southerly line of tax lot 31 in Queens tax block 15654, said point being distant 219.35 feet northerly from the intersection of the said westerly line of Chandler Street with the northerly line of the said Nameoke Avenue as measured along the said westerly line of Chandler Street;

- 1. Running thence northwardly, along the said westerly line of Chandler Street and across the said tax lot 31 in Queens tax block 15654, for 40.01 feet to a point on the northerly line of the said tax lot 31 in Queens tax block 15654;
- 2. Thence eastwardly, through the bed of the said Chandler Street, forming an interior angle of 88°19'59" with the previous course and along the said northerly line of tax lot 31 in Queens tax block 15654, for 5.83 feet to a point on the easterly line of the said tax lot 31 in Queens tax block 15654;
- 3. Thence southwardly, through the bed of the said Chandler Street, forming an interior angle of 92°03'59" with the previous course and along the said easterly line of tax lot 31 in Queens tax block 15654, for 40.02 feet to a point on the said southerly line of tax lot 31 in Queens tax block 15654;
- 4. Thence westwardly, through the bed of the said Chandler Street, forming an interior angle of 87°56'00" with the previous course and along the said southerly line of tax lot 31 in Queens tax block 15654, for 6.11 feet back to the point of beginning;

This damage parcel consists of part of tax lot 31 in Queens tax block 15654 as shown on the "tax map" of the City of New York, Borough of Queens, and comprises an area of 239 square feet or 0.00549 acres.

Damage Parcel 19 Block 15654 Part of Lot 33

Beginning at a point of intersection of the westerly line of the said Chandler Street and the southerly line of tax lot 33 in Queens tax block 15654, said point being distant 190.34 feet northerly from the intersection of the said westerly line of Chandler Street with the northerly line of the said Nameoke Avenue as measured along the said westerly line of Chandler Street;

- 1. Running thence northwardly, along the said westerly line of Chandler Street and across the said tax lot 33 in Queens tax block 15654, for 29.01 feet to a point on the northerly line of the said tax lot 33 in Queens tax block 15654;
- 2. Thence eastwardly, through the bed of the said Chandler Street, forming an interior angle of

- Running thence northwardly, along the said westerly line of Chandler Street and across the said tax lot 34 in Queens tax block 15654, for 31.00 feet to a point on the northerly line of the said tax lot 34 in Queens tax block 15654;
- 2. Thence eastwardly, through the bed of the said Chandler Street, forming an interior angle of 88°19'49" with the previous course and along the said northerly line of tax lot 34 in Queens tax block 15654, for 6.31 feet to a point on the easterly line of the said tax lot 34 in Queens tax block 15654;
- Thence southwardly, through the bed of the said Chandler Street, forming an interior angle of 92°04'08" with the previous course and along the said easterly line of tax lot 34 in Queens tax block 15654, for 31.01 feet to a point on the said southerly line of tax lot 34 in Queens tax block 15654;
- 4. Thence westwardly, through the bed of the said Chandler Street, forming an interior angle of 87°55'52" with the previous course and along the said southerly line of tax lot 34 in Queens tax block 15654, for 6.53 feet back to the point of beginning;

This damage parcel consists of part of tax lot 34 in Queens tax block 15654 as shown on the "tax map" of the City of New York, Borough of Queens, and comprises an area of 199 square feet or 0.00457 acres.

Damage Parcel 21 Block 15654 Part of Lot 36

Beginning at a point of intersection of the westerly line of the said Chandler Street and the southerly line of tax lot 36 in Queens tax block 15654, said point being distant 129.33 feet northerly from the intersection of the said westerly line of Chandler Street with the northerly line of the said Nameoke Avenue as measured along the said westerly line of Chandler Street;

- 1. Running thence northwardly, along the said westerly line of Chandler Street and across the said tax lot 36 in Queens tax block 15654, for 30.01 feet to a point on the northerly line of the said tax lot 36 in Queens tax block 15654;
- Thence eastwardly, through the bed of the said Chandler Street, forming an interior angle of 88°19'49" with the previous course and along the said northerly line of tax lot 36 in Queens tax block 15654, for 6.53 feet to a point on the easterly line of the said tax lot 36 in Queens tax block 15654;
- Thence southwardly, through the bed of the said Chandler Street, forming an interior angle of 92°04'08" with the previous course and along the said easterly line of tax lot 36 in Queens tax block 15654, for 30.02 feet to a point on the said southerly line of tax lot 36 in Queens tax block 15654;
 Thence westwardly, through the bed of the said
- Thence westwardly, through the bed of the said Chandler Street, forming an interior angle of 87°55'52" with the previous course and along the said southerly line of tax lot 36 in Queens tax block 15654, for 6.74 feet back to the point of beginning;

This damage parcel consists of part of tax lot 36 in Queens tax block 15654 as shown on the "tax map" of the City of New York, Borough of Queens, and comprises an area of 199 square feet or 0.00457 acres.

Damage Parcel 22 Block 15654 Part of Lot 37

Beginning at a point of intersection of the westerly line of the said Chandler Street and the southerly line of tax lot 37 in Queens tax block 15654, said point being distant 99.32 feet northerly from the intersection of the said westerly line of Chandler Street with the northerly line of the said Nameoke Avenue as measured along the said westerly line of Chandler Street;

- 1. Running thence northwardly, along the said westerly line of Chandler Street and across the said tax lot 37 in Queens tax block 15654, for 30.01 feet to a point on the northerly line of the said tax lot 37 in Queens tax block 15654;
- Thence eastwardly, through the bed of the said Chandler Street, forming an interior angle of 88°19'49" with the previous course and along the said northerly line of tax lot 37 in Queens tax block 15654, for 6.74 feet to a point on the easterly line of the said tax lot 37 in Queens tax block 15654;
- 3. Thence southwardly, through the bed of the said

4.

in Queens tax block 15654;

2.

3.

4.

3.

4.

1.

1.

2.

3.

Thence eastwardly, through the bed of the said Chandler Street, forming an interior angle of 88°19'49" with the previous course and along the said northerly line of tax lot 38 in Queens tax block 15654, for 6.94 feet to a point on the easterly line of the said tax lot 38 in Queens tax block 15654; Thence southwardly, through the bed of the said Chandler Street, forming an interior angle of 92°04'21" with the previous course and along the said easterly line of tax lot 38 in Queens tax block 15654, for 31.51 feet to a point on the said southerly line of tax lot 38 in Queens tax block 15654; Thence westwardly, through the bed of the said Chandler Street, forming an interior angle of 89°59'47" with the previous course and along the said southerly line of tax lot 38 in Queens tax block 15654, for 7.17 feet back to the point of beginning;

This damage parcel consists of part of tax lot 38 in Queens tax block 15654 as shown on the "tax map" of the City of New York, Borough of Queens, and comprises an area of 223 square feet or 0.00512 acres.

Damage Parcel 24 Block 15654 Part of Lot 39

Beginning at a point of intersection of the westerly line of the said Chandler Street and the southerly line of tax lot 39 in Queens tax block 15654, said point being distant 47.56 feet northerly from the intersection of the said westerly line of Chandler Street with the northerly line of the said Nameoke Avenue as measured along the said westerly line of Chandler Street;

- Running thence northwardly, along the said westerly line of Chandler Street and across the said tax lot 39 in Queens tax block 15654, for 20.00 feet to a point on the northerly line of the said tax lot 39 in Queens tax block 15654;
 Thence eastwardly, through the bed of the said
 - Thence eastwardly, through the bed of the said Chandler Street, forming an interior angle of 90°23'57" with the previous course and along the said northerly line of tax lot 39 in Queens tax block 15654, for 7.17 feet to a point on the easterly line of the said tax lot 39 in Queens tax block 15654;
 - Thence southwardly, through the bed of the said Chandler Street, forming an interior angle of 90°00'00" with the previous course and along the said easterly line of tax lot 39 in Queens tax block 15654, for 20.00 feet to a point on the said southerly line of tax lot 39 in Queens tax block 15654;
 - Thence westwardly, through the bed of the said Chandler Street, forming an interior angle of 90°00'00" with the previous course and along the said southerly line of tax lot 39 in Queens tax block 15654, for 7.31 feet back to the point of beginning;

This damage parcel consists of part of tax lot 39 in Queens tax block 15654 as shown on the "tax map" of the City of New York, Borough of Queens, and comprises an area of 145 square feet or 0.00333 acres.

Damage Parcel 25 Block 15654 Part of Lot 40

Beginning at a point of intersection of the westerly line of the said Chandler Street and the southerly line of tax lot 40 in Queens tax block 15654, said point being distant 27.56 feet northerly from the intersection of the said westerly line of Chandler Street with the northerly line of the said Nameoke Avenue as measured along the said westerly line of Chandler Street;

- Running thence northwardly, along the said westerly line of Chandler Street and across the said tax lot 40 in Queens tax block 15654, for 20.00 feet to a point on the northerly line of the said tax lot 40 in Queens tax block 15654;
- 2. Thence eastwardly, through the bed of the said Chandler Street, forming an interior angle of 90°23'57" with the previous course and along the said northerly line of tax lot 40 in Queens tax block 15654, for 7.31 feet to a point on easterly line of the said tax lot 40 in Queens tax block 15654;
- Thence southwardly, through the bed of the said Chandler Street, forming an interior angle of 90°00'00" with the previous course and along the said easterly line of tax lot 40 in Queens tax block 15654, for 20.00 feet to a point on the said southerly line of tax lot 40 in Queens tax block 15654;
 Thence westwardly, through the bed of the said Chandler Street, forming an interior angle of 90°00'00" with the previous course and along the said southerly line of tax lot 40 in Queens tax block 15654, for 7.44 feet back to the point of beginning;

88°19'57" with the previous course and along the said northerly line of tax lot 33 in Queens tax block 15654, for 6.11 feet to a point on the easterly line of the said tax lot 33 in Queens tax block 15654; Thence southwardly, through the bed of the said Chandler Street, forming an interior angle of 92°04'00" with the previous course and along the said easterly line of tax lot 33 in Queens tax block 15654, for 29.02 feet to a point on the said southerly line of tax lot 33 in Queens tax block 15654; Thence westwardly, through the bed of the said Chandler Street, forming an interior angle of 87°55'52" with the previous course and along the

87°55'52" with the previous course and along the said southerly line of tax lot 33 in Queens tax block 15654, for 6.31 feet back to the point of beginning;

This damage parcel consists of part of tax lot 33 in Queens tax block 15654 as shown on the "tax map" of the City of New York, Borough of Queens, and comprises an area of 180 square feet or 0.00413 acres.

Damage Parcel 20 Block 15654 Part of Lot 34

Beginning at a point of intersection of the westerly line of the said Chandler Street and the southerly line of tax lot 34 in Queens tax block 15654, said point being distant 159.34 feet northerly from the intersection of the said westerly line of Chandler Street with the northerly line of the said Nameoke Avenue as measured along the said westerly line of Chandler Street; Chandler Street, forming an interior angle of 92°03'55" with the previous course and along the said easterly line of tax lot 37 in Queens tax block 15654, for 30.02 feet to a point on the said southerly line of tax lot 37 in Queens tax block 15654; Thence westwardly, through the bed of the said Chandler Street, forming an interior angle of 87°56'05" with the previous course and along the said southerly line of tax lot 37 in Queens tax block 15654, for 6.94 feet back to the point of beginning;

This damage parcel consists of part of tax lot 37 in Queens tax block 15654 as shown on the "tax map" of the City of New York, Borough of Queens, and comprises an area of 205 square feet or 0.00471 acres.

Damage Parcel 23 Block 15654 Part of Lot 38

Beginning at a point of intersection of the westerly line of the said Chandler Street and the southerly line of tax lot 38 in Queens tax block 15654, said point being distant 67.56 feet northerly from the intersection of the said westerly line of Chandler Street with the northerly line of the said Nameoke Avenue as measured along the said westerly line of Chandler Street;

1. Running thence northwardly, along the said westerly line of Chandler Street and across the said tax lot 38 in Queens tax block 15654, for 31.76 feet to a point on the northerly line of the said tax lot 38 This damage parcel consists of part of tax lot 40 in Queens tax block 15654 as shown on the "tax map" of the City of New York, Borough of Queens, and comprises an area of 148 square feet or 0.00340 acres.

Damage Parcel 27 Block 15660 Part of Lot 1

Beginning at a point on the intersection of the northerly line of the said Dix Avenue and the easterly line of the said Chandler Street;

- Running thence eastwardly, along the said northerly line of Dix Avenue, for 2.10 feet to a point;
- Thence southwardly, through the bed of the said Dix Avenue, forming an interior angle of 90°22'28" with the previous course, for 0.41 feet to a point on the southwesterly line of tax lot 1 in Queens tax block 15660;

Thence northwestwardly, through the bed of the said Dix Avenue, forming an interior angle of 82°25'57" with the previous course and along the said southwesterly line of tax lot 1 in Queens tax

3.

4.

block 15660, for 3.24 feet to a point;
4. Thence eastwardly, along the westerly prolongation of the said northerly line of Dix Avenue and the said northerly line of Dix Avenue, forming an interior angle of 7°11'35" with the previous course, for 1.11 feet back to the point of beginning;

This damage parcel consists of part of tax lot 1 in Queens tax block 15660 as shown on the "tax map" of the City of New York, Borough of Queens, and comprises an area of 1 square feet or 0.00002 acres.

Damage Parcel 28 Block 15660 Part of Lot 26

Beginning at a point on the intersection of the southerly line of the said Nameoke Avenue and the easterly line of the said Chandler Street;

- 1. Running thence northwardly, along the northerly prolongation of the said easterly line of Chandler Street and through the bed of the said Nameoke Avenue and across tax lot 26 in Queens tax block 15660, for 6.08 feet to a point on the northerly line of the said tax lot 26 in Queens tax block 15660;
- 2. Thence westwardly, through the bed of the said Nameoke Avenue, forming an interior angle of 90°00'00" with the previous course and along the said northerly line of tax lot 26 in Queens tax block 15660, for 5.00 feet to a point on the westerly line of the said tax lot 26 in Queens tax block 15660;
- 3. Thence southwardly, through the bed of the said Nameoke Avenue, forming an interior angle of 90°00'00" with the previous course and along the said westerly line of tax lot 26 in Queens tax block 15660, for 6.13 feet to a of point;
- 4. Thence eastwardly, through the bed of the said Chandler Street and across the said tax lot 26 in Queens tax block 15660, forming an interior angle of 89°24'11" with the previous course and along the westerly prolongation of the said southerly line of Nameoke Avenue, for 5.00 feet back to the point of beginning;

This damage parcel consists of part of tax lot 26 in Queens tax block 15660 as shown on the "tax map" of the City of New York, Borough of Queens, and comprises an area of 31 square feet or 0.00071 acres.

Damage Parcel 29 Block 15661 Part of Lot 20

Beginning at a point on the intersection of the easterly line of the said McBride Street and the northerly line of the said Mott Avenue;

- 1. Running thence southwardly, along the southerly prolongation of the said easterly line of McBride Street and through the bed of the said Mott Avenue, for 5.25 feet to a point on the southerly line of tax lot 20 in Queens tax block 15661;
- 2. Thence westwardly, through the bed of the said Mott Avenue, forming an interior angle of 96°01'29" with the previous course and along the said southerly line of tax lot 20 in Queens tax block 15661, for 6.06 feet to a point on the westerly line of the said tax lot 20 in Queens tax block 15661;
- 3. Thence northwardly, through the beds of the said McBride Street and Mott Avenue, forming an interior angle of 84°15'00" with the previous course and along the said westerly line of tax lot 20 in Queens tax block 15661, for 86.18 feet to a point on the northerly line of said tax lot 20 in Queens tax block 15661;
- Thence eastwardly, through the bed of the said McBride Street, forming an interior angle of 94°24'20" with the previous course and along the said northerly line of tax lot 20 in Queens tax block 15661, for 6.46 feet to a point on the said easterly line of McBride Street;
- 5. Thence southwardly, along the said easterly line of the McBride Street, forming an interior angle of 85°19'11" with the previous course and across the said tax lot 20 in Queens tax block 15661, for 80.83 feet back to the point of beginning.

This damage parcel consists of part of tax lot 20 in Queens tax block 15661 as shown on the "tax map" of the City of New York, Borough of Queens, and comprises an area of 537 square feet or 0.01233 acres.

85°19'11" with the previous course and across the said tax lot 23 in Queens tax block 15661, for 29.36 feet back to the point of beginning.

This damage parcel consists of part of tax lot 23 in Queens tax block 15661 as shown on the "tax map" of the City of New York, Borough of Queens, and comprises an area of 191 square feet or 0.00438 acres.

Damage Parcel 31 Block 15661 Part of Lot 24

Beginning at a point of intersection of the easterly line of the said McBride Street and the southerly line of tax lot 24 in Queens tax block 15661, said point being distant 110.19 feet northerly from the intersection of the said easterly line of McBride Street with the northerly line of the said Mott Avenue as measured along the said easterly line of McBride Street;

- 1. Running thence westwardly, through the bed of the said McBride Street and along the said southerly line of tax lot 24 in Queens tax block 15661, for 6.61 feet to a point on the westerly line of the said tax lot 24 in Queens tax block 15661;
- Thence northwardly, through the bed of the said McBride Street, forming an interior angle of 85°35'40" with the previous course and along the said westerly line of tax lot 24 in Queens tax block 15661, for 25.44 feet to a point on the northerly line of the said tax lot 24 in Queens tax block 15661;
- Thence eastwardly, through the bed of the said McBride Street, forming an interior angle of 94°24'20" with the previous course and along the said northerly line of tax lot 24 in Queens tax block 15661, for 6.73 feet to a point on the said easterly line of McBride Street;
- 4. Thence southwardly, along the said easterly line of McBride Street, forming an interior angle of 85°19'11" with the previous course and across the said tax lot 24 in Queens tax block 15661, for 25.45 feet back to the point of beginning.

This damage parcel consists of part of tax lot 24 in Queens tax block 15661 as shown on the "tax map" of the City of New York, Borough of Queens, and comprises an area of 169 square feet or 0.00388 acres.

Damage Parcel 32 Block 15661 Part of Lot 26

Beginning at a point of intersection of the easterly line of the said McBride Street and the southerly line of tax lot 26 in Queens tax block 15661, said point being distant 135.64 feet northerly from the intersection of the said easterly line of McBride Street with the northerly line of the said Mott Avenue as measured along the said easterly line of McBride Street;

- 1. Running thence westwardly, through the bed of the said McBride Street and along the said southerly line of tax lot 26 in Queens tax block 15661, for 6.73 feet to a point on the westerly line of the said tax lot 26 in Queens tax block 15661;
- 2. Thence northwardly, through the bed of the said McBride Street, forming an interior angle of 85°34'55" with the previous course and along the said westerly line of tax lot 26 in Queens tax block 15661, for 25.50 feet to a point on the northerly line of the said tax lot 26 in Queens tax block 15661;
- Thence eastwardly, through the bed of the said McBride Street, forming an interior angle of 94°14'21" with the previous course and along the said northerly line of tax lot 26 in Queens tax block 15661, for 6.84 feet to a point on the said easterly line of McBride Street;
- 4. Thence southwardly, along the said easterly line of McBride Street, forming an interior angle of 85°29'54" with the previous course and across the said tax lot 26 in Queens tax block 15661, for 25.49 feet back to the point of beginning.

This damage parcel consists of part of tax lot 26 in Queens tax block 15661 as shown on the "tax map" of the City of New York, Borough of Queens, and comprises an area of 173 square feet or 0.00397 acres.

Damage Parcel 33 Block 15661 Part of Lot 27

This damage parcel consists of part of tax lot 27 in Queens tax block 15661 as shown on the "tax map" of the City of New York, Borough of Queens, and comprises an area of 172 square feet or 0.00395 acres.

Damage Parcel 34 Block 15661 Part of Lot 28

Beginning at a point of intersection of the easterly line of the said McBride Street and the southerly line of tax lot 28 in Queens tax block 15661, said point being distant 185.92 feet northerly from the intersection of the said easterly line of McBride Street with the northerly line of the said Mott Avenue as measured along the said easterly line of McBride Street;

- 1. Running thence westwardly, through the bed of the said McBride Street and along the said southerly line of tax lot 28 in Queens tax block 15661, for 7.04 feet to a point on the westerly line of the said tax lot 28 in Queens tax block 15661;
- Thence northwardly, through the bed of the said McBride Street, forming an interior angle of 85°42'32" with the previous course and along the said westerly line of tax lot 28 in Queens tax block 15661, for 50.41 feet to a point on the northerly line of the said tax lot 28 in Queens tax block 15661;
 Thence eastwardly, through the bed of the said
 - Thence eastwardly, through the bed of the said McBride Street, forming an interior angle of 97°13'09" with the previous course and along the said northerly line of tax lot 28 in Queens tax block 15661, for 7.10 feet to a point on the said easterly line of McBride Street;
- 4. Thence southwardly, along the said easterly line of McBride Street, forming an interior angle of 82°44′53" with the previous course and across the said tax lot 28 in Queens tax block 15661, for 50.78 feet back to the point of beginning.

This damage parcel consists of part of tax lot 28 in Queens tax block 15661 as shown on the "tax map" of the City of New York, Borough of Queens, and comprises an area of 356 square feet or 0.00817 acres.

Damage Parcel 35 Block 15661 Part of Lot 31

Beginning at a point on the intersection of the southerly line of the said Dix Avenue and the easterly line of the said McBride Street;

1.

4.

5.

1.

2.

3.

4.

Running thence eastwardly, along the said southerly line of Dix Avenue and across tax lot 31 in Queens tax block 15661, for 77.82 feet to a point on the easterly line of tax lot 31 in Queens tax block 15661;

 Thence northwardly, through the bed of the said Dix Avenue, forming an interior angle of 89°37'04" with the previous course and along the said easterly line of tax lot 31 in Queens tax block 15661, for 7.95 feet to a point on the northerly line of the said tax lot 31 in Queens tax block 15661;
 Thence westwardly, through the beds of the said

- Thence westwardly, through the beds of the said Dix Avenue and McBride Street, forming an interior angle of 88°30'31" with the previous course and along the said northerly line of tax lot 31 in Queens tax block 15661, for 84.47 feet to a point on the westerly line of the said tax lot 31 in Queens tax block 15661;
- Thence southwardly, through the beds of the said McBride Street and Dix Avenue, forming an interior angle of 97°13'01" with the previous course and along the said westerly line of tax lot 31 in Queens tax block 15661, for 120.96 feet to a point on the southerly line of the said tax lot 31 in Queens tax block 15661;
- Thence eastwardly, through the bed of the said McBride Street, forming an interior angle of 82°46'51" with the previous course and along the said southerly line of tax lot 31 in Queens tax block 15661, for 7.10 feet to a point on the said easterly line of McBride Street;
- 6. Thence northwardly, along the said easterly line of McBride Street, forming an interior angle of 97°15'07" with the previous course and across the said tax lot 31 in Queens tax block 15661, for 115.52 feet back to the point of beginning.

This damage parcel consists of part of tax lot 31 in Queens tax block 15661 as shown on the "tax map" of the City of New York, Borough of Queens, and comprises an area of 1,374 square feet or 0.03154 acres.

Damage Parcel 30 Block 15661 Part of Lot 23

Beginning at a point of intersection of the easterly line of the said McBride Street and the southerly line of tax lot 23 in Queens tax block 15661, said point being distant 80.83 feet northerly from the intersection of the said easterly line of McBride Street with the northerly line of the said Mott Avenue as measured along the said easterly line of McBride Street;

- 1. Running thence westwardly, through the bed of the said McBride Street and along the said southerly line of tax lot 23 in Queens tax block 15661, for 6.46 feet to a point on the westerly line of the said tax lot 23 in Queens tax block 15661;
- Thence northwardly, through the bed of the said McBride Street, forming an interior angle of 85°35'40" with the previous course and along the said westerly line of tax lot 23 in Queens tax block 15661, for 29.35 feet to a point on the northerly line of the said tax lot 23 in Queens tax block 15661;
- Thence eastwardly, through the bed of the said McBride Street, forming an interior angle of 94°24'20" with the previous course and along the said northerly line of tax lot 23 in Queens tax block 15661, for 6.61 feet to a point on the said easterly line of McBride Street;
- 4. Thence southwardly, along the said easterly line of McBride Street, forming an interior angle of

Beginning at a point of intersection of the easterly line of the said McBride Street and the southerly line of tax lot 27 in Queens tax block 15661, said point being distant 161.13 feet northerly from the intersection of the said easterly line of McBride Street with the northerly line of the said Mott Avenue as measured along the said easterly line of McBride Street;

1.

2.

3.

4.

- Running thence westwardly, through the bed of the said McBride Street and along the said southerly line of tax lot 27 in Queens tax block 15661, for 6.84 feet to a point on the westerly line of the said tax lot 27 in Queens tax block 15661;
 - Thence northwardly, through the bed of the said McBride Street, forming an interior angle of 85°56'49" with the previous course and along the said westerly line of tax lot 27 in Queens tax block 15661, for 24.80 feet to a point on the northerly line of the said tax lot 27 in Queens tax block 15661;
 - Thence eastwardly, through the bed of the said McBride Street, forming an interior angle of 93°52'31" with the previous course and along the said northerly line of tax lot 27 in Queens tax block 15661, for 7.04 feet to a point on the said easterly line of McBride Street;
- Thence southwardly, along the said easterly line of McBride Street, forming an interior angle of 85°40'34" with the previous course and across the said tax lot 27 in Queens tax block 15661, for 25.79 feet back to the point of beginning.

Damage Parcel 36 Block 15661 Part of Lot 41

Beginning at a point of intersection of the southerly line of the said Dix Avenue and the westerly line of tax lot 41 in Queens tax block 15661, said point being distant 77.82 feet easterly from the intersection of the said southerly line of Dix Avenue with the easterly line of the said McBride Street as measured along the said southerly line of Dix Avenue;

- Running thence northwardly, through the bed of the said Dix Avenue and along the said westerly line of tax lot 41 in Queens tax block 15661, for 7.95 feet to a point on the northerly line of the said tax lot 41 in Queens tax block 15661;
- Thence eastwardly, through the bed of the said Dix Avenue, forming an interior angle of 91°29'29" with the previous course and along the said northerly line of tax lot 41 in Queens tax block 15661, for 38.50 feet to an angle point;
 - Thence northeastwardly, through the beds of the said Dix Avenue and Chandler Street, forming an interior angle of 255°54'20" with the previous course and along the said northerly line of tax lot 41 in Queens tax block 15661, and through the beds of the said Chandler street and Dix Avenue, for 45.74 feet to an angle;

Thence southeastwardly, through the beds of the

1.

4.

said Chandler Street and Dix Avenue, forming an interior angle of 95°01'40" with the previous course and along the said northerly line of tax lot 41 in Queens tax block 15661, for 34.45 feet to the easterly line of the said tax lot 41 in Queens tax block 15661;

- 5. Thence southwardly, through the bed of the said Dix Avenue, forming an interior angle of 97°34'03" with the previous course, for 49.59 feet to a point on the said southerly line of Dix Avenue;
- 6. Thence westwardly, along the said southerly line of Dix Avenue, forming an interior angle of 89°37'32" with the previous course and across the said tax lot 41 in Queens tax block 15661, for 82.61 feet back to the point of beginning.

This damage parcel consists of part of tax lot 41 in Queens tax block 15661 as shown on the "tax map" of the City of New York, Borough of Queens, and comprises an area of 2,412 square feet or 0.05537 acres.

Damage Parcel 37 Block 15662 Part of Lot 1

Beginning at a point on the intersection of the easterly line of the said McBride Street and the northerly line of the said Dix Avenue;

- 1. Running thence northwardly, along the said easterly line of McBride Street and across tax lot 1 in Queens tax block 15662, for 15.08' feet to a point on the northerly line of the said tax lot 1 in Queens tax block 15662;
- 2. Thence westwardly, through the bed of the said McBride Street, forming an interior angle of 82°45'23" with the previous course and along the said northerly line of tax lot 1 in Queens tax block 15662, for 7.02 feet to a point on the westerly line of the said tax lot 1 in Queens tax block 15662;
- 3. Thence southwardly, through the beds of the said McBride Street and Dix Avenue, forming an interior angle of 97°15'41" with the previous course and along the said westerly line of tax lot 1 in Queens tax block 15662, for 19.41 feet to a point on the southerly line of the said tax lot 1 in Queens tax block 15662;
- 4. Thence eastwardly, through the beds of the said Dix Avenue and Chandler Street, forming an interior angle of 82°44'15" with the previous course and along the said southerly line of tax lot 1 in Queens tax block 15662, for 115.79 feet to a point on the easterly line of the said tax lot 1 in Queens tax block 15662;
- 5. Thence northwardly, through the bed of the said Dix Avenue, forming an interior angle of 90°00'00" with the previous course and along the said easterly line of tax lot 1 in Queens tax block 15662, for 0.76 feet to a point on the said northerly line of Dix Avenue prolongated easterly 5.00 feet;
- 6. Thence westwardly, along the said prolongated northerly line of Dix Avenue and the said northerly line of Dix Avenue, forming an interior angle of 91°52'07" with the previous course and across the said tax lot 1 in Queens tax block 15662, for 108.28 feet back to the point of beginning.

This damage parcel consists of part of tax lot 1 in Queens tax block 15662 as shown on the "tax map" of the City of New York, Borough of Queens, and comprises an area of 410 square feet or 0.00941 acres.

Damage Parcel 38 Block 15662 Part of Lot 2

Beginning at a point of intersection of the easterly line of the said McBride Street and the southerly line of tax lot 2 in Queens tax block 15662, said point being distant 15.08 feet northerly from the intersection of the said easterly line of McBride Street with the northerly line of the said Dix Avenue as measured along the said easterly line of McBride Street;

- 1. Running thence northwardly, along the said easterly line of McBride Street and across the said tax lot 2 in Queens tax block 15662, for 20.91 feet to a point on the northerly line of the said tax lot 2 in Queens tax block 15662;
- 2. Thence westwardly, through the bed of the said McBride Street, forming an interior angle of 82°45'13" with the previous course and along the

- Running thence northwardly, along the said easterly line of McBride Street and across the said tax lot 3 in Queens tax block 15662, for 30.24 feet to a point on the northerly line of the said tax lot 3 in Queens tax block 15662;
- 2. Thence westwardly, through the bed of the said McBride Street, forming an interior angle of 82°45'13" with the previous course and along the said northerly line of tax lot 3 in Queens tax block 15662, for 7.00 feet to a point on the westerly line of the said tax lot 3 in Queens tax block 15662;
- Thence southwardly, through the bed of the said McBride Street, forming an interior angle of 97°15'57" with the previous course and along the said westerly line of tax lot 3 in Queens tax block 15662, for 30.24 feet to a point on the said southerly line of tax lot 3 in Queens tax block 15662;
 - Thence eastwardly, through the bed of the said McBride Street, forming an interior angle of 82°44'09" with the previous course and along the said southerly line of tax lot 3 in Queens tax block 15662, for 7.01 feet back to the point of beginning;

This damage parcel consists of part of tax lot 3 in Queens tax block 15662 as shown on the "tax map" of the City of New York, Borough of Queens, and comprises an area of 210 square feet or 0.00482 acres.

Damage Parcel 40 Block 15662 Part of Lot 5

Beginning at a point of intersection of the easterly line of the said McBride Street and the southerly line of tax lot 5 in Queens tax block 15662, said point being distant 66.23 feet northerly from the intersection of the said easterly line of McBride Street with the northerly line of the said Dix Avenue as measured along the said easterly line of McBride Street;

- 1. Running thence northwardly, along the said easterly line of McBride Street and across the said tax lot 5 in Queens tax block 15662, for 30.24 feet to a point on the northerly line of the said tax lot 5 in Queens tax block 15662;
- 2. Thence westwardly, through the bed of the said McBride Street, forming an interior angle of 82°45'02" with the previous course and along the said northerly line of tax lot 5 in Queens tax block 15662, for 7.00 feet to a point on the westerly line of the said tax lot 5 in Queens tax block 15662;
- Thence southwardly, through the bed of the said McBride Street, forming an interior angle of 97°15'02" with the previous course and along the said westerly line of tax lot 5 in Queens tax block 15662, for 30.24 feet to a point on the said southerly line of tax lot 5 in Queens tax block 15662;
- Thence eastwardly, through the bed of the said McBride Street, forming an interior angle of 82°44'03" with the previous course and along the said southerly line of tax lot 5 in Queens tax block 15662, for 7.00 feet back to the point of beginning;

This damage parcel consists of part of tax lot 5 in Queens tax block 15662 as shown on the "tax map" of the City of New York, Borough of Queens, and comprises an area of 210 square feet or 0.00482 acres.

Damage Parcel 41 Block 15662 Part of Lot 6

Beginning at a point of intersection of the easterly line of the said McBride Street and the southerly line of tax lot 6 in Queens tax block 15662, said point being distant 96.47 feet northerly from the intersection of the said easterly line of McBride Street with the northerly line of the said Dix Avenue as measured along the said easterly line of McBride Street;

- 1. Running thence northwardly, along the said easterly line of McBride Street and across the said tax lot 6 in Queens tax block 15662, for 29.33 feet to a point an angle point;
- 2. Thence northwardly, along the said easterly line of McBride Street, forming an interior angle of 168°16'48" with the previous course and across tax lot 6 in Queens tax block 15662, for 11.07 feet to a point on the northerly line of the said tax lot 6 in Queens tax block 15662;
- 3. Thence westwardly, through the bed of the said McBride Street, forming an interior angle of

4.

5.

6.

said McBride Street and the southerly line of tax lot 8 in Queens tax block 15662, said point being distant 136.87 feet northerly from the intersection of the said easterly line of McBride Street with the northerly line of the said Dix Avenue as measured along the said easterly line of McBride Street;

- Running thence northwardly, along the said easterly line of McBride Street and across the said tax lot 8 in Queens tax block 15662, for 40.11 feet to a point on the northerly line of the said tax lot 8 in Queens tax block 15662;
 Thence westwardly, through the bed of the said
 - Thence westwardly, through the bed of the said McBride Street, forming an interior angle of 94°32'26" with the previous course and along the said northerly line of tax lot 8 in Queens tax block 15662, for 7.67 feet to a point on the westerly line of the said tax lot 8 in Queens tax block 15662;
 - Thence southwardly, through the bed of the said McBride Street, forming an interior angle of 85°32'25" with the previous course and along the said westerly line of tax lot 8 in Queens tax block 15662, for 40.10 feet to a point on the said southerly line of tax lot 8 in Queens tax block 15662; Thence eastwardly, through the bed of the said McBride Street, forming an interior angle of

3.

4.

3.

3.

4.

94°28'18" with the previous course and along the said southerly line of tax lot 8 in Queens tax block 15662, for 7.73 feet back to the point of beginning;

This damage parcel consists of part of tax lot 8 in Queens tax block 15662 as shown on the "tax map" of the City of New York, Borough of Queens, and comprises an area of 308 square feet or 0.00707 acres.

Damage Parcel 43 Block 15662 Part of Lot 10

Beginning at a point of intersection of the easterly line of the said McBride Street and the southerly line of tax lot 10 in Queens tax block 15662, said point being distant 176.98 feet northerly from the intersection of the said easterly line of McBride Street with the northerly line of the said Dix Avenue as measured along the said easterly line of McBride Street;

- 1. Running thence northwardly, along the said easterly line of McBride Street and across the said tax lot 10 in Queens tax block 15662, for 20.56 feet to a point on the northerly line of the said tax lot 10 in Queens tax block 15662;
- 2. Thence westwardly, through the bed of the said McBride Street, forming an interior angle of 94°32'22" with the previous course and along the said northerly line of tax lot 10 in Queens tax block 15662, for 7.64 feet to a point on the westerly line of the said tax lot 10 in Queens tax block 15662;
 - Thence southwardly, through the bed of the said McBride Street, forming an interior angle of 85°32'29" with the previous course and along the said westerly line of tax lot 10 in Queens tax block 15662, for 20.56 feet to a point on the said southerly line of tax lot 10 in Queens tax block 15662; Thence control the said of the said
- Thence eastwardly, through the bed of the said McBride Street, forming an interior angle of 94°27'35" with the previous course and along the said southerly line of tax lot 10 in Queens tax block 15662, for 7.67 feet back to the point of beginning;

This damage parcel consists of part of tax lot 10 in Queens tax block 15662 as shown on the "tax map" of the City of New York, Borough of Queens, and comprises an area of 157 square feet or 0.00360 acres.

Damage Parcel 44 Block 15662 Part of Lot 11

Beginning at a point of intersection of the easterly line of the said McBride Street and the southerly line of tax lot 11 in Queens tax block 15662, said point being distant 197.54 feet northerly from the intersection of the said easterly line of McBride Street with the northerly line of the said Dix Avenue as measured along the said easterly line of McBride Street;

- 1. Running thence northwardly, along the said easterly line of McBride Street and across the said tax lot 11 in Queens tax block 15662, for 19.56 feet to a point on the northerly line of the said tax lot 11 in Queens tax block 15662;
- 2. Thence westwardly, through the bed of the said

said northerly line of tax lot 2 in Queens tax block 15662, for 7.01 feet to a point on the westerly line of the said tax lot 2 in Queens tax block 15662;

- Thence southwardly, through the bed of the said McBride Street, forming an interior angle of 97°15'51" with the previous course and along the said westerly line of tax lot 2 in Queens tax block 15662, for 20.91 feet to a point on the said southerly line of tax lot 2 in Queens tax block 15662;
- Thence eastwardly, through the bed of the said McBride Street, forming an interior angle of 82°44'19" with the previous course and along the said southerly line of tax lot 2 in Queens tax block 15662, for 7.02 feet back to the point of beginning;

This damage parcel consists of part of tax lot 2 in Queens tax block 15662 as shown on the "tax map" of the City of New York, Borough of Queens, and comprises an area of 146 square feet or 0.00335 acres.

> Damage Parcel 39 Block 15662 Part of Lot 3

Beginning at a point of intersection of the easterly line of the said McBride Street and the southerly line of tax lot 3 in Queens tax block 15662, said point being distant 35.99 feet northerly from the intersection of the said easterly line of McBride Street with the northerly line of the said Dix Avenue as measured along the said easterly line of McBride Street;

94°33'10" with the previous course and along the said northerly line of tax lot 6 in Queens tax block 15662, for 7.73 feet to a point on the westerly line of the said tax lot 6 in Queens tax block 15662; Thence southwardly, through the bed of the said McBride Street, forming an interior angle of 85°13'42" with the previous course and along the said westerly line of tax lot 6 in Queens tax block 15662, for 14.80 feet to an angle point; Thence southwardly, through the bed of the said McBride Street, forming an interior angle of 191°39'25" with the previous course and along the said westerly line of tax lot 6 in Queens tax block 15662, for 25.59 feet to a point on the said southerly line of tax lot 6 in Queens tax block 15662; Thence eastwardly, through the bed of the said McBride Street, forming an interior angle of 82°43'58" with the previous course and along the said southerly line of tax lot 6 in Queens tax block 15662, for 7.00 feet back to the point of beginning;

This damage parcel consists of part of tax lot 6 in Queens tax block 15662 as shown on the "tax map" of the City of New York, Borough of Queens, and comprises an area of 290 square feet or 0.00666 acres.

> Damage Parcel 42 Block 15662 Part of Lot 8

Beginning at a point of intersection of the easterly line of the

McBride Street, forming an interior angle of $94^\circ 32' 24"$ with the previous course and along the said northerly line of tax lot 11 in Queens tax block 15662, for 7.61 feet to a point on the westerly line of the said tax lot 11 in Queens tax block 15662; Thence southwardly, through the bed of the said McBride Street, forming an interior angle of 85°32'28" with the previous course and along the said westerly line of tax lot 11 in Queens tax block 15662, for 19.56 feet to a point on the said southerly line of tax lot 11 in Queens tax block 15662; Thence eastwardly, through the bed of the said McBride Street, forming an interior angle of 94°27'31" with the previous course and along the said southerly line of tax lot 11 in Queens tax block 15662, for 7.64 feet back to the point of beginning;

This damage parcel consists of part of tax lot 10 in Queens tax block 15662 as shown on the "tax map" of the City of New York, Borough of Queens, and comprises an area of 149 square feet or 0.00342 acres.

Damage Parcel 45 Block 15662 Part of Lot 12

Beginning at a point of intersection of the easterly line of the said McBride Street and the southerly line of tax lot 12 in Queens tax block 15662, said point being distant 217.10 feet northerly from the intersection of the said easterly line of McBride Street with the northerly line of the said Dix

2.

3.

4.

- 1. Running thence northwardly, along the said easterly line of McBride Street and across the said tax lot 12 in Queens tax block 15662, for 40.11 feet to a point on the northerly line of the said tax lot 12 in Queens tax block 15662;
- Thence westwardly, through the bed of the said McBride Street, forming an interior angle of 94°31'44" with the previous course and along the said northerly line of tax lot 12 in Queens tax block 15662, for 7.56 feet to a point on the westerly line of the said tax lot 12 in Queens tax block 15662;
- Thence southwardly, through the bed of the said McBride Street, forming an interior angle of 85°33'08" with the previous course and along the said westerly line of tax lot 12 in Queens tax block 15662, for 40.10 feet to a point on the said southerly line of tax lot 12 in Queens tax block 15662;
- 4. Thence eastwardly, through the bed of the said McBride Street, forming an interior angle of 94°27'32" with the previous course and along the said southerly line of tax lot 12 in Queens tax block 15662, for 7.61 feet back to the point of beginning;

This damage parcel consists of part of tax lot 12 in Queens tax block 15662 as shown on the "tax map" of the City of New York, Borough of Queens, and comprises an area of 303 square feet or 0.00696 acres.

Damage Parcel 46 Block 15662 Part of Lot 14

Beginning at a point of intersection of the easterly line of the said McBride Street and the southerly line of tax lot 14 in Queens tax block 15662, said point being distant 257.21 feet northerly from the intersection of the said easterly line of McBride Street with the northerly line of the said Dix Avenue as measured along the said easterly line of McBride Street;

- 1. Running thence northwardly, along the said easterly line of McBride Street and across the said tax lot 14 in Queens tax block 15662, for 40.20 feet to a point on the northerly line of the said tax lot 14 in Queens tax block 15662;
- Thence westwardly, through the bed of the said McBride Street, forming an interior angle of 94°34'08" with the previous course and along the said northerly line of tax lot 14 in Queens tax block 15662, for 7.50 feet to a point on the westerly line of the said tax lot 14 in Queens tax block 15662;
- 3. Thence southwardly, through the bed of the said McBride Street, forming an interior angle of 85°30'44" with the previous course and along the said westerly line of tax lot 14 in Queens tax block 15662, for 40.20 feet to a point on the said southerly line of tax lot 14 in Queens tax block 15662;
- Thence eastwardly, through the bed of the said McBride Street, forming an interior angle of 94°26'52" with the previous course and along the said southerly line of tax lot 14 in Queens tax block 15662, for 7.56 feet back to the point of beginning;

This damage parcel consists of part of tax lot 14 in Queens tax block 15662 as shown on the "tax map" of the City of New York, Borough of Queens, and comprises an area of 302 square feet or 0.00693 acres.

Damage Parcel 47 Block 15662 Part of Lot 16

Beginning at a point of intersection of the easterly line of the said McBride Street and the southerly line of tax lot 16 in Queens tax block 15662, said point being distant 297.41 feet northerly from the intersection of the said easterly line of McBride Street with the northerly line of the said Dix Avenue as measured along the said easterly line of McBride Street;

- 1. Running thence northwardly, along the said easterly line of McBride Street and across the said tax lot 16 in Queens tax block 15662, for 40.01 feet to a point on the northerly line of the said tax lot 16 in Queens tax block 15662;
- 2. Thence westwardly, through the bed of the said McBride Street, forming an interior angle of 94°30'31" with the previous course and along the said northerly line of tax lot 16 in Queens tax block 15662, for 7.44 feet to a point on the westerly line of

tax lot 18 in Queens tax block 15662, for 40.11 feet to a point on the northerly line of the said tax lot 18 in Queens tax block 15662;

3.

4.

2.

4.

1.

4.

5.

6.

- Thence westwardly, through the bed of the said McBride Street, forming an interior angle of 94°29'57" with the previous course and along the said northerly line of tax lot 18 in Queens tax block 15662, for 7.39 feet to a point on the westerly line of the said tax lot 18 in Queens tax block 15662;
- Thence southwardly, through the bed of the said McBride Street, forming an interior angle of 85°34'55" with the previous course and along the said westerly line of tax lot 18 in Queens tax block 15662, for 40.10 feet to a point on the said southerly line of tax lot 18 in Queens tax block 15662;
- Thence eastwardly, through the bed of the said McBride Street, forming an interior angle of 94°25'39" with the previous course and along the said southerly line of tax lot 18 in Queens tax block 15662, for 7.44 feet back to the point of beginning;

This damage parcel consists of part of tax lot 18 in Queens tax block 15662 as shown on the "tax map" of the City of New York, Borough of Queens, and comprises an area of 296 square feet or 0.00680 acres.

Damage Parcel 49 Block 15662 Part of Lot 20

Beginning at a point of intersection of the easterly line of the said McBride Street and the southerly line of tax lot 20 in Queens tax block 15662, said point being distant 377.53 feet northerly from the intersection of the said easterly line of McBride Street with the northerly line of the said Dix Avenue as measured along the said easterly line of McBride Street;

- 1. Running thence northwardly, along the said easterly line of McBride Street and across the said tax lot 20 in Queens tax block 15662, for 40.11 feet to a point on the northerly line of the said tax lot 20 in Queens tax block 15662;
- 2. Thence westwardly, through the bed of the said McBride Street, forming an interior angle of 94°29'25" with the previous course and along the said northerly line of tax lot 20 in Queens tax block 15662, for 7.33 feet to a point on the westerly line of the said tax lot 20 in Queens tax block 15662;
- 3. Thence southwardly, through the bed of the said McBride Street, forming an interior angle of 85°35'27" with the previous course and along the said westerly line of tax lot 20 in Queens tax block 15662, for 40.10 feet to a point on the said southerly line of tax lot 20 in Queens tax block 15662;
- Thence eastwardly, through the bed of the said McBride Street, forming an interior angle of 94°25'05" with the previous course and along the said southerly line of tax lot 20 in Queens tax block 15662, for 7.39 feet back to the point of beginning;

This damage parcel consists of part of tax lot 20 in Queens tax block 15662 as shown on the "tax map" of the City of New York, Borough of Queens, and comprises an area of 294 square feet or 0.00675 acres.

Damage Parcel 50 Block 15662 Part of Lot 22

Beginning at a point of intersection of the easterly line of the said McBride Street and the southerly line of tax lot 22 in Queens tax block 15662, said point being distant 417.64 feet northerly from the intersection of the said easterly line of McBride Street with the northerly line of the said Dix Avenue as measured along the said easterly line of McBride Street;

- 1. Running thence northwardly, along the said easterly line of McBride Street and across the said tax lot 22 in Queens tax block 15662, for 29.42 feet to a point on the northerly line of the said tax lot 22 in Queens tax block 15662;
- Thence westwardly, through the bed of the said McBride Street, forming an interior angle of 94°29'36" with the previous course and along the said northerly line of tax lot 22 in Queens tax block 15662, for 7.29 feet to a point on the westerly line of the said tax lot 22 in Queens tax block 15662;
 Thence southwardly, through the bed of the said
- Thence southwardly, through the bed of the said McBride Street, forming an interior angle of 85°35'16" with the previous course and along the said westerly line of tax lot 22 in Queens tax block 15662, for 29.42 feet to a point on the said southerly line of tax lot 22 in Queens tax block 15662;
 Thence eastwardly, through the bed of the said McBride Street, forming an interior angle of 94°25'33" with the previous course and along the said southerly line of tax lot 22 in Queens tax block 15662, for 7.33 feet back to the point of beginning;

McBride Street, forming an interior angle of 94°28'18" with the previous course and along the said northerly line of tax lot 23 in Queens tax block 15662, for 7.26 feet to a point on the westerly line of the said tax lot 23 in Queens tax block 15662; Thence southwardly, through the bed of the said McBride Street, forming an interior angle of 85°36'33" with the previous course and along the said westerly line of tax lot 23 in Queens tax block 15662, for 21.37 feet to a point on the said southerly line of tax lot 23 in Queens tax block 15662; Thence eastwardly, through the bed of the said McBride Street, forming an interior angle of 94°25'44" with the previous course and along the said southerly line of tax lot 23 in Queens tax block 15662, for 7.29 feet back to the point of beginning;

This damage parcel consists of part of tax lot 23 in Queens tax block 15662 as shown on the "tax map" of the City of New York, Borough of Queens, and comprises an area of 155 square feet or 0.00356 acres.

Damage Parcel 52 Block 15662 Part of Lot 25

Beginning at a point of intersection of the easterly line of the said McBride Street and the southerly line of tax lot 25 in Queens tax block 15662, said point being distant 468.44 feet northerly from the intersection of the said easterly line of McBride Street with the northerly line of the said Dix Avenue as measured along the said easterly line of McBride Street;

- 1. Running thence northwardly, along the said easterly line of McBride Street and across the said tax lot 25 in Queens tax block 15662, for 29.42 feet to a point on the northerly line of the said tax lot 25 in Queens tax block 15662;
 - Thence westwardly, through the bed of the said McBride Street, forming an interior angle of 94°28'31" with the previous course and along the said northerly line of tax lot 25 in Queens tax block 15662, for 7.22 feet to a point on the westerly line of the said tax lot 25 in Queens tax block 15662;
- Thence southwardly, through the bed of the said McBride Street, forming an interior angle of 85°36'20" with the previous course and along the said westerly line of tax lot 25 in Queens tax block 15662, for 29.42 feet to a point on the said southerly line of tax lot 25 in Queens tax block 15662;
 - Thence eastwardly, through the bed of the said McBride Street, forming an interior angle of 94°23'27" with the previous course and along the said southerly line of tax lot 25 in Queens tax block 15662, for 7.26 feet back to the point of beginning;

This damage parcel consists of part of tax lot 25 in Queens tax block 15662 as shown on the "tax map" of the City of New York, Borough of Queens, and comprises an area of 212 square feet or 0.00487 acres.

Damage Parcel 53 Block 15662 Part of Lot 27

Beginning at a point on the intersection of the southerly line of the said Nameoke Avenue and the easterly line of the said McBride Street;

- Running thence eastwardly, along the said southerly line of Nameoke Avenue, for 40.31 feet to a point on the easterly line of tax lot 27 in Queens tax block 15662;
- Thence northwardly, through the bed of the said Nameoke Avenue, forming an interior angle of 90°35'49" with the previous course and along the said easterly line of tax lot 27 in Queens tax block 15662, for 7.47 feet to a point on the northerly line of the said tax lot 27 in Queens tax block 15662;
 Thence westwardly, through the bed of the said
 - Nameoke Avenue, forming an interior angle of 90°00'00" with the previous course and along the said northerly line of tax lot 27 in Queens tax block 15662, for 48.00 feet to a point on the westerly line of the said tax lot 27 in Queens tax block 15662; Thence southwardly, through the beds of the said
 - Thence southwardly, through the beds of the said McBride Street and Nameoke Avenue, forming an interior angle of 85°36'20" with the previous course and along the said westerly line of tax lot 27 in Queens tax block 15662, for 100.29 feet to a point on the southerly line of the said tax lot 27 in

- the said tax lot 16 in Queens tax block 15662;
- Thence southwardly, through the bed of the said McBride Street, forming an interior angle of 85°34'21" with the previous course and along the said westerly line of tax lot 16 in Queens tax block 15662, for 40.00 feet to a point on the said southerly line of tax lot 16 in Queens tax block 15662;
- 4. Thence eastwardly, through the bed of the said McBride Street, forming an interior angle of 94°29'16" with the previous course and along the said southerly line of tax lot 16 in Queens tax block 15662, for 7.50 feet back to the point of beginning;

This damage parcel consists of part of tax lot 16 in Queens tax block 15662 as shown on the "tax map" of the City of New York, Borough of Queens, and comprises an area of 298 square feet or 0.00684 acres.

Damage Parcel 48 Block 15662 Part of Lot 18

Beginning at a point of intersection of the easterly line of the said McBride Street and the southerly line of tax lot 18 in Queens tax block 15662, said point being distant 337.42 feet northerly from the intersection of the said easterly line of McBride Street with the northerly line of the said Dix Avenue as measured along the said easterly line of McBride Street;

1. Running thence northwardly, along the said easterly line of McBride Street and across the said This damage parcel consists of part of tax lot 22 in Queens tax block 15662 as shown on the "tax map" of the City of New York, Borough of Queens, and comprises an area of 215 square feet or 0.00494 acres.

Damage Parcel 51 Block 15662 Part of Lot 23

Beginning at a point of intersection of the easterly line of the said McBride Street and the southerly line of tax lot 23 in Queens tax block 15662, said point being distant 447.06 feet northerly from the intersection of the said easterly line of McBride Street with the northerly line of the said Dix Avenue as measured along the said easterly line of McBride Street; 1 Running thence northwardly, along the said

- Running thence northwardly, along the said easterly line of McBride Street and across the said tax lot 23 in Queens tax block 15662, for 21.38 feet to a point on the northerly line of the said tax lot 23 in Queens tax block 15662;
- Thence westwardly, through the bed of the said

2.

Queens tax block 15662;

- Thence eastwardly, through the bed of the said McBride Street, forming an interior angle of 94°23'40" with the previous course and along the said southerly line of tax lot 27 in Queens tax block 15662, for 7.22 feet to a point on the said easterly line of McBride Street;
- Thence northwardly, along the said easterly line of McBride Street, forming an interior angle of 85°31'29" with the previous course and across the said tax lot 27 in Queens tax block 15662, for 92.39 feet back to the point of beginning.

This damage parcel consists of part of tax lot 27 in Queens tax block 15662 as shown on the "tax map" of the City of New York, Borough of Queens, and comprises an area of 1,026 square feet or 0.02355 acres.

Damage Parcel 54 Block 15662 Part of Lot 28

Beginning at a point of intersection of the southerly line of the said Nameoke Avenue and the westerly line of tax lot 28 in Queens tax block 15662, said point being distant 40.1 feet easterly from the intersection of the said southerly line of Nameoke Avenue with the easterly line of the said McBride Street as measured along the said southerly line of Nameoke Avenue;

1. Running thence eastwardly, along the said southerly line of Nameoke Avenue and across the

3.

2.

- 2. Thence northwardly, through the bed of the said Nameoke Avenue, forming an interior angle of $90^{\circ}35'49"$ with the previous course and along the said easterly line of tax lot 28 in Queens tax block 15662, for 7.05 feet to a point on the northerly line of the said tax lot 28 in Queens tax block 15662;
- 3. Thence westwardly, through the bed of the said Nameoke Avenue, forming an interior angle of 90°00'00" with the previous course and along the said northerly line of tax lot 28 in Queens tax block 15662, for 40.00 feet to a point on the said westerly line of tax lot 28 in Queens tax block 15662;
- Thence southwardly, through the bed of the said 4. Nameoke Avenue, forming an interior angle of 90°00'00" with the previous course and along the said westerly line of tax lot 28 in Queens tax block 15662, for 7.47 feet back to the point of beginning;

This damage parcel consists of part of tax lot 28 in Queens tax block 15662 as shown on the "tax map" of the City of New York, Borough of Queens, and comprises an area of 290 square feet or 0.00666 acres.

Damage Parcel 55 Block 15662 Part of Lot 30

Beginning at a point of intersection of the southerly line of the said Nameoke Avenue and the westerly line of tax lot 30 in Queens tax block 15662, said point being distant 80.31 feet easterly from the intersection of the said southerly line of Nameoke Avenue with the easterly line of the said McBride Street as measured along the said southerly line of Nameoke Avenue;

- Running thence eastwardly, along the said 1. southerly line of Nameoke Avenue and the easterly prolongation of Nameoke Avenue and across the said tax lot 30 in Queens tax block 15662, for 48.29 feet to a point on the easterly line of the said tax lot 30 in Queens tax block 15662;
- Thence northwardly, through the bed of the said 2Nameoke Avenue, forming an interior angle of 90°35'49" with the previous course and along the said easterly line of tax lot 30 in Queens tax block 15662, for 6.55 feet to a point on the northerly line of the said tax lot 30 in Queens tax block 15662;
- 3. Thence westwardly, through the bed of the said Nameoke Avenue, forming an interior angle of 90°00'00" with the previous course and along the said northerly line of tax lot 30 in Queens tax block 15662, for 48.29 feet to a point on the said westerly line of tax lot 30 in Queens tax block 15662;
- 4. Thence southwardly, through the bed of the said Nameoke Avenue, forming an interior angle of 90°00'00" with the previous course and along the said westerly line of tax lot 30 in Queens tax block 15662, for 7.05 feet back to the point of beginning;

This damage parcel consists of part of tax lot 30 in Queens tax block 15662 as shown on the "tax map" of the City of New York, Borough of Queens, and comprises an area of 328 square feet or 0.00753 acres.

Damage Parcel 56 Block 15663 Part of Lot 1

Beginning at a point on the intersection of the westerly line of the said McBride Street and the northerly line of the said Mott Avenue (60 feet wide);

- Running thence southwardly, along the southerly 1. prolongation of the westerly line of the said McBride Street and through the bed of the said Mott Avenue and across the tax lot 1 in Queens tax block 15663, for 5.62 feet to a point on the southerly line of tax lot 1 in Queens tax block 15663;
- 2. Thence eastwardly, through the bed of the said Mott Avenue, forming an interior angle of 84°23'58" with the previous course and along the said southerly line of tax lot 1 in Queens tax block 15663, for 7.18 feet to a point on the easterly line of the said tax lot 1 in Queens tax block 15663;
- Thence northwardly, through the beds of the said 3. Mott Avenue and McBride Street, forming an interior angle of 95°37'03" with the previous course and along the said easterly line of tax lot 1 in Queens tax block 15663, for 92.44 feet to a poir

Thence eastwardly, through the bed of the said McBride Street, forming an interior angle of 94°24'18" with the previous course and along the said southerly line of tax lot 72 in Queens tax block 15663, for 7.06 feet to a point on the easterly line of the said tax lot 72 in Queens tax block 15663;

3.

4.

1.

4.

4.

1.

2.

- 3. Thence northwardly, through the bed of the said McBride Street, forming an interior angle of 85°35'45" with the previous course and along the said easterly line of tax lot 72 in Queens tax block 15663, for 100.28 feet to a point on the northerly $% \left({{{\left[{{{\left[{{{\left[{{\left[{{\left[{{{\left[{{{\left[{{{\left[{{{\left[{{{\left[{{{\left[{{{\left[{{{\left[{{{}}}}} \right]}}} \right.$ line of the said tax lot 72 in Queens tax block 15663;
- 4. Thence westwardly, through the bed of the said Nameoke Avenue, forming an interior angle of 94°24'43" with the previous course and along the said northerly line of tax lot 72 in Queens tax block 15663, for 7.07 feet back to the point of beginning.

This damage parcel consists of part of tax lot 72 in Queens tax block 15663 as shown on the "tax map" of the City of New York, Borough of Queens, and comprises an area of 706 square feet or 0.01621 acres.

Damage Parcel 58 Block 15663 Part of Lot 74

Beginning at a point of intersection of the westerly line of the said McBride Street and the northerly line of tax lot 74 in Queens tax block 15663, said point being distant 100.28 feet southerly from the intersection of the said westerly line of McBride Street with the southerly line of the said Nameoke Avenue as measured along the said westerly line of McBride Street:

- Running thence southwardly, along the said 1. westerly line of McBride Street and across the said tax lot 74 in Queens tax block 15663, for 37.24 feet to a point on the southerly line of tax lot 74 in Queens tax block 15663;
- Thence eastwardly, through the bed of the said 2. McBride Street, forming an interior angle of $94^{\circ}45^{\prime}30^{\prime\prime}$ with the previous course and along the said southerly line of tax lot 74 in Queens tax block 15663, for 7.07 feet to a point on the easterly line of the said tax lot 74 in Queens tax block 15663;
- 3. Thence northwardly, through the bed of the said McBride Street, forming an interior angle of 85°14'33" with the previous course and along the said easterly line of tax lot 74 in Queens tax block 15663, for 37.28 feet to a point on the said northerly line of tax lot 74 in Queens tax block 15663;
- Thence westwardly, through the bed of the said 4. McBride Street, forming an interior angle of $94^\circ\!24'\!15"$ with the previous course and along the said northerly line of tax lot 74 in Queens tax block 15663, for 7.06 feet back to the point of beginning.

This damage parcel consists of part of tax lot 74 in Queens tax block 15663 as shown on the "tax map" of the City of New York, Borough of Queens, and comprises an area of 262 square feet or 0.00601 acres.

Damage Parcel 59 Block 15663 Part of Lot 76

Beginning at a point of intersection of the westerly line of the said McBride Street and the southerly line of tax lot 76 in Queens tax block 15663, said point being distant 137.52 feet northerly from the intersection of the said westerly line of McBride Street with the southerly line of the said Nameoke Avenue as measured along the said westerly line of McBride Street;

- Running thence southwardly, along the said 1. westerly line of McBride Street and across the said tax lot 76 in Queens tax block 15663, for 35.34 feet to a point on the southerly line of tax lot 76 in Queens tax block 15663;
- Thence eastwardly, through the bed of the said 2. McBride Street, forming an interior angle of 94°17'45" with the previous course and along the said southerly line of tax lot 76 in Queens tax block 15663, for 7.06 feet to a point on the easterly line of the said tax lot 76 in Queens tax block 15663;
- 3. Thence northwardly, through the bed of the said McBride Street, forming an interior angle of 85°42'18" with the previous course and along the said easterly line of tax lot 76 in Queens tax block 15663, for 35.28 feet to a point on the said northerly line of tax lot 76 in Queens tax block 15663; 4. Thence westwardly, through the bed of the said McBride Street, forming an interior angle of $94^{\circ}45'27"$ with the previous course and along the said northerly line of tax lot 76 in Queens tax block 15663, for 7.07 feet back to the point of beginning.

FRIDAY, AUGUST 3, 2012

95°24'18" with the previous course and along the said southerly line of tax lot 78 in Queens tax block 15663, for 7.07 feet to a point on the easterly line of the said tax lot 78 in Queens tax block 15663; Thence northwardly, through the bed of the said McBride Street, forming an interior angle of 84°35'44" with the previous course and along the said easterly line of tax lot 78 in Queens tax block 15663, for 39.28 feet to a point on the said northerly line of tax lot 78 in Queens tax block 15663; Thence westwardly, through the bed of the said McBride Street, forming an interior angle of 94°17'42" with the previous course and along the said northerly line of tax lot 78 in Queens tax block 15663, for 7.06 feet back to the point of beginning.

This damage parcel consists of part of tax lot 78 in Queens tax block 15663 as shown on the "tax map" of the City of New York, Borough of Queens, and comprises an area of 276 square feet or 0.00634 acres.

> Damage Parcel 61 Block 15663 Part of Lot 80

Beginning at a point of intersection of the westerly line of the said McBride Street and the northerly line of tax lot 80 in Queens tax block 15663, said point being distant 212.00 feet southerly from the intersection of the said westerly line of McBride Street with the southerly line of the said Nameoke Avenue as measured along the said westerly line of McBride Street;

- Running thence southwardly, along the said westerly line of McBride Street and across the said tax lot 80 in Queens tax block 15663, for 37.24 feet to a point on the southerly line of tax lot 80 in Queens tax block 15663;
- 2.Thence eastwardly, through the bed of the said McBride Street, forming an interior angle of 95°42'14" with the previous course and along the said southerly line of tax lot 80 in Queens tax block 15663, for 7.08 feet to a point on the easterly line of the said tax lot 80 in Queens tax block 15663; 3.
 - Thence northwardly, through the bed of the said McBride Street, forming an interior angle of 84°17'49" with the previous course and along the said easterly line of tax lot 80 in Queens tax block 15663, for 37.28 feet to a point on the said northerly line of tax lot 80 in Queens tax block 15663;
 - Thence westwardly, through the bed of the said McBride Street, forming an interior angle of 95°24'16" with the previous course and along the said northerly line of tax lot 80 in Queens tax block 15663, for 7.07 feet back to the point of beginning.

This damage parcel consists of part of tax lot 80 in Queens tax block 15663 as shown on the "tax map" of the City of New York, Borough of Queens, and comprises an area of 262 square feet or 0.00601 acres.

Damage Parcel 62 Block 15663 Part of Lot 82

Beginning at a point of intersection of the westerly line of the said McBride Street and the northerly line of tax lot 82 in Queens tax block 15663, said point being distant 249.24 feet southerly from the intersection of the said westerly line of McBride Street with the southerly line of the said Nameoke Avenue as measured along the said westerly line of McBride Street; 1.

- Running thence southwardly, along the said westerly line of McBride Street and across the said tax lot 82 in Queens tax block 15663, for 37.24 feet to a point on the southerly line of tax lot 82 in Queens tax block 15663;
- Thence eastwardly, through the bed of the said 2. McBride Street, forming an interior angle of 95°42'14" with the previous course and along the said southerly line of tax lot 82 in Queens tax block 15663, for 7.08 feet to a point on the easterly line of the said tax lot 82 in Queens tax block 15663; Thence northwardly, through the bed of the said 3. McBride Street, forming an interior angle of
 - 84°00'49" with the previous course and along the said easterly line of tax lot 82 in Queens tax block 15663, for 37.28 feet to a point on the said northerly line of tax lot 82 in Queens tax block 15663; Thence westwardly, through the bed of the said
 - McBride Street, forming an interior angle of

- the northerly line of said tax lot 1 in Queens tax block 15663:
- Thence westwardly, through the bed of the said 4. McBride Street, forming an interior angle of 84°22'10" with the previous course and along the said northerly line of tax lot 1 in Queens tax block 15663, for 7.20 feet to a point on the said westerly line of McBride Street;
- 5. Thence southwardly, along the said westerly line of the McBride Street, forming an interior angle of 95°36'48" with the previous course and across the said tax lot 1 in Queens tax block 15663, for 86.82 feet back to the point of beginning.

This damage parcel consists of part of tax lot 1 in Queens tax block 15663 as shown on the "tax map" of the City of New York, Borough of Queens, and comprises an area of 661 square feet or 0.01517 acres.

Damage Parcel 57 Block 15663 Part of Lot 72

Beginning at a point on the intersection of the westerly line of the said McBride Street and the southerly line of the said Nameoke Avenue;

Running thence southwardly, along the said 1. westerly line of McBride Street and across the tax lot 72 in Queens tax block 15663, for 100.28 feet to a point on the southerly line of tax lot 72 in Queens tax block 15663;

This damage parcel consists of part of tax lot 76 in Queens tax block 15663 as shown on the "tax map" of the City of New York, Borough of Queens, and comprises an area of 249 square feet or 0.00572 acres.

Damage Parcel 60 Block 15663 Part of Lot 78

Beginning at a point of intersection of the westerly line of the said McBride Street and the northerly line of tax lot 78 in Queens tax block 15663, said point being distant 172.86 feet southerly from the intersection of the said westerly line of McBride Street with the southerly line of the said Nameoke Avenue as measured along the said westerly line of McBride Street;

1.

2.

- Running thence southwardly, along the said westerly line of McBride Street and across the said tax lot 78 in Queens tax block 15663, for 39.14 feet to a point on the southerly line of tax lot 78 in Queens tax block 15663;
- Thence eastwardly, through the bed of the said McBride Street, forming an interior angle of

95°42'11" with the previous course and along the said northerly line of tax lot 82 in Queens tax block 15663, for 7.08 feet back to the point of beginning.

This damage parcel consists of part of tax lot 82 in Queens tax block 15663 as shown on the "tax map" of the City of New York, Borough of Queens, and comprises an area of 262 square feet or 0.00601 acres.

Damage Parcel 63 Block 15663 Part of Lot 84

Beginning at a point of intersection of the westerly line of the said McBride Street and the southerly line of tax lot 84 in Queens tax block 15663, said point being distant 286.48 feet northerly from the intersection of the said westerly line of McBride Street with the southerly line of the said Nameoke Avenue as measured along the said westerly line of McBride Street;

Running thence southwardly, along the said westerly line of McBride Street and across the said tax lot 84 in Queens tax block 15663, for 37.25 feet to a point on the southerly line of tax lot 87 in Queens tax block 15663;

Thence eastwardly, through the bed of the said McBride Street, forming an interior angle of 96°15'26" with the previous course and along the said southerly line of tax lot 84 in Queens tax block 15663, for 7.08 feet to a point on the easterly line of the said tax lot 84 in Queens tax block 15663;

- Thence northwardly, through the bed of the said McBride Street, forming an interior angle of 83°44'37" with the previous course and along the said easterly line of tax lot 84 in Queens tax block 15663, for 37.28 feet to a point on the said northerly line of tax lot 84 in Queens tax block 15663;
- 4. Thence westwardly, through the bed of the said McBride Street, forming an interior angle of 95°59'11" with the previous course and along the said northerly line of tax lot 84 in Queens tax block 15663, for 7.08 feet back to the point of beginning.

This damage parcel consists of part of tax lot 84 in Queens tax block 15663 as shown on the "tax map" of the City of New York, Borough of Queens, and comprises an area of 262 square feet or 0.00601 acres.

Damage Parcel 64 Block 15663 Part of Lot 86

Beginning at a point of intersection of the westerly line of the said McBride Street and the southerly line of tax lot 86 in Queens tax block 15663, said point being distant 323.73 feet northerly from the intersection of the said westerly line of McBride Street with the southerly line of the said Nameoke Avenue as measured along the said westerly line of McBride Street;

- 1. Running thence southwardly, along the said westerly line of McBride Street and across the said tax lot 86 in Queens tax block 15663, for 37.25 feet to a point on the southerly line of tax lot 86 in Queens tax block 15663;
- 2. Thence eastwardly, through the bed of the said McBride Street, forming an interior angle of 96°30'50" with the previous course and along the said southerly line of tax lot 86 in Queens tax block 15663, for 7.09 feet to a point on the easterly line of the said tax lot 86 in Queens tax block 15663;
- 3. Thence northwardly, through the bed of the said McBride Street, forming an interior angle of 83°29'13" with the previous course and along the said easterly line of tax lot 86 in Queens tax block 15663, for 37.28 feet to a point on the said northerly line of tax lot 86 in Queens tax block 15663;
- 4. Thence westwardly, through the bed of the said McBride Street, forming an interior angle of 96°15'23" with the previous course and along the said northerly line of tax lot 86 in Queens tax block 15663, for 7.08 feet back to the point of beginning.

This damage parcel consists of part of tax lot 86 in Queens tax block 15663 as shown on the "tax map" of the City of New York, Borough of Queens, and comprises an area of 262 square feet or 0.00601 acres.

Damage Parcel 65 Block 15663 Part of Lot 88

Beginning at a point of intersection of the westerly line of the said McBride Street and the southerly line of tax lot 88 in Queens tax block 15663, said point being distant 360.98 feet northerly from the intersection of the said westerly line of McBride Street with the southerly line of the said Nameoke Avenue as measured along the said westerly line of McBride Street;

- 1. Running thence southwardly, along the said westerly line of McBride Street and across the said tax lot 88 in Queens tax block 15663, for 37.25 feet to a point on the southerly line of tax lot 88 in Queens tax block 15663;
- 2. Thence eastwardly, through the bed of the said McBride Street, forming an interior angle of 96°45'31" with the previous course and along the said southerly line of tax lot 88 in Queens tax block 15663, for 7.09 feet to a point on the easterly line of the said tax lot 88 in Queens tax block 15663;
- Thence northwardly, through the bed of the said McBride Street, forming an interior angle of 83°00'49" with the previous course and along the said easterly line of tax lot 90 in Queens tax block 15663, for 37.28 feet to a point on the said northerly line of tax lot 90 in Queens tax block 15663;
- 4. Thence westwardly, through the bed of the said McBride Street, forming an interior angle of 96°45'28" with the previous course and along the said northerly line of tax lot 90 in Queens tax block 15663, for 7.09 feet back to the point of beginning.

This damage parcel consists of part of tax lot 90 in Queens tax block 15663 as shown on the "tax map" of the City of New

line of tax lot 90 in Queens tax block 15663;
4. Thence westwardly, through the bed of the said McBride Street, forming an interior angle of 96°30'47" with the previous course and along the said northerly line of tax lot 90 in Queens tax block 15663, for 7.09 feet back to the point of beginning.

This damage parcel consists of part of tax lot 90 in Queens tax block 15663 as shown on the "tax map" of the City of New York, Borough of Queens, and comprises an area of 262 square feet or 0.00601 acres.

Damage Parcel 67 Block 15663 Part of Lot 92

Beginning at a point of intersection of the westerly line of the said McBride Street and the northerly line of tax lot 92 in Queens tax block 15663, said point being distant 435.46 feet southerly from the intersection of the said westerly line of McBride Street with the southerly line of the said Nameoke Avenue as measured along the said westerly line of McBride Street;

- 1. Running thence southwardly, along the said westerly line of McBride Street and across the said tax lot 92 in Queens tax block 15663, for 25.68 feet to a point an angle point;
- 2. Thence southwardly, along the said westerly line of McBride Street, forming an interior angle of 191°43'12" with the previous course and across tax lot 92 in Queens tax block 15663, for 26.13 feet to a point on the southerly line of the said tax lot 91 in Queens tax block 15663;
- 3. Thence eastwardly, through the bed of the said McBride Street, forming an interior angle of 85°24'53" with the previous course and along the said southerly line of tax lot 92 in Queens tax block 15663, for 7.32 feet to a point on easterly line of the said tax lot 92 in Queens tax block 15663;
- 4. Thence northwardly, through the bed of the said McBride Street, forming an interior angle of 94°36'09" with the previous course and along the said easterly line of tax lot 92 in Queens tax block 15663, for 25.01 feet to an angle point;
- Thence northwardly, through the bed of the said McBride Street, forming an interior angle of 168°15'50" with the previous course and along the said easterly line of tax lot 92 in Queens tax block 15663, for 26.82 feet to a point on the said northerly line of tax lot 92 in Queens tax block 15663;
- Thence westwardly, through the bed of the said McBride Street, forming an interior angle of 96°59'11" with the previous course and along the said northerly line of tax lot 92 in Queens tax block 15663, for 7.09 feet back to the point of beginning;

This damage parcel consists of part of tax lot 92 in Queens tax block 15663 as shown on the "tax map" of the City of New York, Borough of Queens, and comprises an area of 371 square feet or 0.00852 acres.

Damage Parcel 68 Block 15663 Part of Lot 95

Beginning at a point of intersection of the westerly line of the said McBride Street and the northerly line of tax lot 95 in Queens tax block 15663, said point being distant 487.27 feet southerly from the intersection of the said westerly line of McBride Street with the southerly line of the said Nameoke Avenue as measured along the said westerly line of McBride Street;

- 1. Running thence southwardly, along the said westerly line of McBride Street and across the said tax lot 95 in Queens tax block 15663, for 50.16 feet to a point on the southerly line of tax lot 95 in Queens tax block 15663;
- Thence eastwardly, through the bed of the said McBride Street, forming an interior angle of 85°25'14" with the previous course and along the said southerly line of tax lot 95 in Queens tax block 15663, for 7.30 feet to a point on the easterly line of the said tax lot 95 in Queens tax block 15663;
 Thence northwardly, through the bed of the said McBride Street, forming an interior angle of 94°35'47" with the previous course and along the said easterly line of tax lot 95 in Queens tax block 15663, for 50.16 feet to a point on the said northerly line of tax lot 95 in Queens tax block 15663;
- 4. Thence westwardly, through the bed of the said

Thence northwardly, through the bed of the said McBride Street, forming an interior angle of 94°35'25" with the previous course and along the said easterly line of tax lot 98 in Queens tax block 15663, for 50.16 feet to a point on the said northerly line of tax lot 98 in Queens tax block 15663; Thence westwardly, through the bed of the said McBride Street, forming an interior angle of 85°24'13" with the previous course and along the said northerly line of tax lot 98 in Queens tax block

3.

4.

This damage parcel consists of part of tax lot 98 in Queens tax block 15663 as shown on the "tax map" of the City of New York, Borough of Queens, and comprises an area of 365 square feet or 0.00838 acres.

15663, for 7.30 feet back to the point of beginning.

Damage Parcel 70 Block 15663 Part of Lot 101

Beginning at a point of intersection of the westerly line of the said McBride Street and the northerly line of tax lot 101 in Queens tax block 15663, said point being distant 587.59 feet southerly from the intersection of the said westerly line of McBride Street with the southerly line of the said Nameoke Avenue as measured along the said westerly line of McBride Street; 1. Running thence southwardly, along the said

- Running thence southwardly, along the said westerly line of McBride Street and across the said tax lot 101 in Queens tax block 15663, for 50.16 feet to a point on the southerly line of tax lot 101 in Queens tax block 15663;
- 2. Thence eastwardly, through the bed of the said McBride Street, forming an interior angle of 85°25'58" with the previous course and along the said southerly line of tax 101 in Queens tax block 15663, for 7.27 feet to a point on the easterly line of
- the said tax 101 in Queens tax block 15663;
 Thence northwardly, through the bed of the said McBride Street, forming an interior angle of 94°35′03" with the previous course and along the said easterly line of tax 101 in Queens tax block 15663, for 50.16 feet to a point on the said northerly line of tax 101 in Queens tax block 15663;
- 4. Thence westwardly, through the bed of the said McBride Street, forming an interior angle of 85°24'35" with the previous course and along the said northerly line of tax 101 in Queens tax block 15663, for 7.29 feet back to the point of beginning.

This damage parcel consists of part of tax 101 in Queens tax block 15663 as shown on the "tax map" of the City of New York, Borough of Queens, and comprises an area of 364 square feet or 0.00836 acres.

Damage Parcel 71 Block 15663 Part of Lot 104

Beginning at a point of intersection of the westerly line of the said McBride Street and the northerly line of tax lot 104 in Queens tax block 15663, said point being distant 637.75 feet southerly from the intersection of the said westerly line of McBride Street with the southerly line of the said Nameoke Avenue as measured along the said westerly line of McBride Street;

- 1. Running thence southwardly, along the said westerly line of McBride Street and across the said tax lot 104 in Queens tax block 15663, for 22.34 feet to a point on the southerly line of tax lot 104 in Queens tax block 15663;
- Thence eastwardly, through the bed of the said McBride Street, forming an interior angle of 86°20'29" with the previous course and along the said southerly line of tax 104 in Queens tax block 15663, for 7.26 feet to a point on the easterly line of the said tax 104 in Queens tax block 15663;
 Thence northwardly, through the bed of the said
 - Thence northwardly, through the bed of the said McBride Street, forming an interior angle of 93°40'32" with the previous course and along the said easterly line of tax 104 in Queens tax block 15663, for 22.46 feet to a point on the said northerly line of tax 104 in Queens tax block 15663; Thence westwardly, through the bed of the said McBride Street, forming an interior angle of 85°24'57" with the previous course and along the
- said northerly line of tax 104 in Queens tax block 15663, for 7.27 feet back to the point of beginning. This damage parcel consists of part of tax 104 in Queens tax

tax block 15663 as shown on the "tax map" of the City of New York, Borough of Queens, and comprises an area of 262 square feet or 0.00601 acres.

Damage Parcel 66 Block 15663 Part of Lot 90

Beginning at a point of intersection of the westerly line of the said McBride Street and the northerly line of tax lot 90 in Queens tax block 15663, said point being distant 398.23 feet southerly from the intersection of the said westerly line of McBride Street with the southerly line of the said Nameoke Avenue as measured along the said westerly line of McBride Street;

- 1. Running thence southwardly, along the said westerly line of McBride Street and across the said tax lot 90 in Queens tax block 15663, for 37.23 feet to a point on the southerly line of tax lot 90 in Queens tax block 15663;
- Thence eastwardly, through the bed of the said McBride Street, forming an interior angle of 96°59'14" with the previous course and along the said southerly line of tax lot 90 in Queens tax block 15663, for 7.09 feet to a point on the easterly line of the said tax lot 90 in Queens tax block 15663;
 Thence northwardly, through the bed of the said
 - Thence northwardly, through the bed of the said McBride Street, forming an interior angle of 83°14'32" with the previous course and along the said easterly line of tax lot 90 in Queens tax block 15663, for 37.26 feet to a point on the said northerly

McBride Street, forming an interior angle of 85°23'51" with the previous course and along the said northerly line of tax lot 95 in Queens tax block 15663, for 7.32 feet back to the point of beginning.

This damage parcel consists of part of tax lot 95 in Queens tax block 15663 as shown on the "tax map" of the City of New York, Borough of Queens, and comprises an area of 365 square feet or 0.00838 acres.

Damage Parcel 69 Block 15663 Part of Lot 98

Beginning at a point of intersection of the westerly line of the said McBride Street and the northerly line of tax lot 98 in Queens tax block 15663, said point being distant 537.43 feet southerly from the intersection of the said westerly line of McBride Street with the southerly line of the said Nameoke Avenue as measured along the said westerly line of McBride Street;

1. Running thence southwardly, along the said westerly line of McBride Street and across the said tax lot 98 in Queens tax block 15663, for 50.16 feet to a point on the southerly line of tax lot 98 in Queens tax block 15663;

2.

Thence eastwardly, through the bed of the said McBride Street, forming an interior angle of 85°25'36" with the previous course and along the said southerly line of tax lot 98 in Queens tax block 15663, for 7.29 feet to a point on the easterly line of the said tax lot 98 in Queens tax block 15663; block 15663 as shown on the "tax map" of the City of New York, Borough of Queens, and comprises an area of 162 square feet or 0.00372 acres.

4.

3.

Damage Parcel 72 Block 15663 Part of Lot 105

Beginning at a point of intersection of the westerly line of the said McBride Street and the northerly line of tax lot 105 in Queens tax block 15663, said point being distant 660.09 feet southerly from the intersection of the said westerly line of McBride Street with the southerly line of the said Nameoke Avenue as measured along the said westerly line of McBride Street;

- Running thence southwardly, along the said westerly line of McBride Street and across the said tax lot 105 in Queens tax block 15663, for 27.53 feet to a point on the southerly line of tax lot 105 in Queens tax block 15663;
 Thence eastwardly, through the bed of the said
 - Thence eastwardly, through the bed of the said McBride Street, forming an interior angle of 85°17'44" with the previous course and along the said southerly line of tax 105 in Queens tax block 15663, for 7.26 feet to a point on the easterly line of the said tax 105 in Queens tax block 15663; Thence northwardly, through the bed of the said McBride Street, forming an interior angle of 94°43'18" with the previous course and along the said easterly line of tax 105 in Queens tax block 15663, for 27.40 feet to a point on the said northerly

line of tax 105 in Queens tax block 15663; Thence westwardly, through the bed of the said 4. McBride Street, forming an interior angle of 86°19'28" with the previous course and along the said northerly line of tax 105 in Queens tax block 15663, for 7.26 feet back to the point of beginning.

This damage parcel consists of part of tax 105 in Queens tax block 15663 as shown on the "tax map" of the City of New York, Borough of Queens, and comprises an area of 199 square feet or 0.00457 acres.

Damage Parcel 73 Block 15663 Part of Lot 107

Beginning at a point of intersection of the westerly line of the said McBride Street and the northerly line of tax lot 107 in Queens tax block 15663, said point being distant 687.62 feet southerly from the intersection of the said westerly line of McBride Street with the southerly line of the said Nameoke Avenue as measured along the said westerly line of McBride Street;

- Running thence southwardly, along the said 1. westerly line of McBride Street and across the said tax lot 107 in Queens tax block 15663, for 21.77 feet to a point on the southerly line of tax lot 107 in Queens tax block 15663;
- 2. Thence eastwardly, through the bed of the said McBride Street, forming an interior angle of 85°17'44" with the previous course and along the said southerly line of tax 107 in Queens tax block 15663, for 7.25 feet to a point on the easterly line of the said tax 107 in Queens tax block 15663;
- Thence northwardly, through the bed of the said 3. McBride Street, forming an interior angle of 94°43'18" with the previous course and along the said easterly line of tax 107 in Queens tax block 15663, for 21.77 feet to a point on the said northerly line of tax 107 in Queens tax block 15663;
- Thence westwardly, through the bed of the said 4. McBride Street, forming an interior angle of 85°16'42" with the previous course and along the said northerly line of tax 107 in Queens tax block 15663, for 7.26 feet back to the point of beginning.

This damage parcel consists of part of tax 107 in Queens tax block 15663 as shown on the "tax map" of the City of New York, Borough of Queens, and comprises an area of 157 square feet or 0.00360 acres.

Damage Parcel 74 Block 15663 Part of Lot 108

Beginning at a point of intersection of the westerly line of the said McBride Street and the northerly line of tax lot 108 in Queens tax block 15663, said point being distant 709.39 feet southerly from the intersection of the said westerly line of McBride Street with the southerly line of the said Nameoke Avenue as measured along the said westerly line of McBride Street:

- Running thence southwardly, along the said 1. westerly line of McBride Street and across the said tax lot 108 in Queens tax block 15663, for 22.12 feet to a point on the southerly line of tax lot 108 in Queens tax block 15663;
- 2. Thence eastwardly, through the bed of the said McBride Street, forming an interior angle of $85^{\circ}34^{\prime}38^{\prime\prime}$ with the previous course and along the said southerly line of tax 108 in Queens tax block 15663, for 7.24 feet to a point on the easterly line of the said tax 108 in Queens tax block 15663;
- 3. Thence northwardly, through the bed of the said McBride Street, forming an interior angle of 94°26'23" with the previous course and along the said easterly line of tax 108 in Queens tax block 15663, for 22.16 feet to a point on the said northerly line of tax 108 in Queens tax block 15663;
- 4. Thence westwardly, through the bed of the said McBride Street, forming an interior angle of 85°16'42" with the previous course and along the said northerly line of tax 108 in Queens tax block 15663, for 7.25 feet back to the point of beginning.

This damage parcel consists of part of tax 108 in Queens tax block 15663 as shown on the "tax map" of the City of New York, Borough of Queens, and comprises an area of 160 square feet or 0.00367 acres.

Damage Parcel 75

This damage parcel consists of part of tax 110 in Queens tax block 15663 as shown on the "tax map" of the City of New York, Borough of Queens, and comprises an area of 184 square feet or 0.00422 acres.

Damage Parcel 76 Block 15663 Part of Lot 111

Beginning at a point of intersection of the westerly line of the said McBride Street and the northerly line of tax lot 111 in Queens tax block 15663, said point being distant 757.00 feet southerly from the intersection of the said westerly line of McBride Street with the southerly line of the said Nameoke Avenue as measured along the said westerly line of McBride Street;

- Running thence southwardly, along the said 1. westerly line of McBride Street and across the said tax lot 111 in Queens tax block 15663, for 16.21 feet to a point on the southerly line of tax lot 111 in Queens tax block 15663;
- 2. Thence eastwardly, through the bed of the said McBride Street, forming an interior angle of $85^{\circ}23'11$ " with the previous course and along the said southerly line of tax 111 in Queens tax block 15663, for 7.23 feet to a point on the easterly line of the said tax 111 in Queens tax block 15663;
- 3. Thence northwardly, through the bed of the said McBride Street, forming an interior angle of $94^{\circ}37'50"$ with the previous course and along the said easterly line of tax 111 in Queens tax block 15663, for 16.22 feet to a point on the said northerly line of tax 111 in Queens tax block 15663;
- Thence westwardly, through the bed of the said 4. McBride Street, forming an interior angle of 85°18'47" with the previous course and along the said northerly line of tax 111 in Queens tax block 15663, for 7.24 feet back to the point of beginning.

This damage parcel consists of part of tax 111 in Queens tax block 15663 as shown on the "tax map" of the City of New York, Borough of Queens, and comprises an area of 117 square feet or 0.00269 acres.

Damage Parcel 77 Block 15663 Part of Lot 112

Beginning at a point of intersection of the westerly line of the said McBride Street and the northerly line of tax lot 112 in Queens tax block 15663, said point being distant 781.78 feet southerly from the intersection of the said westerly line of McBride Street with the southerly line of the said Nameoke Avenue as measured along the said westerly line of McBride Street;

Running thence southwardly, along the said 1. westerly line of McBride Street and across the said tax lot 112 in Queens tax block 15663, for 28.09 feet to a point on the southerly line of tax lot 112 in Queens tax block 15663;

2. Thence eastwardly, through the bed of the said McBride Street, forming an interior angle of 85°16'17" with the previous course and along the said southerly line of tax 112 in Queens tax block 15663, for 7.22 feet to a point on the easterly line of the said tax 112 in Queens tax block 15663;

- Thence northwardly, through the bed of the said 3. McBride Street, forming an interior angle of 94°44'44" with the previous course and along the said easterly line of tax 112 in Queens tax block 15663, for 28.09 feet to a point on the said northerly line of tax 112 in Queens tax block 15663;
- Thence westwardly, through the bed of the said 4. McBride Street, forming an interior angle of 85°15'26" with the previous course and along the said northerly line of tax 112 in Queens tax block 15663, for 7.23 feet back to the point of beginning.

This damage parcel consists of part of tax 112 in Queens tax block 15663 as shown on the "tax map" of the City of New York, Borough of Queens, and comprises an area of 202 square feet or 0.00464 acres.

Damage Parcel 78 Block 15663 Part of Lot 114

Beginning at a point of intersection of the westerly line of the said McBride Street and the northerly line of tax lot 114 in Queens tax block 15663, said point being distant 809.87 feet southerly from the intersection of the said westerly line of McBride Street with the southerly line of the said Nameoke Avenue as measured along the said westerly line of McBride Street;

Damage Parcel 79 Block 15663 Part of Lot 115

Beginning at a point of intersection of the westerly line of the said McBride Street and the northerly line of tax lot 115 in Queens tax block 15663, said point being distant 837.96 feet southerly from the intersection of the said westerly line of McBride Street with the southerly line of the said Nameoke Avenue as measured along the said westerly line of McBride Street;

1.

3.

- Running thence southwardly, along the said westerly line of McBride Street and across the said tax lot 115 in Queens tax block 15663, for 64.49 feet to a point on the southerly line of tax lot 115 in Queens tax block 15663;
- Thence eastwardly, through the bed of the said 2. McBride Street, forming an interior angle of 84°23'12" with the previous course and along the said southerly line of tax 115 in Queens tax block 15663, for 7.20 feet to a point on the easterly line of the said tax 115 in Queens tax block 15663; Thence northwardly, through the bed of the said 3.
 - McBride Street, forming an interior angle of 95°37'50" with the previous course and along the said easterly line of tax 115 in Queens tax block 15663, for 64.38 feet to a point on the said northerly line of tax 115 in Queens tax block 15663;
- 4. Thence westwardly, through the bed of the said McBride Street, forming an interior angle of $85^{\circ}15^{\prime}11^{\prime\prime}$ with the previous course and along the said northerly line of tax 115 in Queens tax block 15663, for 7.21 feet back to the point of beginning.

This damage parcel consists of part of tax 115 in Queens tax block 15663 as shown on the "tax map" of the City of New York, Borough of Queens, and comprises an area of 463 square feet or 0.01063 acres.

Damage Parcel 80 Block 15663 Part of Lot 211

Beginning at a point of intersection of the westerly line of the said McBride Street and the northerly line of tax lot 211 in Queens tax block 15663, said point being distant 773.21 feet southerly from the intersection of the said westerly line of McBride Street with the southerly line of the said Nameoke Avenue as measured along the said westerly line of McBride Street:

- Running thence southwardly, along the said 1. westerly line of McBride Street and across the said tax lot 211 in Queens tax block 15663, for 8.57 feet to a point on the southerly line of tax lot 211 in Queens tax block 15663;
- 2. Thence eastwardly, through the bed of the said McBride Street, forming an interior angle of 85°16'27" with the previous course and along the said southerly line of tax 211 in Queens tax block 15663, for 7.23 feet to a point on the easterly line of the said tax 211 in Queens tax block 15663;
- Thence northwardly, through the bed of the said McBride Street, forming an interior angle of 94°44'34" with the previous course and along the said easterly line of tax 211 in Queens tax block 15663, for 8.56 feet to a point on the said northerly line of tax 211 in Queens tax block 15663; 4. Thence westwardly, through the bed of the said
 - McBride Street, forming an interior angle of 85°22'10" with the previous course and along the said northerly line of tax 211 in Queens tax block 15663, for 7.23 feet back to the point of beginning.

This damage parcel consists of part of tax 211 in Queens tax block 15663 as shown on the "tax map" of the City of New York, Borough of Queens, and comprises an area of 62 square feet or 0.00142 acres.

The areas to be acquired are portions of the beds of Chandler Street, Nameoke Avenue, Dix Avenue and McBride Street on Final Section No.232 and on Damage and Acquisition Map No. 5857, dated December 17, 2007.

The properties affected by this proceeding are located in Chandler Street, Nameoke Avenue, Dix Avenue, and McBride Street, and Queens Tax Blocks 15652, 15654, 15660, 15662, and 15663 as shown on the Tax Map of the City of New York for the Borough and County of Queens as said Tax Map existed on May 25, 2006 for Tax Block 15660, on October 16, 2007 for tax Blocks 15662 and 15663 on November 01, 2007 for Tax Blocks 15652 and 15654.

The above described property shall be acquired subject to the encroachments, if any, of certain improvements standing or maintained partly upon the above described parcels and partly upon the lands and premises adjoining the same, as shown on the Damage and Acquisition Map for this proceeding, dated December 17, 2007, so long as such encroachments shall stand.

Bloo ek 19663 Part of Lot

Beginning at a point of intersection of the westerly line of the said McBride Street and the northerly line of tax lot 110 in Queens tax block 15663, said point being distant 731.51 feet southerly from the intersection of the said westerly line of McBride Street with the southerly line of the said Nameoke Avenue as measured along the said westerly line of McBride Street;

- Running thence southwardly, along the said 1. westerly line of McBride Street and across the said tax lot 110 in Queens tax block 15663, for 25.49 feet to a point on the southerly line of tax lot 110 in Queens tax block 15663;
- Thence eastwardly, through the bed of the said 2McBride Street, forming an interior angle of 85°19'48" with the previous course and along the said southerly line of tax 110 in Queens tax block 15663, for 7.24 feet to a point on the easterly line of the said tax 110 in Queens tax block 15663;
- 3. Thence northwardly, through the bed of the said McBride Street, forming an interior angle of 94°41'13" with the previous course and along the said easterly line of tax 110 in Queens tax block 15663, for 25.46 feet to a point on the said northerly line of tax 110 in Queens tax block 15663;
- Thence westwardly, through the bed of the said 4. McBride Street, forming an interior angle of 85°33'37" with the previous course and along the said northerly line of tax 110 in Queens tax block 15663, for 7.24 feet back to the point of beginning.

Running thence southwardly, along the said 1. westerly line of McBride Street and across the said tax lot 114 in Queens tax block 15663, for 28.09 feet to a point on the southerly line of tax lot 114 in Queens tax block 15663;

2.

3.

4.

- Thence eastwardly, through the bed of the said McBride Street, forming an interior angle of 85°16'12" with the previous course and along the said southerly line of tax 114 in Queens tax block 15663, for 7.21 feet to a point on the easterly line of the said tax 114 in Queens tax block 15663;
- Thence northwardly, through the bed of the said McBride Street, forming an interior angle of 94°44'49" with the previous course and along the said easterly line of tax 114 in Queens tax block 15663, for 28.09 feet to a point on the said northerly line of tax 114 in Queens tax block 15663: Thence westwardly, through the bed of the said McBride Street, forming an interior angle of 85°15'16" with the previous course and along the

said northerly line of tax 114 in Queens tax block 15663, for 7.22 feet back to the point of beginning.

This damage parcel consists of part of tax 114 in Queens tax block 15663 as shown on the "tax map" of the City of New York, Borough of Queens, and comprises an area of 202 square feet or 0.00464 acres.

Surveys, maps or plans of the property to be acquired are on file in the office of the Corporation Counsel of the City of New York, 100 Church Street, New York, New York 10007.

PLEASE TAKE FURTHER NOTICE THAT, pursuant to EDPL § 402(B)(4), any party seeking to oppose the acquisition must interpose a verified answer, which must contain specific denial of each material allegation of the petition controverted by the opponent, or any statement of new matter deemed by the opponent to be a defense to the proceeding. Pursuant to CPLR 403, said answer must be served upon the office of the Corporation Counsel at least seven (7) days before the date that the petition is noticed to be heard.

July 6, 2012, New York, New York Dated: MICHAEL A. CARDOZO Corporation Counsel of the City of New York 100 Church Street, Rm 5-224 New York, New York 10007 Tel. (212) 788-1299

SEE MAPS ON BACK PAGES

jy30-a10

PROPERTY DISPOSITION

CITYWIDE ADMINISTRATIVE SERVICES

OFFICE OF CITYWIDE PURCHASING NOTICE

Beginning in August, The Department of Citywide Administrative Services, Office of Citywide Purchasing, will be selling surplus assets on the internet. Visit To begin bidding, simply click on "Register" on the home page. There are no fees to register. Offerings may include but are not limited to: office supplies/equipment, furniture, building supplies, machine tools, HVAC/plumbing/electrical equipment, lab equipment, marine equipment, and more. Public access to computer workstations and assistance with placing bids is available at the following locations:

- DCAS Central Storehouse, 66-26 Metropolitan Avenue, Middle Village, NY 11379 DCAS, Office of Citywide Purchasing, 1 Centre Street,
- 18th Floor, New York, NY 10007. jy24-d1

POLICE

OWNERS ARE WANTED BY THE PROPERTY CLERK DIVISION OF THE NEW YORK CITY POLICE DEPARTMENT.

The following listed property is in the custody, of the Property Clerk Division without claimants.

Recovered, lost, abandoned property, property obtained from prisoners, emotionally disturbed, intoxicated and deceased persons; and property obtained from persons incapable of caring for themselves.

Motor vehicles, boats, bicycles, business machines, cameras, calculating machines, electrical and optical property, furniture, furs, handbags, hardware, jewelry, photographic equipment, radios, robes, sound systems, surgical and musical instruments, tools, wearing apparel, communications equipment, computers, and other miscellaneous articles.

INQUIRIES

Inquiries relating to such property should be made in the Borough concerned, at the following office of the Property Clerk.

FOR MOTOR VEHICLES

- (All Boroughs):
- College Auto Pound, 129-01 31 Avenue, College Point, NY 11354, (718) 445-0100
- Gowanus Auto Pound, 29th Street and 2nd Avenue, Brooklyn, NY 11212, (718) 832-3852
- Erie Basin Auto Pound, 700 Columbia Street, Brooklyn, NY 11231, (718) 246-2029

FOR ALL OTHER PROPERTY

- Manhattan 1 Police Plaza, New York, NY 10038, (212) 374-4925.
- Brooklyn 84th Precinct, 301 Gold Street,

- Brooklyn 84th Precinct, 301 Gold Street, Brooklyn, NY 11201, (718) 875-6675. Bronx Property Clerk 215 East 161 Street, Bronx, NY 10451, (718) 590-2806. Queens Property Clerk 47-07 Pearson Place, Long Island City, NY 11101, (718) 433-2678. Staten Island Property Clerk 1 Edgewater Plaza, Staten Island, NY 10301, (718) 876-8484.

j1-d31

PROCUREMENT

"Compete To Win" More Contracts! in" - the Tha Сотрете то NYC Department of Small Business Services offers a new set of FREE services to help create more opportunities for minority and women-owned businesses to compete, connect and grow their business with the City. With NYC Construction Loan, Technical Assistance, NYC Construction Mentorship, Bond Readiness, and NYC Teaming services, the City will be able to help even more small businesses than before.

Youth and Family Justice is soliciting applications from organizations interested in operating non-secure detention group homes in New York City. This is an open-ended solicitation; applications will be accepted on a rolling basis until 2:00 P.M. on 5/31/13.

Use the following address unless otherwise specified in notice, to secure, examine or submit bid/proposal documents, vendor pre-qualification and other forms; specifications/ blueprints; other information; and for opening and reading of bids at date and time specified above. Administration for Children's Services, 150 William Street, 9th Floor, New York, NY 10038. Patricia Chabla (212) 341-3505; Fax: (212) 341-3625; patricia.chabla@dfa.state.ny.usj1-n14

CHIEF MEDICAL EXAMINER

AWARDS

Services (Other Than Human Services)

DEVELOPMENT, ENHANCEMENT AND MAINTENANCE FOR DATABASE – Renewal PIN# 81613ME0005 - AMT: \$500,000.00 - TO: ICRA Sapphire Inc., 101 Merrit Blvd., Trumbull, CT 06611.

🖝 a3

CITY UNIVERSITY

■ SOLICITATIONS

Services (Other Than Human Services)

AUTODESK SOFTWARE - Competitive Sealed Bids -PIN# 000000069 - DUE 08-23-12 AT 2:00 P.M. -Queensborough Community College (QCC) intends on purchasing the following three (3) items:

- 1. Autodesk Building Design Suite 2013 Perpetual License -1 site, 125 Licenses
- 2. Autodesk Annual Subscription, one year: 9/12/12 thru 9/11/13
- 3. Annual Premium Support.

Any purchase resulting from this advertisement shall be subject to N.Y. State Appendix A and the terms and conditions of a CUNY Purchase Order or a CUNY Agreement.

Use the following address unless otherwise specified in notice, to secure, examine or submit bid/proposal documents, vendor pre-qualification and other forms; specifications/ blueprints; other information; and for opening and reading of bids at date and time specified above. Queensborough Community College, 222-05 56th Avenue, Room A-406, Bayside, N.Y. 11364. MacArthur Marshall / Jeffrey M. Connors (718) 631-6202/281-5025; Fax: (718) 281-5152, mmarshall@qcc.cuny.edu and/or jconnors@qcc.cuny.edu

CITYWIDE ADMINISTRATIVE SERVICES

OFFICE OF CITYWIDE PURCHASING ■ SOLICITATIONS

Services (Other Than Human Services) PUBLIC SURPLUS ONLINE AUCTION - Other -PIN# 856000 - DUE 07-30-14

Use the following address unless otherwise specified in notice, to secure, examine or submit bid/proposal documents, vendor pre-qualification and other forms; specifications/ blueprints; other information; and for opening and reading of bids at date and time specified above Department of Citywide Administrative Services, 66-26 Metropolitan Avenue, Queens Village, NY 11379. Donald Lepore (718) 417-2152; Fax: (212) 313-3135;

dlepore@dcas.nyc.gov

jv25-j10

🖝 a3

🖝 a3

MUNICIPAL SUPPLY SERVICES AWARDS

Goods

PIPE AND FITTINGS, CAST IRON – Competitive Sealed Bids – PIN# 8571200279 – AMT: \$128,940.00 – TO: Puck Productions, LLC, 215-03 Jamaica Avenue, Queens Village, NY 11428. 🖝 a3

DESIGN & CONSTRUCTION

AWARDS

Construction / Construction Services

SE-796, REI SERVICES FOR SANITARY AND STORM SEWERS IN RICHMOND VALLEY ROAD, BETWEEN ARTHUR KILL ROAD AND WEINER STREET, STATEN ISLAND – Competitive Sealed Proposals – Judgment required in evaluating proposals -PIN# 8502011SE0046P – AMT: \$3,733,153.60 – TO: HAKS Engineering, Architects, and Land Surveyors, P.C., 40 Wall Street, 11th Floor, New York, NY 10005.

🖝 a3

CONTRACT

SOLICITATIONS

Construction / Construction Services

RECONSTRUCTION AND REPLACEMENT OF BROKEN WATER MAINS ON AN EMERGENCY BASIS - CITYWIDE – Competitive Sealed Bids – PIN# 85012B0109 – DUE 08-28-12 AT 11:00 A.M. – PROJECT NO.: GE351/DDC PIN: 8502012WM0008C.

Experience Requirements. Apprenticeship participation

Experience Requirements. Apprenticeship participation requirements apply to this contract. Vendor Source ID#: 80971. • CLEANING, TELEVISION INSPECTION AND DIGITAL AUDIO-VISUAL RECORDING OF SEWERS – Competitive Sealed Bids – PIN# 85012B0104 – DUE 08-28-12 AT 11:00 A.M. - PROJECT NO. SETVDDC12/DDC PIN: 8502012SE0023C. At unknown locations in the City Sewer System on an as needed basis

locations in the City Sewer System on an as needed basis, Citywide. Experience Requirements. Vendor Source ID#: 80975.

Bid documents are available at: http://www.nyc.gov/buildnyc.

Use the following address unless otherwise specified in notice, to secure, examine or submit bid/proposal documents, vendor pre-qualification and other forms; specifications/ blueprints; other information; and for opening and reading of bids at date and time specified above. Bid Document Deposit - \$35.00 per set. Company check or money order only. No cash accepted. Late bids will not be accepted. Department of Design and Construction, 30-30 Thomson Avenue, 1st Floor, Long Island City, NY

11101. Ben Perrone (718) 391-2200; Fax: (718) 391-2615.

EMPLOYEES RETIREMENT SYSTEM

SOLICITATIONS

Services (Other Than Human Services)

PRINTING AND DISTRIBUTION OF ANNUAL **DISCLOSURE STATEMENT** – Request for Proposals PIN# 0090727201201 – DUE 08-31-12 AT 5:00 P.M. – NYCERS is required by law to provide its members with an Annual Disclosure Statement (ADS) containing membership information. In addition to providing a calendar-year accounting of contributions and other relevant payroll deductions, the ADS includes personal data, loan information, service totals (if updated), and beneficiary information.

The ADS is printed by a selected vendor in a secure facility and then mailed to approximately 190,000 active NYCERS members in March/April of each year. A PDF version of the ADS is also made available to registered NYCERS members through their secure online account. In addition, PDF versions of approximately 12,000 statements for which NYCERS has invalid addresses are produced and transferred to NYCERS

This will be a 3-year contract subject to satisfactory performance in the first year. Vendors must provide separate costs for reach of the 3 years with their proposal.

Please review the timeline on page 6 of the RFP for important dates.

The contract will be awarded to the responsible Bidder whose proposal is determined to be the most advantageous to the New York City Employees' Retirement System, taking into consideration the price and such other factors or criteria which are set forth in this RFP.

Use the following address unless otherwise specified in notice, to secure, examine or submit bid/proposal documents, vendor pre-qualification and other forms; specifications blueprints; other information; and for opening and reading of bids at date and time specified above. Employees Retirement System, 335 Adams Street, Suite 2300, Brooklyn, NY 11201. Regina Kahney (347) 643-3476; bidresponse@nycers.nyc.gov; Sari Goldmeer Rella.

• Win More Contracts at nyc.gov/competetowin

"The City of New York is committed to achieving excellence in the design and construction of its capital program, and building on the tradition of innovation in architecture and engineering that has contributed to the City's prestige as a global destination. The contracting opportunities for construction/construction services and construction-related services that appear in the individual agency listings below reflect that commitment to excellence."

ADMINISTRATION FOR CHILDREN'S SERVICES

SOLICITATIONS

Human / Client Services

NON-SECURE DETENTION GROUP HOMES -

Negotiated Acquisition – Judgment required in evaluating proposals - PIN# 06811N0004 – DUE 05-31-13 AT 2:00 P.M. - The Administration for Children's Services, Division of

SAIC ELECTRONIC DOSIMETERS - BRAND $\label{eq:specific result} \textbf{SPECIFIC RE-AD} - \textbf{Competitive Sealed Bids}$ PIN# 8571200474 - AMT: \$130,000.00 - TO: MJW Technical Services, Inc., 243 Root Street, Suite 100, Olean, NY 14760.

VENDOR LISTS

Goods

EQUIPMENT FOR DEPARTMENT OF SANITATION -In accordance with PPB Rules, Section 2.05(c)(3), an acceptable brands list will be established for the following equipment for the Department of Sanitation:

A. Collection Truck Bodies B. Collection Truck Cab Chassis C. Major Component Parts (Engine, Transmission, etc.)

Applications for consideration of equipment products for inclusion on the acceptable brands list are available from: Mr. Edward Andersen, Procurement Analyst, Department of Citywide Administrative Services, Office of Citywide Procurement, 1 Centre Street, 18th Floor, New York, NY 10007. (212) 669-8509. j5-d31

ENVIRONMENTAL PROTECTION

WASTEWATER TREATMENT

SOLICITATIONS

Goods & Services

SUPPLYING THICKENING AND POST THICKENING CATIONIC POLYMER FOR NEWTOWN CREEK AND NORTH RIVER CENTRIFUGES – Competitive Sealed Bids – PIN# 826131329NCR – DUE 08-29-12 AT 11:30 A.M. - 1329-NC-NR: Document Fee 80.00. For technical questions please call the project manager Avinash Pawar (718) 595-6811.

Use the following address unless otherwise specified in notice, to secure, examine or submit bid/proposal documents, vendor pre-qualification and other forms; specifications/ blueprints; other information; and for opening and reading of bids at date and time specified above.

Department of Environmental Protection, 59-17 Junction Boulevard, 17th Floor, Flushing, New York 11373. Greg Hall (718) 595-3236; ghall@dep.nyc.gov

🖝 a3

Services (Other Than Human Services)

REMOVAL, TRANSPORTATION AND DISPOSAL OF RESIDUALS, VARIOUS WWTP'S, CITYWIDE – Competitive Sealed Bids – PIN# 826121304RDT – DUE 08-30-12 AT 11:30 A.M. – PROJECT NO. 1304-RDT.

Document Fee: \$100.00. There will be a pre-bid conference on 8/23/12 at 10:00 A.M. at the Wards Island WWTP, Marine Building, Ground Floor, 7 Wards Island, N.Y. Project Manager, Philippe Vielot, (212) 860-9330. Places be advised

Please be advised. The City may elect to award one or two separate contracts. The award(s) shall be based on the total low bid price for either option as detailed below: a) Option 1: One contract award - One Bid Sheet ("Bid Sheet 1-A") which covers the entire NYC scope of work. b) Option 2: Two contract awards -Two Bid Sheets based on the North ("Bid Sheet 2-A") and South ("Bid Sheet 2-B") regions scope of work. If the low bid for Option 1 is lower than the total of the two lowest bids submitted for Option 2, one contract shall be awarded. If the total of the two bids for Option 2 are lower than the low bid submitted for Option 1, two contracts shall be awarded. Please be advised that bidders are not required to submit all three bid sheets. Bidders may elect to submit Bid Sheet 1-A, 2-A and/or 2-B. However, single bidders for the North or South Regions are reminded that it there are no bids submitted for both the North and the South regions, the low bid award will be based on Option 1. Each bid sheet must be submitted in separate envelopes and the envelopes must be clearly marked as follows:

"Contract 1304-RTD: North Region;" "Contract 1304-RTD: South Region", or "Contract 1304-RTD; Entire City" Bidder Name.

Use the following address unless otherwise specified in notice, to secure, examine or submit bid/proposal documents, vendor pre-qualification and other forms; specifications/ blueprints; other information; and for opening and reading of bids at date and time specified above.

Department of Environmental Protection, 59-17 Junction Blvd., 17th Floor, Flushing, New York 11373. Greg Hall (718) 595-3236; gregh@dep.nyc.gov

🖝 a3

HEALTH AND HOSPITALS CORPORATION

The New York City Health and Hospitals Corporation is regularly soliciting bids for supplies and equipment at its Central Purchasing Offices, 346 Broadway, New York City, Room 516, for its Hospitals and Diagnostic and Treatment Centers. All interested parties are welcome to review the bids that are posted in Room 516 weekdays between 9:00 a.m. and 4:30 p.m. For information regarding bids and the bidding process, please call (212) 442-4018.

j1-d31

SOLICITATIONS

Goods & Services

HEALTH EDUCATION BROCHURES – Request for Proposals – PIN# 100912R089 – DUE 08-29-12 AT 4:00 P.M.

Use the following address unless otherwise specified in notice, to secure, examine or submit bid/proposal documents, vendor pre-qualification and other forms; specifications/ blueprints; other information; and for opening and reading of bids at date and time specified above. MetroPlus Health Plan, 160 Water Street, 3rd Floor, New York, NY 10038. Kathleen Nolan (212) 908-8730; Fax: (212) 908-8620; nolank@nychhc.org

🖝 a3

Services (Other Than Human Services)

REINSURANCE FOR NON-MEDICAID LINES OF BUSINESS – Negotiated Acquisition – Judgment required in evaluating proposals - PIN# 100912N011 – DUE 08-15-12 AT 4:00 P.M.

Use the following address unless otherwise specified in notice, to secure, examine or submit bid/proposal documents, vendor pre-qualification and other forms; specifications/ blueprints; other information; and for opening and reading of bids at date and time specified above. MetroPlus Health Plan, 160 Water Street, 3rd Floor New York, NY 10038. Kathleen Nolan (212) 908-8730; Fax: (212) 908-8620; nolank@nychhc.org

🖝 a3

HEALTH AND MENTAL HYGIENE

INTENT TO AWARD

Services (Other Than Human Services)

MAINTENANCE SERVICES ON SU99 SPUTUM INDUCTION UNITS – Sole Source – Available only from a single source - PIN# 13TB019801R0X00 – DUE 08-06-12 AT 5:00 P.M. – The NYC DOHMH intends to enter a Sole Source contract with WestPrime Systems, Inc. to provide maintenance and parts for the SU99 Sputum Induction Units located in the TB clinics throughout NYC. The term of this contract will be from January 11, 2013 to January 10, 2016. Any vendor that believes it can also provide these services for such procurement in the future, is invited to submit an expression of interest which must be received no later than August 6, 2012 at 5:00 P.M. March 6, 2007 at 2:00 P.M. at 125 Worth Street, 2nd Floor Auditorium, New York, N.Y. Any questions regarding this RFP must be sent in writing in advance to Contracting Officer at the above address or e-mailed to the above address. All proposals must be hand delivered at the Agency Chief Contracting Officer, Gotham Center, CN#30A, 42-09 28th Street, 17th Floor, Queens, NY 11101-4132, no later than September 18, 2012.

As a minimum qualification requirement for (1) the serious and persistent mentally ill populations, the proposer must be incorporated as a not-for-profit organization, and (2) for the young adult populations, the proposer must document site control and identify the source of the capital funding and being used to construct or renovate the building.

Use the following address unless otherwise specified in notice, to secure, examine or submit bid/proposal documents, vendor pre-qualification and other forms; specifications/ blueprints; other information; and for opening and reading of bids at date and time specified above. Health and Mental Hygiene, ACCO, Gotham Center, CN#30A, 42-09 28th Street, 17th Floor, Queens, NY 11101-4132. Huguette Beauport (347) 396-6633; hbeaupor@health.nyc.gov

a6-s17

HUMAN RESOURCES ADMINISTRATION

AGENCY CHIEF CONTRACTING OFFICER/CONTRACTS

Human / Client Services

SOCIAL IMPACT BONDS – Innovative Procurement – Testing or experimentation is required - PIN# 0961210001 – DUE 08-23-12 AT 5:00 P.M. – HRA/Finance intends to enter into a Innovative Procurement with MDRC to test the feasibility of Social Impact Bonds.

New York City intends to test the feasibility of procuring not for profit-provided social services through a new type of performance-based contract that will provide services that benefit clients and that save the city money if the intervention is successful. Under this new procurement model, called Social Impact Bonds, HRA would contract with an outside entity that would pay the upfront costs of hiring a nonprofit to deliver social-service programming and assume the risk of the intervention failing. The City would reimburse the outside entity if and only if the nonprofit service provider reached pre-established performance thresholds. The City would benefit from this new procurement process in two major ways. First, the City would only pay for a social-service program if the program achieved City-set goals - that is, if the program "worked." By only paying for programs that have a demonstrable benefit, the City would be more efficiently allocating its financial resources. Second, the City would be able to use this sort of performance-based contract as a lowrisk way of funding programs that have not been implemented in New York City. This procurement process differs most significantly from the methods currently available in the Procurement Policy Board Rules by allowing an outside entity to act as an intermediary for the payment of social-service provisions. Social Impact Bonds offer an opportunity to create a model for the City using alternative means to fund complex human services programs. After such a contract runs its course, the City will evaluate the benefits of using this type of procurement method.

A Social Impact Bond is an entirely new approach to address the funding of client services. As such, the City must demonstrate and test its use before deciding whether this social impact investing approach would be viable as an alternate way to finance human/client service contracts. The reliability of the approach must be reviewed and tested, and the outcomes measured to determine if it should be implemented on a larger scale. The progress of this approach will be monitored closely to determine whether or not it is successful. It is anticipated that various City offices will report on this approach to determine whether and/or when additional projects would be initiated utilizing this approach. Since the demonstration project would be six years in length, reporting would be done on a periodic basis.

Please note that the initial Social Impact Bond project will be tested in phases. A partner has already been identified to participate in the initial portion of Phase I of the initiative, and Phase I of this innovative/demonstration project. Phase I may include additional projects that have yet to be identified. This partner was chosen because of their capacity to serve as an intermediary to provide services as well as manage private investment dollars. They also have the ability to be up and running without delay. The term of the contract with this partner is anticipated to be six years beginning on the date of the Notice to Proceed.

As we identify projects that would enable the City to completely test this model, we may launch additional phases of this Innovative procurement model/demonstration project. The City of New York is seeking other human service providers to participate in other social services programs involving similar Social Impact Investments through a Request for Expressions of Interest (RFEI). For participation in subsequent phases of this innovative procurement model/demonstration project, the RFEI can be found at www.nyc.gov/hra/contracts. We encourage those interested to respond to this RFEI, as we are eager to test the feasibility of this model.

POLICE

EQUIPMENT SECTION

SOLICITATIONS

UNIFORM SHIRT – Competitive Sealed Bids – PIN# 05612ES0004 – DUE 08-22-12 AT 11:00 A.M. – The New York City Police Department, Equipment Section, is seeking bids from manufacturers for NYPD Grey Uniform Shirts (male and female) which all conforms to the Police Department Specifications. Bid openings will take place at the NYPD Contract Administration Unit, 51 Chambers Street, Room 310, New York, NY 10007, on Wednesday, August 22, 2012 at 11:00 A.M. All potential vendors who wish to bid are required to enclose one (1) sample of the male long sleeve grey uniform shirt and one (1) sample of the female long sleeve grey uniform shirt made according to NYPD specifications at the time of bid opening. Failure to submit samples will result in rejection of bid. All potential vendors who wish to bid are required to enclose a certified check for \$5,000.00 made payable to the Police Commissioner, City of New York, with their sealed bid at the time of bid opening. Failure to submit a certified check and samples with your sealed bid will result in rejection of submitted sealed bid.

Goods

Use the following address unless otherwise specified in notice, to secure, examine or submit bid/proposal documents, vendor pre-qualification and other forms; specifications/ blueprints; other information; and for opening and reading of bids at date and time specified above. *Police Department. One Police Plaza. Room* 110B. New York

Police Department, One Police Plaza, Room 110B, New York, NY 10038. Sgt. G. Molloy (646) 610-5940. 51 Chambers Street, Room 310, New York, NY 10007.

🖝 a3

SCHOOL CONSTRUCTION AUTHORITY

CONTRACT ADMINISTRATION

SOLICITATIONS

Human / Client Services

IT PROFESSIONAL STAFFING AND CONSULTING SERVICES – Competitive Sealed Bids – PIN# 13-00006R – DUE 08-14-12 AT 2:00 P.M. – For further information regarding this solicitation please access the SCA's following website: http://www.nycsca.org/Business/CompetingforBusiness/ OpportunitiesforConsultants/Pages/default.aspx

Current list of firms from which the SCA will receive proposals include: 4 U Services Inc. Amtex Systems Inc. Axelon Services Corporation Ccn Resources, LLC Compulink Technologies, Inc. Computer Logic Group, Inc. **Custom Computer Specialists** Data Industries, Ltd. Fortidm Technologies LLC Forum Personnell, Inc. Nison Technical Resources Partners Consulting Services, Inc. Q.E.D., Inc. Rcg Global Services, Inc. Resources Connection, Llc D/B/A Resources Global Professionals Starpoint Solutions Techlink Systems, Inc. Technosphere, Inc. Tempositions, Inc. Toll International LLC V Group Inc.

Use the following address unless otherwise specified in notice, to secure, examine or submit bid/proposal documents, vendor pre-qualification and other forms; specifications/ blueprints; other information; and for opening and reading of bids at date and time specified above. School Construction Authority, 30-30 Thomson Avenue Long Island City, NY 11101.

Sal DeVita Phone: (718) 472-8049; Fax: (718) 392-7341; sdevita@nycsca.org

CONTRACT SERVICES

Construction / Construction Services

PLAYGROUND UPGRADE AND TCU REMOVAL – Competitive Sealed Bids – PIN# SCA12-14037D-1 – DUE 08-21-12 AT 11:00 A.M. – PS 135 (Brooklyn). Non-refundable Document Fee (\$100.00). Project Range: \$1,660,000 to \$1,751,000.

Use the following address unless otherwise specified in notice, to secure, examine or submit bid/proposal documents, vendor pre-qualification and other forms; specifications/ blueprints; other information; and for opening and reading of bids at date and time specified above. Health and Mental Hygiene, 42-09 28th Street, WS 21-52, LIC, NY 11101. Lorna Roberts (347) 396-7527; lroberts@health.nyc.gov

jy30-a3

AGENCY CHIEF CONTRACTING OFFICER

SOLICITATIONS

Human/Client Services

NEW YORK/NY III SUPPORTED HOUSING

CONGREGATE – Competitive Sealed Proposals – Judgment required in evaluating proposals -PIN# 81608PO076300R0X00-R – DUE 09-18-12 AT 4:00 P.M. – The Department is issuing a RFP to establish 3,000 units of citywide supportive housing in newly constructed or rehabilitated single-site buildings for various homeless populations pursuant to the New York III Supported Housing agreement. The subject RFP will be open-ended and proposals will be accepted on an on-going basis. The RFP is

available on-line at http://www.nyc.gov/html/doh/html/acco/acco-rfp-nynycongregate-20070117-form.shtml. A pre-proposal conference was held on It is anticipated that the City will engage additional responsible vendors for further phases once additional projects and vendors are identified for this Social Impact Investing initiative. The terms for these subsequent phases will be determined at the time that the phase is initiated, and will be based on the time it will take to evaluate the project and the timetable for the realization of the anticipated savings. However, please note that such future demonstrations shall follow the same format as Phase I. Reports will be generated consistent with the requirements of the Procurement Policy Board Rules.

If you are interested in participating in the first phase of this Innovative demonstration project, or if you are interested in participating in future phases, please go to www.nyc.gov/hra/contracts for additional information.

Use the following address unless otherwise specified in notice, to secure, examine or submit bid/proposal documents, vendor pre-qualification and other forms; specifications/ blueprints; other information; and for opening and reading of bids at date and time specified above. Human Resources Administration, 180 Water Street, 14th Floor, New York, NY 10038. Barbara Beirne (212) 331-3436; beirneb@hra.nyc.gov Use the following address unless otherwise specified in notice, to secure, examine or submit bid/proposal documents, vendor pre-qualification and other forms; specifications/ blueprints; other information; and for opening and reading of bids at date and time specified above. School Construction Authority, 30-30 Thomson Avenue, First Floor, Long Island City, NY 11101. Ricardo Forde (718) 752-5288; Fax: (718) 472-0477; rforde@nycsca.org

🖝 a3

🖝 a3

PROCUREMENT

SOLICITATIONS

Services (Other Than Human Services)

GEOTECHNICAL AND SOIL BORING – Competitive Sealed Proposals – Judgment required in evaluating proposals - SCA NO. 13-00003R – DUE 08-16-12 AT 2:00 P.M. – Architecture and Engineering Consultant Services in connection with Geotechnical Investigations and Soil Boring Special Inspections.

Use the following address unless otherwise specified in notice, to secure, examine or submit bid/proposal documents, vendor pre-qualification and other forms; specifications/ blueprints; other information; and for opening and reading of bids at date and time specified above.

School Construction Authority, 30-30 Thomson Avenue, L.I.C., NY 11010. Nereida Rodriguez (718) 752-5499; Fax: (718) 392-7341; nrodriguez@nycsca.org

a2-8

AGENCY PUBLIC HEARINGS ON **CONTRACT AWARDS**

NOTE: Individuals requesting Sign Language Interpreters should contact the Mayor's Office of **Contract Services, Public Hearings Unit, 253** Broadway, 9th Floor, New York, N.Y. 10007, (212) 788-7490, no later than SEVEN (7) **BUSINESS DAYS PRIOR TO THE PUBLIC** HEARING. TDD users should call Verizon relay services.

DESIGN & CONSTRUCTION

PUBLIC HEARINGS

NOTICE IS HEREBY GIVEN that a Contract Public Hearing will be held on Thursday, August 16, 2012, Spector Hall, 22 Reade Street, Main Floor, Borough of Manhattan, commencing at 10:00 A.M. on the following:

IN THE MATTER of a proposed contract between the Department of Design and Construction of the City of New York and The Gordian Group, Inc., 140 Bridges Road, Ste. E, Mauldin, SC 29662, for JOCS-DDC, Requirements Contract for Job Order Contracting Systems in Connection with Various Capital Projects, Citywide. The contract amount shall be \$1,200,000. The contract term shall be 1,460 Consecutive Calendar Days from date of registration. PIN#: 8502012VP0001P, E-PIN#: 85012P0005001.

The proposed consultant has been selected by Competitive Sealed Proposal Method, pursuant to Section 3-03 of the Procurement Policy Board Rules.

A draft copy of the proposed contract is available for public inspection at the Department of Design and Construction, Frofessional Contracts Section, 30-30 Thomson Avenue, Fourth Floor, Long Island City, New York 11101, from August 3, 2012 to August 16, 2012, excluding Saturdays, Sundays and Holidays, from 9:00 A.M. to 4:00 P.M. Contact Carlo Di Fava at (718) 391-1541.

IN THE MATTER of a proposed contract between the Department of Design and Construction of the City of New York and AKRF Engineering, P.C., 440 Park Avenue South, 7th Floor, New York, NY 10016, HWK614D, Final Design Services for the Reconstruction of Bergen Avenue Area, Borough of Brooklyn. The contract amount shall be \$1,244,222.00. The contract term shall be 730 Consecutive Calendar Days from date of registration. PIN#: 8502012HW0033P, E-PIN#: 85012P0006001.

The proposed consultant has been selected by Competitive Sealed Proposal Method, pursuant to Section 3-03 of the Procurement Policy Board Rules.

A draft copy of the proposed contract is available for public A triat copy of the proposed contract is available for public inspection at the Department of Design and Construction, Professional Contracts Section, 30-30 Thomson Avenue, Fourth Floor, Long Island City, New York 11101, from August 3, 2012 to August 16 2012, excluding Saturdays, Sundays and Holidays, from 9:00 A.M. to 4:00 P.M. Contact Maritza Ortega at (718) 391-1542.

IN THE MATTER of a proposed contract between the Department of Design and Construction of the City of New York and URS Corporation-New York, One Penn Plaza, Suite 600, New York, NY, 10119, QED-989, Resident Engineering Inspection Services for Water Main Replacement at Various Locations, Borough of Queens. The contract amount shall be \$4,460,536.87. The contract term shall be 850 Consecutive Calendar Days from date of registration. PIN#: 8502012WM0011P, E-PIN#: 85012P0007001.

The proposed consultant has been selected by Competitive Sealed Proposal Method, pursuant to Section 3-03 of the Procurement Policy Board Rules.

A draft copy of the proposed contract is available for public inspection at the Department of Design and Construction, Professional Contracts Section, 30-30 Thomson Avenue, Fourth Floor, Long Island City, New York 11101, from August 3, 2012 to August 16, 2012, excluding Saturdays, Sundays and Holidays, from 9:00 A.M. to 4:00 P.M. Contact Maritza Ortega at (718) 391-1542.

IN THE MATTER of a proposed contract between the Department of Design and Construction of the City of New York and Stantec Consulting Services, Inc., 50 West 23rd Street, 8th Floor, New York, NY 10010, HWQ724B, Preliminary and Final Design Services for the Reconstruction of Brookville Boulevard and Adjoining Streets in Brookville-Edgewood Triangle, Borough of Queens. The contract amount shall be \$2,413,558.00. The contract term shall be 730 Consecutive Calendar Days from date of registration. PIN#: 8502012HW0024P, E-PIN#: 85012P0004001.

roceed. Fire Department PIN#: 0571290001702, E-PIN#: 05713T0002001.

The proposed contractor is with another government, public authority or public benefit corporation, pursuant to Section 1-02(f)(1) of the Procurement Policy Board Rules.

A draft copy of the proposed contract may be inspected at the New York City Fire Department, 9 MetroTech Center, Brooklyn, N.Y. 11201, Room 5W-3, from August 3, 2012 to August 16, 2012, excluding Saturdays, Sundays and Holidays, from 9:00 A.M. to 4:00 P.M.

IN THE MATTER of a proposed contract between the Fire Department of the City of Ne w York and the United States Naval Research Laboratory, 4555 Overlook Avenue SW, Washington, DC 20375-5328, for Expansion of the Radio Frequency Identification Project. The amount of the contract is \$2,535,654.00. The term of the contract is not to exceed five (5) years from date of the written notice to proceed. PIN#: 057110002659, E-PIN#: 05711T0001001.

The proposed contract has been selected by means of a Government to Government method, pursuant to Section 3-13 of the Procurement Policy Board Rules.

A draft copy of the proposed contract may be inspected at the New York City Fire Department, 9 MetroTech Center, Brooklyn, N.Y. 11201, Room 5W-3, from August 3, 2012 to August 16, 2012, excluding Saturdays, Sundays and Holidays, from 9:00 A.M. to 4:00 P.M.

🖝 a3

INFORMATION TECHNOLOGY AND TELECOMMUNICATIONS

PUBLIC HEARINGS

NOTICE IS HEREBY GIVEN that a Contract Public Hearing will be held on Thursday, August 16, 2012, Spector Hall, 22 Reade Street, Main Floor, Borough of Manhattan, commencing at 10:00 A.M. on the following:

IN THE MATTER of a proposed contract between the Department of Information Technology and Telecommunications and the following vendor, to provide Voice and Data Services for City Agencies located at 40 Rector Street, Borough of Manhattan:

CONTRACTOR/ADDRESS:

Rockefeller Group Technology Solutions, Inc. 1221 Avenue of the Americas, New York, NY 10020 EPIN: 85807N0001CNVN002 Amount: \$455,00 Amount: \$455,000.00

The term of the contract shall be from November 23, 2012 to December 31, 2013.

The proposed contractor has been selected by means of the Negotiated Acquisition Extension procurement method, pursuant to Section 3-04(b)(2)(iii) of the Procurement Policy Board Rules.

A draft copy of the proposed contract is available for public inspection at the Department of Information Technology and Telecommunications, 255 Greenwich Street, 9th Floor, New York, NY 10007, from August 3, 2012 to August 16,

SPECIAL MATERIALS

2012, Monday to Friday, from 10:00 A.M. to 4:00 P.M., excluding Holidays. 🖝 a3

SANITATION

PUBLIC HEARINGS

NOTICE IS HEREBY GIVEN that a Contract Public Hearing will be held on Thursday, August 16, 2012, Spector Hall, 22 Reade Street, Main Floor, Borough of Manhattan, commencing at 10:00 A.M. on the following:

IN THE MATTER of a proposed contract between the Department of Sanitation, Office of Waste Management Engineering and URS Corporation – New York, One Penn Plaza, Suite 610, New York, NY, construction management services for closure, post-closure care and miscellaneous construction work at the Fresh Kills Landfill located in Staten Island, New York. The contract shall be for an amount not to exceed amount \$20,638,402.92. The contract term shall be for seven and one half years from the Notice To Proceed. PIN#: 82711WD00046.

The proposed contractor has been selected by means of the Competitive Sealed Proposal Method, pursuant to Section 3-03 of the Procurement Policy Board Rules.

A draft copy of the contract terms is available for public inspection at the Department of Santation's Contract Division, 51 Chambers Street, 8th Floor, Room 806, New York, NY 10007, Monday to Friday, from August 3, 2012 to August 16, 2012, excluding holidays, from 10:00 A.M. to 4:00 P.M. 🖝 a3

TRANSPORTATION

PUBLIC HEARINGS

NOTICE IS HEREBY GIVEN that a Contract Public Hearing will be held on Thursday, August 16, 2012, Spector Hall, 22 Reade Street, Main Floor, Borough of Manhattan, commencing at 10:00 A.M. on the following:

IN THE MATTER of a proposed contract between the Department of Transportation of the City of New York and Iron Mountain Information Management, 1000 Campus Drive, Collegeville, PA, 19426, for Off-site Magnetic Media and Documentation Storage and Retrieval Services. The contract amount shall be \$353,580.35. The contract term shall be from October 1, 2008 to December 31, 2012. PIN#: 84112MBAD630, EPIN#: 841112N0001001.

The proposed consultant has been selected by means of Negotiated Acquisition Method, pursuant to Section 3-04 of the Procurement Policy Board Rules.

A draft copy of the proposed contract is available for public inspection at the Department of Transportation, Office of the Agency Chief Contracting Officer, 55 Water Street, New York, NY 10041, from August 3, 2012 to August 16, 2012 excluding Saturdays, Sundays and Legal Holidays, from 9:00 A.M. to 5:00 P.M

🖝 a3

CITYWIDE ADMINISTRATIVE SERVICES

MUNICIPAL SUPPLY SERVICES

| N | OT | ICE | |
|---|----|-----|--|
| | | | |

CC NC

308

308

308 308 308

| OFFICIAL FUEL PRICE SCHEDULE NO. 6921 |
|---------------------------------------|
| FUEL OIL AND KEROSENE |
| |

| CONTRACT NO. | ITEM NO. | FUEL/OIL TYPE | | VENDOR | CHANGE | PRICE EFF. 7/30/2012 |
|-----------------|-------------|--------------------|------------------------|------------------------|-----------|-------------------------|
| 3187250 | 5.0 | #1DULS | CITY WIDE BY DELIVERY | GLOBAL MONTELLO GROUP | 0248 GAL. | 3.4221 GAL. |
| 3187250 | 6.0 | #1DULS | P/U | GLOBAL MONTELLO GROUP | 0248 GAL. | 3.2971 GAL. |
| 3187251 | 11.0 | #1DULS >=80% | CITY WIDE BY DELIVERY | SPRAGUE ENERGY CORP. | 0248 GAL. | 3.5678 GAL. |
| 3187251 | 12.0 | | CITY WIDE BY DELIVERY | SPRAGUE ENERGY CORP. | 0248 GAL. | 4.8336 GAL. |
| 3187251 | 13.0 | #1DULS >=80% | P/U | SPRAGUE ENERGY CORP. | 0248 GAL. | 3.4835 GAL. |
| 3187251 | 14.0 | #1DULS B100 <= 20% | P/U | SPRAGUE ENERGY CORP. | 0248 GAL. | 4.7492 GAL. |
| 3087064 | 1.0 | #1DULSB50 | CITY WIDE BY TW | METRO FUEL OIL CORP. | 0923 GAL. | 4.0924 GAL. |
| 3187221 | 1.0 | ULSH | CITY WIDE BY DELIVERY | METRO FUEL OIL CORP. | 0518 GAL. | 3.0294 GAL. |
| 3187221 | 4.0 | ULSH >= 80% | CITY WIDE BY DELIVERY | METRO FUEL OIL CORP. | 0518 GAL. | 3.0946 GAL. |
| 3187221 | 5.0 | | CITY WIDE BY DELIVERY | METRO FUEL OIL CORP. | 0518 GAL. | 3.2191 GAL. |
| 3187249 | 1.0 | #2DULS | CITY WIDE BY DELIVERY | CASTLE OIL CORPORATION | 0518 GAL. | 3.0929 GAL. |
| 3187249 | 2.0 | #2DULS | P/U | CASTLE OIL CORPORATION | 0518 GAL. | 3.0514 GAL. |
| 3187249 | 3.0 | #2DULS | CITY WIDE BY DELIVERY | CASTLE OIL CORPORATION | 0518 GAL. | 3.1084 GAL. |
| 3187249 | 4.0 | #2DULS | P/U | CASTLE OIL CORPORATION | 0518 GAL. | 3.0714 GAL. |
| 3187249 | 7.0 | #2DULS >=80% | CITY WIDE BY DELIVERY | | 0518 GAL. | 3.1007 GAL. |
| 3187249 | 8.0 | | CITY WIDE BY DELIVERY | | 0518 GAL. | 3.2379 GAL. |
| 3187249 | 9.0 | #2DULS >=80% | P/U | CASTLE OIL CORPORATION | 0518 GAL. | 3.0614 GAL. |
| 3187249 | 10.0 | #2DULS B100 <=20% | | CASTLE OIL CORPORATION | 0518 GAL. | 3.1949 GAL. |
| 3187252 | 15.0 | #2DULS | BARGE M.T.F. 111 & ST. | METRO FUEL OIL CORP. | 0518 GAL. | 3.1048 GAL. |
| | | | GEORGE & WI | | | |
| 3087065 | 2.0 | #2DULSB50 | CITY WIDE BY TW | SPRAGUE ENERGY CORP. | 1058 GAL. | 3.8966 GAL. |
| 3287257 | 7.10 | #2DULSDISP | DISPENSED | SPRAGUE ENERGY CORP. | 0518 GAL. | 3.4293 GAL. |
| 3187222 | 2.0 | #4 | CITY WIDE BY TW | CASTLE OIL CORPORATION | 0367 GAL. | 2.7860 GAL. |
| 3187222 | 3.0 | #6 | CITY WIDE BY TW | CASTLE OIL CORPORATION | 0267 GAL. | 2.6528 GAL. |
| 3187263 | 1.0 | JETA | FLOYD BENNETT | METRO FUEL OIL CORP. | 0403 GAL. | 3.5915 GAL. |

The proposed consultant has been selected by Competitive Sealed Proposal Method, pursuant to Section 3-03 of the Procurement Policy Board Rules.

A draft copy of the proposed contract is available for public Fourth Floor, Long Island City, New York 11101, from August 3, 2012 to August 16, 2012, excluding Saturdays, Sundays and Holidays, from 9:00 A.M. to 4:00 P.M. Contact Maritza Ortega at (718) 391-1542.

FIRE

PUBLIC HEARINGS

NOTICE IS HEREBY GIVEN that a Contract Public Hearing will be held on Thursday, August 16, 2012, Spector Hall, 22 Reade Street, Main Floor, Borough of Manhattan, commencing at 10:00 A.M. on the following:

IN THE MATTER of a proposed contract between the Fire Department of the City of New York and the New York City Transit Authority, 2 Broadway, New York, New York 10004, to provide tracks and construction for the purpose of creating an extension of the subway training simulator. The amount of the contract is \$200,000.00. The term of the contract is not to exceed two (2) years from date of the written notice to

OFFICIAL FUEL PRICE SCHEDULE NO. 6922 FUEL OIL, PRIME AND START

| ONTRACT | ITEM NO. | FUEL/C TYPE | DIL | VENDOR | CHANGE | PRICE EFF. 7/30/2012 |
|---------|-------------|----------------|-------------------|----------------------|-----------|-------------------------|
| 087154 | 1.0 | ULSH | MANH | F & S PETROLEUM CORP | 0518 GAL. | 3.1132 GAL. |
| 087154 | 79.0 | ULSH | BRONX | F & S PETROLEUM CORP | 0518 GAL. | 3.1132 GAL. |
| 087154 | 157.0 | ULSH | BKLYN, QUEENS, SI | F & S PETROLEUM CORP | 0518 GAL. | 3.1932 GAL. |
| 087225 | 1.0 | #4 | CITY WIDE BY TW | METRO FUEL OIL CORP. | 0367 GAL. | 3.2295 GAL. |
| 087225 | 2.0 | #6 | CITY WIDE BY TW | METRO FUEL OIL CORP. | 0267 GAL. | 3.0519 GAL. |

OFFICIAL FUEL PRICE SCHEDULE NO. 6923 FUEL OIL AND REPAIRS

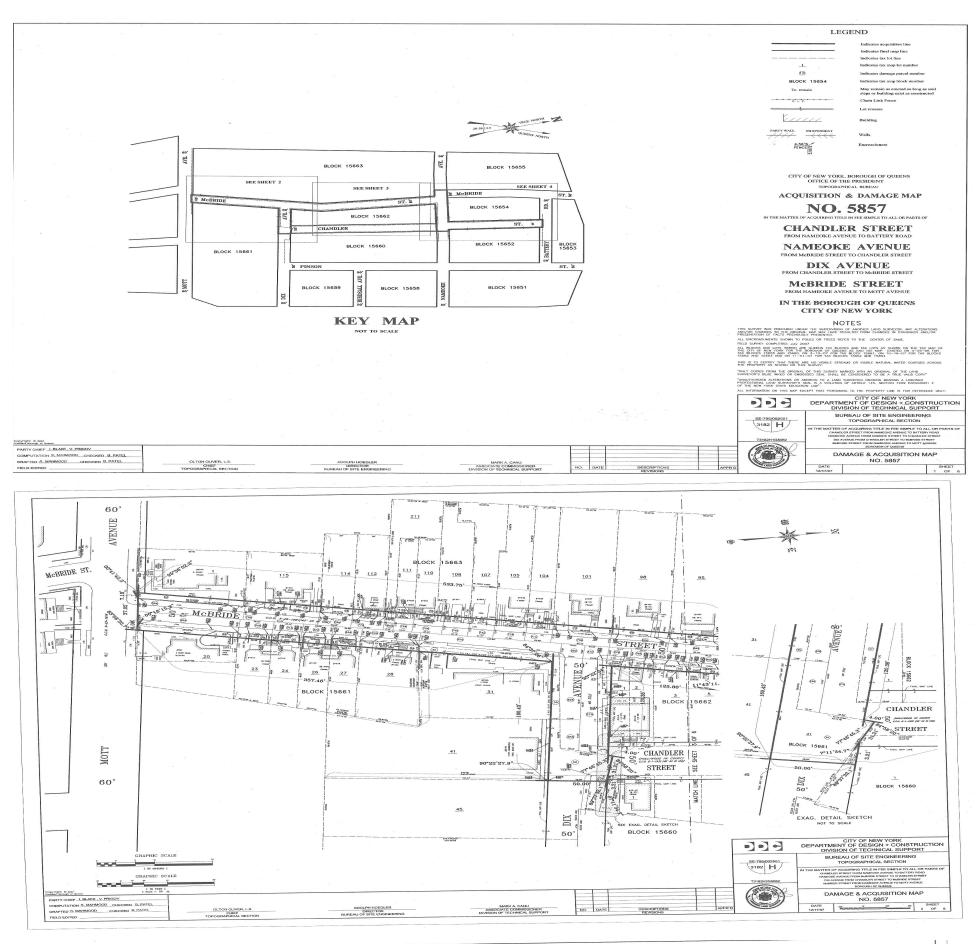
| CONTRACT NO. | ITEM NO. | FUEL/(TYPE | DIL | VENDOR | CHANGE | PRICE EFF. 7/30/2012 |
|-----------------|-------------|----------------|-------------------|----------------|-----------|-------------------------|
| 3087115 | 1.0 | ULSH | MANH & BRONX | PACIFIC ENERGY | 0518 GAL. | 2.9386 GAL. |
| 3087115 | 80.0 | ULSH | BKLYN, QUEENS, SI | PACIFIC ENERGY | 0518 GAL. | 2.9438 GAL. |

| | 3087218 | 1.0 | #4 | CITY WIDE BY TW | | CIFIC ENE | | | 3.1708 GAL. | | | | | |
|--|----------------------------------|----------------------|---------------------|------------------------|------------------------|------------|----------------------|-------------------------|--------------------------|----------------|----------------------|------------------------|-------------|----------------------------------|
| Current biology Current bi | 3087218 | 2.0 | #6 | CITY WIDE BY TW | | | | 0267 GAL. | 3.1048 GAL. | OFFI | CE OF THE | E MAYOR | | |
| | | | | (| GASOLINE | | . 0324 | | | NOTIC | Е | | | |
| Non- Non- | CONTRACT NO. | NO. | TYPE | | | | | | EFF. 7/30/2012 | | PROCLAM | ATION OF EI | LECTION | 1 |
| No. 100 UTV UTV <td>3187093</td> <td>2.0</td> <td>PREM</td> <td>CITY WIDE BY TW</td> <td>/ SP</td> <td>RAGUE EN</td> <td>ERGY CORP.</td> <td>0885 GAL.</td> <td>3.2151 GAL.</td> <td></td> <td></td> <td></td> <td></td> <td></td> | 3187093 | 2.0 | PREM | CITY WIDE BY TW | / SP | RAGUE EN | ERGY CORP. | 0885 GAL. | 3.2151 GAL. | | | | | |
| | 3287257 | 6.10 | PREM | CITY WIDE BY VE | HICLE SP | RAGUE EN | ERGY CORP. | 0885 GAL. | 3.5546 GAL. | formerly | held by Larry S | Seabrook as a C | ouncil Me | ember for the |
| | 3287257 | 2.10 | U.L. | BX P/U BY VEHIC | LE SP | RAGUE EN | ERGY CORP. | 0997 GAL. | 3.2506 GAL. | authorit | y vested in me b | y Section 25(b) | (1) and 25 | 5(b)(6) of the |
| | 3287257 | 4.10 | U.L. | QNS P/U BY VEHI | CLE SP | RAGUE EN | ERGY CORP. | 0997 GAL. | 3.2506 GAL. | election | shall be held in | the twelfth Cou | ıncil distr | ict on |
| | 3187093 | 1.0 | U.L. | CITY WIDE BY TW | / SP | RAGUE EN | ERGY CORP. | 0997 GAL. | 2.9394 GAL. | general | election, to elect | a Council Men | ber to ser | rve until |
| | | | | | | | | | 2.0000 GIII. | Charter. | , nomination of c | andidates in th | | |
| | | | | | asoline (E85 | UL & PRE | M) Delivered 1 | By Tank Wago | n to DMSS/ | | | | 1 | |
| | | | | | | | | | | | | Michael R | . Bloombe | erg |
| | | | | | | | | | 🖝 a3 | | | 173 | layor | jy30-a3 |
| | | | | | | | | OPOKU | ALEXANDE K | 9POLL | \$1.0000 | APPOINTED | YES | 01/01/12 01/01/12 |
| | CHANGES | IN PEI | RSONN | EL | | | | ORLOFF | JEFFREY S | 9POLL | \$1.0000 | APPOINTED | YES | 01/01/12 01/01/12 01/01/12 |
| Description Description <thdescription< th=""> <thdescription< th=""></thdescription<></thdescription<> | | | | | | | | OSBOURNE | STACYANN | 9POLL | \$1.0000 | APPOINTED | YES | 01/01/12 01/01/12 01/01/12 |
| | NAME | | TITLE | 1 | | PROV | EFF DATE | OUATTARA OVADIAH | MOHAMED ISAAC M | 9POLL 9POLL | \$1.0000 \$1.0000 | APPOINTED APPOINTED | YES YES | 01/01/12 01/01/12 |
| | MASON MASON | CANDYCE | 9POLI I 9POLI | \$1.0000 \$1.0000 | APPOINTED APPOINTED | YES YES | 01/01/12 01/01/12 | PADRON | CARMEN | 9POLL | \$1.0000 | APPOINTED | YES | 01/01/12 |
| | MASS MATAKA MATEO | PAMELA | 9POLI | \$1.0000 | APPOINTED | YES | 01/01/12 01/01/12 | PALMER PANIZZI | MICHELLE ANJULI | 9POLL 9POLL | \$1.0000 \$1.0000 | APPOINTED APPOINTED | YES YES | 01/01/12 01/01/12 |
| Name | MATHURIN MATTHEW | DENISE MASIKA | L 9POLI A 9POLI | \$1.0000 \$1.0000 | APPOINTED APPOINTED | YES YES | 01/01/12 01/01/12 | PARKER | BELINDA | 9POLL | \$1.0000 | APPOINTED | YES | 01/01/12 01/01/12 01/01/12 |
| NTME NAME | MAURICIO MAXEAN MAYERS | DANIELLA | A 9POLI | \$1.0000 | APPOINTED | YES | 01/01/12 | PARRISH PASCALE | WHITNEY S ROCHELLE L | 9POLL 9POLL | \$1.0000 \$1.0000 | APPOINTED APPOINTED | YES YES | 06/21/12 06/28/12 |
| NUMBAR NUMBAR NUMBAR NUMBAR NUMBAR NUMBAR NUMBAR NUMBAR NUMBAR NUMBAR | MAYFIELD MAYO | MARGARII DARNLEY | r 9POLI T 9POLI | \$1.0000 \$1.0000 | APPOINTED APPOINTED | YES YES | 01/01/12 01/01/12 | PATEL PATEL | JAY V | 9POLL 9POLL | \$1.0000 \$1.0000 | APPOINTED APPOINTED | YES YES | 06/28/12 01/01/12 |
| Section < | MAYORGA MCANDREWS MCCAIN | JOSEPHIN | N 9POLI | \$1.0000 | APPOINTED | YES | 01/01/12 | PATTERSON PAUL | TERRANCE ANDREW | 9POLL 9POLL | \$1.0000 \$1.0000 | APPOINTED APPOINTED | YES YES | 01/01/12 01/01/12 |
| | MCCLAIN MCCLAM | OIU LAVERNE | S 9POLI D 9POLI | \$1.0000 \$1.0000 | APPOINTED APPOINTED | YES YES | 01/01/12 01/01/12 | PEAN PEDRE | ROSE M ALICE | 9POLL 9POLL | \$1.0000 \$1.0000 | APPOINTED APPOINTED | YES YES | 06/23/12 06/21/12 |
| | MCCOY MCCRAY MCDANIEL C | JAVETTE | 9POLI | \$1.0000 | APPOINTED | YES | 06/19/12 | PENA | DOROTHY M | 9POLL 9POLL | \$1.0000 \$1.0000 | APPOINTED APPOINTED | YES | 01/01/12 01/01/12 |
| | MCDONALD | DAWNA | L 9POLI | \$1.0000 | APPOINTED | YES | 01/01/12 | PENDER PENNIX | YALE QUINCY R | 9POLL 9POLL | \$1.0000 \$1.0000 | APPOINTED APPOINTED | YES YES | 01/01/12 01/01/12 |
| | MCDUFFIE MCFADDEN | ALBERT | J 9POLI | \$1.0000 | APPOINTED | YES | 01/01/12 | PERDUE | RASHEED S | 9POLL | \$1.0000 | APPOINTED | YES | 01/01/12 |
| | MCGLONE MCGRAW JR | WILLIAM LOUIS | H 9POLI C 9POLI | \$1.0000 \$1.0000 | APPOINTED APPOINTED | YES | 06/25/12 01/01/12 | PEREZ PEREZ | ODILSA J SIGIFRED | 9POLL 9POLL | \$1.0000 \$1.0000 | APPOINTED APPOINTED | YES YES | 06/19/12 01/01/12 |
| Dellay Dellay< | MCLEOD | OWEN | 9POLI | \$1.0000 | APPOINTED | YES | 01/01/12 | PERKINS | CRAIG | 9POLL | \$1.0000 | APPOINTED | YES | 01/01/12 |
| MAL AD No. Control Section Section <td>ICMILLAN ICMILLAN</td> <td>CASSANDE SALLIE N</td> <td>R 9POLI M 9POLI</td> <td>\$1.0000 \$1.0000</td> <td>APPOINTED APPOINTED</td> <td>YES YES</td> <td>01/01/12 01/01/12</td> <td>PERRY PERRY</td> <td>KEVIN SYLVIA R</td> <td>9POLL 9POLL</td> <td>\$1.0000 \$1.0000</td> <td>APPOINTED APPOINTED</td> <td>YES YES</td> <td>01/01/12 01/01/12</td> | ICMILLAN ICMILLAN | CASSANDE SALLIE N | R 9POLI M 9POLI | \$1.0000 \$1.0000 | APPOINTED APPOINTED | YES YES | 01/01/12 01/01/12 | PERRY PERRY | KEVIN SYLVIA R | 9POLL 9POLL | \$1.0000 \$1.0000 | APPOINTED APPOINTED | YES YES | 01/01/12 01/01/12 |
| HELAM UNLAW PTEL 1.0000 APPENTUP YES 0.011/10 DUTL 1.0000 APPENTUP YES 0.011/10 REAK YES 0.0000 YES 0.011/10 PTEL 1.0000 APPENTUP YES 0.011/10 REAK YES 0.0000/10 PTEL YES 0.0000/10 PTEL 0.0000/10 PTEL< | MCPHERSON MEAL MEAL | ABU | 9POLI | \$1.0000 | APPOINTED | YES | 01/01/12 | PETERS | DELLQUAN | 9POLL | \$1.0000 | APPOINTED | YES | 01/01/12 01/01/12 01/01/12 |
| ELCA BLC M STC L STC STC STC STC S | MEDINA MEIJA METIA | HELLEN | 9POLI | \$1.0000 | APPOINTED | YES | 06/21/12 | PFUHLER | DAVID | 8POLL | \$1.0000 | APPOINTED | YES | 01/01/12 01/01/12 01/01/12 |
| BERNEY STEAM PPEL 61.000 APPORTURE TO TES 0/0/1/2 PILLER PALE C.C.C. APPORTURE TO TES 0/0/1/2 ITTERED JESS (A) SPEL 61.000 APPORTURE TO TES 0/0/1/2 PILLER CALL 1.000 APPORTURE TO TES 0/0/1/2 ITTERED JESS (A) SPEL 1.000 APPORTURE TO TES 0/0/1/2 PILLER CALL 1.000 APPORTURE TO TES 0/0/1/2 ITTERED JESS (A) SPEL 1.000 APPORTURE TO TES 0/0/1/2 PILLER CALL 1.000 APPORTURE TO TES 0/0/1/2 PILLER DESC (A) APPORTURE TO TES | MELGAR MENDEZ | ERIC LUZ | M 9POLI 9POLI | \$1.0000 \$1.0000 | APPOINTED APPOINTED | YES YES | 01/01/12 01/01/12 | PHILLIP PHILLIPS | VANDA M ALISA J | 9POLL 9POLL | \$1.0000 \$1.0000 | APPOINTED APPOINTED | YES YES | 06/18/12 01/01/12 |
| HEGEL PERSONAL & FORLE & 1.000 APPOINTED TEG 0.1/0/12 PERSON PERSONAL & 9 POLE & 1.000 APPOINTED TEG 0.1/0/12 PERSONAL & 9 POLE & 1. | MENDOZA-DOMENEO | C MARYANN | 9POLI | \$1.0000 | APPOINTED | YES | 01/01/12 | PHILLIPS | PEARL | 9POLL | \$1.0000 | APPOINTED | YES | 01/01/12 |
| NATTE D VATTE D | MERCED MEYERSON | FRANCES JESSE | 9POLI R 9POLI | \$1.0000 \$1.0000 | APPOINTED APPOINTED | YES YES | 01/01/12 01/01/12 | PICA PICHARDO | STEPHANI N YOKASTA | 9POLL 9POLL | \$1.0000 \$1.0000 | APPOINTED APPOINTED | YES YES | 01/01/12 01/01/12 |
| Likits Kons SPOL 1.000 APPOINTED THE OLVAILS FUTTAME MARAIT SPOL 1.000 APPOINTED THE OLVAILS LIKER BERNA SOL 1.000 APPOINTED THE OLVAILS PUTTAME MARAIT SOL 1.000 APPOINTED THE OLVAILS PUTTAME | MIDDLETON MILEY MILFORT | WAYNE | D 9POLI | \$1.0000 | APPOINTED | YES | 01/01/12 | PINNOCK | MONICA | 9POLL | \$1.0000 | APPOINTED | YES | 01/01/12 01/01/12 01/01/12 |
| TLLER JACUTA N 902L 4.1.000 APCINTED TE 6/11/12 PTTEIDE DATA DATE 0 FOLL 4.1.000 APCINTED TE 0/0/17 TLLER JACUTA 1 902L 4.1.0 | MILKINS MILLER MILLER | BERNARD | 9POLI | \$1.0000 | APPOINTED | YES | 01/01/12 | POLLOCK | DEBRA F | 9POLL | \$1.0000 | APPOINTED | YES | 01/01/12 01/01/12 |
| TLLSE MARCEL PECLL 51.0000 APCONTRD TRE 0.01/01/L DEFN TAX PECLL 51.0000 APCONTRD TRE 0.01/01/L PERTATAX PECLL 51.0000 APCO | MILLER MILLER | JACOYA JENNIFER | N 9POLI RM 9POLI | \$1.0000 \$1.0000 | APPOINTED APPOINTED | YES YES | 06/21/12 01/01/12 | POTTINGER | DANNIEL G | 9POLL | \$1.0000 | APPOINTED | YES YES | 01/01/12 01/01/12 |
| TLLSER VARADA D \$POLL \$1.000 APPOINTED THE 01/01/12 PRIECURE ALAA C \$POLL \$1.000 APPOINTED THE 01/01/12 PRIECURET ALAA PRIECUR | MILLER MILLER MILLER | MARCEL | 9POLI | \$1.0000 | APPOINTED | YES | 01/01/12 | PREVILON | RENE JEA | 9POLL | \$1.0000 | APPOINTED | YES | 06/18/12 |
| ITTERLL ALVIN B SPOLL \$1.0000 APPOINTED YES 0.1/01.12 PRITCHET JORDHY B SPOLL \$1.0000 APPOINTED YES 0.1/01.12 TITERLL KAREM SPOLL \$1.0000 APPOINTED YES 0.1/01.12 SPOLL \$1.0000 APPOINTED YES 0.1/01.12 TITERLL KAREM SPOLL \$1.0000 APPOINTED YES 0.1/01.12 SPOL \$1.0000 APPOINTED YE | MILLER MILLS | VANADA LISA | D 9POLI D 9POLI | \$1.0000 \$1.0000 | APPOINTED APPOINTED | YES YES | 01/01/12 01/01/12 | PRIEGUE PRINCESS | ALMA C GRAY | 9POLL 9POLL | \$1.0000 \$1.0000 | APPOINTED APPOINTED | YES YES | 01/01/12 01/01/12 |
| TTTERLL JEROM SPOLL 51.0000 APPCINTED YES 0.1/0.1/12 FUED SPOLL 51.0000 APPCINTED YES 0.1/0.1/12 TTTERLL ROSE SPOLL 51.0000 APPCINTED YES 0.1/0.1/12 COURAGE TEMPAL SPOLL 51.0000 APPCINTED YES 0.1/0.1/12 <td>MITCHELL</td> <td>ALVIN</td> <td>B 9POLI</td> <td>\$1.0000</td> <td>APPOINTED</td> <td>YES</td> <td>01/01/12</td> <td>PRITCHETT</td> <td>JOSEPH B</td> <td>9POLL</td> <td>\$1.0000</td> <td>APPOINTED</td> <td>YES</td> <td>01/01/12</td> | MITCHELL | ALVIN | B 9POLI | \$1.0000 | APPOINTED | YES | 01/01/12 | PRITCHETT | JOSEPH B | 9POLL | \$1.0000 | APPOINTED | YES | 01/01/12 |
| LTCHELL BORE A SPOLL \$1.0000 APPOINTED TES 0.0101.12 COMAL SPOLL \$1.0000 APPOINTED TES 0.0101.12 CURREL DENIGUE SPOLL \$1.0000 APPOINTED TES 0.0101.12 AAMMAN SPOLL \$1.0000 APPOINTED TES 0.0101.12 COURAGE DENIGUE N SPOLL \$1.0000 APPOINTED TES 0.0101.12 AAMMAN SPOLL \$1.0000 APPOINTED TES 0.0101.12 AAMAN SPOLL \$1.0000 APPOINTED TES 0.0101.12 AAMAN SPOLL \$1.0000 APPOINTED TES 0.0101.12 AAMAN SPOLL \$1.0000 APPOINTED TES | MITCHELL MITCHELL | JEROME KADEEM | 9POLI 9POLI | \$1.0000 \$1.0000 | APPOINTED APPOINTED | YES | 01/01/12 01/01/12 | PURISCH QRESSLEY | FRED S WILBERT E | 9POLL 9POLL | \$1.0000 \$1.0000 | APPOINTED APPOINTED | YES | 01/01/12 06/18/12 |
| TCTCHELL GF. RICHARD SPOLL S1.0000 APPOINTED TES 0.//01.12 RAMMAN SBALLA SPOLL S1.0000 APPOINTED TES 0.//01.12 DOUBL BALLER SPOLL S1.0000 APPOINTED TES 0.//01.12 RAMMAN SALLA SPOLL S1.0000 APPOINTED TES 0.//01.12 DOIN BPOLL S1.0000 APPOINTED TES 0.//01.12 RAMARIAN SPOLL S1.0000 APPOINTED TES 0.//01.12 DOIN ANDRA SPOLL S1.0000 APPOINTED TES 0.//01.12 RAMARIAN SPOLL S1.0000 APPOINTED TES 0.//01.12 DORGE ANDRA SPOLL S1.0000 APPOINTED TES 0.//01.12 RAMOR RAMELA SPOLL S1.0000 APPOINTED TES 0.//01.12 DORGE DAVID SPOLL S1.0000 APPOINTED TES 0.//01.12 RAMOR RAMELA SPOLL S1.0000 APPOINTED <t< td=""><td>MITCHELL MITCHELL MITCHELL</td><td>ROSE</td><td>A 9POLI</td><td>\$1.0000</td><td>APPOINTED</td><td>YES</td><td>01/01/12</td><td>QUINONES</td><td>JUDY</td><td>9POLL</td><td>\$1.0000</td><td>APPOINTED</td><td>YES</td><td>01/01/12 01/01/12 01/01/12</td></t<> | MITCHELL MITCHELL MITCHELL | ROSE | A 9POLI | \$1.0000 | APPOINTED | YES | 01/01/12 | QUINONES | JUDY | 9POLL | \$1.0000 | APPOINTED | YES | 01/01/12 01/01/12 01/01/12 |
| UDIN 9POLL \$1.000 APPOINTED YES 0.1/01/12 RAMARUBRAMANIAN NIRMALA 9POLL \$1.000 APPOINTED YES 0.1/01/12 CAUMARUM AMBRUM SPOLL \$1.000 APPOINTED YES 0.1/01/12 RAMARUBRAMANIAN NIRMALA 9POLL \$1.000 APPOINTED YES 0.1/01/12 CAMARUM AMBRUM SPOLL \$1.000 APPOINTED YES 0.1/01/12 RAMARUBRAMANIAN NIRMALA 9POLL \$1.000 APPOINTED YES 0.1/01/12 RAMARUBRAMANIAN NIRMALA 9POLL \$1.000 APPOINTED YES 0.1/01/12 RAMARUBRAMANIAN NIRMALA 9POLL \$1.000 APPOINTED YES 0.1/01/12 RAMARUBA NIRMALA \$9POLL \$1.000 APPOINTED YES 0.1/01/12 RAMARUBA NIRMALA \$9POLL \$1.000 APPOINTED YES 0.1/01/12 RAMARUBA NIRMALA \$9POL \$1.000 APPOINTED YES 0.1/01/12 CORA ADALST SPOL \$1.000 APPOINTED YES 0.1 | MITCHELL JR. MOGUEL | RICHARD DENISE | 9POLI M 9POLI | \$1.0000 \$1.0000 | APPOINTED APPOINTED | YES YES | 01/01/12 01/01/12 | RAHMAN RAJPUT | SHAILA ZAKIA | 9POLL 9POLL | \$1.0000 \$1.0000 | APPOINTED APPOINTED | YES YES | 01/01/12 01/01/12 |
| NOBIT OPELL \$1.0000 APPOINTED YES 01/01/12 RANGE SOURDAL \$1.0000 APPOINTED YES 01/01/12 BORRALUO DNAID SPOLL \$1.0000 APPOINTED YES 01/01/12 RANGES RANGE | MOIN MOLINEAUX | UDDIN FRANCIS | 9POLI S 9POLI | \$1.0000 \$1.0000 | APPOINTED APPOINTED | YES YES | 01/01/12 01/01/12 | RAMASUBRAMA RAMAUTAR | NIAN NIRMALA VICTORIA | 9POLL 9POLL | \$1.0000 \$1.0000 | APPOINTED APPOINTED | YES YES | 01/01/12 01/01/12 |
| DAVID SPOLL \$1.0000 APPOINTED YES 0.1/01/12 RAMOS MARIEOL SPOLL \$1.0000 APPOINTED YES 0.1/01/12 COORE INNGELD SPOLL \$1.0000 APPOINTED YES 0.1/01/12 COORDAMY NADIA SPOLL \$1.0000 APPOINTED YES 0.1/01/12 COORDAMY NADIA SPOLL \$1.0000 APPOINTED YES 0.1/01/12 CORALES ALBA SPOLL \$1.0000 APPOINTED YES 0.1/01/12 CORALES ALBA SPOLL \$1.0000 APPOINTED YES 0.1/01/12 CORAL STOMA APPOINTED YES 0.1/01/12 RAMIED NEMARIA SPOLL \$1.0000 APPOINTED YES 0.1/01/12 CORAL STOMA SPOLL \$1.0000 APPOINTED YES 0.1/01/12 RAMIED NEMARIA SPOLL \$1.0000 APPOINTED YES 0.1/01/12 CORAL MADOINTED YES | IONJE | NOEMI | 9POLI | \$1.0000 | APPOINTED | YES | 01/01/12 | RAMOS | JOSHUA | 9POLL | \$1.0000 | APPOINTED | YES | 06/18/12 01/01/12 |
| ODA ADALERT SPOLL \$1,000 APPOINTED YES 01/01/12 RAME.OP RAME.TISO SPOLL \$1,000 APPOINTED YES 01/01/12 ORALES ALBA SPOLL \$1,000 APPOINTED YES 01/01/12 RANA SULL \$1,000 APPOINTED YES 01/01/12 ORALES ALBA SPOLL \$1,000 APPOINTED YES 01/01/12 RANS SULL \$1,000 APPOINTED YES 01/01/12 RANS SPOLL \$1,000 APPOINTED YES 01/01/12 RATE SPOLL \$1,000 APPOINTED YES 01/01/12 REC TAREAS SPOLL \$1,000 APPOINTED YES 01/01/12 REC | MOORE MOORE | DAVID INGRID | 9POLI 9POLI | \$1.0000 \$1.0000 | APPOINTED APPOINTED | YES YES | 01/01/12 01/01/12 | RAMOS RAMOS | MARISOL NANCY | 9POLL 9POLL | \$1.0000 \$1.0000 | APPOINTED APPOINTED | YES YES | 01/01/12 01/01/12 |
| MCRALES ALBA SPOLL \$1.0000 APPOINTED YES 01/01/12 RANSOM RENNETH A SPOLL \$1.0000 APPOINTED YES 01/01/12 MCRALES THOMAS \$POLL \$1.0000 APPOINTED YES 01/01/12 RASHEED REALES \$POLL \$1.0000 APPOINTED YES 01/01/12 MCRALES SPOLL \$1.0000 APPOINTED YES 01/01/12 RATTLEY STABLERA \$POLL \$1.0000 APPOINTED YES 01/01/12 MCRALES SPOLL \$1.0000 APPOINTED YES 01/01/12 RATT THELMA \$POLL \$1.0000 APPOINTED YES 01/01/12 MCRALES STEPARY \$POLL \$1.0000 APPOINTED YES 01/01/12 REGULAR SHERON \$POLL \$1.0000 APPOINTED YES 01/01/12 MCRALES STEPARY \$POLL \$1.0000 APPOINTED YES 01/01/12 RESTOR \$POLL \$1.0000 APPOI | IORA | ADALBERT | r 9POLI | \$1.0000 | APPOINTED | YES | 01/01/12 | RAMROOP | RAMKISSO | 9POLL | \$1.0000 | APPOINTED | YES | 01/01/12 06/18/12 01/01/12 |
| OBGRAN GENCRIAN S PPOLL \$1.0000 APPOINTED YES 01/01/12 RATTLEY SHAMERA PPOLL \$1.0000 APPOINTED YES 01/01/12 KORAN MICHELE SPOLL \$1.0000 APPOINTED YES 01/01/12 RACTLEY SHAMERA SPOLL \$1.0000 APPOINTED YES 01/01/12 KORIS MICHAELS SPOLL \$1.0000 APPOINTED YES 01/01/12 REGCE LEILA POLL \$1.0000 APPOINTED YES 01/01/12 KORAS SHERAN SPOLL \$1.0000 APPOINTED YES 01/01/12 REGURA SHESCICO SIL \$1.0000 | IORALES IORALES | ALBA THOMAS | 9POLI J 9POLI | \$1.0000 \$1.0000 | APPOINTED APPOINTED | YES YES | 06/18/12 01/01/12 | RANSOM RASHEED | KENNETH A KHAWAJA S | 9POLL 9POLL | \$1.0000 \$1.0000 | APPOINTED APPOINTED | YES YES | 01/01/12 01/01/12 |
| VION SPOLL \$1.0000 APPOINTED YES 01/01/12 RECCE LELLA F SPOLL \$1.0000 APPOINTED YES 01/01/12 GORTIS SHA-HEEM SPOLL \$1.0000 APPOINTED YES 01/01/12 RECE TARESA SHECA \$1.0000 APPOINTED YES 01/01/12 GORTIS SHA-HEEM SPOLL \$1.0000 APPOINTED YES 01/01/12 REMAN SHECA \$1.0000 APPOINTED YES 01/01/12 GORTS STEFARY SPOLL \$1.0000 APPOINTED YES 01/01/12 REMAN SHECA STEFARN SPOLL \$1.0000 APPOINTED YES 01/01/12 GORSS TIFFARY SPOLL \$1.0000 APPOINTED YES 01/01/12 REVES AIDA SPOLL \$1.0000 APPOINTED YES 01/01/12 GORSS TIFFARY SPOLL \$1.0000 APPOINTED YES 01/01/12 RECES ANDA SPOLL \$1 | IORGAN | GEORGIAN | N S 9POLI | \$1.0000 | APPOINTED | YES | 01/01/12 | RATTLEY | SHAMEEKA | 9POLL | \$1.0000 | APPOINTED | YES | 01/01/12 01/01/12 01/01/12 |
| STEFANY 9POLL \$1.0000 APPOINTED YES 01/01/12 REMMAN FAISAL 9POLL \$1.0000 APPOINTED YES 01/01/12 SORRISON DIAM 9POLL \$1.0000 APPOINTED YES 01/01/12 RENGIFO STEVEN 9POLL \$1.0000 APPOINTED YES 01/01/12 SORSS CLTV 9POLL \$1.0000 APPOINTED YES 01/01/12 REUSEL CIRR A 9POLL \$1.0000 APPOINTED YES 01/01/12 SOSS TLFPANY M 9POLL \$1.0000 APPOINTED YES 06/18/12 REYSS ANTA 9POLL \$1.0000 APPOINTED YES 01/01/12 SOMATO ALTON 9POLL \$1.0000 APPOINTED YES 01/01/12 REYSS MAIA 9POLL \$1.0000 APPOINTED YES 01/01/12 CHAMMAN UTHAMMAN-DEVCL \$1.0000 APPOINTED YES 01/01/12 RENGIS RAIA 9POLL \$1.0000 APPOINTED YES 01/01/12 CHAMAN SONACMUM 9POLL> | ÍORIN ÍORRIS | YVON MICHAEL | 9POLI S 9POLI | \$1.0000 \$100.0000 | APPOINTED APPOINTED | YES YES | 01/01/12 01/01/12 | RECCE REECE | LEILA F TARESA | 9POLL 9POLL | \$1.0000 \$1.0000 | APPOINTED APPOINTED | YES YES | 01/01/12 01/01/12 |
| MORROW PHILLIP 9POLL \$1.0000 APPOINTED YES 06/2/12 RESPICTO RITA R 9POLL \$1.0000 APPOINTED YES 01/01/12 MOSES CUTU 9POLL \$1.0000 APPOINTED YES 01/01/12 REUBEL CIERRA R 9POLL \$1.0000 APPOINTED YES 01/01/12 MOSES TIFFANY M 9POLL \$1.0000 APPOINTED YES 06/10/12 REVES AITA 9POLL \$1.0000 APPOINTED YES 01/01/12 MUMAMAD-BURTON MAHDIYYA A 9POLL \$1.0000 APPOINTED YES 01/01/12 REVES PATRICTA SPOLL \$1.0000 APPOINTED YES 01/01/12 MARAMAD-BURTON MANDIYAA 9POLL \$1.0000 APPOINTED YES 01/01/12 REVES PATRICTA SPOLL \$1.0000 APPOINTED YES 01/01/12 MARA DYETFEN 9POLL \$1.0000 APPOINTED YES | ÍORRIS ÍORRISON | STEFANY DIANE | 9POLI 9POLI | \$1.0000 \$1.0000 | APPOINTED APPOINTED | YES YES | 01/01/12 01/01/12 | REHMAN | FAISAL | 9POLL 9POLL | \$1.0000 \$1.0000 | APPOINTED | YES YES | 01/01/12 01/01/12 |
| NOSLEY ALVIN M 9FOLL \$1.0000 APPOINTED YES 06/18/12 REYES ANTTHA 9FOLL \$1.0000 APPOINTED YES 01/01/12 NUMATAD-BURTON MAHDIYYA A 9FOLL \$1.0000 APPOINTED YES 01/01/12 REYES MARIA 9FOLL \$1.0000 APPOINTED YES 01/01/12 NAMAD-BURTON MANICA 9FOLL \$1.0000 APPOINTED YES 01/01/12 REYES MARIA 9FOLL \$1.0000 APPOINTED YES 01/01/12 NANTCA 9FOLL \$1.0000 APPOINTED YES 01/01/12 RICHARDS CALENE 9FOLL \$1.0000 APPOINTED YES 01/01/12 TATRAN SORNAUM 9FOLL \$1.0000 APFOINTED YES 01/01/12 RICHARDS CALENE 9FOLL \$1.0000 APFOINTED YES 01/01/12 RICHARDS CALENE 9FOLL \$1.0000 APFOINTED YES 01/01/12 RICHARDS CALENE | IORROW IOSES | PHILLIP OLIVE | 9POLI 9POLI | \$1.0000 \$1.0000 | APPOINTED APPOINTED | YES | 06/21/12 01/01/12 | RESPICIO REUBEL | RITA R CIERRA R | 9POLL 9POLL | \$1.0000 \$1.0000 | APPOINTED APPOINTED | YES YES | 01/01/12 01/01/12 |
| UUHAMAD-BURTON MAHDIYYA A 9POLL \$1.0000 APPOINTED YES 01/01/12 REYES MARIA 9POLL \$1.0000 APPOINTED YES 01/01/12 RHOR PATRICIA 9POLL \$1.0000 APPOINTED YES 01/01/12 RICHARDSON ROBERT 9POLL \$1.0000 APPOINTED YES 01/01/12 ATATAN SORNARUM SORNARUM SORNARUM SORNARUM SPOLL \$1.0000 APPOINTED YES 01/01/12 RIUAS TARCHARDSON SORNARUM APPOINTED YES 01/01/12 ATATAN SORNARUM SORNARUM JASON SPOLL \$1.0000 APPOINTED YES 01/01/12 RIVERA JANET SPOLL \$1.0000 APPOINTED YES 01/01/12 RIVERA BEDWIN JASON SPOLL \$1.0000 APPOINTED YES 01/01/12 </td <td>MOSLEY MOWATT</td> <td>ALVIN ALTON</td> <td>M 9POLI 9POLI</td> <td>\$1.0000 \$1.0000</td> <td>APPOINTED APPOINTED</td> <td>YES YES</td> <td>06/18/12 01/01/12</td> <td>REYES REYES</td> <td>ANITHA FELICITA S</td> <td>9POLL 9POLL</td> <td>\$1.0000 \$1.0000</td> <td>APPOINTED APPOINTED</td> <td>YES YES</td> <td>01/01/12 01/01/12</td> | MOSLEY MOWATT | ALVIN ALTON | M 9POLI 9POLI | \$1.0000 \$1.0000 | APPOINTED APPOINTED | YES YES | 06/18/12 01/01/12 | REYES REYES | ANITHA FELICITA S | 9POLL 9POLL | \$1.0000 \$1.0000 | APPOINTED APPOINTED | YES YES | 01/01/12 01/01/12 |
| TARDELLI TINAMARI C 9POLL \$1.0000 APPOINTED YES 01/01/12 RICHARDSON ROBERT 9POLL \$1.0000 APPOINTED YES 01/01/12 RIDDICK VINCENT 9POLL \$1.0000 APPOINTED YES 01/01/12 RIDDICK VINCENT 9POLL \$1.0000 APPOINTED YES 01/01/12 RINDENN JASON 9POLL \$1.0000 APPOINTED YES 01/01/12 RIVERA BETHSATD 9POLL \$1.0000 APPOINTED YES 01/01/12 RIVERA BETHSATD \$1.0000 APPOINTED YES 01/01/12 RIVERA BETHSATD \$1.0000 APPOINTED YES 01/01/12 RIVERA GLADYS \$POLL \$1.0000 APPOINTED YES 01/01/12 RIVERA MARK \$POLL \$1.0000 APPOINTED YES 01/01/12 RIVERA | IAHAR | LUTFUN | 9POLI | \$1.0000 | APPOINTED | YES | 01/01/12 01/01/12 | RHODIE | PATRICIA | 9POLL | \$1.0000 | APPOINTED | YES | 01/01/12 01/01/12 01/01/12 |
| IAVARRETE JOSE E 9POLL \$1.0000 APPOINTED YES 01/01/12 RIVAS JANET E 9POLL \$1.0000 APPOINTED YES 01/01/12 RIVAS JANET E 9POLL \$1.0000 APPOINTED YES 01/01/12 RIVERA BETHSAID 9POLL \$1.0000 APPOINTED YES 01/01/12 IAYAR MUKTI 9POLL \$1.0000 APPOINTED YES 01/01/12 RIVERA BETHSAID 9POLL \$1.0000 APPOINTED YES 01/01/12 IEGRON DEIDI I 9POLL \$1.0000 APPOINTED YES 01/01/12 RIVERA GLADYS 9POLL \$1.0000 APPOINTED YES 01/01/12 IESBITT DEBRELA 9POLL \$1.0000 APPOINTED YES 01/01/12 RIVERA JENY 9POLL \$1.0000 APPOINTED YES 01/01/12 IGG LAN YING 9POLL \$1.0000 APPOINTED YES 01/01/12 RIVERA MARLENA 9POLL \$1.0000 APPOINTED YES 01/01/12 | IARDELLI IATHAN | TINAMARI SORNAKUN | IC 9POLI M 9POLI | \$1.0000 \$1.0000 | APPOINTED APPOINTED | YES YES | 01/01/12 01/01/12 | RICHARDSON RIDDICK | ROBERT VINCENT | 9POLL 9POLL | \$1.0000 \$1.0000 | APPOINTED APPOINTED | YES YES | 01/01/12 06/20/12 |
| IYMAANI 9POLL \$1.0000 APPOINTED YES 01/01/12 RIVERA EDWIN 9POLL \$1.0000 APPOINTED YES 01/01/12 REGRON DEIDI 1 9POLL \$1.0000 APPOINTED YES 01/01/12 RIVERA GLADYS 9POLL \$1.0000 APPOINTED YES 01/01/12 RIVERA GLADYS 9POLL \$1.0000 APPOINTED YES 01/01/12 RG LAN YING 9POLL \$1.0000 APPOINTED YES 01/01/12 RIVERA JENNY E 9POLL \$1.0000 APPOINTED YES 01/01/12 RG LAN YING 9POLL \$1.0000 APPOINTED YES 01/01/12 RIVERA MARK 9POLL \$1.0000 APPOINTED YES 01/01/12 RICCLAS GARY 9POLL \$1.0000 APPOINTED YES 01/01/12 RIVERA MARLENA 9POLL \$1.0000 APPOINTED YES 01/01/12 ROCL MICHEL-V 9POL | IAVARRETE | JOSE | E 9POLI | \$1.0000 | APPOINTED | YES | 01/01/12 | RIVAS | JANET E | 9POLL | \$1.0000 | APPOINTED | YES | 01/01/12 06/21/12 01/01/12 |
| NG LAN YING 9POLL \$1.0000 APPOINTED YES 01/01/12 RIVERA MARK 9POLL \$1.0000 APPOINTED YES 01/01/12 RIVERA MARK 9POLL \$1.0000 APPOINTED YES 01/01/12 RIVERA MARK 9POLL \$1.0000 APPOINTED YES 01/01/12 RIVERA MARLENA 9POLL \$1.0000 APPOINTED YES 06/20/12 RIVERA MARLENA 9POLL \$1.0000 APPOINTED YES 06/20/12 NOEL CHERYL 9POLL \$1.0000 APPOINTED YES 01/01/12 RIVERA MICHAEL 9POLL \$1.0000 APPOINTED YES 01/01/12 NOEL MICHEL-V 9POLL \$1.0000 APPOINTED YES 01/01/12 RIVERA MANCY 9POLL \$1.0000 APPOINTED YES 01/01/12 VCONGHUE KAREN 9POLL \$1.0000 APPOINTED YES 01/01/12 ROBERTS KIRSTYNE 9POLL \$1.0000 APPO | NDIAYE NEGRON | IYMAANI DEIDI | 9POLI I 9POLI | \$1.0000 \$1.0000 | APPOINTED APPOINTED | YES YES | 01/01/12 01/01/12 | RIVERA RIVERA | EDWIN GLADYS | 9POLL 9POLL | \$1.0000 \$1.0000 | APPOINTED APPOINTED | YES YES | 01/01/12 01/01/12 |
| NOEL CHERYL T 9POLL \$1.0000 APPOINTED YES 06/20/12 RIVERA MICHAEL 9POLL \$1.0000 APPOINTED YES 01/01/12 NOEL MICHEL-V 9POLL \$1.0000 APPOINTED YES 01/01/12 RIVERA MILDRED M 9POLL \$1.0000 APPOINTED YES 01/01/12 NYCHKA BOHDAN 9POLL \$1.0000 APPOINTED YES 01/01/12 RIVERA MILDRED M 9POLL \$1.0000 APPOINTED YES 01/01/12 VDNOGHUE KAREN POLL \$1.0000 APPOINTED YES 01/01/12 RIVERS JAMAL M 9POLL \$1.0000 APPOINTED YES 01/01/12 VJON CARMENMA 9POLL \$1.0000 APPOINTED YES 01/01/12 ROBERTS KIRSTYNE M 9POLL \$1.0000 APPOINTED YES 01/01/12 VEXONS DARRELL 9POLL \$1.0000 APPOINTED YES 01/01/12 ROBINSON S | NESBITT NG NICOLAS | LAN YING | 3 9POLI | \$1.0000 | APPOINTED | YES | 01/01/12 | RIVERA | MARK | 9POLL | \$1.0000 | APPOINTED | YES | 01/01/12 01/01/12 06/20/12 |
| O'DONOGHUE KAREN L 9POLL \$1.0000 APPOINTED YES 01/01/12 RIVERS JAMAL M 9POLL \$1.0000 APPOINTED YES 01/01/12 RIVERS JAMAL M 9POLL \$1.0000 APPOINTED YES 01/01/12 RIVERS JAMAL M 9POLL \$1.0000 APPOINTED YES 01/01/12 ROBERTS KIRSTYNE M 9POL \$1.0000 APPOINTED YES 01/01/12 ROBERTS KIRSTYNE M 9POL \$1.0000 APPOINTED YES 01/01/12 ROBERTS KIRSTYNE M 9POL \$1.0000 APPOINTED YES 01/01/12 ROBERTS COY 9POL \$1.0000 APPOINTED YES 01/01/12 ROBERTS COY 9POL \$1.0000 APPOINTED YES 01/01/12 ROBINSON SARAH 9POL \$1.0000 APPOINTED YES 01/01/12 DUMSTEAD VERDREEA M 9POL \$1.0000 APPOINTED YES 01/01 | NOEL NOEL | CHERYL MICHEL-V | T 9POLI V 9POLI | \$1.0000 \$1.0000 | APPOINTED APPOINTED | YES YES | 06/20/12 01/01/12 | RIVERA RIVERA | MICHAEL MILDRED M | 9POLL 9POLL | \$1.0000 \$1.0000 | APPOINTED APPOINTED | YES YES | 01/01/12 01/01/12 |
| DCASIO RONDA 9POLL \$1.0000 APPOINTED YES 01/01/12 ROBINS COY 9POLL \$1.0000 APPOINTED YES 01/01/12 DDOMS DARRELL E 9POLL \$1.0000 APPOINTED YES 01/01/12 ROBINSON SARAH 9POLL \$1.0000 APPOINTED YES 06/20/12 DLMSTEAD VERDREEA N 9POLL \$1.0000 APPOINTED YES 06/18/12 ROBINSON SYLVIA A 9POLL \$1.0000 APPOINTED YES 01/01/12 | NYCHKA OʻDONOGHUE OʻJON | KAREN | L 9POLI | \$1.0000 | APPOINTED | YES | 01/01/12 | RIVERS | JAMAL M | 9POLL | \$1.0000 | APPOINTED | YES | 01/01/12 01/01/12 01/01/12 |
| | OCASIO ODOMS | RONDA DARRELL | 9POLI E 9POLI | \$1.0000 \$1.0000 | APPOINTED APPOINTED | YES YES | 01/01/12 01/01/12 | ROBINS ROBINSON | COY SARAH | 9POLL 9POLL | \$1.0000 \$1.0000 | APPOINTED APPOINTED | YES YES | 01/01/12 06/20/12 |
| | OLMSTEAD OMALLEY | | | | | | | ROBINSON | SYLVIA A | аворг | Ş1.0000 | APPOINTED | YES | 01/01/12 |

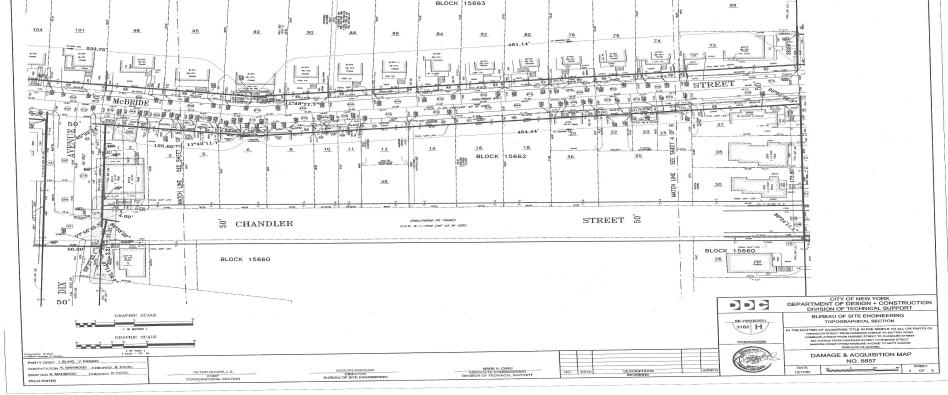
| RODRIGUEZ | ALEXANDE I 9POLL | \$1.0000 | APPOINTED | YES | 01/01/12 | VEGA | JESSICA 9POLL | \$1.0000 | APPOINTED | YES | 01/01/12 |
|--|---|---|--|--|--|--|---|---|---|---|--|
| RODRIGUEZ | COLLETTE 9POLL | \$1.0000 | APPOINTED | YES | 01/01/12 | VELAZQUEZ | JESENNIA 9POLL | \$1.0000 | APPOINTED APPOINTED | YES | 01/01/12 |
| RODRIGUEZ RODRIGUEZ | GEORGE L 9POLL JENNY 9POLL | \$1.0000 \$1.0000 | APPOINTED APPOINTED | YES YES | 01/01/12 01/01/12 | VELEZ VENKETACHALAM | KASSANDR C 9POLL LEELA 9POLL | \$1.0000 \$1.0000 | APPOINTED | YES YES | 01/01/12 01/01/12 |
| RODRIGUEZ | JOSE 9POLL | \$1.0000 | APPOINTED | YES | 01/01/12 | VENTURA | OLIVIA L 9POLL | \$1.0000 | APPOINTED | YES | 01/01/12 |
| RODRIGUEZ RODRIGUEZ | MARIA 9POLL NELIDA 9POLL | \$1.0000 \$1.0000 | APPOINTED APPOINTED | YES YES | 01/01/12 01/01/12 | VENZEN VICTOR | KEENA A 9POLL FRITZLIN 9POLL | \$1.0000 \$1.0000 | APPOINTED APPOINTED | YES YES | 01/01/12 01/01/12 |
| RODRIGUEZ | NICOLE 9POLL VERONICA 9POLL | \$1.0000 \$1.0000 | APPOINTED | YES YES | 01/01/12 01/01/12 | VIERA VINSON | JACKELIN 9POLL TANAYA L 9POLL | \$1.0000 \$1.0000 | APPOINTED | YES YES | 01/01/12 01/01/12 |
| RODRIGUEZ ROJAS | ENID 9POLL | \$1.0000 | APPOINTED APPOINTED | YES | 06/18/12 | VIOLA | TANAYA L 9POLL GERARD 9POLL | \$1.0000 | APPOINTED APPOINTED | YES | 01/01/12 |
| ROKER ROLAND | ROBYN 9POLL CHARLES 9POLL | \$1.0000 \$1.0000 | APPOINTED APPOINTED | YES YES | 01/01/12 01/01/12 | VORONIN WAGNER | EUGINE 9POLL PAUL J 9POLL | \$1.0000 \$1.0000 | APPOINTED APPOINTED | YES YES | 01/01/12 01/01/12 |
| ROLAND | JANE E 9POLL | \$1.0000 | APPOINTED | YES | 01/01/12 | WAGNER | SAUNDRA 9POLL | \$1.0000 | APPOINTED | YES | 01/01/12 |
| ROMAN ROMERO | ANNA M 9POLL RAQUEL 9POLL | \$1.0000 \$1.0000 | APPOINTED APPOINTED | YES YES | 01/01/12 01/01/12 | WALDNER WALKER | ERINN W 9POLL FRANKLIN 9POLL | \$1.0000 \$1.0000 | APPOINTED APPOINTED | YES YES | 01/01/12 01/01/12 |
| ROSA | IGNACIO 9POLL | \$1.0000 | APPOINTED | YES | 01/01/12 | WALKER | HARRY J 9POLL | \$1.0000 | APPOINTED | YES | 06/18/12 |
| ROSADO ROSADO | MIGDALIA 9POLL MILITZA 9POLL | \$1.0000 \$1.0000 | APPOINTED APPOINTED | YES YES | 01/01/12 01/01/12 | WALTER WALTERS | BETTY 9POLL NATASHA J 9POLL | \$1.0000 \$1.0000 | APPOINTED APPOINTED | YES YES | 01/01/12 01/01/12 |
| ROWE | KAYESHAW M 9POLL | \$1.0000 | APPOINTED | YES | 01/01/12 | WAN | VIVIAN 9POLL | \$1.0000 | APPOINTED | YES | 01/01/12 |
| ROZINSKI RUBINA | HERMINIA 9POLL JOKHIO 9POLL | \$1.0000 \$1.0000 | APPOINTED APPOINTED | YES YES | 01/01/12 01/01/12 | WARE WARREN | GLORIA 9POLL ASHANTI G 9POLL | \$1.0000 \$1.0000 | APPOINTED APPOINTED | YES YES | 01/01/12 01/01/12 |
| RUGOVA | ALBERITA 9POLL JOVAN J 9POLL | \$1.0000 | APPOINTED | YES | 01/01/12 | WASHINGTON | ESTELLE 9POLL | \$1.0000 | APPOINTED | YES | 01/01/12 |
| RUIZ RUSSELL | JOVAN J 9POLL CHANTE 9POLL | \$1.0000 \$1.0000 | APPOINTED APPOINTED | YES YES | 01/01/12 01/01/12 | WASHINGTON WASHINGTON | JACQUELI T 9POLL TASHA R 9POLL | \$1.0000 \$1.0000 | APPOINTED APPOINTED | YES YES | 01/01/12 01/01/12 |
| RUSSO RYAN | VICTOR M 9POLL RITA A 9POLL | \$1.0000 \$1.0000 | APPOINTED APPOINTED | YES YES | 06/21/12 01/01/12 | WATFORD | EARLEY L 9POLL | \$1.0000 | APPOINTED | YES | 01/01/12 |
| SADIQ | MOHAMMED S 9POLL | \$1.0000 | APPOINTED | YES | 01/01/12 | WATSON WATSON | BERNICE 9POLL TRIRON 9POLL | \$1.0000 \$1.0000 | APPOINTED APPOINTED | YES YES | 01/01/12 01/01/12 |
| SAHANI SAINTVIL | ARISH 9POLL JEFFREY 9POLL | \$1.0000 \$1.0000 | APPOINTED APPOINTED | YES YES | 01/01/12 01/01/12 | WATTS | KEDEM A 9POLL | \$1.0000 | APPOINTED | YES | 01/01/12 |
| SALEEM | KHAWAJA F 9POLL | \$1.0000 | APPOINTED | YES | 01/01/12 | WATTS | SHERRIE L 9POLL MARGARET 9POLL | \$1.0000 | APPOINTED APPOINTED | YES YES | 01/01/12 06/18/12 |
| SALEM SALES | ALBERT B 9POLL YOLANDA R 9POLL | \$1.0000 \$1.0000 | APPOINTED APPOINTED | YES YES | 01/01/12 01/01/12 | WEAN WEBB | MARGARET 9POLL GEORGE 9POLL | \$1.0000 \$1.0000 | APPOINTED | YES | 01/01/12 |
| SALGADO | TANYA M 9POLL | \$1.0000 | APPOINTED | YES | 01/01/12 | WEBER | CECILE M 9POLL | \$1.0000 | APPOINTED | YES | 01/01/12 |
| SALHAB SAMPLE | AMANDA J 9POLL FREDERIC 9POLL | \$1.0000 \$1.0000 | APPOINTED APPOINTED | YES YES | 06/21/12 01/01/12 | WEEKES WEINER | GRETA 9POLL KEESHA 9POLL | \$1.0000 \$1.0000 | APPOINTED APPOINTED | YES YES | 01/01/12 01/01/12 |
| SANCHEZ SANCHEZ | ALEXANDR 9POLL JEAN J 9POLL | \$1.0000 \$1.0000 | APPOINTED APPOINTED | YES YES | 01/01/12 01/01/12 | WEISE | DEON M 9POLL | \$1.0000 | APPOINTED | YES | 01/01/12 |
| SANDERS | MICHAEL A 9POLL | \$1.0000 | APPOINTED | YES | 01/01/12 | WEISS | SIDNEY 9POLL | \$1.0000 | APPOINTED | YES | 01/01/12 |
| SANDIFER SANTANA | IOWLA 9POLL LETIER 9POLL | \$1.0000 \$1.0000 | APPOINTED APPOINTED | YES YES | 01/01/12 01/01/12 | WESLEY WHITE | WINSTON G 9POLL CHARLOTT 9POLL | \$1.0000 \$1.0000 | APPOINTED APPOINTED | YES YES | 01/01/12 01/01/12 |
| SANTANA | MARIA 9POLL | \$1.0000 | APPOINTED | YES | 01/01/12 | WHITE | JOYCE L 9POLL | \$1.0000 | APPOINTED | YES | 01/01/12 |
| SANTANA SANTIAGO | MARIA T 9POLL ANA 9POLL | \$1.0000 \$1.0000 | APPOINTED APPOINTED | YES YES | 01/01/12 01/01/12 | WHITE WHITE | NATASHA 9POLL PATRICIA L 9POLL | \$1.0000 \$1.0000 | APPOINTED APPOINTED | YES YES | 01/01/12 01/01/12 |
| SANTIAGO | MARILYN 9POLL | \$1.0000 | APPOINTED | YES | 01/01/12 | WHITE | SHEREFA A 9POLL | \$1.0000 | APPOINTED | YES | 01/01/12 |
| SANTIAGO SANTIAGO | OLGA I 9POLL RAFAEL 9POLL | \$1.0000 \$1.0000 | APPOINTED APPOINTED | YES YES | 01/01/12 06/21/12 | WHITMAN | WALTER R 9POLL | \$1.0000 | APPOINTED | YES | 01/01/12 |
| SANTOS | REINA 9POLL CHYANN L 9POLL | \$1.0000 \$1.0000 | APPOINTED | YES YES | 01/01/12 | WILLIAMS WILLIAMS | ALAN 9POLL BILLY 9POLL | \$1.0000 \$1.0000 | APPOINTED APPOINTED | YES YES | 01/01/12 01/01/12 |
| SAPP SARDAR | MOUMITA 9POLL | \$1.0000 \$1.0000 | APPOINTED APPOINTED | YES | 01/01/12 06/21/12 | WILLIAMS | CARLTON 9POLL | \$1.0000 | APPOINTED | YES | 01/01/12 |
| SAXON SCALZO | CRYSTAL 9POLL FRANK R 9POLL | \$1.0000 \$1.0000 | APPOINTED APPOINTED | YES YES | 01/01/12 01/01/12 | WILLIAMS | CHARLENE 9POLL | \$1.0000 | APPOINTED | YES | 01/01/12 |
| SCHIFF | JEREMY D 9POLL | \$1.0000 | APPOINTED | YES | 06/18/12 | WILLIAMS WILLIAMS | CHRISTIN M 9POLL DEBORAH 9POLL | \$1.0000 \$1.0000 | APPOINTED APPOINTED | YES YES | 01/01/12 01/01/12 |
| SCHNEIDER SCHWEITZER | LYNN 9POLL WILLIAM 9POLL | \$1.0000 \$1.0000 | APPOINTED APPOINTED | YES YES | 01/01/12 01/01/12 | WILLIAMS | DIAMELLI E 9POLL | \$1.0000 | APPOINTED | YES | 01/01/12 |
| SCOTT | CHRYELL 9POLL | \$1.0000 | APPOINTED | YES | 01/01/12 | WILLIAMS | JADE 9POLL KAREN E 9POLL | \$1.0000 \$1.0000 | APPOINTED | YES YES | 01/01/12 |
| SCOTT SCOTT | JENNIFER L 9POLL SHONTAE L 9POLL | \$1.0000 \$1.0000 | APPOINTED APPOINTED | YES YES | 06/22/12 06/18/12 | WILLIAMS WILLIAMS | KAREN E 9POLL LARRY J 9POLL | \$1.0000 \$1.0000 | APPOINTED APPOINTED | YES YES | 01/01/12 01/01/12 |
| SEALE | PATRICIA 9POLL | \$1.0000 | APPOINTED | YES | 01/01/12 | WILLIAMS | LEROY S 9POLL | \$1.0000 | APPOINTED | YES | 06/18/12 |
| SEALEY SEGAL | JESENIA G 9POLL ESTHER 9POLL | \$1.0000 \$1.0000 | APPOINTED APPOINTED | YES YES | 01/01/12 06/21/12 | WILLIAMS WILLIAMS | NSANGI 9POLL PATRICIA 9POLL | \$1.0000 \$1.0000 | APPOINTED APPOINTED | YES YES | 01/01/12 01/01/12 |
| SELKOW SHARIF | SALVATOR 9POLL MD AHSAN 9POLL | \$1.0000 \$1.0000 | APPOINTED APPOINTED | YES YES | 01/01/12 01/01/12 | WILLIAMS | SAMANTHA S 9POLL | \$1.0000 | APPOINTED | YES | 01/01/12 |
| SHARMA | BASANTTE 9POLL | \$1.0000 | APPOINTED | YES | 01/01/12 | WILLIAMS | SANDRA J 9POLL | \$1.0000 | APPOINTED | YES | 01/01/12 |
| SHARMA SHAW | VARUN K 9POLL JEFFREY N 9POLL | \$1.0000 \$1.0000 | APPOINTED APPOINTED | YES YES | 01/01/12 01/01/12 | WILLIAMS WILLIAMS | SAPPHIRE 9POLL SHAQUANN T 9POLL | \$1.0000 \$1.0000 | APPOINTED APPOINTED | YES YES | 01/01/12 01/01/12 |
| SHEIKH | SHOWKAT A 9POLL | \$1.0000 | APPOINTED | YES | 01/01/12 | WILLIAMS | SHEILA 9POLL | \$1.0000 | APPOINTED | YES | 01/01/12 |
| SHERMAN SHIELDS | TIFFANY 9POLL GREG J 9POLL | \$1.0000 \$1.0000 | APPOINTED APPOINTED | YES YES | 01/01/12 01/01/12 | WILLIAMS WILLIAMS | SKYE R 9POLL TEISHA 9POLL | \$1.0000 \$1.0000 | APPOINTED APPOINTED | YES YES | 01/01/12 01/01/12 |
| SHIELDS | SIMONE 9POLL | \$1.0000 | APPOINTED | YES | 01/01/12 | WILLIAMS | UNIQUE 9POLL | \$1.0000 | APPOINTED | YES | 01/01/12 |
| SHUROVA SIE | NATALYA 9POLL JOHN N 9POLL | \$1.0000 \$1.0000 | APPOINTED APPOINTED | YES YES | 01/01/12 06/18/12 | WILLIAMS WILLIS | URCEL A 9POLL RENE 9POLL | \$1.0000 \$1.0000 | APPOINTED APPOINTED | YES YES | 01/01/12 01/01/12 |
| SILVA | SOFIA 9POLL | \$1.0000 | APPOINTED | YES | 01/01/12 | WILLIS | STARR E 9POLL | \$1.0000 | APPOINTED | YES | 01/01/12 |
| SIMMS SIMS | KEESHA L 9POLL YVETTE L 9POLL | \$1.0000 \$1.0000 | APPOINTED APPOINTED | YES YES | 06/19/12 01/01/12 | WILSON WILSON | PATRICIA R 9POLL ROBERT N 9POLL | \$1.0000 \$1.0000 | APPOINTED APPOINTED | YES YES | 01/01/12 01/01/12 |
| SINCLAIR SINGH | MARLON M 9POLL GOUNITA 9POLL | \$1.0000 \$1.0000 | APPOINTED APPOINTED | YES YES | 06/25/12 01/01/12 | WILSON | TAKIERA 9POLL | \$1.0000 | APPOINTED | YES | 01/01/12 |
| SINGLETARY | EVORA 9POLL | \$1.0000 | APPOINTED | YES | 01/01/12 | WINNDEHANEY | JOAN 9POLL | \$1.0000 | APPOINTED | YES | 01/01/12 |
| SINGLETARY SINGLETARY | MICHELLE D 9POLL NIKKIA T 9POLL | \$1.0000 \$1.0000 | APPOINTED APPOINTED | YES YES | 01/01/12 01/01/12 | WINSTON WINTER | ANNIE 9POLL BRYAN M 9POLL | \$1.0000 \$1.0000 | APPOINTED APPOINTED | YES YES | 01/01/12 01/01/12 |
| SISANE | JAKE B 9POLL | \$1.0000 | APPOINTED | YES | 01/01/12 | WOODBERRY | SHAKEIN J 9POLL | \$1.0000 | APPOINTED | YES | 06/18/12 |
| SKINNER SMALLS | FORREST 9POLL TASHA C 9POLL | \$1.0000 \$1.0000 | APPOINTED APPOINTED | YES YES | 01/01/12 01/01/12 | WOODSLEY | VILMA 9POLL | \$1.0000 | APPOINTED | YES | 01/01/12 |
| SMAULDON | HELESE J 9POLL | \$1.0000 | APPOINTED | YES | 06/19/12 | WOOTEN WRIGHT | APRIL M 9POLL DONNA 9POLL | \$1.0000 \$1.0000 | APPOINTED APPOINTED | YES YES | 01/01/12 01/01/12 |
| SMITH SMITH | KAREN 9POLL NATALIE L 9POLL | \$1.0000 \$1.0000 | APPOINTED APPOINTED | YES YES | 01/01/12 01/01/12 | WRIGHT | JOSEPH M 8POLL | \$1.0000 | APPOINTED | YES | 01/01/12 |
| SMITH SMITH | RBYN 9POLL SHEILA 9POLL | \$1.0000 | APPOINTED | YES YES | 01/01/12 01/01/12 | WRIGHT WRIGHT | ROBERTA 9POLL TYRONE A 9POLL | \$1.0000 | APPOINTED | YES YES | 01/01/12 01/01/12 |
| SMITH | SHEREEN W 9POLL | \$1.0000 \$1.0000 | APPOINTED APPOINTED | YES | 01/01/12 | WU | YEN 9POLL | \$1.0000 \$1.0000 | APPOINTED APPOINTED | YES | 01/01/12 |
| SMITH SMITH-FRYE | TRACY Y 9POLL RENEE A 9POLL | \$1.0000 \$1.0000 | APPOINTED APPOINTED | YES YES | 01/01/12 06/20/12 | YARDE | ADRIAN L 9POLL | \$1.0000 | APPOINTED | YES | 01/01/12 |
| SNEED | ROBERT L 9POLL | \$1.0000 | APPOINTED | YES | 01/01/12 | YAU YEUNG | MAN YEE 9POLL CHI MAN 9POLL | \$1.0000 \$1.0000 | APPOINTED APPOINTED | YES YES | 01/01/12 01/01/12 |
| SOKOLOF SOOD | ANDREW B 9POLL ISHAAN 9POLL | \$1.0000 \$1.0000 | APPOINTED APPOINTED | YES YES | 01/01/12 01/01/12 | YHAP | SURAYA 9POLL | \$1.0000 | APPOINTED | YES | 01/01/12 |
| SOTO | ROCIO 9POLL | \$1.0000 | APPOINTED | YES | 01/01/12 | YOUNG | KELVA A 9POLL | \$1.0000 | APPOINTED | YES | 01/01/12 |
| SPERANZA SPIRITO | ELIZABET 9POLL MICHAEL P 9POLL | \$1.0000 \$1.0000 | APPOINTED APPOINTED | YES YES | 01/01/12 01/22/12 | YOUNG ZAMAN | WAKLIMI Z 9POLL | \$1.0000 | APPOINTED | | 01/01/12 |
| | | \$1.0000 | | YES | | | MOHAMMED W 9POLL | \$1.0000 | APPOINTED | YES YES | 01/01/12 |
| SQUARE | LORRAIN 9POLL | \$1.0000 | APPOINTED | | 01/01/12 | ZAMORA | MOHAMMED W 9POLL KRYSTAL 9POLL | \$1.0000 \$1.0000 | APPOINTED APPOINTED | YES YES | 01/01/12 01/01/12 |
| ST. CLAIR ST. CLAIR | LORRAIN 9POLL DOROTHEA L 9POLL EDWARD O 9POLL | \$1.0000 \$1.0000 \$1.0000 | APPOINTED APPOINTED | YES YES | 01/01/12 01/01/12 | ZAMORA ZIPERSTEIN | | | | YES | |
| ST. CLAIR ST. CLAIR STALEY | LORRAIN 9POLL DOROTHEA L 9POLL EDWARD 0 9POLL JAMES R 9POLL | \$1.0000 \$1.0000 \$1.0000 \$1.0000 | APPOINTED APPOINTED APPOINTED | YES YES YES | 01/01/12 01/01/12 01/01/12 | | KRYSTAL 9POLL | \$1.0000 | APPOINTED | YES YES | 01/01/12 |
| ST. CLAIR ST. CLAIR STALEY STAPLES STERLING | LORRAIN 9POLL DOROTHEA L 9POLL EDWARD 0 9POLL JAMES R 9POLL BRANDON J 9POLL STEPHANI 9POLL | \$1.0000 \$1.0000 \$1.0000 \$1.0000 \$1.0000 \$1.0000 | APPOINTED APPOINTED APPOINTED APPOINTED APPOINTED | YES YES YES YES YES | 01/01/12 01/01/12 01/01/12 01/01/12 01/01/12 | | KRYSTAL 9POLL | \$1.0000 | APPOINTED | YES YES | 01/01/12 01/01/12 |
| ST. CLAIR ST. CLAIR STALEY STAPLES STERLING STEWART | LORRAIN 9POLL DOROTHEA L 9POLL EDWARD 0 9POLL JAMES R 9POLL BRANDON J 9POLL STEPHANI 9POLL PANSY 9POLL | \$1.0000 \$1.0000 \$1.0000 \$1.0000 \$1.0000 \$1.0000 \$1.0000 | APPOINTED APPOINTED APPOINTED APPOINTED APPOINTED APPOINTED | YES YES YES YES | 01/01/12 01/01/12 01/01/12 01/01/12 01/01/12 01/01/12 | ZIPERSTEIN | KRYSTAL 9POLL TOBY R 9POLL | \$1.0000 | APPOINTED | YES YES | 01/01/12 01/01/12 |
| ST. CLAIR ST. CLAIR STALEY STAPLES STERLING STEWART STICH STODDARD | LORRAIN 9POLL DOROTHEA L 9POLL EDWARD 0 9POLL JAMES R 9POLL BRANDON J 9POLL STEPHANI 9POLL PANSY 9POLL ADELE N 9POLL MARILYN J 9POLL | \$1.0000 \$1.0000 \$1.0000 \$1.0000 \$1.0000 \$1.0000 \$1.0000 \$1.0000 \$1.0000 | APPOINTED APPOINTED APPOINTED APPOINTED APPOINTED APPOINTED APPOINTED | YES YES YES YES YES YES YES YES | 01/01/12 01/01/12 01/01/12 01/01/12 01/01/12 01/01/12 01/01/12 01/01/12 | | KRYSTAL 9POLL TOBY R 9POLL | \$1.0000 | APPOINTED | YES YES | 01/01/12 01/01/12 |
| ST. CLAIR ST. CLAIR STALEY STAPLES STERLING STEWART STICH | LORRAIN 9POLL DOROTHEA L 9POLL EDWARD 0 9POLL JAMES R 9POLL BRANDON J 9POLL STEPHANI 9POLL PANSY 9POLL ADELE N 9POLL | \$1.0000 \$1.0000 \$1.0000 \$1.0000 \$1.0000 \$1.0000 \$1.0000 \$1.0000 | APPOINTED APPOINTED APPOINTED APPOINTED APPOINTED APPOINTED APPOINTED | YES YES YES YES YES YES YES | 01/01/12 01/01/12 01/01/12 01/01/12 01/01/12 01/01/12 01/01/12 01/01/12 01/01/12 | ZIPERSTEIN | KRYSTAL 9POLL TOBY R 9POLL | \$1.0000 | APPOINTED | YES YES | 01/01/12 01/01/12 |
| ST. CLAIR ST. CLAIR STALEY STAPLES STERLING STEWART STICH STODDARD STONE STOVALL JR STUVALL JR | LORRAIN 9POLL DOROTHEA L 9POLL EDWARD 0 9POLL JAMES R 9POLL BRANDON J 9POLL STEPHANI 9POLL ADELE N 9POLL MARILYN J 9POLL WILLIE 9POLL GREGORY K 9POLL NICOLE 9POLL | \$1.0000 \$1.0000 \$1.0000 \$1.0000 \$1.0000 \$1.0000 \$1.0000 \$1.0000 \$1.0000 \$1.0000 \$1.0000 \$1.0000 | APPOINTED APPOINTED APPOINTED APPOINTED APPOINTED APPOINTED APPOINTED APPOINTED APPOINTED APPOINTED | YES YES YES YES YES YES YES YES YES YES | 01/01/12 01/01/12 01/01/12 01/01/12 01/01/12 01/01/12 01/01/12 01/01/12 01/01/12 01/01/12 | ZIPERSTEIN | KRYSTAL 9POLL TOBY R 9POLL | \$1.0000 | APPOINTED | YES YES | 01/01/12 01/01/12 |
| ST. CLAIR ST. CLAIR STALEY STAPLES STERLING STEWART STICH STODARD STONE STOVALL JR STUEKEY STUEKEY STUEKES SUAREZ | LORRAIN 9POLL DOROTHEA L 9POLL EDWARD 0 9POLL JAMES R 9POLL STEPHANI 9POLL PANSY 9POLL ADELE N 9POLL MARILYN J 9POLL WILLIE 9POLL GREGORY K 9POLL NICOLE 9POLL KEVIN 9POLL ANGEL 9POLL | \$1.0000 \$1.0000 \$1.0000 \$1.0000 \$1.0000 \$1.0000 \$1.0000 \$1.0000 \$1.0000 \$1.0000 \$1.0000 \$1.0000 \$1.0000 \$1.0000 | APPOINTED APPOINTED APPOINTED APPOINTED APPOINTED APPOINTED APPOINTED APPOINTED APPOINTED APPOINTED APPOINTED APPOINTED | YES YES YES YES YES YES YES YES YES YES | 01/01/12 01/01/12 01/01/12 01/01/12 01/01/12 01/01/12 01/01/12 01/01/12 01/01/12 01/01/12 01/01/12 01/01/12 | ziperstein | KRYSTAL 9POLL TOBY R 9POLL | \$1.0000 \$1.0000 | APPOINTED APPOINTED | YES YES | 01/01/12 01/01/12 |
| ST. CLAIR ST. CLAIR STALEY STAPLES STERLING STEWART STICH STODDARD STONE STOVALL JR STUEKEY STYLES | LORRAIN 9POLL DOROTHEA L 9POLL EDWARD 0 9POLL JAMES R 9POLL BRANDON J 9POLL STEPHANI 9POLL PANSY 9POLL MARILYN J 9POLL MILLIE 9POLL WILLIE 9POLL REGORY K 9POLL NICOLE 9POLL KEVIN 9POLL | \$1.0000 \$1.0000 \$1.0000 \$1.0000 \$1.0000 \$1.0000 \$1.0000 \$1.0000 \$1.0000 \$1.0000 \$1.0000 \$1.0000 | APPOINTED APPOINTED APPOINTED APPOINTED APPOINTED APPOINTED APPOINTED APPOINTED APPOINTED APPOINTED APPOINTED | YES YES YES YES YES YES YES YES YES YES | 01/01/12 01/01/12 01/01/12 01/01/12 01/01/12 01/01/12 01/01/12 01/01/12 01/01/12 01/01/12 01/01/12 | ziperstein | KRYSTAL 9POLL TOBY R 9POLL | \$1.0000 \$1.0000 | APPOINTED APPOINTED | YES YES | 01/01/12 01/01/12 |
| ST. CLAIR ST. CLAIR STALEY STAPLES STERLING STEWART STICH STODARD STONE STOVALL JR STUEKEY STYLES SUAREZ SUAREZ SUAREZ SUMMERS SWIFT | LORRAIN 9POLL DOROTHEA L 9POLL EDWARD 0 9POLL JAMES R 9POLL STEPHANI 9POLL STEPHANI 9POLL ADELE N 9POLL MARILYN J 9POLL GREGORY K 9POLL NICOLE 9POLL KEVIN 9POLL ANGEL 9POLL ANGEL 9POLL MARJORIE I 9POLL CECIL C 9POLL NATALIE A 9POLL | \$1.0000 \$1.0000 \$1.0000 \$1.0000 \$1.0000 \$1.0000 \$1.0000 \$1.0000 \$1.0000 \$1.0000 \$1.0000 \$1.0000 \$1.0000 \$1.0000 \$1.0000 \$1.0000 \$1.0000 | APPOINTED APPOINTED APPOINTED APPOINTED APPOINTED APPOINTED APPOINTED APPOINTED APPOINTED APPOINTED APPOINTED APPOINTED APPOINTED APPOINTED APPOINTED | YES YES YES YES YES YES YES YES YES YES | 01/01/12 01/01/12 01/01/12 01/01/12 01/01/12 01/01/12 01/01/12 01/01/12 01/01/12 01/01/12 01/01/12 01/01/12 01/01/12 01/01/12 01/01/12 | ziperstein | KRYSTAL 9POLL TOBY R 9POLL | \$1.0000 \$1.0000 | APPOINTED APPOINTED | YES YES | 01/01/12 01/01/12 |
| ST. CLAIR ST. CLAIR STALEY STAPLES STERLING STEWART STICH STODDARD STONE STOVALL JR STUEKEY STYLES SUAREZ SUAREZ SUAREZ SUMMERS SWIFT SYEDA SYLVESTER | LORRAIN 9POLL DOROTHEA L 9POLL EDWARD 0 9POLL JAMES R 9POLL BRANDON J 9POLL STEPHANI 9POLL ADELE N 9POLL MARILYN J 9POLL WILLIE 9POLL GREGORY K 9POLL NICOLE 9POLL KEVIN 9POLL ANGEL 9POLL CECIL C 9POLL CECIL C 9POLL UMME-AYE 9POLL UMME-AYE 9POLL | \$1.0000 \$1.0000 \$1.0000 \$1.0000 \$1.0000 \$1.0000 \$1.0000 \$1.0000 \$1.0000 \$1.0000 \$1.0000 \$1.0000 \$1.0000 \$1.0000 \$1.0000 \$1.0000 \$1.0000 \$1.0000 | APPOINTED APPOINTED APPOINTED APPOINTED APPOINTED APPOINTED APPOINTED APPOINTED APPOINTED APPOINTED APPOINTED APPOINTED APPOINTED APPOINTED APPOINTED APPOINTED APPOINTED APPOINTED | YES YES YES YES YES YES YES YES YES YES | 01/01/12 01/01/12 01/01/12 01/01/12 01/01/12 01/01/12 01/01/12 01/01/12 01/01/12 01/01/12 01/01/12 01/01/12 01/01/12 01/01/12 01/01/12 01/01/12 | LATE NOT | KRYSTAL 9POLL TOBY R 9POLL | \$1.0000 \$1.0000 | APPOINTED APPOINTED | YES YES | 01/01/12 01/01/12 |
| ST. CLAIR ST. CLAIR STALEY STAPLES STERLING STEWART STICH STODDARD STODDARD STONE STOVALL JR STUEKEY STUEKEY SUAREZ SUAREZ SUAREZ SUMMERS SWIFT SYEDA | LORRAIN 9POLL DOROTHEA L 9POLL EDWARD 0 9POLL JAMES R 9POLL STEPHANI 9POLL ADELE N 9POLL ADELE N 9POLL MARILYN J 9POLL MARILYN J 9POLL GREGORY K 9POLL GREGORY K 9POLL KEVIN 9POLL ANGEL 9POLL AAGEL 9POLL MARJORIE I 9POLL CECIL C 9POLL NATALIE A 9POLL UMME-AYE 9POLL | \$1.0000 \$1.0000 \$1.0000 \$1.0000 \$1.0000 \$1.0000 \$1.0000 \$1.0000 \$1.0000 \$1.0000 \$1.0000 \$1.0000 \$1.0000 \$1.0000 \$1.0000 \$1.0000 \$1.0000 | APPOINTED APPOINTED APPOINTED APPOINTED APPOINTED APPOINTED APPOINTED APPOINTED APPOINTED APPOINTED APPOINTED APPOINTED APPOINTED APPOINTED APPOINTED APPOINTED | YES YES YES YES YES YES YES YES YES YES | 01/01/12 01/01/12 01/01/12 01/01/12 01/01/12 01/01/12 01/01/12 01/01/12 01/01/12 01/01/12 01/01/12 01/01/12 01/01/12 01/01/12 01/01/12 01/01/12 | LATE NOT SCHOOL C PROCUREMEN | KRYSTAL 9POLL TOBY R 9POLL NCP CONSTRUCTION A T S | \$1.0000 \$1.0000 | APPOINTED APPOINTED | YES YES | 01/01/12 01/01/12 |
| ST. CLAIR ST. CLAIR STALEY STAPLES STERLING STEWART STICH STODDARD STONE STOVALL JR STUEKEY STVLES SUAREZ SUAREZ SUMMERS SWIFT SYEDA SYLVESTER SZERLIP TAI TARTAS | LORRAIN 9POLL DOROTHEA L 9POLL EDWARD 0 9POLL JAMES R 9POLL BRANDON J 9POLL STEPHANI 9POLL ADELE N 9POLL MARILYN J 9POLL WILLIE 9POLL GREGORY K 9POLL NICOLE 9POLL KEVIN 9POLL ANGEL 9POLL CECIL C 9POLL CECIL C 9POLL CECIL C 9POLL UMME-AYE 9POLL UMME-AYE 9POLL VERON 9POLL NATHAN H 9POLL ASHLEY S 9POLL ROSEANN 9POLL | \$1.0000 | APPOINTED | YES YES YES YES YES YES YES YES YES YES | 01/01/12 01/01/12 01/01/12 01/01/12 01/01/12 01/01/12 01/01/12 01/01/12 01/01/12 01/01/12 01/01/12 01/01/12 01/01/12 01/01/12 01/01/12 01/01/12 01/01/12 01/01/12 01/01/12 | LATIE NOT SCHOOL C PROCUREMEN SOLICITATIONS | KRYSTAL 9POLL TOBY R 9POLL NCCP CONSTRUCTION A TT S Services (Other | \$1.0000 \$1.0000 UTHORI • Than Human | APPOINTED APPOINTED FY Services) | YES YES YES | 01/01/12 01/01/12 |
| ST. CLAIR ST. CLAIR STALEY STAPLES STERLING STEWART STICH STODDARD STONE STOVALL JR STUEKEY STUEKEY SUAREZ SUAREZ SUAREZ SUMMERS SWIFT SYEDA SYLVESTER SZERLIP TAI | LORRAIN 9POLL DOROTHEA L 9POLL EDWARD 0 9POLL JAMES R 9POLL STEPHANI 9POLL ADELE N 9POLL ADELE N 9POLL MARILYN J 9POLL MARILYN J 9POLL GREGORY K 9POLL KEVIN 9POLL ANGEL 9POLL ANGEL 9POLL CECIL C 9POLL CECIL C 9POLL NATALIE A 9POLL UMME-AYE 9POLL VERON 9POLL NATHAN H 9POLL ASHLEY S 9POLL | \$1.0000 | APPOINTED | YES YES YES YES YES YES YES YES YES YES | 01/01/12 01/01/12 01/01/12 01/01/12 01/01/12 01/01/12 01/01/12 01/01/12 01/01/12 01/01/12 01/01/12 01/01/12 01/01/12 01/01/12 01/01/12 01/01/12 01/01/12 01/01/12 | LATE NOT SCHOOL C PROCUREMEN SOLICITATIONS | KRYSTAL 9POLL TOBY R 9POLL VCCE CONSTRUCTION A T S Services (Other VE SYSTEMS MAINTENA | \$1.0000 \$1.0000 • Than Human • Than Eservi | APPOINTED APPOINTED FY Services) CES – Competit | YES YES YES | 01/01/12 01/01/12 |
| ST. CLAIR ST. CLAIR STALEY STAPLES STERLING STEWART STICH STODDARD STONE STOVALL JR STUEKEY STVLES SUAREZ SUAREZ SUAREZ SUAREZ SUMMERS SWIFT SYEDA SYLVESTER SZERLIP TAI TARTAS TAVAREZ TAYLOR | LORRAIN 9POLL DOROTHEA L 9POLL EDWARD 0 9POLL JAMES R 9POLL STEPHANI 9POLL STEPHANI 9POLL ADELE N 9POLL MARILYN J 9POLL WILLIE 9POLL GREGORY K 9POLL NICOLE 9POLL KEVIN 9POLL ANGEL 9POLL CECIL C 9POLL CECIL C 9POLL CECIL C 9POLL UMME-AYE 9POLL UMME-AYE 9POLL UMME-AYE 9POLL NATHAN H 9POLL ASHLEY S 9POLL ROSEANN 9POLL BULLY 9POLL BULLY 9POLL BULLY 9POLL | \$1.0000 | APPOINTED | YES YES YES YES YES YES YES YES YES YES | 01/01/12 | ZIPERSTEIN LATIE NOT SCHOOL C PROCUREMEN SOLICITATIONS IT TELEPHON – Judgment req P.M. – For furth | KRYSTAL 9POLL TOBY R 9POLL VCCD CONSTRUCTION A CONSTRUCTION A T S S S Services (Other NE SYSTEMS MAINTENA Uired in evaluating proposa her information please visit | \$1.0000 \$1.0000 UTHORI Than Human ANCE SERVI Ils - PIN# SCA our website: | APPOINTED APPOINTED TY Services) CES – Competit 13-00005R – DU | YES YES YES | 01/01/12 01/01/12 • a3 • d Proposals 12 AT 2:00 |
| ST. CLAIR ST. CLAIR STALEY STAPLES STERLING STEWART STICH STODDARD STONE STOVALL JR STUEKEY STUEKEY STUEKEY SUAREZ SUAREZ SUAREZ SUAREZ SUARES SWIFT SYEDA SYLVESTER SZERLIP TAI TARTAS TAVAREZ TAYLOR TAYLOR TAYLOR | LORRAIN 9POLL DOROTHEA L 9POLL EDWARD 0 9POLL JAMES R 9POLL STEPHANI 9POLL STEPHANI 9POLL ADELE N 9POLL MARILYN J 9POLL MARILYN J 9POLL GREGORY K 9POLL GREGORY K 9POLL KEVIN 9POLL ANGEL 9POLL ANGEL 9POLL MARJORIE I 9POLL CECIL C 9POLL NATALIE A 9POLL UMME-AYE 9POLL VERON 9POLL NATHAN H 9POLL ASHLEY S 9POLL ASHLEY S 9POLL DONATHON 9POLL BILLY 9POLL BILLY 9POLL ERNESTIN B 9POLL MICHAEL P 9POLL SHARON D 9POLL | \$1.0000 | APPOINTED | YES YES YES YES YES YES YES YES YES YES | 01/01/12 | ZIPERSTEIN LATIE NOT SCHOOL C PROCUREMEN SOLICITATIONS IT TELEPHON – Judgment req P.M. – For furth http://www.nycs | KRYSTAL 9POLL TOBY R 9POLL V(C)F CONSTRUCTION A T S S Services (Other UITEN UITEN SUBJECT SUBJ | \$1.0000 \$1.0000 UTHORI Than Human ANCE SERVI Ils - PIN# SCA our website: | APPOINTED APPOINTED TY Services) CES – Competit 13-00005R – DU | YES YES YES | 01/01/12 01/01/12 • a3 • d Proposals 12 AT 2:00 |
| ST. CLAIR ST. CLAIR STALEY STAPLES STERLING STEWART STICH STODDARD STONE STOVALL JR STUEKEY STUEKEY SUAREZ SUAREZ SUAREZ SUMMERS SWIFT SYEDA SYLVESTER SZERLIP TAI TARTAS TAVAREZ TAYLOR TAYLOR TAYLOR TAYLOR TAYLOR | LORRAIN 9POLL DOROTHEA L 9POLL EDWARD 0 9POLL JAMES R 9POLL BRANDON J 9POLL STEPHANI 9POLL ADELE N 9POLL MARILYN J 9POLL WILLIE 9POLL GREGORY K 9POLL NICOLE 9POLL KEVIN 9POLL ANGEL 9POLL CECIL C 9POLL CECIL C 9POLL CECIL C 9POLL CECIL C 9POLL UMME-AYE 9POLL UMME-AYE 9POLL NATHAN H 9POLL ASHLEY S 9POLL ROSEANN 9POLL ROSEANN 9POLL BLLLY 9POLL ERNESTIN B 9POLL ERNESTIN B 9POLL BLLY 9POLL ERNESTIN B 9POLL SHARON D 9POLL ANITA 9POLL ANITA 9POLL | \$1.0000 | APPOINTED | YES YES YES YES YES YES YES YES YES YES | 01/01/12 | LATIF NOT SCHOOL C PROCUREMEN SOLICITATIONS IT TELEPHON – Judgment req P.M. – For furth http://www.nycs default.aspx | KRYSTAL 9POLL TOBY R 9POLL NCCE CONSTRUCTION A S S Services (Other NE SYSTEMS MAINTENA uired in evaluating proposa her information please visit sca.org/Business/Competing | \$1.0000 \$1.0000 UTHORI • Than Human ANCE SERVI Ils - PIN# SCA our website: forBusiness/O | APPOINTED APPOINTED FY Services) CES – Competit 13-00005R – DU pportunitiesfor(| YES YES YES | 01/01/12 01/01/12 • a3 • d Proposals 12 AT 2:00 |
| ST. CLAIR ST. CLAIR STALEY STAPLES STERLING STEWART STICH STODDARD STONE STOVALL JR STOVALL JR STUEKEY STUEKEY STUEKEY SUAREZ SUAREZ SUAREZ SUAREZ SUAREZ SUARES SWIFT SYEDA SYLVESTER SZERLIP TAI TARTAS TAVAREZ TAYLOR TAYLOR TAYLOR TAYLOR TAYLOR TAYLOR TAYLOR TAYLOR TAYLOR TAYLOR | LORRAIN 9POLL DOROTHEA L 9POLL EDWARD 0 9POLL JAMES R 9POLL STEPHANI 9POLL STEPHANI 9POLL ADELE N 9POLL MARILYN J 9POLL GREGORY K 9POLL GREGORY K 9POLL KEVIN 9POLL ANGEL 9POLL ANGEL 9POLL CECIL C 9POLL CECIL C 9POLL CECIL C 9POLL CECIL C 9POLL UMME-AYE 9POLL VERON 9POLL NATALIE A 9POLL NATHAN H 9POLL ASHLEY S 9POLL BILLY 9POLL BILLY 9POLL BILLY 9POLL SHARON D 9POLL | \$1.0000 | APPOINTED | YES YES YES YES YES YES YES YES YES YES | 01/01/12 | ZIPERSTEIN LATIF NOT SCHOOL C PROCUREMEN ■ SOLICITATIONS IT TELEPHON – Judgment req P.M. – For furth http://www.nycs default.aspx The following is | KRYSTAL 9POLL TOBY R 9POLL VCCD CONSTRUCTION A CONSTRUCTION A T S S S Services (Other NE SYSTEMS MAINTENA Uired in evaluating proposa her information please visit | \$1.0000 \$1.0000 UTHORI • Than Human ANCE SERVI Ils - PIN# SCA our website: forBusiness/O | APPOINTED APPOINTED FY Services) CES – Competit 13-00005R – DU pportunitiesfor(| YES YES YES | 01/01/12 01/01/12 • a3 • d Proposals 12 AT 2:00 |
| ST. CLAIR ST. CLAIR STALEY STAPLES STERLING STEWART STICH STODARD STONE STOVALL JR STOVALL JR STUEKEY STVLES SUAREZ SUAREZ SUAREZ SUAREZ SUAREZ SUARES SWIFT SYEDA SYLVESTER SZERLIP TAI TARTAS TAVAREZ TAVLOR TAYLOR TAYLOR TAYLOR TAYLOR TAYLOR TAYLOR TAYLOR TAYLOR TAYLOR TAYLOR | LORRAIN 9POLL DOROTHEA L 9POLL EDWARD 0 9POLL JAMES R 9POLL STEPHANI 9POLL STEPHANI 9POLL MARILYN J 9POLL MARILYN J 9POLL MARILYN J 9POLL GREGORY K 9POLL NICOLE 9POLL KEVIN 9POLL ANGEL 9POLL ANGEL 9POLL CECIL C 9POLL NATALIE A 9POLL UMME-AYE 9POLL VERON 9POLL NATHAN H 9POLL ASHLEY S 9POLL SOLATHON 9POLL BULLY 9POLL ERNESTIN B 9POLL BILLY 9POLL BILLY 9POLL SHARON 0 9POLL | \$1.0000 | APPOINTED | YES YES YES YES YES YES YES YES YES YES | 01/01/12 | LATIE NOT SCHOOL C PROCUREMEN SOLICITATIONS IT TELEPHON – Judgment req P.M. – For furth http://www.nycs default.aspx The following is Avaya | KRYSTAL 9POLL TOBY R 9POLL NCCD CONSTRUCTION A CONSTRUCTION A S S S S S S S S S S S S S S S S S S S | \$1.0000 \$1.0000 UTHORI • Than Human ANCE SERVI Ils - PIN# SCA our website: forBusiness/O | APPOINTED APPOINTED FY Services) CES – Competit 13-00005R – DU pportunitiesfor(| YES YES YES | 01/01/12 01/01/12 • a3 • d Proposals 12 AT 2:00 |
| ST. CLAIR ST. CLAIR STALEY STAPLES STERLING STEWART STICH STODDARD STONE STOVALL JR STOVALL JR STUEKEY STUEKEY STUEKEY SUAREZ SU | LORRAIN 9POLL DOROTHEA L 9POLL EDWARD 0 9POLL JAMES R 9POLL STEPHANI 9POLL STEPHANI 9POLL ADELE N 9POLL MARILYN J 9POLL GREGORY K 9POLL GREGORY K 9POLL KEVIN 9POLL ANGEL 9POLL ANGEL 9POLL CECIL C 9POLL NATALIE A 9POLL UMME-AYE 9POLL UMME-AYE 9POLL VERON 9POLL NATALIE A 9POLL NATALIE A 9POLL NATALIE S 9POLL DONATHON 9POLL SHARDN 9POLL BILLY 9POLL SHARON D 9POLL SHARON D 9POLL SHARON D 9POLL SHARON D 9POLL SHARON 9POLL SHARON 9POLL SHARN 9POLL JASMINE K 9POLL | \$1.00000 \$1.00000\$1.0000 | APPOINTED | YES YES YES YES YES YES YES YES YES YES | 01/01/12 | LATIF NOT SCHOOL C PROCUREMEN SOLICITATIONS IT TELEPHON - Judgment req P.M For furth http://www.nycs default.aspx The following is Avaya Broadview Netw Camelot Commu | KRYSTAL 9POLL TOBY R 9POLL NCCE CONSTRUCTION A S CONSTRUCTION A T S S Services (Other NE SYSTEMS MAINTENA uired in evaluating propose her information please visit sca.org/Business/Competing a list of firms that were on vork Solutions Group unications Group, Inc. | \$1.0000 \$1.0000 UTHORI • Than Human ANCE SERVI Ils - PIN# SCA our website: forBusiness/O | APPOINTED APPOINTED FY Services) CES – Competit 13-00005R – DU pportunitiesfor(| YES YES YES | 01/01/12 01/01/12 • a3 • d Proposals 12 AT 2:00 |
| ST. CLAIR ST. CLAIR ST. CLAIR STAPLES STERLING STEWART STICH STODDARD STONE STOVALL JR STUEKEY STUEKEY SUAREZ SUAREZ SUAREZ SUAREZ SUAREZ SUAREZ SUAREZ SUARES SWIFT SYEDA SYLVESTER SZERLIP TAI TARTAS TAVAREZ TAYLOR THEREY THERESE THOMAS THOMAS | LORRAIN 9POLL DOROTHEA L 9POLL EDWARD 0 9POLL JAMES R 9POLL BRANDON J 9POLL STEPHANI 9POLL STEPHANI 9POLL MARILYN J 9POLL MARILYN J 9POLL WILLIE 9POLL GREGORY K 9POLL NICOLE 9POLL KEVIN 9POLL ANGEL 9POLL ANGEL 9POLL CECIL C 9POLL NATALIE A 9POLL CECIL C 9POLL NATALIE A 9POLL NATALIE A 9POLL NATHAN H 9POLL ASHLEY S 9POLL SOLATHON 9POLL BULLY 9POLL BULLY 9POLL BULLY 9POLL BULLY 9POLL SHARON D 9POLL SHIRLEY A 9POLL SHIRLEY A 9POLL SHIRLEY A 9POLL SHIRLEY A 9POLL SHIRLEY A 9POLL SHIRLEY A 9POLL TUSHAR 9POLL LINDA S 9POLL SIMONE G 9POLL SHOL SHOL SHOL SHIRLEY POLL SIMONE G 9POLL SHOL SPOLL SHOL SPOLL SIMONE G 9POLL | \$1.00000 \$1.00000 \$1.00000 \$1.00000 \$1.00000 \$1.00000 \$1.00000 \$1.00000 \$1.00000 \$1.0000000000 | APPOINTED | YES YES YES YES YES YES YES YES YES YES | 01/01/12 | ZIPERSTEIN LATIE NOT SCHOOL C PROCUREMEN ■ SOLICITATIONS IT TELEPHON – Judgment req P.M. – For furth http://www.nycs default.aspx The following is Avaya Broadview Netw Camelot Commu Casey Systems. | KRYSTAL 9POLL TOBY R 9POLL CONSTRUCTION A CONSTRUCTION A S CONSTRUCTION A T S S S Services (Other S S Services (Other S S Services (Other S S S S S S S S S S S S S S S S S S S | \$1.0000 \$1.0000 UTHORI • Than Human ANCE SERVI Ils - PIN# SCA our website: forBusiness/O | APPOINTED APPOINTED FY Services) CES – Competit 13-00005R – DU pportunitiesfor(| YES YES YES | 01/01/12 01/01/12 • a3 • d Proposals 12 AT 2:00 |
| ST. CLAIR ST. CLAIR STALEY STAPLES STERLING STEWART STICH STODDARD STONE STONE STOVALL JR STUEKEY STUEKEY STUEKEY SUAREZ TAYLOR TAYLOR TAYLOR TAYLOR TAYLOR TAYLOR TAYLOR TAYLOR TAYLOR TAYLOR TAYLOR TAYLOR TAYLOR TAYLOR TAYLOR TAYLOR TAYLOR TAYLOR THAKKER THERESE THOMAS THOMAS THOMPKINS | LORRAIN 9POLL DOROTHEA L 9POLL EDWARD 0 9POLL JAMES R 9POLL STEPHANI 9POLL STEPHANI 9POLL ADELE N 9POLL MARILYN J 9POLL MARILYN J 9POLL GREGORY K 9POLL GREGORY K 9POLL KEVIN 9POLL ANGEL 9POLL ANGEL 9POLL ANGEL 9POLL CECIL C 9POLL NATALIE A 9POLL NATALIE A 9POLL UMME-AYE 9POLL NATHAN H 9POLL ASHLEY S 9POLL ROSEANN 9POLL BILLY 9POLL BILLY 9POLL SHARON D 9POLL SHARON POLL JEREMY M 9POLL JEREMY M 9POLL JEREMY M 9POLL JASMINE K 9POLL SIMONE G 9POLL SIMONE G 9POLL TUSHAR 9POLL SIMONE G 9POLL TESHA V 9POLL | \$1.00000 \$1.00000 \$1.00000 \$1.00000 \$1.00000 \$1.00000 \$1.00000 \$1.0000000000 | APPOINTED | YES YES YES YES YES YES YES YES YES YES | 01/01/12 | LATIE NOT SCHOOL C PROCUREMEN SOLICITATIONS IT TELEPHON – Judgment req: P.M. – For furth http://www.nycs default.aspx The following is Avaya Broadview Netw Camelot Commu Casey Systems, CCC Computer Com/Peripheral: | KRYSTAL 9POLL TOBY R 9POLL NCCD CONSTRUCTION A CONSTRUCTION A S CONSTRUCTION A S S Services (Other S S Services (Other S S S Services (Other S S S S S S S S S S S S S S S S S S S | \$1.0000 \$1.0000 UTHORI • Than Human ANCE SERVI Ils - PIN# SCA our website: forBusiness/O | APPOINTED APPOINTED FY Services) CES – Competit 13-00005R – DU pportunitiesfor(| YES YES YES | 01/01/12 01/01/12 • a3 • d Proposals 12 AT 2:00 |
| ST. CLAIR ST. CLAIR ST. CLAIR STAPLES STERLING STEWART STICH STODDARD STONE STOVALL JR STOVALL JR STUEKEY STUEKEY SUAREZ SUAREZ SUAREZ SUAREZ SUAREZ SUAREZ SUAREZ SUARES SWIFT SYEDA SYLVESTER SZERLIP TAI TARTAS TAVAREZ TAYLOR THOMAS THOMAS THOMAS THOMPSON | LORRAIN 9POLL DOROTHEA L 9POLL EDWARD 0 9POLL JAMES R 9POLL BRANDON J 9POLL STEPHANI 9POLL STEPHANI 9POLL MARILYN J 9POLL MARILYN J 9POLL MARILYN J 9POLL GREGORY K 9POLL NICOLE 9POLL KEVIN 9POLL ANGEL 9POLL CECIL C 9POLL NATALIE A 9POLL CECIL C 9POLL NATALIE A 9POLL NATALIE A 9POLL VERON 9POLL NATHAN H 9POLL ASHLEY S 9POLL JONATHON 9POLL BULLY 9POLL BULLY 9POLL BULLY 9POLL SHARON D 9POLL SHARON D 9POLL SHIRLEY A 9POLL SIMONE G 9POLL SIMONE G 9POLL THOMASEN 9POLL TESHA V 9POLL ASIA R 9POLL | \$1.00000 \$1.00000 \$1.00000 \$1.0000000000 | APPOINTED | YES YES YES YES YES YES YES YES YES YES | 01/01/12 | LATIF NOT SCHOOL C PROCUREMEN SOLICITATIONS IT TELEPHON – Judgment req P.M. – For furth http://www.nycs default.aspx The following is Avaya Broadview Netw Camelot Commu Casey Systems, CCC Computer Com/Peripherali CSDNET, Inc. | KRYSTAL 9POLL TOBY R 9POLL NCE CONSTRUCTION A S CONSTRUCTION A TT s S Services (Other NE SYSTEMS MAINTENA uired in evaluating propose her information please visit sca.org/Business/Competing a list of firms that were on vork Solutions Group unications Group, Inc. CBS Technologies Corp. Center s, Inc. | \$1.0000 \$1.0000 UTHORI • Than Human ANCE SERVI Ils - PIN# SCA our website: forBusiness/O | APPOINTED APPOINTED FY Services) CES – Competit 13-00005R – DU pportunitiesfor(| YES YES YES | 01/01/12 01/01/12 • a3 • d Proposals 12 AT 2:00 |
| ST. CLAIR ST. CLAIR STALEY STAPLES STERLING STEWART STICH STODDARD STONE STOVALL JR STUEKEY STUEKEY STUEKEY SUAREZ | LORRAIN 9POLL DOROTHEA L 9POLL EDWARD 0 9POLL JAMES R 9POLL BRANDON J 9POLL STEPHANI 9POLL ADELE N 9POLL MARILYN J 9POLL WILLIE 9POLL GREGORY K 9POLL MILLIE 9POLL KEVIN 9POLL ANGEL 9POLL CECIL C 9POLL CECIL C 9POLL CECIL C 9POLL UMME-AYE 9POLL UMME-AYE 9POLL ASHLEY S 9POLL ASHLEY S 9POLL ROSEANN 9POLL ASHLEY S 9POLL BLLY 9POLL ERNESTIN B 9POLL BLLY 9POLL SHARON D 9POLL SHARON D 9POLL SHARON D 9POLL SHARON D 9POLL SHARON D 9POLL SHARON 9POLL SHARON 9POLL SHARON 9POLL SHARON 9POLL SHARON 9POLL SHARON 9POLL SHARON 9POLL SHARON 9POLL SHARON 9POLL JEREMY M 9POLL JASMINE K 9POLL JASMINE K 9POLL SIMONE G 9POLL TESHA V 9POLL TESHA V 9POLL ASIL 9POLL SIMONE G 9POLL TESHA V 9POLL ASIL 9POLL SARON 9POLL | \$1.00000 \$1.00000 \$1.00000 \$1.0000000000 | APPOINTED | YES YES YES YES YES YES YES YES YES YES | 01/01/12 | LATIF NOT SCHOOL C PROCUREMEN SOLICITATIONS IT TELEPHON – Judgment req P.M. – For furth http://www.nycs default.aspx The following is Avaya Broadview Netw Camelot Commu Casey Systems, CCC Computer Com/Peripherali CSDNET, Inc. | KRYSTAL 9POLL TOBY R 9POLL NCE CONSTRUCTION A S CONSTRUCTION A TT s S Services (Other NE SYSTEMS MAINTENA uired in evaluating propose her information please visit sca.org/Business/Competing a list of firms that were on vork Solutions Group unications Group, Inc. CBS Technologies Corp. Center s, Inc. | \$1.0000 \$1.0000 UTHORI • Than Human ANCE SERVI Ils - PIN# SCA our website: forBusiness/O | APPOINTED APPOINTED FY Services) CES – Competit 13-00005R – DU pportunitiesfor(| YES YES YES | 01/01/12 01/01/12 • a3 • d Proposals 12 AT 2:00 |
| ST. CLAIR ST. CLAIR ST. CLAIR STAPLES STERLING STEWART STICH STODDARD STONE STOVALL JR STUEKEY STUEKEY SUAREZ SUAR | LORRAIN 9POLL DOROTHEA L 9POLL EDWARD 0 9POLL JAMES R 9POLL BRANDON J 9POLL STEPHANI 9POLL DARSY 9POLL ADELE N 9POLL MARILYN J 9POLL MARILYN J 9POLL GREGORY K 9POLL NICOLE 9POLL KEVIN 9POLL ANGEL 9POLL CECIL C 9POLL NATALIE A 9POLL CECIL C 9POLL NATALIE A 9POLL VERON 9POLL NATHAN H 9POLL ASHLEY S 9POLL VERON 9POLL SHLY 9POLL BULLY 9POLL BULLY 9POLL BULLY 9POLL SHARON 0 9POLL SHIRLEY A 9POLL SASIA R 9POLL ASIA R 9POLL ASIA R 9POLL ASIA R 9POLL ASIA R 9POLL ARNOLD 9POLL ARNOLD 9POLL | \$1.00000 \$1.00000 \$1.00000 \$1.0000000000 | APPOINTED | YES YES YES YES YES YES YES YES YES YES | 01/01/12 | LATIE NOT SCHOOL C PROCUREMEN SOLICITATIONS IT TELEPHON – Judgment req P.M. – For furth http://www.nycs default.aspx The following is Avaya Broadview Netw Camelot Commu Casey Systems, CCC Computer Com/Peripheral CSDNET, Inc. Custom Comput Data Industries DynTek Service | KRYSTAL 9POLL TOBY R 9POLL NCCP CONSTRUCTION A CONSTRUCTION A CONSTRUCTION CONSTRUCTION CONSTRUCTION A CONSTRUC | \$1.0000 \$1.0000 UTHORI • Than Human ANCE SERVI Ils - PIN# SCA our website: forBusiness/O | APPOINTED APPOINTED FY Services) CES – Competit 13-00005R – DU pportunitiesfor(| YES YES YES | 01/01/12 01/01/12 • a3 • d Proposals 12 AT 2:00 |
| ST. CLAIR ST. CLAIR ST. CLAIR STAPLES STERLING STEWART STICH STODDARD STOVALL JR STOVALL JR STUEKEY STUEKEY STUEKEY SUAREZ SUAREZ SUAREZ SUAREZ SUAREZ SUAREZ SUARES SUFT SYEDA SYLVESTER SZERLIP TAI TATAS TAVLOR TAYLOR THOMAS THOMAS THOMAS THOMAS THOMPSON THOMPSON THOMPSON THORPE TINED TOMAS TORRES | LORRAIN 9POLL DOROTHEA L 9POLL EDWARD 0 9POLL JAMES R 9POLL BRANDON J 9POLL STEPHANI 9POLL ADELE N 9POLL MARILYN J 9POLL WILLIE 9POLL GREGORY K 9POLL KEVIN 9POLL ANGEL 9POLL CECIL C 9POLL CECIL C 9POLL CECIL C 9POLL CECIL C 9POLL UMME-AYE 9POLL UMME-AYE 9POLL ASHLEY S 9POLL ASHLEY S 9POLL ROSEANN 9POLL ASHLEY S 9POLL BILLY 9POLL ERNESTIN B 9POLL BILLY 9POLL BILLY 9POLL SHARON D 9POLL SHARON D 9POLL SHARON D 9POLL SHARON S 9POLL JASMINE K 9POLL JASMINE K 9POLL JASMINE K 9POLL JASMINE K 9POLL SIMONE G 9POLL SIMONE G 9POLL ASHLA 9POLL ASHLA 9POLL JASMINE K 9POLL JASMINE K 9POLL ASIA 9POLL ASIA 9POLL JASMINE K 9POLL JASMINE K 9POLL ASIA 8 9POLL ASIA 9POLL ASIA 9POLL ASIA 9POLL JOSEFINA 9POLL LEONA 9POLL LEONA 9POLL LEONA 9POLL LEONA 9POLL | \$1.00000 \$1.00000 \$1.00000 \$1.0000000000 | APPOINTED | YES YES YES YES YES YES YES YES YES YES | 01/01/12 | LATIF NOT SCHOOL C PROCUREMEN SOLICITATIONS IT TELEPHON – Judgment req P.M. – For furth http://www.nycs default.aspx The following is Avaya Broadview Netw Camelot Commu Casey Systems, CCC Computer Com/Peripheral CSDNET, Inc. Custom Comput Data Industries DynTek Service Heavy Water, L | KRYSTAL 9POLL TOBY R 9POLL NCCP CONSTRUCTION A CONSTRUCTION A T S CONSTRUCTION A T S CONSTRUCTION A T S CONSTRUCTION A T S S CONSTRUCTION A T S S CONSTRUCTION A CONSTRUCTION A S CONSTRUCTION A S CONSTRUCTION A S CONSTRUCTION A S CONSTRUCTION A S CONSTRUCTION A S CONSTRUCTION A S CONSTRUCTION A S CONSTRUCTION A CONSTRUCTION A CONSTRUCT | \$1.0000 \$1.0000 UTHORI • Than Human ANCE SERVI Ils - PIN# SCA our website: forBusiness/O | APPOINTED APPOINTED FY Services) CES – Competit 13-00005R – DU pportunitiesfor(| YES YES YES | 01/01/12 01/01/12 • a3 • d Proposals 12 AT 2:00 |
| ST. CLAIR ST. CLAIR ST. CLAIR STAPLES STERLING STEWART STICH STODDARD STONE STOVALL JR STUEKEY STUEKEY SUAREZ SUAREZ SUAREZ SUAREZ SUAREZ SUAREZ SUAREZ SUAREZ SUARES SWIFT SYEDA SYLVESTER SZERLIP TAI TARTAS TAVAREZ TAYLOR THERS THOMAS THOMAS THOMPSON | LORRAIN 9POLL DOROTHEA L 9POLL EDWARD 0 9POLL JAMES R 9POLL BRANDON J 9POLL STEPHANI 9POLL STEPHANI 9POLL MARILYN J 9POLL MARILYN J 9POLL MARILYN J 9POLL KEVIN 9POLL KEVIN 9POLL ANGEL 9POLL MARJORIE I 9POLL CECIL C 9POLL NATALIE A 9POLL CECIL C 9POLL NATALIE A 9POLL VERON 9POLL NATHAN H 9POLL ASHLEY S 9POLL VERON 9POLL SHARON 9POLL BULLY 9POLL BULLY 9POLL SHARON 9POLL SHIRLEY A 9POLL SIMONE G 9POLL SIMONE G 9POLL SIMONE G 9POLL ASIA R 9POLL ASIA R 9POLL ASIA R 9POLL ASIA POLL ARNOLD 9POLL LASHAWON 9POLL LASHAWON 9POLL LASHAWON 9POLL LEONA 9POLL LILLIAN 9POLL RAQUEL 9POLL | \$1.0000 | APPOINTED | YES YES YES YES YES YES YES YES YES YES | 01/01/12 | ILATIF NOT SCHOOL C PROCUREMEN SOLICITATIONS IT TELEPHON - Judgment req P.M For furth http://www.nycs default.aspx The following is Avaya Broadview Netw Camelot Computer Com/Peripherali CSDNET, Inc. Custom Computer Data Industries DynTek Service Heavy Water, L Integration Part | KRYSTAL 9POLL TOBY R 9POLL NCCP CONSTRUCTION A CONSTRUCTION A T S CONSTRUCTION A T S CONSTRUCTION A T S CONSTRUCTION A T S S CONSTRUCTION A T S S CONSTRUCTION A CONSTRUCTION A S CONSTRUCTION A S CONSTRUCTION A S CONSTRUCTION A S CONSTRUCTION A S CONSTRUCTION A S CONSTRUCTION A S CONSTRUCTION A S CONSTRUCTION A CONSTRUCTION A CONSTRUCT | \$1.0000 \$1.0000 UTHORI UTHORI NCE SERVI Is - PIN# SCA our website: forBusiness/O the distributio | APPOINTED APPOINTED FY Services) CES – Competit 13-00005R – DU pportunitiesfor on list: | YES YES YES | 01/01/12 01/01/12 • a3 • d Proposals 12 AT 2:00 |
| ST. CLAIR ST. CLAIR STALEY STAPLES STERLING STEWART STICH STODDARD STONE STOVALL JR STUEKEY STUEKEY STUEKEY SUAREZ SUAREZ SUAREZ SUAREZ SUARES SUARES SUARES SUARES SUARES SUARES TAVARES TAVARES TAVARES TAVLOR TAYLOR THOMAS THOMAS THOMPSON THOMPSON THOMPSON THOMPSON THOMPSON THOMPSON THOMPSON THOMPSON THORPE TINED TORRES TORRES TORRES TORRES TORRES TORRES TORMAN | LORRAIN 9POLL DOROTHEA L 9POLL EDWARD 0 9POLL JAMES R 9POLL BRANDON J 9POLL STEPHANI 9POLL ADELE N 9POLL MARILYN J 9POLL WILLIE 9POLL GREGORY K 9POLL MARILYN 9POLL KEVIN 9POLL ANGEL 9POLL CECIL C 9POLL CECIL C 9POLL CECIL C 9POLL UMME-AYE 9POLL VERON 9POLL NATALIE A 9POLL UME-AYE 9POLL SHARON 9POLL ASHLEY S 9POLL ROSEANN 9POLL BLLY 9POLL ERNESTIN B 9POLL BLLY 9POLL BLLY 9POLL SHARON 0 9POLL SHARON 9POLL SIMONE G 9POLL JASMINE K 9POLL JASMINE K 9POLL SIMONE G 9POLL ANITA 9POLL SIMONE G 9POLL ASIA R 9POLL ASIA POLL AROUD 9POLL AROUL 9POLL AROUL 9POLL AROUL 9POLL RAQUEL 9POLL STEFAN K 9POLL | \$1.00000 \$1.00000 \$1.00000 \$1.00000 \$1.0000000000 | APPOINTED | YES YES YES YES YES YES YES YES YES YES | 01/01/12 | LATIE NOT SCHOOL C PROCUREMEN SOLICITATIONS IT TELEPHON – Judgment req P.M. – For furth http://www.nycs default.aspx The following is Avaya Broadview Netw Camelot Commut Casey Systems, CCC Computer Com/Peripheral CSDNET, Inc. Custom Comput Data Industries DynTek Service Heavy Water, L Integration Part Johnston GP Ind | KRYSTAL 9POLL TOBY R 9POLL NCCD CONSTRUCTION A CONSTRUCTION A CONSTRUCTION CONSTRUCTION CONSTRUCTION A CONSTRUC | \$1.0000 \$1.0000 UTHORI • Than Human ANCE SERVI Ils - PIN# SCA our website: forBusiness/O the distribution the distribution | APPOINTED APPOINTED FY Services) CES – Competit 13-00005R – DU pportunitiesfor on list: | YES YES YES | 01/01/12 01/01/12 • a3 • d Proposals 12 AT 2:00 |
| ST. CLAIR ST. CLAIR ST. CLAIR STAPLES STERLING STEWART STICH STODDARD STONE STOVALL JR STUEKEY STUEKEY SUAREZ SUARES SWIFT TAILOR TAYLOR THOMAS THOMAS THOMPSON THOMPSON THORPSON THOMAS TORRES TAYLOR TAYLOR TAYLOR TAYLOR THON THOMAS TORRES TAYLOR TAYLOR TAYLOR THOMAS TORRES TAYLOR TAYLOR TAYLOR TAYLOR TAYLOR TAYLOR THOMAS TORRES TAYLOR TAYLOR TAYLOR TAYLOR TAYLOR TAYLOR TAYLOR THOMAS TORRES TAYLOR | LORRAIN 9POLL DOROTHEA L 9POLL EDWARD 0 9POLL JAMES R 9POLL BRANDON J 9POLL STEPHANI 9POLL ADELE N 9POLL MARILYN J 9POLL MARILYN J 9POLL GREGORY K 9POLL NICOLE 9POLL KEVIN 9POLL ANGEL 9POLL CECIL C 9POLL NATALIE A 9POLL CECIL C 9POLL NATALIE A 9POLL VERON 9POLL VERON 9POLL NATHAN H 9POLL ASHLEY S 9POLL JONATHON 9POLL BILLY 9POLL BILLY 9POLL BILLY 9POLL SHARON D 9POLL SHIRLEY A 9POLL JEREMY M 9POLL SHIRLEY A 9POLL JASMINE K 9POLL JASMINE M 9POLL JASMINE M 9POLL JASMINE M 9POLL JASMINE M 9POLL JASHAWON 9POLL LINDA S 9POLL LASHAWON 9POLL ASIA R 9POLL ASIA R 9POLL ASIA R 9POLL ASIA R 9POLL ASIA R 9POLL AROLD 9POLL AROLD 9POLL AROLD 9POLL RAQUEL 9POLL RAQUEL 9POLL STEFAN K 9POLL STEFAN K 9POLL STEFAN K 9POLL | \$1.00000 \$1.00000 \$1.00000 \$1.00000 \$1.00000 \$1.00000 \$1.000000 \$1.00000 \$1.00000 \$1.0000000000 | APPOINTED | YES YES YES YES YES YES YES YES YES YES | 01/01/12 | LATIE NOT SCHOOL C PROCUREMEN SOLICITATIONS IT TELEPHON – Judgment req P.M. – For furth http://www.nycs default.aspx The following is Avaya Broadview Netw Camelot Commu Casey Systems, CCC Computer Com/Peripheral CSDNET, Inc. Custom Comput Data Industries DynTek Service Heavy Water, L Integration Part Johnston GP Ind Lucille Maud Cc | KRYSTAL 9POLL TOBY R 9POLL TOBY R 9POLL CONSTRUCTION A CONSTRUCTION A T S CONSTRUCTION A T S CONSTRUCTION A T S S CONSTRUCTION A T S S CONSTRUCTION A T S S CONSTRUCTION A CONSTRUCTION A S CONSTRUCTION A S CONSTRUCTION A S CONSTRUCTION A S CONSTRUCTION A S S CONSTRUCTION A S S CONSTRUCTION A S S CONSTRUCTION A S CONSTRUCTION A S S CONSTRUCTION A S S C CONSTRUCTION A S S C C C C S S C C C S S C C S S C C S S C C S S C C S S C C S C S C S C C S S C C S C C S C S C S C S C S C S C S C S C S C S C S S C S C S S C S S C S S C S | \$1.0000 \$1.0000 UTHORI UTHORI US - PIN# SCA our website: forBusiness/O the distribution the distribution | APPOINTED APPOINTED FY Services) CES – Competit 13-00005R – DU pportunitiesfor on list: | YES YES YES | 01/01/12 01/01/12 • a3 d Proposals 12 AT 2:00 ts/Pages/ |
| ST. CLAIR ST. CLAIR STALEY STAPLES STERLING STEWART STICH STODDARD STOVAL STOVAL STOVAL STOVAL STUEKEY STUEKEY STUEKEY SUAREZ SUARES SU | LORRAIN 9POLL DOROTHEA L 9POLL EDWARD 0 9POLL JAMES R 9POLL BRANDON J 9POLL STEPHANI 9POLL ADELE N 9POLL MARILYN J 9POLL WILLIE 9POLL GREGORY K 9POLL MARILYN 9POLL KEVIN 9POLL ANGEL 9POLL CECIL C 9POLL CECIL C 9POLL CECIL C 9POLL MARJORIE I 9POLL CECIL C 9POLL UMME-AYE 9POLL VERON 9POLL ASHLEY S 9POLL ASHLEY S 9POLL ROSEANN 9POLL BLLY 9POLL BLLY 9POLL CECIL POLL VERON 9POLL NATHAN H 9POLL ASHLEY S 9POLL CON JONATHON 9POLL BLLY 9POLL BLLY 9POLL SHARON D 9POLL SHARON D 9POLL SHARON D 9POLL SHARON D 9POLL SHARON POLL SHARON 9POLL SHARE 9POLL SHARON 9POLL SHARE 9POLL SHARON 9POLL SHARE 9POLL SIMONE G 9POLL JASMINE K 9POLL JASMINE K 9POLL SIMONE G 9POLL ASIA R 9POLL ASIA R 9POLL ASIA R 9POLL SIMONE G 9POLL ASIA R 9POLL SHAQUANA M 9POLL SHAQUEL 9POLL ARQUEL 9POLL INCLA 9POLL STEFAN K 9POLL STEFAN K 9POLL CYNTHIA 9POLL CYNTHIA 9POLL | \$1.00000 \$1.00000 \$1.00000 \$1.00000 \$1.00000000 \$1.00000 \$1.0000000000 | APPOINTED | YES YES YES YES YES YES YES YES YES YES | 01/01/12 | ILATIF NOT SCHOOL C PROCUREMEN SOLICITATIONS IT TELEPHON – Judgment req P.M. – For furth http://www.nycs default.aspx The following is Avaya Broadview Netw Camelot Commu Casey Systems, CCC Computer Com/Peripheral CSDNET, Inc. Custom Comput Data Industries DynTek Service Heavy Water, L Integration Part Johnston GP Int Lucille Maud CC MCI Communic Network Voice a | KRYSTAL 9POLL TOBY R 9POLL NCCD CONSTRUCTION A CONSTRUCTION A CONSTRUCTION CONSTRUCTION CONSTRUCTION A CONSTRUC | \$1.0000 \$1.0000 UTHORI • Than Human ANCE SERVI Ils - PIN# SCA our website: forBusiness/O the distribution the distribution | APPOINTED APPOINTED FY Services) CES – Competit 13-00005R – DU pportunitiesfor on list: | YES YES YES | 01/01/12 01/01/12 • a3 d Proposals 12 AT 2:00 ts/Pages/ |
| ST. CLAIR ST. CLAIR STALEY STAPLES STERLING STEWART STICH STODDARD STONE STOVALL JR STUEKEY STVIES SUAREZ SUAREZ SUAREZ SUAREZ SUAREZ SUARES SWIFT SYEDA SYLVESTER SZERLIP TAI TARTAS TAVAREZ TAVLOR TAYLOR THOLAKIAN TERRY THAKKER THOMAS THOMAS THOMAS THOMPSON | LORRAIN 9POLL DOROTHEA L 9POLL DOROTHEA L 9POLL EDWARD 0 9POLL JAMES R 9POLL BRANDON J 9POLL STEPHANI 9POLL ADELE N 9POLL MARILYN J 9POLL MARILYN J 9POLL GREGORY K 9POLL NICOLE 9POLL ANGEL 9POLL ANGEL 9POLL ANGEL 9POLL CECIL C 9POLL NATALIE A 9POLL CECIL C 9POLL NATALIE A 9POLL NATALIE A 9POLL NATALIE A 9POLL NATHAN H 9POLL ASHLEY S 9POLL JONATHON 9POLL JONATHON 9POLL BILLY 9POLL BILLY 9POLL SHARON D 9POLL SHARON D 9POLL SHARON D 9POLL SHARON D 9POLL JEREMY M 9POLL JEREMY M 9POLL JEREMY M 9POLL JEREMY M 9POLL JASMINE K 9POLL JASMINE M 9POLL JASMINE M 9POLL ANIA 9POLL ANIA 9POLL ANIA 9POLL ANIA 9POLL ANIA 9POLL ANICHELLE 9POLL NICHELLE 9POLL STEFAN K 9POLL INOLA 9POLL STEFAN K 9POLL NICHELLE 9POLL STEFAN K 9POLL STEFAN K 9POLL NICHELLE 9POLL STEFAN K 9POLL STEFAN Y 9P | \$1.00000 \$1.00000 \$1.00000 \$1.00000 \$1.00000 \$1.00000 \$1.000000 \$1.00000 \$1.00000 \$1.0000000000 | APPOINTED | YES YES YES YES YES YES YES YES YES YES | 01/01/12 | LATIE NOT SCHOOL C PROCUREMEN SOLICITATIONS IT TELEPHON – Judgment req P.M. – For furth http://www.nycs default.aspx The following is Avaya Broadview Netw Camelot Commu Casey Systems, CCC Computer Com/Peripheral CSDNET, Inc. Custom Comput Data Industries DynTek Service Heavy Water, L Integration Part Johnston GP Im Lucille Maud Cd MCI Communic Network Voice a NextiraOne, LL Nortel | KRYSTAL 9POLL TOBY R 9POLL NCCD CONSTRUCTION A CONSTRUCTION A CONS | \$1.0000 \$1.0000 UTHORI • Than Human ANCE SERVI Ils - PIN# SCA our website: forBusiness/O the distribution the distribution | APPOINTED APPOINTED FY Services) CES – Competit 13-00005R – DU pportunitiesfor on list: | YES YES YES | 01/01/12 01/01/12 • a3 d Proposals 12 AT 2:00 ts/Pages/ |
| ST. CLAIR ST. CLAIR STALEY STAPLES STERLING STEWART STICH STODDARD STONE STOVALL JR STOVALL JR STUEKEY STUEKEY STUEKEY SUAREZ SUARES SU | LORRAIN 9POLL DOROTHEA L 9POLL EDWARD 0 9POLL JAMES R 9POLL BRANDON J 9POLL STEPHANI 9POLL ADELE N 9POLL MARILYN J 9POLL WILLIE 9POLL GREGORY K 9POLL MARILYN 9POLL KEVIN 9POLL ANGEL 9POLL CECIL C 9POLL CECIL C 9POLL CECIL C 9POLL UMME-AYE 9POLL UMME-AYE 9POLL ASHLEY S 9POLL ASHLEY S 9POLL ROSEANN 9POLL ASHLEY S 9POLL BILLY 9POLL BILLY 9POLL CECIL POLL NATHAN H 9POLL ASHLEY S 9POLL BILLY 9POLL SHARON D 9POLL SHARON D 9POLL SHARON D 9POLL SHARON D 9POLL SHARON POLL SHARON S 9POLL SHARON S 9POLL SIMONE G 9POLL SIMONE G 9POLL SIMONE G 9POLL SIMONE G 9POLL SIMONE G 9POLL SIMONE G 9POLL SIMONE S 9POLL SANA 9POLL SHAQUANA M 9POLL SHAQUANA 9POLL SHAQUEL 9POLL STEFAN K 9POLL STEFAN K 9POLL STEFAN K 9POLL CYNTHIA 9POLL ANITA P 9POLL ANITA P 9POLL ANITA P 9POLL SHAREEN R 9POLL SHARE N 9POLL STEFAN K 9POLL STEFAN K 9POLL STEFAN F 9POLL SHIREEN F 9POLL SHIREEN F 9POLL | \$1.00000 \$1.0000 \$1.00000 \$1.000000000 | APPOINTED | YES YES YES YES YES YES YES YES YES YES | 01/01/12 | LATIE NOT SCHOOL C PROCUREMEN SOLICITATIONS IT TELEPHON – Judgment req: P.M. – For furth http://www.nycs default.aspx The following is Avaya Broadview Netw Camelot Commu Casey Systems, CCC Computer Com/Peripheral: CSDNET, Inc. Custom Comput Data Industries DynTek Service Heavy Water, L Integration Part Johnston GP Ind Lucille Maud Cc MCI Communic Network Voice a NextiraOne, LL Nortel Shared Technolo | KRYSTAL 9POLL TOBY R 9POLL TOBY R 9POLL CONSTRUCTION A CONSTRUCTION A CONSTRUCTIN | \$1.0000 \$1.0000 UTHORI • Than Human ANCE SERVI Ils - PIN# SCA our website: forBusiness/O the distribution the distribution | APPOINTED APPOINTED FY Services) CES – Competit 13-00005R – DU pportunitiesfor on list: | YES YES YES | 01/01/12 01/01/12 • a3 d Proposals 12 AT 2:00 ts/Pages/ |
| ST. CLAIR ST. CLAIR ST. CLAIR STAPLES STERLING STEWART STICH STODDARD STONE STOVALL JR STUEKEY STULES SUAREZ SUAREZ SUAREZ SUAREZ SUAREZ SUAREZ SUARES SWIFT SYEDA SYLVESTER SZERLIP TAI TATAS TAVLOR TAYLOR THOMAS THOMAS TOMAS TORES TORES TORES TAYLOR TYLER T | LORRAIN 9POLL DOROTHEA L 9POLL DOROTHEA L 9POLL EDWARD 0 9POLL STEPHANI 9POLL STEPHANI 9POLL MARILYN J 9POLL MARILYN J 9POLL MARILYN J 9POLL MARILYN J 9POLL KEVIN 9POLL ADGEL 9POLL KEVIN 9POLL ANGEL 9POLL ANGEL 9POLL CECIL C 9POLL NATALIE A 9POLL UMME-AYE 9POLL VERON 9POLL NATHAN H 9POLL ASHLEY S 9POLL SHARON 9POLL SHARON 9POLL BILLY 9POLL BILLY 9POLL SHARON 9POLL SHARON 9POLL SHARON 9POLL SHIRLEY A 9POLL SHIRLEY A 9POLL SHIRLEY A 9POLL SHIRLEY A 9POLL SHIRLEY A 9POLL SHIRLEY A 9POLL SHARON 9POLL SHIRLEY A 9POLL SHARON 9POLL SHARON 9POLL SHAQUANA M 9POLL ASIA R 9POLL ASIA R 9POLL ARAOLD 9POLL ARAOLD 9POLL ARAOLD 9POLL ARAOLD 9POLL ARAOLD 9POLL SHAQUANA M 9POLL ARAOLA 9POLL CUNTHIA 9POLL ANITA 9POLL | \$1.00000 \$1.00 | APPOINTED | YES YES YES YES YES YES YES YES YES YES | 01/01/12 | LATIF NOT SCHOOL C PROCUREMEN SOLICITATIONS SOLICITATIONS IT TELEPHON – Judgment req P.M. – For furth http://www.nycs default.aspx The following is Avaya Broadview Netw Camelot Commu Casey Systems, CCC Computer Com/Peripheralt CSDNET, Inc. Custom Comput Data Industries DynTek Service Heavy Water, L Integration Part Johnston GP Im Lucille Maud Co MCI Communic Network Voice a NextiraOne, LL Nortel Subscriber Tech | KRYSTAL 9POLL TOBY R 9POLL TOBY R 9POLL CONSTRUCTION A CONSTRUCTION A CONSTRUCTIN | \$1.0000 \$1.0000 UTHORI • Than Human ANCE SERVI Ils - PIN# SCA our website: forBusiness/O the distribution the distribution | APPOINTED APPOINTED FY Services) CES – Competit 13-00005R – DU pportunitiesfor on list: | YES YES YES | 01/01/12 01/01/12 • a3 d Proposals 12 AT 2:00 ts/Pages/ |
| ST. CLAIR ST. CLAIR STALEY STAPLES STERLING STEWART STICH STODDARD STONE STOVALL JR STUEKEY STUEKEY STUEKEY STUEKES SUAREZ TAYLOR TOMAS THOMAS THOMPSON THOMPSO | LORRAIN 9POLL DOROTHEA L 9POLL DOROTHEA L 9POLL EDWARD 0 9POLL STEPHANI 9POLL STEPHANI 9POLL ADELE N 9POLL MARILYN J 9POLL WILLIE 9POLL GREGORY K 9POLL KEVIN 9POLL ANGEL 9POLL CECIL C 9POLL CECIL C 9POLL CECIL C 9POLL MARJORIE I 9POLL CECIL C 9POLL UMME-AYE 9POLL UMME-AYE 9POLL ASHLEY S 9POLL ASHLEY S 9POLL ROSEANN 9POLL ASHLEY S 9POLL BILLY 9POLL ERNESTIN B 9POLL SHARON D 9POLL SHARON D 9POLL SHARON D 9POLL SHARON S 9POLL SIMONE G 9POLL SIMONE G 9POLL SIMONE G 9POLL SIMONE G 9POLL SANA 9POLL SANA 9POLL SANA 9POLL SANA 9POLL SANA 9POLL SANA 9POLL SANA 9POLL SANA 9POLL SHAQUANA M 9POLL SHAQUANA M 9POLL STEFAN K 9POLL STEFAN K 9POLL NICHELLE 9POLL STEFAN K 9POLL STEFAN K 9POLL STEFAN K 9POLL STEFAN F 9POLL STEFAN F 9POLL ANITA 9POLL STEFAN F 9POLL | \$1.00000 \$1.0000 \$1.00000 \$1.0 | APPOINTED | YES YES YES YES YES YES YES YES YES YES | 01/01/12 | LATIF NOT SCHOOL C PROCUREMEN SOLICITATIONS IT TELEPHON – Judgment req P.M. – For furth http://www.nycs default.aspx The following is Avaya Broadview Netw Camelot Commu Casey Systems, CCC Computer Com/Peripheral CSDNET, Inc. Custom Comput Data Industries DynTek Service Heavy Water, L Integration Part Johnston GP Int Lucille Maud Co MCI Communic Network Voice a NextiraOne, LL Nortel Shared Technold Subscriber Tech | KRYSTAL 9POLL TOBY R 9POLL TOBY R 9POLL CONSTRUCTION A CONSTRUCTION A CONSTRUCTIN | \$1.0000 \$1.0000 UTHORI • Than Human ANCE SERVI Ils - PIN# SCA our website: forBusiness/O the distribution the distribution | APPOINTED APPOINTED FY Services) CES – Competit 13-00005R – DU pportunitiesfor on list: | YES YES YES | 01/01/12 01/01/12 • a3 d Proposals 12 AT 2:00 ts/Pages/ |
| ST. CLAIR ST. CLAIR ST. CLAIR STAPLES STERLING STEWART STICH STODDARD STONE STOVALL JR STUEKEY STULES SUAREZ SUAREZ SUAREZ SUAREZ SUAREZ SUAREZ SUARES SWIFT SYEDA SYLVESTER SZERLIP TAI TARTAS TAVLOR TAYLOR THOMAS THOMAS TORES TORES TORES TORES TAYLOR TYLER TY | LORRAIN 9POLL DOROTHEA L 9POLL EDWARD 0 9POLL JAMES R 9POLL BRANDON J 9POLL STEPHANI 9POLL STEPHANI 9POLL MARILYN J 9POLL MARILYN J 9POLL MARILYN J 9POLL KEVIN 9POLL ADGEL 9POLL KEVIN 9POLL ANGEL 9POLL ANGEL 9POLL CECIL C 9POLL NATALIE A 9POLL CECIL C 9POLL NATALIE A 9POLL NATALIE A 9POLL NATALIE 9POLL NATHAN H 9POLL ASHLEY S 9POLL SOL JONATHON 9POLL BILLY 9POLL BILLY 9POLL SHARON 0 9POLL SHARON 0 9POLL SHIRLEY A 9POLL SHAQUANA M 9POLL ASIA R 9POLL ASIA R 9POLL ASIA R 9POLL ASIA POLL SHAQUANA M 9POLL ASIA POLL ANITA 9POLL ANITA 9POLL ANITA 9POLL ASIA R 9POLL ASIA R 9POLL ASIA R 9POLL ASIA POLL ASIA POLL ASIA POLL ANITA 9POLL ANITA 9POLL ANITA 9POLL ANITA 9POLL ANITA 9POLL CYNTHIA 9POLL ANITA 9POLL ANITA 9POLL SHIREEN R 9POLL ANITA 9POLL ANITA 9POLL SHIREEN R 9POLL ANITA 9POLL | \$1.0000 \$1.000 | APPOINTED | YES YES YES YES YES YES YES YES YES YES | 01/01/12 | ILATIS NOT SCHOOL C PROCUREMEN SOLICITATIONS IT TELEPHON – Judgment req P.M. – For furth http://www.nycs default.aspx The following is Avaya Broadview Netw Camelot Commu Casey Systems, CCC Computer Com/Peripheral CSDNET, Inc. Custom Comput Data Industries DynTek Service Heavy Water, L Integration Part Johnston GP Int Lucille Maud Co MCI Communic Network Voice a NextiraOne, LL Nortel Shared Technold Subscriber Tech VANDIS, Inc. Washington Cor | KRYSTAL 9POLL TOBY R 9POLL TOBY R 9POLL CONSTRUCTION A CONSTRUCTION A CONSTRUCTIN | \$1.0000 \$1.0000 \$1.0000 • Than Human ANCE SERVI Ills - PIN# SCA our website: forBusiness/O the distribution ions Voice and erizon Business (Associated Te Services specified in no | APPOINTED APPOINTED FY Services) CES – Competit 13-00005R – DU pportunitiesfor on list: Data s lephone Design, | YES YES YES tive Seale JE 08-15- Consultan | o1/01/12 o1/01/12 • a3 d Proposals 12 AT 2:00 ts/Pages/ vision of) |
| ST. CLAIR ST. CLAIR ST. CLAIR STAPLES STERLING STEWART STICH STODDARD STONE STOVALL JR STUEKEY STUEKEY STUES SUAREZ SUAREZ SUAREZ SUAREZ SUAREZ SUARES SWIFT SYEDA SYLVESTER SZERLIP TAI TARTAS TAVAREZ TAVLOR TAYL | LORRAIN 9POLL DOROTHEA L 9POLL EDWARD 0 9POLL JAMES R 9POLL BRANDON J 9POLL STEPHANI 9POLL ADELE N 9POLL MARILY J 9POLL MARILY J 9POLL GREGORY K 9POLL KEVIN 9POLL KEVIN 9POLL ANGEL 9POLL CECIL C 9POLL MARJORIE I 9POLL CECIL C 9POLL CECIL C 9POLL NATALIE A 9POLL UMME-AYE 9POLL VERON 9POLL SHLY 9POLL ASTANN 9POLL SHARON D 9POLL BILLY 9POLL BILLY 9POLL BILLY 9POLL SHARON D 9POLL SHIRLEY A 9POLL SHIRLEY A 9POLL SHIRLEY A 9POLL SHIRLEY A 9POLL JONATHON 9POLL SHIRLEY A 9POLL SHIRLEY A 9POLL SHIRLEY A 9POLL SHIRLEY A 9POLL JASMINE K 9POLL JASSIA R 9POLL SIMONE G 9POLL SHAQUANA M 9POLL ASIA R 9POLL SHAQUANA M 9POLL SHAQUANA M 9POLL SHAQUANA 9POLL STEFAN K 9POLL STEFAN K 9POLL STEFAN F 9 | \$1.00000 \$1.0000 \$1.00000 \$1.0 | APPOINTED | YES YES YES YES YES YES YES YES YES YES | 01/01/12 | ILATIF NOT SCHOOL C PROCUREMEN SOLICITATIONS SOLICITATIONS IT TELEPHON – Judgment req P.M. – For furth http://www.nycs default.aspx The following is Avaya Broadview Netw Camelot Commu Casey Systems, CCC Computer Com/Peripheralt CSDNET, Inc. Custom Comput Data Industries DynTek Service Heavy Water, L Integration Part Johnston GP Int Lucille Maud Co MCI Communic Network Voice a NextiraOne, LL Nortel Subscriber Tech VANDIS, Inc. Washington Cor | KRYSTAL 9POLL TOBY R 9POLL TOBY R 9POLL CONSTRUCTION A CONSTRUCTION A CONSTRUCTIN | \$1.0000 \$1.0000 \$1.0000 UTHORI ANCE SERVI Ils - PIN# SCA our website: forBusiness/O the distribution the distribution the distribution erizon Business (Associated Te Services specified in not | APPOINTED APPOINTED FY Services) CES – Competin 13-00005R – DU pportunitiesfor on list: Data s lephone Design, otice, to secure, of er forms: specifi | YES YES YES Live Seale JE 08-15- Consultan | o1/01/12 o1/01/12 • a3 d Proposals 12 AT 2:00 ts/Pages/ vision of) |
| ST. CLAIR ST. CLAIR ST. CLAIR STAPLES STERLING STERART STICH STODDARD STONE STOVALL JR STUCKEY STULES SUAREZ SUARES SWIFT SZERLIP TAI TATAS TAVLOR TAYLOR | LORRAIN 9POLL DOROTHEA L 9POLL EDWARD 0 9POLL STEPHANI 9POLL STEPHANI 9POLL STEPHANI 9POLL MARILYN J 9POLL MARILYN J 9POLL MARILYN J 9POLL GREGORY K 9POLL KEVIN 9POLL ANGEL 9POLL ANGEL 9POLL CECIL C 9POLL NATALIE A 9POLL CECIL C 9POLL NATALIE A 9POLL NATALIE A 9POLL NATALIE P 9POLL NATHAN H 9POLL ASHLEY S 9POLL SOL JONATHON 9POLL ERNESTIN B 9POLL SHARON D 9POLL SHIRLEY A 9POLL SLINDA S 9POLL SLINDA S 9POLL SLINDA S 9POLL SLINDA S 9POLL SLINDA 9POLL SLINDA 9POLL SHAQUANA M 9POLL ASIA R 9POLL SHAQUANA M 9POLL ASIA R 9POLL SHAQUANA M 9POLL ASIA R 9POLL SHAQUEL 9POLL SHAQUANA M 9POLL ASIA R 9POLL SHAQUEL | \$1.0000 | APPOINTED | YES YES YES YES YES YES YES YES YES YES | 01/01/12 | ZIPERSTEIN LATIS NOT SCHOOL C PROCUREMEN SOLICITATIONS IT TELEPHON – Judgment requ P.M. – For furth http://www.nycs default.aspx The following is Avaya Broadview Netw Camelot Communic Casey Systems, CCC Computer Com/Peripheral CSDNET, Inc. Custom Computer Com/Peripheral CSDNET, Inc. Washington Cor Use the followin, bid/proposal doc other informatio | KRYSTAL 9POLL TOBY R 9POLL TOBY R 9POLL NICE CONSTRUCTION A CONSTRUCTION A CONSTRUCTION A S CONSTRUCTION A CONSTRUCTION A CONS | \$1.0000 \$1.0000 \$1.0000 • Than Human ANCE SERVI Ils - PIN# SCA our website: forBusiness/O the distribution the distribution erizon Business (Associated Te Services specified in no cation and other ding of bids at son Avenue. L | APPOINTED APPOINTED FY Services) CES – Competit 13-00005R – DU pportunitiesfor on list: Data Service, to secure, of the forms; specific date and time s <i>L.C.</i> , <i>NY 11010</i> . | YES YES YES Live Seale JE 08-15- Consultan | o1/01/12 o1/01/12 • a3 d Proposals 12 AT 2:00 ts/Pages/ vision of) |
| ST. CLAIR ST. CLAIR ST. CLAIR STAPLES STERLING STERART STICH STODDARD STONE STOVALL JR STOVALL JR STUEKEY STUEKEY STUES SUAREZ SUAREZ SUAREZ SUAREZ SUAREZ SUAREZ SUARES SWIFT SYEDA SYLVESTER SZERLIP TAI TAITOR TAYLOR TOMAS THOMPSON THORPSON TAYLOR TAYLOR TAYLOR TAYLOR TAYLOR TAYLOR TAYLOR TAYLOR TAYLOR TAYLOR TAYLOR TAYLOR TAYLOR TAYLOR TAYLOR TAYLOR TA | LORRAIN 9POLL DOROTHEA L 9POLL EDWARD 0 9POLL STEPHANI 9POLL STEPHANI 9POLL MARILYN J 9POLL MARILYN J 9POLL MARILYN J 9POLL MARILYN J 9POLL MARILYN J 9POLL MARILYN J 9POLL CECUL 9POLL MARICA CECIL C 9POLL MARJORIE I 9POLL CECIL C 9POLL MARJORIE I 9POLL CECIL C 9POLL NATALIE A 9POLL UMME-AYE 9POLL NATHAN H 9POLL ASHLEY S 9POLL SHLY 9POLL BILLY 9POLL BILLY 9POLL SHARON D 9POLL SHIRLEY A 9POLL SHIRLEY A 9POLL SHIRLEY A 9POLL JEREMY M 9POLL JEREMY M 9POLL JASMINE K 9POLL JASSIA R 9POLL SIMONE G 9POLL ASIA R 9POLL SHAQUANA M 9POLL SHAQUANA M 9POLL SHAQUANA 9POLL STEFAN K 9POLL STEFAN K 9POLL STEFAN K 9POLL STEFAN F 9POLL CARTY 9POLL CARTYL A 9POLL CARTYL A 9POLL CHARLENE 9POLL | \$1.0000 \$1.000 | APPOINTED | YES YES YES YES YES YES YES YES YES YES | 01/01/12 | ZIPERSTEIN LATIS NOT SCHOOL C PROCUREMEN SOLICITATIONS IT TELEPHON – Judgment requ P.M. – For furth http://www.nycs default.aspx The following is Avaya Broadview Netw Camelot Communic Casey Systems, CCC Computer Com/Peripheral CSDNET, Inc. Custom Computer Com/Peripheral CSDNET, Inc. Washington Cor Use the followin, bid/proposal doc other informatio | KRYSTAL 9POLL TOBY R 9POLL TOBY R 9POLL CONSTRUCTION A CONSTRUCTION A CONSTRUCTIN | \$1.0000 \$1.0000 \$1.0000 • Than Human ANCE SERVI Ils - PIN# SCA our website: forBusiness/O the distribution the distribution erizon Business (Associated Te Services specified in no cation and other ding of bids at son Avenue. L | APPOINTED APPOINTED FY Services) CES – Competit 13-00005R – DU pportunitiesfor on list: Data Service, to secure, of the forms; specific date and time s <i>L.C.</i> , <i>NY 11010</i> . | YES YES YES Live Seale JE 08-15- Consultan | o1/01/12 o1/01/12 • a3 d Proposals 12 AT 2:00 ts/Pages/ rision of) |
| ST. CLAIR ST. CLAIR ST. CLAIR STAPLES STERLING STEWART STICH STODDARD STONE STOVALL JR STUEKEY STUEKEY STUEKEY STUEKEY STUEKES SUAREZ SUARES TAYLOR TAYLOR THOMAS THOMAS THOMAS THOMPSON TH | LORRAIN 9POLL DOROTHEA L 9POLL EDWARD 0 9POLL STEPHANI 9POLL STEPHANI 9POLL ADELE N 9POLL MARILYN J 9POLL MARILYN J 9POLL GREGORY K 9POLL MILLIE 9POLL GREGORY K 9POLL KEVIN 9POLL ADGEL 9POLL CECIL C 9POLL CECIL C 9POLL CECIL C 9POLL UMME-AYE 9POLL UMME-AYE 9POLL ASHLEY S 9POLL ASHLEY S 9POLL ASHLEY S 9POLL CECIL POLL CECIL C 9POLL UMME-AYE 9POLL SHOATHON 9POLL ASHLEY S 9POLL SHARON D 9POLL SHARON POLL SHARON POLL SHARON 9POLL SHARON 9POLL SHARON 9POLL SIMONE G 9POLL SIMONE G 9POLL SIMONE G 9POLL SIMONE G 9POLL SIMONE G 9POLL SASIA R 9POLL SASIA R 9POLL ASIA R 9POLL SHAQUANA M 9POLL ASIA R 9POLL COSEFINA 9POLL SHAQUANA 9POLL SHAQUEL 9POLL STEFAN K 9POLL STEFAN K 9POLL STEFAN K 9POLL STEFAN F 9POLL SHAQUEL 9POLL STEFAN F 9POLL STEFAN F 9POLL STEFAN F 9POLL CUNTHIA 9POLL SHAQUEL 9POLL STEFAN F 9POLL CUNTHIA 9POLL SHAQUEL 9POLL SHAQUEL 9POLL STEFAN F 9POLL CUNTHIA 9POLL ANITA 9POLL CUNTHIA 9POLL CUNTHIA 9POLL CUNTHIA 9POLL CUNTHIA 9POLL CUNTHIA 9POLL CUNTHIA 9POLL CUNTHIA 9POLL CUNTHIA 9POLL CUNTHIA 9POLL CARLENE 9POLL CHARLENE 9POLL CHARLEY 9POLL CHARLEY 9POLL CUNTHA 9POLL CHARLENE 9POLL CHARLEY 9POLL | \$1.0000 \$1.000 | APPOINTED | YES YES YES YES YES YES YES YES YES YES | 01/01/12 | ZIPERSTEIN LATIS NOT SCHOOL C PROCUREMEN SOLICITATIONS IT TELEPHON – Judgment requ P.M. – For furth http://www.nycs default.aspx The following is Avaya Broadview Netw Camelot Communic Casey Systems, CCC Computer Com/Peripheral CSDNET, Inc. Custom Computer Com/Peripheral CSDNET, Inc. Washington Cor Use the followin, bid/proposal doc other informatio | KRYSTAL 9POLL TOBY R 9POLL TOBY R 9POLL NICE CONSTRUCTION A CONSTRUCTION A CONSTRUCTION A S CONSTRUCTION A CONSTRUCTION A CONS | \$1.0000 \$1.0000 \$1.0000 • Than Human ANCE SERVI Ils - PIN# SCA our website: forBusiness/O the distribution the distribution erizon Business (Associated Te Services specified in no cation and other ding of bids at son Avenue. L | APPOINTED APPOINTED FY Services) CES – Competit 13-00005R – DU pportunitiesfor on list: Data Service, to secure, of the forms; specific date and time s <i>L.C.</i> , <i>NY 11010</i> . | YES YES YES Live Seale JE 08-15- Consultan | o1/01/12 o1/01/12 • a3 d Proposals 12 AT 2:00 ts/Pages/ vision of) |
| ST. CLAIR ST. CLAIR ST. CLAIR STAPLES STERLING STEWART STICH STODDARD STONE STOVALL JR STUEKEY STUEKEY STULES SUAREZ SUAREZ SUAREZ SUAREZ SUAREZ SUAREZ SUARES SUARES SWIFT SYEDA SYLVESTER SZERLIP TAI TARTAS TAVAREZ TAVLOR TAYL | LORRAIN 9POLL DOROTHEA L 9POLL EDWARD 0 9POLL SEPHANI 9POLL STEPHANI 9POLL STEPHANI 9POLL MARILYN J 9POLL MARILYN J 9POLL MARILYN J 9POLL KEVIN 9POLL KEVIN 9POLL ALCECI C 9POLL ANGEL 9POLL CECIL C 9POLL NATALIE A 9POLL CECIL C 9POLL NATALIE A 9POLL NATALIE A 9POLL NATALIE P 9POLL SHEAT 9POLL SHILY 9POLL SHARON 9POLL SHARON 9POLL SHIRLEY A 9POLL SHOUN | \$1.0000 | APPOINTED | YES YES YES YES YES YES YES YES YES YES | 01/01/12 | ZIPERSTEIN LATIS NOT SCHOOL C PROCUREMEN SOLICITATIONS IT TELEPHON – Judgment requ P.M. – For furth http://www.nycs default.aspx The following is Avaya Broadview Netw Camelot Communic Casey Systems, CCC Computer Com/Peripheral CSDNET, Inc. Custom Computer Com/Peripheral CSDNET, Inc. Washington Cor Use the followin, bid/proposal doc other informatio | KRYSTAL 9POLL TOBY R 9POLL TOBY R 9POLL NICE CONSTRUCTION A CONSTRUCTION A CONSTRUCTION A S CONSTRUCTION A CONSTRUCTION A CONS | \$1.0000 \$1.0000 \$1.0000 • Than Human ANCE SERVI Ils - PIN# SCA our website: forBusiness/O the distribution the distribution erizon Business (Associated Te Services specified in no cation and other ding of bids at son Avenue. L | APPOINTED APPOINTED FY Services) CES – Competit 13-00005R – DU pportunitiesfor on list: Data Service, to secure, of the forms; specific date and time s <i>L.C.</i> , <i>NY 11010</i> . | YES YES YES Live Seale JE 08-15- Consultan | o1/01/12 o1/01/12 • a3 d Proposals 12 AT 2:00 ts/Pages/ rision of) |

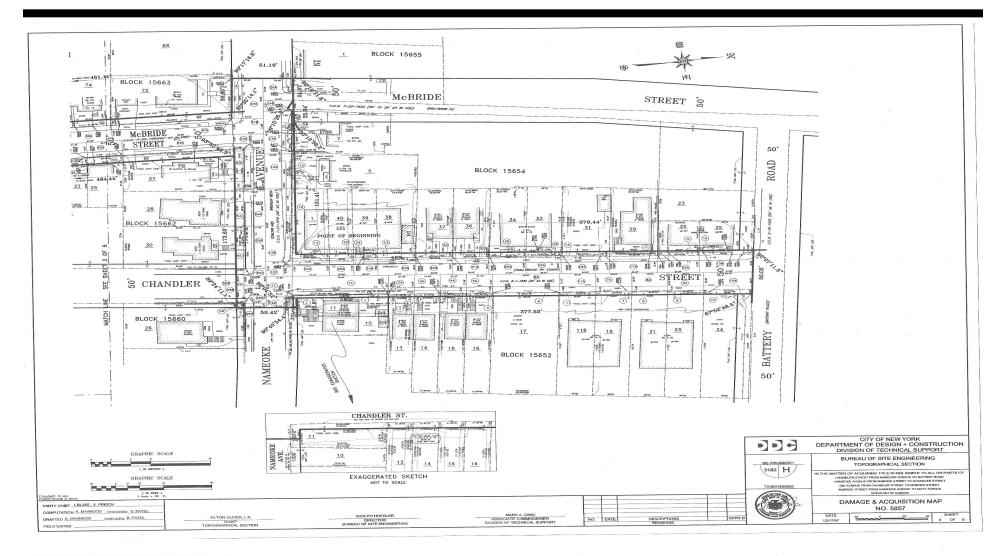
COURT NOTICE MAPS FOR CHANDLER STREET QUEENS COUNTY, IA PART 8

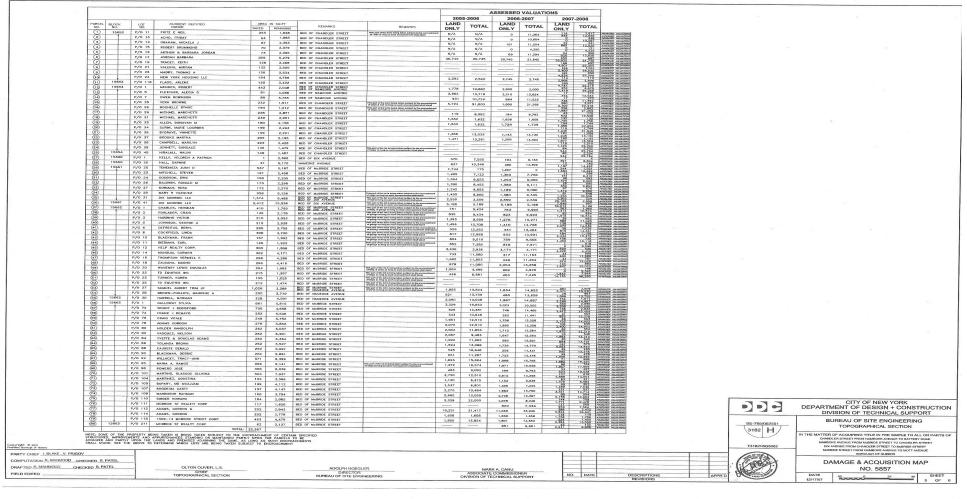
NOTICE OF PETITION - INDEX NUMBER 14225/12













| | | - | 14 | UKANAM, MICHELA J | 470 | DED OF CHANDLER STREET | | 410 | | 84 | YVETTE & DOUGLAS ADAMS | 670 N/A | BED OF MOBBIDE STREET | and a second data and a second s | | |
|---|---------------------------------------|-------------------|-----------|--|----------------------|--|--|-------------------|-----|-----------|-----------------------------|-----------|---|--|---|-----|
| (44) | | | 15 | ROBERT DRUMMOND | 467 N/A | C.C.O. 8-1-1932 | | (3) (4) | | 86 | YOLANDA DROWN | 670 N/A | | | | |
| 64) | 5 | | 16 | ARTHUR & BARBARA JORDAN | 464 N/A | C.C.O. 8-1-1932 BED OF CHANDLER STREET C.C.O. 8-1-1932 | | 654 | | | | 870 N/A | C.C.O. 3-25-1981 | | | |
| (64) | S 1 2 | | 17 | JORDAN BARBARA | | | | 654 | | 60 | CAJUSTE GERALD | 670 N/A | C.C.O. 3-25-1981 | | | |
| (7A) | | | 19 | TRACEY, KEITH | 625 N/A | CC0. 3-1-1832 BED OF CHANDLER STREET C.C.0. 8-1-1832 BED OF CHANDLER STREET C.C.0. 8-1-1932 BED OF CHANDLER STREET | | 669 | | 90 | BLACKMAN, DEBBIE | 669 N/A | BED OF MeBRIDE STREET C.C.O. 3-25-1981 | | | |
| (7A) (8A) | | | 21 | VALERIO, MIRYAM | 619 N/A | BED OF CHANDLER STREET | | 674 | | 92 | WILLACEY, TRACY-ANN | 957 N/A | RED OF MORRIDE STREET | | | |
| (94) | | | 23 | MARRY, THOMAS A | 612 N/A | SED OF CHANDLER STREET | | 80.0 | | 95 | MARIA A. RAMOS | 889 N/A | RED OF MERRIDE STREET | | | |
| (an) | - | | 24 | NEW YORK HOUSING LLC | 014 N/A | C.C.O. 3-1-1932 | | 694 | | 98 | ROMERO JOSE | 889 N/A | DED OF MODRIDE STREET | | | |
| (OA) | | | | | 814 N/A | ALL OF CALL AND ALL STREET | | 609 | | | | 890 N/A | C.C.O. 3-25-1981 | Construction of the Constr | | |
| (1A) (2A) | 156 | 52 | 118 | FLAGG, ARLENE | 631 N/A | C.C.D. 8-1-19.52 | | | | 101 | MARTINS, OLASODE OLUSINA | 890 N/A | C.C.O. 3-25-1981 | | | |
| (2A) | 150 | 54 | 1 | MENDES, ROBERT | 1,860 N/A | BCD OF CHANDLER STREET | | (14) | | 104 | MARTINEZ, AGUSTINA | 399 N/A | BED OF MEBNIDE STREET C.C.O. 3-25-1981 | | | |
| (20) | | | 1 | MENDES, ROBERT | 540 N/A | BED OF NAMEOKE AVENUE | | (24) | | 105 | BAPARY, MD MUAJJAM | 487 N/A | BED OF MODRIDE STREET | | | |
| (20) | | | | | 381 N/A | RED OF CHANDLER STREET | the second se | 036 | | 107 | RHODESIA CARTY | 387 N/A | RED OF MEDRIDE STREET | | | |
| 620 | - | | 1 | MENDES, ROBERT | 381 N/A | C.C.O. 8-1-1932 | | (3) (4) (5) | | | | 394 N/A | BED OF MeBRIDE STREET | | | |
| (34) | | | 5 | FLETCHER, ALECIA G | 917 N/A | C.C.O. 1-31-1919 | | 244 | | 108 | MAHBUBUR RAHMAN | 394 N/A | C.C.O. 3-25-1981 | | | |
| (44) | | | 7 | OWEN ROBINSON | 1.134 N/A | BED OF NAMEORE AVENUE | This part of the follo body takes subject to the advancement | (20) | | 110 | SINGER HOWARD | 453 N/A | BED OF MeBRIDE STREET | | | |
| - 60 | | - | 7 | OWEN ROBINSON | 313 N/A | BED OF NAMEOKE AVENUE | | (24.4) | | 111 | MCBRIDE ST REALITY CORP | 289 N/A | RED OF MOBRIDE STREET | | | |
| (48) (5A) | - | | | | 313 174 | C.C.Q. 1-31-1919 | | 078 | | | | 500 N/A | PED OF MODIOE STREET | Contract in the second s | | |
| (54) | | | 25 | VERA BROWNE | 886 N/A | C.C.O. 8-1-1932 | | | | 112 | ADAMS, GORDON G | BUU N/A | C.C.O. 3-25-1981 | | | |
| 6 8A) | | | 26 | ROCHELLE BYNOE | 686 N/A | HED OF CHANDLER STREET | | 284 | | 114 | ADAMS, GORDON | 500 N/A | C.C.O. 3-25-1981 | | | |
| (8A) (7A) | | | 29 | MICHAEL MARCHETTI | 773 N/A | RED OF CHANDLER STREET RED OF CHANDLER STREET | | (94) | | 115 | 1309-13 MCBRIDE STREET CORP | 1,147 N/A | BED OF MeBRIDE STREET | | | |
| (88) | | | 31 | MICHAEL MARCHETTI | 762 N/A | DED OF CHANDLER STREET | | (40.4) 156 | | 211 | MCBRIDE ST REALTY CORP | 152 N/A | BED OF MOBRIDE STREET | | | |
| (80) | | | | | | 0.0.0. 8-1-1932 | | | 100 | A.1. | | 67.605 | C.C.O. 3=25=1981 | | | |
| (24) | | | 33 | ALLEN, DONAVAN M | 545 N/A | C.C.O. 8-1-1932 | | | | | TOTAL | 4 67,605 | 1 | | | |
| ()))))) ())())() | 6 8 | | 34 | SURIN, MARIE LOURDES | 576 N/A | BED OF CHANDLER STREET | | | | | | | | | | |
| 611.0 | | | 36 | BYORAVE, VINNETTE | 551 N/A | BED OF CHANDLER STREET | | | | | | | | | | |
| | - | | | | | DED OF CHANDLED STREET | | | | | | | | | | |
| (22) | | - | 37 | BROOKS, MARTHA | | C.C.O. 8-1-1932 | and the second se | | | | | | | | | |
| 239 | C 1 3 | | 38 | CAMPBELL, MARILYN | 565 N/A | C.C.O. B-1-1932 | | | | | | | | | | |
| (24.9) | 0 | | 39 | JENNETT, CANDAGE | 355 N/A | BED OF CHANDLER STREET | | | | | | | | | | |
| 259 | 154 | e . | 40 | HIRALALL, NALINI | 353 N/A | BED OF CHANDLER STREET | | | | | | | | | | |
| | 154 | | 1 | FERNANDEZ, AMADO ANTONIO | 629 N/A | Here and the second structure struct | | | | | | | | | | |
| (264) | 154 | | | | | C.C.O. 1-31-1919 | | | | | | | | | | |
| 0.88 | 154 | 60 | 26 | HALL, DAPHNE | 96 N/A | C.C.O. 1-31-1919 | | | | | | | | | | |
| 0.00 | | | 26 | HALL DAPHNE | 125 N/A | BED OF NAMEOKE AVENUE | | | | | | | | | | |
| 010 | 154 | | 26 | HALL, DAPHNE | 374 N/A | BED OF NAMEOKE AVENUE | | | | | | | | | | |
| | 104 | | | | | 800 OF MODE STREET | | | | | | | | | | |
| (294) | 154 | 61 | 20 | TENEMAZA JUAN D | 1,637 N/A | C.C.O. 3-25-1981 | | | | | | | | | | |
| (004) | | | 2.3 | MITCHELL, STEVEN | 543 N/A | G.C.O. 3-25-1981 | | | | | | | | | | |
| 609868 | | | 2.4 | GOODSON, ERIC | 467 N/A | BED OF MOBRIDE STREET | | | | | | | | | | |
| | | | 26 | BALDWIN, RONALD M | 465 N/A | RED OF MERRIDE STREET | | | | | | | | | | |
| 629 | | | | | | C.C.O. 3-25-1981 | And a second | | | | | | | | | |
| 8838 | S | | 27 | NORMAN, ROSA | 445 N/A | C.C.O. 3-28-1981 | | | | | | | | | | |
| (343) | | | 28 | MARY R VAZQUEZ | 906 N/A | BED OF MOBRIDE STREET | | | | | | | | | | |
| 100 | | | 31 | DIX MCBRIDE LLC | 2,168 N/A | BED OF MOBRIDE STREET | | | | | | | | | | |
| | | | 31 | | 1,537 N/A | BED OF DIX AVENUE | and the second se | | | | | | | | | |
| 3860 | | | | DIX MOBRIDE LLC | | BED OF DIA AVENDE | | | | | | | | | | |
| 059 | | | 31 | DIX MCBRIDE LLC | 357 N/A | C.C.O. 3-25-1981 | | | | | | | | | | |
| (364) | 151 | 61 | 41 | DIX MCBRIDE LLC | 659 N/A | BED OF MeBRIDE STREET C.C.O. 3-25-1981 BED OF MeBRIDE STREET C.C.O. 3-25-1981 | | | | | | | | | | |
| (574) | 1.54 | 162 | 1 | CHARLES, HERMIAN | 2,841 N/A | BED OF DIX AVENUE | | | | | | | | | | |
| 678 | 10. | | | | Elout Off | BED OF MORNING STREET | | | | | | | | | | |
| (378) | | | 1 | CHARLES, HERMIAN | 350 N/A | C.C.O. 3-25-1981 | | | | | | | | | | |
| (C.C.C.C.C.C.C.C.C.C.C.C.C.C.C.C.C.C.C. | E | | 1 | CHARLES, HERMIAN | 370 N/A | C.C.O. 3-25-1981 | | | | | | | | | | |
| (584) | | | 2 | FORLADER, CRAIG | 377 N/A | RED OF MODRIDE STREET | | | | | | | | | | |
| 100 | | | a | HARDING VICTOR | 546 N/A | DED OF MCDRIDE STREET | | | | | | | | | | |
| - 52 | | | | | 040 | THE OF MORPHOF STREET | and the second design of the s | | | | | | | | | |
| (404) | | | 5 | JOHNSON, GEORGE A | 546 N/A | C.C.O. 3-25-1981 | | | | | | | | | | |
| 610 | | | 6 | DEFREITAS, BERYL | 660 N/A | C.C.O. 3-25-1981 | | | | | | | | | | |
| (14) | | | 8 | COCKFIELD, LINDA | 695 N/A | BED OF MOBRIDE STREET | | | | | | | | | | |
| (434) | | | 10 | BLACKMAN, FRANK | 357 N/A | BED OF MCBRIDE STREET | | | | | | | | | | |
| | - | | 11 | | 307 1011 | DED OF MARRIEL STREET | | | | | | | | | | |
| | · · · · · · · · · · · · · · · · · · · | 1 | | BIEDMAN, EARL | 340 N/A | C.C.O. 3-25-1981 | | | | | | | | | | |
| (659 | | | 12 | HELP REALTY CORP. | 699 N/A | C.C.O. 3-25-1981 | | | | | | | | | | |
| (44.4) | | | 14 | MANGUAL CARMEN | 703 N/A | BED OF MEBRIDE STREET | | | | | | | | | | |
| \$6383 | | | 16 | THOMPSON VERMELL E | 702 N/A | RED OF MERRIDE STREET | | | | | | | | | | |
| 8 | | | 10 | | 702 | BED OF MCBRIDE STREET | | | | | | | | | | |
| (40.9 | | | | ZALDANA, MAGNO | 706 N/A | C.C.O. 3-25-1901 | and the second se | | | | | | | | | |
| | | 1 | 20 | WAVENEY LEWIS DOUGLAS | 708 N/A | C.C.O. 3-25-1981 | | | | | | | | | | |
| 600 | 2 | 1 | 22 | TD EQUITIES INC | 521 N/A | BED OF MOBRIDE STREET | | | | | | | | | | |
| 610 | 5 | + + | 2.5 | TURNER, KAREN | 380 N/A | RED OF MORRIDE STREET | | | | | | | | | | |
| 61.) 62.) | - | + + | 25 | TD EQUITIES INC | 523 N/A | BED OF MEDRIDE STREET | | | | | | | | | | |
| 020 | - | | | | 323 17 1 | C.C.O. 3-25-1981 | | | | | | | | | | |
| 639 | | | 27 | SAMUEL ALBERT TRIM JR | 1,653 N/A | C.C.O. 3-25-1981 | | | | | | | | | | |
| 630 | | | 27 | SAMUEL ALBERT TRIM JR | 829 N/A | C.C.O. 1-31-1919 | | | | | | | | | | |
| 6.10 | 5 | | 27 | SAMUEL ALBERT TRIM JR | 444 N/A | RED OF NAMEOKE AVENUE | | | | | | | | | | |
| 630 | 5 | | 28 | BROWN-PHILLIPS, MAURENE A | 710 N/A | BED OF NAMEONE AVENUE | | | | | | | | | | |
| | | ++ | | | 870 874 | BED OF NAMPOKE AVENUE | | | | | | | | | | |
| 638 | 9 | | 30 | HARRELL, NORMAN | 879 N/A | C.C.O. 1-31-1919 | | | | | | | | | CITY OF NEW YORK | |
| 658 | | + T | 30 | HARRELL, NORMAN | 129 N/A | C.C.O. 1-31-1919 | | | | | | | | | | |
| 610 | 1 15 | 862 | 30 | HARRELL, NORMAN | 373 N/A | BED OF NAMEORE AVENUE | | | | | | | | | DEPARTMENT OF DESIGN + CONSTRUCTIO | N. |
| | 1 | 663 | | GALLOWAY SYLVIA | 1,632 N/A | BED OF MOBRIDE STREET | | | | | | | | | DIVISION OF TECHNICAL SUPPORT | |
| | | eres 1 | 1 | | 1,032 | C.C.O. 3-25-1981 | AND CONTRACTOR OF | | | | | | | | | |
| 678 | | [| 72 | WENDY J REGISFORD | 1,797 N/A | C.C.O. 3-25-1981 | | | | | | | | 1 | BUREAU OF SITE ENGINEERING | |
| 679 | | 1 | 72 | WENDY J REGISFORD | 470 N/A | C.C.O. 1-31-1919 | | | | | | | | SE-795/002551 | TOPOGRAPHICAL SECTION | |
| | | 663 | 72 | WENDY J REGISFORD | 1,209 N/A | BED OF NAMEOKE AVENUE | | | | | | | | | TOPOGRAPHICAL SECTION | |
| | | | | | 1 | 1 300000 1-31-1919 | and the second | | | | | | | 3182 H | | |
| NOTE | SOME OF | THE PR | OPERTY BE | IND TAKEN IS BEING TAKEN SUBJECT TO THE ENG | ROACHMENT OF CERTAIN | | | | | | | | | | IN THE MATTER OF ACQUIRING TITLE IN FEE SIMPLE TO ALL OR PARTS CHANDLER STREET FROM NAMEORE AVENUE TO BATTERY ROAD | 24 |
| STRUC | TURES, IN | PROVEM | ENTS AND | ING TAKEN IS BEING TAKEN SUBJECT TO THE ENCI APPURTENANCES STANDING OR MAINTAINED PARTLY LANDS AND PREMISES ADJOINING THE SAME, AS L DETERMINE WHICH LOTS ARE BEING TAKEN SUBJE | UPON THE PARCELS TO | BE | | | | | | | | | CHANDLER STREET FROM NAMEORE AVENUE TO BATTERY ROAD NAMEORE AVENUE FROM MARINE STREET TO CHANDLER STREET | |
| ACQUI | STAND | PANTLY SEE THE | ADOVE TO | LANDS AND PREMISES ADJOINING THE SAME, AS L DETERMINE WHICH LOTS ARE BEING TAKEN SUBJE | CT TO ENCROACHMENT | IMENID | | | | | | | | T3182H6G5062 | DIX AVENUE FROM CHANDLER STREET TO CHANDLER STREET | |
| and a cost | | | | Ant bento Hatta bobb | | | | | | | | | | 131021003002 | MUBRIDE STREET FROM NAMEORE AVENUE TO MOTT AVENUE | |
| aht @ 2087 Barrough of Ques | - | | | | | | | | | | | | | - | BOROUGH OF QUEENS | |
| | | | | | | | | | | | | | | and the second second | | |
| TY CHIEF | | | | and a second | | | | | | | | | | And And | DAMAGE & ACQUISITION MAP | |
| INDITATION. | K. MAHA | 000 | CHECKER | 0. PATEL | | | | | | | | | in the second | - (E) (MES) -) -) | | |
| | | | | | | | | | | | KA CANIL | | | I Rel Laggers In | NO. 5857 | |
| FTED K. MA | ALM/CODD | C | HECKED | DLTON | N OLIVER, L.S. | | ADOLPH HOEGLER | - | | | | | | and and the | DATE NY NY MY SHEET | - |
| | | | | | CHNER | | BUREAU OF SITE ENGINEER/NG | | | ASSOCIATE | COMMISSIONER NO. E | DATE DE | ESCRIPTIONS APPR | D D LAND ON | 12/17/07 0 20 40 SHEET | 1.2 |
| LD EDITED . | | | | | PHICAL SECTION | | | | | | | | REVISIONS | | | |

READER'S GUIDE

The City Record (CR) is published each business day and includes notices of proposed New York City procurement actions, contract awards, and other procurement-related information. Solicitation notices for most procurements valued at or above \$100,000 for information technology and for construction and construction related services, above \$50,000 for other services, and above \$25,000 for other goods are published for at least one day. Other types of procurements, such as sole source, require notice in The City Record for five consecutive days. Unless otherwise specified, the agencies and offices listed are open for business Monday through Friday from 9:00 A.M. to 5:00 P.M., except on legal holidays.

NOTICE TO ALL NEW YORK CITY CONTRACTORS

The New York State Constitution ensures that all laborers, workers or mechanics employed by a contractor or subcontractor doing public work are to be paid the same wage rate that prevails in the trade where the public work is being done. Additionally, New York State Labor Law \$ 220 and 230 provide that a contractor or subcontractor doing public work in construction or building service must pav its employees no less than the prevailing wage. Section 6-109 (the Living Wage Law) of the New York City Administrative Code also provides for a "living wage", as well as prevailing wage, to be paid to workers employed by City contractors in certain occupations. The Comptroller of the City of New York is mandated to enforce prevailing wage. Contact the NYC Comptroller's Office at www.comptroller.nyc.gov, and click on Prevailing Wage Schedules to view rates.

CONSTRUCTION/CONSTRUCTION SERVICES OR CONSTRUCTION-RELATED SERVICES

The City of New York is committed to achieving excellence in the design and construction of its capital program, and building on the tradition of innovation in architecture and engineering that has contributed to the City's prestige as a global destination.

VENDOR ENROLLMENT APPLICATION

New York City procures approximately \$17 billion worth of goods, services, construction and construction-related services every year. The NYC Procurement Policy Board Rules require that agencies primarily solicit from established mailing lists called bidder/proposer lists. Registration for these lists is free of charge. To register for these lists, prospective suppliers should fill out and submit the NYC-FMS Vendor Enrollment application, which can be found online at www.nyc.gov/selltonyc. To request a paper copy of the application, or if you are uncertain whether you have already submitted an application, call the Vendor Enrollment Center at (212) 857-1680.

SELLING TO GOVERNMENT TRAINING WORKSHOP

New and experienced vendors are encouraged to register for a free training course on how to do business with New York City. "Selling to Government" workshops are conducted by the Department of Small Business Services at 110 William Street, New York, NY 10038. Sessions are convened on the second Tuesday of each month from 10:00 A.M. to 12:00 P.M. For more information, and to register, call (212) 618-8845 or visit www.nyc.gov/html/sbs/nycbiz and click on Summary of Services, followed by Selling to Government.

PRE-QUALIFIED LISTS

New York City procurement policy permits agencies to develop and solicit from pre-qualified lists of vendors, under prescribed circumstances. When an agency decides to develop a pre-qualified list, criteria for pre-qualification must be clearly explained in the solicitation and notice of the opportunity to pre-qualify for that solicitation must be published in at least five issues of the CR. Information and qualification questionnaires for inclusion on such lists may be obtained directly from the Agency Chief Contracting Officer at each agency (see Vendor Information Manual). A completed qualification questionnaire may be submitted to an Agency Chief Contracting Officer at any time, unless otherwise indicated, and action (approval or denial) shall be taken by the agency within 90 days from the date of submission. Any denial or revocation of pre-qualified status can be appealed to the Office of Administrative Trials and Hearings (OATH). Section 3-10 of the Procurement Policy Board Rules describes the criteria for the general use of pre-qualified lists. For information regarding specific pre-qualified lists, please visit www.nyc.gov/selltonyc.

PUBLIC ACCESS CENTER

The Public Access Center is available to suppliers and the public as a central source for supplier-related information through on-line computer access. The Center is located at 253 Broadway, 9th floor, in lower Manhattan, and is open Monday through Friday from 9:30 A.M. to 5:00 P.M., except on legal holidays. For more information, contact the Mayor's Office of Contract Services at (212) 341-0933 or visit www.nyc.gov/mocs.

ATTENTION: NEW YORK CITY MINORITY AND WOMEN-OWNED BUSINESS ENTERPRISES

Join the growing number of Minority and Women-Owned Business Enterprises (M/WBEs) that are competing for New York City's business. In order to become certified for the program, your company must substantiate that it: (1) is at least fifty-one percent (51%) owned, operated and controlled by a minority or woman and (2) is either located in New York City or has a significant tie to New York City's business community. To obtain a copy of the certification application and to learn more about this program, contact the Department of Small Business Services at (212) 513-6311 or visit www.nyc.gov/sbs and click on M/WBE Certification and Access.

PROMPT PAYMENT

It is the policy of the City of New York to pay its bills promptly. The Procurement Policy Board Rules generally require that the City pay its bills within 30 days after the receipt of a proper invoice. The City pays interest on all late invoices. However, there are certain types of payments that are not eligible for interest; these are listed in Section 4-06 of the Procurement Policy Board Rules. The Comptroller and OMB determine the interest rate on late payments twice a year: in January and in July.

PROCUREMENT POLICY BOARD RULES

The Rules may also be accessed on the City's website at www.nyc.gov/selltonyc $% \mathcal{C} = \mathcal{C} = \mathcal{C} + \mathcal{C}$

COMMON ABBREVIATIONS USED IN THE CR

The CR contains many abbreviations. Listed below are simple explanations of some of the most common ones appearing in the CR:

- ACCO Agency Chief Contracting Officer
- AMT Amount of Contract
- CSB Competitive Sealed Bid including multi-step
- CSP Competitive Sealed Proposal including multi-step
- CR The City Record newspaper
- DP Demonstration Project
- DUE Bid/Proposal due date; bid opening date
- EM Emergency Procurement
- FCRC Franchise and Concession Review Committee
- IFB Invitation to Bid
- IG Intergovernmental Purchasing
- LBE Locally Based Business Enterprise
- M/WBE Minority/Women's Business Enterprise NA Negotiated Acquisition
- OLB Award to Other Than Lowest Responsive Bidder/Proposer
- PIN Procurement Identification Number
- PPB Procurement Policy Board
- PQL Pre-qualified Vendors List
- RFEI Request for Expressions of Interest
- RFI Request for Information
- RFP Request for Proposals
- RFQ Request for Qualifications
- SS Sole Source Procurement
- ST/FED Subject to State and/or Federal requirements

KEY TO METHODS OF SOURCE SELECTION

The Procurement Policy Board (PPB) of the City of New York has by rule defined the appropriate methods of source

- NA/11 Immediate successor contractor required due to termination/default For Legal services only: NA/12 Specialized legal devices needed; CSP not advantageous WA Solicitation Based on Waiver/Summary of Circumstances (Client Services / CSB or CSP only) WA1 Prevent loss of sudden outside funding WA2 Existing contractor unavailable/immediate need Unsuccessful efforts to contract/need continues WA3 Intergovernmental Purchasing (award only) IG IG/F Federal IG/S State IG/O Other Emergency Procurement (award only): $\mathbf{E}\mathbf{M}$ An unforeseen danger to: EM/A Life EM/B Safety EM/C Property EM/D A necessary service AC Accelerated Procurement/markets with significant short-term price fluctuations SCE Service Contract Extension/insufficient time; necessary service; fair price Award to Other Than Lowest Responsible & Responsive Bidder or Proposer/Reason (award only) OLB/a anti-apartheid preference
- OLB/b local vendor preference
- OLB/c recycled preference
- OLB/d other: (specify)

HOW TO READ CR PROCUREMENT NOTICES

Procurement notices in the CR are arranged by alphabetically listed Agencies, and within Agency, by Division if any. The notices for each Agency (or Division) are further divided into three subsections: Solicitations, Awards; and Lists & Miscellaneous notices. Each of these subsections separately lists notices pertaining to Goods, Services, or Construction.

Notices of Public Hearings on Contract Awards appear at the end of the Procurement Section.

At the end of each Agency (or Division) listing is a paragraph giving the specific address to contact to secure, examine and/or to submit bid or proposal documents, forms, plans, specifications, and other information, as well as where bids will be publicly opened and read. This address should be used for the purpose specified unless a different one is given in the individual notice. In that event, the directions in the individual notice should be followed.

The following is a SAMPLE notice and an explanation of the notice format used by the CR.

SAMPLE NOTICE:

POLICE

DEPARTMENT OF YOUTH SERVICES

Services (Other Than Human Services)

BUS SERVICES FOR CITY YOUTH PROGRAM – Competitive Sealed Bids – PIN# 056020000293 – DUE 04-21-03 AT 11:00 A.M.

Use the following address unless otherwise specified in notice, to secure, examine or submit bid/proposal documents, vendor pre-qualification and other forms; specifications/blueprints; other information; and for opening and reading of bids at date and time specified above. NYPD, Contract Administration Unit, 51 Chambers Street, Room 310, New

NYPD, Contract Administration Unit, 51 Chambers Street, Room 310, New York, NY 10007. Manuel Cruz (646) 610-5225.

EXPLANATION

☞ m27-30

POLICE DEPARTMENT

ITEM

m27-30

NON-MAYORAL ENTITIES

The following agencies are not subject to Procurement Policy Board Rules and do not follow all of the above procedures: City University, Department of Education, Metropolitan Transportation Authority, Health & Hospitals Corporation, and the Housing Authority. Suppliers interested in applying for inclusion on bidders lists for Non-Mayoral entities should contact these entities directly at the addresses given in the Vendor Information Manual. selection for City procurement and reasons justifying their use. The CR procurement notices of many agencies include an abbreviated reference to the source selection method utilized. The following is a list of those methods and the abbreviations used:

- Human Services) CSB Competitive Sealed Bidding including multi-step Special Case Solicitations/Summary of BUS SERVICES FO CITY YOUTH PRO Circumstances: CSP Competitive Sealed Proposal including multi-step CSB CP/1Specifications not sufficiently definite PIN # 05602000029 CP/2Judgement required in best interest of City DUE 04-21-03 AT 1 CP/3 Testing required to evaluate CB/PQ/4Use the following ad CP/PQ/4 CSB or CSP from Pre-qualified Vendor List/ unless otherwise sp Advance qualification screening needed in notice, to secure, or submit bid/propo DP **Demonstration Project** documents; etc.
- SS Sole Source Procurement/only one source
- RS Procurement from a Required Source/ST/FED
- NA Negotiated Acquisition For ongoing construction project only:
- NA/8 Compelling programmatic needs
- NA/9 New contractor needed for changed/additional work
- NA/10 Change in scope, essential to solicit one or limited number of contractors

| POLICE DEPARTMENT | Name of contracting agency |
|---|--|
| DEPARTMENT OF YOUTH SERVICES | Name of contracting division |
| ■ SOLICITATIONS | Type of Procurement action |
| Services (Other Than Human Services) | Category of procurement |
| BUS SERVICES FOR CITY YOUTH PROGRAM | Short Title |
| CSB | Method of source selection |
| PIN # 056020000293 | Procurement identification number |
| DUE 04-21-03 AT 11:00 am | Bid submission due 4-21-03 by 11:00 am; bid opening date/time is the same. |
| Use the following address unless otherwise specified in notice, to secure, examine or submit bid/proposal documents; etc. | Paragraph at the end of Agency Division listing providing Agency contact information |
| | NYPD, Contract Administration Unit 51 Chambers Street, Room 310 New York, NY 10007. Manuel Cruz (646) 610-5225. |
| • | Indicates New Ad |

Date that notice appears in The City Record