

# Official Journal of The City of New York

THE CITY RECORD U.S.P.S.0114-660

Printed on paper containing 40% post-consumer material

# **VOLUME CXXXV NUMBER 157**

# WEDNESDAY, AUGUST 13, 2008

### **PRICE \$4.00**

	PROPERTY DISPOSITION	Agency Chief Contracting Officer2725	Juvenile Justice
TABLE OF CONTENTS	Citywide Administrative Services2724	Contract Section	Transportation
PUBLIC HEARINGS & MEETINGS	Division of Municipal Supply Services 2724	Education	Bridges2726
Manhattan Borough President		Division of Contracts and Purchasing 2725	AGENCY PUBLIC HEARING
City Council2709	Police	Health and Hospitals Corporation2725	Health and Mental Hygiene
City Planning Commission2709	PROCUREMENT	Materials Management	AGENCY RULES
Civilian Complaint Review Board2721	Queens Borough President	Purchasing Department	Buildings
Environmental Protection	City University		
Transportation		Health and Mental Hygiene	SPECIAL MATERIALS
COURT NOTICE	Citywide Administrative Services2724	Homeless Services	Housing Preservation and Development 2727
Lower Manhattan Development	Division of Municipal Supply Services 2724	Office of Contract and Procurement2725	Human Resources Administration2727
Corporation	Vendor Lists	Housing Preservation and Development 2725	Changes in Personnel
See Court Notice Maps	Design and Construction	Division Property Management 2725	<b>READER'S GUIDE</b>

# THE CITY RECORD MICHAEL R. BLOOMBERG, Mayor

MARTHA K. HIRST, Commissioner, Department of Citywide Administrative Services. ELI BLACHMAN, Editor of The City Record.

Published Monday through Friday, except legal holidays by the Department of Citywide Administrative Services of the City of New York under Authority of Section 1066 of the New York City Charter.

Subscription-\$500 a year; daily, \$4.00 a copy (\$5.00 by mail)Periodicals Postage Paid at New York, N.Y.POSTMASTER: Send address changes to THE CITY RECORD, 1 Centre Street, Room 2208, New York, N.Y. 10007 - 1602

Editorial Office 1 Centre Street, Room 2208 New York N.Y. 10007-1602 Telephone (212) 669-8252 Subscription Changes/Information 1 Centre Street, Room 2208 New York N.Y. 10007-1602 Telephone (212) 669-8252 The City of New York Home Page provides Internet access via the **WORLD WIDE WEB** to solicitations and awards **http://www.nyc.gov/cityrecord** 

# PUBLIC HEARINGS AND MEETINGS

See Also: Procurement; Agency Rules

# MANHATTAN BOROUGH PRESIDENT

PUBLIC NOTICE IS HEREBY GIVEN THAT THE MANHATTAN BOROUGH BOARD MEETING is scheduled for August 21, 2008 from 8:30 A.M. to 10:00 A.M., at the Harlem State Office Building located at 163 West 125th Street, 2nd Floor, Art Gallery.

PLEASE NOTE: Individuals requesting sign-language interpreters or other reasonable accommodations for disabilities should contact the Office of the Manhattan Borough President, located at 1 Centre Street, 19th Floor South, New York, NY 10007 at (212) 669-8300. NO LATER THAN THREE (3) BUSINESS DAYS PRIOR TO THE PUBLIC HEARING/MEETING.

a12-20

# **CITY COUNCIL**

HEARINGS

# HEARING BY THE COMMITTEE ON RULES,

# CITY PLANNING COMMISSION

PUBLIC HEARINGS

**CD 3** 

c.

f.

a7-14

NOTICE IS HEREBY GIVEN THAT RESOLUTIONS Have been adopted by the City Planning Commission scheduling public hearings on the following matters to be held at Tishman Auditorium of Vanderbilt Hall, New York University School of Law, on Wednesday, August 13, 2008, commencing at 9:00 A.M.

#### BOROUGH OF MANHATTAN Nos. 1, 2, 3 & 4 EAST VILLAGE/LOWER EAST SIDE REZONING No. 1

#### C 080397 ZMM

2.

3.

4.

5.

d.

g.

**IN THE MATTER OF** an application submitted by the Department of City Planning pursuant to Sections 197-c and 201 of the New York City Charter for an amendment of the Zoning Map, Section No. 12c:

- 1. changing from an R7-2 District to an R7A District property bounded by:
  - a. East 13th Street, a line 100 feet easterly of Second Avenue, East 7th Street, and a line 100 feet westerly of Second Avenue;
  - b. East 13th Street, a line 100 feet easterly of First Avenue, East 6th Street, First Avenue, East 2nd Street, a line 100 feet easterly of First Avenue, East Houston Street, and a line 100 feet westerly of First Avenue;

Street, Pitt Street, Rivington Street, a line 100 feet westerly of Pitt Street, a line 100 feet northerly of Delancey Street, a line midway between Essex Street and Norfolk Street, the southerly boundary line of a playground and its easterly prolongation, and Norfolk Street;

changing from an C6-1 District to a R7A District property bounded by East 7th Street, a line 100 feet easterly of Second Avenue, East 3rd Street, and a line 100 feet westerly of Second Avenue;

changing from an R7-2 District to a R7B District property bounded by the southerly boundary line of Tompkins Square Park, a line 100 feet westerly of Avenue B, East 4th Street, and a line 100 feet easterly of Avenue A;

changing from an R7-2 District to a R8A District property bounded by:

- East 10th Street, Avenue D. East a. Houston Street, Pitt Street, a line 100 feet southerly of East Houston Street, Norfolk Street, the southerly boundary line of a playground and its easterly and westerly prolongation, Essex Street, East Houston Street, a line 100 feet easterly of First Avenue, a line midway between East 2nd Street and East 1st Street, Avenue A, a line 100 feet southerly of East 2nd Street, Avenue B, East 2nd Street, Avenue C – Loisaida Avenue, a line midway between East 2nd Street and East 3rd Street, and a line 100 feet westerly of Avenue D; and
- b. Rivington Street, Pitt Street, Delancey Street and its westerly centerline prolongation (at Clinton Street), a line midway between Suffolk Street and Clinton Street, a line 100 feet northerly of Delancey Street, and a line 100 feet westerly of Pitt Street;

changing from an R7-2 District to a R8B District property bounded by:

a. East 13th Street, a line 100 feet westerly of Second Avenue, East 1st Street, a line 100 feet easterly of Bowery, and a line 100 feet easterly of Third Avenue;

### PRIVILEGES AND ELECTIONS

#### THE COMMITTEE ON RULES, PRIVILEGES AND ELECTIONS WILL HOLD A HEARING ON THURSDAY, AUGUST 14, 2008, AT 10:30 A.M. IN THE COUNCIL CHAMBERS, CITY HALL, NEW YORK, NEW YORK 10007 ON THE FOLLOWING MATTER:

#### Designation

Preconsidered-M, Bishop Mitchell G. Taylor, a candidate for designation by the Council to the Civilian Complaint Review Board, pursuant to § 440(b)(1) of the New York City Charter. If Bishop Taylor, a resident of Queens, is designated by the Council and subsequently appointed by the Mayor, he will replace Singee Li Lam and be eligible to complete the remainder of a three-year term expiring on July 4, 2011.

#### AND SUCH OTHER BUSINESS AS MAY BE NECESSARY

A Calendar of speakers will be established in advance. Persons interested in being heard should write to the Honorable Christine C. Quinn, Speaker of the City Council, City Hall, New York, New York 10007, setting forth their name, representation and viewpoints.

> Hector L. Diaz City Clerk, Clerk of the Council

- East 13th Street, a line 100 feet easterly of Avenue A, the northerly, westerly and southerly boundary line of Tompkins Square Park, a line 100 feet easterly of Avenue A, a line 100 feet southerly of East 2nd Street, a line 100 feet westerly of Avenue A, East 4th Street, Avenue A, the westerly centerline prolongation of East 5th Street, and a line 100 feet westerly of Avenue A;
- d. East 13th Street, a line 100 feet easterly of Avenue B, East 2nd Street, Avenue B, a line 100 feet southerly of East 2nd Street, a line 100 feet westerly of Avenue B, the southerly, easterly and northerly boundary line of Tompkins Square Park, and a line 100 feet westerly of Avenue B;
- e. East 12th Street, Avenue C Loisaida Avenue, East 10th Street, a line 100 feet easterly of Avenue C – Loisaida Avenue, a line midway between East 2nd Street and East 3rd Street, Avenue C – Loisaida Avenue, East 2nd Street, and a line 100 feet westerly of Avenue C – Loisaida Avenue; and

a line 100 feet southerly of East Houston

- b. East 13th Street, a line 100 feet westerly of First Avenue, East Houston Street, and a line 100 feet easterly of Second Avenue;
- c. East 13th Street, a line 100 feet westerly of Avenue A, East 6th Street, and a line 100 feet easterly of First Avenue;
  - East 4th Street, a line 100 feet westerly of Avenue A, a line midway between East 1st Street and East 2nd Street, a line 100 feet easterly of First Avenue, East 2nd Street, and a line 150 feet easterly of First Avenue;
- e. East 13th Street, a line 100 feet westerly of Avenue B, the northerly boundary line of Tompkins Square Park, and a line 100 feet easterly of Avenue A;
- f. East 4th Street, a line 100 feet westerly of Avenue B, a line 100 feet southerly of East 2nd Street, and a line 100 feet easterly of Avenue A;
  - East 12th Street, a line 100 feet westerly of Avenue C–Loisaida Avenue, East 2nd Street, and a line 100 feet Easterly of Avenue B; and

4.

5.

7.

8.

9.

- East 10th Street, a line 100 feet westerly h. of Avenue D, a line midway between East 2nd street and East 3rd Street, and a line 100 feet easterly of Avenue C- Loisaida Avenue;
- changing from a C6-1 District to a C4-4A District 6. property bounded by:
  - a line 100 feet southerly of East Houston a. Street, Essex Street, the southerly boundary line of a playground and its westerly prolongation, a line midway between Essex Street and Norfolk Street, a line 100 feet northerly of Delancey Street, and Chrystie Street; and
  - b. a line 100 feet southerly of Delancey Street, Ludlow Street, Grand Street, and Chrystie Street;
- changing from a C6-1 District to a C6-2A District 7. property bounded by:
  - East 3rd Street, a line 100 feet easterly of a. Second Avenue, East Houston Street, Essex Street, a line 100 feet southerly of East Houston Street, Chrystie Street, East Houston Street, a line 65 feet westerly of Second Avenue, East 1st Street, and a line 100 feet westerly of Second Avenue; and
  - Stanton Street, Chrystie Street, a line 100 b. feet northerly of Delancey Street, a line midway between Suffolk Street and Clinton Street, the westerly centerline prolongation of Delancey Street (at Clinton Street), Ludlow Street, a line 100 feet southerly of Delancey Street, Chrystie Street, Grand Street, a line midway between Bowery and Chrystie Street, a line 100 feet southerly of Delancey Street, and a line 100 feet westerly of Christie Street; and
- establishing within a proposed R7A District a C2-5 District bounded by East 7th Street, a line 100 feet 8. easterly of Second Avenue, East 3rd Street, and a line 100 feet westerly of Second Avenue;

as shown on a diagram (for illustrative purposes only) dated May 5, 2008 and subject to CEQR Declaration E-216.

#### No. 2

#### C 080397(A) ZMM

**CD 3** IN THE MATTER OF an application submitted by the Department of City Planning pursuant to Sections 197-c and 201 of the New York City Charter and proposed for modification pursuant to Section 2-06(c)(1) of the Uniform Land Use Review Procedure for an amendment of the Zoning Map, Section No. 12c:

- changing from an R7-2 District to an R7A District 1. property bounded by:
  - East 13th Street, a line 100 feet easterly a. of Second Avenue, East 7th Street, and a line 100 feet westerly of Second Avenue;
  - East 13th Street, a line 100 feet easterly  $% \left( {{{\rm{A}}_{\rm{B}}}} \right)$ b. of First Avenue, East 6th Street, First Avenue, East 2nd Street, a line 100 feet easterly of First Avenue, East Houston Street, and a line 100 feet westerly of First Avenue;
  - East 13th Street, a line 100 feet easterly c. of Avenue A, the northerly, westerly and southerly boundary line of Tompkins Square Park, a line 100 feet easterly of Avenue A, a line 100 feet southerly of East 2nd Street, a line 100 feet westerly of Avenue A, East 4th Street, Avenue A, the westerly centerline prolongation of East 5th Street, and a line 100 feet westerly of Avenue A;
  - East  $13^{\text{th}}$  Street, a line 100 feet easterly of Avenue B, East  $2^{\text{nd}}$  Street, Avenue B, a d. line 100 feet southerly of East 2nd Street, a line 100 feet westerly of Avenue B, the easterly and northerly boundary line of Tompkins Square Park, and a line 100 feet westerly of Avenue B;

- changing from an R7-2 District to a R8A District property bounded by:
- East 10th Street, Avenue D, East a. Houston Street, Pitt Street, a line 100 feet southerly of East Houston Street, Norfolk Street, the southerly boundary line of a playground and its easterly and westerly prolongation, Essex Street, East Houston Street, a line 100 feet easterly of First Avenue, a line midway between East 2nd Street and East 1st Street, Avenue A, a line 100 feet southerly of East 2nd Street, Avenue B, East 2nd Street, Avenue C – Loisaida Avenue, a line midway between East 2nd Street and East 3rd Street, and a line 100 feet westerly of Avenue D; and
- Rivington Street, Pitt Street, Delancey b. Street and its westerly centerline prolongation (at Clinton Street), a line midway between Suffolk Street and Clinton Street, a line 100 feet northerly of Delancey Street, and a line 100 feet westerly of Pitt Street;
- changing from an R7-2 District to a R8B District property bounded by:
  - East 13th Street, a line 100 feet westerly a. of Second Avenue, East 1st Street, a line 100 feet easterly of Bowery, and a line 100 feet easterly of Third Avenue;
  - East 13th Street, a line 100 feet westerly of First Avenue, East Houston Street, and b. a line 100 feet easterly of Second Avenue;
  - East 13th Street, a line 100 feet westerly of Avenue A, East 6th Street, and a line c. 100 feet easterly of First Avenue;
  - East 4th Street, a line 100 feet westerly of d. Avenue A, a line midway between East 1st Street and East 2nd Street, a line 100 feet easterly of First Avenue, East 2nd Street, and a line 150 feet easterly of First Avenue;
  - East 13th Street, a line 100 feet westerly e. of Avenue B, the northerly boundary line of Tompkins Square Park, and a line 100 feet easterly of Avenue A;
  - East 4th Street, a line 100 feet westerly of f. Avenue B, a line 100 feet southerly of East 2nd Street, and a line 100 feet easterly of Avenue A;
  - East 12th Street, a line 100 feet westerly of Avenue C-Loisaida Avenue, East 2nd g. Street, and a line 100 feet Easterly of Avenue B; and
  - h. East 10th Street, a line 100 feet westerly of Avenue D, a line midway between East 2nd street and East 3rd Street, and a line 100 feet easterly of Avenue C - Loisaida Avenue;
- changing from a C6-1 District to a C4-4A District 6. property bounded by:
  - a line 100 feet southerly of East Houston a. Street, Essex Street, the southerly boundary line of a playground and its westerly prolongation, a line midway between Essex Street and Norfolk Street, a line 100 feet northerly of Delancey Street, and Chrystie Street; and
  - a line 100 feet southerly of Delancey b. Street, Ludlow Street, Grand Street, and Chrystie Street;
  - changing from a C6-1 District to a C6-2A District property bounded by:
    - East 3rd Street. a line 100 feet easterly of Second Avenue, East Houston Street, Essex Street, a line 100 feet southerly of East Houston Street, Chrystie Street, East Houston Street, a line 65 feet westerly of Second Avenue, East 1<sup>st</sup> Street, and a line 100 feet westerly of Second Avenue; and

CD 3 N 080398 ZRM IN THE MATTER OF an application submitted by the Department of City Planning pursuant to Section 201 of the New York City Charter, for an amendment of the Zoning Resolution of the City of New York, concerning Article II, Chapter 3 (Bulk Regulations for Residential Buildings in Residential Districts), and Article V, Chapter 2 (Non-Conforming Uses) in the Borough of Manhattan, Community District 3.

No. 3

Matter in <u>underline</u> is new, to be added

Matter in strikeout is old, to be deleted;

Matter within # # is defined in 12-10 or \* \* \* indicates where unchanged text appears in the Zoning Resolution

23-144

In designated areas where the Inclusionary Housing Program is applicable

In #Inclusionary Housing designated areas#, as listed in the following table, the maximum permitted #floor area ratios# shall be as set forth in Section 23-942 (In Inclusionary Housing designated areas). The locations of such districts are specified in Section 23-922 (Inclusionary Housing designated areas).

Community District	Zoning District
Community District 1, Brooklyn	R6 R6A R6B R7A
Community District 2, Brooklyn	R7A
Community District 3, Brooklyn	R7D
Community District 7, Brooklyn	R8A
Community District 3, Manhattan	<u>R8A</u>
Community District 6, Manhattan	R10
Community District 7, Manhattan	R9A
Community District 2, Queens	R7X

\* \* \*

3/26/08

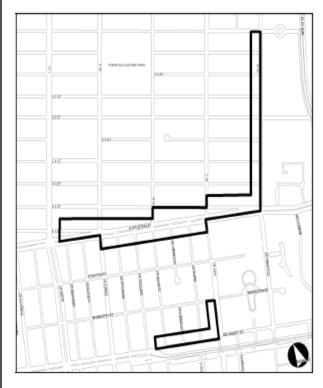
23-922

Inclusionary housing designated areas

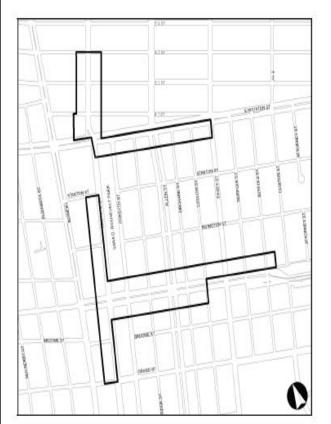
The Inclusionary Housing Program shall apply in the following areas:

\* \* \*

In Community District 3, in the Borough of (i) Manhattan, in the R8A Districts within the areas shown on the following Maps 14 and 15:



Map 14: Portion of Community District 3, Manhattan



- East 12th Street, Avenue C Loisaida e. Avenue, East 10th Street, a line 100 feet easterly of Avenue C - Loisaida Avenue, a line midway between East 2nd Street and East 3rd Street, Avenue C – Loisaida Avenue, East 2nd Street, and a line 100 feet westerly of Avenue C - Loisaida Avenue; and
- a line 100 feet southerly of East Houston f. Street, Pitt Street, Rivington Street, a line 100 feet westerly of Pitt Street, a line 100 feet northerly of Delancey Street, a line midway between Essex Street and Norfolk Street, the southerly boundary line of a playground and its easterly prolongation, and Norfolk Street;
- changing from an C6-1 District to a R7A District 2. property bounded by East 7th Street, a line 100 feet easterly of Second Avenue, East 3rd Street, and a line 100 feet westerly of Second Avenue;
- changing from an R7-2 District to a R7B District 3. property bounded by the southerly boundary line of Tompkins Square Park, a line 100 feet westerly of Avenue B, East 4th Street, and a line 100 feet easterly of Avenue A;
- a line 100 feet northerly of Delancey b. Street, a line midway between Suffolk Street and Clinton Street, the westerly centerline prolongation of Delancey Street (at Clinton Street), Ludlow Street, a line 100 feet southerly of Delancey Street and Chrystie Street,
- changing from a C6-1 District to a C6-3A District property bounded by Stanton Street, Chrystie Street, Grand Street, a line midway between Bowery and Chrystie Street, a line 100 feet southerly of Delancey Street, and a line 100 feet westerly of Chrystie Street; and
- establishing within a proposed R7A District a C2-5 District bounded by East 7th Street, a line 100 feet easterly of Second Avenue, East 3rd Street, and a line 100 feet westerly of Second Avenue;

as shown on a diagram (for illustrative purposes only) dated July 3, 2008 and subject to CEQR Declaration E-216.

Map 15: Portion of Community District 3, <u>Manhattan</u>

52-61

#### **General Provisions**

If, for a continuous period of two years, either the #nonconforming use# of #land with minor improvements# is discontinued, or the active operation of substantially all the #non-conforming uses# in any #building or other structure# is discontinued, such land or #building or other structure# shall thereafter be used only for a conforming #use#. Intent to resume active operations shall not affect the foregoing.

The provisions of this Section shall not apply where such discontinuance of active operations is directly caused by war, strikes or other labor difficulties, a governmental program of materials rationing, or the construction of a duly authorized improvement project by a governmental body or a public utility company.

Except in Historic Districts as designated by the Landmarks Preservation Commission, the provisions of this Section shall not apply to vacant ground floor or #basement# stores in #buildings designed for residential use# located in R5, R6 or R7 Districts, or R8B districts in Manhattan Community District 3, where the changed or reactivated #use# is listed in Use Group 6A, 6B, 6C or 6F excluding post offices, veterinary medicine for small animals, automobile supply stores, electrolysis studios and drive-in banks. In addition, the changed or reactivated #use# shall be subject to the provisions of Section 52-34 (Commercial Uses in Residence Districts).

#### No. 4 N 080398(A) ZRM **CD 3**

IN THE MATTER OF an application submitted by the Department of City Planning pursuant to Section 201 of the New York City Charter, and proposed for modification pursuant to Section 2-06(c)(1) of the Uniform Land Use Review Procedure, for an amendment of the Zoning Resolution of the City of New York, concerning Article II, Chapter 3 (Bulk Regulations for Residential Buildings in Residential Districts), in the Borough of Manhattan, Community District 3.

Matter in <u>underline</u> is new, to be added

Matter in strikeout is old, to be deleted;

Matter within # # is defined in 12-10 or

\* \* indicates where unchanged text appears in the Zoning Resolution

#### 23-144

In designated areas where the Inclusionary Housing Program is applicable

In #Inclusionary Housing designated areas#, as listed in the following table, the maximum permitted #floor area ratios# shall be as set forth in Section 23-942 (In Inclusionary Housing designated areas). The locations of such districts are specified in Section 23-922 (Inclusionary Housing designated areas).

Community District	Zoning District
Community District 1, Brooklyn Community District 2, Brooklyn Community District 3, Brooklyn Community District 7, Brooklyn Community District 3, Manhattan Community District 6, Manhattan	R6 R6A R6B R7A R7A R7D R8A <u>R7A R8A R9A</u> R10 R9A
Community District 7, Manhattan Community District 2, Queens	R7X

#### \* \* \*

23-922 Inclusionary housing designated areas

The Inclusionary Housing Program shall apply in the following areas:

\* \* \*

In Community District 3, in the Borough of <u>(i)</u> Manhattan, in the R7A, R8A and R9A Districts within the areas shown on the following Map 14:

I					110
I					
ł		_			
I	100 100	and land	002 200		

#### NOTICE

\* \* \*

On Wednesday, August 13, 2008, at 9:00 A.M., in Tishman Auditorium of Vanderbilt Hall on the New York University School of Law campus located at 40 Washington Square South in Manhattan, a public hearing is being held by the City Planning Commission in conjunction with the above ULURP hearing to receive comments related to a Draft **Environmental Impact Statement (DEIS) concerning** zoning map and text amendments and the disposition of a City property within East Village/Lower East Side neighborhood of Manhattan Community District 3. The proposed actions would preserve the low- to midrise character of the East Village and Lower East Side neighborhoods while concentrating new development towards specific corridors that are more suited for new residential construction with incentives for affordable housing:

This hearing is being held pursuant to the State Environmental Quality Review Act (SEQRA) and City Environmental Quality Review (CEQR), CEQR No. 07DCP078M.

#### Nos. 5, 6, 7, 8 & 9 HUNTERS POINT SOUTH NOTE: This hearing is not likely to begin before 11:00 AM.

No. 5

C 080276 MMQ **CD 2** IN THE MATTER OF an application, submitted by the New York City Economic Development Corporation and the Department of Parks and Recreation, pursuant to Sections 197-c and 199 of the New York City Charter and Section 5-430 et. seq. of the New York City Administrative Code, for an amendment to the City Map involving:

- a change in the street system;
- the establishment of park and park additions;
- the delineation of permanent sewer corridors; within an area generally bounded by 50th Avenue, 2nd Street, and the U.S. Pierhead Line at Newtown Creek and the East River;
- the elimination of portions of 48th Avenue between Vernon Boulevard and 21st Street;
- the elimination of a park between Vernon .
- Boulevard and 11th Street,
- . the elimination, discontinuance and closing of a portion of Vernon Boulevard;
- the establishment of a Public Place between 50th and 51st Avenues;
- the adjustment of grades necessitated thereby; and
- any acquisition or disposition of real properties related thereto,

in accordance with Map No. 5003 dated April 1, 2008, and signed by the Borough President.

#### No. 6

#### C 080362 ZMQ

**CD 2** IN THE MATTER OF an application submitted by the New York City Economic Development Corporation and the Department of Housing Preservation and Development pursuant to Sections 197-c and 201 of the New York City Charter for an amendment of the Zoning Map, Section No. 8d:

- changing from an M1-4 District to an R7-3 District 1. property bounded by 54th Avenue, a line 530 feet easterly of 2nd Street, the U.S. Pierhead and Bulkhead Line, and 2nd Street and its southerly centerline prolongation;
- 2. changing from an M3-1 District to an R10 District property bounded by the southerly street line of 50th Avenue and its westerly prolongation, 2nd Street and its southerly centerline prolongation, the U.S. Pierhead and Bulkhead Line, and the U.S. Pierhead Line;
- 3. establishing within a proposed R7-3 District a C2-5 District bounded by 54th Avenue, a line 75 feet easterly of 2nd Street and its southerly centerline prolongation, a line 695 feet southerly of 54th Avenue, and 2nd Street and its southerly centerline prolongation;

and its easterly prolongation, 2nd Street, 56th Avenue\*, and a line 75 feet westerly of 2nd Street; and

- the southerly boundary line of a park\* g. and its westerly prolongation, a line 75 feet southeasterly of Center Boulevard\*, 57th Avenue\*, and Center Boulevard\*; and
- establishing a Special Hunter's Point South District ("SHP") bounded by the southerly street line of 50th Avenue and its westerly prolongation, 2nd Street, 54th Avenue; a line 530 feet easterly of 2nd Street, the U.S. Pierhead and Bulkhead Line, and the U.S. Pierhead Line;

as shown on a diagram (for illustrative purposes only), dated April 21, 2008, and subject to the conditions of CEQR **Declaration E-213** 

\* Note: Several streets are proposed to be demapped and new streets and parks are proposed to be established under a related concurrent application C 080276 MMQ for a change in the City Map.

Resolution for adoption scheduling August 13, 2008 for a public hearing.

No. 7
CD 2 N 080363 ZRQ
<b>IN THE MATTER OF</b> an application submitted by the New
York City Economic Development Corporation pursuant to
Section 201 of the New York City Charter for an amendment
of the Zoning Resolution of the City of New York, concerning
the addition of Article XII, Chapter 5 (Special Southern
Hunters Point District), to establish a special district and
modify related regulations, in Community District 2, Borough
of Queens.

Special Southern Hunters Point District

Matter in <u>underline</u> is new, to be added; Matter in strikeout is old, to be deleted; Matter within # # is defined in Section 12-10; \* indicates where unchanged text appears in the Zoning Resolution

\* \* \* ARTICLE 1 GENERAL PROVISIONS

5.

Chapter 1 Title, Establishment of Controls and Interpretation of Regulations

\* 11-12

Establishment of Districts

Establishment of the Special Southern Hunters Point District In order to carry out the purposes of this Resolution, as set

forth in Article XII, Chapter 5, the #Special Southern Hunters Point District# is hereby established.

\* \* 12-10 Definitions

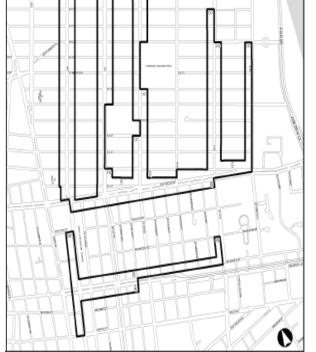
\* \* \*

#### Special Southern Hunters Point District

The "Special Southern Hunters Point District" is a special purpose district designated by the letters "SHP" in which special regulations set forth in Article XII, Chapter 5, apply. The Special Southern Hunters Point District appears on the #zoning maps# superimposed on other districts and its regulations supersede, supplement and modify those of the districts upon which it is imposed.

Chapter 3

Comprehensive Off-Street Parking Regulations in Community Districts 1, 2, 3, 4, 5, 6, 7 and 8 in the Borough of Manhattan and a Portion of Community Districts 1 and



Map 14: Portion of Community District 3, Manhattan

establishing within a proposed R10 District a C2-5 District bounded by:

4.

- the southerly street line of 50th Avenue a. and its westerly prolongation, a line 5 feet easterly of Center Boulevard\*, 51st Avenue\*, and Center Boulevard\*;
- the southerly street line of 50th Avenue, b. 2nd Street, 51st Avenue\*, and a line 75 feet westerly of 2nd Street;
- c. a line 105 feet northerly of Borden Avenue\*, 2nd Street, a line 144 feet southerly of Borden Avenue\*, a line 75 feet westerly of 2nd Street, a line 75 feet southerly of Borden Avenue\*, Center Boulevard\*, Borden Avenue\*, a line 105 feet westerly of 2nd Street, a line 75 feet northerly of Borden Avenue\*, and a line 75 feet westerly of 2nd Street;
- a line 118 feet northerly of 54th Avenue\*, d. 2nd Street, 55th Avenue\*, and a line 75 feet westerly of 2nd Street;
- 54th Avenue\*, a line 75 feet easterly of e. Center Boulevard\*, 55th Avenue\*, and Center Boulevard\*;
- f. the southerly boundary line of a park\*

the Borough of Queens

\* \* 13-01 Applicability

In Manhattan Community Districts 1, 2, 3, 4, 5, 6, 7 and 8, and the portion of Queens Community Districts 1 and 2 bounded by Queens Plaza North, 21st Street, 41st Avenue, 29th Street, 40th Road, Northern Boulevard, 43rd Street, Skillman Avenue, 39th Street, 48th Avenue, 30th Street, 49th Avenue, Dutch Kills Canal, Newtown Creek, Second Street, the East River, the westerly prolongation of 50th Avenue, Center Boulevard, 49th Avenue, Fifth Street, Anable Basin, and the East River ("Long Island City subject area"), #accessory# off-street parking spaces, #public parking lots# and #public parking garages# shall be used or #developed# in accordance with the provisions of this Chapter, except as otherwise provided in Section 13-011 (Exceptions). In the event of a conflict between the provisions of this Chapter and those contained in special purpose district regulations or Sections 26-05 26-15 (Curb Cuts) or 37-30 (STREETSCAPE), the more restrictive provisions shall apply. For the purpose herein, the more restrictive provisions shall be considered those which permit the:

Chapter 4 Sidewalk Cafe Regulations

## 2712

# 14 - 44

Special Zoning Districts Where Certain Sidewalk Cafes Are Permitted

#Enclosed# or #unenclosed sidewalk cafes# shall be permitted, as indicated, in the following special zoning districts, where allowed by the underlying zoning. #Small sidewalk cafes#, however, may be located on #streets# or portions of #streets# within special zoning districts pursuant to the provisions of Section 14-43 (Locations Where Only Small Sidewalk Cafes Are Permitted).

\* \*

Queens	#Enclosed Sidewalk <u>Cafe#</u>	#Unenclosed <u>Sidewalk</u> <u>Cafe#</u>
Downtown Jamaica District	No	Yes
<u>Southern Hunters Point District</u>	<u>Yes</u>	<u>Yes</u>

\* \*

ARTICLE VI SPECIAL REGULATIONS APPLICABLE TO CERTAIN AREAS

CHAPTER 2 SPECIAL REGULATIONS APPLYING IN THE WATERFRONT AREA

62-80 WATERFRONT ACCESS PLANS

*	*	*	
62	-85		
Bo	roug	h of Queens	

The following Waterfront Access Plans are hereby established within the Borough of Queens. All applicable provisions of Article VI, Chapter 2, remain in effect within the areas delineated by such plans, except as expressly set forth otherwise in the plans:

Q-1: Northern Hunters Point, as set forth in Section 62-851

Q-2: Downtown Flushing, as set forth in Section 62-852.

Q-3: Newtown Creek, in the #Special Southern Hunters Point District#, as set forth in Section 125-45 (Newtown Creek Waterfront Access Plan)

ARTICLE XII SPECIAL PURPOSE DISTRICTS

(All text is new; it is not underlined)

Chapter 5 Special Southern Hunters Point District

125-00GENERAL PURPOSES

The "Special Southern Hunters Point District" established in this Resolution is designed to promote and protect public health, safety and general welfare. These general goals include, among others, the following specific purposes:

- (a) to encourage well-designed new development that complements the built character of the Hunters Point neighborhood;
- (b) to maintain and reestablish physical and visual public access to and along the waterfront;
- to broaden the regional choice of residences by (c) introducing new affordable housing;
- (d) to achieve a harmonious visual and functional relationship with the adjacent neighborhood;
- to create a lively and attractive built environment (e) that will provide daily amenities and services for the use and enjoyment of area residents, workers

as superseded, supplemented or modified by the provisions of this Chapter. In the event of a conflict between the provisions of this Chapter and other regulations of this Resolution, the provisions of this Chapter shall control.

125-02 District Plan and Maps

The regulations of this Chapter are designed to implement the #Special Southern Hunters Point District# Plan.

The District Plan includes the following nine maps:

- Special Southern Hunters Point District Plan, Map 1 Subdistricts and Parcels
- Special Ground Floor Use Regulations Map 2
- Map 3 Maximum Base Heights and Street Wall Location

Map 4 Tower Areas

- Mandatory Sidewalk Widenings and Publicly Map 5 Accessible Open Area
- Publicly Accessible Private Street and Open Area in Map 6 Newtown Creek Subdistrict
- Newtown Creek Waterfront Access Plan Map 7
- Map 8 Permitted Curb Cut Locations
- 125-03Subdistricts

In order to carry out the purposes and provisions of this Chapter, the #Special Southern Hunters Point District# is divided into two subdistricts: the East River Subdistrict and the Newtown Creek Subdistrict. The East River Subdistrict is further subdivided into parcels A through G. The location and boundaries of the subdistricts and parcels are shown on Map 1 (Special Southern Hunters Point District Plan, Subdistricts and Parcels) in Appendix A.

125-04Applicability of District Regulations

#### 125-041

Modification of use and bulk regulations for zoning lots bounding parks

Where the #lot line# of a #zoning lot# coincides with the boundary of a #public park#, such #lot line# shall be considered to be a #street line# for the purposes of applying all # use # and # bulk # regulations of this Resolution.

125-042 Modification of Article VI, Chapter 2

The provisions of Sections 62-41 (Requirements for Waterfront Public Access) and 62-60 (DESIGN STANDARDS FOR THE WATERFRONT AREA) are modified as set forth in Section 125-45 (Newtown Creek Waterfront Access Plan).

125 - 10USE REGULATIONS

125 - 11

Ground Floor Use Along Designated Streets

Map 2 (Special Ground Floor Use Regulations) in Appendix A of this Chapter specifies locations where the special ground floor #use# regulations of this Section apply. Such regulations shall apply along the entire #street# frontage of the #building#, as indicated on Map 2.

#Uses# located on the ground floor level or within five feet of #curb level#, and within 30 feet of the #street wall# shall be limited to #commercial# or #community facility uses# permitted by the underlying district. A building's #street# frontage shall be allocated exclusively to such #uses#, except for lobby space. In no event shall the length of #street# frontage occupied by lobby space exceed, in total,  $40\ \text{feet}\ \text{or}\ 25$ percent of the building's total #street# frontage, whichever is less, except that the length of lobby frontage need not be less than 20 feet.

125 - 12Transparency Requirements

The provisions of this Section shall apply to any #street wall# of a #building# containing ground floor #commercial# or #community facility uses#, excluding #schools#. Each such ground floor #street wall# shall be glazed with transparent materials which may include show windows, glazed transoms or glazed portions of doors. Such glazed area shall occupy at least 50 percent of the area of each such ground floor #street wall# measured to a height of 10 feet above the level of the adjoining sidewalk or public access area.

publicly accessible area, except that this provision shall not apply to entrances or exits to parking garages.

25 - 20FLOOR AREA REGULATIONS

125 - 21East River Subdistrict

In the East River Subdistrict, the maximum #residential floor area ratio# shall be as set forth in the table below, and no #floor area# bonuses shall apply.

Parcel	Maximum Floor Area
Parcel A Parcel B Parcel C Parcel D Parcel E Parcel F Parcel G	12.0 10.0 10.5 12.0 12.0 10.0 12.0

125 - 22

(b)

(2)

Newtown Creek Subdistrict

In the Newtown Creek Subdistrict, the maximum #floor area ratio# shall be 2.75, and may be increased only as set forth in this Section.

(a) Floor area bonus for public amenities

> For #developments# located within the Newtown Creek Subdistrict that provide a publicly accessible private street and open area, the #floor area ratio# may be increased from 2.75 to a maximum permitted #floor area ratio# of 3.75, provided that the Chair of the City Planning Commission has certified that such publicly accessible private street and open area comply with the design standards of Section 125-43 (Private Street Requirements) and paragraph (b) of Section 125-44 (Publicly Accessible Open Area Requirements).

Floor area increase for Inclusionary Housing

- (1) Within the #Special Southern Hunters Point District#, the Newtown Creek Subdistrict shall be an #Inclusionary Housing designated area#, pursuant to Section 12-10 (DEFINITIONS), for the purpose of making the Inclusionary Housing Program regulations of Section 23-90, inclusive, and this Section, applicable within the Special District.
  - In the Newtown Creek Subdistrict, for #developments# that provide a publicly accessible private street and open area that comply with the provisions of paragraph (a) of this Section, the #floor area ratio# for any #zoning lot# with #buildings# containing #residences# may be increased from 3.75 to a maximum #floor area ratio# of 5.0 through the provision of #lower income housing#, pursuant to the provisions relating to #Inclusionary Housing designated areas# in Section 23-90 (INCLUSIONARY HOUSING), except that the height and setback regulations of paragraph (b) of Section 23-942 shall not apply. In lieu thereof, the special height and setback regulations of Section 125-30 (HEIGHT AND SETBACK REGULATIONS), inclusive, of this Chapter shall apply.

125 - 30HEIGHT AND SETBACK REGULATIONS

The underlying height and setback regulations shall not apply, except as set forth in this Section. In lieu thereof, the height and setback regulations of this Section, 125-30, inclusive, shall apply. All heights shall be measured from the #base plane#.

125 - 31**Rooftop Regulations** 

Permitted obstructions (a)

- and visitors;
- to take maximum advantage of the beauty of the (f) East River waterfront and provide an open space network comprised of public parks, public open space and public access areas;
- (g) to provide flexibility of architectural design within limits established to assure adequate access of light and air to the street, and thus to encourage more attractive and economic building forms; and
- (h) to promote the most desirable use of land and building development in accordance with the district plan for Southern Hunters Point and thus conserve the value of land and buildings and thereby protect the City's tax revenues.

#### 125-01**General Provisions**

In harmony with the general purpose and intent of this Resolution and the general purposes of the #Special Southern Hunters Point District#, the regulations of the #Special Southern Hunters Point District# shall apply to all #developments#, #enlargements#, alterations and changes of #use# within the #Special Southern Hunters Point District#, except as otherwise provided in this Chapter. The regulations of all other Chapters of this Resolution are applicable, except

#### 125 - 13Location of Uses in Mixed Buildings

The provisions of Section 32-422 (Location of floors occupied by non-residential uses) are modified to permit #residential uses# on the same #story# as a non-#residential use# provided no access exists between such #uses# at anv level containing #residences# and provided any non-#residential uses# are not located directly over any #residential uses#. However, such non-#residential uses# may be located over a #residential use# by authorization of the City Planning Commission upon a finding that sufficient separation of #residential uses# from non-#residential uses# exists within the #building#.

#### 125 - 14Security Gates

All security gates that are swung, drawn or lowered to secure commercial or community facility premises shall, when closed, permit visibility of at least 75 percent of the area covered by such gate when viewed from the #street# or any

The provisions of Section 33-42 (Permitted Obstructions) shall apply to all #buildings# within the #Special Southern Hunters Point District#, except that elevator or stair bulkheads, roof water tanks, cooling towers or other mechanical equipment (including enclosures), may penetrate a maximum height limit provided that either the product, in square feet, of the #aggregate width of street walls# of such obstructions facing each #street# frontage, times their average height, in feet, shall not exceed a figure equal to eight times the width, in feet, of the #street wall# of the #building# facing such frontage or, the #lot coverage# of all such obstructions does not exceed 20 percent of the #lot coverage# of the #building#, and the height of all such obstructions does not exceed 40 feet. In addition, dormers may penetrate a maximum base height in accordance with the provisions of paragraph (c) of Section 23-621 (Permitted obstructions in certain districts).

(b)

Screening requirements for mechanical equipment

For all #developments# and #enlargements#, all mechanical equipment located on any roof of a #building or other structure# shall be fully enclosed, except that openings in such enclosure shall be permitted only to the extent necessary for ventilation and exhaust.

#### 125-32 Balaani

Balconies

Balconies shall not be permitted below the applicable maximum base height set forth in Section 125-33. Above the applicable maximum base height, balconies are permitted provided that at least 50 percent of the perimeter of the balcony is bounded by building walls, exclusive of parapet walls.

#### 125-33 Required Street Walls

For the purposes of applying the height and setback regulations of this Section, the boundaries of sidewalk widenings required pursuant to Section 125-41, the boundaries of publicly accessible private streets and open areas required pursuant to Sections 125-43 and 125-44, and #lot lines# of any #public park# that abut #zoning lots# shall be considered to be #street lines#.

(a) Street wall location

Map 3 (Maximum Street Wall Heights) in Appendix A specifies locations where #street walls# are required to be provided in accordance with the provisions of this Section. Such #street walls# shall be located as specified on Map 3.

(b) Maximum base heights and recesses

Required street walls shall extend up to at least a minimum base height of 40 feet or the height of the #building#, whichever is less. The maximum base height of such #street walls# shall be as indicated on Map 3. Where #street walls# are required to be located on the #street line#, recesses, not to exceed three feet in depth, shall be permitted on the ground floor where required to provide access to the #building#, and recesses, not to exceed five feet in depth, shall be permitted on the ground floor where required to provide access to utilities. Above a height of 12 feet above adjoining grade, up to 30 percent of the #aggregate width of street walls# may be recessed beyond the #street line#.

(c) Required setbacks and maximum building heights

Setbacks are required for all portions of #buildings# that exceed the applicable maximum base height, except #schools#. All required setbacks shall be provided at a height not lower than 40 feet. A setback with a depth of at least 10 feet shall be provided from any #street wall# fronting on a #wide street#, and a setback with a depth of at least 15 feet shall be provided from any #street wall# fronting on a #narrow street#, except that the depth of such setbacks may include the depth of any permitted recesses in the #street wall#. For the purposes of this paragraph, (c), the following shall be considered #wide streets#:

- (1) Second Street between 54th Avenue and Borden Avenue;
- (2) 55th Avenue between Center Boulevard and Second Street;
- (3) any publicly accessible private street and open area constructed pursuant to Section 125-43 or paragraph (b) of Section 125-44, as applicable; and
- (4) Center Boulevard between 50th Avenue and 57th Avenue.

Above the applicable maximum base height, the maximum building height shall be 125 feet, except where towers are permitted pursuant to Section 125-34.

125-34 Towers

(b)

Any portion of a #building# that exceeds a height of 125 feet shall comply with the following provisions:

(a) Tower location and maximum tower height

All towers shall be located entirely within a Tower Area as designated on Map 4. The maximum height of such towers shall be as indicated for the specified location on Map 4. Where tower heights are limited to 310 feet and 360 feet, such heights may be exceeded by a penthouse portion of a #building#, provided any #story# of a #building# within such penthouse portion does not exceed 85 percent of the gross area of the highest #story# of the same #building# entirely below a height of 310 feet or 360 feet, as applicable, and the maximum height of such penthouse portion does not exceed 40 feet. 125-35 Authorization for Height and Setback Modifications

Within the #Special Southern Hunters Point District#, for any #development# or #enlargement#, the City Planning Commission may modify the regulations set forth in Section 125-30, inclusive, provided the Commission finds that such modifications:

- (a) will result in a better distribution of #bulk# on the #zoning lot# and will not adversely affect access to light and air for surrounding public access areas, #streets# and properties;
- (b) are consistent with the goals of the Special District to provide flexibility of architectural design and encourage more attractive building forms; and
   (c) will result in a #development# or #enlargement#
- c) will result in a #development# or #enlargement# that enhances the streetscape and is compatible with #development# in the surrounding area.

The Commission may prescribe additional conditions and safeguards to minimize adverse effects of the #development# or #enlargement# on the character of the surrounding area.

125-40 DISTRICT PLAN ELEMENTS

125-41

Sidewalk Widenings

Map 5 (Mandatory Sidewalk Widenings and Publicly Accessible Open Area) in Appendix A of this Chapter specifies locations of mandatory sidewalk widenings. The depth of such sidewalk widenings shall be as indicated on Map 5 and shall be measured perpendicular to the #street line# unless otherwise indicated. All sidewalk widenings shall be improved to Department of Transportation standards for sidewalks, shall be at the same level as the adjoining public sidewalk, and shall be accessible to the public at all times.

125-42 Street Tree Plantings

All #developments#, #enlargements# that increase the #floor area# on a #zoning lot# by 20 percent or more, or conversions of a non-#residential building# to a #residential use# shall provide one #street# tree, pre-existing or newly planted, for every 25 feet of #street# frontage of the #zoning lot#. Fractions equal to or greater than one-half resulting from this calculation shall be considered to be one tree. Such trees shall be planted at approximately equal intervals along the entire length of the curb of the #street#, except where the Department of Parks and Recreation determines such tree planting would be infeasible. The species and caliper of all #street# trees shall be determined by the Department of Parks and Recreation and all such trees shall be planted by the owner of the #development#, #enlargement# or converted #building# in accordance with the #street# tree planting standards of the Department of Parks and Recreation.

125-43 Private Street Requirements

In the Newtown Creek Subdistrict, where a private street is provided pursuant to paragraph (a) of Section 125-22, such private street shall be constructed to minimum Department of Transportation standards for public #streets#, including lighting, curbs and curb drops. Such private street shall consist of a paved road bed with a minimum width of 34 feet from curb to curb with 13-foot wide sidewalks on each side along its entire length. Such private street shall be located as shown on Map 6.

#### 125-44

Publicly Accessible Open Area Requirements

In the East River Subdistrict, on Parcel G, where a publicly accessible private open area is required as shown on Map 5 (Mandatory Sidewalk Widenings and Publicly Accessible Open Area), no excavation or building permit shall be issued for any #development# on such parcel until the Chairperson of the City Planning Commission certifies to the Department of Buildings that a site plan for such open area has been submitted for such area that is consistent with the Department of Parks and Recreation design standards used for the

accessible private open area is provided pursuant to paragraph (a) of Section 125-22, no excavation or building permit shall be issued for any #development# on such parcel until the Chairperson of the City Planning Commission certifies to the Department of Buildings that a site plan for such open area has been submitted for such area that is consistent with the Department of Parks and Recreation design standards used for the used for the development of the #public park# located on 55th Avenue between Center Boulevard and Second Street. A certification under this paragraph shall be granted on condition that an acceptable restrictive declaration is executed and filed , binding the owners, successors and assigns to develop such publicly accessible private open area in accordance with the approved site plan and to maintain such open area in accordance with maintenance standards acceptable to the Department of Parks and Recreation.

#### 125-45

Newtown Creek Waterfront Access Plan

Map 7 shows the boundaries of the area comprising the Newtown Creek Waterfront Access Plan and the location of certain features mandated or permitted by the Plan. The plan area consists of Block 11, Lot 1, as established on (effective date of amendment).

(a) Modification of #use# requirements

All Use Group 6 and 9 #uses# listed in Section 62-212 (Waterfront-enhancing uses) shall be a permitted #use# in #Residence Districts# within the Newtown Creek Waterfront Access Plan, provided that:

- (1) such #use# is limited to not more than 10,000 square feet of #floor area# per establishment;
- (2) the total amount of #floor area# used for such #uses# does not exceed two percent of the total amount of #floor area# permitted on the #zoning lot#; and
   (2) whether the set of the level of the lev
- (3) such #uses# are located below the level of the first #story# ceiling of a #building#.

Additionally, docks for water taxis and docks or mooring facilities for non-commercial pleasure boats (Use Group 6) shall be a permitted #use# within the Newtown Creek Waterfront Access Plan.

Modifications of design standards

The provisions of Sections 62-41 (Requirements for Waterfront Public Access) and 62-60 (DESIGN STANDARDS FOR THE WATERFRONT AREA) are modified at the following designated locations which are shown on Map 7:

(1) #Shore public walkway#

The requirements for Prototype I described in paragraph (b)(1) of Section 62-831 (Waterfront Access Plan BK-1: Greenpoint-Williamsburg) shall apply to all new #development#.

(2) #Upland connection#

A single #upland connection# shall be provided through Block 11, Lot 1 abutting the prolongation of 5th Street and extending from the shore public walkway northerly to 54th Avenue.

(3) #Supplemental public access area#

#Supplemental public access areas# shall be provided pursuant to Section 62-415, paragraph (a), and shall be located as indicated on Map 7.

125-46

(b)

Phased Implementation of Publicly Accessible Areas

In the Newtown Creek Subdistrict, the Chairperson shall allow for the phased implementation of all required publicly accessible areas upon certification to the Commissioner of Buildings that a plan has been submitted that provides for an amount of public access area proportionate to the amount of #floor area# being #developed# in each phase. For any #development# located within 100 feet of a #shoreline#, the initial phase shall provide, at a minimum, the required #shore public walkway# and any adjacent #supplemental public access areas# located between such #development# and such #shore public walkway#. For any #development# that fronts upon 54th Avenue, the initial phase shall provide, at a minimum, the required publicly accessible private street.

Orientation and maximum tower size The outermost walls of each #story# located entirely above a height of 125 feet shall be inscribed within a rectangle. The maximum length of any side of such rectangle that is parallel or within 45 degrees of being parallel to Second Street or Center Boulevard, whichever is closest, shall be 95 feet. The maximum length of any other side of such rectangle shall be 170 feet. Each #story# of a tower located entirely above a height of 125 feet shall not exceed a gross area of 11,000 square feet.

However, on Parcel G in the East River Subdistrict, the maximum length of the side of such rectangle that is parallel or within 45 degrees of being parallel to Second Street shall not exceed 170 feet.

(e) Tower and base integration

Notwithstanding the setback provisions of paragraph (c) of Section 125-33, up to 50 percent of the #street wall# width of a tower may rise sheer from grade without setback. development of the adjacent #public park#. A certification under this paragraph shall be granted on condition that an acceptable restrictive declaration is executed and filed, binding the owners, successors and assigns to develop such publicly accessible private open area in accordance with the approved site plan and to maintain such open area in accordance with maintenance standards acceptable to the Department of Parks and Recreation.

In the event that Parcel G is not owned by the City, then, prior to design and development of the publicly accessible open area, the owner of Parcel G may make a request directed to the Office of the Mayor to transfer to the City its fee simple absolute interest, free and clear of any encumbrances in the such open area. The City may accept the transfer request, provided that development of the open area is made in accordance with guidelines established by the Chairperson of the City Planning Commission and the Commissioner of Parks and Recreation, and transfer is made pursuant to such instruments as are necessary for implementation. In the event of a transfer, the #bulk# and parking computations for the #zoning lot# shall include the transferred property and such transfer shall not be deemed a #non-compliance#.

(b) In the Newtown Creek Subdistrict, where a publicly

#### 125-50 PARKING REGULATIONS

The regulations governing permitted and required #accessory# off-street parking spaces of Article I, Chapter 3 (Comprehensive Off-Street Parking Regulations in Community Districts 1, 2, 3, 4, 5, 6, 7 and 8 in the Borough of Manhattan and a Portion of Community Districts 1 and 2 in the Borough of Queens) and Article II, Chapter 5; Article III, Chapter 6; and Article IV, Chapter 4 (Accessory Off-Street Parking and Loading Regulations) shall apply except as set forth in this Section.

125-51 General Regulations

For the purposes of Section 125-50 (PARKING REGULATIONS), inclusive, the #floor area# of a #building# shall not include floor space used for #accessory# off-street parking spaces provided in any #story# located not more than 33 feet above #curb level#.

No <code>#public</code> parking garages<code>#</code> or <code>#public</code> parking lots<code>#</code> shall be permitted.

125-52 Location of off-street parking spaces

Special Southern Hunters Point District

Map 6. Publicly Accessible Private Street and Open Area in Newtown Creek Subdistrict

#### (a) Enclosure of spaces

All off-street parking spaces shall be located within facilities that, except for entrances and exits, are entirely below the level of any #street# or publicly accessible open area upon which such facility or portion thereof fronts, or shall be located, at every level above-grade, behind commercial, community facility or #residential floor area# so that no portion of such parking facility is visible from adjoining #streets# or publicly accessible open areas. Such #floor area# shall have a minimum depth of 30 feet. Rooftop landscaping

Any roof area of a parking garage not otherwise covered by a #building# and larger than 400 square feet shall be landscaped. Up to five percent of such roof area may be used for mechanical equipment, provided that such mechanical equipment is screened from view by a fence which is at least 75 percent opaque or by at least three feet of dense planting. Up to 25 percent of such roof area may be accessible solely from an adjacent #dwelling unit# and the remaining roof area shall be accessible for the recreational use of the occupants of the building in which it is located. Hard surfaced areas shall not cover more than 60 percent of such roof area. #Schools# shall be exempt from the provisions of this paragraph, (b).

#### 125-53

Maximum Size of Permitted Accessory Group Parking Facilities

In the East River Subdistrict, Section 13-134 (Multiple use development) shall apply except that the maximum number of spaces within an #accessory# parking facility for a multiple #use development# shall be 780. Section13-141 (Location of accessory off-street parking spaces) shall not apply.

In the Newtown Creek Subdistrict, Section 13-134 shall apply except that the maximum number of spaces within an #accessory# parking facility for a multiple #use development# shall not exceed 40 percent of the number of #dwelling units# within the #development#.

#### 125-54

Off-site Facilities in the East River Subdistrict

In the East River Subdistrict, all #accessory# off-street parking spaces may be provided within parking facilities on #zoning lots# other than the same #zoning lot# as the #uses# to which they are #accessory#, provided such parking facilities are located within the #Special Southern Hunters Point District#, and the number of parking spaces within such facility shall not exceed the combined maximum number of spaces permitted on each off-site #zoning lot# using such facility, less the number of any spaces provided on such #zoning lots#.

#### 125-55 Location of curb cuts

Curb cuts are permitted only in the locations indicated on Map 8 (Permitted Curb Cut Locations) in Appendix A. The aggregate width of all curb cuts provided for any #development# shall not exceed 50 feet.

#### 125-56

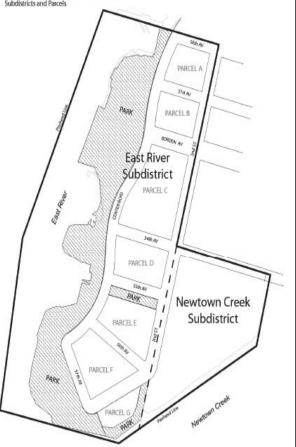
Accessory Indoor Bicycle Parking

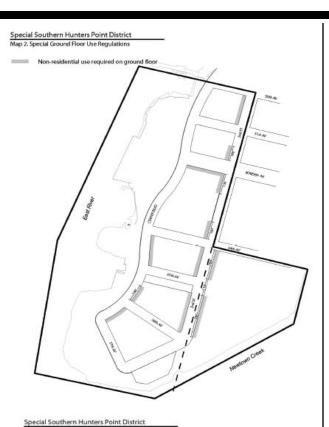
Within the #Special Southern Hunters Point District#, a designated area for #accessory# bicycle parking shall be provided for all #developments# or #enlargements#. Such designated area shall be enclosed, accessible and secure, and excluded from the definition of #floor area#. #Accessory# facilities, such as lockers, showers and circulation space shall also be excluded from the definition of #floor area#.

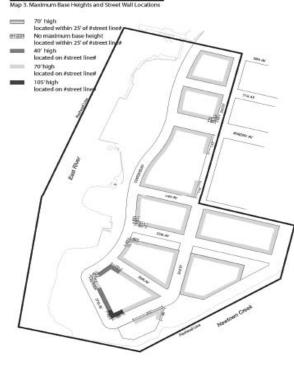
- (a) For #residential buildings# with ten or more #dwelling units#, one bicycle parking space shall be provided for every two #dwelling units#, up to a maximum of 200 bicycle parking spaces.
- (b) For #developments# or #enlargements# with at least 10,000 square feet of Use Group 6B office #use#, one bicycle parking space shall be provided for every 5,000 square feet of such office #use#, up to a maximum of 200 bicycle parking spaces.
- (c) For #developments# or #enlargements# with at least 10,000 square feet of Use Group 6A or 6C retail #use#, one bicycle parking space shall be provided for every 5,000 square feet of such #use#, up to a maximum of 100 bicycle parking spaces.

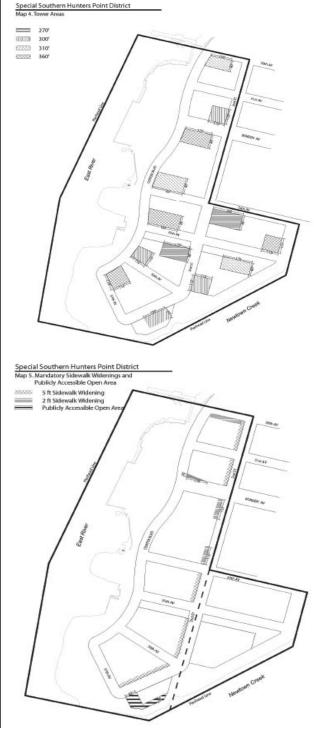
#### Special Southern Hunters Point District


Map 1. Special Southern Hunter's Point District Plan, Subdistricts and Parcels













(b)



#### **CD 2**

**CD 2** 

1)

#### C 080364 PQQ

**IN THE MATTER OF** an application submitted by the Department of Housing Preservation and Development, pursuant to Section 197-c of the New York City Charter for the acquisition of property located at 2nd Street (Block 1, lots 1 and 10; Block 5, lot 1; Block 6, lots 1, 2, and 14); the bed of 54th Avenue between 2nd Street and the East River; and the bed of 55th Avenue between 2nd Street and the East River.

#### No. 9

#### C 080365 HAQ

**IN THE MATTER OF** an application submitted by the Department of Housing Preservation and Development (HPD):

- pursuant to Article 16 of the General Municipal Law of New York State for:
  - a) the designation of property located at 1, 2nd Street (Block 1, Lot 1), 2nd Street (Block 1, Lot 10), 54-02 2nd Street (Block 5, Lot 1), 51-24, 51-20, and 52-50 2nd Street (Block 6, Lots 1, 2, and 14), and de-

mapped portions of 54th and 55th Avenues, as an Urban Development Action Area; and

- b) an Urban Development Action Area Project for such area; and
- 2) pursuant to Section 197-c of the New York City Charter for the disposition of such property to a developer selected by HPD;

to facilitate development of Hunters Point South, a mixed-use development.

#### NOTICE

On Wednesday, August 13, 2008, at 9:00 A.M., in the Tishman Auditorium, of Vanderbilt Hall, New York University Law School Campus, located at 40 Washington Square South in Manhattan, a public hearing is being held by the Deputy Mayor for Economic Development in conjunction with the above ULURP hearing to receive comments related to a Draft Environmental Impact Statement (DEIS) concerning various actions to establish the Special Hunters Point South District including a change to the Zoning Map; discontinuance, elimination and closure all of the streets and parkland in the new special district and the establishment of a new street system and parks; and the acquisition and disposition of a site to create 5,000 units of housing, in Queens Community District 2.

This hearing is being held pursuant to the State Environmental Quality Review Act (SEQRA) and City Environmental Quality Review (CEQR), CEQR No. 08DME006Q.

#### BOROUGH OF QUEENS Nos. 10, 11, 12, 13, 14 & 15 WILLETS POINT DEVELOPMENT PLAN NOTE: This hearing is not likely to begin before 12 noon. No. 10

C 080221 MMQ

**CD 7** IN THE MATTER OF an application, submitted by the New York City Economic Development Corporation, pursuant to Sections 197-c and 199 of the New York City Charter and Section 5-430 et. seq. of the New York City Administrative Code by the New York City Economic Development Corporation, for an amendment to the City Map involving:

- the elimination, discontinuance and closing of streets within an area bounded by 126th Street, Northern Boulevard, Van Wyck Expressway Extension and Roosevelt Avenue;
- the adjustment of grades necessitated thereby; and any acquisition or disposition of real properties related thereto,

in accordance with Map Nos. 5000, 5001 and 5002, all dated March 25, 2008, and signed by the Borough President.

**CD 7** C 080381 ZMQ IN THE MATTER OF an application submitted by the New York City Economic Development Corporation and the Department of Housing Preservation and Development pursuant to Sections 197-c and 201 of the New York City Charter for an amendment of the Zoning Map, Section Nos. 10a and 10b:

- 1. changing from an R3-2 District to a C4-4 District property bounded by Northern Boulevard, the westerly line of a westerly service entrance of Van Wyck Expressway Extension, the southeasterly street line of a service entrance, the southeasterly street line of Willets Point Boulevard\*, the northeasterly centerline prolongation of 34th Avenue\*, Willets Point Boulevard\*, and a southerly service exit of Northern Boulevard;
- 2. changing from an M3-1 District to a C4-4 District property bounded by Northern Boulevard, a southerly service exit of Northern Boulevard, Willets Point Boulevard\*, the northeasterly centerline prolongation of 34th Avenue\*, the southeasterly street line of Willets Point Boulevard\*, the southeasterly street line of a service entrance, the westerly boundary line of a park, a line 1280 feet northwesterly of Roosevelt Avenue, a line 540 feet northwesterly of a U.S. Pierhead and Bulkhead Line, Roosevelt Avenue, and 126th Street; and

sections, establishing a special district in Community District 7, Borough of Queens.

Matter <u>underlined</u> is new, to be added; Matter within # # is defined in Section 12-10; Matter in strikeout is old, to be deleted: \* indicates where unchanged text appears in the Zoning Resolution

\* \* \* 11-12

**Establishment of Districts** 

In order to carry out the purposes and provisions of this Resolution, the following districts are hereby established:

\* \* \*

Establishment of the Special West Chelsea District

In order to carry out the special purposes of this Resolution as set forth in Article IX, Chapter 8, the #Special West Chelsea District# is hereby established.

Establishment of the Special Willets Point District

In order to carry out the special purposes of this Resolution as set forth in Article XII, Chapter 4, the #Special Willets Point District# is hereby established.

\*

12-10 DEFINITIONS

\* \* Special West Chelsea District

## Special Willets Point District

The "Special Willets Point District" is a Special Purpose District designated by the letters "WP" in which special regulations set forth in Article XII, Chapter 4, apply. The #Special Willets Point District# appears on the #zoning maps# superimposed on other districts and its regulations supplement or supersede those of the districts on which it is <u>superimposed.</u>

Story

14-44

#### **Special Zoning Districts Where Certain Sidewalk** Cafes are Permitted

\* \* \*

#Enclosed# or #unenclosed sidewalk cafes# shall be permitted, as indicated, in the following special zoning districts, where allowed by the underlying zoning. #Small sidewalk cafes#, however, may be located on #streets# or portions of #streets# within special zoning districts pursuant to the provisions of Section 14-43 (Locations Where Only Small Sidewalk Cafes Are Permitted).

Queens	*	 * iclos wall	ed x Cafe	e#		nenclosed walk Cafe#
Downtown Jamaica Distri Special Willets Point Distr		No <u>Yes</u> *			Ye: Ye:	-

All text is new; it is not underlined

**Article XII - Special Purpose Districts** Chapter 4 **Special Willets Point District** 

124-00

# GENERAL PURPOSES

(c)

The "Special Willets Point District" established in this Resolution is designed to promote and protect public health, safety and general welfare. These general goals include, among others, the following specific purposes:

- to transform Willets Point into a diverse and (a) sustainable community that enhances connections to its surroundings through a unique combination of uses;
- to create a retail and entertainment destination (b) that catalyzes future growth and strengthens Flushing's role as a nexus of economic, social and

to promote the most desirable use of land and building development in accordance with the District Plan and Urban Renewal Plan for Willets Point and thus improve the value of land and buildings and thereby improve the City's tax revenues

#### 124-01 **General Provisions**

(j)

The provisions of this Chapter shall apply to all #developments#, #enlargements#, #extensions#, alterations and changes of #use# within the #Special Willets Point District#. The regulations of all other Chapters of this Resolution are applicable, except as superseded, supplemented or modified by the provisions of this Chapter. In the event of a conflict between the provisions of this Chapter and other regulations of this Resolution, the provisions of this Chapter shall control.

124-02

# Definitions

#### **Connector street**

A "connector street" shall be a way intended for general public use located and designed in accordance with requirements set forth in Section 124-41 (Standards for Streets and Blocks).

#### Eastern perimeter street

The "eastern perimeter street" shall be a way intended for general public use located and designed in accordance with requirements set forth in Section 124-41 (Standards for Streets and Blocks).

#### Primary retail street

The "primary retail street" shall be a way intended for general public use located and designed in accordance with requirements set forth in Section 124-41 (Standards for Streets and Blocks).

#### **Residential street**

A "residential street" shall be a way intended for general public use located and designed in accordance with requirements set forth in Section 124-41 (Standards for Streets and Blocks).

#### **Retail street**

A "retail street" shall be a way intended for general public use located and designed in accordance with requirements set forth in Section 124-41 (Standards for Streets and Blocks).

#### Service street

A "service street" shall be a way intended for general public use located and designed in accordance with requirements set forth in Section 124-41 (Standards for Streets and Blocks).

#### Street

For the purposes of establishing #blocks# and applying the #use#, #signage#, height and setback, #court#, publicly accessible open space regulations and curb cut regulations of this Chapter, #connector streets#, the #eastern perimeter street#, the #primary retail street#, #residential streets#, #retail streets# and #service streets# shall be considered #streets#, and their boundaries shall be treated as #street lines#.

124-03 **District Plan and Maps** 

District Maps are located within Appendix A of this Chapter and are hereby incorporated and made part of this Resolution. They are incorporated for the purpose of specifying locations where special regulations and requirements set forth in the text of this Chapter apply.

The District Plan includes the following five maps:

- Map 1 Special Willets Point District
- Map 2 Mandatory Intersections
- Location Requirements for Convention Center. Map 3 -

establishing a Special Willets Point District ("WP") 3. bounded by Northern Boulevard, a westerly service entrance of Van Wyck Expressway Extension, the westerly boundary line of a park, a line 1280 feet northwesterly of Roosevelt Avenue, a line 540 feet northwesterly of a U.S. Pierhead and Bulkhead Line, Roosevelt Avenue, and 126th Street;

as shown on a diagram (for illustrative purposes only), dated April 21, 2008, and subject to the conditions of CEQR Declaration E-214.

\* Note: Willets Point Boulevard and 34th Avenue are proposed to be demapped under a related concurrent application C 080221 MMQ for a change in the City Map.

#### No. 12

#### **CD 7**

#### N 080382 ZRQ

IN THE MATTER OF an application submitted by the New York CityEconomic Development Corporation and the Department of Housing Preservation and Development pursuant to Section 201 of the New York City Charter for amendments of the Zoning Resolution of the City of New York, concerning the addition of Article XII, Chapter 4 (Special Willets Point District) and modifications of related

cultural activity;

- to encourage a mix of uses that compliment sporting venues within Flushing Meadows - Corona Park:
- to maximize utilization of mass transit, reducing (d) the automobile dependency of the redevelopment;
- (e) to create a livable community combining housing, retail and other uses throughout the district;
- (f) to create a walkable, urban streetscape environment with publicly accessible parks and open spaces for pedestrians;
- to build upon the diversity of Queens as well as the (g) proximity of regional transportation facilities, including the Van Wyck and Whitestone expressways, LaGuardia and JFK Airports and the Long Island Railroad;
- (h) to encourage the pedestrian orientation of ground floor uses;
- (i) to provide flexibility of architectural design within limits established to assure adequate access of light and air to the street, and thus to encourage more attractive and economic building forms; and

Cinema and Office Tower Map 4 - Height Limits Map 5 - Sheer Tower Wall Locations

124-04 **Applicability of District Regulations** 

124-041 **Applicability of Chapter 1 of Article I** 

Within the #Special Willets Point District#, Section 11-15 (Environmental Requirements) shall apply, except that prior to issuing a building permit for any #development#, or for an #enlargement#, #extension# or a change of #use#, on a tax lot or #zoning lot# that has an (E) designation for hazardous material contamination, noise or air quality, the Department of Buildings shall be furnished with a report from the Department of Environmental Protection (DEP) of the City of New York stating:

in the case of an (E) designation for hazardous (a) material contamination, that environmental requirements related to the (E) designation have been met for that lot; or

(b) in the case of an  $\left( E\right)$  designation for noise or air quality, that the plans and drawings for such #development# or #enlargement# will result in compliance with the environmental requirements related to the (E) designation.

#### 124-042

#### Applicability of Chapter 3 of Article VII

The following special permits by the Board of Standards and Appeals shall not be applicable:

Section 73-16 (Public Transit, Railroad or Electric Utility Substations) shall not apply to electrical utility substations. In lieu thereof, such #uses# shall be allowed within the #Special Willets Point District# upon authorization of the City Planning Commission pursuant to Section 124-16 (Authorization for Electrical Utility Substations)

#### 124-043

#### Applicability of Chapter 4 of Article VII

The following special permits by the City Planning Commission shall not be applicable:

Section 74-61 (Public Transit, Railroad or Electric Utility Substations) shall not apply to electrical utility substations. In lieu thereof, such #uses# shall be allowed within the #Special Willets Point District# upon authorization of the City Planning Commission pursuant to Section 124-16 (Authorization for Electrical Utility Substations)

#### 124-05

#### **Certification for Large Developments**

The requirements of this Section shall apply to #zoning lots# of at least 200,000 square feet of #lot area# containing:

- (a) #developments# resulting in at least 100,000 square feet of #floor area#, and
- (b) #enlargements# resulting in at least 100,000 square feet of #floor area# on such #zoning lots#.

No building permit shall be issued until the Chairperson of the City Planning Commission certifies to the Department of Buildings that such #developments# or #enlargements# comply with the provisions of this Section.

A set of drawings of sufficient scope and detail shall be submitted showing that:

- (1) all #streets# and private streets within or abutting the proposed #development# or #enlargement# comply with the provisions of Section 124-41 (Standards for Streets and Blocks), inclusive;
- (2) all #streets# and private streets within or abutting the proposed #development# or #enlargement# are constructed to grades acceptable to the Commissioner of Buildings and the Commissioner of Transportation;
- (3) all publicly accessible open areas within or abutting the proposed #development# or #enlargement# comply with the provisions of Section 124-50 (PUBLICLY ACCESSIBLE OPEN SPACE REQUIREMENTS), inclusive, and
- (4) for any portion of the #Special Willets Point District# not within the proposed #development# or #enlargement# and for which a certification pursuant to this Section has not been obtained, plans shall be submitted showing that the #development# or #enlargement# that is the subject of this certification will not preclude such portions of the #Special Willets Point District# from complying with the provisions of Section 124-41 and 124-50 under future certifications pursuant to this Section.

The Chairperson may allow for phased #development# upon certification to the Commissioner of Buildings that a plan has been submitted that provides for the completion of any private streets and publicly accessible open spaces that are integral to the #development# of a #building# or #buildings# The #use# regulations of the underlying district are modified (b) as set forth in this Section, inclusive.

124-11 Regulation of Residential Uses

124-111

#### Location of residential use within buildings

The provisions of Section 32-422 (Location of floors occupied by non-residential uses) are modified to permit #residential uses# on the same #story# as a non-#residential use# provided no access exists between such #uses# at any level containing #residences# and provided any non-#residential uses# are not located directly over any #residential uses#. However, such non-#residential uses# may be located over a #residential use# by authorization of the City Planning Commission upon a finding that sufficient separation of #residential uses# from non-#residential uses# exists within the #building#.

#### 124-112

#### **Residential entrances on residential streets**

Each ground floor #dwelling unit# on a #residential street# shall be directly accessible from such #residential street#. No more than one entrance to a #residential street# shall be required for any one ground floor #dwelling unit#.

#### 124 - 12

## **Regulation of Commercial Uses**

- (a) Within Area A, #uses# permitted in the underlying district shall be permitted.
- (b) Within Area B, #commercial# and special permit #uses# shall be limited to those #uses# permitted in a C1-4 District, provided that #commercial uses# shall be located no more than 100 feet from a #connector street#, 34th Avenue, Willets Point Boulevard or Area A. However, Physical Culture or Health Establishments shall be permitted within Area B pursuant to Section 73-36, provided that such use shall be located no more than 100 feet from a #connector street#, 34th Avenue, Willets Point Boulevard or Area A.
- (c) Within Area B, #uses# permitted in the underlying district shall be permitted within an area south of Willets Point Boulevard and contiguous with Area A, provided that such area shall be limited to 115,000 square feet in land area. Such area shall be the same area to which Section 124-15(h) applies.

#### 124-13

# Uses Permitted As-of-Right (not requiring Special Permit)

The following uses shall be permitted as-of-right and shall not require a special permit from the City Planning Commission or the Board of Standards and Appeals:

Trade Expositions with a capacity in excess of 2,500 persons (pursuant to Sections 124-181 and 124-41 (b)) provided that the facility has an area of no more than 400,000 square feet

Group Parking facilities exceeding 225 spaces, provided such facilities comply with the regulations set forth in Section 124-60 (OFF-STREET PARKING REGULATIONS), inclusive.

The following uses shall be permitted as-of-right in #buildings# with frontage on 126th Street and shall not require a special permit from the City Planning Commission or the Board of Standards and Appeals:

> Eating and Drinking Establishments with a capacity of more than 200 persons (Use Group 12) shall be permitted as-of-right within 100 feet of a #Residence District# boundary

Physical Culture or Health Establishments

Indoor Interactive Entertainment Facilities

Amusement Arcades

Maximum length of establishments facing 126th Street and the #primary retail street#

The length of ground floor frontage occupied by any establishment shall not exceed 110 feet along 126th Street and 65 feet along the #primary retail street#. Such maximum lengths shall apply within 50 feet of any #streetwall# facing 126th Street and the #primary retail street#. However, the provisions of this paragraph (b) shall not apply within 300 feet of Northern Boulevard.

Access to each establishment

Access to each ground floor establishment shall be provided directly from a #street.

Transparency

(c)

(d)

For any new #development# or #enlargement#, each ground floor #streetwall# shall be glazed with materials which may include show windows, glazed transoms or glazed portions of doors. Such glazed area shall occupy at least 70 percent of the area of each such ground floor #streetwall#, measured to a height of 10 feet above the level of the adjoining sidewalk or public access area. Not less than 50 percent of such glazed area shall be glazed with transparent materials and up to 20 percent of such area may be glazed with translucent materials.

However, in locations where such ground floor #streetwall# above the level of the adjoining sidewalk or public access area is below #base flood elevation#, the required glazed area shall occupy an area measured from #base flood elevation# to a height 10 feet above #base flood elevation#.

#### 124-15

(e)

#### **Modification of Sign Regulations**

The height of all #signs# shall be measured from #base flood elevation#. The underlying #sign# regulations shall apply, except as set forth in this Section.

- (a) Within Area B, the #sign# regulations of a C1 District shall apply, except pursuant to subsection (h) below.
- (b) Within Area A, the #sign# regulations of a C4 District shall apply, except for #streetwalls# facing Roosevelt Avenue, Northern Boulevard and 126th Street.
- (c) Within Area A, for #streetwalls# facing Roosevelt Avenue or Northern Boulevard, the #sign# regulations of a C4 District shall apply, except that #signs# shall be limited to 85 feet in height.
- (d) For #streetwalls# facing 126th Street to a height of 35 feet, the #sign# regulations of a C4 District shall apply, provided that the maximum projection of any #sign# from the exterior wall of a #building# shall be 4 feet, and the transparency requirements of paragraph (d) of Section 124-14 are met.
  - For #streetwalls# facing 126th Street above 35 feet in height, all #signs#, including #advertising signs#, #illuminated signs# and #flashing signs# shall be permitted without limitation on #surface area#, provided that:
    - (1) no such #signs# are higher than 85 feet;
    - (2) the maximum projection of any #sign# from the exterior wall of a #building# shall be 4 feet, except that projections not exceeding 6 feet are permitted, provided that such projections beyond four feet shall comprise not more than 20 percent of the #surface area# of such all #signs# on the establishment;
    - (3) the screening requirements for structured parking, if provided, of Section 124-62 are met;
- (f) Within 150 feet of the neighborhood park required pursuant to Section 124-50(b), #flashing signs# whose message is visible from such park shall not be permitted.

within each phase

All required private streets and publicly accessible open areas, once certified in accordance with the provisions of this Section, shall be duly recorded in the form of a signed declaration of restrictions, including a maintenance and operation agreement, indexed against the property, binding the owners, successors and assigns to provide such private streets and publicly accessible open areas and public access thereto in accordance with the plans certified by the Chairperson of the City Planning Commission. Such declaration or maintenance and operation agreement shall require that a bond be posted that would ensure that the private streets and public access areas are maintained in accordance with the declaration or maintenance and operation agreement and are closed only at authorized times. The filing of such declaration in the Borough Office of the Register of the City of New York shall be a precondition for the issuance of a building permit.

In addition, the private streets and publicly accessible open areas integral to the #development# or #enlargement# of a #building# or #buildings# shall be recorded on the certificate of occupancy for such #building# or #buildings# by the Department of Buildings and shall be a condition of issuance of such certificate of occupancy.

#### 124-10 USE REGULATIONS

#### 124-14 Retail Continuity

The following regulations shall apply within Area A to all portions of #buildings# with frontage on 126th Street, the #primary retail street#, the #secondary retail streets# and #connector streets#.

(a) Ground floor #uses#

#Uses# located on the ground floor level or within five feet of #base flood elevation# shall be limited to #commercial uses# permitted by the underlying district, but not including #uses# listed in Use Groups 6B, 6E, 8C, 8D, 9B, 10B or 12D. A building's frontage shall be allocated exclusively to such #uses#, except for lobby space or entryways, parking where permitted pursuant to Section 124-60, inclusive, and vehicular access where permitted pursuant to Section 124-64 (Curb Cut restrictions). Such #uses# shall have a minimum depth of 50 feet measured from any #street wall# facing 126th Street, the #primary retail street# and #connector streets#.

In no event shall the length of such frontage occupied by lobby space or entryways exceed, in total, 40 feet or 25 percent of the #building's# frontage, whichever is less, except that the width of a lobby need not be less than 20 feet.

- (g) The provisions of Section 32-67 (Special Provisions Applying Along District Boundaries) shall not apply in the #Special Willets Point District#.
- (h) Within the area wherein Section 124-12 (c) applies, subsection (b) above applies.

#### 124-16

(a)

(b)

#### Authorization for Electrical Utility Substations

Electrical utility substations shall be allowed in the #Special Willets Point District# in order to serve the needs of the District, and the regulations thereof shall be modified as necessary to accommodate the operational needs of the substation, upon authorization of the City Planning Commission which shall be issued upon finding, with respect to a proposed site, that:

to the extent reasonably permitted by the operational needs of the substation, the architectural and landscaping treatment of such #use# will blend harmoniously with the abutting area; and

if the site proposed for such #use# is within Area A,

that there are difficulties in locating such #use# within Area B.

The City Planning Commission may, consistent with costeffective operations and capital planning, and the operational needs of the substation, prescribe appropriate conditions and safeguards on matters necessary to effectuate the provisions of paragraph (a) of this Section which are not regulated by other applicable codes, laws, rules or regulations. The applicant shall provide the Department of City Planning with a general description of such codes, laws, rules or regulations and a certification that the proposed substations shall comply therewith.

#### 124-17 Special Permit for Cogeneration Power Plant

The City Planning Commission may permit a power plant not to exceed 25,000 square feet in #floor area#, provided that:

(a) the power plant is designed to maximize cogeneration potential to the greatest extent feasible; and

(b) the power plant is designed primarily to serve the Willets Point District; and

In addition, the Commissioner shall refer such application to the Department of Environmental Protection for a report.

The Commission may prescribe appropriate conditions or safeguards to minimize adverse effects on the character of the surrounding area including safety devices and the concealment of such use with building enclosures, landscaping, buffer zones, or other methods.

#### 124-18

# Location and Other Requirements for Specific Uses

# 124-181

# Convention center

A trade exposition center, hereinafter referred to as a convention center, is permitted in the #Special Willets Point District# only in accordance with this Section and Section and 124-412(b). A convention center may only be located in either of two areas within the #Special Willets Point District#, as depicted on Map 3 and as further described herein:

- (a) Entirely within 1,800 feet of the intersection of Roosevelt Avenue and 126th Street; or
- (b) Entirely within 650 feet of Northern Boulevard.

Furthermore, a convention center may not be located within 200 feet of 126th Street, and any portion of a convention center located between 200 feet and 450 feet of 126th Street shall be limited to no more than 50,000 square feet of #floor area#.

Section 124-14 (Retail Continuity) shall not be applicable to a convention center. In lieu thereof, the transparency requirements of this Section shall apply to the #streetwall# of the convention center facing a #connector street#. Such #streetwall# shall be glazed with materials which may include show windows, glazed transoms or glazed portions of doors. Such glazed area shall occupy at least 50 percent of the area of such #streetwall#, measured to a height of 15 feet above the level of the adjoining sidewalk or public access area. Not less than 40 percent of such area shall be glazed with transparent materials.

The main entrance(s) of such convention center shall be on a <code>#connector street#</code>.

#### 124-182 Location of theaters

Theaters comprising over 10,000 square feet in #floor area# shall be located entirely within 600 feet of the intersection of Roosevelt Avenue and 126th Street.

#### 124-183

#### Location of office uses in towers

Use Group 6B office #uses# located on any #story# entirely above 120 feet in height shall be located entirely within 600 feet of the intersection of Roosevelt Avenue and 126th Street. #commercial floor area ratio# of 2.0 and a maximum total #floor area ratio# of 4.6.

- Except as set forth in paragraph (4) below:
- (1) Within Area B north of 34th Avenue, the #floor area ratio# shall not exceed 2.0.
- (2) Within Area B south of 34th Avenue and north of Willets Point Boulevard, the maximum #commercial floor area ratio# shall be 2.0 and the maximum total #floor area ratio# shall be 3.0.
- (3) Within Area B south of Willets Point Boulevard, the maximum #commercial floor area ratio# shall be 2.0 and the maximum total #floor area ratio# shall be 4.0.
- (4) #Zoning lots# within Area B of at least 33 acres of #lot area# shall have a maximum #commercial floor area ratio# of 2.0 and a maximum total #floor area ratio# of 2.25.

#### 124-22 Height and Setback Regulations

(b)

The height and setback regulations of this Section shall apply throughout the #Special Willets Point District#, except that #developments# or #enlargements# that result in less than 100,000 square feet of #floor area# on #zoning lots# of less than 200,000 square feet shall be limited to the height and setback regulations of an R6B district. The height of all #buildings or other structures# shall be measured from the level of the adjoining sidewalk or other publicly accessible open area. For the purposes of this Section, 34th Avenue and Willets Point Boulevard shall be considered to be #connector streets# and 127th Street shall be considered to be a #residential street#.

(a) Street Wall Location and Base Heights

- (1) Except along 126th Street, Northern Boulevard and #residential streets#, at least 70 percent of the #aggregate width of street walls# shall be located within eight feet of the #street line# or public access area and shall extend without setback to at least a minimum base height of 60 feet or the height of the building, whichever is less, The maximum height of a #building or other structure# before setback shall be 85 feet. However, the minimum base height of a convention center shall be 40 feet or the height of the #building#, whichever is less.
- (2) Along 126th Street, at least 80 percent of the #aggregate width of street walls# shall be located within 60 feet of the #street line# of 126th Street and shall extend to at least a minimum base height of 60 feet, or the height of the #building#, whichever is less. The maximum height of a #building or other structure# before setback shall be 85 feet.
- Along 126th Street, for #buildings# (3)directly opposite Citifield Stadium, the provisions of subparagraph (2) above shall apply except that an additional lower setback shall be permitted where eating and drinking establishments with outdoor seating on terraces overlooking 126th Street are provided or where Physical Culture or Health Establishments utilize the outdoor area on the second #story#. Such terraces shall be located on the roof level of the ground floor level of the #building#, at a height not lower than 20 feet or higher than 30 feet above the level of the sidewalk fronting the 126th #streetwall# of the #building#, and shall have a minimum depth of 15 feet.
- (4) Along #residential streets#, at least 70 percent of the #aggregate width of street

# THE CITY RECORD

(5) Along Northern Boulvard, no portion of a #streetwall# shall be located closer to Northern Boulevard than eight feet. At least 70 percent of the #aggregate width of street walls# shall be located between eight and 15 feet of the Northern Boulevard #street line# and shall extend without setback to at least a minimum base height of 60 feet or the height of the building, whichever is less, The maximum height of a #building or other structure# before setback shall be 85 feet.

- (6) Wherever an open area is provided between the #streetwall# of a #building# and the #streetline#, such area shall be planted, except at entrances to and exits from the #building#, and except where non-#residential uses# are provided at the ground floor level of the #building#.
- Required setbacks and maximum building height
- Except as provided in paragraph (c)(6) of this Section 124-22, setbacks are required for all portions of #buildings# that exceed a height of 85 feet. Such setbacks shall be provided at a height not lower than 60 feet. The depth of the required setback shall be at least 10 feet measured from any required #streetwall# fronting on a #wide street#, and at least 15 feet from any required # street wall #fronting on a #narrow street#. Where portions of #buildings# that exceed a height of 85 feet are not located above a required #streetwall#, such portions shall be set back at least ten feet from a #wide street line# and at least 15 feet from a #narrow street line#. However, dormers may penetrate a height of 85 feet in accordance with the provisions of paragraph (c) of Section 23-621 (Permitted obstructions in certain districts). Within the area shown on Map 4 as limited to 218 feet above mean sea level, no portion of a #building# shall exceed a height of 120 feet except in accordance with the tower provisions of paragraph (c) below.

Towers

(c)

(b)

Within the area shown on Map 4 as limited to 218 feet above mean sea level, any #story# of a #building# containing #residences# located above a height of 120 feet shall comply with the provisions of this paragraph (c). Such portions of a #building# are hereinafter referred to as "towers."

(1) Maximum tower size

Each #residential story# of a tower located entirely above a height of 120 feet shall not exceed a gross area of 11,000 square feet.

(2) Maximum tower length

The maximum length of any #residential story# located entirely above a height of 120 feet shall not exceed 170 feet. Such length shall be measured by inscribing within a rectangle the outermost walls of the tower at the level of each #story# entirely above a height of 120 feet. No side of such rectangle shall exceed a length of 170 feet.

(3) Orientation

The length of any #residential story# located entirely above a height of 120 feet shall be at least 1.5 times its width and oriented so that the long side of the such tower faces within 15 degrees of south. Such length shall be measured by inscribing within a rectangle the outermost walls of the tower at the level of each #story# entirely above a height of 120 feet. The length of such rectangle shall be at least 1.5 times its width. The orientation provisions of this paragraph (3) need not apply if at least 75 percent of

#### 124-20 BULK REGULATIONS

In the #Special Willets Point District#, bulk regulations shall be as set forth in this Section, inclusive.

#### 124-21 Floor Area Regulations

#Zoning lots# containing less than 200,000 square feet of #lot area# shall not exceed a #floor area ratio# of 2.0.

#Zoning lots# containing at least 200,000 square feet of #lot area# shall have a maximum #floor area ratio# as follows:

- (a) Except as set forth in paragraph (3) below:
  - (1) Within Area A north of 34th Avenue, the maximum #commercial floor area ratio# shall be 2.0 and the maximum total #floor area ratio# shall be 3.4.
  - (2) Within Area A south of 34<sup>th</sup> Avenue, the maximum #commercial floor area ratio# shall be 2.0 and the maximum total #floor area ratio# shall be 5.0.
  - (3) #Zoning lots# within Area A of at least 28 acres of #lot area# shall have a maximum

walls# shall be located within eight feet of the #street line# or public access area and shall extend without setback to at least a minimum base height of 40 feet or the height of the building, whichever is less, The maximum height of a #building or other structure# before setback shall be 85 feet. Where #streetwalls# facing #residential streets# contain ground floor #dwelling units#, such #streetwalls# shall be set back at least four feet from the #street line#. The #building# may project into the required setback area provided that:

- (i) any such projection does not exceed 20 feet in width;
- (ii) any such projection does not exceed 25 feet in height;
- (iii) the aggregate width of all such projections at the level of any #story# shall not exceed 50 percent of the width of the #street wall# of the #building#; and
- (iv) all such projections are at least 10 feet apart.

all towers in the #Special Willets Point District# for which building permits have been issued comply with such provisions.

Uppermost #story#

(4)

The uppermost #story# that contains #floor area# within a tower must provide a setback so that such #story# covers not more than 85 percent and not less than 50 percent of the gross area of the #story# immediately below.

(5) Distance between towers

The minimum distance between all towers shall be 60 feet.

(6) Sheer tower walls

The setback provisions of paragraph (b) of this Section shall not apply to any tower or portion thereof located within the sheer tower location areas shown on Map 5.

(d) Maximum total height

The maximum height of any #building or other structure# shall be as depicted on Map 4 (Height Limits). The height limits established in Map 4 and

(i)

(ii)

include reference points for two #airport referenced imaginary surfaces# that are continuous planes, and one area with a maximum height limitation of 218 feet. The coordinates of the points are as follows:

Point 1	73°50'36.8"W	40°45'45.6"N
Point 2	73°50'42.9"W	40°45'38.1"N
Point 3	73°50'26.6"W	40°45'39.3"N
Point 4	73°50'33.6"W	40°45'30.7"N

The height limits hereby established supersede the height limits described in Article VI, Chapter 1. Application may be made to the Board of Standards and Appeals pursuant to Section 73-66 (Height Regulations around Airports) for a permit to construct a #building or other structure# in excess of what is permitted pursuant to this subparagraph (c), provided that such application is also referred to the Port Authority of New York and New Jersey.

#### 124-40 MANDATORY IMPROVEMENTS

#### 124-41

#### **Standards for Streets and Blocks**

#Developments# or #enlargements# that result in a total of at least 100,000 square feet of #floor area# on #zoning lots# of at least 200,000 square feet, shall front upon #streets# that comply with the requirements of this Section 124-41, inclusive.

#### 124-411 Maximum length of blocks

The maximum length of a #block# shall be 450 feet except as provided below:

- (a) where a #block# includes a convention center, such length shall be unlimited;
- (b) where a #block# bounds the intersection of 126th Street and Northern Boulevard, such length shall be limited to 675 feet;
- (c) where a #block# bounds the intersection of 126th Street and Roosevelt Avenue, such length shall be limited to 575 feet;
- (d) #Blocks# or portions of #blocks# east of a line 500 feet east of and parallel to126th Street and west of a line 1,500 feet east of and parallel to 126th Street shall have a maximum distance between intersections on a #connector street# of 218 feet, except where a #block# includes a convention center or the minimum 2-acre park required pursuant to Section 124-50.

#### 124-412 New streets

The provisions of this Section shall apply to all private streets constructed after (effective date of amendment):

(a) Primary Retail Street.

One #primary retail street# shall be provided parallel to, or generally parallel to, 126th Street, and comply with the following requirements:

- (1) the western boundary of such #street# shall be not less than 220 feet and not more than 320 feet from 126th Street;
- (2) such #street# shall intersect two #retail streets# and two #connector streets#;
- (3) the width of such #street# shall be 70 feet, comprised of:
  - (i) two 15 foot wide sidewalks on the outer edge of the #street#,
  - two nine foot wide strips adjacent to the inner edge of the sidewalks that can be used as either parking lanes or a

two 15 foot wide sidewalks, one on each outer edge;	(1)	A #res wide, o
two nine foot wide strips adjacent to the inner edge of the		(i)
sidewalks that can be used as either parking lanes or a		(ii)
landscaped amenity that may include seating and walkways;		

- (iii) at least two travel lanes and not more than three travel lanes totaling at least 22 feet and not more than 33 feet in width, and one bike lane at least 5 feet wide.
- (iv) However, where portions of such #street# accommodates a change of grade, the sidewalk area shall be permitted to be divided into two areas, one 10 feet wide adjacent to the #building# and one 5 feet wide adjacent to and at the level of the travel lanes and/or parking areas, and street trees shall not be required until such time that the travel lanes are raised to the level of the level of the 10-foot wide sidewalk.
- (5) Where a convention center fronts upon a #connector street#, the requirements set forth in this paragraph (b) shall be modified to eliminate the nine foot wide strip and, in lieu thereof, require a 12 foot wide drop-off lane that, in the aggregate, shall not exceed 300 feet.
- (c) Retail Street.

A minimum of two and maximum of three #retail streets# shall be provided as follows:

- (1) One #retail street# shall intersect 126th Street opposite the entrance to Citifield stadium, within the area shown on Map 2;
- One #retail street# shall intersect 126th
   Street opposite the north side of Citifield
   Stadium within the area shown on Map 2;
- (3) Two #retail streets# shall intersect with the #primary retail street#;
- (4) The width of each #retail street# shall be no more than / at least 68 feet wide, comprised of:
  - (i) Two 13 foot wide sidewalks, one on each outer edge;
  - Two ten foot wide strips adjacent to the inner edge of the sidewalks that can be used as a landscaped pedestrian amenity that may include seating and walkways; and
  - (iii) two travel lanes totaling at least 22 feet in width.
- (d) Eastern Perimeter Street

One #eastern perimeter street# shall be provided as follows:

- (1) the eastern boundary of such #street# shall be within 20 feet of the eastern boundary of the #Special Willets Point District#, extending between Roosevelt Avenue and a #connector street#;
- (2) the width of such #street# shall be at least 62 feet and no more than 75 feet, comprised of:

# A #residential street# shall be 62 feet wide, comprised of: (i) Two 13 foot wide sidewalks, one on each outer edge;

- two eight foot wide strips adjacent to the inner edge of the sidewalks that can be used as either a parking lane or as a landscaped pedestrian amenity that may include seating and walkways; and
- (iii) two travel lanes totaling between 20 and 22 feet in width.
- (iv) However, where portions of such #street# accommodates a change of grade, the sidewalk area shall be permitted to be divided into two areas, one 8 feet wide adjacent to the #building# and one 5 feet wide adjacent to and at the level of the travel lanes and/or parking areas, and street trees shall not be required until such time that the travel lanes is raised to the level of the 8-foot wide sidewalk.
- (v) However, where a sidewalk is directly adjacent to publicly accessible open space, such sidewalk may be reduced to 10 feet in width.
- Service Street.

(f)

All newly constructed #streets# other than those listed in paragraphs (a) through (e) above shall be improved as a #service street#, and shall be provided as follows:

- (1) A #service street# shall be 62 feet wide, comprised of:
  - (i) Two 13 foot wide sidewalks, one on each outer edge;
  - two eight foot wide strips adjacent to the inner edge of the sidewalks that can be used as either a parking lane or as a landscaped pedestrian amenity that may include seating and walkways; and
  - (iii) two travel lanes totaling between 20 and 22 feet in width.
  - (iv) However, where portions of such #street# accommodates a change of grade, the sidewalk area shall be permitted to be divided into two areas, one 8 feet wide adjacent to the #building# and one 5 feet wide adjacent to and at the level of the travel lanes and/or parking areas, and street trees shall not be required until such time that the travel lanes is raised to the level of the 8-foot wide sidewalk.

124-42 Street Tree Planting

All new #developments# or #enlargements# shall provide and maintain trees of not less than three-inch caliper at the time of planting in the sidewalk adjacent to the #building# on the side of the sidewalk closest to the travel lane. All such trees shall be provided for the entire length of the frontage of the building, for every 25 feet of such frontage. Species shall be selected, installed and maintained in accordance with specifications established by the Department of Parks and Recreation. However, street trees need not be provided where such trees may interfere with truck movements in the

- landscaped amenity that may include seating and walkways; and
- (iii) two travel lanes in the center totaling 22 feet in width.
- (b) Connector Streets

Two #connector streets# shall be provided as follows:

- (1) One #connector street# shall intersect 126th Street opposite 34th Avenue within the area shown on Map 2;
- (2) One #connector street# shall intersect 126th Street opposite the south side of Citifield Stadium within the area shown on Map 2;

(e)

- (3) Both #connector streets# shall intersect with the #primary retail street# and with each other at a point east of the #primary retail street#.
- (4) The width of each #connector street# shall be at least 75 feet and no more than 86 feet, comprised of:

-----

- a 13 foot wide sidewalk along its western boundary and a sidewalk at least five feet wide along its eastern boundary;
- two eight foot wide strips adjacent to the inner edge of the sidewalks that can be used as either a parking lane or as a landscaped pedestrian amenity that may include seating and walkways; and
- (iii) at least two and no more than three travel lanes totaling at least 20 feet and not more than 33 feet in width.

Residential Street.

All #streets# other than those listed in paragraphs (a) through (d) above that have ground floor #residential uses# fronting on such #street# shall be considered #residential streets#, except where such #residential uses# are opposite a block containing no #residential uses# on any floor fronting such #street#. #Residential streets# shall be provided as follows: loading area for a convention center.

#### 124-43 Mandatory Sidewalk Widening

All #developments# or #enlargements# on 34th Avenue shall provide a sidewalk widening of no less than 13 feet in width. Such sidewalk widenings may be utilized to satisfy the requirements of Section 124-42 (Street Tree Planting). No obstructions shall be permitted from the lowest level to the sky except for those permitted pursuant to Section 37-073(f)(3). When one end of the sidewalk widening abuts an existing building, the special design treatment specified in Section 37-073(f)(5) shall be required.

#### 124-44 Roof Design Requirements

Any roof of a facility containing off-street parking spaces, not otherwise covered by a #building#, which is larger than 400 square feet shall be landscaped. Up to five percent of such roof area may be used for mechanical equipment, provided that such mechanical equipment is fully enclosed, except that openings in such enclosure shall be permitted only to the extent necessary for ventilation and exhaust, and that it is screened from view by a fence which is at least 75 percent opaque or by at least three feet of dense planting. Up to 25 percent of such roof area may be accessible solely from an adjacent #dwelling unit# and the remaining roof area shall be accessible for the recreational use of the occupants of the building in which it is located. Hard surfaced areas shall not cover more than 60 percent of such roof area.

#### 124-50 PUBLICLY ACCESSIBLE OPEN SPACE REQUIREMENTS

Publicly accessible open spaces shall be provided as specified in this Section, inclusive. In the event of a conflict between the provisions of this Section, inclusive, and any underlying regulation, the provisions of this Section shall govern.

#### 124-51 Amount of Publicly Accessible Open Space

Publicly accessible open space within the #Special Willets Point District# shall total not less than eight acres. Such required amounts shall be open to the sky and shall not include any sidewalks required pursuant to this Section.

- Within Area A, for #developments# or #enlargements# that result in a total of at least 100,000 square feet of #floor area# on #zoning lots# of at least 200,000 square feet, 30 square feet of publicly accessible open space shall be provided for each 1,000 square feet of #floor area#.
- (b) Within Area B, for #developments# or #enlargements# that result in a total of at least 100,000 square feet of #floor area# on #zoning lots# of at least 200,000 square feet, 50 square feet of publicly accessible open space shall be provided for each 1,000 square feet of #floor area#.

Such publicly accessible open space may be transferred from the #zoning lot# containing the #development# or #enlargement# to any other #zoning lot# in the #Special Willets Point District# provided that such publicly accessible open space meets the standards of Section 124-52, inclusive.

#### 124-52

#### Types and Standards of Publicly Accessible Open Space

The following types and standards of publicly accessible open space shall apply:

(a) Park

At least one park not less than two acres in area shall be provided. Such park shall be bounded on all sides by #streets# or a #school#, and at least one of the #streets# bounding the park shall be a #connector street#. No portion of such park shall be closer than 200 feet from the boundaries of the #Special Willets Point District#. Up to five percent of the area of such outdoor park may be covered by a #building or other structure#.

(b) 126th Street

(4)

The provisions of this paragraph (b) shall apply along the western boundary of #blocks# bounding 126th Street:

- (1) A sidewalk with a minimum width of 15 feet shall be located adjacent to the curb, and have an elevation not higher than the one foot above the level of the road bed.
- (2) A pedestrian amenity area at least 20 feet wide and no more than 35 feet wide shall be located between such sidewalk and the #streetwall# of any #building# fronting upon 126th Street. Pedestrian circulation space at least 5 feet wide shall be provided within such area within 1.5 feet of the #ground floor elevation# of such #streetwalls# to allow pedestrian movement in a direction parallel with the #street# and connecting with sidewalks of #streets# intersecting 126th Street;
- (3) On each such #block# there shall be a minimum of two ramps connecting the sidewalk along 126th Street and the pedestrian circulation space. In addition, stairways shall be provided linking the sidewalk and pedestrian circulation space so that each establishment on the #block# with entrances facing 126th Street is readily accessible by such stairs or ramps;

# THE CITY RECORD

- (iii) For publicly accessible open space on the western boundary of #blocks# facing Citifield Stadium, Section 37-73 (b) shall be modified to limit the aggregate area of open air cafes to no more than 50 percent of the public access area, and to allow open air cafes to occupy up to 75 percent of #street# frontage.
- (iv) Section 37-741 shall be modified so that the sentence that reads "A minimum of one linear foot of the required seating for every two linear feet of #street# frontage must be located within 15 feet of the #street line#," shall not apply.
- (v) For public access areas on the western boundary of #blocks# facing Citifield Stadium, Section 37-741 shall be modified so that seating for open air cafes may meeting the seating requirement, in the category of movable seating, provided that 25 percent of the linear seating capacity is provided through other seating types.
- (vi) For publicly accessible open space on the western boundary of #blocks# not facing Citifield Stadium, Section 37-742 shall be modified to require planters, planting beds and accessible lawns at a rate of 200 square feet for every 1,000 square feet of publicly accessible open space.
- (vii) Section 37-747 shall not apply; in lieu thereof, paragraph (i) of this Section 124-54 (Hours of Access) shall apply.
- (c) Roosevelt Avenue

Along the south side of #blocks# bounding Roosevelt Avenue, the following provisions shall apply:

- (1) A bike lane with a minimum width of 5 feet shall be located no more than 16 feet from the curb line;
- (2) A pedestrian amenity area at least 20 feet and not more than 45 feet in width shall be provided between the bike lane and the #street wall# of a #building#;
- (3) Within the pedestrian amenity area, there shall be a sidewalk with a minimum width of 13 feet generally parallel to Roosevelt Avenue linking the sidewalk along 126th Street to either a sidewalk along the #eastern perimeter street#, if built, or the sidewalk leading to the Roosevelt Avenue Bridge.
- (4) A minimum of 50 percent of the pedestrian amenity area shall be planted.
- (d) Block at Roosevelt and 126th Street

In the event that a utility easement is retained on the #block# bounded by Roosevelt Avenue and 126th Street, improvements shall be provided as follows:

(1) An entry plaza of at least 7,000 square feet shall be provided adjacent to the intersection of 126<sup>th</sup> Street and Roosevelt Avenue, as follows:

- (iii) such plaza shall meet the pedestrian amenity standards of subsection (b) (4) (126<sup>th</sup> Street) above.
- A pedestrian corridor area shall be provided linking the entry plaza required pursuant to paragraph (d)(1) above and the central plaza required pursuant to paragraph (d)(2) above, as follows:
  - such corridor shall be at least 60 feet in width and include within such width a 40 foot utility easement;
  - (ii) such corridor shall be at least 150 feet in length;
  - (iii) each #use# or establishment with frontage on such corridor shall include at least one entrance to such corridor;
  - (iv) each side of such corridor area shall be planted with street trees of not less than three-inch caliper at the time of planting for the entire length of such corridor, at a rate of one tree for every 25 feet of the length of each side of such corridor.
- Northern Boulevard

(e)

(f)

(g)

(h)

(i)

(3)

Along the north side of #blocks# bounding Northern Boulevard, the following provisions shall apply:

- (1) A sidewalk with a minimum width of 13 feet shall be located adjacent to the curb and have an elevation not higher than one foot above the road bed of Northern Boulevard;
- (2) An open area at least 8 feet wide and no more than 15 feet wide shall be located between the sidewalk and the #street wall# of a #building#, except that such area need not be provided where such areas may interfere with truck movements in the loading area for a convention center located on any such #block#;
- (3) A minimum of 70 percent of such open area shall be planted.

However, the requirements of this paragraph (e) shall not apply if a convention center is located on such #block#.

Eastern Perimeter Street

Along the #eastern perimeter street# between the required sidewalk and the eastern boundary of the #Special Willets Point District#, an open area with a minimum depth of 8 feet and a maximum depth of 15 feet shall be provided. At least 70 percent of such open area shall be planted. Convention Center

If a convention center is provided, a pedestrian amenity area shall be required between the #street line# and the #street wall# of the convention center. The pedestrian amenity area shall have a depth of at least 10 and not more than 22 feet and meet the standards of paragraph (b)(4) (126th Street) above.

Standards for Additional Areas

If the amount of public access areas required pursuant to paragraphs (a) through (g) above does not total eight acres, the difference shall be provided in the form of one or more public access areas located anywhere not closer than 100 feet to the boundary of the #Special Willets Point District#.

- All publicly accessible open spaces shall comply with the provisions of Sections 37-725 (Steps), 37-726 (Permitted obstructions), 37-728 (Standards of accessibility for persons with disabilities), 37-73 (Kiosks and Open Air Cafes) and 37-74 (Amenities) except for the following modifications:
  - Section 37-73 shall be modified so that only certification pursuant to Section 124-05 is required. Subsections (c) and (d) of Section 37-73 shall not apply, and filing of plans for cafes in the Borough Office of the City Register shall not be required.
  - Section 37-73 (b) shall be modified to permit open air cafes to be at a different elevation from adjoining public access areas and from adjoining sidewalks.

- (i) the plaza shall include no less than 60 feet and no more than 80 feet of frontage along 126<sup>th</sup> Street;
- each #use# or establishment with frontage on the plaza shall include at least one entrance to such plaza;
- (iii) at least two amenities shall be provided from among those listed in Section 37-748, except that a kiosk that provides information instead of food service shall also be permitted;
- (iv) the area of such plaza does not overlap with the requirements of paragraph (c) (Roosevelt Avenue) above.
- (2) A central plaza of at least 20,000 square feet shall be provided as follows:
  - (i) the plaza shall have at least 100 feet of frontage on a #connector street#;
  - (ii) the prolongation of the centerline of the primary retail

Hours of Access

All publicly accessible open space shall be accessible to the public from sunrise to one hour after sunset. Entry plaques for public access areas over one-half acre in size shall be provided as described in Section 37-751(a).

#### 124-60 OFF-STREET PARKING REGULATIONS

#### 124-61 Required and Permitted Parking

Off-street parking shall be provided for all required parking spaces and loading as specified by the underlying district, except as modified by the special regulations of this Section.

#### 124-62 Use and Location of Parking Facilities

The provisions of this Section shall apply to all off-street parking spaces within the #Special Willets Point District#.

Floor space used for parking shall be exempt from the definition of #floor area#.

Parking facilities with over 225 parking spaces shall provide adequate reservoir space at the vehicular entrances to

(v)

accommodate either ten automobiles or five percent of the total parking spaces provided in such facility, whichever amount is greater, but in no event shall such reservoir space be required for more than 50 automobiles.

- (a) All off-street parking spaces shall be located within facilities that, except for entrances and exits, meet the following standards:
  - (1) Are located entirely below the level of any #street# or publicly accessible open area upon which such facility, or portion thereof, fronts; or
  - (2) Are located in a #cellar# no more than four feet above grade within Area B provided that the #street wall# is set back at least four feet from the #street line# except for projections permitted pursuant to Section 124-22(a)(4) and planted areas are provided pursuant to Section 124-22(a)(5) and further provided that 50 percent of such #streetwall# with adjacent parking spaces consists of opaque materials; or
  - (3) Are located, at every level above-grade, behind #commercial#, #community facility# or #residential# #floor area# at least 25 feet from any #streetwall# or public access area, or
  - (4) Are located above-grade and adjacent to a #streetwall# or public access area provided that any non-horizontal parking deck structures are not visible from the exterior of the #building# in elevation view and opaque materials are located in the exterior #building# wall between the bottom of the floor of each parking deck and no less than three feet above such deck and a total of at least 50 percent of such #streetwall# with adjacent parking spaces consists of opaque materials. A parking structure so screened shall be permitted only in the following locations:
    - Except for within #blocks# that (i) bound the intersection of 126th Street and Northern Boulevard or 126th Street and Roosevelt Avenue, a parking facility may be located adjacent to a #streetwall# facing 126th Street above a height of 35 feet and limited to a height of 85 feet, provided that no less than 60 percent and no more than 70 percent of the surface area of the portion of such #streetwall# with adjacent parking spaces consists of one or more of the following: #signs#, graphic or sculptural art, or living plant material; and provided that at least 25 feet of #commercial#, #community facility# or #residential floor area# separates such parking spaces from any other adjacent #street#:
    - (ii) A parking facility may be located adjacent to a #streetwall# limited to a height of 85 feet on a #block# that bounds the intersection of 126th Street and Northern Boulevard provided that such #streetwall# is on Northern Boulevard and is more than 100 feet from 126th Street: and provided that no less than 60 percent and no more than 70 percent of the surface area of the portion of such #streetwall<sup>#</sup> with adjacent parking spaces consists of one or nore of the following: #signs# graphic or sculptural art, or living plant material; and provided that at least 25 feet of #commercial#, #community facility# or #residential floor area# separates such parking spaces from any other adjacent #street#;

#streetwall# on a #block# that bounds the intersection of 126th Street and Roosevelt Avenue provided that such #streetwall# with adjacent parking spaces is more than 100 feet from 126th Street, Roosevelt Avenue and any #connector street#;

(a)

- A parking facility may be located adjacent to a #streetwall# limited to a height of 40 feet facing the eastern boundary of the #Special Willets Point District#, within 200 feet of such eastern boundary, so that such parking facility is not visible from a #connector street#. and provided that at least 25 feet of #commercial#, #community facility# or #residential floor area# separates such parking spaces from any other adjacent #street#.
- (5) A parking facility with parking spaces adjacent to an exterior #building# wall that is not a #streetwall# shall provide screening of such exterior wall so that any non-horizontal parking deck structures are not visible from the exterior of the #building# in elevation view and opaque materials are located in the exterior #building# wall between the bottom of the floor of each parking deck and no less than three feet above such deck and a total of at least 50 percent of such exterior #building# wall with adjacent parking spaces consists of opaque materials.
- (6) No parking spaces shall be open to the sky, and a parking facility shall have a roof that meets the requirements of Section 124-44.
- (b) All #accessory# off-street parking spaces may be made available for public use. However, any such space shall be made available to the occupant of a #residence# to which it is #accessory# within 30 days after written request therefore is made to the landlord. Furthermore, if #accessory# and public parking spaces are provided on the same block, all such spaces shall be located within the same parking facility.
- (c) All #accessory# off-street parking spaces may be provided within parking facilities in #buildings# other than the same #building# as the #uses# to which they are #accessory#, provided that:
  - (1) the off-street parking space within such facility is counted only once in meeting the parking requirements for a specific #building#; and
  - (2) such parking facilities are located within the #Special Willets Point District#; or
  - (3) such parking facilities are located within distances specified by Sections 36-421 and 36-43, as applicable.

#### 124-63

#### **Loading Restrictions**

Loading areas shall not be permitted within 75 feet of 126th Street or within 50 feet of the Primary Retail Street. Loading areas for a convention center use shall not be permitted within 100 feet of a Connector Street.

# 124-64

# Curb Cut Restrictions

Along 126th Street, the #primary retail street#, the #connector streets#, across from public open space of 2 acres in size or greater, and within 50 feet of the intersection of any #streets#, no driveway curb cuts for parking facilities or loading berths shall be permitted, except for a convention center or a #transient hotel# with 50,000 at least square feet of #floor area#, and except that the City Planning Commission may authorize curb cuts, provided the Commission finds that such curb cuts are needed, do not unduly inhibit surface traffic or pedestrian flow and do not impair the essential character of the surrounding area.

- For #residential buildings# with ten or more #dwelling units#, one bicycle parking space shall be provided for every two #dwelling units#, up to a maximum of 200 bicycle parking spaces.
- (b) For #developments# or #enlargements# with at least 10,000 square feet of Use Group 6B office #use#, one bicycle parking shall be provided for every 5,000 square feet of such Office #use#, up to a maximum of 200 bicycle parking spaces.
- (c) For #developments# or #enlargements# with at least 10,000 square feet of Use Group 6A or 6C retail #use#, one bicycle parking space shall be provided for every 10,000 square feet of such #use#, up to a maximum of 100 bicycle parking spaces.

#### 124-70 SPECIAL PERMIT TO MODIFY USE OR BULK REGULATIONS

For any #development#, #enlargement#, alteration or change of #use# within the #Special Willets Point District#, the City Planning Commission may permit modification of the #use# or #bulk# regulations, except #floor area ratio# provisions, provided the Commission shall find that such:

- (a) modification will aid in achieving the general purposes and intent of the Special District;
- (b) #use# modification will encourage a lively pedestrian environment along the street, or is necessary for, and the only practicable way to achieve the programmatic requirements of the #development#;
- (c) #bulk# modifications will enhance the distribution of #bulk# within the District;
- (d) #bulk# modifications will permit adequate access of light and air to surrounding streets; and
- (e) #development# or #enlargement# will relate harmoniously to the character of the surrounding area.

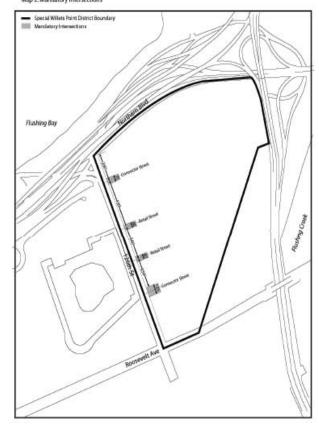
The Commission may prescribe appropriate conditions and safeguards to minimize adverse effects on the character of the surrounding area.

#### Appendix A Special Willets Point District

Special Willets Point District Map 1. District Plan



#### Special Willets Point District Map 2. Mandatory Intersection



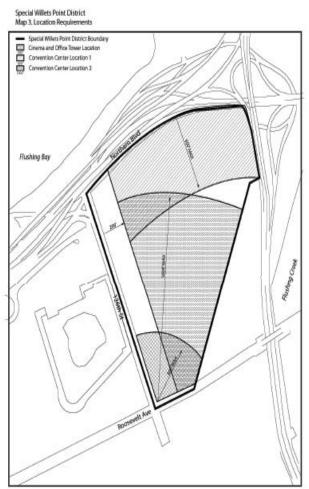
- (iii) A parking facility not on a #block# that bounds the intersection of 126th Street and Northern Boulevard may be located adjacent to a #streetwall# limited to a height of 40 feet facing Northern Boulevard provided that such #streetwall# with adjacent parking spaces is on Northern Boulevard and is more than 100 feet from 126th Street; and provided that at least 25 feet of #commercial#, #community facility# or #residential floor area# separates such parking spaces from any other adjacent #street#;
- (iv) A parking facility may be located adjacent to a

Where permitted, the maximum aggregate width of curb cuts on any frontage shall be limited to 24 feet for #residential streets# and 60 feet for all other #streets#, except that the maximum shall be 100 feet for #blocks# that bound the intersection of 126th Street and Northern Boulevard or 126th Street and Roosevelt Avenue and for #blocks# that contain a #transient hotel# #transient hotel# with 50,000 at least square feet of #floor area#. For a convention center, the maximum aggregate width of curb cuts on any frontage shall be limited to 100 feet, except that curb cuts shall be unlimited directly adjacent to the loading area of the convention center. All curb cuts shall be achieved without any reduction to the grade of the sidewalk over which they pass.

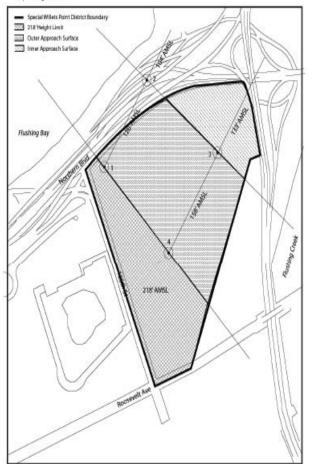
#### 124-65 Indoor Bicycle Parking

Within the #Special Willets Point District#, a designated area for #accessory# bicycle parking shall be provided for all #developments# or #enlargements#. Such designated area shall be enclosed, accessible and secure, and excluded from the definition of #floor area#. #Accessory# facilities, such as lockers, showers and circulation space shall also be excluded from the definition of #floor area#.

2721



Special Willets Point District Map 4. Height Limits



Special Willets Point District Map 5. Sheer Tower Wall Locations		
_	Special Willets Point District Boundary Sheer Tower Wall Locations	

		THE CI	TY RECOR
	CD 7		No. 13
	IN THE MATI Urban Renewal renewal, pursua Municipal law (	Area, as an ant to Sectio Urban Reno nunity Dist	e designation of th n area appropriate on 504 of Article 1 ewal Law) of New rict 7 in the Borou
	Land Use	<u>Block</u>	$\underline{Lot(s)}$
	Commercial	1820	1, 6, 9, 18, 34, 1
	Commercial	1821	1,6,16,25,27
7	Commercial	1822	1, 5, 7, 17, 21, 2
/ ] / ]	Commercial	1823	1, 3, 5, 7, 12, 14 26, 28, 33, 40, 4 59, 60
W Come	Commercial	1824	1, 12, 19, 21, 26 45, 53
-Tunnas	Commercial	1825	1, 19, 21, 25, 28 53, 55, 58
-	Commercial	1826	1, 5, 14, 18, 20,
201			_

**CD 7** 

Commercial	1826	1, 5, 14, 18, 20, 31, 35
Commercial	1827	1
Commercial	1828	1, 4, 8, 11, 13, 17, 21, 23, 29, 34, 37, 39
Commercial	1829	19, 21, 40, 71
Commercial	1830	1, 9, 10, 21
Commercial	1831	1, 10, 35
Commercial	1832	1, 10
Commercial	1833	p/o 1, 103, 111, 117, 120, 141, 143, 151, 155, 158, 165, 166, 168, 170, 172, 177, 179, 180, 186, 188, 192, 197, 199, 201, 203, 212, 215, 230, 300, 425

All mapped and/or built streets within the project boundary.

#### No. 14

#### C 080384 HUQ

IN THE MATTER OF an application submitted by the Department of Housing Preservation and Development (HPD), pursuant to Section 505 of Article 15 of the General Municipal (Urban Renewal) Law of New York State and Section 197-c of the New York City Charter, for the Willets Point Urban Renewal Plan for the Willets Point Urban Renewal Area, Community District 7, Borough of Queens.

The proposed plan consists of the following properties to be acquired:

- Block Lot(s)
- 1820 1, 6, 9, 18, 34, 108
- 1821 1, 6, 16, 25, 27
- 1822 1, 5, 7, 17, 21, 23, 28, 33, 55, 58
- 18231, 3, 5, 7, 12, 14, 19, 20, 21, 23, 26, 28, 33, 40, 44, 47, 52, 55, 58 59, 60
- 1824 1, 12, 19, 21, 26, 28, 33, 38, 40, 45, 53
- $1,\,19,\,21,\,25,\,28,\,30,\,37,\,46,\,48,\,53,\,55,\,58$ 1825
- 18261, 5, 14, 18, 20, 31, 35
- 18271
- 18281, 4, 8, 11, 13, 17, 21, 23, 29, 34, 37, 39
- 1829 19, 21, 40, 71
- 1830 1, 9, 10, 21
- 1831 1, 10, 35

he Willets Point 1825 e for urban 1826 15 of the General v York State ough of Queens 1827

N 080383 HGQ

<u>k</u> ) 2	Lot(s) 1, 6, 9, 18, 34, 108 1, 6, 16, 25, 27 1, 5, 7, 17, 21, 23, 28, 33, 55, 58 1, 3, 5, 7, 12, 14, 19, 20, 21, 23,	1829 1830 1831 1832	19, 2 1, 9, 1, 10 1, 10
	26, 28, 33, 40, 44, 47, 52, 55, 58 59, 60	1833	p/o 1 165,
ł	1, 12, 19, 21, 26, 28, 33, 38, 40, 45, 53	All map	192,
5	1, 19, 21, 25, 28, 30, 37, 46, 48, 53, 55, 58		F
;	1, 5, 14, 18, 20, 31, 35	On Wed Tishma	n Au
3	1 1, 4, 8, 11, 13, 17, 21, 23, 29, 34, 37, 39	Univers Square held by in conj	Sout the I
)	19, 21, 40, 71	receive Impact	State
)	1, 9, 10, 21	to impl create	

18241, 12, 19, 21, 26, 28, 33, 38, 40, 45, 53 1, 19, 21, 25, 28, 30, 37, 46, 48, 53, 55, 58 1, 5, 14, 18, 20, 31, 35 1 18281, 4, 8, 11, 13, 17, 21, 23, 29, 34, 37, 39 21, 40, 71 , 10, 210, 35 0 1, 103, 111, 117, 120, 141, 143, 151, 155, 158, , 166, 168, 170, 172, 177, 179, 180, 186, 188, , 197, 199, 201, 203, 212, 215, 230, 300, 425

nd/or built streets within the project boundary.

#### NOTICE

lay, August 13, 2008, at 9:00 A.M., in the ditorium, Vanderbilt Hall, New York School Law located at 40 Washington th in Manhattan, a public hearing is being **Deputy Mayor for Economic Development** ion with the above ULURP hearing to ments related to a Draft Environmental ement (DEIS) concerning various actions nt the Willets Point Development Plan and ew Willets Point Urban Renewal Area, including a text amendment to create the Special Willets Point District, a change to the Zoning Map to change existing M1-1 and R3-2 zoning districts to a C4-4 zoning district, and the discontinuance, elimination and closure all of the streets in the approximately 61-acre area generally bounded by the Van Wyck Expressway, Roosevelt Avenue, 126th Street, and Northern Boulevard, in Queens **Community District 7.** 

This hearing is being held pursuant to the State Environmental Quality Review Act (SEQRA) and City Environmental Quality Review (CEQR), CEQR No. 07DME014Q.

**YVETTE V. GRUEL, Calendar Officer City Planning Commission** 22 Reade Street, Room 2E New York, New York 10007 Telephone (212) 720-3370

jv28-a13

# **CIVILIAN COMPLAINT REVIEW** BOARD

MEETING

The Civilian Complaint Review Board's Monthly Public meeting has been scheduled for Wednesday, August 13th, 2008 at 10:00 A.M., 40 Rector Street, 2nd Floor.

In addition, the Operations Committee will be meeting at 8:30 A.M. on the same day. The agency's Executive Director Report will be available online on Friday, August 8th, 2008 at nyc.gov/ccrb

a8-13

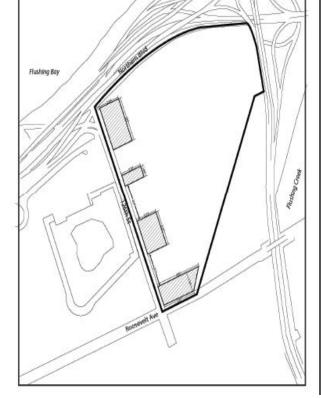
#### **ENVIRONMENTAL PROTECTION**

BUREAU OF WATER AND SEWER OPERATIONS

PUBLIC HEARINGS

NOTICE IS HEREBY GIVEN that a Public Hearing will be held at the Department of Environmental Protection Offices at 59-17 Junction Boulevard, 17th Floor Conference Room, Flushing, New York, on August 14, 2008 commencing at 10:00 A.M. on the following:

IN THE MATTER OF a proposed contract between the Department of Environmental Protection and The City University of New York acting for and on behalf of Hunter College, Center for the Advanced Research of Spatial Information, 535 East 80th Street, New York, New York 10021 for SMP-QA: Program Management and Quality Assuance Services for Sewer Facilities Conversion Contract. The Contract term shall be 365 consecutive calendar days from the date of the written notice to proceed. The Contract amount shall be \$1,206,658.11 - Location: Borough of Manhattan: PIN# 82609WSOSMQA.



1832	1.	1	0
------	----	---	---

1833 p/o 1, 103, 111, 117, 120, 141, 143, 151, 155, 158, 165, 166, 168, 170, 172, 177, 179, 180, 186, 188,  $192,\,197,\,199,\,201,\,203,\,212,\,215,\,230,\,300,\,425$ 

All mapped and/or built streets within the project boundary.

#### No. 15

#### CD 7

#### C 080385 HDQ

IN THE MATTER OF an application, submitted by the Department of Housing Preservation and Development, pursuant to Section 197-c of the New York City Charter, for the disposition of city-owned property comprising sites within the Willets Point Renewal Area.

The properties are to be disposed to a developer to be selected by HPD for redevelopment in accordance with the Willets Point Urban Renewal Plan and consists of the following:

<u>Block</u>	$\underline{Lot(s)}$
1820	1, 6, 9, 18, 34, 108
1821	1, 6, 16, 25, 27
1822	1, 5, 7, 17, 21, 23, 28, 33, 55, 58
1823	$\begin{matrix} 1,3,5,7,12,14,19,20,21,23,26,28,33,40,44,\\ 47,52,55,5859,60 \end{matrix}$

A copy of the Contract may be inspected at the Department of Environmental Protection, 59-17 Junction Boulevard, Flushing, New York, 11373, on the 17th Floor Bid Room, on business days from August 1, 2008 to August 14, 2008 between the hours of 9:30 A.M. - 12:00 P.M. and from 1:00 P.M. - 4:00 P.M.

Note: Individuals requesting Sign Language Interpreters should contact Ms. Debra Butlien, Office of the ACCO, 59-17 Junction Boulevard, 17th Floor, Flushing, New York 11373, (718) 595-3423, no later than FIVE(5) BUSINESS DAYS PRIOR TO THE PUBLIC HEARING.

🖝 a13-14

# TRANSPORTATION

PUBLIC HEARINGS

NOTICE IS HEREBY GIVEN, pursuant to law, that the following proposed revocable consents, have been scheduled for a public hearing by the New York City Department of

Transportation. The hearing will be held at 40 Worth Street, Room 814 commencing at 2:00 P.M. on Wednesday, August 13, 2008. Interested Parties can obtain copies of proposed agreements or request sign-language interpreters (with at least seven days prior notice) at 40 Worth Street, 9th Floor South, New York, NY 10013, or by calling (212) 442-8040.

**#1** In the matter of a proposed revocable consent authorizing The Vilcek Foundation Inc. to maintain and use snow melting tubing in the north sidewalk of East 73rd Street, east of Lexington Avenue, in the Borough of Manhattan. The proposed revocable consent is for a term of ten years from the date of approval by the Mayor to June 30, 2019 and provides, among other terms and conditions, for compensation payable to the City according to the following schedule:

From the date of approval to June 30, 2009 - \$2,326/annum For the period July 1, 2009 to June 30, 2010 - \$2,392For the period July 1, 2010 to June 30, 2011 - \$2,458For the period July 1, 2011 to June 30, 2012 - \$2,524For the period July 1, 2012 to June 30, 2013 - \$2,590For the period July 1, 2013 to June 30, 2014 - \$2,656For the period July 1, 2014 to June 30, 2015 - \$2,722For the period July 1, 2015 to June 30, 2016 - \$2,788For the period July 1, 2016 to June 30, 2017 - \$2,854For the period July 1, 2017 to June 30, 2018 - \$2,920For the period July 1, 2018 to June 30, 2019 - \$2,986

the maintenance of a security deposit in the sum of \$3,000, and the filing of an insurance policy in the minimum amount of \$250,000/\$1,000,000 for bodily injury and property damage for each occurrence in the aggregate amount of \$100,000.

**#2** In the matter of a proposed revocable consent authorizing W2001Z/15CPW Realty, LLC to construct, maintain and use fenced-in planted areas on the west sidewalk of Central Park West, between West 61st Street and West 62nd Street, in the Borough of Manhattan. The proposed revocable consent is for a term of ten years from the Date of Approval by the Mayor to June 30, 2019 and provides, among other terms and conditions, for compensation payable to the City according to the following schedule:

From the Approval Date to June 30, 2019 - \$355/annum.

the maintenance of a security deposit in the sum of \$5,000, and the filing of an insurance policy in the minimum amount of \$250,000/\$1,000,000 for bodily injury and property damage for each occurrence in the aggregate amount of \$100,000.

**#3** In the matter of a proposed revocable consent authorizing Federal Reserve Bank of New York to maintain and use bollards and a guard booth bollards located along Liberty, William, Nassau Streets and Maiden Lane, guard booth located at Luoise Nevelson Plaza triangle, in the Borough of Manhattan. The proposed revocable consent is for a term of ten years from July 1, 2008 to June 30, 2018 and provides, among other terms and conditions, for compensation payable to the City according to the following schedule:

For the period July 1, 2008 to June 30, 2009 - \$23,024 For the period July 1, 2009 to June 30, 2010 - \$23,111 For the period July 1, 2010 to June 30, 2011 - \$23,198 For the period July 1, 2011 to June 30, 2012 - \$23,285 For the period July 1, 2012 to June 30, 2013 - \$23,372 For the period July 1, 2013 to June 30, 2014 - \$23,459 For the period July 1, 2014 to June 30, 2015 - \$23,546 For the period July 1, 2015 to June 30, 2016 - \$23,633 For the period July 1, 2016 to June 30, 2017 - \$23,720 For the period July 1, 2017 to June 30, 2018 - \$23,807

the maintenance of a security deposit in the sum of \$100,000, and the filing of an insurance policy in the minimum amount of \$250,000/\$1,000,000 for bodily injury and property damage for each occurrence in the aggregate amount of \$100,000.

**#4** In the matter of a proposed revocable consent authorizing Macy's, Inc. to construct, maintain and use a tunnel under and across Hoyt Street, north of Livingston Street, in the Borough of Brooklyn. The proposed revocable consent is for a term of ten years from July 1, 2008 to June 30, 2018 and provides, among other terms and conditions, for compensation payable to the City according to the following schedule:

For the period July 1, 2008 to June 30, 2009 - \$12,045 For the period July 1, 2009 to June 30, 2010 - \$12,379 For the period July 1, 2010 to June 30, 2011 - \$12,713 For the period July 1, 2011 to June 30, 2012 - \$13,047 For the period July 1, 2012 to June 30, 2013 - \$13,381 For the period July 1, 2013 to June 30, 2014 - \$13,715 For the period July 1, 2014 to June 30, 2015 - \$14,049 For the period July 1, 2015 to June 30, 2016 - \$14,383 For the period July 1, 2016 to June 30, 2017 - \$14,717 For the period July 1, 2017 to June 30, 2018 - \$15,051 For the period July 1, 2014 to June 30, 2015 - \$1,147 For the period July 1, 2015 to June 30, 2016 - \$1,173 For the period July 1, 2016 to June 30, 2017 - \$1,199 For the period July 1, 2017 to June 30, 2018 - \$1,225 For the period July 1, 2018 to June 30, 2019 - \$1,251

the maintenance of a security deposit in the sum of \$3,700, and the filing of an insurance policy in the minimum amount of \$250,000/\$1,000,000 for bodily injury and property damage for each occurrence in the aggregate amount of \$100,000.

**#6** In the matter of a proposed revocable consent authorizing HS Townhouse Corp to construct, maintain and use a stoop, steps and planted area on the north sidewalk of State Street, west of Hoyt Street, in front of the property located at 301A State Street, in the Borough of Brooklyn. The proposed revocable consent is for a term of ten years from the Date of Approval by the Mayor to June 30, 2019 and provides, among other terms and conditions, for compensation payable to the City according to the following schedule:

For the period July 1, 2009 to June 30, 2010 - \$1,017For the period July 1, 2010 to June 30, 2011 - \$1,043For the period July 1, 2011 to June 30, 2012 - \$1,069For the period July 1, 2012 to June 30, 2013 - \$1,095For the period July 1, 2013 to June 30, 2014 - \$1,121For the period July 1, 2014 to June 30, 2015 - \$1,147For the period July 1, 2015 to June 30, 2016 - \$1,173For the period July 1, 2016 to June 30, 2017 - \$1,199For the period July 1, 2017 to June 30, 2018 - \$1,225For the period July 1, 2018 to June 30, 2019 - \$1,251

the maintenance of a security deposit in the sum of \$3,700, and the filing of an insurance policy in the minimum amount of \$250,000/\$1,000,000 for bodily injury and property damage for each occurrence in the aggregate amount of \$100,000.

**#7** In the matter of a proposed revocable consent authorizing HS Townhouse Corp to construct, maintain and use a step and a planted area on the north sidewalk of State Street, west of Hoyt Street, in front of the property located at 303 State Street, in the Borough of Brooklyn. The proposed revocable consent is for a term of ten years from the Date of Approval by the Mayor to June 30, 2019 and provides, among other terms and conditions, for compensation payable to the City according to the following schedule:

From the date of approval to June 30, 2009 - \$517/annum. For the period July 1, 2009 to June 30, 2010 - \$528 For the period July 1, 2010 to June 30, 2011 - \$539 For the period July 1, 2011 to June 30, 2012 - \$550 For the period July 1, 2012 to June 30, 2013 - \$561 For the period July 1, 2013 to June 30, 2014 - \$672 For the period July 1, 2014 to June 30, 2015 - \$583 For the period July 1, 2015 to June 30, 2016 - \$594 For the period July 1, 2016 to June 30, 2017 - \$605 For the period July 1, 2017 to June 30, 2018 - \$616 For the period July 1, 2018 to June 30, 2019 - \$627

the maintenance of a security deposit in the sum of \$3,700, and the filing of an insurance policy in the minimum amount of \$250,000/\$1,000,000 for bodily injury and property damage for each occurrence in the aggregate amount of \$100,000.

**#8** In the matter of a proposed revocable consent authorizing HS Townhouse Corp to construct, maintain and use a stoop, steps and planted area on the north sidewalk of State Street, west of Hoyt Street, in front of the property located at 303A State Street, in the Borough of Brooklyn. The proposed revocable consent is for a term of ten years from the Date of Approval by the Mayor to June 30, 2019 and provides, among other terms and conditions, for compensation payable to the City according to the following schedule:

From the date of approval to June 30, 2009 - \$991/annum. For the period July 1, 2009 to June 30, 2010 - \$1,017 For the period July 1, 2010 to June 30, 2011 - \$1,043 For the period July 1, 2011 to June 30, 2012 - \$1,069 For the period July 1, 2012 to June 30, 2013 - \$1,095 For the period July 1, 2013 to June 30, 2014 - \$1,121 For the period July 1, 2014 to June 30, 2014 - \$1,121 For the period July 1, 2015 to June 30, 2016 - \$1,173 For the period July 1, 2016 to June 30, 2017 - \$1,199 For the period July 1, 2017 to June 30, 2018 - \$1,225 For the period July 1, 2018 to June 30, 2019 - \$1,251

the maintenance of a security deposit in the sum of \$3,700, and the filing of an insurance policy in the minimum amount of \$250,000/\$1,000,000 for bodily injury and property damage for each occurrence in the aggregate amount of \$100,000. **#10** In the matter of a proposed revocable consent authorizing HS Townhouse Corp to construct, maintain and use a stoop, steps and planted area on the north sidewalk of State Street, west of Hoyt Street, in front of the property located at 305A State Street, in the Borough of Brooklyn. The proposed revocable consent is for a term of ten years from the Date of Approval by the Mayor to June 30, 2019 and provides, among other terms and conditions, for compensation payable to the City according to the following schedule:

From the date of approval to June 30, 2009 - \$991/annum. For the period July 1, 2009 to June 30, 2010 - \$1,017 For the period July 1, 2010 to June 30, 2011 - \$1,043 For the period July 1, 2011 to June 30, 2012 - \$1,069 For the period July 1, 2012 to June 30, 2013 - \$1,095 For the period July 1, 2013 to June 30, 2014 - \$1,121 For the period July 1, 2014 to June 30, 2015 - \$1,147 For the period July 1, 2015 to June 30, 2016 - \$1,173 For the period July 1, 2016 to June 30, 2017 - \$1,199 For the period July 1, 2017 to June 30, 2018 - \$1,225 For the period July 1, 2018 to June 30, 2019 - \$1,251

the maintenance of a security deposit in the sum of \$3,700, and the filing of an insurance policy in the minimum amount of \$250,000/\$1,000,000 for bodily injury and property damage for each occurrence in the aggregate amount of \$100,000.

**#11** In the matter of a proposed revocable consent authorizing HS Townhouse Corp to construct, maintain and use a step and a planted area on the north sidewalk of State Street, west of Hoyt Street, in front of the property located at 307 State Street, in the Borough of Brooklyn. The proposed revocable consent is for a term of ten years from the Date of Approval by the Mayor to June 30, 2019 and provides, among other terms and conditions, for compensation payable to the City according to the following schedule:

From the date of approval to June 30, 2009 - \$517/annum. For the period July 1, 2009 to June 30, 2010 - \$528 For the period July 1, 2010 to June 30, 2011 - \$539 For the period July 1, 2011 to June 30, 2012 - \$550 For the period July 1, 2012 to June 30, 2013 - \$561 For the period July 1, 2013 to June 30, 2014 - \$672 For the period July 1, 2014 to June 30, 2015 - \$583 For the period July 1, 2015 to June 30, 2016 - \$594 For the period July 1, 2016 to June 30, 2017 - \$605 For the period July 1, 2017 to June 30, 2018 - \$616 For the period July 1, 2018 to June 30, 2019 - \$627

the maintenance of a security deposit in the sum of \$3,700, and the filing of an insurance policy in the minimum amount of \$250,000/\$1,000,000 for bodily injury and property damage for each occurrence in the aggregate amount of \$100,000.

**#12** In the matter of a proposed revocable consent authorizing HS Townhouse Corp to construct, maintain and use a stoop, steps and planted area on the north sidewalk of State Street, west of Hoyt Street, in front of the property located at 307A State Street, in the Borough of Brooklyn. The proposed revocable consent is for a term of ten years from the Date of Approval by the Mayor to June 30, 2019 and provides, among other terms and conditions, for compensation payable to the City according to the following schedule:

From the date of approval of June 30, 2009 - \$891/annum. For the period July 1, 2009 to June 30, 2010 - \$ 914 For the period July 1, 2010 to June 30, 2011 - \$ 937 For the period July 1, 2011 to June 30, 2012 - \$ 960 For the period July 1, 2012 to June 30, 2013 - \$ 983 For the period July 1, 2013 to June 30, 2014 - \$1,006 For the period July 1, 2014 to June 30, 2015 - \$1,029 For the period July 1, 2015 to June 30, 2016 - \$1,052 For the period July 1, 2016 to June 30, 2017 - \$1,075 For the period July 1, 2017 to June 30, 2018 - \$1,098 For the period July 1, 2018 to June 30, 2019 - \$1,121

the maintenance of a security deposit in the sum of \$3,700, and the filing of an insurance policy in the minimum amount of \$250,000/\$1,000,000 for bodily injury and property damage for each occurrence in the aggregate amount of \$100,000.

**#13** In the matter of a proposed revocable consent authorizing HS Townhouse Corp to construct, maintain and use a step and a planted area on the north sidewalk of State Street, west of Hoyt Street, in front of the property located at 309 State Street, in the Borough of Brooklyn. The proposed revocable consent is for a term of ten years from the Date of Approval by the Mayor to June 30, 2019 and provides, among other terms and conditions, for compensation payable to the City according to the following schedule:

the maintenance of a security deposit in the sum of \$24,000, and the filing of an insurance policy in the minimum amount of \$1,250,000/\$5,000,000 for bodily injury and property damage for each occurrence in the aggregate amount of \$1,000,000.

**#5** In the matter of a proposed revocable consent authorizing HS Townhouse Corp to construct, maintain and use a stoop, steps and planted area on the north sidewalk of State Street, west of Hoyt Street, in front of the property located at 301 State Street, in the Borough of Brooklyn. The proposed revocable consent is for a term of ten years from the Date of Approval by the Mayor to June 30, 2019 and provides, among other terms and conditions, for compensation payable to the City according to the following schedule:

For the period July 1, 2009 to June 30, 2010 - \$1,017 For the period July 1, 2010 to June 30, 2011 - \$1,043 For the period July 1, 2011 to June 30, 2012 - \$1,069 For the period July 1, 2012 to June 30, 2013 - \$1,095 For the period July 1, 2013 to June 30, 2014 - \$1,121 **#9** In the matter of a proposed revocable consent authorizing HS Townhouse Corp to construct, maintain and use a stoop, steps and planted area on the north sidewalk of State Street, west of Hoyt Street, in front of the property located at 305 State Street, in the Borough of Brooklyn. The proposed revocable consent is for a term of ten years from the Date of Approval by the Mayor to June 30, 2019 and provides, among other terms and conditions, for compensation payable to the City according to the following schedule:

From the date of approval to June 30, 2009 - \$991/annum. For the period July 1, 2009 to June 30, 2010 - \$1,017 For the period July 1, 2010 to June 30, 2011 - \$1,043 For the period July 1, 2011 to June 30, 2012 - \$1,069 For the period July 1, 2012 to June 30, 2013 - \$1,095 For the period July 1, 2013 to June 30, 2014 - \$1,121 For the period July 1, 2014 to June 30, 2015 - \$1,147 For the period July 1, 2015 to June 30, 2016 - \$1,173 For the period July 1, 2016 to June 30, 2017 - \$1,199 For the period July 1, 2017 to June 30, 2018 - \$1,225 For the period July 1, 2018 to June 30, 2019 - \$1,251

the maintenance of a security deposit in the sum of \$3,700, and the filing of an insurance policy in the minimum amount of \$250,000/\$1,000,000 for bodily injury and property damage for each occurrence in the aggregate amount of \$100,000.

From the date of approval to June 30, 2009 - \$517/annum. For the period July 1, 2009 to June 30, 2010 - \$528 For the period July 1, 2010 to June 30, 2011 - \$539 For the period July 1, 2011 to June 30, 2012 - \$550 For the period July 1, 2012 to June 30, 2013 - \$561 For the period July 1, 2013 to June 30, 2014 - \$672 For the period July 1, 2014 to June 30, 2015 - \$583 For the period July 1, 2015 to June 30, 2016 - \$594 For the period July 1, 2016 to June 30, 2017 - \$605 For the period July 1, 2017 to June 30, 2018 - \$616 For the period July 1, 2018 to June 30, 2019 - \$627

the maintenance of a security deposit in the sum of \$3,700, and the filing of an insurance policy in the minimum amount of \$250,000/\$1,000,000 for bodily injury and property damage for each occurrence in the aggregate amount of \$100,000.

**#14** In the matter of a proposed revocable consent authorizing WB IMICO Stanhope LLC to modify existing consent so as to construct, maintain and use snow melting conduits on the east sidewalk of Fifth Avenue, south of East 81st Street, in the Borough of Manhattan. The proposed modification of revocable consent is for a term of ten years from the Date of Approval by the Mayor to June 30, 2018 and provides, among other terms and conditions, for compensation payable to the City according to the following schedule:

From the date of approval to June 30, 2009 - \$10,788/annumFor the period July 1, 2009 to June 30, 2010 - \$11,095For the period July 1, 2010 to June 30, 2011 - \$12,625For the period July 1, 2011 to June 30, 2012 - \$12,932For the period July 1, 2012 to June 30, 2013 - \$13,239For the period July 1, 2013 to June 30, 2014 - \$13,546For the period July 1, 2014 to June 30, 2015 - \$13,853For the period July 1, 2015 to June 30, 2016 - \$14,160For the period July 1, 2016 to June 30, 2017 - \$14,467the maintenance of a security deposit in the sum of \$14,500, and the filing of an insurance policy in the minimum amount of \$250,000/\$1,000,000 for bodily injury and property damage for each occurrence in the aggregate amount of \$100,000.

jy23-a13

# **COURT NOTICE**

# LOWER MANHATTAN DEVELOPMENT CORPORATION

NOTICE

#### NOTICE OF APPLICATION TO CONDEMN PURSUANT TO SECTION 402(B) (2) OF THE EMINENT DOMAIN PROCEDURE LAW

PLEASE TAKE NOTICE that an application will be made by the LOWER MANHATTAN DEVELOPMENT CORPORATION ("LMDC") to the Supreme Court of the State of New York, New York County, in the Motion Support Court Room, Room 130, 60 Centre Street, New York, New York, on September 3, 2008, at 9:30 o'clock in the forenoon of that day, for an order pursuant to Section 402(B)(2) of the Eminent Domain Procedure Law: (a) authorizing LMDC to file an acquisition map, in connection with the World Trade Center Memorial and Cultural Program, in the Office of the Clerk of the County of New York or the Office of the Register, Borough of Manhattan; (b) directing that, upon the filing of the order and such map, title to the surface and subsurface rights and interests in the permanent, perpetual subsurface easements sought to be acquired shall immediately vest in LMDC; (c) providing that the compensation which should justly be made be ascertained and determined by the aforesaid Supreme Court, without a jury and without referral to a referee or commissioner; and (d) granting LMDC such other and further relief as the Court may deem just and proper.

PLEASE TAKE FURTHER NOTICE that the property interests sought to be acquired by LMDC are generally located within the area bounded by West, Liberty, Church and Vesey Streets, known as Manhattan Tax Block 58, Lot 1, and sometimes known as the World Trade Center Site (the "WTC Site"), and the areas directly adjacent thereto, in the Borough of Manhattan, County, City and State of New York, and includes:

- (a) title in fee to certain surface rights in certain parcels of land along Vesey, Church, Fulton, Dey, Cortlandt and Liberty Streets;
- (b) title in fee to certain subsurface rights in certain parcels of land within the beds of Greenwich and Church Streets; and
- (c) permanent, perpetual subsurface easements below portions of Vesey, Church and Liberty Streets;

all being a part of the World Trade Center Memorial and Cultural Program. The property interests sought to be acquired in this proceeding are generally described in Schedule A following this notice.

The property interests to be acquired in this proceeding shall **exclude:** 

d. All equipment and other property of the City, including, but not limited to, police and fire communication lines, necessary for the maintenance of the public health and safety and having a physical manifestation within the property interests being acquired or located in any space more than 1.35 feet below any street; all recorded easements, licenses, and other agreements, if any, for such equipment and other property of the City; and reasonable rights of access to all such equipment and other property of the City necessary for the maintenance, operation, repair, replacement or use of the same whether or not embodied in recorded instruments.

e. All agreements previously entered into by and between the City and The Port Authority of New York and New Jersey (the "Port Authority") with respect to the property interests described on the acquisition map, whether or not embodied in recorded instruments.

The property interests to be acquired in this proceeding shall also be subject to: (a) the Tie-Back Easement Terms agreed to between the Port Authority and LMDC; and (b) the use restrictions and other restrictions and requirements set forth in the Declarations of Restrictive Covenant, dated December 5, 2007, between the Port Authority and the City, more particularly described and defined as the Cortlandt Street Right of Way and the Dey Street Right of Way. In addition to the exclusions listed above, the City shall have the right to retain, install, maintain, repair, operate and replace any equipment or property necessary for the maintenance of the public health and safety within the property interests being acquired in this proceeding, or located in any space more than 1.35 feet below any street.

Such restrictions and requirements shall run with the land and shall only bind LMDC for so long as LMDC holds title to the property interests affected thereby, but shall be forever binding upon LMDC's transferees or assignees (whether direct or remote), including, without limitation, the Port Authority.

No existing agreements or understandings by or between the City and the Port Authority with respect to any of the abovenoted property interests including, without limitation, their use, operation, repair, restriction or maintenance, whether direct or indirect, shall be affected or modified by their condemnation, acquisition or transfer.

PLEASE TAKE FURTHER NOTICE that a diagram or representation of the acquisition map, which shows the perimeters of the property to be acquired, is set forth below:

August 11, 2008

LOWER MANHATTAN DEVELOPMENT CORPORATION One Liberty Plaza, 20<sup>th</sup> floor New York, New York 10006 Tel. (212) 962-2300

By: Irene Chang

General Counsel and Secretary

#### Schedule A

**PARCEL 2.** Surface rights above 1.35 feet below top of curb in a parcel of land approximately 221 feet along the former southerly line of Vesey Street, as eliminated per Map Acc. No. 29910, between the westerly line of the former Washington Street, as eliminated per Map Acc. No. 29910, and the former easterly line of West Street, as eliminated per Map Acc. No. 29910, extending northerly approximately 14 feet.

**PARCEL 3.** Subsurface rights 1.35 feet below top of curb in a portion of the bed of Greenwich Street (creating a rectanglelike shape beginning from the corner formed by the intersection of the southerly line of Vesey Street and the easterly line of Greenwich Street, extending southerly approximately 48 feet along the easterly line of Greenwich Street, and extending westerly approximately 70 feet into the bed of Greenwich Street.) approximately 97 feet northerly along the former westerly line of Church Street, and extending from the same point approximately 3 feet into the bed of Church Street).

**PARCEL 9.** Subsurface rights 1.35 feet below top of curb in a portion of the bed of Church Street (creating a triangle-like shape beginning at the corner formed by the intersection of the former southerly line of Fulton Street, as eliminated per Map Acc. No. 29910, and the former westerly line of Church Street, as eliminated per Map Acc. No. 29910, extending northerly approximately 91 feet, and extending westerly approximately 16 feet from the prior course).

**PARCEL 11B.** Surface rights above 1.35 feet below top of curb in a portion of the bed of Dey Street beginning at a point that is approximately 14.6 feet west from the intersection of the former westerly line of Church Street, as eliminated per Map Acc. No. 29910, and the northerly line of Dey Street, extending westerly approximately 101 feet along the northerly line of Dey Street, and extending between the northerly and southerly lines of Dey Street.

**PARCEL 13.** Surface rights above 1.35 feet below top of curb in a portion of the bed of Dey Street (creating a triangle-like shape beginning at a point approximately 15 feet west along the southerly line of Dey Street from the corner formed by the intersection of the southerly line of Dey Street and the former westerly line of Church Street, as eliminated per Map Acc. No. 29910, extending westerly approximately 40 feet along the southerly line of Dey Street, and extending from the same point approximately 5 feet northerly into the bed of Dey Street).

**PARCEL 14.** Subsurface rights 1.35 feet below top of curb in a portion of the bed of Church Street along the former westerly line of Church Street, as eliminated per Map Acc. No. 29910, between the northerly line of Cortlandt Street and the former southerly line of Fulton Street, as eliminated per Map Acc. No. 29910, extending approximately 10 feet easterly into the bed of Church Street).

**PARCEL 16A.** Surface rights above 1.35 feet below top of curb in an "L"-shaped parcel of land being in a portion of the bed of Cortlandt Street, beginning at the corner formed by the intersection of the westerly line of Church Street and the northerly line of Cortlandt Street, extending easterly approximately 111 feet along the northerly line of Cortlandt Street, and extending from the prior course approximately 45 feet south into the bed of Cortlandt Street).

**PARCEL 17.** Surface rights above 1.35 feet below top of curb in a portion of Cortlandt Street (creating a rectangle-like shape beginning at a point approximately 13 feet west along the southerly line of Cortlandt Street from the corner formed by the intersection of the southerly line of Cortlandt Street and the former westerly line of Church Street, as eliminated per Map Acc. No. 29910, extending approximately 53 feet westerly along the southerly line of Cortlandt Street, and extending from the same point approximately 5 feet northerly into the bed of Cortlandt Street).

**PARCEL 18.** In a sliver of Greenwich Street (creating a triangle-like shape beginning at a point approximately 24 feet north along the former easterly line of Greenwich Street, as eliminated by Map Acc. No. 29910, from the corner formed by the intersection of the former easterly line Greenwich Street and the former northerly line of Liberty Street, as eliminated per Map Acc. No. 29910, extending northerly approximately 47 feet along the former easterly line of Greenwich Street, and extending from the prior course approximately 3 feet into the bed of Greenwich Street).

**PARCEL 19.** Surface rights above 1.35 feet below top of curb in an "L"-shaped parcel of land beginning at a point approximately 47 feet south along the former easterly line of Greenwich Street, as eliminated per Map Acc. No. 29910, from the corner formed by the intersection of the northerly line of Liberty Street and the former easterly line of Greenwich Street, extending approximately 238 feet easterly, extending from the prior course approximately 203 feet northerly to a point on the southerly line of Cortlandt Street approximately 13 feet west of the corner formed by the intersection of the southerly line of Cortlandt Street and the former westerly line of Church Street, as eliminated by Map Acc. No. 29910, and extending from the prior course westerly along the southerly line of Cortlandt Street approximately 53 feet.

a. All right, title and interest of the Metropolitan Transit Authority - New York City Transit Authority (the "TA"), the Port Authority Trans-Hudson Corporation (the "PATH"), or both, in and to the following property, if and to the extent located within any property interest being acquired:

- 1. routes, tracks, tunnels, switches, sidings, extensions, connections, platforms, structures or terminals;
- 2. wires, conduits, pipes, ducts, telephone, signal and other communication or service facilities;
- 3. columns, footings, bracings, foundations and other structural members; and
- 4. any other device, equipment and facilities used in connection with the operation or maintenance of the TA's subway system.

b. Public and governmental utility facilities and reasonable rights of access to such public and governmental utility facilities necessary for the maintenance, operation, repair, replacement or use of the same whether or not embodied in recorded instruments. It being understood that the acquisition map does not purport to locate or describe below grade conditions or improvements.

c. With respect to any street shown in the acquisition map or with respect to any space 1.35 feet below the curb level of any such street, the right, title and interest of The

bed of directivitin birecti.)

**PARCEL 6.** Surface rights above 1.35 feet below top of curb in an "L"-shaped parcel of land measured from a point approximately 12 feet south of the corner formed by the intersection of the former southerly line of Vesey Street, as eliminated per Map Acc. No. 29910, and the former westerly line of Church Street, as eliminated per Map Acc. No. 29910, extending southerly approximately 149 feet along the former westerly line of Church Street, extending from the same point westerly approximately 401 feet between Church and Greenwich Streets, and extending southerly from the prior course approximately 70 feet.

**PARCEL 7.** Surface rights above 1.35 feet below top of curb in a portion of Fulton Street (creating a triangle-like shape beginning at a point approximately 37 feet west along the northerly line of Fulton Street from the corner formed by the intersection of the northerly line of Fulton Street and the former westerly line of Church Street, as eliminated per Map Acc. No. 29910, extending westerly approximately 24 feet along the northerly line of Fulton Street, and extending approximately 3 feet into the bed of Fulton Street).

**PARCEL 8.** In a sliver of Church Street (creating a trianglelike shape measured from a point approximately 5 feet north along the former westerly line of Church Street, as eliminated per Map Acc. No. 29910, from the corner formed by the intersection of the northerly line of Fulton Street with the former westerly line of Church Street, extending **PARCEL 20.** Subsurface rights 1.35 feet below top of curb in a portion of the beds of Greenwich and Liberty Streets (creating a rectangle-like shape beginning at a point in the bed of Liberty Street approximately 31 feet north of the corner formed by the intersection of the southerly line of Liberty Street and the westerly line of Greenwich Street, extending approximately 87 feet northerly, and extending from the prior course approximately 65 feet easterly into the bed of Greenwich Street).

**PARCELS 22, 38 & 39.** Surface rights above 1.35 feet below top of curb in an irregular-shaped parcel of land along the northerly line of Liberty Street as widened between the easterly line of West Street and the westerly line of Greenwich Street, extending southerly from the northerly line of Liberty Street into the bed of Liberty Street approximately 55 feet.

**PARCEL 40.** Surface rights above 1.35 feet below top of curb, in a parcel of land in a portion of the bed of Vesey Street (creating a rectangle-like shape beginning at the corner formed by the intersection of the southerly line of Vesey Street with the westerly line of the former Washington Street, extending easterly approximately 64 feet, and extending from the prior course northerly approximately 6 feet.)

**PARCEL 41.** Surface rights above 1.35 feet below top of curb in a parcel of land in a portion of the bed of Church Street

(creating a rectangle-like shape beginning at the corner formed by the intersection of the former northerly line of Dey Street, as eliminated per Map Acc. No. 29910, and the former westerly line of Church Street, as eliminated per Map Acc. No. 29910, extending westerly along the former northerly line of Dey Street approximately 114 feet to a point on the westerly line of Church Street, and extending northerly from the prior course approximately 153 feet along the westerly line of Church Street).

PARCEL 42. Surface rights above 1.35 feet below top of curb in a parcel of land in a portion of the bed of Church Street (creating a rectangle-like shape beginning at the corner formed by the intersection of the former southerly line of Dey Street, as eliminated per Map Acc. No. 29910, and the former westerly line of Church Street, as eliminated per Map Acc. No. 29910, extending southerly approximately 214 feet along the former westerly line of Church Street between the former southerly line of Dey Street and the former northerly line of Cortlandt Street, as eliminated per Map Acc. No. 29910, and extending westerly from the prior course approximately 125 feet).

PARCEL A. Subsurface easement extending vertically upward from approximate elevation 210 feet to approximate elevation 298 feet within horizontal limits of a cube - like parcel being approximately 76 feet on its sides in a portion of Vesey Street and West Broadway.

PARCEL B. Subsurface easement extending vertically upward from approximate elevation 217 feet to approximate elevation 303 feet within horizontal limits of a rectangle like parcel being approximately 57 feet wide by 360 feet long in a portion of Vesey Street between West Broadway and Church Street.

PARCEL C. Subsurface easement extending vertically upward from approximate elevation 215 feet to approximate elevation 303 feet within horizontal limits of a portion of Church Street between southerly line of Vesey Street and the southerly line of Fulton Street approximately 70 feet wide by 210 feet long.

PARCEL D. Subsurface easement extending vertically upward from approximate elevation 210 feet to approximate elevation 299 feet within horizontal limits of a rectangle like parcel being approximately 80 feet wide and 424 feet long in a portion of Church Street between Fulton and Cortlandt Streets.

**PARCEL E.** Subsurface easement extending vertically upward from approximate elevation 194 feet to approximate elevation 298 feet within horizontal limits of an irregular shape parcel in Church and Cortlandt Streets approximately 114 feet wide and 218 feet long.

PARCEL F. Subsurface easement extending vertically upward from approximate elevation 210 feet to approximate elevation 303 feet within horizontal limits of an irregularshaped parcel within the beds of Liberty and Church Streets and the intersection of Liberty and Church Streets approximately 54 feet wide in Liberty Street and approximately 80 feet wide in Church Street.

PARCEL G. Subsurface easement extending vertically upward from approximate elevation 217 feet to approximate elevation 303 feet within horizontal limits of a rectangularlike parcel being approximately 54 feet wide and 186 feet long in a portion of Liberty Street between Greenwich Street and Trinity Place.

 $\ensuremath{\textbf{PARCEL}}\xspace K.$  Subsurface easement vertically upward from approximate elevation of 214 feet to approximate elevation 265 feet within horizontal limits of a parcel within Vesey Street being approximately 54 feet wide between West Street and West Broadway and a portion of Washington Street being approximately 63 feet wide.

<u>NOTE</u>: With respect to the foregoing permanent easements set forth in Parcels A-G and Parcel K, the project elevation 300 feet is 2.653 feet above the National Geodetic Vertical Datum of 1929.

The coordinates and bearings set forth in the above easement descriptions refer to the  $10^{
m th}$  Avenue Meridian as established by the Borough of Manhattan Topographical Bureau with Grid north being 28 degrees 59 minutes 13.5 seconds east of true north.

day only from 8:30 A.M. until 9:00 A.M. The auction begins at 9:00 A.M.

NOTE: Location: 570 Kent Avenue, Brooklyn, NY (in the Brooklyn Navy Yard between Taylor and Clymer Streets).

A listing of vehicles to be offered for sale in the next auction can be viewed on our website, on the Friday prior to the sale date at: http://www.nyc.gov/auctions

Terms and Conditions of Sale can also be viewed at this site.

For further information, please call (718) 417-2155 or

(718) 625 - 1313.

SALE BY SEALED BID

# SALE OF: 4 LOTS OF MISCELLANEOUS EQUIPMENT,

S.P.#: 09002

DUE: August 21, 2008

Use the following address unless otherwise specified in notice, to secure, examine or submit bid/proposal documents, vendor pre-qualification and other forms; specifications/ blueprints; other information; and for opening and reading of bids at date and time specified above. DCAS, Division of Municipal Supply Services, 18th Floor Bid Room, Municipal Building, New York, NY 10007. For sales proposal contact Gladys Genoves-McCauley

a8-21

a11-20

# POLICE

(718) 417-2156 for information.

**OWNERS ARE WANTED BY THE PROPERTY CLERK** DIVISION OF THE NEW YORK CITY POLICE DEPARTMENT.

The following listed property is in the custody, of the **Property Clerk Division without claimants.** 

Recovered, lost, abandoned property, property obtained from prisoners, emotionally disturbed, intoxicated and deceased persons; and property obtained from persons incapable of caring for themselves.

Motor vehicles, boats, bicycles, business machines, cameras, calculating machines, electrical and optical property, furniture, furs, handbags, hardware, jewelry, photographic equipment, radios, robes, sound systems, surgical and musical instruments, tools, wearing apparel, communications equipment, computers, and other miscellaneous articles.

#### INQUIRIES

Inquiries relating to such property should be made in the Borough concerned, at the following office of the Property Clerk.

#### FOR MOTOR VEHICLES

(All Boroughs):

- College Auto Pound, 129-01 31 Avenue. College Point, NY 11354, (718) 445-0100
- Gowanus Auto Pound, 29th Street and 2nd
- Avenue, Brooklyn, NY 11212, (718) 832-3852 \* Erie Basin Auto Pound, 700 Columbia Street,
- Brooklyn, NY 11231, (718) 246-2029

# FOR ALL OTHER PROPERTY

- Manhattan 1 Police Plaza, New York, NY 10038, (212) 374-4925.
- Brooklyn 84th Precinct, 301 Gold Street, Brooklyn, NY 11201, (718) 875-6675.
- Bronx Property Clerk 215 East 161 Street, Bronx, NY 10451, (718) 590-2806.
- **Queens Property Clerk 47-07 Pearson Place,** Long Island City, NY 11101, (718) 433-2678.
- Staten Island Property Clerk 1 Edgewater Plaza, Staten Island, NY 10301, (718) 876-8484.

i1-d31

# PROCUREMENT

Queens Borough President, 120-55 Queens Boulevard Room 250, Kew Gardens, NY 11424. Pat Horan (718) 286-2660, phoran@queensbp.org

a11-15

# **CITY UNIVERSITY**

■ SOLICITATIONS

BATHROOM TISSUE AND DISPENSERS - CSB -PIN# E1059-177 - DUE 09-04-08 AT 1:00 P.M.

Use the following address unless otherwise specified in notice, to secure, examine or submit bid/proposal documents, vendor pre-qualification and other forms; specifications/ blueprints; other information; and for opening and reading of bids at date and time specified above. Queens College, Kiley Hall, 65-30 Kissena Blvd., Rm. 257 Flushing, NY 11367. Lorraine Prasad (718) 997-5760.

Goods

🖝 a13

#### **CITYWIDE ADMINISTRATIVE** SERVICES

#### DIVISION OF MUNICIPAL SUPPLY SERVICES **SOLICITATIONS**

Goods

DISPOSABLE PICKUP BROOMS FOR JOHNSTON SWEEPERS - Competitive Sealed Bids - PIN# 8570801447 – DUE 09-08-08 AT 10:30 A.M.

• PAINTS, INTERIOR/EXTERIOR AND MINERAL SPIRITS (RE-AD) - Competitive Sealed Bids -PIN# 8570801120 - DUE 08-28-08 AT 10:30 A.M.

Use the following address unless otherwise specified in notice, to secure, examine or submit bid/proposal documents, vendor pre-qualification and other forms; specifications/ blueprints; other information; and for opening and reading of bids at date and time specified above. Department of Citywide Administrative Services, Office of Vendor Relations, 1 Centre Street, Room 1800, New York, NY 10007. Jeanette Megna (212) 669-8610.

🖝 a13

#### AWARDS

Goods

**GRP: GENERAL MOTORS PARTS** – Competitive Sealed GKP: GENERAL MOTORS PARTS - Competitive Sealed Bids - PIN# 8578001229 - AMT: \$22,452,480.00 -TO: Major Chevrolet Inc., 43-40 Northern Boulevard, Long Island City, NY 11101.
NAILS AND SAFETY CANS - Competitive Sealed Bids - PIN# 857801174 - AMT: \$20,848.50 - TO: W and S Supply Company, Inc., 16 Midland Avenue, Elmwood Park, NJ 07407-3115.

🖝 a13

VENDOR LISTS

Goods

ACCEPTABLE BRAND LIST - In accordance with PPB Rules, Section 2-05(c)(3), the following is a list of all food items for which an Acceptable Brands List has been established.

- 1. Mix. Biscuit AB-14-1:92
- 2. Mix, Bran Muffin AB-14-2:91
- 3. Mix. Corn Muffin - AB-14-5:91
- Mix, Pie Crust AB-14-9:91 4.
- Mixes, Cake AB-14-11:92A 5.
- Mix, Egg Nog AB-14-19:93 6.
- Canned Beef Stew AB-14-25:97 7.
- Canned Ham Shanks AB-14-28:91 8.
- Canned Corned Beef Hash AB-14-26:94 9
- 10. Canned Boned Chicken AB-14-27:91
- 11. Canned Corned Beef AB-14-30:91
- 12. Canned Ham, Cured AB-14-29:91
- 13. Complete Horse Feed Pellets AB-15-1:92
- 14. Canned Soups AB-14-10:92D 15. Infant Formula, Ready to Feed - AB-16-1:93
- 16. Spices AB-14-12:95
- 17. Soy Sauce AB-14-03:94
- 18. Worcestershire Sauce AB-14-04:94

Application for inclusion on the above enumerated Acceptable Brand Lists for foods shall be made in writing and addressed to: Purchase Director, Food Unit, Department of Citywide Administrative Services, Division of Municipal Supply Services, 1 Centre Street, 18th Floor, New York, NY 10007. (212) 669-4207.j4-jy17

#### (SEE MAPS ON BACK PAGES)

a11-22

# **PROPERTY DISPOSITION**

## **CITYWIDE ADMINISTRATIVE** SERVICES

#### DIVISION OF MUNICIPAL SUPPLY SERVICES

AUCTION

#### **PUBLIC AUCTION SALE NUMBER 09001-D**

NOTICE IS HEREBY GIVEN of a bi-weekly public auction of City fleet vehicles consisting of cars, vans, light duty vehicles, trucks, heavy equipment and miscellaneous automotive equipment to be held on Wednesday, August 20, 2008 (Sale Number 09001-D). This auction is held every other Wednesday unless otherwise notified. Viewing is on auction

# "The City of New York is committed to achieving excellence in the design and construction of its capital program, and building on the tradition of innovation in architecture and engineering that has contributed to the City's prestige as a global destination. The contracting opportunities for construction/construction services and construction-related services that appear in the individual agency listings below reflect that committment to excellence.

# **QUEENS BOROUGH PRESIDENT**

■ INTENT TO AWARD

Services (Other Than Human Services)

 $\label{eq:photographer} \textbf{PHOTOGRAPHER} - \textbf{Negotiated Acquisition} - \textbf{Available}$ only from a single source - PIN# 01320090003 – DUE 08-18-08 AT 4:00 P.M. – Continue to act as Photographer for Elected Official.

Use the following address unless otherwise specified in notice, to secure, examine or submit bid/proposal documents, vendor pre-qualification and other forms; specifications/ blueprints; other information; and for opening and reading of bids at date and time specified above.

#### EQUIPMENT FOR DEPARTMENT OF SANITATION -

In accordance with PPB Rules, Section 2.05(c)(3), an acceptable brands list will be established for the following equipment for the Department of Sanitation:

- A. Collection Truck Bodies
- B. Collection Truck Cab Chassis
- C. Major Component Parts (Engine, Transmission, etc.)

Applications for consideration of equipment products for inclusion on the acceptable brands list are available from: Vendor Relations, Department of Citywide Administrative Services, Division of Municipal Supply Services, 1 Centre Street, 18th Floor, New York, NY 10007. (212) 669-8562.

## j4-jv17

**OPEN SPACE FURNITURE SYSTEMS - CITYWIDE** – In accordance with PPB Rules, Section 2.05(c)(3), an Acceptable Brands List, #AB-17W-1:99, has been established for open space furniture systems.

Application for consideration of product for inclusion on this acceptable brands list shall be made in writing and addressed to: Vendor Relations, Department of Citywide Administrative Services, Division of Municipal Supply Services, 1 Centre Street, 18th Floor, New York, NY 10007, (212) 669-8562.

j4-jy17

AGENCY CHIEF CONTRACTING OFFICER

#### SOLICITATIONS

## Construction / Construction Services

WINDSOR PARK COMMUNITY LIBRARY RENOVATION, LQD122-WP – Sole Source – Available only

from a single source - PIN# 8502009LQ0002P – DUE 08-19-08 AT 4:00 P.M. – The Department of Design and Construction intends to enter into a sole source contract with the Queens Library for the above project. The contractor must have unique knowledge of the site, and must guarantee the assumption of all costs above the estimated cost of construction. In addition, the contractor must make a private financial contribution to fund the design and construction of the project. Any firm which believes that it is also qualified to provide these services or would like to provide such services in the future is invited to indicate by letter to: Steven Wong, Program Director, 5th Floor, 30-30 Thomson Avenue, Long Island City, New York 11101, (718) 391-2550, wongs@ddc.nyc.gov

a7-13

# SOLICITATIONS

Construction / Construction Services

**RESIDENT ENGINEERING INSPECTION FOR PELHAM PARKWAY, THE BRONX- HWX710** – Competitive Sealed Proposals - Judgment required in evaluating proposals – PIN# 8502008HW0072P – DUE 09-08-08 AT 4:00 P.M. – All qualified and interested firms are advised to download the Request for Proposals at http://ddcftp.nyc.gov/rfpweb/ or contact the person listed for this RFP. The contract resulting from this Request for Proposal will be subject to Local Law 129 of 2003, Minority-Owned and Woman-Owned Business Enterprises (M/WBE). The submission deadline is indicated above.

Use the following address unless otherwise specified in notice, to secure, examine or submit bid/proposal documents, vendor pre-qualification and other forms; specifications/ blueprints; other information; and for opening and reading of bids at date and time specified above. Department of Design and Construction, 30-30 Thomson Avenue, Long Island City, NY 11101. Stephen Geisinger (718) 391-1542, geising@ddc.nyc.gov

🖝 a13

#### EDUCATION

DIVISION OF CONTRACTS AND PURCHASING SOLICITATIONS

Goods

STRINGED INSTRUMENTS, GUITARS, AMPLIFIERS AND ELECTRONIC AND DIGITAL KEYBOARDS AND ACCESSORIES – CSB – PIN# B0628040 – DUE 08-28-08 AT 5:00 P.M. – Bid opening: Friday, August 29th, 2008 at 11:00 A.M.

Use the following address unless otherwise specified in notice, to secure, examine or submit bid/proposal documents, vendor pre-qualification and other forms; specifications/ blueprints; other information; and for opening and reading of bids at date and time specified above.

NYCDOE, Division of Contracts and Purchasing, Room 1201 65 Court Street, Brooklyn, NY 11201, (718) 935-2300 http://schools.nyc.gov/dcp

🖝 a13

#### HEALTH AND HOSPITALS CORPORATION

The New York City Health and Hospitals Corporation is regularly soliciting bids for supplies and equipment at its Central Purchasing Offices, 346 Broadway, New York City, Room 516, for its Hospitals and Diagnostic and Treatment Centers. All interested parties are welcome to review the bids that are posted in Room 516 weekdays between 9:00 a.m. and 4:30 p.m. For information regarding bids and the bidding process, please call (212) 442-3863.

j1-d31

VARIOUS MEDICAL/SURGICAL SUPPLIES – Competitive Sealed Bids – PIN# 231-09-027 – DUE 08-22-08 AT 10:00 A.M.

• MARCLARK ARMBOARDS – Competitive Sealed Bids – PIN# 231-09-031 – DUE 08-25-08 AT 10:00 A.M.

For Woodhull Medical and Mental Health Center. Bid document fee \$25.00 per set (check or money order), nonrefundable, made payable to NYCHHC.

Use the following address unless otherwise specified in notice, to secure, examine or submit bid/proposal documents, vendor pre-qualification and other forms; specifications/ blueprints; other information; and for opening and reading of bids at date and time specified above. Cumberland Diagnostic and Treatment Center, Rm. C-32 100 North Portland Avenue, Brooklyn, NY 11205. Enid Rodriguez (718) 260-7663, enid.rodriguez@nychhc.org

#### Goods & Services

#### INSTALLATION OF NETWORK-MANAGED VIDEO SYSTEM CONTROLLERS AND DVD PLAYERS –

Competitive Sealed Bids – PIN# 000041209009 – DUE 09-03-08 AT 3:00 P.M. – For Goldwater Auxiliary. • VIDEO SYSTEM COLER AUDITORIUM – Competitive Sealed Bids – PIN#: 0000412090010 – DUE: 09-03-08 AT 3:00 P.M.

Please be advised that two mandatory pre-bid conferences will be held on August 20, 2008 at 10:00 A.M. or August 21, 2008 at 10:00 A.M. in the Purchasing Department E-Building Basement.

Use the following address unless otherwise specified in notice, to secure, examine or submit bid/proposal documents, vendor pre-qualification and other forms; specifications/ blueprints; other information; and for opening and reading of bids at date and time specified above. *Coler/Goldwater Memorial Hospital, Purchasing* 

Department, 1 Main Street, Roosevelt Island, New York, NY 10044. Bid pacakage, please contact: William PJ Gooth at (212) 318-4260 or fax request to (212) 318-4260.

🖝 a13

🖝 a13

#### INSTALLATION OF NETWORK-MANAGED VIDEO SYSTEM CONTROLLERS AND DVD PLAYERS FOR COLER AUXILLARY – Competitive Sealed Bids – PIN# 000041209008 – DUE 08-27-08 AT 3:00 P.M.

Use the following address unless otherwise specified in notice, to secure, examine or submit bid/proposal documents, vendor pre-qualification and other forms; specifications/ blueprints; other information; and for opening and reading of bids at date and time specified above. *Coler/Goldwater Memorial Hospital, 1 Main Street, Roosevelt* 

Island, New York, NY 10044. Bid package, please contact: William PJ Gooth at (212) 318-4260 or fax request to (212) 318-4260.

#### MATERIALS MANAGEMENT

SOLICITATIONS

Goods

#### PLASTIC BAGS AND LINERS. REGULAR AND INFECTIOUS WASTER WITH PRINTING – CSB – PIN# 011080280084 – DUE 08-28-08 AT 11:15 A.M.

*Use the following address* unless otherwise specified in notice, to secure, examine or submit bid/proposal documents, vendor pre-qualification and other forms; specifications/ blueprints; other information; and for opening and reading of bids at date and time specified above.

PURCHASING DEPARTMENT

# SOLICITATIONS

Construction / Construction Services

**RELINQUISHED FOOD EQUIPMENT COOKCHILL USECO FOOD WARMERS** – CSB – BID# KFM09-02 – DUE 08-27-08 AT 3:00 P.M.

• **RELINQUISHED MEDICAL EQUIPMENT** – CSB – BID# KFM09-01 – DUE 08-27-08 AT 3:00 P.M.

Interested persons to call Sani Thomas at (718) 245-3778 to arrange for equipment inspection before quotation is submitted. Equipment sold "As Is" and NO RETURNS are

services using applied behavioral analysis (ABA) approach. Services must be fully available by December 1, 2008.

Only State-Approved Early Intervention Agencies may respond to this solicitation.

Use the following address unless otherwise specified in notice, to secure, examine or submit bid/proposal documents, vendor pre-qualification and other forms; specifications/ blueprints; other information; and for opening and reading of bids at date and time specified above. Health and Mental Hygiene, 93 Worth Street, Room 910 New York, NY 10013. Shawn Bethune (212) 219-5575,

sbethune@dmh.nyc.gov Joyce Scott, 93 Worth Street, Room 812, New York, NY 10013.

🖝 a13-19

#### HOMELESS SERVICES

# OFFICE OF CONTRACTS AND PROCUREMENT SOLICITATIONS

#### Human / Client Service

**SAFE HAVEN OPEN-ENDED RFP** – Competitive Sealed Proposals – Judgment required in evaluating proposals -PIN# 071-08S-04-1164 – DUE 08-27-10 – The Department of Homeless Services has issued an Open Ended Request for Proposals (PIN 071-08S-04-1164) as of August 27, 2007 seeking appropriately qualified vendors to develop and operate a stand-alone Safe Haven for chronic street homeless single adults and/or adult couples without minor children.

There is no due date for proposals under this RFP. Proposals will be reviewed by the Department as they are received and contracts will be awarded on an on-going basis until the Department's needs are met.

*Use the following address* unless otherwise specified in notice, to secure, examine or submit bid/proposal documents, vendor pre-qualification and other forms; specifications/ blueprints; other information; and for opening and reading of bids at date and time specified above.

Department of Homeless Services, 33 Beaver Street 13th Floor, New York, NY 10004.

Suellen Schulman (212) 361-8400, sschulma@dhs.nyc.gov

a27-f12

**CORRECTION: TRANSITIONAL RESIDENCES FOR HOMELESS/DROP-IN CENTERS** – Competitive Sealed Proposals – Judgment required in evaluating proposals -PIN# 071-00S-003-262Z – DUE 01-02-09 AT 2:00 P.M. – CORRECTION: The Department of Homeless Services is soliciting proposals from organizations interested in developing and operating transitional residences for homeless adults and families including the Neighborhood Based Cluster Residence and drop-in centers for adults. This is an open-ended solicitation; there is no due date for submission.

Request for proposals is also available on-line at www.nyc.gov/cityrecord

Use the following address unless otherwise specified in notice, to secure, examine or submit bid/proposal documents, vendor pre-qualification and other forms; specifications/ blueprints; other information; and for opening and reading of bids at date and time specified above. Department of Homeless Services, 33 Beaver Street 13th Floor. New York. NY 10004.

Marta Zmoira (212) 361-0888, mzoita@dhs.nyc.gov

f29-d31

# HOUSING PRESERVATION & DEVELOPMENT

■ INTENT TO AWARD

#### Human / Client Service

TIL AND HDFC TECHNICAL ASSISTANCE SERVICES - Negotiated Acquisition - Available only from a single source - PIN# 806099000001 - DUE 08-22-08 AT 5:00 P.M. -Pursuant to Section 3-04(b)(2)(III) of the City of New York's Procurement Policy Board Rules, the Department of Housing Preservation and Development has identified the compelling need to extend the current contract for the provision of Tenant Interim Lease and Housing Development Fund ssistance Services with Urban Homesteading Assistance Board beyond the permissable cummulative twelve month limit utilizing Negotiated Acquisition Extension (NAE) procedures. The 12 month NAE period of performance will be from 11/01/08 thru 10/31/09. Organizations who believe they can provide this requirement in future procurement actions are advised to contact Jay Bernstein, Deputy ACCO, in writing, at jb1@hpd.nyc.gov. Further, be advised a new Request For Proposal is currently scheduled to be issued for the subject services on September 2, 2008. HPD highly recommends that prospective proposers check the City Record on the aforementioned date.

SOLICITATIONS

Goods

#### VARIOUS FREELITE BN11 ITEMS SAME AS OR EQUAL TO BINDING SIT INC. – CSB – PIN# 11109015 – DUE 08-22-08 AT 2:00 P.M.

Use the following address unless otherwise specified in notice, to secure, examine or submit bid/proposal documents, vendor pre-qualification and other forms; specifications/ blueprints; other information; and for opening and reading of bids at date and time specified above. Bellevue Hospital Center, Purchasing Dept., Room 12E31 462 First Avenue, New York, NY 10016. Roberta Mazyck, Procurement Analyst (212) 562-3928.

🖝 a13

#### MEDICAL SURGICAL SUPPLIES FOR OR

Competitive Sealed Bids – PIN# 22209019 – DUE 08-26-08 AT 3:00 P.M. – Blanket Order from 07/08 through 09/08.

Use the following address unless otherwise specified in notice, to secure, examine or submit bid/proposal documents, vendor pre-qualification and other forms; specifications/ blueprints; other information; and for opening and reading of bids at date and time specified above. *Generations+/Northern Manhattan Health Network c/o Lincoln Hospital Center, 234 East 149th Street, Bronx, NY* 10451. Erik Bryan, Procurement Analyst II, (718) 579-5532. *Use the following address* unless otherwise specified in notice, to secure, examine or submit bid/proposal documents, vendor pre-qualification and other forms; specifications/ blueprints; other information; and for opening and reading of bids at date and time specified above.

Kings County Hospital Center, 451 Clarkson Avenue Brooklyn, NY 11203. Kofi Mansoh (718) 245-2120.

🖝 a13

### HEALTH AND MENTAL HYGIENE

#### SOLICITATIONS

#### Human / Client Service

#### EARLY INTERVENTION ASIAN LANGUAGE

**SERVICES** – Negotiated Acquisition – Judgment required in evaluating proposals - PIN# 09EI028900R0X00 – DUE 09-03-08 AT 4:00 P.M. – The Department is seeking an appropriately qualified vendor to provide bilingual early intervention services citywide in Mandarin, Cantonese, Shanghaiese, Fuzhou, Hokkien-Taiwanese, Korean, Japanese and/or Vietnamese to Children/families speaking these primary languages. The provider must be able to provide all four of the following EI services: service coordination; evaluation services; provision of services; and provision of Use the following address unless otherwise specified in notice, to secure, examine or submit bid/proposal documents, vendor pre-qualification and other forms; specifications/ blueprints; other information; and for opening and reading of bids at date and time specified above. Housing Preservation and Development, 100 Gold Street, Room 8-S4, New York, NY 10038. Jay Bernstein (212) 863-6657, jb1@hpd.nyc.gov all-15

#### DIVISION PROPERTY MANAGEMENT

AWARDS

Human / Client Service

**EMERGENCY FAMILY CENTERS** – Renewal – PIN# 806021000545 – AMT: \$4,251,930.00 – TO: H.E.L.P. Social Service Corporation, 5 Hanover Square, 17th Floor, New York, NY 10004.

# JUVENILE JUSTICE

#### SOLICITATIONS

#### Human/Client Service

**CORRECTION: PROVISION OF NON-SECURE DETENTION CENTERS** – Negotiated Acquisition – Judgment required in evaluating proposals -PIN# 13007DJJ001 – DUE 11-14-08 AT 3:00 P.M. – CORRECTION: The NYC Department of Juvenile Justice (DJJ) is seeking one or more appropriately qualified vendors to provide non-secure detention services for youth. Services shall include, but not be limited to, custody, basic youth care, food, clothing, shelter, education, health care, recreation, court related services, social work and case management services, social skills instruction, group sessions and monitoring and supervision of these services. In addition, the contract will require that a defibrillator shall be located in each program facility and that all staff requiring CPR training shall be certified in use of said defibrillator.

Each program facility will provide at least 10 and no more than 12 beds in accordance with the applicable regulations promulgated by the New York State Office of Children and Family Services (NYS OCFS), 9 N.Y.C.R.R. Section 180 et seq. The Department is seeking to provide services at facilities that will be operational at any time from January 1, 2007 to December 31, 2010. A vendor may submit an offer for more than one Facility Option. Current Agency vendors operating non-secure group homes that have contracts expiring in calendar year 2006 are urged to respond to this solicitation.

All program facilities shall be appropriately equipped to provide services for male or female youth as required by the Department, and be located in one of the five boroughs. The term of the contracts awarded from this solicitation will be for three years and will include an additional three-year option to renew. The anticipated maximum average annual funding available for each contract will be \$1,067,000, excluding start-up costs. Proposed start-up costs will be considered in addition to the proposed annual line item budget. Greater consideration will be given to applicants offering more competitive prices.

If your organization is interested in being considered for award of the subject contract, please hand deliver a written expression of interest addressed to my attention at 110 William Street, 13th Floor, New York, NY 10038. The expression of interest should specifically address the following:

1. Indicate each program facility for which the vendor is submitting.

2. Describe each proposed facility, its location, and proposed date of operation.

3. Attach appropriate documentation demonstrating the current use of each proposed facility and the vendor's site control of the facility for a period of at least 3 years.

4. For each proposed facility,

a) Indicate the number of beds to be provided and demonstrate that the facility has the capacity to provide the indicated number of beds.b) Demonstrate that the facility will be appropriately

equipped to provide services for male or female youth.

5. Demonstrate the vendor's organizational capability to: a) Provide the indicated number of beds at each proposed facility. (If the vendor is a current provider, also demonstrate the capability to provide the indicated number of beds in addition to those already provided.) b) Ensure that each proposed facility will be fully operational by required date in accordance with the applicable regulations promulgated by the New York State Office of Children and Family Services (NYS OCFS), 9 N.Y.C.R.R. Section 180 et seq.

6. Demonstrate the quantity and quality of the vendor's successful relevant experience.

7. Attach for each proposed facility three-year annual line item operating budget. Include staffing details. Proposed start up costs should be included in addition to the proposed three-year annual line item operating budget.

All expressions of interest received in the manner set forth will be reviewed to determine if they are responsive to the material requirements of this solicitation. Expressions of which program facility(ies) the vendor will be awarded a contract.

Use the following address unless otherwise specified in notice, to secure, examine or submit bid/proposal documents, vendor pre-qualification and other forms; specifications/ blueprints; other information; and for opening and reading of bids at date and time specified above. Department of Juvenile Justice, 110 William Street 20th Floor, New York, NY 10038. Chuma Uwechia (212) 442-7716, cuwechia@djj.nyc.gov

n20-13

# TRANSPORTATION

BRIDGES

SOLICITATIONS

Construction / Construction Services

CORRECTION: PROTECTIVE COATING OF B.Q.E. -Competitive Sealed Bids – PIN# 84107BKBR178 DUE 09-09-08 AT 11:00 A.M. - CORRECTION: Contract documents available during the hours of 9:00 A.M. - 3:00 P.M. ONLY. Protective coating of B.Q.E. Bridges in Brooklyn together with all work incidental thereto (Contract No. HB107003C). A Pre-Bid Meeting (Optional) will be held on Thursday, August 21, 2008 at 10:00 A.M. at 2 Rector Street, 7th Floor, New York, NY. A deposit of \$50.00 in the form of a certified check or money order made payable to New York City Department of Transportation is required to obtain Contract Bid/Proposal Documents. NO CASH ACCEPTED. Refund will be made only for Contract Bid/Proposal Documents that are returned in its original condition within 10 days after bid opening. Any persons delivering bid documents must enter the building through 220 Church Street, New York, NY. Due to increased building security bidders should allow extra time and ensure that proper photo identification is available upon request. Please ensure that your company's address, telephone and fax numbers are submitted by your company (or messenger service) when picking up contract documents. For additional information please contact Mark Lenkovskiy at (212) 788-2077. . Vendor Source ID#: 53665.

Pursuant to Labor Law 816-b - "This contract is subject to apprenticeship program requirements as described in the solicitation materials".

Use the following address unless otherwise specified in notice, to secure, examine or submit bid/proposal documents, vendor pre-qualification and other forms; specifications/ blueprints; other information; and for opening and reading of bids at date and time specified above. Department of Transportation, Contract Management Unit, Office of the Agency Chief Contracting Officer, 40 Worth Street, Room 824A, New York, NY 10013. Bid Window (212) 442-7565.

AGENCY PUBLIC HEARINGS ON CONTRACT AWARDS

"These Hearings may be cablecast on NYC TV Channel 74 on Sundays, from 5:00 p.m. to 7:00 p.m. For more information, visit: www.nyc.gov/tv" NOTE: Individuals requesting Sign Language Interpreters should contact the Mayor's Office of Contract Services, Public Hearings Unit, 253 Broadway, 9th Floor, New York, N.Y. 10007, (212) 788-7490, no later than SEVEN (7) BUSINESS DAYS PRIOR TO THE PUBLIC HEARING. TDD users should call Verizon relay services.

# HEALTH AND MENTAL HYGIENE

PUBLIC HEARING

#### **CORRECTED NOTICE**

**NOTICE IS HEREBY GIVEN** that a Contract Public Hearing will be held on Thursday, August 14, 2008, in Spector Hall 22 Reade Street Main Floor Borough

# **AGENCY RULES**

## BUILDINGS

■ NOTICE

#### NOTICE OF OPPORTUNITY TO COMMENT ON A PROPOSED AMENDMENT TO THE 1968 NEW YORK CITY BUILDING CODE REFERENCE STANDARD RS 4-4 FLOOD INSURANCE RATE MAP

PURSUANT TO the authority vested in the Commissioner of Buildings by Chapter 26 of the New York City Charter and §27-131.1 of the Administrative Code of the City Of New York, and in accordance with the requirements of 1 RCNY §37-01, the Department of Buildings hereby gives notice that it proposes to amend the NYC Building Code Reference Standard RS 4-4 relating to flood insurance rate map.

**NOTICE IS HEREBY GIVEN** that a Public Hearing on the proposed reference standard amendment will be held on September 5, 2008 at <u>280 Broadway</u>, <u>7th Floor Conference Room, Borough of Manhattan</u>, (Identification must be provided to gain entry to the building) commencing at 9:30 a.m.

The final date for the receipt of written comments on this proposed amendment to the Reference Standard is September 10, 2008. Mail all written comments to: New York City Department of Buildings, Attention: James Colgate, Executive Architect, 280 Broadway, 7th Floor, New York, NY 10007.

Written comments and an audio tape of oral comments received at the hearing will be available for public inspection, within a reasonable time after receipt, between the hours of 9:00 a.m. and 5:00 p.m. at the Office of the Commissioner, Executive Offices, Department of Buildings.

Date: August 13, 2008 New York, New York Robert D. LiMandri Acting Commissioner

New material is underlined

Material in [brackets] is existing text to be deleted \*\*\* Denotes unchanged text

**§1.** The list of referenced national standards at the beginning of Reference Standard RS-4 Building Limitations of the appendix to the administrative code is hereby amended as follows:

#### REFERENCE STANDARD RS 4 BUILDING LIMITATIONS LIST OF REFERENCED NATIONAL STANDARDS

FEMA Maps of the special flood hazard areas of the City of New York, community-panel Numbers 3604970001 to 3604970457 inclusive, revised: September 5, 2007

Letter of Map Revision effective September 29, 2008, FEMA case # 08-02-0948P, revising FIRM panel 0111 ......2008

A scientific and engineering report entitled "Flood Insurance Study, City of New York: New York, Bronx, Queens, New York, Kings, and Richmond Counties" revised...September 5, 2007

The Flood Insurance Study and maps are available at:

- The Department of City Planning, Waterfront Division, 22 Reade Street, New York, New York
- The borough offices of the Department of Buildings
- www.fema.gov

\*\*\*

**§2.** Reference Standard RS 4-4 Flood Insurance Rate Map of the appendix to the administrative code is

interest determined to be non-responsive will not be further considered. Expressions of interest determined to be responsive will be considered in terms of the following factors:

- Appropriateness of each proposed facility.
- Demonstrated site control of each proposed facility.
- Demonstrated level of organizational capability to provide the proposed number of beds and to ensure that each proposed facility if fully operational by the applicable requisite date.
- Demonstrated quantity and quality of successful relevant experience.
- Annual budget amount and cost effectiveness of the budget.

The Department will enter into negotiations with the vendor(s) determined to be the best qualified at the time of evaluation, based on consideration of the above-cited factors. A contract will be awarded to the responsible vendor(s) whose offer(s) is/are determined to be the most advantageous to the City, taking into consideration the price and the other factors set forth in this solicitation. In the case that a vendor is eligible for award of more than one program facility, the Department reserves the right, based upon the vendor's demonstrated organizational capability and the best interest of the City, respectively, to determine how many and for of Manhattan, commencing at 10:00 A.M. on the following:

**IN THE MATTER** of a proposed contract between the Department of Health and Mental Hygiene and the Contractor listed below, to place advertising on telephone kiosks in Manhattan and to mount and maintain the Department's advertisements on such space. The contract term shall be from October 1, 2008 to October 14, 2010 with one three-year renewal option from October 15, 2010 to December 31, 2013.

#### Contractor/Address

Vector Media Street Furniture, LLC. 708 Third Avenue, New York, NY 10017

# <u>PIN #</u>

08HE147001R0X00

#### <u>Amount</u> \$3,000,000

The proposed Contractor has been selected as a Sole Source Procurement, pursuant to Section 3-05 of the Procurement Policy Board Rules.

A draft copy of the proposed contract is available for public inspection at the New York City Department of Health and Mental Hygiene, Office of the Agency Chief Contracting Officer, 93 Worth Street, Room 812, New York, NY 10013, from August 13, 2008 to August 14, 2008 excluding Saturdays, Sundays and Holidays, from 10:00 A.M. to 4:00 P.M. hereby amended as follows:

#### REFERENCE STANDARD RS 4-4 FLOOD INSURANCE RATE MAP

The areas of special flood hazard are identified and defined on the following documents prepared by the Federal Emergency Management Agency:

(1) Flood Insurance Rate Map (multiple panels) Index No. 3604970001 to 3604970457 revised...September 5, 2007.

(2) Letter of Map Revision effective September 29, 2008, FEMA case # 08-02-0948P, revising FIRM panel 0111.

(2)(3) A scientific and engineering report entitled "Flood Insurance Study, City of New York: New York, Bronx, Queens, New York, Kings, and Richmond Counties" revised...September 5, 2007.

The Flood Insurance Study and maps are available at:

- The Department of City Planning, Waterfront Division, 22 Reade Street, New York, New York
- The borough offices of the Department of Buildings
- www.fema.gov

🖝 a13-14

**§3.** This amendment to RS 4 and 4-4 shall be effective September 29, 2008.

The FEMA FIRMs 360497 are the Flood Insurance Rate Maps published by FEMA, and are referenced in the building code for the purpose of enforcement of the construction standards of the National Flood Insurance Program. This amendment updates the FEMA FIRMs to incorporate a Letter of Map Amendment Approved by FEMA in the Hunts Point area of the Bronx, resulting from the placement of fill. This amendment will ensure New York City's continued compliance with and eligibility in the National Flood Insurance Program.

🖝 a13

SPECIAL MATERIALS

#### **HOUSING PRESERVATION &** DEVELOPMENT

DANIEL

WANDA

ALBERT

JOSEPH

LENAIR

DAIN

ANTHONY

CHRISTOP E

CHRISTOP A

S

Α

г

70410

70410

70410

70410

70410

70410

70410

70410

\$27734.0000

\$27734.0000

\$27734.0000

\$27734.0000

\$27734.0000

\$27734.0000

\$27734.0000

.0000

APPOINTED

APPOINTED

APPOINTED

APPOINTED

APPOINTED

APPOINTED

APPOINTED

APPOINTED

APPOINTED

NO

NO

NO NO

NO

NO

NO

NO

COWANS

CROSBY

DAMTANO

DANTZLER

DEALLI

DANIEL

CRUZ

CRUZ

CRIMMINS

NOTICE

#### OFFICE OF PRESERVATION SERVICES CERTIFICATION OF NO HARASSMENT UNIT

**REQUEST FOR COMMENT ON APPLICATION FOR** CERTIFICATION OF NO HARASSMENT PURSUANT **TO LOCAL LAW 19 OF 1983** 

#### DATE OF NOTICE: August 8, 2008

#### TO: OCCUPANTS, FORMER OCCUPANTS AND **OTHER INTERESTED PARTIES OF**

Address	Applicatio	on # Inquiry Period
107 West 120th Street, Manhat	tan 57/08	July 9, 2005 to Present
447West 162nd Street, Manhat	tan 59/08	July 11, 2005 to Present
460 West 153rd Street, Manhat	tan 60/08	July 16, 2005 to Present
401 7th Avenue, Manhattan	62/08	July 25, 2005 to Present
and its thirthende	1	
Manhattan a/k/a 2054 7th Avenue	63/08	July 31, 2005 to Present
2056 7th Avenue, Manhattan	64/08	July 31, 2005 to Present
1329 Pacific Street, Brooklyn	58/08	July 10, 2005 to Present
416 Pacific Street, Brooklyn	61/08	July 21, 2005 to Present
460 West 153rd Street, Manhat 401 7th Avenue, Manhattan a/k/a 415 7th Avenue 2054 Adam C. Powell Boulevard Manhattan a/k/a 2054 7th Avenue 2056 7th Avenue, Manhattan 1329 Pacific Street, Brooklyn	tan 60/08 62/08 d, 63/08 64/08 58/08	July 16, 2005 to Present July 25, 2005 to Present July 31, 2005 to Present July 31, 2005 to Present July 10, 2005 to Present

The Department of Housing Preservation and Development has received an application for a certification that during the inquiry period noted for the premises above, that no harassment has occurred at such premises in the form of threats, use of physical force, deprivation of essential services such as heat, water, gas or electric, or by any other conduct intended to cause persons to vacate the premises or waive rights related to their occupancy. Upon the issuance of a Certification, an owner can legally convert the premises to non-single room occupancy use.

Comments as to whether harassment has occurred at the premises should be submitted to the Anti-Harassment Unit, 100 Gold Street, 3rd Floor, New York, NY 10038, by letter postmarked not later than 30 days from the date of this notice or by an in-person statement made within the same period. To schedule an appointment for an in-person statement call (212) 863-8272. a8-15

HIRD

MELVIN

ĸ

70410

# **HUMAN RESOURCES ADMINISTRATION**

**NOTICE** 

#### NOTICE OF CONCEPT PAPER

In advance of the release of the Request for Proposals, for Engaging low Income Non-Custodial Fathers in the Lives of their Children, the Human Resources Administration seeks to support low-income non-custodial fathers, and at the same time help the children for whom they are responsible, by offering a program that brings together employment, parenting, eduaction, and payment of child support.

The program goals are:

\$27734.0000

- To help young, low-income, non-custodial fathers gain and sustain employment and engage financially and emotionally with their children; and
- To target young fathers with little employment history who are willing to take on the challenge of changing their lives and commiting to the demands of this program.

The concept paper will be posted on the Agency's website at http://www.nyc.gov/hra/contracts beginning 8/13/08. Public comment is invited. 🖝 a13-19

APPOINTED

LATTSHA HODGE I 70410 \$27734.0000 APPOINTED NO 06/26/08 70410 BERNARD \$27734.0000 HOLLY APPOINTED NO 06/26/08 **CHANGES IN PERSONNEL** APPOINTED HOWARD SAMARA N 70410 \$27734.0000 NO 06/26/08 \$27734.0000 APPOINTED NO 06/26/08 HUANG MENG 70410 SHAOUANA APPOINTED IRBY 70410 \$27734.0000 NO 06/26/08 IRIZARRY EDGAR D 70410 \$27734.0000 APPOINTED NO 06/26/08 DEPARTMENT OF CORRECTION RUSSELL JACKSON J 91212 \$31153.0000 APPOINTED NO 06/29/08 FOR PERIOD ENDING 07/11/08 70410 N \$27734.0000 APPOINTED NO 06/26/08 JACKSON TASHANA JEAN-FRANCOIS DARNELL. 70410 \$27734.0000 APPOINTED NO 06/26/08 TTTLE JENKINS VANESSA C 70410 \$27734.0000 APPOINTED NO 06/26/08 NAME NUM SALARY ACTION PROV EFF DATE APPOINTED JOHNSON ERROL м 70410 \$27734.0000 NO 06/26/08 BEATTY MARY 10251 \$47214.0000 RETIRED 07/01/08 NO N 70410 \$27734.0000 APPOINTED NO 06/26/08 JOHNSON JENNAYA APPOINTED CHRISTIN M BEHARIE 70410 \$27734.0000 NO 06/26/08 JOHNSON SEAN А 70410 \$27734.0000 APPOINTED NO 06/26/08 BENETOS ANTHONY 70410 \$27734.0000 APPOINTED NO 06/26/08 м D 70410 \$27734.0000 NO JONES MARCEL APPOINTED 06/26/08 06/26/08 BERGEN PAUL Α 70410 \$27734.0000 APPOINTED NO JONES RENEE 70410 \$65841.0000 RETIRED NO 06/29/08 06/26/08 06/26/08 \$27734.0000 BERNARD SOPHIA 70410 APPOINTED NO 70410 \$27734.0000 NO 06/26/08 JONES-HAWKINS CONNIE 0 APPOINTED G BERNAZAR FREDDIE 70410 \$27734.0000 APPOINTED NO \$41359.0000 JOSEPH MEEKAELL 10124 APPOINTED YES 06/22/08 06/26/08 06/26/08 BLACKMAN KAREN 70410 \$27734.0000 APPOINTED NO NO Ά JUNGREIS уолан 91212 \$38919.0000 APPOINTED NO 06/29/08 \$27734.0000 BLACKWOOD EBONY S 70410 APPOINTED \$27734.0000 APPOINTED KENDALL DIONNE А 70410 NO 06/26/08 \$27734.0000 BOLTON NICOLE м 70410 APPOINTED NO NO 06/26/08 С 70410 \$27734.0000 APPOINTED NO 06/26/08 KENNEDY STEVEN LAWRENCE BOND 70410 \$27734.0000 APPOINTED 06/26/08 KING ERIC Е 70410 \$27734.0000 APPOINTED NO 06/26/08 SHAKEENA I BOND 70410 \$37568.0000 TERMINATED NO NO 07/02/08 KRANWINKLE NO JAINAI 70410 \$27734.0000 APPOINTED 06/26/08 \$27734.0000 BOONE CORY 70410 APPOINTED 06/26/08 LA JAMES 70410 \$27734.0000 APPOINTED NO 06/26/08 06/26/08 06/26/08 KATRINA А 70410 \$27734.0000 APPOINTED NO NO BOYD 70410 LASSITER \$27734.0000 NO 06/26/08 DIONNE D APPOINTED BRATHWAITE ADRIAN Α 70410 \$27734.0000 APPOINTED LATOUCHE ALESHIA L 70410 \$27734.0000 APPOINTED NO 06/26/08 06/26/08 06/26/08 BARBARA A 70410 \$27734.0000 APPOINTED NO NO BRITT LEE KENT 70410 \$27734.0000 APPOINTED NO 06/26/08 \$27734.0000 BROWN TALISHA Е 70410 APPOINTED JEFFREY Р LEIBROCK 70410 \$27734.0000 APPOINTED NO 06/26/08 BURCH KENDRIC А 70410 \$27734.0000 APPOINTED NO NO 06/26/08 70410 \$27734.0000 NO 06/26/08 LEISTMAN JOHN APPOINTED BURKE TARIK 70410 \$27734.0000 APPOINTED 06/26/08 ROLPHID LESPINASSE 70410 \$27734.0000 APPOINTED NO 06/26/08 06/26/08 06/26/08 BUSSEY NICOLE м 70410 \$27734.0000 APPOINTED NO NO NO JEFFREY 70410 \$27734.0000 APPOINTED 06/26/08 LEUNG \$27734.0000 BUTLER JOHN С 70410 APPOINTED LEWIS SHELLEY М 70410 \$27734.0000 APPOINTED NO 06/26/08 06/26/08 06/26/08 BUTLER SHANTELL т 70410 \$27734.0000 APPOINTED NO 70410 \$27734.0000 NO 06/26/08 LI APPOINTED JI CAMPBELL ANTHONY 70410 \$27734.0000 APPOINTED NO LINDO JR ELVIN Е 70410 \$27734.0000 APPOINTED NO 06/26/08 06/26/08 06/26/08 CAMPBELL KRYSTAL 70410 \$27734.0000 APPOINTED NO NO С LOISEAU CHARLES 70410 \$27734.0000 APPOINTED NO 06/26/08 A \$27734.0000 CANDELARIC MARISOL 70410 APPOINTED LOPEZ CHRISTOP т 70410 \$27734.0000 APPOINTED NO 06/26/08 CANDELARIO ROBERT 70410 \$27734.0000 APPOINTED NO NO 06/26/08 70410 \$27734.0000 NO 06/26/08 LUBIN ALEX APPOINTED CANNON ALESIA 70410 \$27734.0000 APPOINTED 06/26/08 70410 MACK DANTE м 70410 \$27734.0000 APPOINTED NO 06/26/08 06/26/08 06/26/08 CARENTZ NICHOLAS R \$27734.0000 APPOINTED NO NO s NO MANDEL ROBERT 70410 \$27734.0000 APPOINTED 06/26/08 \$27734.0000 CARROLL DEANDRA А 70410 APPOINTED MANSOUR GUBRAN 70410 \$27734.0000 APPOINTED NO 06/26/08 06/26/08 06/26/08 CHALDERSINGH DELORINE E 70410 \$27734.0000 APPOINTED NO NO MANZUETA 70410 \$27734.0000 NO 06/26/08 CARLOS APPOINTED CHAMBERS ROBERT 70410 \$27334.0000 APPOINTED MARROW SAMANTHA M 70410 \$27734.0000 APPOINTED NO 06/26/08 06/26/08 06/26/08 CHANG JONATHAN 70410 \$27734.0000 APPOINTED NO NO MARTIN JAIVON 70410 \$27734.0000 APPOINTED NO 06/26/08 R \$27734.0000 CHERRY CHARLES S 70410 APPOINTED JULLANE MARTIN R 70410 \$27734.0000 APPOINTED NO 06/26/08 CHERRY GRAIG 70410 \$27734.0000 APPOINTED NO 06/26/08 70410 \$27734.0000 NO 06/26/08 MARTINEZ ANGEL APPOINTED CHIN BRIAN 70410 \$27734.0000 APPOINTED NO 06/26/08 MARTINEZ MAYKIDAN A 70410 \$27734.0000 APPOINTED NO 06/26/08 NO YES 06/26/08 06/15/08 CHIPE EDUARDO 70410 \$27734.0000 APPOINTED С NO MASLEY JAMES 70410 \$65841.0000 RETIRED 07/01/08 \$45516.0000 HELEN CIANO 10124 RESIGNED MCCRACKIN MARGIE 90235 \$35044.0000 RETIRED YES 06/26/08 06/27/08 06/26/08 CLARK DEBORAH 70410 \$65841.0000 RETIRED NO 70410 MCGROARY TIMOTHY \$27734.0000 06/26/08 APPOINTED NO APPOINTED CLERK ERICA м 70410 \$27734.0000 NO RETIRED MCKINNEY PAUL 70410 \$65841.0000 NO 07/01/08 06/26/08 07/02/08 \$27734.0000 COBOURNE ROGER А 70410 APPOINTED NO NO D 70410 APPOINTED MCPHAIL YARDAAN \$27734.0000 NO 06/26/08 COLON MARIA 10252 \$35658.0000 RETIRED MEDINA ISMAEL N 70410 \$27734.0000 APPOINTED NO 06/26/08 COMITO SALVATOR P 70410 \$27734.0000 APPOINTED NO 06/26/08 12158 \$40138.0000 NO 06/23/08 MENDOZA ROSA PROMOTED APPOINTED COOPER YOSEF в 70410 \$27734.0000 NO 06/26/08 MESSINA ANTHONY R 70410 \$27734.0000 APPOINTED NO 06/26/08 \$27734.0000 \$27734.0000 06/26/08 06/26/08 COTTON AISHA т 70410 APPOINTED NO NO

06/26/08

DEADDIE	DAIN	D	/0410	\$27754.0000	APPOINIED	NO	00/20/00	MYRICK	TIFFANY M	70410	\$27734.0000	APPOINTED	NO	06/26/08
DECARO	ANTHONY		70410	\$27734.0000	APPOINTED	NO	06/26/08	NAGEL	FREDRICK	70410	\$27734.0000	APPOINTED	NO	06/26/08
DELAROSA	AUGUSTO		70410	\$27734.0000	APPOINTED	NO	06/26/08	NAGENGAST	STEPHANI P		\$27734.0000	APPOINTED	NO	06/26/08
DIAZ	TAINA	Α	70410	\$27734.0000	APPOINTED	NO	06/26/08	NAJR	RESHMI	10234	\$12.2800	APPOINTED	YES	07/01/08
DOWD	GINA	М	70410	\$65841.0000	RETIRED	NO	06/28/08	NDUKA	BENJAMIN C		\$27734.0000	APPOINTED	NO	06/26/08
DUBOIS	DWAYNE	F	70410	\$27734.0000	APPOINTED	NO	06/26/08	NELSON	DEIRDRE R		\$27734.0000	APPOINTED	NO	06/26/08
EDWARDS	CHANEL		70410	\$27734.0000	APPOINTED	NO	06/26/08	NG	KENNETH	70410	\$27734.0000	APPOINTED	NO	06/26/08
EGGLESON	KAREN		12627	\$41.5600	APPOINTED	YES	06/29/08	O'BRIEN	ERIN L		\$27734.0000	APPOINTED	NO	06/26/08
ELLIS	CHAD	L	70410	\$27734.0000	APPOINTED	NO	06/26/08	O'GARRA	KAIHEEM R		\$27734.0000	DECREASE	NO	06/26/08
EVELYN	LISA	D	70410	\$27734.0000	APPOINTED	NO	06/26/08	ORILUS	TAMARE	70410	\$27734.0000	APPOINTED	NO	06/26/08
FEINSTEIN	IAN	L	70410	\$27734.0000	APPOINTED	NO	06/26/08	ORILOS	RASHEDA G		\$27734.0000	APPOINTED	NO	06/26/08
FELIX	DAVID		70410	\$27734.0000	APPOINTED	NO	06/26/08	PARBHU	LAKERAM G		\$27734.0000	APPOINTED	NO	06/26/08
FERNANDES	SUE		81803	\$26983.0000	APPOINTED	YES	06/24/08	PAUL	BOSWELL	70410	\$27734.0000	APPOINTED	NO	06/26/08
FERRARO	PETER	Α	70467	\$84421.0000	RETIRED	NO	06/30/08	PAUL	HOWARD	70410	\$65841.0000	RETIRED	NO	06/27/08
FERRERAS	CHARLENE	3	70410	\$27734.0000	APPOINTED	NO	06/26/08	PEPPERS	HOWARD J		\$65841.0000	RETIRED	NO	07/02/08
FIELDS	CHERISE	М	70410	\$27734.0000	APPOINTED	NO	06/26/08	PERRY	MICHAEL F		\$27734.0000	APPOINTED	NO	06/26/08
FIRSCHING	VINCENT	J	70410	\$27734.0000	APPOINTED	NO	06/26/08	PERVIL	PRINCESS	70410	\$27734.0000	APPOINTED	NO	06/26/08
FIRSOV	ZHANNA		70410	\$27734.0000	APPOINTED	NO	06/26/08	PHILLIPS	JERMAINE L		\$27734.0000	APPOINTED	NO	06/26/08
FLOR	MERCEDES	S A	70410	\$27734.0000	APPOINTED	NO	06/26/08	PORRAS	ALBERTO E		\$27734.0000	APPOINTED	NO	06/26/08
FRANKLIN	BRIAN		70410	\$27734.0000	APPOINTED	NO	06/26/08	POWELL	JOHNATHE L		\$27734.0000	APPOINTED	NO	06/26/08
FRASER	ROBERT	Е	70410	\$27734.0000	APPOINTED	NO	06/26/08	PRETLOW	ARMAND M		\$27734.0000	APPOINTED	NO	06/26/08
FREEMANTLE	SHAWN	С	70410	\$27734.0000	APPOINTED	NO	06/26/08	PRICE	JENNIFER A		\$27734.0000	APPOINTED	NO	06/26/08
FURLOW	SHAWNE	L	70410	\$27734.0000	APPOINTED	NO	06/26/08	PRICE	JOHN	70410	\$84421.0000	RETIRED	NO	07/03/08
GALVAN	MARTINA		70410	\$27734.0000	APPOINTED	NO	06/26/08	PULLUM	MARIO L		\$27734.0000	APPOINTED	NO	06/26/08
GARCIA	LUIS	Α	70410	\$27734.0000	APPOINTED	NO	06/26/08	QUINONES			\$27734.0000	APPOINTED	NO	06/26/08
GAYLE	CLAUDIA	Α	70410	\$27734.0000	APPOINTED	NO	06/26/08	QUINONES	MIGUEL A VANESSA Y		\$27734.0000	APPOINTED	NO	06/26/08
GIBBS	HENRY	N	70410	\$27734.0000	APPOINTED	NO	06/26/08	RANDLE	LETICIA M		\$12.2800	APPOINTED	YES	06/29/08
GIBSON	TARRIE	S	70410	\$27734.0000	APPOINTED	NO	06/26/08	REID	OSMOND L		\$27734.0000	APPOINTED	NO	06/26/08
GIL	RAFAEL	Е	70410	\$27734.0000	APPOINTED	NO	06/26/08	RHEM-BENNETT	JERMAINE L		\$27734.0000	APPOINTED	NO	06/26/08
GILMORE	LAMAR	Q	70410	\$27734.0000	APPOINTED	NO	06/26/08	RIBADENEYRA	STEPHANI E		\$27734.0000	APPOINTED	NO	06/26/08
GINTY	MATTHEW	D	70410	\$27734.0000	APPOINTED	NO	06/26/08	RILEY	KAREN M		\$27734.0000	APPOINTED	NO	06/26/08
GIOLETTI	ALFRED		70410	\$27734.0000	APPOINTED	NO	06/26/08	RIVERA	RICARDO	70410	\$65841.0000	RETIRED	NO	07/02/08
GIOVANNIELLO	MICHAEL	J	70410	\$27734.0000	APPOINTED	NO	06/26/08	RIZZOTTI	CHRISTOP M		\$27734.0000	APPOINTED	NO	06/26/08
GRANT	OMAR	N	70410	\$27734.0000	APPOINTED	NO	06/26/08	RIZZOIII	DEAN R		\$237.0200	DECEASED	YES	06/21/08
GRASSO III	JOSEPH	Α	70410	\$27734.0000	APPOINTED	NO	06/26/08	ROGERS	GEORGE J		\$27734.0000	APPOINTED	NO	06/21/08
HARDY	SHAUN	S	70410	\$27734.0000	APPOINTED	NO	06/26/08							06/26/08
HARRIS	BERNARD	в	70410	\$27734.0000	APPOINTED	NO	06/26/08	ROMERO-LINO	MERCEDES DAVID F	70410	\$27734.0000 \$27734.0000	APPOINTED	NO	06/26/08
HENRY	LISA	м	70410	\$27734.0000	APPOINTED	NO	06/26/08	ROQUE				APPOINTED	NO NO	
HERNANDEZ	MIGUEL		70410	\$27734.0000	APPOINTED	NO	06/26/08	ROSA JR	LUIS A	/0410	\$27734.0000	APPOINTED	NU	06/26/08

MESSINA

MITCHELL

MTTCHELL.

MONROE JR.

MONTGOMERY

MINOTT

MOLINA

MURPHY

06/26/08 06/26/08

06/26/08 06/26/08

06/26/08

06/26/08

06/26/08

06/26/08

JOSEPH

KAZMEL

ANDREW

SIMONE

KISHNA

JENNIFER

LARRY

FAITH

MOORNING-GEORGE JACQUELI R

70410

70410

70410

70410

70410

70410

70410

70410

70410

R

м

C

\$27734.0000

\$27734.0000

\$27734.0000

\$27734.0000

\$27734.0000

\$27734.0000

\$27734.0000

\$65841.0000

\$27734.0000

APPOINTED

APPOINTED

APPOINTED

APPOINTED

APPOINTED

APPOINTED

APPOINTED

APPOINTED

RETIRED

NO

NO

NO

NO

NO

NO

NO

NO

06/26/08

06/26/08

06/26/08

06/26/08

06/26/08

06/26/08

06/26/08

07/01/08

06/26/08

2728

#### THE CITY RECORD

PROV

YES

YES

PROV

YES

PROV

YES

YES

YES

PROV

YES

YES

YES

PROV

YES

PROV

YES

PROV

YES

YES

PROV

NO

NO

NO

EFF DATE

06/22/08

06/22/08

EFF DATE

06/10/08

EFF DATE 06/09/08

06/26/08

06/29/08

EFF DATE

06/28/08

06/28/08

06/26/08

06/24/08

06/23/08

<u>EFF DATE</u> 05/11/08

05/18/08

07/01/08

05/22/08

05/01/08 06/11/08 07/01/08

06/05/08 05/25/08 07/01/08

07/01/08 05/01/08 07/01/08

07/01/08 06/11/08 06/22/08

06/18/08 06/22/08 05/11/08

06/03/08 05/01/08 07/01/08

05/01/08 06/07/08 07/01/08

07/01/08 06/01/08 07/01/08

06/03/08 07/01/08 07/01/08

05/01/08 06/04/08 06/05/08

06/04/08

06/04/08

06/08/08

06/01/08

06/29/08

06/24/08

06/11/08

06/07/08

EFF DATE

07/01/08

EFF DATE

06/20/08

05/27/08

EFF DATE

06/23/08

ACTION

ACTION

RESIGNED

ACTION APPOINTED

RESIGNED

ACTION RESIGNED

RESIGNED

RESIGNED

APPOINTED

DISMISSED

<u>ACTION</u> APPOINTED

RESIGNED

APPOINTED

RESIGNED

APPOINTED

APPOINTED

ACTION

RETIRED

ACTION

RESIGNED

RESIGNED

ACTION

PROMOTED

RESIGNED

APPOINTED

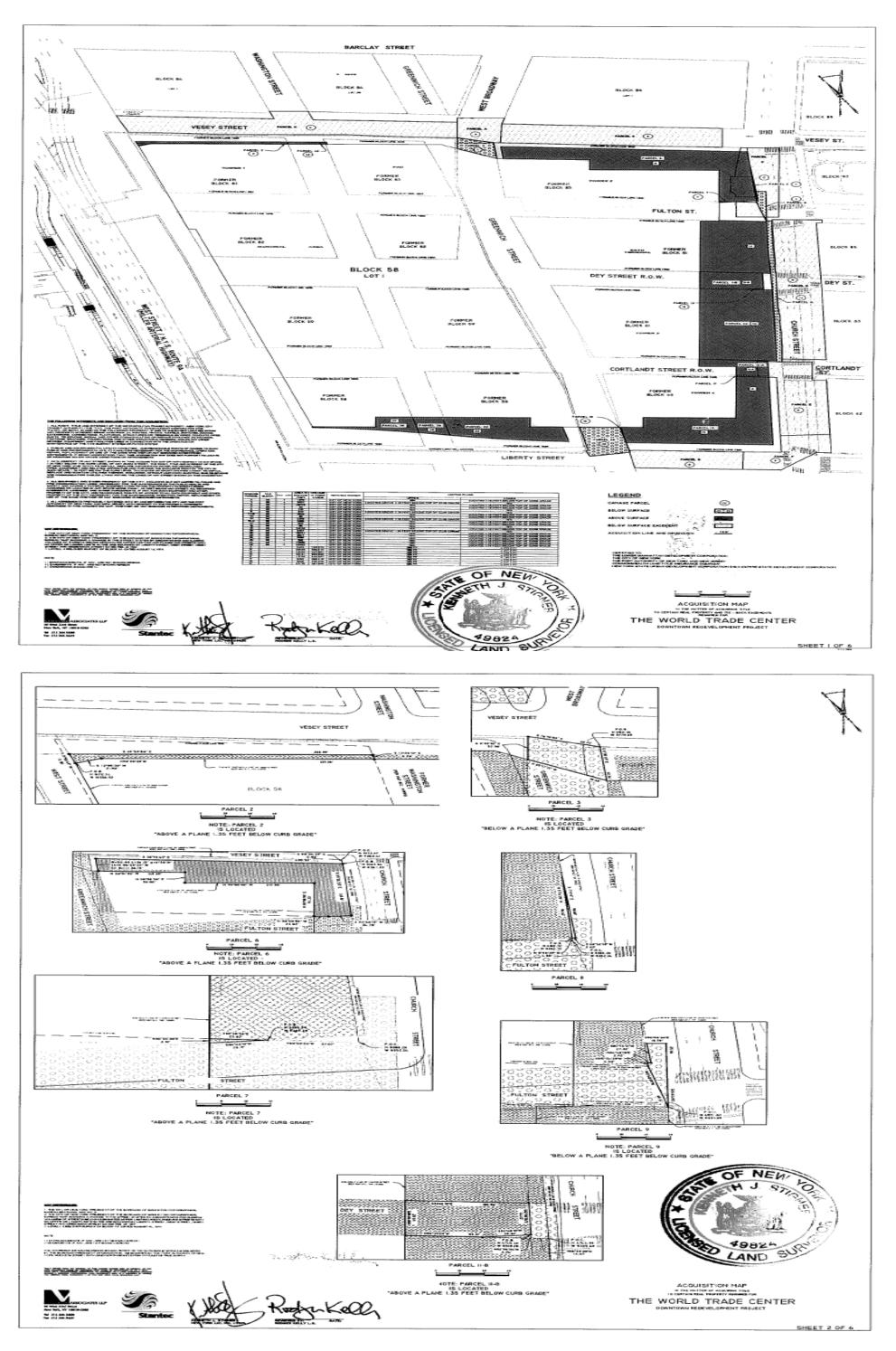
INCREASE

INCREASE

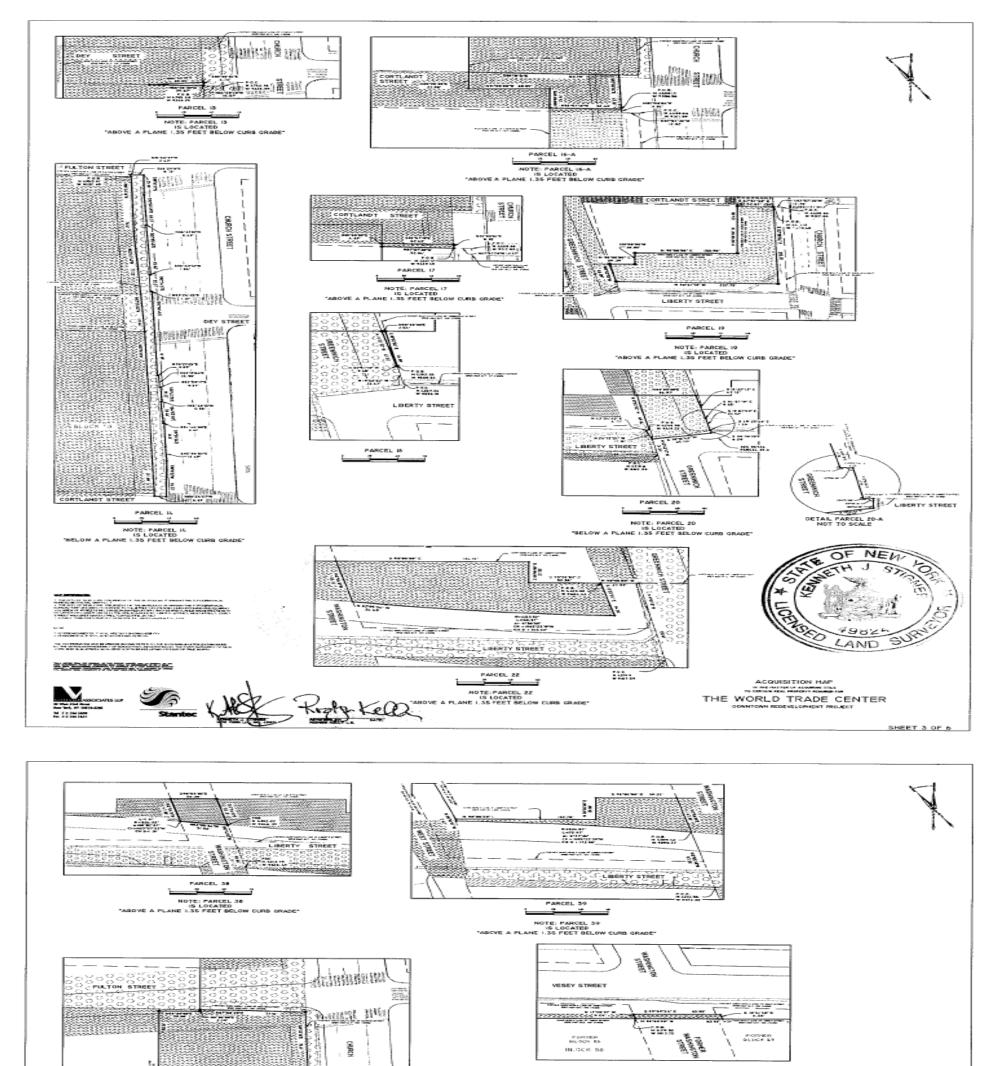
SANTIAGO	MELISSA N MICHAEL A	70410 70410	\$27734.0000	APPOINTED	NO	06/26/08	NIEVES	ABELARDO	10124	\$23.2700	INC
SANTIAGO SANTIAGO	SUELEYBA	70467	\$37568.0000 \$84421.0000	TERMINATED RETIRED	NO NO	06/25/08 07/02/08			-	PLOY PRACTICES	
SAQUIZARI SAUL	ROSA I ANEKA O	70410 70410	\$27734.0000 \$27734.0000	APPOINTED APPOINTED	NO NO	06/26/08 06/26/08			FOR PE	NIOD ENDING 07/1	1/08
SAWYERS SCHNIRRING	JASMINE R DONNA A	70410 70410	\$27734.0000 \$27734.0000	APPOINTED APPOINTED	NO NO	06/26/08 06/26/08	NAME		TITLE NUM	SALARY	ACT
SCOTT SENIOR	JESSICA C BRETT D	70410 70410	\$27734.0000 \$27734.0000	APPOINTED	NO NO	06/26/08 06/26/08	LAGUERRE	PAUL V	56058	\$48499.0000	RES
SHELTON	QUENTIN A	70410	\$27734.0000	APPOINTED	NO	06/26/08				S PRESERVATION	
SHORTER SIFONTE	KEYONA M WILLIAM	70410 70410	\$27734.0000 \$27734.0000	APPOINTED APPOINTED	NO NO	06/26/08 06/26/08				NIOD ENDING 07/1	1/08
SIMON SIMPSON	TYRONE T KAREEN A	70410 70410	\$27734.0000 \$27734.0000	APPOINTED APPOINTED	NO NO	06/26/08 06/26/08	NAME		TITLE NUM	SALARY	ACI
SIMS SINGLETARY	ALBERT D VANILLA	70410 70410	\$27734.0000 \$27734.0000	APPOINTED APPOINTED	NO NO	06/26/08 06/26/08	MARQUIT PANEPINTO	AMANDA S ROBERT I	5 10234 F 92237	\$9.5000 \$50122.0000	APF
SINGLETON III SMITH	THOMAS MATTHEW P	70410 70410	\$27734.0000 \$27734.0000	APPOINTED	NO NO	06/26/08 06/26/08	ULON	SHAHEEN	10025	\$90000.0000	APF
SMITH	TEINO D	70410	\$27734.0000	APPOINTED	NO	06/26/08				IMOUSINE COMMIS	
SOLOMON SORBERA	BRETT A ROBERT J	70410 70410	\$27734.0000 \$27734.0000	APPOINTED APPOINTED	NO NO	06/26/08 06/26/08			FOR PER	NIOD ENDING 07/1	1/08
SOTO SPEAR	ELIO R JOSEPH L	70410 70410	\$27734.0000 \$27734.0000	APPOINTED APPOINTED	NO NO	06/26/08 06/26/08	NAME		TITLE NUM	SALARY	ACI
SPENCE SPENCER	NATALIE N NICOLE	70410 70410	\$27734.0000 \$27734.0000	APPOINTED APPOINTED	NO NO	06/26/08 06/26/08	AHSAN AHSAN	NAZMUL NAZMUL	56057 10605	\$31772.0000 \$28368.0000	RES
SPIOTTA	ANTHONY E	70410	\$27734.0000	APPOINTED	NO	06/26/08	FEINSTEIN	IAN I	L 10124	\$36247.0000	RES
STALEY STANBACK	ALEX A VANESSA	70410 70410	\$27734.0000 \$27734.0000	APPOINTED APPOINTED	NO NO	06/26/08 06/26/08	RUSSO STROTHER		J 56057 F 35116	\$16.3600 \$36247.0000	APF DIS
STANISLAUS SUTTON	JOSEPH V ANDRE D	70410 70410	\$27734.0000 \$27734.0000	APPOINTED APPOINTED	NO NO	06/26/08 06/26/08			PUBI	IC SERVICE CORP	s
TAJUDEEN	NICK R	70410	\$27734.0000	APPOINTED	NO	06/26/08			FOR PER	RIOD ENDING 07/1	1/08
TARDI TAYLOR	RICHARD R CHERYL D	70410 70410	\$27734.0000 \$27734.0000	APPOINTED APPOINTED	NO NO	06/26/08 06/26/08	NAME		TITLE	SALARY	2.07
TAYLOR THOMPSON	WILLIAM S GREGG W	70410 70410	\$27734.0000	APPOINTED APPOINTED	NO NO	06/26/08 06/26/08	BARROW	TANISHA H		\$9.5000	<u>ACT</u> APF
THOMPSON	MARC D	70410	\$27734.0000 \$27734.0000	APPOINTED	NO	06/26/08	BELLIARD BRUCE	LLULENDI RONNIECE I	10209 P 10209	\$9.7500 \$9.0000	APF APF
TRAFTON TRAYLOR	CHANTEL D KYLE-LAR A	70410 70410	\$27734.0000 \$27734.0000	APPOINTED APPOINTED	NO NO	06/26/08 06/26/08	CAMP CARDONA	ALAYNA H MELINA		\$9.5000	APF APF
TROCHE TURNER	RICHARD A SHANELL J	70410	\$27734.0000	APPOINTED	NO NO	06/26/08	COLLETTE	LASHANDA 1	r 10209	\$9.0000 \$9.0000	APF
ULLAH	VICTOR	70410	\$27734.0000 \$27734.0000	APPOINTED APPOINTED	NO	06/26/08 06/26/08	CRUZ CRUZ	JOSE 1 WILMANIA	M 10209 10209	\$8.0000 \$8.5000	APF APF
VALERIO SOSA VARELA	MILTON A JESUS J	70410 70410	\$27734.0000 \$27734.0000	APPOINTED APPOINTED	NO NO	06/26/08 06/26/08	ECHEBIRI EDWARDS	NNAEMEKA ( CHARLENE I		\$9.5000 \$9.0000	APF APF
VAUGHN	ALICIA D RAYMOND L	70410	\$27734.0000 \$27734.0000	APPOINTED APPOINTED	NO	06/26/08	FRAGOSO	JOANNE	10209	\$8.0000	APF
VAZQUEZ JR VELEZ	RUFINO	70410	\$27734.0000	APPOINTED	NO NO	06/26/08 06/26/08	FULLER GONZALEZ	ANGELA I JENNIFER	R 10209 10209	\$9.0000 \$9.5000	APF APF
VERBAL VIDAL	WILLA L HOWARD C	70410 70410	\$27734.0000 \$27734.0000	APPOINTED APPOINTED	NO NO	06/26/08 06/26/08	HUTCHINSON	CANDICE 1	L 10209	\$9.0000	APF
WILLIAMS	MITCHELL A	70410	\$65841.0000	RETIRED	NO	07/01/08	JENKINS JOHNSON	NATASHA I SHERONDA I		\$9.0000 \$9.0000	APF APF
WINT WRIGHT	KHALILA D		\$27734.0000 \$27734.0000	APPOINTED APPOINTED	NO NO	06/26/08 06/26/08	KISHKO LAAIDI	GRIGORIY & MHAMMED	5 10209 10209	\$9.5000 \$9.0000	APF RES
YIP YOUNG	JEFFREY TAQIYYA A	60948 70410	\$53908.0000 \$27734.0000	RESIGNED APPOINTED	YES NO	06/08/08 06/26/08	LIN MARSTON	LI SHAIINA B	10209	\$9.5000	APP APP
ZIEDA	EDWARD J		\$27734.0000	APPOINTED	NO	06/26/08	MIRACLE	EVELYNE	10209	\$9.0000 \$8.0000	APF
			CITY COUNCIL				ORTIZ OTERO	CHRISTIN I VANESSA	I 10209 10209	\$9.0000 \$8.0000	APF APF
		FOR PEF	RIOD ENDING 07/1	1/08			OTOO PARK	SAMUEL ( EUN UEON	0 10209 10209	\$8.5000 \$9.0000	APF APF
NAME		TITLE NUM	SALARY	ACTION	PROV	<u>EFF DATE</u>	PEREZ	ROSANNA 1	M 10209	\$9.0000	API
BARRIENTOS	MARCELA	94074	\$34000.0000	APPOINTED	YES	07/01/08	PERKINS RAGSDALE	DENISE I LOIS	L 10209 10209	\$8.0000 \$9.0000	API API
BOHL CRUTO	JOHN MARK A	10119 10119	\$6543.0000 \$6543.0000	RESIGNED RESIGNED	YES YES	05/17/08 06/08/08	RASHID RATCLIFF	HALIMAH J NICOLE	J 10209 10209	\$8.5000 \$8.0000	APF APF
GEWOLB	MATTHEW T	30166	\$64000.0000 \$35000.0000	APPOINTED	YES	06/22/08	RODRIGUEZ	ISIDRA I	L 10209	\$8.0000	APF
GUPTA HUNT	POOJA MICHAEL A	94074 94454	\$42409.0000	APPOINTED RESIGNED	YES YES	07/01/08 07/03/08	ROMAN ROSS	MARITZA CLAUDETT 1	10209 M 10209	\$9.7500 \$9.0000	APF APF
JAMES LASALA	CHRISTOP D JAKE	94074 94074	\$27000.0000 \$15000.0000	APPOINTED APPOINTED	YES YES	06/08/08 06/22/08	RUDOLPH SHEHADEH	VALINA	10209	\$12.5000	APF APF
LIU	SHIANG	94074	\$35882.0000	RESIGNED	YES	07/01/08	SIRJUE	JOVIAN	F 10209 10209	\$11.0000 \$8.5000	APF
PAMUK PENCEAL	OZHAN S KYLE L	94074 94074	\$32000.0000 \$18000.0000	RESIGNED APPOINTED	YES YES	06/26/08 06/15/08	TORRES	RADAYCI ZANEE J	10209 J 10209	\$8.5000 \$9.7500	RES APF
PERSAUD PRITSKY	ROHINI CRAIG S	94074 30183	\$10440.0000 \$59000.0000	APPOINTED RESIGNED	YES YES	07/01/08 06/26/08	VASQUEZ	ADRIANA C	J 10209	\$8.5000	APF
QUETELL	MARIA	94074	\$25000.0000	APPOINTED	YES	06/15/08	WEINSTEIN WILLIAMS	JEREMY S MAURICE N	5 10209 M 10209	\$12.8600 \$8.5000	RES APF
RAMOS-CRUZ RILEY	JESSICA CHRISTOP M	94074 94074	\$30000.0000 \$90000.0000	RESIGNED RESIGNED	YES YES	06/27/08 06/08/08	YAKUBOV	GABRIEL	10209	\$9.0000	APF
ROBINSON SANTIAGO	SADIQUE MYRNA E	94074 94074	\$31644.0000 \$30000.0000	RESIGNED APPOINTED	YES YES	06/28/08 06/22/08				OF LABOR RELATI	
STONE	VICTORIA M	94425	\$16.7400	APPOINTED	YES	07/01/08			FOR PEI	RIOD ENDING 07/1	1/08
VAZQUEZ WILLIAMS	MARY ANN JACQUELI A	94074 94074	\$35000.0000 \$12000.0000	APPOINTED APPOINTED	YES YES	07/01/08 05/18/08			TITLE	<b>611 1 D</b>	2.07
	~ ~ ~		CITY CLERK				<u>NAME</u> PUDOVKIN	EMMA	<u>NUM</u> 56057	<u>SALARY</u> \$35108.0000	<u>ACT</u> RET
			RIOD ENDING 07/1	1/08						RIGHTS COMMISSI RIOD ENDING 07/1	
NAME		TITLE NUM	SALARY	ACTION	PROV	EFF DATE				,-	
BYSTRITSKIY O'DWYER	SERGEY KATHLEEN P	10209 10209	\$8.1500 \$8.1500	APPOINTED APPOINTED	YES YES	06/29/08 06/24/08	NAME		TITLE NUM	SALARY	ACT
SOLITAR	ALAN M	10234	\$7.8500	APPOINTED	YES	06/29/08	DELANUEZ	NELSY	55018	\$38487.0000	RES
			IMENT FOR THE AG				WHITT	WILLIAM S		\$9.3100	RES
		TITLE			<b>-</b>					OUTH & COMM DEV	
<u>NAME</u> BASKERVILLE	BERTHA	<u>NUM</u> 09749	<u>SALARY</u> \$7.1500	<u>ACTION</u> APPOINTED	<u>PROV</u> YES	<u>EFF DATE</u> 06/22/08			m = m = =		
BLACHE CHEN	JANET YU QING	09749 52441	\$7.1500 \$2.6500	APPOINTED APPOINTED	YES YES	06/22/08 06/15/08	NAME		TITLE <u>NUM</u>	SALARY	ACT
	ZHNAG	52441	\$2.6500	APPOINTED	YES	06/15/08	BALDWIN	JON I	P 40562	\$53962.0000	PRC
CHEN DEROSE	JANICE	09749	\$7.1500	APPOINTED	YES	06/22/08	BOWMAN	MARGENE (	1 10005	\$83199.0000	RES


CIIIII	DIMAG	72441	\$2.0500	AFFOINIED	160	00/15/00	DAUDWIN	UON F	40302	\$JJ902.0000	FROMOTED	110	00/23/08
DEROSE	JANICE	09749	\$7.1500	APPOINTED	YES	06/22/08	BOWMAN	MARGENE C	10095	\$83199.0000	RESIGNED	YES	06/29/08
EADY		10252	\$35233.0000	RESIGNED	YES	06/22/08	BUTLER	MEGAN	10232	\$11.4300	APPOINTED	YES	06/24/08
FARMER	SOMALIA A	10234	\$12.0000	APPOINTED	YES	06/24/08	HARDISON	MARGARET J		\$11.1300	APPOINTED	YES	07/01/08
GREEN	JANIE	52441	\$2.6500	APPOINTED	YES	06/22/08	PIERRE	JENNIFER	10232	\$11.4300	APPOINTED	YES	06/22/08
KANG	ESTHER E	10232	\$14.0000	APPOINTED	YES	06/22/08				•			
LI	CAI NONG	52441	\$2.6500	APPOINTED	YES	06/08/08	SHAMASASTRY		13643	\$86000.0000	RESIGNED	YES	06/28/08
MENDEZ	CAROLINA	09749	\$7.1500	RESIGNED	YES	06/22/08	TEPLITSKAYA	RIMMA	56057	\$18.8000	APPOINTED	YES	06/08/08
O'REILLY-KORTE	MARGARET	09749	\$7.1500 \$2.6500	APPOINTED	YES	06/15/08							
PALMER PAU	DORIS BING LUN P	52441 52441	\$2.6500	APPOINTED APPOINTED	YES YES	06/15/08 06/22/08			OFFICE OF	COLLECTIVE BARG	AININ		
RICE	JANE	52441 52441	\$2.6500	APPOINTED	YES	06/15/08			FOR PER	IOD ENDING 07/11	/08		
ROGINSKI	KIMBERLY M	10124	\$2.0500	RESIGNED	YES	07/03/08			100 100	102 EN2ING 07711	,		
TAN	HUIMING	09749	\$7.1500	APPOINTED	YES	05/04/08			TITLE				
YANG	LI QIONG	52441	\$2.6500	APPOINTED	YES	06/22/08					1 000 011	55011	
TANG	HI QIONG	52441	¥2.0500	AFFOINTED	160	00/22/00	NAME		NUM	SALARY	ACTION	PROV	EFF DATE
		CIII	LTURAL AFFAIRS				FOIS	MICHAEL T	13327	\$67000.0000	INCREASE	YES	05/04/08
			LOD ENDING 07/11	/08									
				,						COMMUNITY BOARI			
		TITLE							FOR PER	IOD ENDING 07/11	1/08		
NAME		NUM	SALARY	ACTION	PROV	EFF DATE							
POLANCO	CARLOS A	56056	\$13.1700	APPOINTED	YES	06/22/08			TITLE				
							NAME		NUM	SALARY	ACTION	PROV	EFF DATE
			AL INFO SVCS AGE				NELSON	STEPHEN T	56058	\$42173.0000	RESIGNED	YES	05/08/08
		FOR PER	LOD ENDING 07/11	/08									
										OMMUNITY BOARD #			
		TITLE							FOR PER	NIOD ENDING 07/11	1/08		
NAME		<u>NUM</u>	SALARY	ACTION	PROV	EFF DATE							
FRANCIS	MARY G	10050	\$90000.0000	APPOINTED	YES	06/29/08			TITLE				
	-						NAME		NUM	SALARY	ACTION	PROV	EFF DATE
	D		F OF JUVENILE JU LOD ENDING 07/11				KEARNS	KENNETH M	56086	\$79170.0000	INCREASE	YES	04/28/08
		FOR PER.	LOD ENDING 07/11	/08									
		TITLE							~	COMMUNITY BOARD			
NAME		NUM	SALARY	ACTION	PROV	EFF DATE			FOR PER	IOD ENDING 07/11	/08		
GATHERS	MAXINE L	52295	\$37189.0000	DECEASED	NO	06/22/08							
HUDSON	RICHARD	81803	\$31030.0000	RESIGNED	YES	05/12/08			TITLE				
LEWIS	SHANEERA	52450	\$33309.0000	RESIGNED	YES	06/19/08	NAME		NUM	SALARY	ACTION	PROV	EFF DATE
POMERO	CASSANDR	52295	\$32339.0000	RESIGNED	YES	05/25/07	HARTMANN	LUCILLE T	56086	\$81000.0000	INCREASE	YES	07/01/08
RAMOS	JUAN	56057	\$48499.0000	INCREASE	YES	06/22/08							-
													🖝 a13

# **COURT NOTICE MAPS FOR WORLD TRADE CENTER**

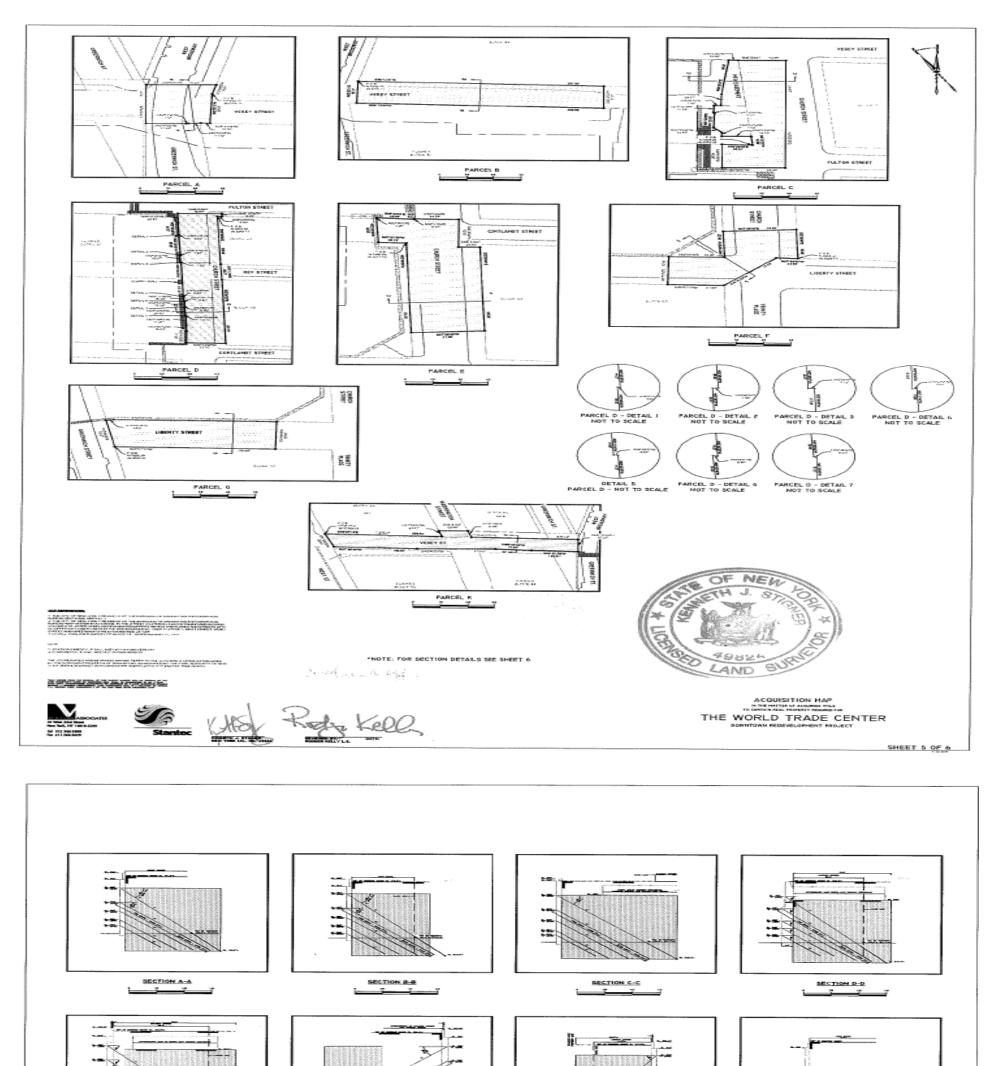


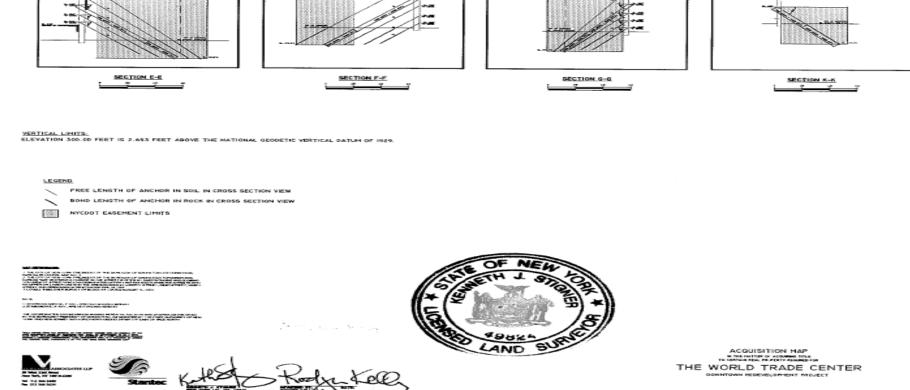
# COURT NOTICE MAPS FOR WORLD TRADE CENTER





# COURT NOTICE MAPS FOR WORLD TRADE CENTER





SHEET 6 OF 6

# **READER'S GUIDE**

2732

The City Record (CR) is, published each business day and includes notices of proposed New York City procurement actions, contract awards, and other procurement-related information. Solicitation notices for most procurements valued at or above \$100,000 for information technology and for construction and construction related services, above \$50,000 for other services, and above \$25,000 for other goods are published for at least one day. Other types of procurements, such as sole source, require notice in the City Record for five consecutive days. Unless otherwise specified, the agencies and offices listed are open for business Mondays thru Fridays from 9:00 A.M. to 5:00 P.M. except legal holidays.

#### NOTICE TO ALL NEW YORK CITY CONTRACTORS

The New York State Constitution ensures that all laborers. workers or mechanics employed by a contractor or subcontractor doing public work are to be paid the same wage rate that prevails in the trade where the public work is being done. Additionally, New York State Labor Law §§ 220 and 230 provide that a contractor or subcontractor doing public work in construction or building service must pay its employees no less than the prevailing wage. Section 6-109 (the Living Wage Law) of the New York City Administrative Code also provides for a "living wage", as well as prevailing wage, to be paid to workers employed by City contractors in certain occupations. The Comptroller of the City of New York is mandated to enforce prevailing wage. Contact the NYC Comptrollers Office at www.comptroller.nyc.gov, click on Labor Law Schedules to view rates.

New York City's "Burma Law" (Local Law No. 33 of 1997) No Longer to be Enforced. In light of the United States Supreme Court's decision in Crosby v. National Foreign Trade Council, 530 U.S. 363 (2000), the City has determined that New York City's Local Law No. 33 of 1997 (codified in Administrative Code Section 6-115 and Charter Section 1524), which restricts City business with banks and companies doing business in Burma, is unconstitutional. This is to advise, therefore, that the language relating to Burma contained in existing New York City contracts may not be enforced.

#### CONSTRUCTION/CONSTRUCTION SERVICES OR CONSTRUCTION RELATED SERVICES

The City of New York is committed to achieving excellence in the design and construction of its capital program, and building on the tradition of innovation in architecture and engineering that has contributed to the City's prestige as a global destination.

#### VENDOR ENROLLMENT APPLICATION

New York City procures approximately \$7 billion worth of goods, services, construction and construction-related services every year. The NYC Procurement Policy Board Rules require that agencies primarily solicit from established mailing lists called bidder/proposer lists. To register for these lists--free of charge-, prospective suppliers should fill out and submit the NYC-FMS Vendor Enrollment application.

- Online at NYC.gov/selltonyc
- To request a hardcopy application, call the Vendor Enrollment Center at (212) 857-1680. **Attention Existing Suppliers:**

Even if you already do business with NYC agencies, be sure to fill out an application. We are switching over to citywide, centralized Bidders Lists instead of the agency-specific lists previously used to issue notices about upcoming contract opportunities. To continue receiving notices of New York City contract opportunities, you must fill out and submit a NYC-FMS Vendor Enrollment application.

If you are uncertain whether you have already submitted an application, call us at (212) 857-1680.

#### SELLING TO GOVERNMENT TRAINING WORKSHOP New and experienced vendors are encouraged to register for

#### NON-MAYORAL ENTITIES

The following agencies are not subject to Procurement Policy Board rules and do not follow all of the above procedures: City University, Department of Education, Metropolitan Transportation Authority, Health & Hospitals Corporation, Housing Authority. Suppliers interested in applying for inclusion on bidders list should contact these entities directly (see Vendor Information Manual) at the addresses given.

#### PUBLIC ACCESS CENTER

The Public Access Center is available to suppliers and the public as a central source for supplier-related information through on-line computer access. The Center is located at 253 Broadway, 9th floor, in lower Manhattan, and is open Monday through Friday from 10:00 A.M to 3:00 P.M. For information, contact the Mayor's Office of Contract Services

#### ATTENTION: NEW YORK CITY MINORITY AND WOMEN OWNED BUSINESS ENTERPRISES

Join the growing number of Minority and Women Owned Business Enterprises (M/WBEs) that are competing for New York City's business. In order to become certified for the program, your company must substantiate that it: (1) is at least fifty-one percent (51%) owned, operated and controlled by a minority or woman and (2) is either located in New York City or has a significant tie to New York City's business community. To obtain a copy of the certification application and to learn more about the program, contact the New York City Department of Small Business Services, 110 William Street, 2nd Floor, New York, New York 10038 (212) 513-6311.

#### PROMPT PAYMENT

at (212) 788-0010.

It is the policy of the City of New York to pay its bills promptly. The Procurement Policy Board Rules generally require that the City pay its bills within 30 days after the receipt of a proper invoice. The City now pays interest on all late invoices. The grace period that formerly existed was eliminated on July 1, 2000. However, there are certain types of payments that are not eligible for interest. These are listed in Section 4-06 of the Procurement Policy Board Rules. The Comptroller and OMB determine the interest rate on late payments twice a year, in January and in July.

# PROCUREMENT POLICY BOARD RULES

The Rules may also be accessed on the City Website, http://NYC.GOV.Selltonyc

#### COMMON ABBREVIATIONS USED IN THE CR

The CR contains many abbreviations. Listed below are simple explanations of some of the most common ones appearing in the CR:

- AB ..... Acceptable Brands List
- AC .....Accelerated Procurement
- AMT .....Amount of Contract
- BL .....Bidders List CSB.....Competitive Sealed Bidding
  - (including multi-step)
- CB/PQ......CB from Pre-qualified Vendor List CP .....Competitive Sealed Proposal
- (including multi-step)
- CP/PQ ......CP from Pre-qualified Vendor List
- CR .....The City Record newspaper
- DA.....Date bid/proposal documents available
- DUE .....Bid/Proposal due date; bid opening date EM .....Emergency Procurement
- $IG \ldots \ldots Intergovernmental \ Purchasing$
- LBE.....Locally Based Business Enterprise
- M/WBE .....Minority/Women's Business Enterprise
- NA..... .Negotiated Acquisition
- NOTICE....Date Intent to Negotiate Notice was published in CR
- OLB..... .Award to Other Than Lowest Responsible & Responsive Bidder/Proposer
- PIN.....Procurement Identification Number
- PPB .....Procurement Policy Board
- PQ.....Pre-qualified Vendors List
- RS.....Source required by state/federal law or grant SCE ......Service Contract Short-Term Extension
- DP .....Demonstration Project
- SS.....Sole Source Procurement
- ST/FED.....Subject to State &/or Federal requirements

NA/9New contractor needed for changed/additional
Work
NA/10Change in scope, essential to solicit one or limited number of contractors
NA/11Immediate successor contractors required due to
termination/default
For Legal services only:
NA/12Specialized legal devices needed; CP not
advantageous
WASolicitation Based on Waiver/Summary of
Circumstances (Client Services/BSB or CP
only)
WA1Prevent loss of sudden outside funding
WA2Existing contractor unavailable/immediate need
WA3Unsuccessful efforts to contract/need continues
$IG \textbf{Intergovernmental Purchasing} \ (award \ only)$
IG/FFederal
IG/SState
IG/OOther
EMEmergency Procurement (award only) An
unforeseen danger to:
EM/ALife
EM/BSafety
EM/CProperty
EM/DA necessary service
ACAccelerated Procurement/markets with
significant short-term price fluctuations
$\label{eq:scenario} {\bf SCE} \hfill {\it} {\bf Service} \hfill {\bf Contract} \hfill {\bf Extension/} insufficient time;$
necessary service; fair price
Award to Other Than Lowest Responsible & Responsive
Bidder or Proposer/Reason (award only)
OLB/aanti-apartheid preference
OLB/blocal vendor preference
OLB/crecycled preference
OLB/dother: (specify)
HOW TO READ CR PROCUREMENT NOTICES
Procurement Notices in the CR are arranged by alphabetically listed Agencies, and within Agency, by Division if any. The notices for each Agency (or Division) are further divided into three subsections: Solicitations,

# SAMPLE NOTICE:

Awards; and Lists & Miscellaneous notices. Each of these

Notices of Public Hearings on Contract Awards appear at

the end of the Procurement Section. At the end of each

specific address to contact to secure, examine and/or to

specifications, and other information, as well as where bids

will be publicly opened and read. This address should be

used for the purpose specified UNLESS a different one is

given in the individual notice. In that event, the directions

in the individual notice should be followed. The following is

a SAMPLE notice and an explanation of the notice format

Agency (or Division) listing is a paragraph giving the

submit bid or proposal documents, forms, plans,

subsections separately lists notices pertaining to Goods,

# POLICE

used by the CR.

#### DEPARTMENT OF YOUTH SERVICES

SOLICITATIONS

Services, or Construction.

Services (Other Than Human Services)

BUS SERVICES FOR CITY YOUTH PROGRAM – Competitive Sealed Bids - PIN# 056020000293 - DUE 04-21-03 AT 11:00 A.M.

Use the following address unless otherwise specified in notice, to secure, examine or submit bid/proposal documents, vendor pre-qualification and other forms; specifications/blueprints; other information; and for opening and reading of bids at date and time specified above.

NYPD, Contract Administration Unit, 51 Chambers Street, Room 310, New York, NY 10007. Manuel Cruz (646) 610-5225.

- EXPLANATION

a free training course on how to do business with New York City. "Selling to Government" workshops are conducted by the Department of Small Business Services, 110 William Street, New York, NY 10038. Morning and afternoon sessions are convened on the first Tuesday of each month. For more information, and to register, call (212) 618-8845.

#### PRE-QUALIFIED LIST

New York City procurement policy permits agencies to develop and solicit from pre-qualified lists of vendors, under prescribed circumstance. When it is decided by an agency to develop a pre-qualified list, criteria for pre-qualification must be clearly explained in the solicitation and notice of the opportunity to pre-qualify for that solicitation must be published in at least five issues of the CR.

Information and qualification questionnaires for inclusion on such list may be obtained directly from the Agency Chief Contracting Officer at each agency, (see Vendor Information Manual). A completed qualification Questionnaire may be submitted to the Chief Contracting Officer at any time, unless otherwise indicated and action (approval or denial) shall be taken by the agency within 90 days from the date of submission. Any denial or revocation of pre-qualified status can be appealed to the Office of Administrative Trials and Hearings, (OATH), Section 3-11 of the Procurement Policy Board Rules describes the criteria for the general use of prequalified lists.

#### **KEY TO METHODS OF SOURCE SELECTION**

The Procurement Policy Board (PPB) of the City of New York has by rule defined the appropriate methods of source selection for City procurement and reasons justifying their use. The CR procurement notices of many agencies include an abbreviated reference to the source selection method utilized. The following is a list of those methods and the abbreviations used:

#### CSB.....Competitive Sealed Bidding (including multi-step)

Special Case Solicitations/Summary of Circumstances:

CP .....Competitive Sealed Proposal (including multi-step)

CP/1 .....Specifications not sufficiently definite

CP/2 .....Judgement required in best interest of City

CP/3 .....Testing required to evaluate

#### CB/PQ/4 ....

# CP/PQ/4 ....CB or CP from Pre-qualified Vendor List/

Advance qualification screening needed

DP.....Demonstration Project

SS.....Sole Source Procurement/only one source

RS.....Procurement from a Required Source/ST/FED

NA.....Negotiated Acquisition

For ongoing construction project only:

NA/8.....Compelling programmatic needs

P	υ	ы	ιU	Ŀ	D	Ŀ	P.	A	τ.	I I	VL	21	N	T

# DEPARTMENT OF YOUTH SERVICES ■ SOLICITATIONS

ITEM

Services (Other Than Human Services)

BUS SERVICES FOR CITY YOUTH PROGRAM CSB PIN # 056020000293 DUE 04-21-03 AT 11:00 am

Use the following address unless otherwise specified in notice, to secure, examinesubmit bid/proposal documents; etc.

Name of contracting

Name of contracting division

Type of Procurement action

Category of procurement

Short Title

Method of source selection Procurement identification number Bid submission due 4-21-03 by 11:00 am; bid opening date/time is the same

Paragraph at the end of Agency Division listing giving contact information, or submit bid/information or and Agency Contact address

NYPD, Contract Administration Unit 51 Chambers Street, Room 310 New York, NY 10007. Manuel Cruz (646) 610-5225.

Indicates New Ad

Date that notice appears in City Record

#### NUMBERED NOTES

m27-30

Numbered Notes are Footnotes. If a Numbered Note is referenced in a notice, the note so referenced must be read as part of the notice. 1. All bid deposits must be by company certified check or money order made payable to Agency or Company.