

HE CITY RECORD

Official Journal of The City of New York



VOLUME CXXXVIV NUMBER 144

THURSDAY, JULY 26, 2012

PRICE \$4.00

THE CITY RECORD

TABLE OF CONTENTS
PUBLIC HEARINGS & MEETINGS
Bronx Borough President
City Planning Commission1977
Equal Employment Practices
Commission
Information Technology and
Telecommunications
Landmarks Preservation Commission1987

PROPERTY DISPOSITION
Citywide Administrative Services1988
Office of Citywide Purchasing 1988
Sale by Sealed Bids
Police
PROCUREMENT
Administration for Children's Services .1988
Citywide Administrative Services1988
Office of Citywide Purchasing 1988
Municipal Supply Services1988
Vendor Lists

Design and Construction1988
Contract1988
Economic Development Corporation1988
Contracts
Office of Emergency Management 1988
Health and Hospitals Corporation 1989
Health and Mental Hygiene1989
Agency Chief Contracting Officer 1989
Housing Authority
Purchasing

Information Techonolgy and
Telecommunications
Executive Division
Triborough Bridge and Tunnel
Authority
AGENCY RULES
Taxi and Limousine Commission 1989
SPECIAL MATERIALS
Collective Bargaining
Changes in Personnel
LATE NOTICE
Health and Hospitals Corporation 1992

THE CITY RECORD

MICHAEL R. BLOOMBERG, Mayor

EDNA WELLS HANDY, Commissioner, Department of Citywide Administrative Services. **ELI BLACHMAN,** Editor of The City Record.

Published Monday through Friday, except legal holidays by the Department of Citywide Administrative Services of the City of New York under Authority of Section 1066 of the New York City Charter.

Subscription–\$500 a year; daily, \$4.00 a copy (\$5.00 by mail)

Periodicals Postage Paid at New York, N.Y. POSTMASTER: Send address changes to THE CITY RECORD, 1 Centre Street, 17th Floor, New York, N.Y. 10007 - 1602

Editorial Office 1 Centre Street, 17th Floor New York N.Y. 10007-1602 Telephone (212) 669-8252

Subscription Changes/Information 1 Centre Street, 17th Floor New York N.Y. 10007-1602 Telephone (212) 669-8252

The City of New York Home Page provides Internet access via the world wide web to THE DAILY CITY RECORD http://www.nyc.gov/cityrecord

PUBLIC HEARINGS AND MEETINGS

See Also: Procurement; Agency Rules

BRONX BOROUGH PRESIDENT

■ PUBLIC HEARINGS

A PUBLIC HEARING IS BEING CALLED BY the President of the Borough of The Bronx, Honorable Ruben Diaz Jr. on Tuesday, July 31, 2012. The hearing will commence at 11:30A.M. in the office of the Borough President, 851 Grand Concourse, Room 206, The Bronx, New York 10451, and consider the following item:

CD 5-ULURP APPLICATION NO: C 120139 PQX: IN THE MATTER OF an application submitted by the Administration for Children's Services, the Department for the Aging, and the Department of Citywide Administrative Services, pursuant to Section 197-c of the New York City Charter for the acquisition of property located at 200 West Tremont Avenue (Block 2877, Lot 522), Borough of The Bronx, Community District 5, for continued use as a child care center and senior center.

ANYONE WISHING TO SPEAK MAY REGISTER AT THE HEARING. PLEASE DIRECT ANY QUESTIONS CONCERNING THIS MATTER TO THE OFFICE OF THE BOROUGH PRESIDENT, TELEPHONE (718) 590-6124.

jy24-30

CITY PLANNING COMMISSION

■ PUBLIC HEARINGS

NOTICE IS HEREBY GIVEN THAT RESOLUTIONS Have been adopted by the City Planning Commission Scheduling public hearings on the following matters to be held at Spector Hall, 22 Reade Street, New York, NY, on Wednesday, August 8, 2012 at 10:00 A.M.

BOROUGH OF THE BRONX No. 1 MARCONI STREET GRADE CHANGES

CD 11 C 110401 MMX

IN THE MATTER OF an application submitted by the Department of Design and Construction pursuant to Sections 197-c and 199 of the New York City Charter for an amendment to the City Map involving the establishment of legal grades in Marconi Street north of Waters Place in accordance with Map No. 13133, dated January 11, 2012 and signed by the Borough President.

BOROUGH OF MANHATTAN No. 2 CIVIC CENTER PLAN

C 120267 PPM CD 1 IN THE MATTER OF an application submitted by the NYC Department of Citywide Administrative Services (DCAS),

pursuant to Section 197-c of the New York City Charter, for the disposition of 22 Reade Street (Block 154, p/o Lot 23) and 49-51 Chambers Street (Block 153, Lot 1), pursuant to zoning.

BOROUGH OF QUEENS Nos. 3 & 4 BROOKHAVEN REHABILITATION AND HEALTH CARE No. 3

CD 8 C 110163 ZSQ

IN THE MATTER OF an application submitted by Utopia Realty LLC pursuant to Sections 197-c and 201 of the New York City Charter for the grant of a special permit pursuant to Section 74-90 of the Zoning Resolution to allow a 298-bed nursing home use within a proposed 8-story building on property located on the easterly side of Parsons Boulevard between 71st and 72nd Avenue (Block 6797, p/o Lot 30), in an R6 District, Borough of Queens, Community District 8.

Plans for this proposal are on file with the City Planning Commission and may be seen in Room 3N, 22 Reade Street, New York, NY, 10007.

No. 4

CD 8 C 110164 ZSQ

IN THE MATTER OF an application submitted by Utopia Realty LLC pursuant to Sections 197-c and 201 of the New York City Charter for the grant of a special permit pursuant to Section 74-902 of the Zoning Resolution to modify the requirements of Section 24-111 (Maximum floor area ratio for certain community facility uses) to permit the allowable community facility floor area ratio of Section 24-11 (Maximum Floor Area Ratio and Percentage of Lot Coverage) to apply to a proposed 8-story 298-bed nursing home on property located on the easterly side of Parsons Boulevard between 71st and 72nd Avenue (Block 6797, p/o Lot 30), in an R6 District.

Plans for this proposal are on file with the City Planning Commission and may be seen in Room 3N, 22 Reade Street, New York, NY, 10007.

No. 5 11-20 131ST STREET REZONING C 120138 ZMQ

CD 7 IN THE MATTER OF an application submitted by Frank

Marando Landscape Inc. pursuant to Sections 197-c and 201 of the New York City Charter for an amendment of the Zoning Map, Section No. 7b, by changing from an R4A District to an M1-1 District property bounded by 11th Avenue, 131st Street, a line 200 feet southerly of 11th Avenue, and a line midway between 130th Street and 131st Street, as shown on a diagram (for illustrative purposes only) dated June 4, 2012.

BOROUGH OF STATEN ISLAND TODT HILL ROAD REALIGNMENT C 120003 MMR

CD 2 IN THE MATTER OF an application submitted by the Department of Transportation and the Department of Design and Construction pursuant to Sections 197-c and 199 of the New York City Charter for an amendment to the City Map involving the re-alignment, by widening, of a portion of Todt Hill Road between Cliffwood Avenue and Merrick Avenue, including authorization for any disposition or acquisition of real property related thereto, in accordance with Map No. 4225, dated July 11, 2011 and signed by the Borough President.

BOROUGH OF BROOKLYN Nos. 7, 8 & 9 BEDFORD-STUYVESANT NORTH REZONING No. 7

CD3 C 120294 ZMK

IN THE MATTER OF an application submitted by the Department of City Planning pursuant to Sections 197-c and 201 of the New York City Charter for an amendment of the Zoning Map, Section Nos. 12d, 13b, 16c, and 17a:

- eliminating from within an existing R5 District a C1-3 District bounded by:
 - Greene Avenue, a line 200 feet easterly of Tomkins Avenue, Lexington Avenue, and Tomkins Avenue: and
 - b. Kosciuszko Street, a line 150 feet easterly of Marcus Garvey Boulevard, Lexington Avenue, a line 150 feet westerly of Marcus Garvey Boulevard, Lafayette Avenue, and Marcus Garvey Boulevard;
- eliminating from within an existing R6 District a C1-3 District bounded by:
 - Ellery Street, a line 150 feet westerly of Marcy Avenue- Rev. Dr. Gardner C. Taylor Boulevard, a line midway between Martin Luther King Jr. Place and Stockton Street, a line 235 feet easterly of Marcy Avenue- Rev. Dr. Gardner C. Taylor Boulevard, Stockton Street, and Marcy Avenue- Rev. Dr. Gardner C. Taylor Boulevard;
 - a line 100 feet northerly of Myrtle Avenue, Bedford Avenue, a line 150 feet southerly of Myrtle Avenue, and Kent Avenue:
 - a line 150 feet northerly of De Kalb Avenue, Taaffe Place, De Kalb Avenue, and Classon Avenue;
 - a line 150 feet northerly of De Kalb Avenue, Bedford Avenue, Kosciuszko Street, a line 150 feet easterly of Bedford Avenue, Lafayette Avenue, a line midway between Bedford Avenue and Skillman Street, a line 150 feet southerly of De Kalb Avenue, and Franklin Avenue;
 - Myrtle Avenue, a line 150 feet easterly of Nostrand Avenue, Willoughby Avenue, and Nostrand Avenue;
 - Vernon Avenue, a line 150 feet easterly of Marcy Avenue- Rev. Dr. Gardner C. Taylor Boulevard, Pulaski Street, and Marcy Avenue- Rev. Dr. Gardner C. Taylor Boulevard;
 - Stockton Street, Tomkins Avenue, Myrtle Avenue, Marcus Garvey Boulevard, a line midway between Myrtle Avenue and Vernon Avenue, a line 150 feet easterly of Tomkins Avenue, De Kalb Avenue, a line 150 feet westerly of Tomkins Avenue, a line midway between Vernon Avenue and Myrtle Avenue, a line 355 feet westerly of Tomkins Avenue, a line midway between Myrtle Avenue and Stockton Street, and a line 150 feet westerly of Tomkins Avenue;
 - Clifton Place, a line 150 feet easterly of h. Nostrand Avenue, Quincy Street, and a line 150 feet westerly of Nostrand Avenue:
 - Pulaski Street, a line 150 feet easterly of Throop Avenue, a line midway between Pulaski Street and De Kalb Avenue, a line 150 feet westerly of Marcus Garvey Boulevard, Pulaski Street, a line 150 feet

- easterly of Marcus Garvey Boulevard, Kosciuszko Street, Marcus Garvey Boulevard, a line midway between Kosciuszko Street and Lafayette Avenue, a line 150 feet westerly of Marcus Garvey Boulevard, a line midway between Kosciuszko Street and De Kalb Avenue, and Throop Avenue;
- j. Lexington Avenue, a line 150 feet easterly of Tomkins Avenue, Quincy Street, and a line 150 feet westerly of Tomkins Avenue; and
- k. Lexington Avenue, a line 150 feet easterly of Marcus Garvey Boulevard, Quincy Street, and a line 150 feet westerly of Marcus Garvey Boulevard:
- 3. eliminating from within an existing R5 District a C2-3 District bounded by Lafayette Avenue, a line 150 feet easterly of Throop Avenue, Van Buren Street, and Throop Avenue;
- liminating from within an existing R6 District a C2-3 District bounded by:
 - a. a line 100 feet northerly of Myrtle
 Avenue, Kent Avenue, a line 150 feet
 southerly of Myrtle Avenue, Taaffe Place,
 Myrtle Avenue, and Classon Avenue;
 - b. Lafayette Avenue, a line 150 feet easterly of Bedford Avenue, Quincy Street, and a line 150 feet westerly of Bedford Avenue;
 - Pulaski Street, a line 150 feet easterly of Nostrand Avenue, De Kalb Avenue, a line 290 feet easterly of Nostrand Avenue, Kosciuszko Street, a line 150 feet easterly of Nostrand Avenue, Clifton Place, a line 150 feet westerly of Nostrand Avenue, Kosciuszko Street, and Nostrand Avenue;
 - d. Flushing Avenue, Throop Avenue, a line midway between Flushing Avenue and Hopkins Street, the southeasterly centerline prolongation of Harrison Avenue, Hopkins Street, the westerly boundary lines of Broadway Triangle Park and its northerly and southerly prolongation, Ellery Street, a line 150 feet easterly of Tompkins Avenue, Park Avenue, a line 150 feet westerly of Tompkins Avenue, Ellery Street, and Tompkins Avenue;
 - e. De Kalb Avenue, Throop Avenue, a line midway between De Kalb Avenue and Kosciuszko Street, a line 150 feet easterly of Throop Avenue, Lafayette Avenue, Throop Avenue, Kosciuszko Street, and a line 150 feet westerly of Throop Avenue;
 - f. Pulaski Street, a line 150 feet easterly of Lewis Avenue- Dr. Sandy F. Ray Boulevard, Kosciuszko Street, and Lewis Avenue- Dr. Sandy F. Ray Boulevard; and
 - Ellery Street, Broadway, Van Buren g. Street, Patchen Avenue, Lafayette Avenue, a line 300 feet westerly of Patchen Avenue and its northerly prolongation, Kosciuszko Street, a line 150 feet southwesterly of Broadway, a line 150 feet easterly of Malcolm X. Boulevard, the northerly and westerly boundary of a playground and its southerly prolongation, Lafayette Avenue, a line 150 feet easterly of Malcolm X. Boulevard, Van Buren Street, Malcolm X. Boulevard, Lafayette Avenue, a line 150 feet westerly of Malcolm X. Boulevard, Pulaski Street, a line 150 feet southwesterly of Broadway. Stuyvesant Avenue, Vernon Avenue, a line 150 feet southwesterly of Broadway, a line midway between Vernon Avenue a Myrtle Avenue, a line 100 feet southwesterly of Broadway, a line midway between Myrtle Avenue and Stockton Street, and a line 150 feet southwesterly of Broadway;
- 5. changing from an R5 District to an R6A District property bounded by:
 - a. Lafayette Avenue, a line 100 feet easterly of Tompkins Avenue, Greene Avenue, a line 150 feet easterly of Tomkins Avenue, Lexington Avenue, and Tompkins Avenue.
 - b. Kosciuszko Street, a line 100 feet easterly of Marcus Garvey Boulevard, Lexington Avenue, Marcus Garvey Boulevard, Van Buren Street, a line 100 feet westerly of Marcus Garvey Boulevard, Lafayette Avenue, and Marcus Garvey Boulevard; and
 - c. Lafayette Avenue, Stuyvesant Avenue, Greene Avenue, and a line 100 feet westerly of Stuyvesant Avenue;
- 6. changing from an R6 District to an R6A District property bounded by:

- Willoughby Avenue, Franklin Avenue, a line 100 feet northerly of De Kalb Avenue, and Kent Avenue;
- b. Ellery Street, a line 100 feet easterly of Marcy Avenue- Rev. Dr. Gardner C. Taylor Boulevard, Park Avenue, Tomkins Avenue, Stockton Street, a line 100 feet westerly of Tompkins Avenue, a line midway between Myrtle Avenue and Stockton Street, a line 100 feet easterly of Marcy Avenue- Rev. Dr. Gardner C. Taylor Boulevard, Stockton Street, and Marcy Avenue- Rev. Dr. Gardner C. Taylor Boulevard;
- c. Flushing Avenue, Throop Avenue, Park
 Avenue, Tompkins Avenue, a line midway
 between Ellery Street and Park Avenue, a
 line 100 feet westerly of Throop Avenue, a
 line midway between Flushing Avenue
 and Hopkins Street, and Tompkins
 Avenue;
- d. a line midway between Myrtle Avenue and Vernon Avenue, a line 100 feet easterly of Nostrand Avenue, a line midway between Hart Street and Willoughby Avenue, Nostrand Avenue, a line midway between Hart Street and Pulaski Street, a line 100 feet easterly of Nostrand Avenue, a line midway between De Kalb Avenue and Pulaski Street, a line 100 feet westerly of Marcy Avenue-Rev. Dr. Gardner C. Taylor Boulevard, De Kalb Avenue, Marcy Avenue- Rev. Dr. Gardner C. Taylor Boulevard, Lafayette Avenue, a line 100 feet easterly of Nostrand Avenue, Quincy Street, a line 100 feet westerly of Nostrand Avenue, a line midway between Greene Avenue and Lexington Avenue, Nostrand Avenue, Clifton Place, a line 100 feet westerly of Nostrand Avenue, Kosciuszko Street, Nostrand Avenue, a line 360 feet northerly of De Kalb Avenue, Sanford Street and its southerly prolongation at the cul-de-sac, Willoughby Avenue, and Nostrand Avenue;

e.

h.

- a line midway between Myrtle Avenue and Vernon Avenue, a line 100 feet easterly of Tomkins Avenue, a line midway between Pulaski Street and De Kalb Avenue, a line 100 feet westerly of Throop Avenue, a line midway between Myrtle Avenue and Vernon Avenue, a line 100 feet easterly of Throop Avenue, Pulaski Street, a line 250 feet westerly of Marcus Garvey Boulevard, Hart Street, a line 100 feet westerly of Marcus Garvey Boulevard, a line midway between Myrtle Avenue and Vernon Avenue, Marcus Garvey Boulevard, Willoughby Avenue, a line 100 feet easterly of Marcus Garvey Boulevard, Pulaski Street, Marcus Garvey Boulevard, De Kalb Avenue, a line 230 feet westerly of Lewis Avenue-Dr. Sandy F. Ray Boulevard, Kosciuszko Street, Marcus Garvey Boulevard, Lafayette Avenue, a line 230 feet easterly of Throop Avenue, Kosciuszko Street, a line 100 feet westerly of Marcus Garvey Boulevard, a line midway between Kosciuszko Street and De Kalb Avenue, a line 100 feet easterly of Tomkins Avenue, Lafayette Avenue, a line 100 feet westerly of Tompkins Avenue, a line midway between Kosciuszko Street and De Kalb Avenue, a line 100 feet easterly of Marcy Avenue—Rev. Dr. Gardner C. Taylor Boulevard, a line midway between Pulaski Street and De Kalb Avenue, a line 100 feet westerly of Tompkins Avenue, Willoughby Avenue, a line 100 feet easterly of Marcy Avenue- Rev. Dr. Gardner C. Taylor Boulevard, Vernon Avenue, and a line 100 feet westerly of Tomkins Avenue:
- f. Lexington Avenue, a line 150 feet easterly of Tomkins Avenue, Quincy Street, and a line 100 feet westerly of Tompkins Avenue;
- g. Lexington Avenue, a line 100 feet easterly of Marcus Garvey Boulevard, Quincy Street, Marcus Garvey Boulevard, a line midway between Quincy Street and Lexington Avenue, and a line 100 feet westerly of Marcus Garvey Boulevard;
 - Willoughby Avenue, a line 250 feet easterly of Stuyvesant Avenue, Hart Street, a line 100 feet easterly of Stuyvesant Avenue, Lafayette Avenue, a line 100 feet westerly of Malcolm X Boulevard, Pulaski Street, Malcolm X. Boulevard, De Kalb Avenue, a line 200 feet easterly of Malcolm X. Boulevard, a line midway between Kosciuszko Street and De Kalb Avenue, a line 75 feet easterly of Malcolm X. Boulevard, a line 50 feet southerly of De Kalb Avenue, Malcolm X Boulevard, Lafayette Avenue, a line 100 feet easterly of Malcolm X. Boulevard, Lexington Avenue, a line 100 feet westerly of Malcolm X. Boulevard, a

- line 100 feet northerly of Greene Avenue, a line 100 feet easterly of Stuyvesant Avenue, Lexington Avenue, Stuyvesant Avenue, Quincy Street, a line 225 feet westerly of Stuyvesant Avenue, Lexington Avenue, a line 100 feet westerly of Stuyvesant Avenue, Greene Avenue, Stuyvesant Avenue, Lafayette Avenue, a line 100 feet westerly of Stuyvesant Avenue, a line midway between Lafayette Avenue and Kosciuszko Street, a line 200 feet westerly of Stuyvesant Avenue, Kosciuszko Street, Lewis Avenue, Kosciuszko Street, Lewis Avenue-Dr. Sandy F. Ray Boulevard, De Kalb Avenue, and Stuyvesant Avenue; and
- i. Van Buren Street, a line 100 feet easterly
 of Patchen Avenue, Greene Avenue, a line
 200 feet easterly of Patchen Avenue,
 Lexington Avenue, Patchen Avenue,
 Quincy Street, a line 100 feet westerly of
 Patchen Avenue, a line midway between
 Lexington Avenue and Greene Avenue,
 and Patchen Avenue;
- 7. changing from a C4-3 District to an R6A District property bounded by:
 - a. Quincy Street, a line 100 feet easterly of Ralph Avenue, Gates Avenue, a line 170 feet westerly of Ralph Avenue, a line midway between Gates Avenue and Quincy Street, and a line 150 feet westerly of Ralph Avenue; and
 - b. a line midway between Greene Avenue and Lexington Avenue, the northerly prolongation of a line 280 feet westerly of Ralph Avenue, and a line 150 feet southwesterly of Broadway;
- 8. changing from a C8-2 District to an R6A District property bounded by:
 - a. Van Buren Street, a line 200 feet easterly of Patchen Avenue, a line midway between Greene Avenue and Van Buren Street, and a line 100 feet easterly of Patchen Avenue; and
 - b. Greene Avenue, a line 350 feet easterly of Patchen Avenue, a line midway between Greene Avenue and Lexington Avenue, a line 150 feet southwesterly of Broadway, a line 280 feet westerly of Ralph Avenue and its northerly prolongation, a line midway between Lexington Avenue and Quincy Street, a line 250 feet easterly of Patchen Avenue, Lexington Avenue, a line 200 feet easterly of Patchen Avenue;
- 9. changing from an R5 District to an R6B District property bounded by:
 - Lafayette Avenue, Tompkins Avenue,
 Greene Avenue, and Marcy Avenue- Rev.
 Dr. Gardner C. Taylor Boulevard;
 - Lafayette Avenue, a line 100 feet westerly
 of Marcus Garvey Boulevard, Van Buren
 Street, Marcus Garvey Boulevard,
 Lexington Avenue, a line 150 feet easterly
 of Tompkins Avenue, Greene Avenue, and
 a line 100 feet easterly of Tompkins
 Avenue; and
 - c. Kosciuszko Street, Lewis Avenue- Dr.
 Sandy F. Ray Boulevard, Lafayette
 Avenue, a line 100 feet westerly of
 Stuyvesant Avenue, Greene Avenue,
 Lewis Avenue- Dr. Sandy F. Ray
 Boulevard, Lexington Avenue, and a line
 100 feet easterly of Marcus Garvey
 Boulevard; and
- 10. changing from an R6 District to an R6B District property bounded by:
 - a line 100 feet southerly of Myrtle Avenue, Kent Avenue, Willoughby Avenue, and Classon Avenue;
 - b. a line 100 feet southerly of Myrtle
 Avenue, a line midway between Skillman
 Street and Bedford Avenue, Willoughby
 Avenue, a line midway between Skillman
 Street and Bedford Avenue, a line 320
 feet southerly of Willoughby Avenue,
 Bedford Avenue, a line 100 feet northerly
 of De Kalb Avenue, Franklin Avenue,
 Willoughby Avenue, a line 100 feet
 easterly of Kent Avenue, a line 210 feet
 southerly of Myrtle Avenue, and a line
 100 feet westerly of Franklin Avenue;
 - c. a line 100 feet southerly of De Kalb
 Avenue, a line midway between Skillman
 Street and Bedford Avenue, Lafayette
 Street, a line 100 feet westerly of Bedford
 Avenue, Quincy Street, a line 100 feet
 easterly of Franklin Avenue, Lafayette
 Avenue, and Franklin Avenue;
 - d. Willoughby Avenue, Walworth Street, a line 108 feet northerly of De Kalb Avenue, a line midway between Walworth Street and Spencer Street, a line 133

- feet northerly of De Kalb Avenue, Spencer Street, a line 100 feet northerly of De Kalb Avenue, and a line midway between Bedford Avenue and Spencer Street;
- e. Kosciuszko Street, a line 100 feet westerly of Nostrand Avenue, Clifton Place, Nostrand Avenue, a line midway between Greene Avenue and Lexington Avenue, a line 100 feet westerly of Nostrand Avenue, Quincy Street, Bedford Avenue, a line midway between Quincy Street and Lexington Avenue, and a line 100 feet easterly of Bedford Avenue;
- a line midway between Myrtle Avenue f. and Vernon Avenue, a line 100 feet westerly of Marcy Avenue- Rev. Dr. Gardner C. Taylor Boulevard, Hart Street, Marcy Avenue-Rev. Dr. Gardner C. Taylor Boulevard, Pulaski Street, a line 100 feet westerly of Marcy Avenue-Rev. Dr. Gardner C. Taylor Boulevard, a line midway between De Kalb Avenue and Pulaski Street, a line 100 feet easterly of Nostrand Avenue, a line midway between Pulaski Street and Hart Street, Nostrand Avenue, a line midway between Willoughby Avenue and Hart Street, and a line 100 feet easterly of Nostrand Avenue;
- g. Lafayette Avenue, Marcy Avenue- Rev.
 Dr. Gardner C. Taylor Boulevard, Greene
 Avenue, Tompkins Avenue, Lexington
 Avenue, a line 100 feet westerly of
 Tompkins Avenue, Quincy Street, and a
 line 100 feet easterly of Nostrand Avenue;
- h. a line midway between Flushing Avenue and Hopkins Street, a line 100 feet westerly of Throop Avenue, a line midway between Park Avenue and Ellery Street, Tompkins Avenue, Park Avenue, a line 100 feet easterly of Marcy Avenue-Rev. Dr. Gardner C. Taylor Boulevard, Ellery Street, and Tompkins Avenue;
- a line midway between Myrtle Avenue and Vernon Avenue, a line 100 feet westerly of Tompkins Avenue, Vernon Avenue, and a line 100 feet easterly of Marcy Avenue- Rev. Dr. Gardner C. Taylor Boulevard;
- j. Willoughby Avenue, a line 100 feet westerly of Tompkins Avenue, a line midway between Pulaski Street and De Kalb Avenue, and a line 100 feet easterly of Marcy Avenue- Rev. Dr. Gardner C. Taylor Boulevard;
- k. a line midway between De Kalb Avenue and Kosciuszko Street, a line 100 feet westerly of Tompkins Avenue, Lafayette Avenue, Marcy Avenue- Rev. Dr. Gardner C. Taylor Boulevard, a line midway between Lafayette Avenue and Kosciuszko Street, and a line 100 feet easterly of Marcy Avenue- Rev. Dr. Gardner C. Taylor Boulevard;
- l. a line midway between Myrtle Avenue and Vernon Avenue, a line 100 feet westerly of Throop Avenue, a line midway between Pulaski Street and De Kalb Avenue, and a line 100 feet easterly of Tompkins Avenue;
- m. a line midway between De Kalb Avenue and Kosciuszko Street, a line 100 feet westerly of Marcus Garvey Boulevard, Kosciuszko Street, a line 230 feet easterly of Throop Avenue, Lafayette Avenue, and a line 100 feet easterly of Tompkins Avenue;
- n. Lexington Avenue, a line 100 feet
 westerly of Marcus Garvey Boulevard, a
 line midway between Quincy Street and
 Lexington Avenue, Marcus Garvey
 Boulevard, Quincy Street, and a line 150
 feet easterly of Tomkins Avenue;
- o. a line midway between Myrtle Avenue and Vernon Avenue, a line 100 feet westerly of Marcus Garvey Boulevard, Hart Street, a line 250 feet westerly of Marcus Garvey Boulevard, Pulaski Street, and a line 100 feet easterly of Throop Avenue;
- p. a line midway between Myrtle Avenue and Vernon Avenue, a line 110 feet westerly of Stuyvesant Avenue, Vernon Avenue, Stuyvesant Avenue, Hart Street, Lewis Avenue- Dr. Sandy F. Ray Boulevard, Pulaski Street, a line 100 feet easterly of Marcus Garvey Boulevard, Willoughby Avenue, a line 100 feet westerly of Lewis Avenue- Dr. Sandy F. Ray Boulevard, Vernon Avenue, and a line 200 feet westerly of Lewis Avenue- Dr. Sandy F. Ray Boulevard;
- q. Kosciuszko Street, a line 200 feet westerly of Stuyvesant Avenue, a line midway

- between Kosciuszko Street and Lafayette Avenue, a line 100 feet westerly of Stuyvesant Avenue, Lafayette Avenue, and Lewis Avenue- Dr. Sandy F. Ray Boulevard:
- r. Greene Avenue, a line 100 feet westerly of Stuyvesant Avenue, Lexington Avenue, a line 225 feet westerly of Stuyvesant Avenue, Quincy Street, a line 100 feet easterly of Marcus Garvey Boulevard, Lexington Avenue, and Lewis Avenue-Dr. Sandy F. Ray Boulevard;
- s. Hart Street, a line 30 feet southwesterly of Broadway, a line 170 feet westerly of Malcolm X. Boulevard and its northerly prolongation, Pulaski Street, a line 100 feet westerly of Malcolm X. Boulevard, Lafayette Avenue, and a line 100 feet easterly of Stuyvesant Avenue;
- a line 100 feet northerly of Greene t. Avenue, a line 100 feet westerly of Malcolm X. Boulevard, Lexington Avenue, a line 100 feet easterly of Malcolm X. Boulevard, Lafayette Avenue, Malcolm X. Boulevard, a line 50 feet southerly of De Kalb Avenue, a line 75 feet easterly of Malcolm X. Boulevard, a line midway between De Kalb Avenue and Kosciuszko Street, a line 315 feet easterly of Malcolm X. Boulevard, Kosciuszko Street, a line 30 feet southwesterly of Broadway, a line 175 feet westerly of Patchen Avenue and its northerly prolongation, Lafayette Avenue, Patchen Avenue, a line midway between Greene Avenue and Lexington Avenue, a line 100 feet westerly of Patchen Avenue, Quincy Street, Stuyvesant Avenue, Lexington Avenue, and a line 100 feet easterly of Stuyvesant Avenue; and
- Lexington Avenue, a line 200 feet easterly
 of Patchen Avenue, a line midway between
 Quincy Street and Lexington Avenue, a
 line 150 feet westerly of Ralph Avenue,
 Quincy Street, and Patchen Avenue;
- 11. changing from a C4-3 District to an R6B District property bounded by a line midway between Lexington Avenue and Quincy Street, a line 100 feet westerly of Ralph Avenue, Quincy Street, and a line 150 feet westerly of Ralph Avenue;
- 12. changing from a C8-2 District to an R6B District property bounded by Lexington Avenue, a line 250 feet easterly of Patchen Avenue, a line midway between Lexington Avenue and Quincy Street, and a line 200 feet easterly of Patchen Avenue;
- 13. changing from an R6 District to an R7A District property bounded by:
 - a line 100 feet northerly of Myrtle Avenue, Bedford Avenue, Willoughby Avenue, a line midway between Bedford Avenue and Spencer Street, a line 100 feet northerly of De Kalb Avenue, a line 50 feet easterly of Spencer Street, De Kalb Avenue, Nostrand Avenue, Kosciuszko Street, a line 100 feet easterly of Bedford Avenue, a line midway between Lexington Avenue and Quincy Street, Bedford Avenue, Quincy Street, a line 100 feet westerly of Bedford Avenue, Lafayette Avenue, a line midway between Skillman Street and Bedford Avenue, a line 100 feet southerly of De Kalb Avenue, Franklin Avenue, De Kalb Avenue, Classon Avenue, Willoughby Avenue, Kent Avenue, a line 100 feet northerly of De Kalb Avenue, Bedford Avenue, a line 320 feet southerly of Willoughby Avenue, a line midway between Bedford Avenue and Skillman Street, Willoughby Avenue, a line midway between Bedford Avenue and Skillman Street, a line 100 feet southerly of Myrtle Avenue, a line 100 feet westerly of Franklin Avenue, a line 210 feet southerly of Myrtle Avenue, a line 100 feet easterly of Kent Avenue, Willoughby Avenue, Kent Avenue, a line 100 feet southerly of Myrtle Avenue, and Classon Avenue: and:
 - b. a line midway between Myrtle Avenue and Vernon Avenue, a line 100 feet easterly of Marcy Avenue-Rev. Dr. Gardner C. Taylor Boulevard, a line midway between Lafayette Avenue and Kosciuszko Street, Marcy Avenue-Rev. Dr. Gardner C. Taylor Boulevard, De Kalb Avenue, a line 100 feet westerly of Marcy Avenue-Rev. Dr. Gardner C. Taylor Boulevard, Pulaski Street, Marcy Avenue-Rev. Dr. Gardner C. Taylor Boulevard, Hart Street, and a line 100 feet westerly of Marcy Avenue-Rev. Dr. Gardner C. Taylor Boulevard, Taylor Boulevard;
- 14. changing from an R6 District to an R7D District property bounded by:
 - a. Stockton Street, a line 100 feet easterly of Marcy Avenue- Rev. Dr. Gardner C.
 Taylor Boulevard, a line midway between

- Stockton Street and Myrtle Avenue, a line 100 feet westerly of Tompkins Avenue, Stockton Street, Tompkins Avenue, Myrtle Avenue, Marcus Garvey Boulevard, a line midway between Myrtle Avenue and Vernon Avenue, Nostrand Avenue, Myrtle Avenue, and Marcy Avenue-Rev. Dr. Gardner C. Taylor Boulevard; and
- b. Myrtle Avenue, Lewis Avenue- Dr. Sandy
 F. Ray Boulevard, a line midway between
 Myrtle Avenue and Vernon Avenue, and a
 line 200 feet westerly of Lewis Avenue Dr. Sandy F. Ray Boulevard;
- 15. changing from an R6 District to a C4-4L District property bounded by:
 - a. Ellery Street, Broadway, Park Avenue, and Marcus Garvey Boulevard; and
 - b. Broadway, Van Buren Street, Patchen Avenue, Lafayette Avenue, a line 175 feet westerly of Patchen Avenue and its northerly prolongation, a line 30 feet southwesterly of Broadway, Kosciuszko Street, a line 315 feet easterly of Malcolm X. Boulevard, a line midway between De Kalb Avenue and Kosciuszko Street, a line 200 feet easterly of Malcolm X. Boulevard, De Kalb Avenue, Malcolm X. Boulevard, Pulaski Street, a line 170 feet westerly of Malcolm X. Boulevard and its northerly prolongation, a line 30 feet southwesterly of Broadway, Hart Street, a line 250 feet easterly of Stuyvesant Avenue, Willoughby Avenue, Stuyvesant Avenue, Vernon Avenue, a line 110 feet westerly of Stuyvesant Avenue, a line midway between Vernon Avenue and Myrtle Avenue, a line 100 feet southwesterly of Broadway, a line midway between Myrtle Avenue and Stockton Street, and Lewis Avenue- Dr. Sandy F. Ray Boulevard;
- 16. changing from a C4-3 District to a C4-4L District property bounded by:
 - a. Broadway, Ellery Street, and Marcus Garvey Boulevard; and
 - b. Broadway, Howard Avenue, Monroe
 Street, a line 150 feet easterly of Ralph
 Avenue, Gates Avenue, a line 100 feet
 easterly of Ralph Avenue, Quincy Street,
 a line 100 feet westerly of Ralph Avenue,
 a line midway between Quincy Street and
 Lexington Avenue, a line 150 feet
 westerly of Ralph Avenue, Lexington
 Avenue, a line 150 feet southwesterly of
 Broadway, and Greene Avenue;
- 17. changing from a C8-2 District to a C4-4L District property bounded by:
 - a. a line midway between Stockton Street and Myrtle Avenue, a line 100 feet southwesterly of Broadway, a line midway between Vernon Avenue and Myrtle Avenue, and Lewis Avenue- Dr. Sandy F. Ray Boulevard;
 - b. Van Buren Street, Broadway, Greene
 Avenue, a line feet 150 feet southwesterly
 of Broadway, a line midway between
 Greene Avenue and Lexington Avenue, a
 line 350 feet easterly of Patchen Avenue,
 Greene Avenue, a line 100 feet easterly of
 Patchen Avenue, a line midway between
 Van Buren Street and Greene Avenue,
 and a line 200 feet easterly of Patchen
 Avenue; and
 - c. a line 150 feet southwesterly of
 Broadway, Lexington Avenue, a line 150
 feet westerly of Ralph Avenue, a line
 midway between Lexington Avenue and
 Quincy Street, and a line 280 feet
 westerly of Ralph Avenue and its
 northerly prolongation;
- 18. establishing within an existing R6 District a C2-4 District bounded by:
 - a line 100 feet northerly of Myrtle
 Avenue, Throop Avenue, Myrtle Avenue,
 and Tompkins Avenue;
 - b. Park Avenue, Broadway, Lewis Avenue-Dr. Sandy F. Ray Boulevard, the westerly centerline prolongation of Stockton Street, a line 100 feet westerly of Lewis Avenue- Dr. Sandy F. Ray Boulevard, and a line 100 feet southwesterly of Broadway;
 - Vernon Avenue, a line 100 feet easterly of Marcus Garvey Boulevard, Willoughby Avenue, and Marcus Garvey Boulevard;
 - d. Pulaski Street, a line 100 feet easterly of Marcus Garvey Boulevard, De Kalb Avenue, and Marcus Garvey Boulevard; and
 - e. Pulaski Street, a line 100 feet easterly of Lewis Avenue- Dr. Sandy F. Ray Boulevard, De Kalb Avenue, and Lewis Avenue- Dr. Sandy F. Ray Boulevard;

- establishing within a proposed R6A District a C2-4 District bounded by
 - a. Flushing Avenue, Throop Avenue, a line midway between Flushing Avenue and Hopkins Street, and Tompkins Avenue;
 - b. Hopkins Street, Throop Avenue, Park Avenue, and a line 100 feet westerly of Throop Avenue;
 - Vernon Avenue, a line 100 feet easterly of Nostrand Avenue, Willoughby Avenue, and Nostrand Avenue;
 - d. a line midway between Hart Street and Pulaski Street, a line 100 feet easterly of Nostrand Avenue, De Kalb Avenue, a line 200 feet easterly of Nostrand Avenue, Kosciuszko Street, a line 100 feet easterly of Nostrand Avenue, Quincy Street, a line 100 feet westerly of Nostrand Avenue, a line midway between Greene Avenue and Lexington Avenue, Nostrand Avenue, Clifton Place, a line 100 feet westerly of Nostrand Avenue, Kosciuszko Street, and Nostrand Avenue;
 - e. Ellery Street, a line 100 feet easterly of Marcy Avenue- Rev. Dr. Gardner C. Taylor Boulevard, Stockton Street, and Marcy Avenue- Rev. Dr. Gardner C. Taylor Boulevard;
 - f. Park Avenue, Tompkins Avenue, Martin Luther King Jr. Place, and a line 100 feet westerly of Tompkins Avenue;
 - g. a line midway between Myrtle Avenue and Vernon Avenue, a line 100 feet easterly of Tompkins Avenue, Pulaski Street, Tompkins Avenue, De Kalb Avenue, a line 100 feet westerly of Tompkins Avenue, Willoughby Avenue, Tompkins Avenue, Vernon Avenue, and a line 100 feet westerly of Tompkins Avenue;
 - h. a line midway between Myrtle Avenue and Vernon Avenue, a line 100 feet easterly of Throop Avenue, Willoughby Avenue, Throop Avenue, a line midway between Vernon Avenue and Willoughby Avenue, and a line 100 feet westerly of Throop Avenue;
 - Willoughby Avenue, Throop Avenue, a line midway between Willoughby Avenue and Hart Street, and a line 100 feet westerly of Throop Avenue;
 - Vernon Avenue, Marcus Garvey Boulevard, Hart Street, and a line 100 feet westerly of Marcus Garvey Boulevard;
 - k. Pulaski Street, a line 100 feet easterly of Throop Avenue, a line midway between Pulaski Street and De Kalb Avenue, a line 100 feet westerly of Marcus Garvey Boulevard, Pulaski Street, Marcus Garvey Boulevard, De Kalb Avenue, a line 100 feet easterly of Marcus Garvey Boulevard, Quincy Street, Marcus Garvey Boulevard, a line midway between Quincy Street and Lexington Avenue, a line 100 feet westerly of Marcus Garvey Boulevard, Lexington Avenue, Marcus Garvey Boulevard, Van Buren Street, a line 100 feet westerly of Marcus Garvey Boulevard, Lafayette Avenue, Marcus Garvey Boulevard, a line midway between Lafayette Avenue and Kosciuszko Street, a line 100 feet westerly of Marcus Garvey Boulevard, a line midway between De Kalb Avenue and Kosciuszko Street, a line 100 feet easterly of Tompkins Avenue, a line midway between Pulaski Street and De Kalb Avenue, and Throop Avenue;
 - l. Lexington Avenue, a line 100 feet easterly of Tompkins Avenue, Quincy Street, and a line 100 feet westerly of Tompkins Avenue;
 - m. De Kalb Avenue, a line 100 feet easterly of Lewis Avenue- Dr. Sandy F. Ray Boulevard, Kosciuszko Street, and Lewis Avenue- Dr. Sandy F. Ray Boulevard;
 - n. Kosciuszko Street, Stuyvesant Avenue, Lafayette Avenue, and a line 100 feet westerly of Stuyvesant Avenue;
 - o. Van Buren Street, Stuyvesant Avenue, Greene Avenue, and a line 100 feet westerly of Stuyvesant Avenue,
 - p. Pulaski Street, Malcolm X. Boulevard, De Kalb Avenue, a line 200 feet easterly of Malcolm X. Boulevard, a line midway between De Kalb Avenue and Kosciuszko Street, a line 75 feet westerly of Malcolm X. Boulevard, a line 50 feet southerly of De Kalb Avenue, Malcolm X. Boulevard, Lafayette Avenue, and a line 100 feet westerly of Malcolm X. Boulevard,
 - q. Lafayette Avenue, a line 100 feet easterly of Malcolm X. Boulevard, Van Buren Street, and Malcolm X. Boulevard,

- Greene Avenue, Malcolm X. Boulevard, Lexington Avenue, and a line 100 feet westerly of Malcolm X. Boulevard,
- s. a line midway between Greene Avenue and Lexington Avenue, a line 280 feet westerly of Ralph Avenue and its northerly prolongation, a line midway between Lexington Avenue and Quincy Street, a line 250 feet easterly of Patchen Avenue, Lexington Avenue, and a line 100 feet easterly of Patchen Avenue; and
- t. Quincy Street, a line 100 feet easterly of Ralph Avenue, Gates Avenue, and Ralph Avenue:
- 20. establishing within a proposed R6B District a C2-4
 District bounded by a line midway between De Kalb
 Avenue and Kosciuszko Street, a line 100 feet
 easterly of Throop Avenue, Van Buren Street, and a
 line 100 feet westerly of Throop Avenue;
- 21. establishing within a proposed R7A District a C2-4 District bounded by:
 - a. a line 100 feet northerly of Myrtle
 Avenue, Bedford Avenue, a line 100 feet
 southerly of Myrtle Avenue, and Classon
 Avenue;
 - Willoughby Avenue, Bedford Avenue, a line 320 feet southerly of Willoughby Avenue, and a line midway between Skillman Street and Bedford Avenue;
 - c. a line 100 feet northerly of De Kalb
 Avenue, a line 50 feet easterly of Spencer
 Street, De Kalb Avenue, a line 300 feet
 easterly of Spencer Court, a line 100 feet
 southerly of De Kalb Avenue, Bedford
 Avenue, Kosciuszko Street, a line 100 feet
 easterly of Bedford Avenue, a line midway
 between Lexington Avenue and Quincy
 Street, Bedford Avenue, Quincy Street, a
 line 100 feet westerly of Bedford Avenue,
 Lafayette Avenue, a line midway between
 Bedford Avenue and Skillman Street, a
 line 100 feet southerly of De Kalb Avenue,
 Franklin Avenue, De Kalb Avenue, and
 Classon Avenue;
 - d. a line midway between Myrtle Avenue and Vernon Avenue, a line 100 feet easterly of Marcy Avenue- Rev. Dr. Gardner C. Taylor Boulevard, Pulaski Street, Marcy Avenue- Rev. Dr. Gardner C. Taylor Boulevard, Hart Street, and a line 100 feet westerly of Marcy Avenue- Rev. Dr. Gardner C. Taylor Boulevard; and
 - e. De Kalb Avenue, a line 100 feet easterly of Marcy Avenue- Rev. Dr. Gardner C. Taylor Boulevard, a line midway between Kosciuszko Street and Lafayette Avenue, and Marcy Avenue- Rev. Dr. Gardner C. Taylor Boulevard;
- 22. establishing within a proposed R7D District a C2-4 District bounded by:
 - a. Stockton Street, a line 100 feet easterly of Marcy Avenue- Rev. Dr. Gardner C. Taylor Boulevard, a line midway between Stockton Street and Myrtle Avenue, a line 100 feet westerly of Tompkins Avenue, Stockton Street, Tompkins Avenue, Myrtle Avenue, Marcus Garvey Boulevard, a line midway between Myrtle Avenue and Vernon Avenue, Nostrand Avenue, Myrtle Avenue, and Marcy Avenue- Rev. Dr. Gardner C. Taylor Boulevard; and
 - b. Myrtle Avenue, Lewis Avenue- Dr. Sandy F. Ray Boulevard, a line midway between Myrtle Avenue and Vernon Avenue; and a line 200 feet westerly of Lewis Avenue- Dr. Sandy F. Ray Boulevard;
- 23. establishing a Special Enhanced Commercial District (EC-4) bounded by Broadway, Howard Avenue, a line 30 feet southwesterly of Broadway, and Marcus Garvey Boulevard;

as shown on a diagram (for illustrative purposes only) dated May 7, 2012, and subject to the conditions of CEQR Declaration E-285.

No. 8

CD 3 N 120295 ZRK

IN THE MATTER OF an application submitted by the Department of City Planning, pursuant to Section 201 of the New York City Charter, for an amendment of the Zoning Resolution of the City of New York, relating to Article I, Chapters I and II, Article II, Chapter III, Article III, Chapters III, IV, V, and VI, Article VI, Chapter II, and Article XIII, Chapter II.

Matter in <u>underline</u> is new, to be added; Matter in strikeout is old, to be deleted; Matter within # # is defined in Section 12-10; * * indicate where unchanged text appears in the Zoning Resolution

* * * Article I General Provisions

Chapter 1

Title, Establishment of Controls and Interpretation of Regulations

kegulations

11-122

Districts established

In order to carry out the purposes and provisions of this Resolution, the following districts are hereby established:

Commercial Districts

 $\begin{array}{lll} \text{C4-4} & \text{General Commercial District} \\ \text{C4-4A} & \text{General Commercial District} \\ \text{C4-4D} & \text{General Commercial District} \\ \text{C4-4L} & \text{General Commercial District} \\ \text{C4-5} & \text{General Commercial District} \\ \end{array}$

Special Purpose Districts

Establishment of the Special Downtown Jamaica District In order to carry out the special purposes of this Resolution as set forth in Article XI, Chapter 5, the #Special Downtown Jamaica District# is hereby established.

Establishment of the Special Enhanced Commercial District

In order to carry out the special purposes of this Resolution as set forth in Article XIII, Chapter 2, the #Special Enhanced Commercial District# is hereby established.

Establishment of the Special Forest Hills District

In order to carry out the special purposes of this Resolution as set forth in Article VIII, Chapter 6, the #Special Forest Hills District# is hereby established.

Establishment of the Special Fourth Avenue Enhanced Commercial District

In order to carry out the special purposes of this Resolution as set forth in Article XIII, Chapter 2, the #Special Fourth Avenue Enhanced Commercial District# is hereby established.

* * * * 12-10 Definitions

* * *
Special Enhanced Commercial District

The "Special Enhanced Commercial District" is a Special Purpose District designated by the letters "EC" in which special regulations set forth in Article XIII, Chapter 2 apply.

* * *

Special Fourth Avenue Enhanced Commercial District

The "Special Fourth Avenue Enhanced Commercial District" is a Special Purpose District designated by the letters "EC" in which special regulations set forth in Article XIII, Chapter 2 apply.

* * * * * Chapter 4

Sidewalk Cafe Regulations

14-44

Special Zoning Districts Where Certain Sidewalk Cafes are Permitted

* $\underline{Brooklyn}$ #Enclosed#Unenclosed Sidewalk Cafe# Sidewalk Cafe# iol District Yes No Bay Ridge District No Coney Island District No Yes Coney Island Mixed Use District Yes Yes Downtown Brooklyn District Yes Enhanced Commercial District Yes 1 (Fourth Avenue) **Enhanced Commercial District** X (Broadway, Bedford-Stuyvesant) $\underline{\text{Yes}}$

ARTICLE II

RESIDENCE DISTRICT REGULATIONS

Chapter 3

Bulk Regulations for Residential Buildings in Residence Districts

23-144

In designated areas where the Inclusionary Housing Program is applicable

In #Inclusionary Housing designated areas#, as listed in the table in this Section, the maximum permitted #floor area

table in this Section, the maximum permitted #floor area ratios# shall be as set forth in Section 23-952 (Floor area compensation in Inclusionary Housing designated areas). The locations of such areas are specified in APPENDIX F (Inclusionary Housing Designated Areas) of this Resolution.

Community District	Zoning District
·	<u> </u>
Community District 1, Bronx	R6A R7-2 R7A R7X R8A
Community District 4, Bronx	R8A R9D
Community District 7, Bronx	R7D
Community District 1, Brooklyn	R6 R6A R6B R7A R7-3

Community District 2, Brooklyn	R7A R8A R9A
Community District 3, Brooklyn	<u>R7A</u> R7D
Community District 6, Brooklyn	R7-2
Community District 7, Brooklyn	R7A R8A
Community District 14, Brooklyn	R7A
Community District 3, Manhattan	R7A R8A R9A
Community District 6, Manhattan	R10
Community District 7, Manhattan	R9A R10
Community District 1, Queens	R7A
Community District 2, Queens	R7X
at at at	

ARTICLE III

COMMERCIAL DISTRICT REGULATIONS

Chapter 3

Bulk Regulations for Commercial or Community Facility Buildings in Commercial Districts

33-122

Commercial buildings in all other Commercial

C1-6 C1-7 C1-8 C1-9 C2-6 C2-7 C2-8 C3 C4 C5 C6 C7 C8

In the districts indicated, the maximum #floor area ratio# for a #zoning lot# containing only #commercial uses# shall not exceed the #floor area ratio# set forth in the following table:

Districts	Maximum #Floor Area Ratio
C3	0.50
C4-1 C8-1	1.00
C1-6 C1-7 C1-8 C1-9 C2-6 C2- C2-8 C7 C8-2 C8-3	7 2.00
C4-2A C4-3A	3.00
C4-2 C4-2F C4-3 C4-4 C4-4D C C4-6	C4-5 3.40
C4-4A <u>C4-4L</u> C4-5A C4-5X C5	-1 4.00
C4-5D	4.20
C8-4	5.00
C6-1 C6-2 C6-3	6.00
C6-3D	9.00
C4-7 C5-2 C5-4 C6-4 C6-5 C6-	8 10.00
C5-3 C5-5 C6-6 C6-7 C6-9	15.00

Community facility buildings or buildings used for both community facility and commercial uses in all other Commercial Districts

C1-6 C1-7 C1-8 C1-9 C2-6 C2-7 C2-8 C3 C4 C5 C6 C8

In the districts indicated, the maximum #floor area ratio# for a #zoning lot# containing #community facility uses#, or for a #zoning lot# containing both #commercial# and #community facility uses#, shall not exceed the #floor area ratio# set forth in the following table:

Districts	Maximum #Floor Area Ratio#
C3	1.00
C4-1	2.00
C8-1	2.40
C4-2A C4-3A	3.00
C1-6A C2-6A C4-4A <u>C4-4L</u> C4	-5A 4.00
C4-5D	4.20
C4-2 C4-3 C8-2	4.80
C4-5X C6-1A	5.00 6.00
C1-6 C1-7 C2-6 C4-2F C4-4 C4 C4-5 C6-1 C6-2 C8-3 C8-4	4-4D 6.50
C1-8A C2-7A C6-3A	7.50
C1-8X C2-7X C6-3D C6-3X	9.00
C1-8 C1-9 C2-7 C2-8 C4-6 C4- C5-1 C5-2 C5-4 C6-3 C6-4 C6- C6-8	-
C5-3 C5-5 C6-6 C6-7 C6-9	15.00

33-432

In other Commercial Districts

C1-6A C1-7A C1-8A C1-8X C1-9A C2-6A C2-7A C2-7X C2-8A C4-2A C4-3A C4-4A C4-4D C4-4L C4-5A C4-5D C4-5X C4-6A C4-7A C5-1A C5-2A C6-2A C6-3A C6-3D C6-3X C6-4A C6-4X

In the districts indicated, the height and setback regulations of Sections 33-43 through 33-457, inclusive, shall not apply. In lieu thereof, the provisions of Section 35-24 (Special Street Wall Location and Height and Setback Regulations in Certain Districts) shall apply.

33-493

Special provisions along certain district boundaries

C1-6A C1-7A C1-8A C1-9A C2-6A C2-7A C2-7X C2-8A C4-2A C4-3A C4-4A ${\rm C4\text{-}4D} \; \underline{{\rm C4\text{-}4L}} \; {\rm C4\text{-}5A} \; {\rm C4\text{-}5D} \; {\rm C4\text{-}5X} \; {\rm C4\text{-}6A} \; {\rm C4\text{-}7A} \; {\rm C5\text{-}1A} \; {\rm C5\text{-}2A}$ C6-2A C6-3A C6-3D C6-3X C6-4A C6-4X

In the districts indicated, and in C1 and C2 Districts mapped within R6A, R7A, R7B, R7D, R7X, R8A, R8B, R8X, R9A, R9D, R9X, R10A or R10X Districts, the #development# or #enlargement# of a #building#, or portions thereof, within 25 feet of an R1, R2, R3, R4, R5 or R6B District shall comply with the requirements for R6B Districts in Section 23-633 (Street wall location and height and setback regulations in certain districts).

Chapter 4

Bulk Regulations for Residential Buildings in Commercial Districts

APPLICABILITY AND DEFINITIONS

Applicability of this Chapter

The #bulk# regulations of this Chapter apply to any #zoning lot# containing only #residential buildings# in any #Commercial District# in which such #buildings# are permitted. Where a #residential building# and one or more #buildings# containing non-#residential uses# are on a single #zoning lot#, the #bulk# regulations of Article III, Chapter 5, shall apply. In addition, the #bulk# regulations of this Chapter or of specified Sections thereof also apply in other provisions of this Resolution where they are incorporated by cross reference.

However, in C3A Districts, the #bulk# regulations of this Chapter shall not apply to any #residential building#. In lieu thereof, the #bulk# regulations for R3A Districts of in Article II, Chapter 3 (Bulk Regulations for Residential Buildings in Residence Districts), shall apply to #residential buildings#.

 $\underline{\text{In C4-4L Districts, the \#bulk\# regulations of this Chapter}}$ shall not apply to any #residential building#. In lieu thereof, the #bulk# regulations for C4-4L Districts in Article III, Chapter 5 (Bulk Regulations for Mixed Buildings in Commercial Districts), shall apply to #residential buildings#.

Existing #buildings or other structures# that do not comply with one or more of the applicable #bulk# regulations are #non-complying buildings or other structures# and are subject to the regulations set forth in Article V, Chapter 4.

Special regulations applying only in Special Purpose Districts $\,$ are set forth in Articles VIII, IX, X, XI, XII and XIII.

All C6-1A Districts shall comply with the regulations of C6-1 Districts except as set forth in Section 34-112.

In Manhattan Community Districts 1, 2, 3, 4, 5 and 6, Brooklyn Community Districts 1, 2, 6 and 8, and Queens Community Districts 1 and 2, the #conversion# of non-#residential floor area# to #residences# in #buildings# erected prior to December 15, 1961, or January 1, 1977, as applicable, shall be subject to the provisions of Article 1, Chapter 5 (Residential Conversions within Existing Buildings), unless such #conversions# meet the requirements for new #residential development# of Article II (Residence District Regulations).

Special regulations applying in the #waterfront area# are set forth in Article VI, Chapter 2.

Quality Housing Program

In C1 and C2 Districts mapped within #Residence Districts# with a letter suffix, and in C1-6A, C1-7A, C1-8A, C1-8X, C1-9A, C2-6A, C2-7A, C2-7X, C2-8A, C4-2A, C4-3A, C4-4A, C4-4D, <u>C4-4L</u>, C4-5A, C4-5D, C4-5X, C4-6A, C4-7A, C5-1A, C5-2A, C6-2A, C6-3A, C6-3D, C6-3X, C6-4A or C6-4X Districts, #residential buildings# shall comply with all of the requirements of Article II, Chapter 8 (Quality Housing Program).

Chapter 5

Bulk Regulations for Mixed Buildings in Commercial **Districts**

35-011

Quality Housing Program

In C1 and C2 Districts mapped within R6 through R10 Districts with a letter suffix, and in C1-6A, C1-7A, C1-8A, C1-8X, C1-9A, C2-6A, C2-7A, C2-7X, C2-8A, C4-2A, C4-3A, C4-4A, C4-4D, <u>C4-4L</u>, C4-5A, C4-5D, C4-5X, C4-6A, C4-7A, C5-1A, C5-2A, C6-2A, C6-3A, C6-3D, C6-3X, C6-4A or C6-4X Districts, any #residential# portion of a #building# shall comply with all of the regulations of Article II, Chapter 8 (Quality Housing Program), and the entire #building# shall comply with the provisions of Sections 28-33 (Planting Areas) and 28-50(PARKING FOR QUALITY HOUSING). In C1 and C2 Districts mapped within R5D Districts, only those regulations of Article II, Chapter 8, as set forth in Section 28-01 (Applicability of this Chapter), shall apply.

35-23

Residential Bulk Regulations in Other C1 or C2 Districts or in C3, C4, C5 or C6 Districts

C1-6A C1-7A C1-8A C1-8X C1-9A C2-6A C2-7A C2-7X C2-8A C4-2A C4-3A ${\rm C4\text{-}4A}\;{\rm C4\text{-}4D}\;\underline{{\rm C4\text{-}4L}}\;{\rm C4\text{-}5A}\;{\rm C4\text{-}5D}\;{\rm C4\text{-}5X}\;{\rm C4\text{-}6A}\;{\rm C4\text{-}7A}\;{\rm C5\text{-}1A}$ C5-2A C6-2A C6-3A C6-3D C6-3X C6-4A C6-4X

In the districts indicated, the #bulk# regulations for #residential# portions of #buildings# are the #bulk# regulations for the #Residence Districts# set forth in the following table. However, the height and setback regulations of Sections 23-60 through 23-65, inclusive, shall not apply. In lieu thereof, Section 35-24 shall apply.

Applicable #Residence District# District R6A C4-2A C4-3A $C1\text{-}6A\ C2\text{-}6A\ C4\text{-}4A\ \underline{C4\text{-}4L}\ C4\text{-}5A$ R7A R7DC4-5DC4-5X R7X R8A C1-7A C4-4D C6-2A C1-8A C2-7A C6-3A R9A R9D C6-3D C1-8X C2-7X C6-3X R9X R₁₀A C1-9A C2-8A C4-6A C4-7A C5-1A C5-2A C6-4A R10XC6-4X

35-24

Special Street Wall Location and Height and Setback **Regulations in Certain Districts**

C1-6A C1-7A C1-8A C1-8X C1-9A C2-6A C2-7A C2-7X C2-8A C4-2A C4-3A C4-4A C4-4D <u>C4-4L</u> C4-5A C4-5D C4-5X C4-6A C4-7A C5-1A C5-2A C6-2A C6-3A C6-3D C6-3X C6-4A C6-4X

In the districts indicated, and in other $\operatorname{C1}$ or $\operatorname{C2}$ Districts when mapped within R6A, R6B, R7A, R7B, R7D, R7X, R8A, R8B, R8X, R9A, R9D, R9X, R10A or R10X Districts, for all #buildings or other structures#, and for #Quality Housing buildings# in other #Commercial Districts#, #street wall# location and height and setback regulations are set forth in this Section. The height of all #buildings or other structures# shall be measured from the #base plane#.

Permitted obstructions

C1-6A C1-7A C1-8A C1-8X C1-9A C2-6A C2-7A C2-7X C2-8A C4-2A C4-3A C4-4A C4-4D $\underline{C4-4L}$ C4-5A C4-5D C4-5XC4-6A C4-7A C5-1A C5-2A ${\rm C6\text{-}2A~C6\text{-}3A~C6\text{-}3D~C6\text{-}3X~C6\text{-}4A~C6\text{-}4X}$

In the districts indicated, and in other C1 or C2 Districts when mapped within R6A, R6B, R7A, R7B, R7D, R7X, R8A, R8B, R8X, R9A, R9D, R9X, R10A or R10X Districts, and for #Quality Housing buildings# in other #Commercial Districts#, the provisions of Section 33-42 shall apply to any #building or other structure#. In addition, a dormer may be allowed as a permitted obstruction pursuant to paragraph (c) of Section 23-621 (Permitted obstructions in certain districts), and an elevator shaft and associated vestibule may be allowed as a permitted obstruction, pursuant to paragraph (f) of Section 23-62.

(b) #Street wall# location

C1-6A C2-6A C4-2A C4-3A C4-4A C4-5A C4-5X

(1) In the districts indicated, and in C1 or C2 Districts when mapped within R6A, R6B, R7A, R7B or R7X Districts, and for #Quality Housing buildings# in other #Commercial Districts# with a residential equivalent of an R6 or R7 District, at least 70 percent of the #aggregate width of street walls# shall be located within eight feet of the #street line# and shall extend to at least the minimum base height specified in Table A of this Section for #buildings# in contextual districts, or Table B for #buildings# in non-contextual districts, or the height of the #building#, whichever is less. The remaining 30 percent of the #aggregate width of street walls# may be located beyond eight feet of the #street line#.

> Existing #buildings# may be horizontally #enlarged# without regard to #street wall# location provisions, provided the amount of new #floor area# does not exceed 50 percent of the amount of #floor area# existing on June 29, 1994, and the #enlarged# portion of the #building# does not exceed one #story# or 15 feet in height, whichever is less.

For #zoning lots# bounded by more than one #street line#, these #street wall# location provisions shall be mandatory along only one #street line#.

Where only one #street line# is coincident with the boundary of a #Commercial District# mapped along an entire #block# front, the #street wall# location provisions shall apply along such coincident #street line#. For all other #zoning lots#, the #street wall# location provisions shall apply along at least one #street line#.

C1-7A C1-8A C1-8X C1-9A C2-7A C2-7X C2-8A C4-4D C4-5D

- (2) In the districts indicated, and in C1 or C2
 Districts when mapped within R7D, R8A,
 R8B, R8X, R9A, R9D, R9X, R10A or R10X
 Districts, and for #Quality Housing
 buildings# in other C1 or C2 Districts
 with a residential equivalent of an R8, R9
 or R10 District, the following #street
 wall# location provisions shall apply
 along #wide streets# and along #narrow
 streets# within 50 feet of their
 intersection with a #wide street#:
 - The #street wall# shall be located on the #street line# and extend along the entire #street# frontage of the #zoning lot# up to at least the minimum base height specified in Table A of this Section for #buildings# in contextual districts, or Table B for #buildings# in non-contextual districts, or the height of the #building#, whichever is less. To allow articulation of #street walls# at the intersection of two #street lines#, the #street wall# may be located anywhere within an area bounded by the two #street lines# and a line connecting such #street lines# at points 15 feet from their intersection.

In C1 or C2 Districts when mapped within R9D Districts, to allow articulation of #street walls# at the intersection of two #street lines#, up to 50 percent of the area bounded by the two #street lines# and lines parallel to and 50 feet from such #street lines# may be unoccupied by a #building#. However, where one such #street line# fronts an elevated rail line, a minimum of 25 percent and a maximum of 50 percent of the area bounded by the two #street lines# and lines parallel to and 50 feet from such #street lines# shall be unoccupied by a #building#.

(ii) Recesses, not to exceed three feet in depth from the #street line#, shall be permitted on the ground floor where required to provide access to the #building#.

> Above a height of 12 feet above the #base plane#, up to 30percent of the #aggregate width of street walls# may be recessed beyond the #street line#, provided any such recesses deeper than 10 feet along a #wide street#, or 15 feet along a #narrow street#, are located within an #outer court#. Furthermore, no recesses shall be permitted within 30 feet of the intersection of two #street lines# except to articulate the #street walls# as set forth in paragraph (b)(2)(i) of this Section.

(iii) Where a continuous sidewalk widening is provided along the entire #block# frontage of a #street#, the boundary of the sidewalk widening shall be considered to be the #street line# for the purposes of this Section.

No #street wall# location rules shall apply along #narrow streets# beyond 50 feet of their intersection with a #wide street#.

C4-6A C4-7A C5-1A C5-2A C6-2A C6-3A C6-3D C6-3X C6-4A C6-4X

(3) In the districts indicated, and for #Quality Housing buildings# in other C4, C5 or C6 Districts with a residential equivalent of an R8, R9 or R10 District, the #street wall# location requirements shall be as set forth in paragraph (b)(2), inclusive, of this Section, except that a #street wall# with a minimum height of 12 feet shall be required on a #narrow street line# beyond 50 feet of its intersection with a #wide street#, and shall extend along such entire #narrow street# frontage of the #zoning lot#.

In C6-4X Districts, #public plazas# are only permitted to front upon a #narrow street line# beyond 50 feet of its intersection with a #wide street line#. The #street wall# location provisions of this Section shall not apply along any such #street line# occupied by a #public plaza#.

In C6-3D Districts, to allow articulation of #street walls# at the intersection of two #street lines#, up to 50 percent of the area bounded by the two #street lines# and

lines parallel to and 50 feet from such #street lines# may be unoccupied by a #building#.

However, where one such #street line# fronts an elevated rail line, a minimum of 25 percent and a maximum of 50 percent of the area bounded by the two #street lines# and lines parallel to and 50 feet from such #street lines# shall be unoccupied by a #building#. C4-4L

- (4) In C4-4L Districts, the #street wall# location provisions of paragraph, (b)(1), of this Section shall apply along any #street# that does not contain an elevated rail line. For #zoning lots# bounded by a #street# containing an elevated rail line, the following regulations shall apply along the frontage facing the elevated rail line:
 - <u>(i)</u> a sidewalk widening shall be provided along the entire #zoning lot# frontage of such #street# containing an elevated rail line. Such sidewalk widening shall have a depth of five feet, shall be improved to Department of Transportation standards for sidewalks, shall be at the same level as the adjoining public sidewalk, and shall be accessible to the public at all times. A line parallel to and five feet from the #street line# of such #street# containing an elevated rail line, as measured within the #zoning lot#, shall be considered the #street line# for the purpose of applying all regulations of this Section, 35-24, inclusive.
 - (ii) at least 70 percent of the
 #aggregate width of street
 walls# shall be located at the
 #street line# of the #street#
 containing the elevated rail line
 and extend to at least the
 minimum base height, or the
 height of the #building#,
 whichever is less, up to the
 maximum base height.
- (c) Setback regulations

(3)

C1-6A C1-7A C1-8A C1-8X C1-9A C2-6A C2-7A C2-7X C2-8A C4-2A C4-3A C4-4A C4-4D <u>C4-4L</u> C4-5A C4-5D C4-5X C4-6A C4-7A C5-1A C5-2A C6-2A C6-3A C6-3D C6-3X C6-4A C6-4X

In the districts indicated, and in C1 or C2 Districts when mapped within R6A, R6B, R7A, R7B, R7D, R7X, R8A, R8B, R8X, R9A, R9D, R9X, R10A or R10X Districts, for all #buildings#, and for #Quality Housing buildings# in other #Commercial Districts#, setbacks are required for all portions of #buildings or other structures# that exceed the maximum base height specified in the table in this Section. Such setbacks shall be provided in accordance with the following regulations:

- (1) At a height not lower than the minimum base height or higher than the maximum base height specified in Table A of this Section for #buildings# in contextual districts, and Table B for #buildings# in non-contextual districts, a setback with a depth of at least 10 feet shall be provided from any #street wall# fronting on a #wide street#, and a setback with a depth of at least 15 feet shall be provided from any #street wall# fronting on a #narrow street#, except such dimensions may include the depth of any permitted recesses in the #street wall#.
- (2) These setback provisions are optional for any #building# wall that is either located beyond 50 feet of a #street line# or oriented so that lines drawn perpendicular to it in plan would intersect a #street line# at an angle of 65 degrees or less. In the case of an irregular #street line#, the line connecting the most extreme points of intersection shall be deemed to be the #street line#. Furthermore, dormers provided in accordance with the provisions of paragraph (a) of this Section may penetrate a required setback area.
 - In C6-3D Districts, for #buildings or other structures# on #zoning lots# that front upon an elevated rail line, at a height not lower than 15 feet or higher than 25 feet, a setback with a depth of at least 20 feet shall be provided from any #street wall# fronting on such elevated rail line, except that such dimensions may include the depth of any permitted recesses in the #street wall# and the depth of such setback may be reduced by one foot for every foot that the depth of the #zoning lot#, measured perpendicular to the elevated rail line, is less than 110 feet, but in no event shall a setback less than 10 feet in depth be provided above the

minimum base height.

- (i) The setback provisions of paragraph (c) of this Section are optional where a #building# wall is within the area bounded by two intersecting #street lines# and lines parallel to and 70 feet from such #street lines#.
- Where such #building# is (ii) adjacent to a #public park#, such setback may be provided at grade for all portions of #buildings# outside of the area bounded by two intersecting #street lines# and lines parallel to and 70 feet from such #street lines#, provided that any area unoccupied by a #building# shall be improved to Department of Transportation standards for sidewalks, shall be at the same level as the adjoining public sidewalks, and shall be accessible to the public at all
- (4) In C4-4L Districts, for #zoning lots#
 bounded by a #street# containing an
 elevated rail line, the setback provisions
 of this paragraph (c) are modified as
 follows:
 - a setback with a depth of at least 15 feet from the #street line# of the #street# containing the elevated rail line shall be provided at a height not lower than the minimum base height of either 30 feet or three #stories#, whichever is less, and not higher than the maximum base height of either 65 feet or six #stories#, whichever is less; and
 - (ii) dormers shall not be a permitted obstruction within such setback distance.
- (d) Maximum #building# height

<u>(i)</u>

No #building or other structure# shall exceed the maximum #building# height specified in Table A of this Section for contextual districts, or Table B for non-contextual districts, except as provided in this paragraph, (d), inclusive:

C6-3D C6-4X

- <u>(1)</u> In the districts indicated, any #building# or #buildings#, or portions thereof, which in the aggregate occupy not more than 40 percent of the #lot area# of a #zoning lot# (or, for #zoning lots# of less than 20,000square feet, the percentage set forth in the table in Section 33-454) above a height of 85 feet above the #base plane#, is hereinafter referred to as a tower. Dormers permitted within a required setback area pursuant to paragraph (a) of this Section shall not be included in tower #lot coverage#. Such tower or towers may exceed a height limit of 85 feet above the #base plane#, provided:
 - (1)(i) at all levels, such tower is set back from the #street wall# of a base at least 15 feet along a #narrow street#, and at least 10 feet along a #wide street#, except such dimensions may include the depth of any permitted recesses in the #street wall#;
 - (2)(ii) the base of such tower complies with the #street wall# location provisions of paragraph (b) of this Section, and the setback provisions of paragraph (c) of this Section; and
 - (3)(iii) the minimum coverage of such tower above a height of 85 feet above the #base plane# is at least 33 percent of the #lot area# of the #zoning lot#; however, such minimum coverage requirement shall not apply to the highest 40 feet of such tower.

In C6-3D Districts, the highest four #stories#, or as many #stories# as are located entirely above a height of 165 feet, whichever is less, shall have a #lot coverage# of at least 50 percent of the #story# immediately below such #stories#, and a maximum #lot coverage# of 80 percent of the #story# immediately below such #stories#. Such reduced #lot coverage# shall be achieved by one or more setbacks on each face of the tower, where at least one setback on each tower face has a depth of at least four feet, and a width that, individually or in the aggregate, is equal to at least 10 percent of the width of such respective tower face.

For the purposes of this paragraph, each tower shall have four tower faces, with each face being the side of a rectangle within which the outermost walls of the highest #story# not subject to the reduced #lot coverage# provisions have been inscribed. The required setbacks shall be measured from the outermost walls of the #building# facing each tower face. Required setback areas may overlap.

In C6-3D Districts, for towers fronting on elevated rail lines, the outermost walls of each #story# located entirely above a height of 85 feet shall be inscribed within a rectangle. The maximum length of any side of such rectangle that is parallel or $% \left\{ 1,2,...,n\right\}$ within 45 degrees of being parallel to such elevated rail line shall be 125 feet, or 75 percent of the frontage of the #zoning lot# along such elevated rail line, whichever is

<u>C4-4L</u>

<u>(2)</u> In C4-4L Districts, for #zoning lots# bounded by a #street# containing an elevated rail line and within 125 feet of such #street#, the maximum #building# height shall be 100 feet or ten #stories#, whichever is less.

Additional regulations (e)

C1-6A C1-7A C1-8A C1-8X C1-9A C2-6A C2-7A C2-7X C2-8A C4-2A C4-3A C4-4A C4-4D $\underline{\text{C4-4L}}$ C4-5A C4-5D C4-5X C4-6A C4-7A C5-1A C5-2A C6-2A C6-3A C6-3D C6-3X C6-4A C6-4X

In the districts indicated, and in C1 or C2 Districts when mapped within R6A, R6B, R7A, R7B, R7D, R7X, R8A, R8B, R8X, R9A, R9D, R9X, R10A or R10X Districts, and for #Quality Housing buildings# in other #Commercial Districts#, the following additional provisions shall apply:

- (1) Existing #buildings# may be vertically enlarged by up to one #story# or 15 feet without regard to the #street wall# location requirements of paragraph (b) of this Section.
- (2)On #through lots# that extend less than 180 feet in maximum depth from #street# to #street#, the #street wall# location requirements of paragraph (b) shall be mandatory along only one #street# frontage. However, in C4-4L Districts, such #street wall# location regulations shall apply along the frontage of any #street# containing an elevated rail line.
- The #street wall# location and minimum (3)base height provisions of paragraph (b) shall not apply along any #street# frontage of a #zoning lot# occupied by #buildings# whose #street wall# heights or widths will remain unaltered.
- (4) The minimum base height provisions of paragraph (b) shall not apply to #buildings developed# or #enlarged# after February 2, 2011, that do not exceed such minimum base heights, except where such #buildings# are located on #zoning lots# with multiple #buildings#, one or more of which is #developed#, #enlarged# or altered after February 2, 2011, to a height exceeding such minimum base heights.
- The City Planning Commission may, upon (5)application, authorize modifications in the required #street wall# location of a #development# or #enlargement# if the Commission finds that existing #buildings#, or existing open areas serving existing #buildings# to remain on the #zoning lot#, would be adversely affected by the location of the #street walls# of the #development# or #enlargement# in the manner prescribed in this Section.
- For any #zoning lot# located in a Historic (6)District designated by the Landmarks Preservation Commission, the minimum base height and #street wall# location regulations of this Section, or as modified in any applicable Special District, shall be modified as follows:
 - The minimum base height of a #street wall# may vary between the height of the #street wall# of an adjacent #building# before setback, if such height is lower than the minimum base height required, up to the minimum base height requirements of this Section, or as modified in any applicable Special District.
 - The maximum base height of a #street wall# may vary between the height of the #street wall# of an adjacent #building# before setback, if such height is higher than the maximum base height allowed, and the maximum base

height requirements of this Section, provided that such height not exceed 150 feet and provided that such #zoning lot# is located within the area bounded by West 22nd Street, a line 100 feet west of Fifth Avenue, a line midway between West 16th Street and West 17th Street, and a line 100 feet east of Sixth Avenue.

- (iii) The location of the #street wall# of any #building# may vary between the #street wall# location requirements of this Section, or as modified in any applicable Special District, and the location of the #street wall# of an adjacent #building# fronting on the same #street line#.
- (7) In C6-3D Districts, where a #building# on an adjacent #zoning lot# has #dwelling unit# windows located within 30 feet of a #side lot line# of the #development# or #enlargement#, an open area extending along the entire length of such #side lot line# with a minimum width of 15 feet shall be provided. Such open area may be obstructed only by the permitted obstructions set forth in Section 33-23 (Permitted Obstructions in Required Yards or Rear Yard Equivalents).
- (8)For the purposes of applying the #street wall# location regulations of paragraph (b), any #building# wall oriented so that lines perpendicular to it would intersect a #street line# at an angle of 65 degrees or less shall not be considered a #street wall#.

TABLE A HEIGHT AND SETBACK FOR BUILDINGS IN CONTEXTUAL DISTRICTS

District	Minimum Base Height	Maximum Base Height	Maximum Building Height
C1 or C2 mapped in R6B	30	40	50
C1 or C2 mapped in R6A	40	60	70
C4-2A C4-3A			
C1 or C2 mapped in R7B	40	60	75
C1 or C2 mapped in R7A C1-6A C2-6A C4-4A C4-5A	40	65	80
C1 or C2 mapped in R7D C4-5D	60	85	100
<u>C4-4L</u>	<u>40</u>	<u>65</u>	<u>80</u>
C1 or C2 mapped in R7X C4-5X	60	85	125
C1 or C2 mapped in R8B	55	60	75
C1 or C2 mapped in R8A C1-7A C4-4D C6-2A	60	85	120
C1 or C2 mapped in R8X	60	85	150
C1 or C2 mapped in R9A** C1-8A** C2-7A** C6-3A**	60	95	135
C1 or C2 mapped in R9A* C1-8A* C2-7A* C6-3A*	60	102	145
C1 or C2 mapped in R9D C6-3D	60	85****	***
C1 or C2 mapped in R9X** C1-8X** C2-7X** C6-3X**	60	120	160
C1 or C2 mapped in R9X* C1-8X* C2-7X* C6-3X*	105	120	170
C1 or C2 mapped in R10A** C1-9A** C2-8A** C4-6A**			
C4-7A** C5-1A** C5-2A** C6-4A**	60	125	185
C1 or C2 mapped in R10A* C1-9A* C2-8A* C4-6A* C4-7A* C5-1A* C5-2A* C6-4A*	125	150	210
C1 or C2 mapped in R10X C6-4X	60	85	***

- Refers to that portion of a district which is within 100feet of a #wide street#
- Refers to that portion of a district on a #narrow street#, except within a distance of 100 feet from its intersection with a #wide street#
- #Buildings# may exceed a maximum base height of 85 feet in accordance with paragraph (d) of this Section
- For #developments# or #enlargements# that front upon an elevated rail line, the maximum base height shall be 25 feet.

<u>35-32</u>

Modification of Lot Coverage Regulations

In C4-4L Districts, the maximum #residential lot coverage# provisions of Sections 23-145 (For Quality Housing buildings) and 23-147 (For non-profit residences for the elderly) are modified as follows:

For #through lots# with a maximum depth of 180 feet or less, the maximum #residential lot coverage# shall be 80 percent. #Corner lots# shall not be subject to a maximum #residential <u>lot coverage# where such #corner lots# are:</u>

- <u>(a)</u> 5,000 square feet or less in area; or
- <u>(b)</u> 7,500 square feet or less in area and bounded by #street lines# that intersect to form an angle of less than 65 degrees, where one such #street# contains an elevated rail line.

35-50

MODIFICATION OF YARD REGULATIONS

35-53

Modification of Rear Yard Requirements

In the districts indicated, for a #residential# portion of a #mixed building#, the required #residential rear yard# shall be provided at the floor level of the lowest #story# used for #dwelling units# or #rooming units#, where any window of such #dwelling units# or #rooming units# faces onto such #rear vard#.

35-531 Residential rear yard equivalents in certain districts

In C4-4L Districts, for #through lots# that have a maximum depth of 180 feet or less and are bounded by a #street# containing an elevated rail line, no #residential rear yard equivalent# shall be required.

36-20

REQUIRED ACCESSORY OFF-STREET PARKING SPACES FOR COMMERCIAL OR COMMUNITY **FACILITY USES**

36-21

General Provisions

REQUIRED OFF-STREET PARKING SPACES FOR COMMERCIAL OR COMMUNITY FACILITY USES

Type of #Use#

Parking Spaces Required in Relation to Specified Unit of Measurement Districts

FOR COMMERCIAL USES

Food stores with 2,000 or more square feet of #floor area# per establishment. #Uses# in PRC-A in Use Group 6

C1-5 C1-6 C1-7 C1-8 C1-9 C2-5 C2-6 None required -C2-7 C2-8 C4-5 C4-5A C4-5X C4-4A

C4-4L C4-6 C4-7 C5 C6 C8-4 1 per 100 sq. ft. of #floor area# - C1-1 C2-1 C4-1 1 per 200 sq. ft. of #floor area# - C1-2 C2-2 C4-2 C8-1 1 per 300 sq. ft. of #floor area# - C1-3 C2-3 C4-2A C4-3 C7 C8-2

1 per 1,000 sq. ft. of #floor area# - C1-4 C2-4 C4-4 C4-5D C8-3 General retail or service #uses#. Food stores with less than 2,000 square feet of #floor area#. #Uses# in PRC-B in Use Group 6, 8, 9, 10 or 12 or when permitted by special permit;

or #uses# in PRC-B1 in Use Group 6, 7, 8, 9, 10, 11, 13, 14 or 16 None required -C1-5 C1-6 C1-7 C1-8 C1-9 C2-5 C2-6 C2-7 C2-8 C4-4A $\underline{C4-4L}$ C4-5 C4-5AC4-5X C4-6 C4-7 C5 C6 C8-4

1 per 150 sq. ft. of #floor area# $^{\rm 1}\,$ - C1-1 C2-1 C3 C4-1 1 per 300 sq. ft. of #floor area#1 - C1-2 C2-2 C4-2 C8-1 1 per 400 sq. ft. of #floor area#1 - C1-3 C2-3 C4-2A C4-3 C7 C8-2 1 per 1,000 sq. ft. of #floor area# - C1-4 C2-4 C4-4 C4-5D C8-3

Low traffic generating #uses#. #Uses# in PRC-C in Use Group 6, 7, 9, 12, 13, 14 or 16 or when permitted by special

C1-5 C1-6 C1-7 C1-8 C1-9 C2-5 C2-6 None required -C2-7 C2-8 C4-4A $\underline{C4-4L}$ C4-5 C4-5AC4-5X C4-6 C4-7 C5 C6 C8-4

1 per 400 sq. ft. of #floor area# - C1-1 C2-1 C3 C4-1 1 per 600 sq. ft. of #floor area# - C1-2 C2-2 C4-2 C8-1 1 per 800 sq. ft. of #floor area# - C1-3 C2-3 C4-2A C4-3 C7 C8-2

1 per 1,000 sq. ft. of #floor area# - C1-4 C2-4 C4-4 C4-5D C8-3

Court houses

C1-5 C1-6 C1-7 C1-8 C1-9 C2-5 C2-6 None required -C2-7 C2-8 C4-4A <u>C4-4L</u> C4-5 C4-5A C4-5X C4-6 C4-7 C5 C6 C8-4

1 per 500 sq. ft. of #floor area# - C1-1 C2-1 C3 C4-1 1 per 800 sq. ft. of #floor area# - C1-2 C2-2 C4-2 C8-1 $1~{\rm per}~1,000~{\rm sq.}$ ft. of #floor area
- C1-3 C2-3 C4-2 A C4-3 C8-2 1 per 2,000 sq. ft. of #floor area# - C1-4 C2-4 C4-4 C4-5D C8-3

Places of assembly. #Uses# in PRC-D in Use Group 6, 8, 9, 10, 12, 13 or 14 or when permitted by special permit

C1-5 C1-6 C1-7 C1-8 C1-9 C2-5 C2-6 None required -C2-7 C2-8 C4-4A <u>C4-4L</u> C4-5 C4-5A C4-5X C4-6 C4-7 C5 C6 C8-4

1 per 4 persons rated capacity - C1-1 C2-1 C3 C4-1 1 per 8 persons rated capacity - C1-2 C2-2 C4-2 C8-1 1 per 12 persons rated capacity - C1-3 C2-3 C4-2A C4-3 C7 C8-2

1 per 25 persons rated capacity - C1-4 C2-4 C4-4 C4-5D C8-3

Storage or miscellaneous #uses#. #Uses# in PRC-G in Use Group 10 or Use Group 16, or when permitted by special permit, and with a minimum of 10,000 square feet of #floor

C4-7 C5 C6 C8-4

area# or 15 employees C4-4A C4-4L C4-5 C4-5A C4-5X C4-6None required -

1 per 2,000 sq. ft. of #floor area#3, or 1 per 3 employees, whichever will require a lesser number of spaces -C4-1 C4-2 C4-3 C4-4 C4-5D C8-1 C8-2 C8-3

Hotels

For that #floor area# used for sleeping accommodations

C1-5 C1-6 C1-7 C1-8 C1-9 C2-5 C2-6 C2-7 None required -C2-8 C4-4A <u>C4-4L</u> C4-5 C4-5A C4-5X C4-6 C4-7 C5 C6 C8-4

1 per 4 guest rooms or suites - C2-1 C4-1 1 per 8 guest rooms or suites - C2-2 C4-2 C8-1 1 per 12 guest rooms or suites - C2-3 C2-4 C4-2A C4-3 C4-4 C4-5D C8-2 C8-3

(b) For that #floor area# used for meeting halls, auditoriums, eating or drinking places, wedding chapels or banquet halls, or radio or television studios

C1-5 C1-6 C1-7 C1-8 C1-9 C2-5 C2-6 C2-7 None required -C2-8 C4-4A <u>C4-4L</u> C4-5 C4-5A C4-5X C4-6 C4-7 C5 C6 C8-4

1 per 4 persons-rated capacity - C2-1 C4-1 1 per 8 persons-rated capacity - C2-2 C4-2 C8-1 1 per 12 persons-rated capacity - C2-3 C4-2A C4-3 C8-2 1 per 25 persons-rated capacity - C2-4 C4-4 C4-5D C8-3

Post offices

None required -

C1-5 C1-6 C1-7 C1-8 C1-9 C2-5 C2-6 C2-7 C2-8 C4-4A <u>C4-4L</u> C4-5 C4-5A C4-5X C4-6 C4-7 C5 C6 C8-4

1 per 800 sq. ft. of #floor area# - C1-1 C2-1 C3 C4-1 1 per 1,200 sq. ft. of #floor area# - C1-2 C2-2 C4-2 C8-1 1 per 1,500 sq. ft. of #floor area# - C1-3 C2-3 C4-2A C4-3 C8-2 1 per 2,000 sq. ft. of #floor area# - C1-4 C2-4 C4-4 C4-5D C8-3 $\,$

Funeral establishments

None required -

C1-5 C1-6 C1-7 C1-8 C1-9 C2-5 C2-6 C2-7 C2-8 C4-4A <u>C4-4L</u> C4-5 C4-5A C4-5X C4-6 C4-7 C6 C8-4

1 per 200 sq. ft. of #floor area# - C1-1 C2-2 C4-1 1 per 400 sq. ft. of #floor area# - C1-2 C2-2 C4-2 C8-1 1 per 600 sq. ft. of #floor area# - C1-3 C1-4 C2-3 C2-4 C4-2A C4-3 C4-4 C4-5D C8-2 C8-3

FOR COMMUNITY FACILITY USES

Ambulatory diagnostic or treatment health care facilities listed in Use Group 4

None required - C1-5 C1-6 C1-7 C1-8 C1-9 C2-5 C2-6 C2-7 C2-8 C4-4A <u>C4-4L</u> C4-5 C4-5A C4-5X C4-6 C4-7 C5 C6 C8-4

Hospitals and related facilities⁴
1 per 5 beds - C1-1 C1-2 C2-1 C2-2 C3 C4-1 C4-2 C8-1
1 per 8 beds - C1-3 C1-4 C2-3 C2-4 C4-2A C4-3 C4-4 C4-5D
C2-2 C2-2 C8-2 C8-3

1 per 10 beds - C1-5 C1-6 C1-7 C1-8 C1-9 C2-5 C2-6 C2-7 C2-8 C4-4A <u>C4-4L</u> C4-5 C4-5A C4-5X C4-6 C4-7 C5 C6 C8-4

36-52

Size, Location and Identification of Spaces

36-522

Location of parking spaces in certain districts

C1-6A C1-7A C1-8A C1-8X C1-9A C2-6A C2-7A C2-7X C2-8A C4-2A C4-3A C4-4A C4-4D <u>C4-4L</u> C4-5A C4-5D C4-5X C4-6A C4-7A C5-1A C5-2A C6-2A C6-3A C6-3D C6-4A C6-4X

In the districts indicated, and in C1 and C2 Districts mapped within R5D, R6A, R6B, R7A, R7B, R7D, R7X, R8A, R8B, R8X, R9A, R9D, R9X, R10A and R10X Districts, and for #Quality Housing buildings# in C1, C2, C4, C5 and C6 Districts without a letter suffix, all #accessory# off-street parking spaces shall comply with the provisions of this

Article VI

Special Regulations Applicable To Certain Areas

Chapter 2

Special Regulations Applying in the Waterfront Area

62-34

Height and Setback Regulations On Waterfront Blocks

62-341 Developments on land and platforms

Medium and high density contextual districts

R6A R6B R7A R7B R7D R7X R8A R8B R8X R9A **R9X R10A**

C1-6A C1-7A C1-8A C1-8X C1-9A C2-6A C2-7A C2-7X C2-8A C4-2A C4-3A C4-4A <u>C4-4L</u> C4-5A C4-5D C4-5X C4-6A C4-7A C5-1A C5-2A C6-2A C6-3A C6-4A

In the districts indicated, and in C1 and C2 Districts mapped within such #Residence Districts#, the height and setback regulations of Sections 23-60, 24-50 and 35-24 shall not apply. In lieu thereof, the following regulations shall apply:

TABLE C

HEIGHT AND SETBACK FOR ALL BUILDINGS IN MEDIUM AND HIGH DENSITY CONTEXTUAL

DISTRICTS

	inimum ase Height	Maximum Base Height	Maximum Height of #Buildings or other Structures#
R6B			
C1 or C2 mapped within	R6B 30	40	50
R6A			
C1 or C2 mapped within	R6A		
C4-2A C4-3A	40	60	70
R7B			
C1 or C2 mapped within	R7B 40	60	75 [°]
R7A			
C1 or C2 mapped within	R7A		
C1-6A C2-6A C4-4A <u>C4-4</u> I	C4-5A 40	65	80
R7D			
C1 or C2 mapped within	R7D		
C4-5D	60	85	100
R7X			
C1 or C2 mapped within	R7X		
C4-5X	60	85	125
* * *			

Article XIII - Special Purpose Districts

Chapter 2

Special Fourth Avenue Enhanced Commercial District

132-00

GENERAL PURPOSES

The #Special Fourth Avenue Enhanced Commercial District#, in the Borough of Brooklyn, established in this <u>Chapter of the</u> Resolution is designed to promote and protect public health, safety and general welfare. These general goals include, among others, the promotion and maintenance of a lively and engaging pedestrian experience along commercial avenues as follows: the following specific purposes:

- in #Special Enhanced Commercial District# 1, to enhance the character <u>vitality</u> of <u>emerging</u> commercial districts the area by ensuring that a majority of the ground floor space within buildings is occupied by $\underline{commercial}$ establishments \underline{that} enliven the pedestrian experience along the street that promote a lively and engaging pedestrian experience along Fourth Avenue;
- (b) in #Special Enhanced Commercial District# X, to enhance the vitality of commercial districts by limiting the ground floor presence of inactive #street wall# frontage; and

to limit the number of curb cuts along Fourth Avenue in order to minimize conflicts between vehicles and pedestrians; and

to promote the most desirable use of land in the area and thus preserve, protect and enhance the value of land and buildings and thereby protect City tax revenues.

132 01 Definitions

(c)

For the purposes of this Chapter, "ground floor level" shall mean a "building's" lowest "story" located within 30 feet of the Fourth Avenue #atreet well# of the #building#

GENERAL PROVISIONS

The provisions of this Chapter shall apply to all #buildings# with Fourth Avenue #street# frontage along a #designated commercial street#.

The regulations of all other Chapters of this Resolution are applicable, except as superseded, supplemented or modified by the provisions of this Chapter. In the event of a conflict between the provisions of this Chapter and other regulations of this Resolution, the provisions of this Chapter shall control.

Special Enhanced Commercial Districts Specified

The #Special Enhanced Commercial District# is mapped in the following areas:

#Special Enhanced Commercial District# 1: (a) (11/29/2011)

> The #Special Enhanced Commercial District# 1 is established on the following #designated commercial streets# as indicated on the #zoning maps#:

> > Fourth Avenue, in the Borough of

Brooklyn, generally between 24th Street and Atlantic Avenue.

<u>(b)</u> #Special Enhanced Commercial District# X: (date of adoption)

> The #Special Enhanced Commercial District# X is established on the following #designated commercial streets# as indicated on the #zoning maps#:

> > Broadway, in the Borough of Brooklyn, on the south side of the #street# generally between Sumner Place and Monroe Street.

132-12 Definitions

Ground floor level

For the purposes of this Chapter, "ground floor level" shall mean a #building's# lowest #story# located within 30 feet of the #building's street wall# along a #designated commercial street#.

Designated commercial street

For the purposes of this Chapter, a "designated commercial street" shall be the portions of those #streets# specified in Section 132-11 (Special Enhanced Commercial Districts Specified).

Applicability of Special Use, Transparency and **Parking Regulations**

The special #use#, transparency and parking regulations of this Chapter shall apply to #buildings# in #Special Enhanced Commercial Districts# as designated in the following Table, except as otherwise provided in Sections 132-21, 132-31, and 132-41 (Applicability).

				Curb Cuts (132-	3)	×ı	×I
IKICIS	Parking Regulations		Location		(132-42) 4	×	×
WERCIAL DIS	Transparency Regulations			Ground Floor Transparency	(132-32)	XI	×
HANCEDCOM				Maximum Width Restrictions	(132-23)	X	×
SPECIAL REGULATIONS FOR ENHANCED COMNSERCIAL DISTRICTS Transparency Regulations Regulations Regulations			Other	Permitted #Uses# (132-22,	(0)	×I	XI
EGULATIC	ations	Ground Floor -22)	Non- #Residen	tial Uses# (132-22,	(b)		×I
SPECIAL R	#Use# Regulations	Mandatory Gr (Section 132-22)	Minimum Percentage of	#Commerci al Uses# (132-22,	(a))	×I	
		#Special	Enhanced Commerc	District#		EC -1 (Fourth Avenue, BK)	EC -X (Broadwa y, BK)

SPECIAL USE REGULATIONS

The special #use# regulations of this Section shall apply to the Fourth Avenue #street walls# of #developments# and to #buildings enlarged# on the #ground floor level#, where #ground floor level# fronts upon Fourth Avenue. For #buildings# fronting along multiple #streets#, the required percentage of #ground floor level street wall# allocated to cortain #uses#, as set forth in this Section, shall apply only the portion of the #building's ground floor level# fronting upon Fourth Avenue.

The following shall be exempt from the #use# provisions of thin Sections

- #buildings# located in #Commercial Districts# on a #zoning lot# with a width of less than 20 feet, as measured along the Fourth Avenue #street line#, provided such #zoning lot# existed on (date of adoption); and
- any #community facility building# used exclusively for either a #school#, as listed in Use Group 3, or a house of worship, as listed in Use Group 4.

The special #use# regulations of this Section, inclusive, shall apply to #buildings# in the #Special Enhanced Commercial Districts# designated in Section 132-13 (Applicability of Special Use, Transparency and Parking Regulations), except as otherwise provided in Section 132-21 (Applicability of Use

In all #Special Enhanced Commercial Districts#, the finished floor of the #ground floor level#:

- for #developments# or #ground floor level enlargements#, shall be located not higher than two feet above nor lower than two feet below the asbuilt level of the adjacent sidewalk along a #designated commercial street#; and
- (b) where regulations apply to existing #buildings#

constructed prior to (date of adoption), shall be located not higher than five feet above nor lower than five feet below the as-built level of the adjacent sidewalk along a #designated commercial street#.

132-21

Applicability of Use Regulations
Special Ground Floor Level Use Requirements in
Commercial Districts

In #Commercial Districts#, the following #use# provisions shall apply to the #ground floor level# of a #building#. In addition to these provisions, permitted #uses# shall comply with the provisions of Sections 132 30 (SPECIAL TRANSPARENCY REGULATIONS), and 132 40 (SPECIAL PARKING RECULATIONS).

(a) Mandatory commercial uses for a portion of the #ground floor level#

Mandatory #commercial use# regulations shall apply to an area of a #building's ground floor level# defined by an aggregate width equal to at least 50 percent of a #building's# Fourth Avenue #street wall# and a depth equal to at least 30 feet, as measured from the Fourth Avenue #street wall#. Such an area on the #ground floor level# shall be occupied by #commercial uses# listed in Use Groups 5, 6A, 6C excluding banks and loan offices, 7B, 8A, 8B, and 9A.

(b) Remaining portion of #ground floor level#

The remaining portion of the #ground floor level# shall be occupied by any non #residential use# permitted by the underlying district regulations, except that:

- (1) #residential# lobbies, and an associated vertical circulation core shall be permitted in such remaining area, provided that the #street wall# width of such lobbies shall not exceed 25 feet, as measured along the Fourth Avenue #street line#. In addition, the 30 foot depth requirement for #commercial uses# pursuant to paragraph (a) of this Section may be encroached upon where necessary to accommodate a vertical circulation core associated with such #residential# lobby; and
- (2) off street parking spaces and entrances to such spaces shall comply with the provisions of Section 132 40 (SPECIAL PARKING REGULATIONS).
- (e) Location of #ground floor level#

The finished floor of the #ground floor level# shall be located not higher than two feet above nor lower than two feet below the as built level of the adjacent Fourth Avenue public sidewalk.

In #Special Enhanced Commercial Districts# the applicable special #use# provisions set forth in Section 132-13 (Applicability of Special Use, Transparency and Parking Regulations) shall apply as follows.

In the #Commercial Districts# located within the #Special Enhanced Commercial Districts#, the applicable special #use# provisions indicated in the Table in Section 132-13 shall apply to #developments# and to #buildings enlarged# on the #ground floor level#, where such #ground floor level# fronts upon a #designated commercial street#, except that such provisions shall not apply to #zoning lots# with a width of less than 20 feet, as measured along the #street line# of the #designated commercial street#, provided such #zoning lot# existed on:

- (a) November 29, 2011 for #Special Enhanced Commercial District# 1; and
- (b) (date of adoption) for #Special Enhanced Commercial District# X.

In addition, the applicable special #use# provisions indicated in the Table in Section 132-13 shall not apply to any #community facility building# used exclusively for either a #school#, as listed in Use Group 3, or a house of worship, as listed in Use Group 4.

132-22

(a)

Mandatory Ground Floor Uses

Special Ground Floor Level Use Requirements in Residence Districts

In #Residence Districts#, all #uses# permitted by the underlying district regulations are permitted on the #ground floor level#, provided such #uses# comply with the provisions of Sections 122 30 (SPECIAL TRANSPARENCY REGULATIONS), where applicable, and 132 40 (SPECIAL PARKING REGULATIONS).

In the applicable #Special Enhanced Commercial Districts# indicated in the Table in Section 132-13 (Applicability of Special Use, Transparency and Parking Regulations), the following provisions shall apply to the #ground floor level street walls# of #buildings# fronting along a #designated commercial street#. For #buildings# fronting along multiple #streets#, the required percentage of #ground floor level street wall# allocated to certain #uses#, as set forth in this Section, shall apply only to the portion of the #building's ground floor level# fronting upon a #designated commercial street#.

Minimum percentage of #commercial uses#

In the applicable #Special Enhanced Commercial

Districts#, mandatory #commercial use# regulations shall apply to an area of a #building's ground floor level# defined by an aggregate width equal to at least 50 percent of a #building's street wall# along a #designated commercial street# and a depth equal to at least 30 feet, as measured from the #street wall# along the #designated commercial street#. Such an area on the #ground floor level# shall be occupied by #commercial uses# listed in Use Groups 5, 6A, 6C excluding banks and loan offices, 7B, 8A, 8B, or 9A.

The remaining portion of the #ground floor level# shall be occupied by any non-#residential use# permitted by the underlying district regulations, or by other uses permitted pursuant to paragraph (c) of this Section.

(b) Mandatory non-#residential uses#

In the applicable #Special Enhanced Commercial Districts#, the #ground floor level# of a #building# fronting along a #designated commercial street# shall be occupied by any non-#residential use# permitted by the underlying district regulations or by other #uses# permitted pursuant to paragraph (c) of this Section.

(c) Other permitted #uses#

In the applicable #Special Enhanced Commercial Districts#, the following #uses# shall be permitted on the #ground floor level# of a #building# along a #designated commercial street#, only as follows:

- (1) #residential# lobbies, and an associated vertical circulation core shall be permitted on the #ground floor level#, provided that such lobbies comply with the maximum width provisions of paragraph (c) of Section 132-24 (Maximum Width Restrictions). In addition, the 30 foot depth requirement for #commercial
- (2) set forth in paragraph (a) of this Section, where applicable, may be encroached upon where necessary to accommodate a vertical circulation core associated with such #residential# lobby; and
- (2) #accessory# off-street parking spaces and entrances and exits thereto shall be permitted on the #ground floor level#, provided that such off-street parking spaces and associated entrances and exits comply with the provisions of Section 132-40 (SPECIAL PARKING REGULATIONS).

132-23 Maximum Width Restrictions

In the applicable #Special Enhanced Commercial Districts# indicated in the table in Section 132-13 (Applicability of Special Use, Transparency and Parking Regulations), the following provisions shall apply to the #ground floor level# of all #buildings# with #street# frontage along a #designated commercial street#. The maximum #street wall# width of any #ground floor level residential# lobby shall not exceed 25 feet, as measured along the #street line# of a #designated commercial street#.

132-30 SPECIAL TRANSPARENCY REGULATIONS

The special transparency regulations of this Section shall apply to the Fourth Avenue #street walls# of #developments# and to portions of #buildings enlarged# on the #ground floor level#, where such #ground floor level# fronts upon Fourth Avenue. For #buildings# fronting along multiple #streets#, the required percentage of #ground floor level street wall# allocated to transparent materials, as set forth in this Section, shall apply only to the portion of the #building's ground floor level# fronting upon Fourth Avenue.

The following shall be exempt from the transparency provisions of this Section:

- n) #buildings# in #Residence Districts# where the #ground floor level# of such #buildings# contains #dwelling units# or #rooming units#; and
- (b) #buildings# located in #Commercial Districts# on a
 #zoning lot# with a width of less than 20 feet, as
 measured along the Fourth Avenue #street line#,
 provided such #zoning lot# existed on (date of
 adoption): and
- (e) any #community facility building# used exclusively for either a #school# or a house of worship.

The special transparency regulations of this Section, inclusive, shall apply to #buildings# in the #Special Enhanced Commercial Districts# indicated in the Table in Section 132-13 (Applicability of Special Use, Transparency and Parking Regulations), except as otherwise provided in Section 132-31 (Applicability of Transparency Regulations).

132-31

Applicability of Transparency Regulations Special Ground Floor Level Transparency Requirements

The #ground floor level street wall# shall be glazed with transparent materials which may include show windows, transom windows or glazed portions of doors, provided such transparent materials have a minimum width of two feet. Such transparency shall occupy at least 50 percent of the

surface area of each such #ground floor level street wall# between a height of two feet, and 12 feet, or the height of the ground floor ceiling, whichever is higher as measured from the adjoining sidewalk. The lowest point of any transparency that is provided to satisfy the requirements of this Section shall not be higher than two feet, six inches above the #eurb level#, with the exception of transom windows, or portions of windows separated by mullions or other structural dividers. In addition, the maximum width of a portion of the #ground floor level street wall# without transparency shall not exceed ten feet.

However, where an entrance to an off street parking facility is permitted on Fourth Avenue in accordance with the provisions of Section 132-42 (Special Curb Cut Requirements), the transparency requirements of this Section shall not apply to the portion of the #ground floor level street wall# occupied by such entrance.

In #Special Enhanced Commercial Districts# the applicable special transparency provisions set forth in Section 132-13 (Applicability of Special Use, Transparency and Parking Regulations) shall apply as follows.

The special transparency provisions indicated in the Table in Section 132-13 shall apply to #developments# and to #buildings enlarged# on the #ground floor level#, where such #ground floor level# fronts upon a #designated commercial street#, except that such provisions shall not apply to:

- (a) #zoning lots# in #Commercial Districts# with a width of less than 20 feet, as measured along the #street line# of a #designated commercial street#, provided such #zoning lots# existed on:
 - (1) November 29, 2011 for #Special Enhanced Commercial District# 1; and
 - (2) (date of adoption) for #Special Enhanced Commercial District# X.
- (a) any #community facility building# used exclusively for either a #school#, as listed in Use Group 3, or a house of worship, as listed in Use Group 4.

In addition, in #Special Enhanced Commercial Districts# 1 and X, the special transparency provisions indicated in the Table in Section 132-13 shall not apply to #buildings# in #Residence Districts# where the #ground floor level# contains #dwelling units# or #rooming units#.

132-32 Ground Floor Level Transparency Requirements

In the applicable #Special Enhanced Commercial Districts#, as indicated in the Table in Section 132-13 (Applicability of Special Use, Transparency and Parking Regulations), the special transparency regulations of this Section shall apply to the #ground floor level street walls# of #buildings# fronting along a #designated commercial street#. For #buildings# fronting along multiple #streets#, the required percentage of #ground floor level street wall# allocated to transparent materials, as set forth in this Section, shall apply only to the portion of the #building's ground floor level# fronting upon a #designated commercial street#.

The #ground floor level street wall# shall be glazed with transparent materials which may include #show windows#, transom windows or glazed portions of doors. Such glazing may be provided anywhere on such #ground floor level street wall#, except that:

- (a) transparent materials shall occupy at least 50 percent of the surface area of such #ground floor level street wall# between a height of two feet and 12 feet, or the height of the ground floor ceiling, whichever is higher, as measured from the adjoining sidewalk. Transparent materials provided to satisfy such 50 percent requirement shall:
 - (1) not begin higher than 2 feet, 6 inches above the level of the adjoining sidewalk, with the exception of transom windows, or portions of windows separated by mullions or other structural dividers; and
 - (2) <u>have a minimum width of two feet; and</u>
- (b) the maximum width of a portion of the #ground floor level street wall# without transparency shall not exceed ten feet.

However, where an entrance to an off-street parking facility is permitted on a #designated commercial street# in accordance with the provisions of Section 132-43 (Curb Cut Requirements), the transparency requirements of this Section shall not apply to the portion of the #ground floor level street wall# occupied by such entrance.

132-40

SPECIAL PARKING REGULATIONS
The provisions of this Section shall apply to all #buildings#
with Fourth Avenue #street# frontage.

The special parking regulations of this Section, inclusive, shall apply to all #buildings# in the #Special Enhanced Commercial Districts# indicated in the Table in Section 132-13 (Applicability of Special Use, Transparency and Parking Regulations).

132-41

Applicability of Parking Regulations
Special Location of Parking Spaces Requirements

All off street parking spaces shall be located within a #completely enclosed building#. Enclosed, off street parking spaces shall be permitted on the ground floor of a #building# only where they are located beyond 30 feet of such

#building's# Fourth Avenue #street wall#. Entrances to such spaces along Fourth Avenue shall be permitted only where a curb cut is allowed in accordance with the provisions of Section 132 42 (Special Curb Cut Requirements).

In #Special Enhanced Commercial Districts#, the applicable special parking provisions indicated in the Table in Section 132-13 (Applicability of Special Use, Transparency and Parking Regulations) shall apply to all #buildings# with frontage along a #designated commercial street#.

Location of Parking Spaces Special Curb Cut Requirements

For #zoning lots# with frontage along Fourth Avenue and another #street#, curb cuts accessing off street parking spaces shall not be permitted along Fourth Avenue. Curb cuts accessing off street parking spaces shall be permitted on Fourth Avenue only where such curb cut is eated on a #zoning lot# that:

is an #interior lot# fronting along Fourth Avenue;

existed on (date of adoption);

has a width of at least 60 feet, as measured along the Fourth Avenue #street line#; and

has a #lot area# of at least 5,700 square feet.

In the applicable #Special Enhanced Commercial Districts#, as indicated in the Table in Section 132-13 (Applicability of Special Use, Transparency and Parking Regulations), the following provisions shall apply to the ground floor of all #buildings# with #street# frontage along a #designated commercial street#.

All off-street parking spaces shall be located within a #completely enclosed building#.

Enclosed, off-street parking spaces shall be permitted on the ground floor of a #building# only where they are located beyond 30 feet of such #building's street wall# along a #designated commercial street#. Entrances to such spaces along a #designated commercial street# shall be permitted only where a curb cut is allowed in accordance with the provisions of Section 132-43 (Curb Cut Requirements).

132-43 Curb Cut Requirements

In the applicable #Special Enhanced Commercial Districts#, as indicated in the Table in Section 132-13 (Applicability of Special Use, Transparency and Parking Regulations), the following provisions shall apply to the ground floor of all #buildings# with #street# frontage along a #designated commercial street#.

For #zoning lots# with frontage along a #designated commercial street# and another #street#, curb cuts accessing off-street parking spaces shall not be permitted along a #designated commercial street#.

Curb cuts accessing off-street parking spaces shall be permitted on a #designated commercial street# -only where such curb cut is located on a #zoning lot# that:

- <u>(a)</u> is an #interior lot# fronting along a #designated commercial street#;
- <u>(b)</u> existed on;
 - (1) November 29, 2011 for #Special Enhanced Commercial District# 1; and
 - (2)(date of adoption) for #Special Enhanced Commercial District# X.
- has a width of at least 60 feet, as measured along (c) the #street line# of the #designated commercial
- has a #lot area# of at least 5,700 square feet. (<u>d</u>)

APPENDIX F INCLUSIONARY HOUSING DESIGNATED AREAS

The boundaries of #Inclusionary Housing designated areas# are shown on the maps listed in this Appendix F. The #Residence Districts# listed for such areas shall include #Commercial Districts# where #residential buildings# or the #residential# portion of #mixed buildings# are governed by #bulk# regulations of such #residence districts#.

Inclusionary Housing Designated Areas by Zoning Map

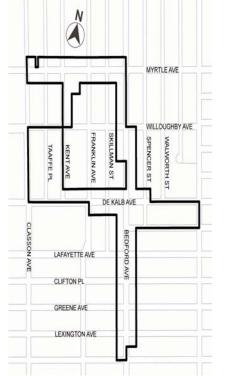
[ADD FOLLOWING TO TABLE]

Map 12d / Brooklyn CD 3 / Map 3 Map 13b / Brooklyn CD 3 / Map 3, Map 4, Map 5 Map 17a / Brooklyn CD 3 / Map 1, Map 2, Map 3, Map 4, Map 5

Brooklyn

Brooklyn Community District 3

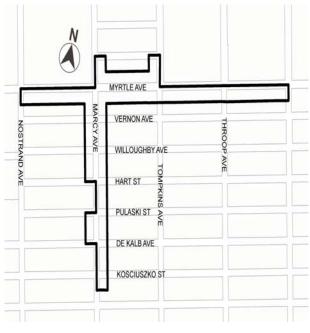
In the R7A Districts within the areas shown on the following Map 3:



Portion of Community District 3, Brooklyn

In R7A and R7D Districts within the areas shown on the following Map 4:

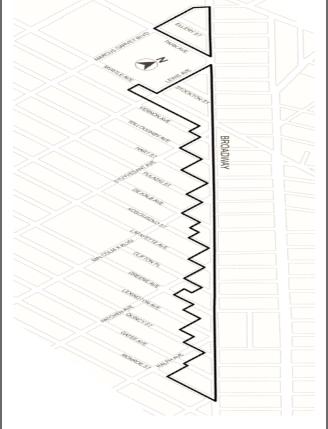
<u>Map 4</u>



Portion of Community District 3, Brooklyn

In R7A and R7D Districts within the areas shown on the following Map 5:

<u>Map 5</u>



Portion of Community District 3, Brooklyn

No. 9

Citywide N 120296 ZRY IN THE MATTER OF an application submitted by the Department of City Planning, pursuant to Section 201 of the New York City Charter, for an amendment of the Zoning Resolution of the City of New York, relating to III, Chapter II.

Matter in underline is new, to be added; Matter in strikeout is to be deleted; Matter with # # is defined in Section 12-10;

 $^{\ast}~^{\ast}$ indicates where unchanged text appears in the **Zoning Resolution**

ARTICLE III COMMERCIAL DISTRICT REGULATIONS

Chapter 2 **Use Regulations**

32-434

Ground floor use in C4-5D and C6-3D Districts and in certain C2 Districts

C4-5D C6-3D

In the districts indicated and in C2 Districts mapped within R7D or R9D Districts, #uses# within #stories# that have a floor level within five feet of #curb level# shall be limited to non-#residential uses# which shall extend along the entire width of the #building#, and lobbies, entrances to subway stations and #accessory# parking spaces, provided such lobbies and entrances do not occupy, in total, more than 25 percent of the #street wall# width of the #building# or more than 20 linear feet of #street wall# frontage on a #wide street# or 30 linear feet on a #narrow street#, whichever is less. Such non-#residential uses# shall have a minimum depth of 30 feet from the #street wall# of the #building#. In C6-3D Districts, a vertical circulation core shall be permitted within such minimum 30 foot depth.

Enclosed parking spaces, or parking spaces within a #building#, including such spaces #accessory# to #residences#, shall be permitted to occupy #stories# that have a floor level within five feet of #curb level# provided they are located beyond 30 feet of the #street wall# of the #building#. However, loading berths serving any permitted #use# in the #building# may occupy up to 40 feet of such #street# frontage and, if such #building# fronts on both a #wide street# and a #narrow street#, such loading berth shall be located only on a #narrow street#.

In C6-3D Districts, each ground floor level #street wall# of a #commercial# or #community facility use# shall be glazed with materials which may include #show windows#, glazed transoms or glazed portions of doors. Such glazing shall occupy at least 70 percent of the area of each such ground floor level #street wall#, measured to a height of 10 feet above the level of the adjoining sidewalk, public access area or #base plane#, whichever is higher. Not less than 50 percent of the area of each such ground floor level #street wall# shall be glazed with transparent materials and up to 20percent of such area may be glazed with translucent materials. However, where the #street wall# or portion thereof fronts an elevated rail line or is located within 50 feet of a #street wall# that fronts an elevated rail line, the glazing requirement of the area of the ground floor level #street wall# may be reduced from 70 percent to 50 percent, and not less than 35 percent of the area of each such ground floor level #street wall# shall be glazed with transparent materials and up to 15 percent of such area may be glazed with translucent materials. Furthermore, all security gates installed after September 30, 2009, that are swung, drawn or lowered to secure #commercial# or #community facility# premises shall, when closed, permit visibility of at least 75 percent of the area covered by such gate when viewed from the #street#, except that this provision shall not apply to entrances or exits to parking garages.

 $\underline{\text{In C4-5D Districts}}, \underline{\text{and in C2 Districts mapped within R7D}}$ $\underline{\text{or R9D Districts, \#buildings\# developed after (date of }}$ adoption) or for portions of #buildings enlarged# on the ground floor level after (date of adoption), shall comply with the glazing provisions set forth in Section 132-30 (SPECIAL $\underline{TRANSPARENCY\ REGULATIONS),\ inclusive.\ Such}$ provisions shall apply in such districts to #building# frontages on Fulton Street in the Borough of Brooklyn and to frontages on Webster Avenue in the Borough of the Bronx. However, these provisions shall not apply to #buildings# on #zoning lots# with a width of less than 20 feet, provided such #zoning lot# existed on (date of adoption).

YVETTE V. GRUEL, Calendar Officer **City Planning Commission** 22 Reade Street, Room 2E New York, New York 10007 Telephone (212) 720-3370

iv25-a8

EQUAL EMPLOYMENT PRACTICES COMMISSION

■ MEETING

The next meeting of the Equal Employment Practices Commission will be held in the Commission's Conference Room/Library at 253 Broadway, (Suite 602) on Thursday, July 26, 2012 at 9:15 A.M.

jy20-26

INFORMATION TECHNOLOGY AND TELECOMMUNICATIONS

FRANCHISE ADMINISTRATION

■ PUBLIC HEARING

NOTICE OF A FRANCHISE AND CONCESSION REVIEW COMMITTEE PUBLIC HEARING to be held on Monday, August 6, 2012 commencing at 2:30 P.M. at 22 Reade Street, Borough of Manhattan in the matter of a proposed assignment of a public pay telephone franchise from the current franchisee, Comet Communications, Inc. ("Comet"), to Vector Telecom LLC. Vector Telecom, LLC is proposing to

acquire Comet's interest in, and to assume Comet's obligations under, Comet's franchise agreement with the City of New York, which grants the non-exclusive right and consent to install, operate, repair, maintain, upgrade, remove and replace public pay telephones on, over and under the inalienable property of the City.

Copies of the proposed assignment and assumption agreement and the existing franchise agreement may be viewed at the Department of Information Technology and Telecommunications, 2 Metrotech Center, 4th Floor, Brooklyn, New York 11201, from July 13, 2012 through August 6, 2012, between the hours of 9:30 A.M. and 3:30 P.M., excluding Saturdays, Sundays and holidays. Hard copies of the proposed assignment and assumption agreement and existing franchise agreement may be obtained, by appointment, at a cost of \$.25 per page. All payments shall be made at the time of pickup by check or money order made payable to the New York City Department of Finance. The proposed assignment and assumption agreement and existing franchise agreement may also be obtained in PDF form at no cost, by email request. Interested parties should contact Roxanne Chambers at (212) 788-6610 or by email at RChambers@doitt.nyc.gov.

NOTE: Individuals requesting sign language interpreters at the public hearing should contact the Mayor's Office of Contract Services, Public Hearing Unit, 253 Broadway, 9th Floor, New York, New York 10007, (212) 788-7490, no later than SEVEN (7) BUSINESS DAYS PRIOR TO THE PUBLIC HEARING. TDD users should call Verizon relay service.

The Hearing may be cablecast on NYC Media Group channels.

jy13-a6

LANDMARKS PRESERVATION COMMISSION

■ PUBLIC HEARINGS

NOTICE IS HEREBY GIVEN that pursuant to the provisions of Title 25, chapter 3 of the Administrative Code of the City of New York (Sections 25-307, 25-308, 25,309, 25-313, 25-318, 25-320) (formerly Chapter 8-A, Sections 207-6.0, 207-7.0, 207-12.0, 207-17.0, and 207-19.0), on Tuesday, **August 7, 2012** at **9:30 A.M.** in the morning of that day, a public hearing will be held in the Conference Room at 1 Centre Street, 9th Floor, Borough of Manhattan with respect to the following properties and then followed by a public meeting. Any person requiring reasonable accommodation in order to participate in the hearing or attend the meeting should call or write the Landmarks Commission no later than five (5) business days before the hearing or meeting.

CERTIFICATE OF APPROPRIATENESS BOROUGH OF QUEENS 12-9685 - Block 149, lot 150-39-38 47th Street – Sunnyside Gardens Historic District A brick rowhouse with Colonial Revival style details designed by Clarence Stein, Henry Wright and Frederick Ackerman and built in 1925. Application is to legalize the installation of a retaining wall at the front yard without Landmarks Preservation Commission permits. Community District 2.

CERTIFICATE OF APPROPRIATENESS BOROUGH OF BROOKLYN 13-2546 - Block 255, lot 1-38-44 Court Street, aka 195-207 Joralemon Street – Borough Hall Skyscraper Historic District

A Beaux Arts style office building designed by George L. Morse and built in 1899-1901. Application is to alter the entryway and replace a door. Community District 2.

CERTIFICATE OF APPROPRIATENESS BOROUGH OF BROOKLYN 13-3267 - Block 2090, lot 17-237 Carlton Avenue – Fort Greene Historic District A Greek Revival style house constructed circa 1845. Application is to legalize the removal of a porch without Landmarks Preservation Commission permits and the construction of a rear deck. Community District 2.

CERTIFICATE OF APPROPRIATENESS BOROUGH OF BROOKLYN 13-1964 - Block 2118, lot 33-308 Cumberland Street - Fort Greene Historic District An altered Italianate style rowhouse built in 1859 by Thomas Skelly. Application is to construct a rear yard addition. Community District 2.

CERTIFICATE OF APPROPRIATENESS BOROUGH OF BROOKLYN 12-9625 - Block 1958, lot 19-54 Greene Avenue, aka 375 Adelphi Street - Fort Greene Historic District

A rowhouse built c.1868 and altered in the 20th century, and a garage. Application is to resurface and alter the facades and stoops, demolish the garage, and install balconies and fencing. Community District 2.

CERTIFICATE OF APPROPRIATENESS BOROUGH OF BROOKLYN 13-1756 - Block 221, lot 29-70 Henry Street – Brooklyn Heights Historic District A one-story store building built in the 19th Century. Application is to demolish the existing building and construct a new five story building. Zoned R7-1, C1-5. Community District 2.

CERTIFICATE OF APPROPRIATENESS BOROUGH OF BROOKLYN 12-2897 - Block 312, lot 8-285 Clinton Street – Cobble Hill Historic District A Greek Revival style rowhouse built between 1845 and 1854. Application is to legalize the construction of a rear yard addition without Landmarks Preservation Commission permits. Zoned R6. Community District 6.

CERTIFICATE OF APPROPRIATENESS BOROUGH OF BROOKLYN 13-3398 - Block 323, lot 29-437 Henry Street - Cobble Hill Historic District A walled garden space. Application is to demolish the wall, construct a new building and a carriage house, and modify a fence. Zoned R-6, LH-1. Community District 6 CERTIFICATE OF APPROPRIATENESS BOROUGH OF BROOKLYN 13-0961 - Block 1065, lot 23-854 Union Street – Park Slope Historic District A neo-Classical style rowhouse designed by Axel Hedman and built in 1902. Application is to construct rooftop additions and raise the parapet. Zoned R7B. Community District 6.

CERTIFICATE OF APPROPRIATENESS BOROUGH OF MANHATTAN 13-1187 - Block 210, lot 7-334 Canal Street, aka 37 Lispenard Street – Tribeca East Historic District

A neo-Grec style store and loft building designed by William E. Bloodgood and built in 1881-1883. Application is to construct a rooftop bulkhead. Zoned C6-2A. Community District 1.

CERTIFICATE OF APPROPRIATENESS BOROUGH OF MANHATTAN 13-0946 - Block 514, lot 10-152 Wooster Street - SoHo-Cast Iron Historic District A Classical Beaux-Arts style commercial building designed by J. Averit Webster and built in 1891. Application is to modify a loading dock to create a barrier-free access ramp. Community District 2.

CERTIFICATE OF APPROPRIATENESS BOROUGH OF MANHATTAN 13-3149 - Block 512, lot 20-150-152 Mercer Street, aka 579-581 Broadway - SoHo-Cast Iron Historic District

One of three brick and iron storehouses with a common facade built c. 1860. Application is to install new storefront infill and modify the iron shutters at the second floor to install windows. Community District 2.

CERTIFICATE OF APPROPRIATENESS BOROUGH OF MANHATTAN 13-3536 - Block 502, lot 25-430 West Broadway - SoHo-Cast Iron Historic District Extension

A contemporary building designed by Arpad Baksa & Associates and built in 1986. Application is to install storefront infill. Community District 2.

CERTIFICATE OF APPROPRIATENESS BOROUGH OF MANHATTAN 13-0754 - Block 502, lot 33-422 West Broadway - SoHo-Cast Iron Historic District Extension

An Italianate style store building designed by John H. Whitenack and built in 1873-74. Application is to construct a rooftop addition. Zoned M1-5A. Community District 2.

CERTIFICATE OF APPROPRIATENESS BOROUGH OF MANHATTAN 13-3523 - Block 488, lot 30-382 West Broadway - SoHo-Cast Iron Historic District Extension

A one-story commercial building designed by Shapiro Lawn Associates and built in 1984. Application is to install a marquee and paint the facade. Zoned M1-5A. Community District 2.

CERTIFICATE OF APPROPRIATENESS BOROUGH OF MANHATTAN 13-3607 - Block 545, lot 15-726 Broadway – NoHo Historic District

A neo-Classical style garage, factory, and warehouse building built in 1917-19 designed by Wm. Steele and Sons Co. with a c.1980 rooftop addition. Application is to establish a Master Plan governing the future installation of roof-top mechanical equipment. Community District 2.

CERTIFICATE OF APPROPRIATENESS BOROUGH OF MANHATTAN 12-0275 - Block 532, lot 15-230 Mercer Street, aka 663-665 Broadway A neo-Gothic style store and loft building designed by V

A neo-Gothic style store and loft building designed by V. Hugo Koehler and built in 1911-12. Application is to legalize the installation of banner poles and stretch banners without Landmarks Preservation Commission permits. Community District 2.

CERTIFICATE OF APPROPRIATENESS BOROUGH OF MANHATTAN 13-0722 - Block 553, lot 11-58-60 West 8th Street - Greenwich Village Historic District

58-60 West 8th Street - Greenwich Village Historic District A Greek Revival style double apartment house, built before 1854. Application is to replace a shopfront. Community District 2.

CERTIFICATE OF APPROPRIATENESS
BOROUGH OF MANHATTAN 12-8461 - Block 619, lot 1125 Christopher Street - Greenwich Village Historic Distri

125 Christopher Street - Greenwich Village Historic District An apartment building designed by H.I. Feldman and built in 1944. Application is to construct a barrier-free access ramp. Community District 2.

CERTIFICATE OF APPROPRIATENESS BOROUGH OF MANHATTAN 13-1886 - Block 843, lot 37-18 East 16th Street – Ladies' Mile Historic District A Beaux-Arts style store and loft building designed by Benjamin Levitan and built in 1905-07. Application is to install storefront infill, signage, and an awning. Community District 5.

CERTIFICATE OF APPROPRIATENESS BOROUGH OF MANHATTAN 13-3200 - Block 1281, lot 1-551 Fifth Avenue – Fred French Building – Individual Landmark

A proto-Art Deco style skyscraper with details inspired by ancient Mesopotamian art, designed by H. Douglas Ives and Sloan & Robertson and built in 1926-27. Application is to install a canopy. Community District 5.

CERTIFICATE OF APPROPRIATENESS BOROUGH OF MANHATTAN 13-2743 - Block 1379, lot 1-834 Fifth Avenue – Upper East Side Historic District A neo-Renaissance style apartment building designed by Rosario Candela and built in 1930. Application is to replace terrace railings. Community District 8. CERTIFICATE OF APPROPRIATENESS BOROUGH OF MANHATTAN 13-3836 - Block 1412, lot 58-132 East 78th Street - Upper East Side Historic District

neo-Federal style building built in 1923-24 designed by

James W. O'Connor. Application is to replace the existing rooftop fence with a new fence and solar panels.

Zoned R8, C1-8X. Community District 8.

CERTIFICATE OF APPROPRIATENESS

BOROUGH OF MANHATTAN 13-4167 - Block 1390, lot 11-11 East 75th Street - Upper East Side Historic District A rowhouse designed by William E. Mowbray and built in 1887-89, modified in a neo-Federal style by Henry M. Polhemus in 1923. Application is to modify the front facade, install areaway fencing, modify the rear facade, and construct a rooftop addition. Zoned R8B (LH-1A). Community District 8.

CERTIFICATE OF APPROPRIATENESS BOROUGH OF MANHATTAN 13-4168 - Block 1406, lot 54-150 East 72nd Street - Upper East Side Historic District Extension

A Renaissance Revival style apartment building designed by Schwartz & Gross and built in 1913-14. Application is to alter the entry steps, replace doors, install lighting, modify window opening and alter the service alley ramp and gate. Community District 8.

CERTIFICATE OF APPROPRIATENESS

BOROUGH OF MANHATTAN 13-2560 - Block 1125, lot 2-49 West 72nd Street – Upper West Side/Central Park West Historic District

A neo-Renaissance style apartment building designed by Margon & Holder and built in 1929-30. Application is to install a sidewalk canopy. Zoned C1-5, R10A. Community District 7.

jy25-a7

TRANSPORTATION

■ PUBLIC HEARINGS

NOTICE IS HEREBY GIVEN, pursuant to law, that the following proposed revocable consents, have been scheduled for a public hearing by the New York City Department of Transportation. The hearing will be held at 55 Water Street, 9th Floor, Room 945 commencing at 2:00 P.M. on Wednesday August 1, 2012. Interested parties can obtain copies of proposed agreements or request sign-language interpreters (with at least seven days prior notice) at 55 Water Street, 9th Floor SW, New York, NY 10041, or by calling (212) 839-6550.

#1 In the matter of a proposed revocable consent authorizing Aging in America, Inc. to continue to maintain and use a tunnel under and across Fort Lurting Avenue, between Pelham Parkway South and Esplanade, in the Borough of the Bronx. The proposed revocable consent is for a term of ten years from July 1, 2011 to June 30, 2021 and provides among other terms and conditions for compensation payable to the City according to the following schedule:

For the period July 1, 2011 to June 30, 2012 - \$10,737 For the period July 1, 2012 to June 30, 2013 - \$10,800 For the period July 1, 2013 to June 30, 2014 - \$11,114 For the period July 1, 2014 to June 30, 2015 - \$11,428 For the period July 1, 2015 to June 30, 2016 - \$11,742 For the period July 1, 2016 to June 30, 2017 - \$12,056 For the period July 1, 2017 to June 30, 2018 - \$12,370 For the period July 1, 2018 to June 30, 2019 - \$12,684 For the period July 1, 2019 to June 30, 2020 - \$12,998 For the period July 1, 2020 to June 30, 2021 - \$13,312

the maintenance of a security deposit in the sum of \$13,400 and the insurance shall be in the amount of One Million Two Hundred Fifty Thousand Dollars (\$1,250,000) per occurrence, and Five Million Dollars (\$5000,000) aggregate.

#2 In the matter of a proposed revocable consent authorizing FG Forest Hills SH, LLC to continue to maintain and use light poles, together with electrical conduits, and benches on and in the sidewalk of 72nd Avenue, east of 112th Street, in the Borough of Queens. The proposed revocable consent is for a term of ten years from July 1, 2011 to June 30, 2021 and provides among other terms and conditions for compensation payable to the City according to the following schedule:

For the period from July 1, 2011 to June 30, 2021 - $\$1,\!800$

the maintenance of a security deposit in the sum of \$4,000 and the insurance shall be in the amount of One Million Dollars (\$1,000,000) per occurrence, and Two Million Dollars (\$2,000,000) aggregate

#3 In the matter of a proposed revocable consent authorizing Ivan F. Marshalleck to continue to maintain and use a stoop and a fenced-in area on St. Nicholas Avenue, north of 145th Street, in the Borough of Manhattan. The proposed revocable consent is for a term of ten years from July 1, 2009 to June 30, 2019 and provides among other terms and conditions for compensation payable to the City according to the following schedule:

For the period from July 1, 2009 to June 30, 2019 - \$25

the maintenance of a security deposit in the sum of \$1,000 and the insurance shall be the amount of One Million dollars (1,000,000) per occurrence, and Two Million Dollars (\$2,000,000) aggregate.

#4 In the matter of a proposed revocable consent authorizing Seward Park Housing Corporation to continue to maintain and use (2) conduits under and across Pitt Street and Clinton Streets, in the Borough of Manhattan. The proposed revocable consent is for a term of ten years from July 1, 2008 to June 30, 2018 and provides among others terms and condition for compensation payable to the city according to the following schedule:

For the period July 1, 2008 to June 30, 2009 - \$10,387 For the period July 1, 2009 to June 30, 2010 - \$10,699

For the period July 1, 2010 to June 30, 2011 - \$11,026 For the period July 1, 2011 to June 30, 2012 - \$11,347 For the period July 1, 2012 to June 30, 2013 - \$11,677 For the period July 1, 2013 to June 30, 2014 - \$12,007 For the period July 1, 2014 to June 30, 2015 - \$12,337 For the period July 1, 2015 to June 30, 2016 - \$12,667 For the period July 1, 2016 to June 30, 2017 - \$12,997 For the period July 1, 2017 to June 30, 2018 - \$13,327

the maintenance of a security deposit in the sum of \$20,000and the insurance shall be in the amount of One Million Dollars (\$1,000,000) per occurrence, and Two Million Dollars (\$2,000,000) aggregate.

#5 In the matter of a proposed revocable consent authorizing SNYT LLC to continue to maintain and use a logo and planted areas on the east sidewalk of Seventh Avenue, between West 52nd Street and West 53rd Street, in the Borough of Manhattan The proposed revocable consent is for a term of ten years from July 1, 2011 to June 30, 2021 and provides among other terms and conditions for compensation payable to the City according to the following schedule: For the period from July 1, 2011 to June 30, 2021 - \$436

the maintenance of a security deposit in the sum of \$5,000 and the insurance shall be the amount of One Million dollars (1,000,000) per occurrence, and Two Million Dollars (\$2,000,000) aggregate.

 $\pmb{#6}$ In the matter of a proposed revocable consent authorizing Three Twenty Five Cooperative, Inc. to continue to maintain and use an accessibility ramp on the west sidewalk of Central Park West, north of West 92nd Street, in the Borough of Manhattan. The proposed revocable consent is for a term of ten years from July 1, 2011 to June 30, 2021 and provides among other terms and conditions for compensation payable to the City according to the following schedule:

For the period from July 1, 2011 to June 30, 2021 - \$25

the maintenance of a security deposit in the sum of \$10,000 and the insurance shall be the amount of One Million dollars (1,000,000) per occurrence, and Two Million Dollars (\$2,000,000) aggregate.

jy12-a1

PROPERTY DISPOSITION

CITYWIDE ADMINISTRATIVE SERVICES

OFFICE OF CITYWIDE PURCHASING

SALE BY SEALED BID

SALE OF: 3,000 LBS. OF UNCLEAN AUTOMOTIVE RADIATORS AND CORES (ASSORTED), USED.

S.P.#: 12027

DUE: August 2, 2012

Use the following address unless otherwise specified in notice, to secure, examine or submit bid/proposal documents, vendor pre-qualification and other forms; specifications/ blueprints; other information; and for opening and reading of

bids at date and time specified above. DCAS, Office of Citywide Purchasing, 18th Floor Bid Room, Municipal Building, New York, NY 10007. For sales proposal contact Gladys Genoves-McCauley (718) 417-2156.

jy20-a2

NOTICE

Beginning in August, The Department of Citywide Administrative Services, Office of Citywide Purchasing, will be selling surplus assets on the internet. Visit http://www.publicsurplus.com/sms/nycdcas.ny/browse/home.
To begin bidding, simply click on "Register" on the home
page. There are no fees to register. Offerings may include but are not limited to: office supplies/equipment, furniture, building supplies, machine tools, HVAC/plumbing/electrical equipment, lab equipment, marine equipment, and more. Public access to computer workstations and assistance with placing bids is available at the following locations:

- DCAS Central Storehouse, 66-26 Metropolitan Avenue, Middle Village, NY 11379
 DCAS, Office of Citywide Purchasing, 1 Centre Street, 18th Floor, New York, NY 10007.

jy24-d1

POLICE

OWNERS ARE WANTED BY THE PROPERTY CLERK DIVISION OF THE NEW YORK CITY POLICE DEPARTMENT.

The following listed property is in the custody, of the Property Clerk Division without claimants.

Recovered, lost, abandoned property, property obtained from prisoners, emotionally disturbed, intoxicated and deceased persons; and property obtained from persons incapable of caring for

Motor vehicles, boats, bicycles, business machines, cameras, calculating machines, electrical and optical property, furniture, furs, handbags, hardware, jewelry, photographic equipment, radios, robes, sound systems, surgical and musical instruments, tools, wearing apparel, communications equipment, computers, and other miscellaneous articles.

Inquiries relating to such property should be made in the Borough concerned, at the following office of the Property Clerk.

FOR MOTOR VEHICLES

(All Boroughs):

- College Auto Pound, 129-01 31 Avenue, College Point, NY 11354, (718) 445-0100
- Gowanus Auto Pound, 29th Street and 2nd Avenue, Brooklyn, NY 11212, (718) 832-3852 Erie Basin Auto Pound, 700 Columbia Street, Brooklyn, NY 11231, (718) 246-2029

FOR ALL OTHER PROPERTY

- Manhattan 1 Police Plaza, New York, NY 10038, (212) 374-4925. Brooklyn 84th Precinct, 301 Gold Street,
- Brooklyn, NY 11201, (718) 875-6675. Bronx Property Clerk 215 East 161 Street, Bronx, NY 10451, (718) 590-2806.
- Queens Property Clerk 47-07 Pearson Place, Long Island City, NY 11101, (718) 433-2678. Staten Island Property Clerk 1 Edgewater Plaza, Staten Island, NY 10301, (718) 876-8484.

PROCUREMENT

"Compete To Win" More Contracts! Thanks to a new City initiative - "Compete to Win" - the NYC Department of Small Business Services offers a new set of FREE services to help create more opportunities for minority and women-owned businesses to compete, connect and grow their business with the City. With NYC Construction Loan, Technical Assistance, NYC Construction Mentorship, Bond Readiness, and NYC Teaming services, the City will be able to help even more small businesses than before.

● Win More Contracts at nyc.gov/competetowin

"The City of New York is committed to achieving excellence in the design and construction of its capital program, and building on the tradition of innovation." in architecture and engineering that has contributed to the City's prestige as a global destination. The contracting opportunities for construction/construction services and construction-related services that appear in the individual agency listings below reflect that commitment to excellence.'

ADMINISTRATION FOR CHILDREN'S **SERVICES**

■ SOLICITATIONS

 $Human \, / \, Client \, Services$

NON-SECURE DETENTION GROUP HOMES Negotiated Acquisition – Judgment required in evaluating proposals - PIN# 06811N0004 – DUE 05-31-13 AT 2:00 P.M. – The Administration for Children's Services, Division of Youth and Family Justice is soliciting applications from organizations interested in operating non-secure detention group homes in New York City. This is an open-ended solicitation; applications will be accepted on a rolling basis until 2:00 P.M. on 5/31/13.

Use the following address unless otherwise specified in notice, to secure, examine or submit bid/proposal documents, vendor pre-qualification and other forms; specifications/ blueprints; other information; and for opening and reading of bids at date and time specified above.

Administration for Children's Services, 150 William Street,

9th Floor, New York, NY 10038. Patricia Chabla (212) 341-3505; Fax: (212) 341-3625;

patricia.chabla@dfa.state.ny.us

j1-n14

CITYWIDE ADMINISTRATIVE **SERVICES**

OFFICE OF CITYWIDE PURCHASING

SOLICITATIONS

Services (Other Than Human Services)

PUBLIC SURPLUS ONLINE AUCTION - Other -

Use the following address unless otherwise specified in notice, to secure, examine or submit bid/proposal documents, vendor pre-qualification and other forms; specifications/ blueprints; other information; and for opening and reading of bids at date and time specified above.

Department of Citywide Administrative Services,

66-26 Metropolitan Avenue, Queens Village, NY 11379. Donald Lepore (718) 417-2152; Fax: (212) 313-3135; dlepore@dcas.nyc.gov

jy25-j10

MUNICIPAL SUPPLY SERVICES

■ VENDOR LISTS

Goods

EQUIPMENT FOR DEPARTMENT OF SANITATION – In accordance with PPB Rules, Section 2.05(c)(3), an acceptable brands list will be established for the following

Collection Truck Bodies

A. Collection Truck Doules
B. Collection Truck Cab Chassis

equipment for the Department of Sanitation:

C. Major Component Parts (Engine, Transmission, etc.)

Applications for consideration of equipment products for inclusion on the acceptable brands list are available from: Mr. Edward Andersen, Procurement Analyst, Department of Citywide Administrative Services, Office of Citywide Procurement, 1 Centre Street, 18th Floor, New York, NY 10007. (212) 669-8509.

DESIGN & CONSTRUCTION

CONTRACT

■ SOLICITATIONS

 $Construction \ / \ Construction \ Services$

122 COMMUNITY CENTER CODE RENOVATION AND NEW ADDITION - MANHATTAN - Competitive Sealed Bids - PIN# 85012B0107 - DUE 08-30-12 AT 2:00 P.M. - PROJECT NO.: PV467-122/DDC PIN: 8502012PV0019C. There will be an optional pre-bid walk-thru on Tuesday, August 14, 2012 at the 122 Community Center located at 150 First Avenue, Manhattan, NY 10009. Special Experience Requirements.

This contract is subject to the Project Labor Agreement ("PLA") entered into between the City and the Building and Construction Trades Council of Greater New York ("BCTC") affiliated Local Unions. For further information, See Volume 2 of the Bid Documents.

This contract is part of a Multi-Agency Pilot Program in which the City's Standard Construction Contract provisions concerning Delay Damages have been revised altering the allocation of the risk of projects delays, to allow contractors appropriate compensation for certain delays that are reasonably considered to be the City's responsibility. Vendor Source ID#: 80900.

Bid documents are available at: http://www.nyc.gov/buildnyc This bid solicitation includes M/WBE participation goal(s) for subcontracted work. For the M/WBE goals, please visit our website at www.nyc.gov/buildnyc see "Bid Opportunities." For more information about M/WBE certification, please call 311 or go to www.nyc.gov/getcertified.

Use the following address unless otherwise specified in notice, to secure, examine or submit bid/proposal documents, vendor pre-qualification and other forms; specifications/ blueprints; other information; and for opening and reading of bids at date and time specified above. Department of Design and Construction, 30-30 Thomson Avenue, 1st Floor, Long Island City, NY

11101. Ben Perrone (718) 391-2200; Fax: (718) 391-2615.

☞ jy26

ECONOMIC DEVELOPMENT CORPORATION

CONTRACTS

■ SOLICITATIONS

Goods & Services

EVENT ORGANIZER, HUNTS POINT FOOD FESTIVAL - Request for Proposals - PIN# 5305-0 -DUE 08-24-12 AT 4:00 P.M. - New York City Economic Development Corporation ("NYCEDC") is seeking an event organizer to organize and operate a food-related public event in the parking lot of the New Fulton Fish Market located at 800 Food Center Drive in the Hunts Point neighborhood of the Bronx that would draw attendees from the local community, the Bronx and the rest of New York City. The proposed food-related public event should build on the vibrant history of street food vending in the Hunts Point area, as well as take momentum from other food-related happenings around the City such as food festivals, food truck events, weekly farmers and producers markets, and prepared foods pop-up stands. The event could include, but is not limited to, food trucks, pop-up stands, prepared foods stands, restaurant stands, other retail food sales, local and/or regional food-related vendors, cooking demonstrations, agriculture education, nutrition education, and related activities. NYCEDC encourages creative event concepts that can be implemented on a short timeframe, as soon as fall

Companies that have been certified with the New York City Department of Small Business Services as Minority and Women Owned Business Enterprises ("M/WBE") are strongly encouraged to apply. To learn more about M/WBE certification and NYCEDC's M/WBDE program, please visit http://www.nycedc.com/opportunitymwdbe.

Respondents may submit questions and/or request clarifications from NYCEDC no later than 4:00 P.M. on Monday, August 6, 2012. Questions regarding the subject matter of this RFP should be directed to HuntsPointFoodFestivalRFP@nycedc.com. Answers to all questions will be posted by Tuesday, August 14, 2012, to www.nycedc.com/RFP.

Please submit three (3) sets of your proposal.

Use the following address unless otherwise specified in notice, to secure, examine or submit bid/proposal documents, vendor pre-qualification and other forms; specifications/blueprints; other information; and for opening and reading of bids at date and time specified above.

Economic Development Corp., 110 William Street, 6th Floor,
New York, NY 10038. Maryann Catalano (212) 312-3969;

Fax: (212) 312-3918;

HuntsPointFoodFestivalRFP@nycedc.com

☞ jy26

OFFICE OF EMERGENCY **MANAGEMENT**

AWARDS

Services (Other Than Human Services)

CITYWIDE ASSET AND LOGISTICS MANAGEMENT SYSTEM (CALMS) - Competitive Sealed Proposals -Judgment required in evaluating proposals -PIN# 01712P0001 – AMT: \$99,435.00 – TO: Ecology and Environment, Inc., 368 Pleasant View Drive, Lancaster, NY 14086. Pursuant to the Procurement Policy Board (PPB) Rules, Section 3-03, Competitive Sealed Proposal Method, the New York City Office of Emergency Management (NYCOEM) has awarded a contract to Ecology and Environment, Inc., located at 368 Pleasant View Drive, Lancaster, NY 14086, for the provision of hosting and maintenance of the Citywide Asset and Logistics Management System (CALMS).

The contract term shall be from July 1, 2012 through June 30, 2013, with two, two-year options to renew.

☞ jy26

HEALTH AND HOSPITALS CORPORATION

The New York City Health and Hospitals Corporation is regularly soliciting bids for supplies and equipment at its Central Purchasing Offices, 346 Broadway, New York City, Room 516, for its Hospitals and Diagnostic and Treatment Centers. All interested parties are welcome to review the bids that are posted in Room 516 weekdays between 9:00 a.m. and 4:30 p.m. For information regarding bids and the bidding process, please call (212) 442-4018.

j1-d31

■ SOLICITATIONS

 $Services\ (Other\ Than\ Human\ Services)$

FINANCIAL ADVISORY SERVICES – Request for Proposals – PIN# DF001 – DUE 08-24-12 – The RFP will be available on the HHC website under the category of "contracting opportunities," (http://www.nyc.gov/html/hhc/html/contracting/contracting/shtml)

Use the following address unless otherwise specified in notice, to secure, examine or submit bid/proposal documents, vendor pre-qualification and other forms; specifications/ blueprints; other information; and for opening and reading of bids at date and time specified above.

Health and Hospitals Corporation, 160 Water Street,
Room 1012, New York, NY 10038.

Paulene Lok (212) 458-7723; Paulene.Lok@nychhc.org

☞ jy26

HEALTH AND MENTAL HYGIENE

AGENCY CHIEF CONTRACTING OFFICER

■ SOLICITATIONS

Human/Client Services

NEW YORK/NY III SUPPORTED HOUSING ${\color{red} \textbf{CONGREGATE}} - \textbf{Competitive Sealed Proposals} - \textbf{Judgment}$

CONGREGATE – Competitive Sealed Proposals – Judgment required in evaluating proposals – PIN# 81608P0076300R0X00-R – DUE 09-18-12 AT 4:00 P.M. – The Department is issuing a RFP to establish 3,000 units of citywide supportive housing in newly constructed or rehabilitated single-site buildings for various homeless populations pursuant to the New York III Supported Housing agreement. The subject RFP will be open-ended and proposals will be accepted on an on-going basis. The RFP is available on-line at available on-line at http://www.nyc.gov/html/doh/html/acco/acco-rfp-nynycongregate-

20070117-form.shtml. A pre-proposal conference was held on March 6, 2007 at 2:00 P.M. at 125 Worth Street, 2nd Floor Auditorium, New York, N.Y. Any questions regarding this RFP must be sent in writing in advance to Contracting Officer at the above address or e-mailed to the above address. All proposals must be hand delivered at the Agency Chief Contracting Officer, Gotham Center, CN#30A, 42-09 28th Street, 17th Floor, Queens, NY 11101-4132, no later than September 18, 2012.

As a minimum qualification requirement for (1) the serious and persistent mentally ill populations, the proposer must be incorporated as a not-for-profit organization, and (2) for the young adult populations, the proposer must document site control and identify the source of the capital funding and being used to construct or renovate the building.

Use the following address unless otherwise specified in notice, to secure, examine or submit bid/proposal documents, vendor pre-qualification and other forms; specifications/ blueprints; other information; and for opening and reading of bids at date and time specified above.

Health and Mental Hygiene, ACCO, Gotham Center, CN#30A, 42-09 28th Street, 17th Floor, Queens, NY 11101-4132.

Huguette Beauport (347) 396-6633; hbeaupor@health.nyc.gov

a6-s17

HOUSING AUTHORITY

PURCHASING

SOLICITATIONS

Goods

SCO_GROUNDS MAINTENANCE SUPPLIES Competitive Sealed Bids – RFQ# 29749 GV – DUE 08-23-12 AT 10:35 A.M.

Use the following address unless otherwise specified in xamine or submit bid/proposal docume vendor pre-qualification and other forms; specifications/ blueprints; other information; and for opening and reading of

bids at date and time specified above.

Housing Authority, 23-02 49th Avenue, 5th Floor SCOD

Long Island City, NY 11101. Bid documents available via internet ONLY:

 $http://www.nyc.gov/html/nycha/html/business/goods_materials.$

Gerard Valerio (718) 707-5929; Fax: (718) 707-5262;

valeriog@nycha.nyc.gov

☞ jy26

INFORMATION TECHNOLOGY AND **TELECOMMUNICATIONS**

EXECUTIVE DIVISION

■ SOLICITATIONS

Goods & Services

TELECOMMUNICATION SERVICES, EQUIPMENT AND MAINTENANCE ASSOCIATED WITH THE PBX AT 40 RECTOR STREET – Negotiated Acquisition – PIN# 85807N0001CNVN002 – DUE 07-31-12 AT 3:00 P.M. – DoITT intends to enter into negotiations with Rockefeller Group Technology Solutions, Inc. (RGT) to provide what is known as "shared tenant telecommunication services" at 40 Rector Street through the use of RGT owned and operated on-site PBX equipment with automatic call distribution and Voice Mail System. RGT also provides PBX station equipment, voice mailboxes and all local intra-LATA and long distance services

Any firm which believes it can provide the required services in such procurement in the future is invited to express interest via email to acco@doitt.nyc.gov by July 31, 2012, 3:00

The services cannot be timely procured through competitive sealed bidding or competitive sealed proposals. DoITT is utilizing the Negotiated Acquisition Extension procurement source method to provide the services in order to continue to provide uninterrupted service.

Use the following address unless otherwise specified in notice, to secure, examine or submit bid/proposal documents, vendor pre-qualification and other forms; specifications/ blueprints; other information; and for opening and reading of bids at date and time specified above.

Department of Information Technology and Telecommunications, 255 Greenwich St., 9th Floor, New York, NY 10007. Anne Cody (212) 788-6276; Fax: (212) 788-6489; acody@doitt.nyc.gov

jy24-30

TRIBOROUGH BRIDGE & TUNNEL **AUTHORITY**

SOLICITATIONS

 $Construction \, / \, Construction \, \, Services$

FACILITY WIDE ELECTRICAL UPGRADE AND VENT BLDG. SWITCHGEAR AND MOTOR CONTROLS CENTER REPLACEMENT AT QUEENS MIDTOWN TUNNEL - Competitive Sealed Bids - PIN# QM3000000000– DUE 09-06-12 AT 3:00 P.M. – A site tour is scheduled for 8/3/12 at 9:30 A.M. Please contact Brian Bajor, Senior Contract Manager at (646) 376-0250 or send an email to BBajor@mtabt.org no later than 48 hours prior to tour.

Use the following address unless otherwise specified in notice, to secure, examine or submit bid/proposal documents, vendor pre-qualification and other forms; specifications/ blueprints; other information; and for opening and reading of bids at date and time specified above.

Triborough Bridge and Tunnel Authority, 2 Broadway, 24th Floor, New York, NY 10004. Victoria Warren (646) 252-7092; Fax: (646) 252-7077;

vprocure@mtabt.org

☞ jy26

AGENCY RULES

TAXI AND LIMOUSINE COMMISSION

■ NOTICE

Notice of Promulgation of Rules

Notice is hereby given in accordance with section 1043(b) of the Charter of the City of New York ("Charter") that the Taxi and Limousine Commission ("TLC") promulgates rules regarding fares applicable to Taxicabs and Street Hail Liveries

These rules are promulgated pursuant to sections 1043, 2303(b) and 2304 of the Charter.

On July 9, 2012, a public hearing on the rules was held by the TLC at the TLC's offices at 33 Beaver St., 19th Floor, New York, New York. These rules were approved at the TLC's public Commission Meeting held on July 12, 2012. These rules will take effect September 4, 2012

Statement of Basis and Purpose of Rule

This rule amends the Taxi and Limousine Commission's rules governing fares charged in taxicabs and street hail liveries. The Commission's authority to make this rule is found in sections 2303 and 2304 of the New York City Charter and section 19-503 of the New York City Administrative Code.

The Commission held hearings on May 31, 2012 and July 9, 2012 at which it received evidence regarding rates of fare. These rules reflect evidence and testimony gathered at the hearings.

The rules:

- Increase fares in taxicabs and street hail liveries by an amount that the TLC estimates will be the
- equivalent of 17% for the average passenger The TLC plans to select a health care assistance entity to provide driver health care and disability coverage. Drivers will pay for the coverage through a deduction of 6 cents per trip for all trips. Funds will be collected in the following manner; T-PEP vendors will charge Owners 6 cents per trip, and owners will pass this cost on to Drivers by deducting the sum from Drivers' credit card receipts
- Clarify that taxicab markings will be provided only on the Commission's Web site rather than also set forth in the Rules. This will allow more streamlined updating.

New material is underlined. [Material inside brackets indicates deleted material.]

Section 1. Subdivision (c) of section 52-04 of Title 35 of the Rules of the City of New York is amended to read as follows:

- (c) Powers and Duties with Respect to Rate-Setting
- The Commission will have the power and duty to set and enforce rates of fare to be charged and collected.

- The Commission will prescribe, revise and regulate (2)reasonable rates of fare that may be charged and collected for each type of service rendered.
- [In determining the rates of fare, the Commission] Not later than the end of April of every odd-numbered year, the Chairperson shall prepare a report assessing the adequacy of the current fares established under Section 58-26 of these Rules. Such report may consider all relevant facts, including the following: (3)
 - (i) The time and distance of travel;
 - (ii) The character of the service provided;
 - (iii) The gross revenues derived from operation;
 - The net return derived from operation; (iv)
 - (v) The expenses of operation including the income of drivers or operators;
 - The return upon capital actually (vi) expended and the need to reserve some income for surplus and contingencies;
 - (vii) The number of passengers transported;
 - (viii) The effect of fares on the public and in relation to the fares for other forms of public transportation;-
 - (ix) The fares and practices with respect to similar services in other cities of the United States[.];
 - Changes in economic circumstances of drivers of Taxicabs since the previous adjustment in the rate of fare.

Such report shall contain a recommendation as to whether the rate of fare should be adjusted, and if so shall contain a recommendation as to the range of adjustment which would be appropriate in light of the foregoing factors and other factors deemed relevant. Such report must be published in the City Record.

- (4)[The Commission may not change the rates of fare except after holding a public hearing at which evidence will be taken and considered.] Not later than the end of April of every odd-numbered year, the Chairperson shall prepare a report assessing the adequacy of the leasecaps established under section 58-21 of these Rules. Such report shall consider all relevant facts, including:
 - (i) The expenses of operation of medallion owners and their agents;
 - (ii) Practices with respect to similar services in other cities in the United States;
 - (iii) Retention of experienced drivers;
 - (iv) Changes in economic circumstances of medallion owners since the previous adjustment in the lease caps;
 - The economic condition of the taxi (v) industry including such factors as the prevailing and projected (i) real estate taxes and sewer and water rates, (ii) gross operating maintenance costs (including insurance rates, governmental fees, cost of fuel and labor), (iii) costs and availability of financing (including effective rates of interest), (iv) over-all supply of drivers and passengers
 - (vi) Relevant data from the current and projected cost of living indices for the New York-northern New Jersey-Long Island area;

Such other data as may be made available

(vii)

to it including but not limited to cost of liability insurance for vehicles, cost of nofault insurance, cost of fire insurance, cost of liability insurance for the facility, cost of garage equipment, cost of workers' compensation insurance for employees, cost of workers' compensation insurance for non-employee drivers mandated by state statute, cost of maintenance for garage equipment, cost of routine vehicle maintenance, cost of repairing damage to vehicles, cost of dispatchers, cost of managers, cost of mechanics, cost of accountants, cost of drivers to take vehicles to inspection, cost of office support staff, cost of rent, cost of electricity, cost of cleaning, cost of building fuel (gas or oil), cost of real estate taxes, cost of water and sewer taxes, costs of city permits such as for welding or paint shops or necessary facility renovation, costs of workers compensation insurance for employees, costs of social security contribution for employees, cost of taxes, including but not limited to Commercial Motor Vehicle Tax, cost of banking fees, cost of loan maintenance and payments, cost of loan origination fees, cost of telephone and internet access, cost of security, cost of IT including computer systems and internal networks, cost of maintaining computer equipment, cost of software and programming, cost of payments to

medallion owners, legal services, accounting. services, towing fees, life and medical insurance for employees, cost of processing EZ-Pass® requirements, cost of processing credit card payments, cost of office supplies, cost of garage supplies, cost of parts, including oils, washer fluid and miscellaneous items needed by mechanics, cost of vehicles, and cost of settlements for driver accidents.

Such report shall contain a recommendation as to whether the lease caps should be adjusted, and if so shall contain a recommendation as to the range of adjustment which would be appropriate in light of the foregoing factors and other factors deemed relevant. Such report must be published in the City Record.

(5) Not later than the end of July of every oddnumbered year, the Commission shall hold a public
hearing on the reports prepared pursuant to
paragraphs (3) and (4) of this subdivision. In
determining the rates of fare and the leasecap
rates, the Commission may consider all relevant
facts, including the facts described in such reports
and the facts described in paragraphs (3) and (4) of
this subdivision.

Section 2. Paragraph (5) of subdivision (c) of section 58-21of Title 35 of the Rules of the City of New York is amended to add a new subparagraph (viii), to read as follows:

(viii) In addition to these charges, an Owner can deduct from credit card receipts payable to the Driver amounts retained by or payable to the T-PEP Provider, pursuant to the T-PEP Provider's contract with the Commission, provided that

A. such amounts are provided for by contract between the T-PEP Provider and the Commission or by rule of the Commission;
B. such amounts are dedicated for the purpose of providing healthcare services and disability coverage for drivers; and
C. such amounts do not exceed \$0.06 per trip.

Section 3. Paragraphs (1) and (2) of subdivision (f) of section 58-21 of Title 35 of the Rules of the City of New York are amended to read as follows:

- (1) For any lease of a Taxicab (vehicle and Medallion), an Owner (or Owner's Agent) must pay a Driver in cash, on a daily basis, the total amount of all credit card payments made during the Driver's shift, less the \$.06 per trip driver health surcharge described in subdivision 58-21(k);
- (2) For any lease not described in subparagraph (1), an Owner (or Owner's Agent) must pay the Driver in cash, on no less than a weekly basis, the total amount of all credit card payments made during that period, less the \$.06 per trip driver health surcharge described in subdivision 58-21(k).

Section 4. Subdivision (f) of section 58-21 of Title 35 of the Rules of the City of New York is amended by adding a new paragraph (5), to read as follows:

(5) An Owner can deduct from credit card receipts payable to the Driver amounts retained by or payable to the T-PEP Provider, pursuant to the T-PEP Provider's contract with the Commission, provided that

(i) such amounts are provided for by contract between the T-PEP Provider and the Commission or by rule of the Commission;

(ii) such amounts are dedicated for the purpose of providing healthcare services and disability coverage for drivers; and (iii) such amounts do not exceed \$0.06 per trip.

Section 5. Subdivisions (a) and (b) of section 58-26 of Title 35 of the Rules of the City of New York are amended to read as follows:

- (a) Metered Rate of Fare.
- (1) Metered Rate of Fare. The rate of fare for Taxicabs is as follows, regardless of the number of passengers or stops:
 - (i) The charge for the initial unit is \$2.50
 - (ii) The charge for each additional unit is [.40] .50
 - (iii) The unit of fare is:
 - A. One-fifth of a mile, when the Taxicab is traveling at 12 miles an hour or more; or
 - B. 60 seconds (at a rate of \$[.40] .50 per minute), when the Taxicab is traveling at less than 12 miles an hour.
 - (iv) The Taximeter must combine fractional measures of distance and time in accruing a unit of fare. Any combination of distance or time specified in paragraph (iii) above must be computed by the Taximeter in accordance with Handbook 44 of the National Institute of Standards and Technology.
 - (v) The fare must include pre-assessment of the unit currently being accrued; the amount due can therefore include a full

unit charge for a final, fractional unit.

- (2) Surcharges. In addition to the metered rate of fare, Taxicabs will add the following surcharges, except where surcharges are specifically exempted:
 - (i) A rush hour surcharge of \$1.00 for all trips beginning on a weekday after 4:00 P.M. and before 8:00 P.M.; this surcharge will not be applied on legal holidays
 - (ii) A nighttime surcharge of \$.50 for all trips beginning after 8:00 P.M. and before 6:00 A.M.
- (3) MTA Tax. The MTA Tax must be charged on any trip that starts in New York City and ends in any of the following:
 - (i) New York City
 - (ii) Dutchess County
 - (iii) Nassau County
 - (iv) Orange County
 - (v) Putnam County
 - (vi) Rockland County
 - (vii) Suffolk County
 - (viii) Westchester County
- (b) Flat Rates from Kennedy Airport.
- (1) Flat Fare Rate to Manhattan. The fare for a trip between Kennedy Airport and Manhattan will be a Flat Rate of \$[45]52, plus any tolls.
 - $\begin{array}{ccc} \hbox{(i)} & & \hbox{NO surcharge will be added to this Flat} \\ & & \hbox{Rate.} \end{array}$
 - $\begin{array}{ll} \hbox{(ii)} & \quad \ \ \, \hbox{The MTA Tax must be charged in} \\ \hbox{addition to the Flat Rate}. \end{array}$
 - (iii) The Taximeter must reflect that this trip is a Flat Rate fare.
- (2) Calculating Fare for Multiple Stops to Manhattan. If passengers request multiple stops on a trip from Kennedy Airport to Manhattan, the fare will be determined as follows:
 - (i) The first stop in Manhattan is paid as required by paragraph (1) of this subdivision (a Flat Rate fare of \$[45]52 plus tolls plus the MTA Tax).
 - (ii) The Taximeter is then turned on as if for a new trip and a new fare is calculated as a regular metered trip.
 - (iii) The total metered fare (plus any surcharge) is paid at the last stop by the remaining passenger.
 - (iv) No fare is due at the time any other passengers are dropped off between the first and last passenger.
 - (v) Example: if three passengers request stops at 42nd St., 18th St. and 4th St.:
 - A. \$[45.50] <u>52.50</u> will be collected at 42nd St.
 - B. The Taximeter will be turned on at that point
 - C. When the second passenger exits at 18th St., the Taximeter remains on and no money is paid to the Driver.
 - D. The passenger dropped off at 4th St. must pay the fare on the Taximeter
- (3) Metered Fare to Boroughs Other Than Manhattan.
 All trips between Kennedy Airport and a borough other than Manhattan are governed by the metered rate of fare as set forth in §58-26(a).
- (4) Chairperson's Right to Suspend this Provision. The Chairperson is authorized to suspend the enforcement of this provision at any time, if in the judgment of the Chairperson such a suspension is necessary to preserve adequate levels of service to and from Kennedy Airport.

Section 6. Paragraph (3) of subdivision (d) of section 58-26 of Title 35 of the Rules of the City of New York is amended to read as follows:

- (3) For a trip to Newark Airport the fare will be the sum of the following amounts:
 - (i) The amount shown on the Taximeter, plus
 - $(ii) \hspace{1cm} A \ surcharge \ of \ \$[15.00] \\ \underline{17.50}, \ plus$
 - (iii) All necessary tolls to and from the

Section 7. Subdivision (a) of section 58-32 of Title 35 of the Rules of the City of New York is amended to read as follows:

- (a) Approved Exterior Markings.
- (1) An Owner of a Taxicab must apply to the exterior of

the Taxicab [the following] markings approved by the Commission[:

- (i) Two Taxicab logo decals
- (ii) Two rate of fare decals

(2)

- (iii) Two Medallion number decals
- (iv) Two checkerboard stripe decals]
- An Owner of a Taxicab must obtain the approved Taxicab markings from a person or entity authorized by the Commission to print and distribute the decals. A depiction of the decals and a list of persons authorized to print and distribute the decals will be available on the Commission's website and/or through other means determined by the Commission and announced on its website.
- (3) Authorized Stand-by vehicles must display SBV number decals in lieu of the Medallion number decals.

Section 8. Subdivisions (a) and (b) of section 82-26 of Title 35 of the Rules of the City of New York are amended to read as follows:

- (a) Metered Rate of Fare When Accepting Passengers by
- (1) Metered Rate of Fare. The rate of fare for Street Hail Liveries for Passengers in Hail Trips is as follows, regardless of the number of passengers or stops:
 - (i) The charge for the initial unit is \$2.50
 - (ii) The charge for each additional unit is \$[.40].50
 - (iii) The unit of fare is:
 - A. One-fifth of a mile, when the Street Hail Livery is traveling at 12 miles an hour or more; or
 - B. 60 seconds (at a rate of \$[.40]
 .50 per minute), when the Street
 Hail Livery is traveling at less
 than 12 miles an hour.
 - (iv) The Taximeter must combine fractional measures of distance and time in accruing a unit of fare. Any combination of distance or time specified in paragraph (iii) above must be computed by the Taximeter in accordance with Handbook 44 of the National Institute of Standards and Technology.
 - (v) The fare must include pre-assessment of the unit currently being accrued; the amount due can therefore include a full unit charge for a final, fractional unit.
- (2) Surcharges. In addition to the metered rate of fare, Street Hail Liveries will add the following surcharges for Hail Trips, except where surcharges are specifically exempted:

(i)A rush hour surcharge of \$1.00 for all trips beginning on a weekday after 4:00 P.M. and before 8:00 P.M.; this surcharge will not be applied on legal holidays

(ii)A nighttime surcharge of \$.50 for all trips beginning after 8:00 P.M. and before 6:00 A.M.

- (3) MTA Tax. The MTA Tax must be charged on any Hail Trip that starts in New York City and ends in any of the following:
 - (i) New York City;
 - (ii) Dutchess County;
 - (iii) Nassau County;
 - (iv) Orange County;
 - (v) Putnam County;

Rockland County;

(vii) Suffolk County;

(vi)

(b)

- (viii) Westchester County.
- Flat Rates to Kennedy Airport.
- (1) Flat Fare Rate from Manhattan. The fare for a Hail Trip to Kennedy Airport from a location in Manhattan which is in the Hail Zone will be a Flat Rate of \$[45]52, plus any tolls.
 - $\begin{array}{ccc} \hbox{(i)} & & \hbox{NO surcharge will be added to this Flat} \\ \hbox{Rate.} & & \end{array}$
 - $\begin{array}{c} \hbox{(ii)} & \quad \hbox{The MTA Tax must be charged in} \\ \hbox{addition to the Flat Rate}. \end{array}$
 - (iii) The Taximeter must reflect that this trip is a Flat Rate fare.
- (2) Metered Fare from Boroughs Other Than Manhattan. All Hail Trips to Kennedy Airport from a borough other than Manhattan are governed by

the metered rate of fare as set forth in §82-26(a).

Chairperson's Right to Suspend this Provision. The Chairperson is authorized to suspend the enforcement of this provision at any time, if in the (3) judgment of the Chairperson such a suspension is necessary to

Section 9. Paragraph (3) of subdivision (d) of section 82-26 of Title 35 of the Rules of the City of New York is amended to read as follows:

- For a trip to Newark Airport the fare will be the sum of the following amounts:
 - (i) The amount shown on the Taximeter, plus $\,$
 - (ii) A surcharge of \$[15.00] 17.50, plus
 - (iii) All necessary tolls to and from the destination

SPECIAL MATERIALS

COLLECTIVE BARGAINING

NOTICE

NOTICE OF PETITION REQUESTING AN AMENDMENT TO CERTIFICATION

This notice acknowledges that the New York City Office of Collective Bargaining is in receipt of the Petition Requesting an Amendment to Certification described below:

MATA OBERLENDER

PALUSZEK

05/24/12

05/23/12

YES

PATRICIA B 80609 RONALD L 10026 MITCHELL J 95005

\$34238.0000 \$97560.0000 \$133282.0000

NO YES

RESIGNED

04/29/12 06/03/12

01/22/12

DATE: July 16, 2012

DOCKET #: AC-68-12

PETITIONER:

District Council 37, AFSCME, AFL-CIO, 125 Barclay Street, New York, NY 10007

Petition Requesting an Amendment to

Certification

AMENDMENT REQUESTED:

Amend Certification No. 46D-75 to add College Aid Level II (Information Technology) and Level III (Information Technology Fellow) (Title Code No. 10209)

EMPLOYER:

RECEIVED:

City of New York, represented by the Office of Labor Relations, 40 Rector Street, New York, NY 10006.

BOARD OF CERTIFICATION Karine Spencer DIRECTOR OF REPRESENTATION

WILLIAMS

WILLIAMS

CALVIN

JAMEL

06664

\$14.9000

\$9.2100

APPOINTED

APPOINTED

CHANGES IN PERSONNEL								
CHANGES	IN PER	S	ONNE	L				
	DEPT OF PARKS & RECREATION							
			FOR PER	RIOD ENDING 06/2	2/12			
			TITLE	•	•			
NAME			NUM	SALARY	ACTION	PROV	EFF DATI	
PERSAUD	SAMUEL	J	81307	\$8.1000	APPOINTED	YES	05/29/12	
POMPEY	COURTNEY	W	90641	\$33662.0000	APPOINTED	YES	04/22/12	
PORTER	TYRONE		80633	\$9.2100	APPOINTED	YES	05/16/12	
POWELL	MICHAEL		91406	\$11.1100	APPOINTED	YES	06/07/12	
PRATTIS	RASHAD	J	81307	\$8.1000	APPOINTED	YES	05/29/12	
PREMUS	JANET	M	60440	\$49824.0000	INCREASE	YES	06/03/12	
PRICE	DANIEL		81307	\$8.1000	APPOINTED	YES	05/29/12	
PRIMERANO	LAUREN		60440	\$64000.0000	APPOINTED	YES	06/13/12	
PTOMEY	THEOPRIS	υ	81307	\$8.1000	APPOINTED	YES	05/29/12	
PUGH	NAJEE	Α	81307	\$8.1000	APPOINTED	YES	05/29/12	
QUINN	KELLY		80633	\$9.2100	APPOINTED	YES	05/23/12	
RAMIREZ	CYNTHIA		81307	\$8.1000	APPOINTED	YES	05/29/12	
RAVENELL	RICKY	T	81307	\$8.1000	APPOINTED	YES	05/29/12	
REDMOND	D ASIA	Q	81307	\$8.1000	APPOINTED	YES	05/29/12	
REID	MAKEILA	I	81307	\$8.1000	APPOINTED	YES	05/29/12	
RESTO	BRENDA		80633	\$9.2100	APPOINTED	YES	05/23/12	
REYNOLDS	DANIEL	P	81310	\$80000.0000	INCREASE	YES	06/10/12	
REYNOLDS	DANIEL	P	81310	\$42092.0000	APPOINTED	NO	06/10/12	
RIAZ	KIANAT		81307	\$8.1000	APPOINTED	YES	05/29/12	
RICHARDS	SEEJAY	C	81307	\$8.1000	APPOINTED	YES	05/29/12	
RICKETTS	DAWNISA	R	80633	\$9.2100	APPOINTED	YES	05/17/12	
ROBINSON	QAWI	L	81307	\$8.1000	APPOINTED	YES	05/29/12	
ROBINSON	GARY		91406	\$11.1100	APPOINTED	YES	06/07/12	
ROBINSON	SHALISHA	P	81307	\$8.1000	APPOINTED	YES	05/29/12	
ROBINSON	TERESA	D	80633	\$9.2100	APPOINTED	YES	05/11/12	
ROBLES BIDO	FELIX	G	90641	\$14.0200	APPOINTED	YES	06/06/12	
RODRIGUEZ	JASMINE		81307	\$8.1000	APPOINTED	YES	05/29/12	
ROGERS	ELIZABET		60440	\$49824.0000	RETIRED	YES	06/05/12	
ROMAN JR.II	HENRY		90641	\$14.0200	APPOINTED	YES	06/11/12	
ROWE	BRANDAN	E	81307	\$8.1000	APPOINTED	YES	05/29/12	
SAMA	ANTHONY	J	1002A	\$70000.0000	INCREASE	YES	06/03/12	
SAMUEL	SUSAN	Α	80633	\$9.2100	APPOINTED	YES	05/18/12	
SAMUELS	MICHAEL		81307	\$8.1000	APPOINTED	YES	05/29/12	
SANCHEZ	CHRISTOP	Α	81307	\$8.1000	APPOINTED	YES	05/29/12	
SANCHEZ	JOSE		81307	\$8.1000	APPOINTED	YES	05/29/12	
SANTAMARIA	NESTOR		81307	\$8.1000	APPOINTED	YES	05/29/12	
SANTANA	JAIMIE	L	81307	\$8.1000	APPOINTED	YES	05/29/12	
SCARBOROUGH	SHAKILAH	Y	81307	\$8.1000	APPOINTED	YES	05/29/12	
SCHIRALDI	NICHOLAS	J	81307	\$8.1000	APPOINTED	YES	05/29/12	
SCHMIDT	STEVEN	F	81106	\$44051.0000	INCREASE	YES	06/03/12	
SCRUGGS	DAVIN	L	81307	\$8.1000	APPOINTED	YES	05/29/12	
SDAO	JOSEPH		34202	\$78740.0000	RETIRED	NO	06/14/12	
SEGURE	YOLANDA		80633	\$9.2100	APPOINTED	YES	05/24/12	
SESSOMS	QUESTON	D	81307	\$8.1000	APPOINTED	YES	05/29/12	
CHEDNEDD	HENDY	-	01207	¢9 1000	ADDOTMED	VEC	05/20/1	

			FOR PE	F PARKS & RECREAT RIOD ENDING 06/22			
NAME			TITLE NUM	SALARY	ACTION	PROV	EFF DATE
PERSAUD POMPEY	SAMUEL COURTNEY	J	81307 90641	\$8.1000 \$33662.0000	APPOINTED APPOINTED	YES	05/29/12 04/22/12
PORTER	TYRONE	**	80633	\$9.2100	APPOINTED	YES	05/16/12
POWELL PRATTIS	MICHAEL RASHAD	J	91406 81307	\$11.1100 \$8.1000	APPOINTED APPOINTED	YES YES	06/07/12 05/29/12
PREMUS	JANET	M	60440	\$49824.0000	INCREASE	YES	06/03/12
PRICE PRIMERANO	DANIEL LAUREN		81307 60440	\$8.1000 \$64000.0000	APPOINTED APPOINTED	YES YES	05/29/12 06/13/12
PTOMEY PUGH	THEOPRIS NAJEE	U A	81307 81307	\$8.1000 \$8.1000	APPOINTED APPOINTED	YES YES	05/29/12 05/29/12
QUINN	KELLY		80633	\$9.2100	APPOINTED	YES	05/23/12
RAMIREZ RAVENELL	CYNTHIA RICKY	т	81307 81307	\$8.1000 \$8.1000	APPOINTED APPOINTED	YES YES	05/29/12 05/29/12
REDMOND	D ASIA MAKEILA	Q I	81307 81307	\$8.1000	APPOINTED APPOINTED	YES YES	05/29/12
REID RESTO	BRENDA		80633	\$8.1000 \$9.2100	APPOINTED	YES	05/29/12 05/23/12
REYNOLDS REYNOLDS	DANIEL DANIEL	P P	81310 81310	\$80000.0000 \$42092.0000	INCREASE APPOINTED	YES NO	06/10/12 06/10/12
RIAZ	KIANAT	_	81307	\$8.1000	APPOINTED	YES	05/29/12
RICHARDS RICKETTS	SEEJAY DAWNISA	C R	81307 80633	\$8.1000 \$9.2100	APPOINTED APPOINTED	YES YES	05/29/12 05/17/12
ROBINSON ROBINSON	QAWI GARY	L	81307 91406	\$8.1000 \$11.1100	APPOINTED APPOINTED	YES YES	05/29/12 06/07/12
ROBINSON	SHALISHA		81307	\$8.1000	APPOINTED	YES	05/29/12
ROBINSON ROBLES BIDO	TERESA FELIX	D G	80633 90641	\$9.2100 \$14.0200	APPOINTED APPOINTED	YES YES	05/11/12 06/06/12
RODRIGUEZ ROGERS	JASMINE ELIZABET		81307 60440	\$8.1000 \$49824.0000	APPOINTED RETIRED	YES YES	05/29/12
ROMAN JR.II	HENRY		90641	\$14.0200	APPOINTED	YES	06/05/12 06/11/12
ROWE SAMA	BRANDAN ANTHONY	E J	81307 1002A	\$8.1000 \$70000.0000	APPOINTED INCREASE	YES YES	05/29/12 06/03/12
SAMUEL	SUSAN	A	80633	\$9.2100	APPOINTED	YES	05/18/12
SAMUELS SANCHEZ	MICHAEL CHRISTOP	A	81307 81307	\$8.1000 \$8.1000	APPOINTED APPOINTED	YES YES	05/29/12 05/29/12
SANCHEZ SANTAMARIA	JOSE NESTOR		81307 81307	\$8.1000 \$8.1000	APPOINTED APPOINTED	YES YES	05/29/12 05/29/12
SANTANA	JAIMIE	L	81307	\$8.1000	APPOINTED	YES	05/29/12
SCARBOROUGH SCHIRALDI	SHAKILAH NICHOLAS	Y J	81307 81307	\$8.1000 \$8.1000	APPOINTED APPOINTED	YES YES	05/29/12 05/29/12
SCHMIDT	STEVEN	F	81106	\$44051.0000	INCREASE	YES	06/03/12
SCRUGGS SDAO	DAVIN JOSEPH	L	81307 34202	\$8.1000 \$78740.0000	APPOINTED RETIRED	YES NO	05/29/12 06/14/12
SEGURE SESSOMS	YOLANDA QUESTON	D	80633 81307	\$9.2100 \$8.1000	APPOINTED APPOINTED	YES YES	05/24/12 05/29/12
SHEPHERD	HENRY	S	81307	\$8.1000	APPOINTED	YES	05/29/12
SHIPMAN SHORES	MICHAEL CHAD		12158 10209	\$52000.0000 \$12.9600	INCREASE APPOINTED	YES YES	06/03/12 06/04/12
SIMONETTI JR	LOUIS	F	92510	\$292.0800	TRANSFER	NO	06/03/12
SIMUEL SLATER	TE-SEAN JILL	E	81307 13632	\$8.1000 \$75000.0000	APPOINTED INCREASE	YES YES	05/29/12 06/03/12
SMALLS SMITH	ZAIRE ALBERT	G L	81307 80633	\$8.1000 \$9.2100	APPOINTED RESIGNED	YES YES	05/29/12 06/10/12
SMITH	ANDRE	J	90641	\$14.0200	APPOINTED	YES	06/11/12
SMITH SMITH	TERRY THELMA	E	80633 80633	\$9.2100 \$9.2100	APPOINTED APPOINTED	YES YES	06/01/12 05/18/12
SOLIS	JOSE	I	80633	\$9.2100	APPOINTED	YES	05/17/12
SOTO SPANN	SAMUEL KEVIN		81307 81307	\$8.1000 \$8.1000	APPOINTED APPOINTED	YES YES	05/29/12 05/29/12
SPRUILL	JAQUAN		81307	\$8.1000	APPOINTED	YES	05/29/12
SQUIRE STANSBERRY	RICHARD MAYA	M M	81310 81307	\$17.5300 \$8.1000	APPOINTED APPOINTED	YES YES	06/04/12 05/29/12
STARKE	SHAWN	A	81307	\$8.1000	APPOINTED	YES	05/29/12
STEPHANSON SUAREZ	DIAMOND ROSEMARY	A	81307 10251	\$8.1000 \$47656.0000	APPOINTED TRANSFER	YES NO	05/29/12 06/03/12
SUAZO	YADIRA		71205	\$14.4900	APPOINTED	YES	05/03/12
SUMPTER	NIKIA	J	81307	\$8.1000	APPOINTED	YES	05/29/12
SWINSON TAI	QUANDALA KERRY	M L	81307 92510	\$8.1000 \$292.0800	APPOINTED TRANSFER	YES NO	05/29/12 06/03/12
TATE	DONDRE	M	81307	\$8.1000	APPOINTED	YES	05/29/12
TAYLOR TAYLOR	QAAREE RAKEEM	J	81307 10072	\$8.1000 \$79000.0000	APPOINTED INCREASE	YES YES	05/29/12 06/03/12
TAYLOR	RAKEEM		60422	\$50529.0000	APPOINTED	NO	06/03/12
THOMAS	CORY	K K	81307	\$8.1000	APPOINTED APPOINTED	YES	05/29/12 05/29/12
THOMAS THOMPSON	CURTIS DANIEL	S	81307 81307	\$8.1000 \$8.1000	APPOINTED	YES YES	05/29/12
THOMPSON	KENROY	_	91406	\$11.1100	APPOINTED	YES	06/07/12
THOMPSON THORNBROUGH	SHAMEL ADAM	S R	81307 10071	\$8.1000 \$68000.0000	APPOINTED INCREASE	YES YES	05/29/12 06/10/12
THORNBROUGH	ADAM	R	81310	\$58258.0000	APPOINTED	NO	06/10/12
TORRES TORRES	ANTHONY EILEEN	J K	81307 81307	\$8.1000 \$8.1000	APPOINTED APPOINTED	YES YES	05/29/12 05/29/12
TRAVERSO	ANTHONY	S	60430	\$22.0400	INCREASE	YES	05/27/12
TRAVIS TRAYTE	KENNETH DAVID	J	10124 10209	\$27.0900 \$12.9600	APPOINTED APPOINTED	YES YES	05/24/12 06/04/12
VAILS	ALLEN	R	81307	\$8.1000	APPOINTED	YES	05/29/12
VALDERRAMA	MIGUEL	A	10124	\$21.8800	APPOINTED	YES	05/24/12
VALENTIN VANLANDINGHAM	MAY-LISS TIERRA	s	81307 81307	\$8.1000 \$8.1000	APPOINTED APPOINTED	YES YES	05/29/12 05/29/12
VARGAS	CARIDAD		91406	\$11.1100	APPOINTED	YES	06/07/12
VARGAS VARGAS	JASMINE JOHNATHA	т.	60440 81307	\$49824.0000 \$8.1000	INCREASE APPOINTED	YES YES	06/10/12 05/29/12
VASSELL	JAMAAL	W	81307	\$8.1000	APPOINTED	YES	05/29/12
VELAZQUEZ VILORIA	SHERI CORINN	A P	81307 81307	\$8.1000 \$8.1000	APPOINTED APPOINTED	YES YES	05/29/12 05/29/12
VILORIA VYPHIUS	SHAVONNE	£	10072	\$79000.0000	INCREASE	YES	05/29/12
WAITE	PATRICE	D	06664	\$14.9000	APPOINTED	YES	05/23/12
WALKER WALKER	KEITH MELISSA	T M	06664 81307	\$14.9000 \$8.1000	APPOINTED APPOINTED	YES YES	05/16/12 05/29/12
WALKER III	THOMAS	L	81307	\$8.1000	APPOINTED	YES	05/29/12
WARD WARREN	ROBERT JAMIE	м	81307 1002A	\$8.1000 \$70000.0000	APPOINTED INCREASE	YES YES	05/29/12 06/03/12
WASHINGTON	VICTORIA		80633	\$9.2100	APPOINTED	YES	05/23/12
WATERS WELLS	BERNADIN JAMAL	R	91406 81307	\$11.1100 \$8.1000	APPOINTED APPOINTED	YES YES	06/07/12 05/29/12
WHEATLEY	DIANA	ĸ	90641	\$8.1000 \$14.0200	APPOINTED	YES	05/29/12
WHITAKER	CHERYL	-	80633	\$9.2100	APPOINTED	YES	05/25/12
WHITAKER WHITE	IKASHA MICHAEL	L A	80633 80633	\$9.2100 \$9.2100	APPOINTED APPOINTED	YES YES	05/23/12 05/16/12
WHITTINGHAM	KESHIA	P	81307	\$8.1000	APPOINTED	YES	05/29/12
WILKES WILLIAMS	DANIEL CALVIN	A P	06664 06664	\$14.9000 \$14.9000	APPOINTED APPOINTED	YES YES	05/24/12 05/24/12

described below:							☞ jy26
WILLIAMS	JORDAN	N	81307	\$8.1000	APPOINTED	YES	05/29/12
WILLIAMS WILLIAMS	KAHLASIA MEGHAN	M M	81307 56057	\$8.1000 \$21.8800	APPOINTED APPOINTED	YES YES	05/29/12 05/24/12
WILLIAMS	SHADONA	C	81307	\$8.1000	APPOINTED	YES	05/29/12
WILSON WINDLEY	ANTONIO CRYSTAL	В	80633 80633	\$9.2100 \$9.2100	APPOINTED APPOINTED	YES YES	05/24/12 05/18/12
WRIGHT	SHYANNE	K	81307	\$8.1000	APPOINTED	YES	05/29/12
WRIGHT JR YARDE	AARON JAMEL	N D	81307 81307	\$8.1000 \$8.1000	APPOINTED APPOINTED	YES YES	05/29/12 05/29/12
YOUMANS	JUSTIN	A	81307	\$8.1000	APPOINTED	YES	05/29/12
		DI		DESIGN & CONSTRU			
			TITLE	RIOD ENDING 06/22		22011	
NAME AHMAD	FARAH	_	<u>NUM</u> 10234	<u>SALARY</u> \$12.1400	ACTION APPOINTED	PROV YES	06/04/12
ALAIMO ARIAS	ALEX MANUEL	s	10234 10234	\$12.1400 \$12.1400	APPOINTED APPOINTED	YES YES	06/04/12 06/04/12
ARMATO BELANCOURT	ANDREW YVES		10234	\$12.1400	APPOINTED INCREASE	YES YES	06/04/12
BREWSTER	VICTORIA		10234	\$71787.0000 \$12.1400	APPOINTED	YES	06/03/12 06/04/12
CERVANTES CHU	KEVIN JESSICA	R	10232 10234	\$13.5700 \$12.1400	APPOINTED APPOINTED	YES YES	06/04/12 06/04/12
CUDDIHY	ERIN ELAINE		22425 10234	\$69000.0000 \$12.1400	APPOINTED APPOINTED	YES YES	06/03/12 06/04/12
EFFS EGBERT	SANJAY	_	10234	\$12.1400	APPOINTED APPOINTED	YES	06/04/12
GRAND	ROBERT SARAH	D J	83008 10234	\$93000.0000 \$12.1400	APPOINTED	YES YES	06/03/12 06/04/12
HAMAD HOFFMAN	AMER JENELLE	K	10234 10232	\$12.1400 \$13.5700	APPOINTED APPOINTED	YES YES	06/04/12 06/04/12
KEATING KOVACHEV	TIMOTHY VENTSISL	R	10234 10234	\$10.7100 \$12.1400	APPOINTED APPOINTED	YES YES	06/04/12 06/06/12
LAFORESTRIE	CHARLES		22427	\$72383.0000	RETIRED	NO	06/12/12
LICONA LOPEZ	FRANCISC YOHANY		10232 10234	\$13.5700 \$12.1400	APPOINTED APPOINTED	YES YES	06/04/12 06/04/12
MALINGS MESORACA	CARL JONATHAN	A	10232 10234	\$13.5700 \$12.1400	APPOINTED APPOINTED	YES YES	06/04/12 06/04/12
NEWMAN	DANIEL	H	21210	\$48126.0000	RESIGNED	YES	05/24/12
OLADIPO PATINO	LORI PABLO	K	22124 10234	\$68000.0000 \$12.1400	APPOINTED APPOINTED	YES YES	06/03/12 06/04/12
PEARSON PERRY	MELODY JAMES	J J	10234 20202	\$12.1400 \$43349.0000	APPOINTED APPOINTED	YES YES	06/04/12 06/10/12
PIATKOWSKI ROLAND	MONICA NICHOLAS		22426 10234	\$58000.0000	APPOINTED APPOINTED	YES YES	06/03/12
ROZIER-BYRD	TAWNEE		10232	\$12.1400 \$13.5700	APPOINTED	YES	06/04/12 06/04/12
SALZA SANTANA	GIANLUCA CHRISTOP		10234 10234	\$12.1400 \$12.1400	APPOINTED APPOINTED	YES YES	06/04/12 06/04/12
SHERMAN TURK	STEPHANI THOMAS	L	10234 83008	\$12.1400 \$93000.0000	APPOINTED APPOINTED	YES YES	06/04/12 06/03/12
VALDEZ-BRAVO	SAMUEL	-	10234	\$12.1400	APPOINTED	YES	06/04/12
WU VOYKOV	STANIMIR QIAN		10234 10234	\$12.1400 \$12.1400	APPOINTED APPOINTED	YES YES	06/04/12 06/04/12
ZAYTON	LAURA	L	22426	\$67200.0000	APPOINTED	YES	06/03/12
		1		INFO TECH & TELI RIOD ENDING 06/2			
NAME			TITLE NUM	SALARY	ACTION	_PROV_	EFF DATE
ANDERSON BROWN	JAMAHJE TIFFANY	D M	10234 10234	\$10.0000 \$10.0000	APPOINTED APPOINTED	YES YES	06/03/12 06/03/12
DADE	KENDALLY	J	10234	\$10.0000	APPOINTED	YES	06/03/12
ELY GOLDBERG	ERIC SAMUEL	J Y	10234 10234	\$10.0000 \$10.0000	APPOINTED APPOINTED	YES YES	06/03/12 06/03/12
GRIM HAHN	KATHRYN WOOGON	A	60910 10050	\$44048.0000 \$85819.0000	APPOINTED APPOINTED	YES YES	03/08/12 06/03/12
ISABELL	ADRIANA		13650	\$39776.0000	INCREASE	YES	06/03/12
KAPLAN KUDDUS	REBECCA TASNEEN	L	10234 10234	\$10.0000 \$10.0000	APPOINTED APPOINTED	YES YES	06/03/12 06/03/12
LANCI LEEKING	MICHAEL LERON	R L	10234 13650	\$10.0000 \$34588.0000	APPOINTED INCREASE	YES YES	06/03/12 06/10/12
LIU	JAY SHIZHONG		10234 10050	\$10.0000 \$95000.0000	APPOINTED APPOINTED	YES YES	06/03/12 06/03/12
LUM	MICHAEL		10234	\$10.0000	APPOINTED	YES	06/03/12
MARTIN MATTIOLI	TAMESHA JOSEPH		13650 10234	\$39776.0000 \$10.0000	INCREASE APPOINTED	YES YES	06/10/12 06/03/12
MCRAE NAIR	LATOYA NISHA	М	10234 10234	\$10.0000 \$10.0000	APPOINTED APPOINTED	YES YES	06/03/12 06/03/12
OBERLENDER PATTERSON	RONALD RONALD	L	10026 13611	\$110000.0000 \$28.4100	APPOINTED RESIGNED	YES YES	06/03/12 06/10/12
PHILLIP	KENNETH	A	10260	\$34017.0000	RESIGNED	YES	06/01/12
PIRO SBORDONE	SUSANNE NICHOLAS	C T	10050 10025	\$84400.0000 \$85000.0000	INCREASE INCREASE	YES YES	06/03/12 06/03/12
SUN ZHANG	LIANG YI		10234 10234	\$10.0000 \$10.0000	APPOINTED APPOINTED	YES YES	06/03/12 06/07/12
				ONSUMER AFFAIRS			
			TITLE	RIOD ENDING 06/22			
NAME AZEVEDO	MARIA	_	<u>NUM</u> 56057	\$32321.0000	ACTION APPOINTED	PROV YES	06/03/12
DOWNING LIM	LYDIA CECILIA	A C	56057 13632	\$27.8900 \$92925.0000	RESIGNED INCREASE	YES YES	06/08/12 01/01/12
MEEKS	DAISHANI	A	56057	\$32321.0000	APPOINTED	YES	06/10/12
POLINSKY YAP	BARRY EILEEN	D	33995 30087	\$35841.0000 \$69000.0000	TERMINATED APPOINTED	NO YES	06/13/12 06/03/12
		1		CITYWIDE ADMIN			
NAME.			TITLE	RIOD ENDING 06/22		P.P.O	nne e
NAME ABDALLAH	NORAH	R	<u>NUM</u> 10234	\$12.0000	ACTION APPOINTED	<u>PROV</u> YES	06/03/12
ABRAMOVITZ AMARO	DANA GABRIEL	н	82976 10232	\$74800.0000 \$16.0000	RESIGNED APPOINTED	YES YES	02/12/12 06/03/12
BAGUT BARDHI	STEVEN LINDA		80609 10234	\$34655.0000 \$12.0000	INCREASE APPOINTED	NO YES	04/29/12 06/03/12
BELL	NEIL	A	80609	\$32671.0000	PROMOTED	NO	04/29/12
BELL BIRGE	NEIL EMILY	A C	90644 10234	\$31125.0000 \$12.0000	APPOINTED APPOINTED	YES YES	04/29/12 06/03/12
BONNER BRATTON	HENRI RONALD	A	10234 90644	\$12.0000 \$27065.0000	APPOINTED APPOINTED	YES YES	06/03/12 06/03/12
COHEN	JEFFREY	A	12704	\$68466.0000	INCREASE	YES	05/27/12
CONYERS CROMARTIE	TASHIMA	D	90644 82015	\$31125.0000 \$31253.0000	APPOINTED RETIRED	YES NO	04/29/12 06/15/12
D'AURIA DALY	ASHLEY MARK	V H	10234 10033	\$12.0000 \$90329.0000	APPOINTED RESIGNED	YES YES	06/03/12 05/08/11
DALY DOBROWSKY	MARK STEPHEN	H	60910 10026	\$44048.0000 \$120376.0000	RESIGNED RETIRED	NO NO	05/08/11 04/30/11
DUNSON-STRANE	TAI	C	10232	\$16.0000	APPOINTED	YES	06/03/12
EDOUARD EISENBERG	DAVID BRUCE	D	90644 83008	\$27065.0000 \$125000.0000	APPOINTED APPOINTED	YES YES	06/03/12 06/03/12
FARNUM FISHER	DANIEL RYAN	C F	10234 95634	\$12.0000 \$165000.0000	APPOINTED APPOINTED	YES YES	06/03/12 06/06/12
GARCIA HUNG	DAVID WILLIAM		90644	\$31253.0000 \$12.0000	APPOINTED APPOINTED	YES YES	04/29/12 06/03/12
ISLAM I	NYALLAH	K	90644	\$27065.0000	APPOINTED	YES	06/03/12
KASAB MATA	MOHAMED PATRICIA	E B	10234 80609	\$12.0000 \$34238.0000	APPOINTED PROMOTED	YES NO	06/03/12 04/29/12

DALHGERY	WINGING	-	20005	#10F712 0000	PEGTONED	170	01/02/12
PALUSZEK PIERI	MITCHELL STACEY	В	30085 10234	\$105712.0000 \$12.0000	RESIGNED APPOINTED	NO YES	01/22/12 06/03/12
POTLER	NATAN	J	10208	\$23.2900	RESIGNED	YES	05/13/12
PYATETSKY RAMIREZ	MARINA MICHAEL		12158 90644	\$48600.0000 \$27065.0000	INCREASE APPOINTED	YES YES	05/27/12 06/03/12
REICHMANN	TIMOTHY	S	10234	\$12.0000	APPOINTED	YES	06/03/12
REKHVIASHVILI	IRENE		10232	\$16.0000	APPOINTED	YES	06/03/12
RODRIGUEZ RODRIGUEZ	CLARA CLARA		80609 90644	\$32671.0000 \$31125.0000	PROMOTED APPOINTED	NO YES	04/29/12 04/29/12
RODRIGUEZ	JANET	M	10234	\$12.0000	APPOINTED	YES	06/03/12
ROWE SCHACHTER	BOBBY JASON	J P	90644 10026	\$27065.0000 \$95000.0000	APPOINTED RESIGNED	YES YES	06/03/12
SHABALIN	SERGEY	E	10028 1002A	\$70000.0000	APPOINTED	YES	03/20/11 06/03/12
STUTMAN	DAVID	J	20410	\$61041.0000	DISMISSED	NO	05/25/12
TAM TRISCHITTA	BRIAN	K	10234 91217	\$12.0000 \$38222.0000	APPOINTED RESIGNED	YES YES	06/03/12 06/09/02
VELEZ	FRANK ROBERTO	۵	30189	\$192198.0000	RESIGNED	YES	06/27/10
VERAS	EMILIO		10234	\$12.0000	APPOINTED	YES	06/03/12
WALLACE	DANIEL	S	10208	\$23.2900	RESIGNED	YES	06/01/12
WEISS	HILARY	A	10232	\$16.0000	APPOINTED	YES	06/03/12
YUE	JOHN KIA		10026	\$98962.0000	RETIRED	NO	05/01/11
			DISTRIC	r attorney-manhat	TTAN		
				RIOD ENDING 06/22			
			TITLE				
NAME		_	NUM	SALARY	ACTION	PROV	EFF DATE
BURNS	EDWARD	M C	30114	\$83000.0000	RESIGNED APPOINTED	YES	06/03/12
CHAVEZ COLLAZO JUSTINI	ROBERT JAVIER	C	56057 10209	\$41619.0000 \$1.0000	APPOINTED	YES YES	06/03/12 06/03/12
DAMIANO	TANIA	М	10209	\$1.0000	APPOINTED	YES	06/04/12
ENGELSBERG	BENJAMIN		10209	\$1.0000	APPOINTED	YES	06/04/12
FREDRICK	YAFFA	S	56057	\$36084.0000	RESIGNED	YES	06/15/12
GOLDEN HARDIE	TRACY JILL	A P	56058 56057	\$58269.0000 \$45000.0000	RESIGNED RESIGNED	YES YES	06/03/12 05/10/12
HARRINGTON	DEIRDRE	М	56057	\$36084.0000	APPOINTED	YES	06/03/12
HORNICKEL	JOHN	G	56057	\$37674.0000	RESIGNED	YES	06/03/12
LEONE	MARIETTA	J	10209	\$12.0000	APPOINTED	YES	05/30/12
LOSTRITTO	LOREN		10209	\$12.0000	RESIGNED	YES	05/16/12
LUGO MALONEY	SAUDHI CHRISTIN	V	56057 30114	\$51264.0000 \$72000.0000	RESIGNED APPOINTED	YES YES	06/12/12 06/10/12
MANUSZAK	MATTHEW	R	10209	\$12.0000	RESIGNED	YES	05/15/12
MOCCIA	STEPHEN	C	56057	\$41619.0000	APPOINTED	YES	06/10/12
NAGLE	BRITTNEY	M	56057	\$36084.0000	APPOINTED	YES	06/03/12
O'NEILL	AUSTIN	P	56057	\$36084.0000	APPOINTED	YES	06/03/12
REYNOLDS SANCHEZ	ERIN MAVA	M C	10209 10209	\$12.0000 \$1.0000	APPOINTED	YES	06/03/12
SANCHEZ SHARPE	MAYA AMY	C A	30114	\$1.0000 \$66000.0000	APPOINTED RESIGNED	YES YES	06/04/12 06/03/12
SOCHACKI	CHANEL	M	56057	\$36084.0000	APPOINTED	YES	06/03/12
STEPHENSON	YAMICHA	K	56057	\$23.6500	RESIGNED	YES	06/13/12
TSE	COURTNEY		56057	\$50180.0000	RESIGNED	YES	11/17/11
TUTTLE WHEELER	EMILY ELISABET	J I	56057 56058	\$36084.0000 \$50180.0000	INCREASE RESIGNED	YES YES	05/27/12 03/22/12
WHEELEK	ELISABET	1	36038	\$20180.0000	RESIGNED	YES	03/22/12
			BRONX	DISTRICT ATTORNE	ΞΥ		
			FOR PE	RIOD ENDING 06/22	2/12		
			TITLE				
NAME	CM3 NT EX	_	<u>NUM</u> 10251	SALARY	ACTION	PROV	<u>EFF DATE</u> 06/09/12
ALBERT CAMPOS	STANLEY WENDY	М	56058	\$31852.0000 \$55000.0000	RETIRED APPOINTED	NO YES	06/03/12
CROSASMEDINA	JUAN	J	05322	\$67643.0000	RESIGNED	YES	06/03/12
ELLISBERG	LAUREN	E	30114	\$55500.0000	RESIGNED	YES	06/03/12
HARDY LOPEZ JR	LAKENYA JOAQUIN	S	52406 52406	\$24756.0000 \$24756.0000	APPOINTED APPOINTED	YES YES	06/10/12 06/10/12
MORALES	VIVIANA		56057	\$37169.0000	RESIGNED	YES	06/03/12
REFSAL	CARL	C	30114	\$59000.0000	RESIGNED	YES	06/03/12
REIMELS VEGA	BRIAN JENNIFER	J M	30114 52406	\$59000.0000 \$24756.0000	RESIGNED APPOINTED	YES YES	06/03/12 06/10/12
VEGA	OHMITHK	1.1	32400	\$24750.0000	AFFOINIED	1110	00/10/12
		D	ISTRICT	ATTORNEY KINGS C	COUNTY		
				RIOD ENDING 06/22	2/12		
NAME			TITLE NUM	SALARY	ACTION	PROV	EFF DATE
CALABRESE	DANIEL	J	30114	\$50000.0000	RESIGNED	YES	06/05/12
CLEARY	AMY		30114	\$50000.0000	APPOINTED	YES	05/29/12
CRUZ	CHRISTIN	E	10212	\$35396.0000	APPOINTED	NO	06/03/12
DALTON	SHANNAH	G	30114	\$69511.0000	RESIGNED	YES	06/01/12
DRUYAN HARNISCHFEGER	LAUREN BRIAN	A G	30114 56057	\$52000.0000 \$34683.0000	RESIGNED APPOINTED	YES YES	06/10/12 06/03/12
HERSH	LAUREN	A	30114	\$62713.0000	RESIGNED	YES	05/25/12
LOPEZ	ANNMARY		56057	\$34683.0000	APPOINTED	YES	06/03/12
MARTIN	REIKO	E	56057	\$41423.0000	RESIGNED	YES	06/12/12
MC DONALD	THOMAS	J	10124	\$73109.0000	TRANSFER	NO	05/06/12
ZUCKERBROW	KIRK	P	30856	\$94369.0000	RETIRED	YES	06/02/12
			DISTRIC'	r attorney ons co	OUNTY		
				RIOD ENDING 06/22			
			TITLE		•		
NAME		_	NUM	SALARY	ACTION	PROV	EFF DATE
BELL CAMPOS	NATHALIE WENDY	М	30114 56057	\$80000.0000 \$42500.0000	RESIGNED RESIGNED	YES YES	06/03/12 06/03/12
FAHEY	KATRINA	S	56057	\$32321.0000	RESIGNED	YES	06/03/12
		D		ATTORNEY RICHMON			
			FOR PE	RIOD ENDING 06/22	2/12		
NAME			NUM	SALARY	ACTION	PROV	EFF DATE
NWIKPO-OPPONG	MAURICE	K	30114	\$62192.0000	RESIGNED	YES	06/03/12
		D		ATTORNEY-SPECIAL RIOD ENDING 06/22			
			TITLE		•		
NAME		_	_NUM_	SALARY	ACTION	PROV	EFF DATE
BURNS	EDWARD	M	30114	\$83000.0000	APPOINTED	YES	06/03/12
SHARPE TABER	AMY JONATHAN	A M	30114 56057	\$66000.0000 \$50000.0000	APPOINTED RESIGNED	YES YES	06/03/12 06/03/12
				, , , , , , , , , , , , , , , , , , , ,			, , 12
				ADMINISTRATOR-KI			
				RIOD ENDING 06/22	2/12		
NAME			TITLE _NUM_	SALARY	ACTION	PROV	EFF DATE
WEST	MARSHA	N	56057	\$32240.0000	RESIGNED	YES	06/10/12
	•					-	, ., ===
				FICE OF THE MAYOR			
			FOR PE	RIOD ENDING 07/06	0/12		
NAME		_	NUM_	SALARY	ACTION	PROV	EFF DATE
BUCK	GRAHAM	J	60913	\$95973.0000	RESIGNED	YES	05/13/12
BUSCHING	LAURENCE		0527A	\$182000.0000	APPOINTED	YES	06/17/12
CAVALUZZI	ANGELA	R	83008	\$140000.0000	INCREASE	YES	05/01/12
CHOI	RUBY	_	0527A	\$65000.0000	INCREASE	YES	06/20/12
DEBOLD DRUM	ELIZABET CATHERIN		06405 0668A	\$37000.0000 \$69000.0000	APPOINTED INCREASE	YES YES	06/29/12 06/03/12
GENAO-MARIA	CATHERIN	S	0668A	\$53500.0000	INCREASE	YES	06/03/12
PACHECO	CARLOS	A	0527A	\$50000.0000	RESIGNED	YES	06/24/12
PADOVANO	MARY	A	10025	\$115000.0000	INCREASE	YES	06/03/12
PASTOR WILLIAMS	MICHAEL SASHA	J J	0527A 06405	\$107500.0000 \$31769.0000	RESIGNED APPOINTED	YES YES	06/17/12 06/17/12
		J			TITTOINIED	- 50	50/11/12
				ARD OF ELECTION	5/12		
			TITLE	RIOD ENDING 07/06	,, 12		
NAME			NUM	SALARY	ACTION	PROV	EFF DATE
ADOCITO TO			94232	\$17.0700 \$28655.0000	INCREASE	YES	05/13/12 06/24/12
AROCHO JR	ARIEL				INCREASE	YES	
BELTRANI BIFALCO	ARIEL ROBERT SAMUEL	v	94210 94367	•	APPOTNTFO	YES	
BELTRANI	ROBERT	v	94210 94367 94367	\$11.9000 \$11.9000	APPOINTED APPOINTED	YES YES	06/17/12 06/17/12
BELTRANI BIFALCO CENTINEO COMRIE	ROBERT SAMUEL LINDA MA LIANA	v	94367 94367 94367	\$11.9000 \$11.9000 \$11.9000	APPOINTED APPOINTED	YES YES	06/17/12 06/17/12 06/10/12
BELTRANI BIFALCO CENTINEO	ROBERT SAMUEL LINDA MA	V	94367 94367	\$11.9000 \$11.9000 \$11.9000 \$11.9000	APPOINTED	YES	06/17/12 06/17/12 06/10/12 06/17/12
BELTRANI BIFALCO CENTINEO COMRIE GHOSH GIBSON	ROBERT SAMUEL LINDA MA LIANA RINA KENNETH	V B	94367 94367 94367 94367 94232	\$11.9000 \$11.9000 \$11.9000 \$11.9000 \$17.0700	APPOINTED APPOINTED APPOINTED INCREASE	YES YES YES YES	06/17/12 06/17/12 06/10/12 06/17/12 05/13/12
BELTRANI BIFALCO CENTINEO COMRIE GHOSH GIBSON HACKLEY JR.	ROBERT SAMUEL LINDA MA LIANA RINA KENNETH DAVID	В	94367 94367 94367 94367 94232 94367	\$11.9000 \$11.9000 \$11.9000 \$11.9000 \$17.0700 \$11.9000	APPOINTED APPOINTED APPOINTED INCREASE APPOINTED	YES YES YES YES YES	06/17/12 06/17/12 06/10/12 06/17/12 05/13/12 06/17/12
BELTRANI BIFALCO CENTINEO COMRIE GHOSH GIBSON HACKLEY JR. KING	ROBERT SAMUEL LINDA MA LIANA RINA KENNETH DAVID JOCIDY		94367 94367 94367 94367 94232 94367	\$11.9000 \$11.9000 \$11.9000 \$11.9000 \$17.0700 \$11.9000 \$11.9000	APPOINTED APPOINTED APPOINTED INCREASE APPOINTED APPOINTED	YES YES YES YES YES	06/17/12 06/17/12 06/10/12 06/17/12 05/13/12 06/17/12 06/24/12
BELTRANI BIFALCO CENTINEO COMRIE GHOSH GIBSON HACKLEY JR.	ROBERT SAMUEL LINDA MA LIANA RINA KENNETH DAVID	В	94367 94367 94367 94367 94232 94367	\$11.9000 \$11.9000 \$11.9000 \$11.9000 \$17.0700 \$11.9000	APPOINTED APPOINTED APPOINTED INCREASE APPOINTED	YES YES YES YES YES	06/17/12 06/17/12 06/10/12 06/17/12 05/13/12 06/17/12

PITTS GARRETT	LOUISE		94524	\$25.3700	APPOINTED	YES	06/24/12
RENFROE DILEY	ERIC	च	94367 94367	\$11.9000	APPOINTED	YES YES	06/17/12
RILEY RODRIGUEZ	THOMAS NATALIE	F	94367 94367	\$11.9000 \$11.9000	APPOINTED APPOINTED	YES	06/17/12 06/17/12
RUIZ	JOHNATHA	J	94367	\$11.9000	APPOINTED	YES	06/17/12
SANTANA TORRES	YHADIRA RAQUEL		94367 94216	\$11.9000 \$27927.0000	APPOINTED INCREASE	YES YES	06/24/12 06/24/12
				AIGN FINANCE BOA			
			FOR PE	RIOD ENDING 07/0	6/12		
NAME		_	NUM	SALARY	ACTION	PROV	EFF DATE
BORRERO CRUZ	DANA CLARITZA	M T.	10209 10209	\$10.3600 \$10.3600	APPOINTED APPOINTED	YES YES	06/13/12 06/13/12
FARRELL	NYIDA	S	10209	\$10.3600	APPOINTED	YES	06/13/12
ISLAM	ISHMAEL	A	10209	\$10.3600	APPOINTED APPOINTED	YES	06/22/12 06/18/12
KRISHNAN LAUREANO	SWATHI CARLOS	D	10209 10209	\$10.3600 \$10.3600	APPOINTED	YES YES	06/18/12
LIU	NAI	R	10209	\$10.3600	APPOINTED	YES	06/13/12
ROSE YOU	AUSTIN DANICA	Т	10209 06604	\$13.5000 \$77000.0000	APPOINTED APPOINTED	YES YES	06/25/12 06/24/12
	21212011						00, 21, 22
				LOYEES RETIREMENT RIOD ENDING 07/0			
NAME			TITLE	SALARY	_ACTION	PROV	EFF DATE
BAKER	SABRINA		10251	\$27697.0000	APPOINTED	NO	06/17/12
CAPPUCCI	ANTHONY	S	82986	\$68980.0000 \$34898.0000	INCREASE	YES	06/03/12 06/17/12
CHEN MINOVICH	RUI YUAN OLGA		40491 40491	\$34898.0000	APPOINTED APPOINTED	NO NO	06/17/12
OSMANOV	ELDAR		40491	\$34898.0000	APPOINTED	NO	06/17/12
SHARIF SPIEZIA	HAMMAD JOHN		40491 10035	\$34898.0000 \$108000.0000	APPOINTED RESIGNED	NO YES	06/17/12 05/13/12
TSOUROUNAKIS	ALEXANDR		60888	\$17.2700	RESIGNED	YES	06/19/12
		P		r borough of man			
			FOR PE	RIOD ENDING 07/0	6/12		
NAME MURRIA	VAUGHN	R	<u>NUM</u> 10026	<u>SALARY</u> \$85000.0000	ACTION APPOINTED	PROV YES	EFF DATE 06/10/12
- ===				•			-,, -2
			FOR PE	H PRESIDENT-BROOM RIOD ENDING 07/0			
NAME			TITLE NUM	SALARY	_ACTION	_PROV_	EFF DATE
HARRIS	MELISSA		56058	\$47720.0000	RESIGNED	YES	04/01/07
			BOROUGH	PRESIDENT-STATE	N IS		
			FOR PE	RIOD ENDING 07/0	6/12		
NAME			NUM	SALARY	ACTION	PROV	EFF DATE
BEYAR	DAVID	_	06432	\$7.2500	APPOINTED	YES	06/19/12
BIONDO CHIAPPONE	FRANK MICHAEL	S	10209 10209	\$8.5000 \$8.5000	RESIGNED APPOINTED	YES YES	06/28/12 06/06/12
D'AMATO	MARK	-	06432	\$7.4500	APPOINTED	YES	06/11/12
MACDERMOT PAREKKADEN	SAMSON CHRISTOP		06432 10209	\$7.2500 \$8.5000	APPOINTED APPOINTED	YES YES	06/09/12 06/08/12
				OF THE COMPTROL			,,
			FOR PE	RIOD ENDING 07/0			
NAME			TITLE NUM	SALARY	_ACTION	PROV	EFF DATE
BEIRNE	MICHAEL	E	1002A	\$86157.0000	RETIRED	NO	06/20/12
CHEUNG	CHUN	W	10001	\$80000.0000	RESIGNED	YES	04/28/12
DELAURENTIS DORSA	ROBERT JOHN	F	10025 40910	\$133474.0000 \$47228.0000	RETIRED APPOINTED	YES NO	03/02/12 06/10/12
FLEISIG	LEE	-	10001	\$60155.0000	RETIRED	NO	03/01/12
HALLER	JESSICA	_	10025	\$85.0000	RESIGNED	YES	04/22/12
HOFF LIVSHITS	KRISTIN IRINA	S	10026 40910	\$125000.0000 \$68079.0000	RESIGNED APPOINTED	YES NO	04/19/12 06/10/12
LOY	EZRA		90411	\$55000.0000	APPOINTED	YES	06/17/12
MEROLA	MAGDALEN	M	10025	\$91559.0000	RETIRED	YES	03/17/12
NAZAROV NETTEY	ARTHUR DANIEL		40501 40501	\$40500.0000 \$44000.0000	APPOINTED APPOINTED	YES YES	06/17/12 06/17/12
PACHECO	CARLOS	A	06711	\$50000.0000	APPOINTED	YES	06/24/12
RYBITSKAIA	IRINA MICHARI		83008	\$65000.0000	APPOINTED	YES	06/17/12
SKRAK TUMOVA	MICHAEL IRENA		10026 95005	\$114247.0000 \$110000.0000	RETIRED APPOINTED	YES YES	05/05/12 06/24/12
XU	LIJING		40501	\$41000.0000	APPOINTED	YES	06/24/12
		С		F EMERGENCY MANA			
			FOR PE	RIOD ENDING 07/0	0/12		
NAME ANDREWS	SETH	E	<u>NUM</u> 60816	<u>SALARY</u> \$57200.0000	ACTION RESIGNED	PROV YES	EFF DATE 06/28/12
	~					-25	00/20/12
		С		F MANAGEMENT & BI RIOD ENDING 07/0			
			TITLE				_
NAME	ТПОМА	_	NUM 06088	SALARY	ACTION	PROV	EFF DATE
ANSORGE ARCHAMBAULT	THOMAS HANNAH	A R	06088 06088	\$39329.0000 \$58993.0000	APPOINTED RESIGNED	YES YES	06/01/12 06/24/12
HYLTON	ONDEL	J	06088	\$39329.0000	RESIGNED	YES	06/17/12
KHAN MARKS	ZORA SARA		06088 06088	\$62398.0000 \$72431.0000	INCREASE RESIGNED	YES YES	06/17/12 06/17/12
TATIND	DANA				MEDIGHED	1EO	00/1//12
				W DEPARTMENT RIOD ENDING 07/0	6/12		
NAME			TITLE			DD017	בשנת מממ
NAME ARAF	MOTTE	Т	<u>NUM</u> 10026	<u>SALARY</u> \$85000.0000	ACTION INCREASE	PROV YES	<u>EFF DATE</u> 06/10/12
BRETAS	JARED	M	30112	\$62038.0000	APPOINTED	YES	06/24/12
CAAL JOHNSON	PHILIP DENISE	M	30112 30080	\$85224.0000 \$36423.0000	APPOINTED TERMINATED	YES NO	06/24/12 06/19/12
LISATH	KENNETH	_	10251	\$16.7900	APPOINTED	YES	06/17/12
MARTE	KRISTINA	S	10209	\$10.3600	RESIGNED	YES	06/24/12
PASTOR	MICHAEL	J	30112	\$103651.0000	APPOINTED	YES	06/17/12
PASTOR RAMOO	MICHAEL DAVANEE	J	10209	\$103651.0000 \$13.5000	APPOINTED APPOINTED	YES	06/17/12 06/24/12
		J					

LATE NOTICE

HEALTH AND HOSPITALS CORPORATION

PURCHASING

SOLICITATIONS

Construction Related Services

LOCAL LAW WORK - EXTERIOR RESTORATION CYCLE 6 SWARMP – Competitive Sealed Bids – PIN# 111-13-005 – DUE 08-17-12 AT 3:00 P.M. – All bidders must attend one of the mandatory pre-bid conference meetings on August 2nd or August 3rd, 2012, both starting at 10:30 A.M. Location: Bellevue Hospital Center, 462 First Avenue, Rm. A708 in the Admin. Bldg., New York, NY 10016.

Use the following address unless otherwise specified in notice, to secure, examine or submit bid/proposal documents, vendor pre-qualification and other forms; specifications/blueprints; other information; and for opening and reading of bids at date and time specified above. Bellevue Hospital Center, Purchasing, 462 First Avenue, Room #A712, New York, NY 10016. William Ford (212) 562-3928; Fax: (212) 562-4998; william.ford@bellevue.nychhc.org