Official Journal of The City of New York

THE CITY RECORD U.S.P.S.0114-660

Printed on paper containing 40% post-consumer material

VOLUME CXXXVIV NUMBER 138

WEDNESDAY, JULY 18, 2012

PRICE \$4.00

| | Landmarks Preservation Commission1900 | Citywide Administrative Services1902 | Health and Hospitals Corporation1902 |
|-----------------------------|----------------------------------------------|--------------------------------------|-------------------------------------------|
| TABLE OF CONTENTS | Transportation | Municipal Supply Services | Health and Mental Hygiene |
| PUBLIC HEARINGS & MEETINGS | | Municipal Supply Services | Agency Chief Contracting Officer1902 |
| Brooklyn Borough President | PROPERTY DISPOSITION | Vendor Lists1902 | Housing Preservation and Development 1903 |
| | Citywide Administrative Services1901 | Design and Construction | Legal1903 |
| City Council | Office of Citywide Purchasing1901 | | Office of the Mayor1903 |
| Land Use Division | Office of Chywrae I archasing | Economic Development Corporation1902 | Parks and Recreation |
| | Sale by Sealed Bids1901 | <i>Contracts</i> | Contract Administration |
| City Planning Commission | Police | Employees Retirement System | Purchasing and Accounting1903 |
| Employees Retirement System | | | Transportation |
| | PROCUREMENT | Environmental Protection | SPECIAL MATERIALS |
| Information Technology and | Administration for Children's Services .1902 | Agency Chief Contracting Officer1902 | Housing Preservation and Development 1903 |
| Telecommunications | Aging1902 | Water and Sewer Operation | Changes in Personnel1904 |

THE CITY RECORD

MICHAEL R. BLOOMBERG, Mayor

EDNA WELLS HANDY, Commissioner, Department of Citywide Administrative Services. **ELI BLACHMAN,** Editor of The City Record.

Published Monday through Friday, except legal holidays by the Department of Citywide Administrative Services of the City of New York under Authority of Section 1066 of the New York City Charter.

 Subscription-\$500 a year; daily, \$4.00 a copy (\$5.00 by mail)
 Periodicals Postage Paid at New York, N.Y.

 POSTMASTER: Send address changes to THE CITY RECORD, 1 Centre Street, 17th Floor, New York, N.Y. 10007 - 1602

Editorial Office 1 Centre Street, 17th Floor New York N.Y. 10007-1602 Telephone (212) 669-8252 Subscription Changes/Information 1 Centre Street, 17th Floor New York N.Y. 10007-1602 Telephone (212) 669-8252 The City of New York Home Page provides Internet access via the **world** wide web to THE DAILY CITY RECORD http://www.nyc.gov/cityrecord

PUBLIC HEARINGS AND MEETINGS

See Also: Procurement; Agency Rules

BROOKLYN BOROUGH PRESIDENT

PUBLIC HEARINGS

UNIFORM LAND USE REVIEW PROCEDURE

NOTICE IS HEREBY GIVEN that, pursuant to Sections 82 and 197-C of the New York City Charter, the Brooklyn Borough President will hold a public hearing on the following matters in the Borough President's Court Room, Brooklyn Borough Hall, 209 Joralemon Street, Brooklyn, New York 11201, commencing at 5:30 P.M. on Wednesday, July 25, 2012.

CALENDAR ITEM 1 DOWNTOWN BROOKLYN PARKING TEXT AMENDMENT TEXT AMENDMENT COMMUNITY DISTRICT 2 120384 ZRK

In the matter of applications submitted by the Department of City Planning pursuant to Sections 197-c and 201 of the New York City Charter for an amendment of the Zoning Text to the Special Downtown Brooklyn District to a) remove accessory parking requirements for affordable housing units; b) reduce accessory parking requirements for market-rate housing units; and, c) provide greater flexibility for public parking garages. The Subcommittee on Zoning and Franchises will hold a public hearing on the following matters in the Council Committee Room, 250 Broadway, 16th Floor, New York City, New York 10007, commencing at 9:30 A.M. on Monday, July 23, 2012:

ABILENE

BROOKLYN CB - 6 20125568 TCK Application pursuant to Section 20-226 of the Administrative Code of the City of New York, concerning the petition of Leahlala, LLC, d/b/a Abilene, for a revocable consent to continue to maintain and operate an unenclosed sidewalk café located at 442 Court Street.

MICKY SPILLANE'S KITCHEN

MANHATTAN CB - 420125449 TCMApplication pursuant to Section 20-226 of the AdministrativeCode of the City of New York, concerning the petition of Aura,LLC, d/b/a Micky Spillane's Kitchen, for a revocable consentto establish, maintain and operate an unenclosed sidewalkcafé located at 350 West 49th Street.

SMORGAS

MANHATTAN CB - 220125561 TCMApplication pursuant to Section 20-226 of the AdministrativeCode of the City of New York, concerning the petition ofSmorgas Chef Wes Village LLC, d/b/a Smorgas, for arevocable consent to continue to maintain and operate anunenclosed sidewalk café located at 283 West 12th Street.

PAPASITO

MANHATTAN CB - 1220125646 TCMApplication pursuant to Section 20-226 of the AdministrativeCode of the City of New York, concerning the petition of VidaMexicana Inc., d/b/a Papasito, for a revocable consent tocontinue to maintain and operate an unenclosed sidewalk café

consent to continue to maintain and operate an unenclosed sidewalk café located at 130-138 Seventh Avenue South.

CAFÉ SELECT

MANHATTAN CB - 220125770 TCMApplication pursuant to Section 20-226 of the AdministrativeCode of the City of New York, concerning the petition of 212Lafayette Associates, LLC, d/b/a Café Select, for a revocableconsent to continue to maintain and operate an unenclosedsidewalk café located at 212 Lafayette Street.

The Subcommittee on Landmarks, Public Siting and Maritime Uses will hold a public hearing on the following matters in the Council Committee Room, 250 Broadway, 16th Floor, New York City, New York 10007, commencing at 11:00 A.M. on Monday, July 23, 2012:

BARBIZON HOTEL FOR WOMEN

MANHATTAN CB - 8 20125693 HKM (N 120298 HKM) Designation (List No. 454/LP-2495) by the Landmarks Preservation Commission pursuant to Section 3020 of the New York City Charter regarding the landmark designation of the Barbizon Hotel for Women located at 140 East 63rd Street (Tax Map Block 1397, Lots 1501-1588), as an historic landmark.

PARK SLOPE HISTORIC DISTRICT EXTENSION BROOKLYN CB's - 6 and 7 20125694 HKK (N 120297 HKM) Designation (List No. 454/LP-2443) by the Landmarks Preservation Commission pursuant to Section 3020 of the New York City Charter regarding the landmark designation of the Park Slope Historic District Extension, as an historic district. The district is bounded by a line beginning at northwest corner of Prospect Park West and 16th Street, then proceeding westerly along the northern curbline to a point extending southerly from the eastern property line of 455 16th Street, then northerly along said property line to the southern property line of 474 15th Street, then westerly along said property line to the northwest corner of 424 15th Street, then northerly along the western property line of 424 15th Street to the southeast corner of 422 15th Street, then westerly along the southern property line of 422 15th Street to the eastern curbline line of Eighth Avenue, northerly along the eastern curbline of Eighth Avenue to the northern curbline of 14th Street, then easterly to the center of Eighth Avenue, northerly along the center of Eighth Avenue to a point on a line extending easterly along the northern curbline of 14th Street, then westerly along said curbline to a point on a line extending northerly along the eastern property line of 388 14th Street, then southerly across 14th Street and along the eastern property lines 388 14th Street to 439 Seventh Avenue to the north curbline of 15th Street, then westerly along said line to a point on a line extending southerly from the western property line of 341 15th Street, then northerly along the western property lines of 440 to 432 Seventh Avenue, then westerly along a portion of the southern property line of 430 Seventh Avenue, then northerly along the western property lines of 430 to 424 Seventh Avenue, then across 14th Street along the western property lines of 422 to 414 Seventh Avenue, westerly along the southern property lines of 412 Seventh Avenue, northerly along the western property line of 412 and 410 Seventh Avenue, then easterly along the northern property line of 410 Seventh Avenue, northerly along the western property line of 408 Seventh Avenue, northerly across 13th Street and then easterly along said curbline to a point on a line formed by extending a line from the western property line of 406 Seventh Avenue, then northerly across 13th Street and along the western property lines of 406 and 404 Seventh Avenue. westerly along the southern property line of 402 Seventh Avenue, and northerly along the western property lines of 402 to 398 Seventh Avenue, easterly along the northern property line of 398 Seventh Avenue and then northerly along the western property line of 392 Seventh Avenue to the northern curbline of 12th Street, then westerly along said curbline to a point on a line extending south from the western property line of 390 to 370 Seventh Avenue, northerly along said line across 11th Street to the northern curbline of 11th Street, westerly along said curbline to a point on a line extending southerly from the western property line of 368 Seventh Avenue, northerly along said line to the southern property line of 362 Seventh Avenue, westerly along said property line, northerly along the western property lines of 362 and 360 Seventh Avenue,

CALENDAR ITEM 2 REVISED WATERFRONT REVITALIZATION PROGRAM 197-A PLAN VARIOUS COMMUNITY DISTRICTS 120213 NPY

In the matter of an application submitted by the Department of City Planning pursuant to Section 197-a of the New York City Charter for consideration of a proposed revision of the Waterfront Revitalization Program. These revisions are being proposed in order to advance the goals and priorities of Vision 2020.

Note: To request a sign language interpreter, or to request TTD services, call Mr. Kevin Parris at (718) 802-3856 at least five business days before the day of the hearing.

CITY COUNCIL

PUBLIC HEARINGS

NOTICE IS HEREBY GIVEN THAT the Council has scheduled the following public hearings on the matters indicated below:

located at 223 Dyckman Street.

VILLA PACRI

MANHATTAN CB - 2

20125668 TCM

Application pursuant to Section 20-226 of the Administrative Code of the City of New York, concerning the petition of Villa Pacri LLC, for a revocable consent to continue to maintain and operate an unenclosed sidewalk café located at 53 Gansevoort Street.

PANCA

MANHATTAN CB - 2

20125400 TCM

Application pursuant to Section 20-226 of the Administrative Code of the City of New York, concerning the petition of Panzi Enterprises, LLC, d/b/a Panca, for a revocable consent to continue to maintain and operate an unenclosed sidewalk café located at 92 Seventh Avenue.

FOCACCERIA RESTAURANT MANHATTAN CB - 6 20125788 TCM

Application pursuant to Section 20-226 of the Administrative Code of the City of New York, concerning the petition of Focacceria, Ltd., d/b/a Focacceria Restaurant, for a revocable consent to continue to maintain and operate an unenclosed sidewalk café located at 87 Macdougal Street.

TASCA

MANHATTAN CB - 2

20125206 TCM

Application pursuant to Section 20-226 of the Administrative Code of the City of New York, concerning the petition of 7th Avenue Restaurant Group, LLC, d/b/a Tasca, for a revocable

easterly along the northern property line of 360 Seventh Avenue, then northerly along the western property lines of 358 to 350 Seventh Avenue and across 10th Street, northerly along the western property lines of 348 to 340 Seventh Avenue, easterly along the northern property line of 340 Seventh Avenue, northerly along the western property line of 332-36 Seventh Avenue, northerly and across 9th Street to the northern curbline of 9th Street, westerly along said curbline to a line extending south along the western property line of 326 Seventh Avenue, then northerly along the western property lines of 326 and 324 Seventh Avenue, westerly along the southern property line of 322 Seventh Avenue, then northerly along 322 to 314 Seventh Avenue to the northern curbline of 8th Street, then westerly along said curbline to a point extending southerly from the western property line of 312 Seventh Avenue, then northerly along the western property lines of 312 to 304 Seventh Avenue, then easterly along the northern property line of 304 Seventh Avenue, then northerly along the western property lines of 302 to 294 Seventh Avenue to the south curbline of 7th Street, then easterly along said curbline to a point on a line extending from the eastern property line of 701 Eighth Avenue, then southerly along said line to the north curbline of 8th Street, then westerly to a point extending northerly from the eastern property line of 801 Eighth Avenue, then southerly along said line to southern curb line of 9th Street, then east to a point from a line extending north from the eastern property line of 524 9th Street, southerly along the eastern property lines of 524 9th Street and 911 Eighth Avenue, westerly along the southern property line of 911 8th avenue to the middle of Eighth Avenue, southerly along a line in the middle of Eighth Avenue to a point on a line extending along the middle of 10th Street, easterly along said line to a point extending northerly from the eastern property line of 640 10th Street, then southerly along said line to the northern property line of 1013 Eighth Avenue, easterly along the northern property line of 1013 Eighth Avenue, then southerly along the eastern property line of 1013 to 1023 Eighth Avenue to a point in the middle of 11th Street, then easterly along a line in the middle of 11th Street to a point extending northerly from the eastern property line of 582 11th Street, then southerly along said line, westerly along the southern property lines of 582 11th Street and 1111 Eighth Avenue to a point in the middle of Eighth Avenue, then southerly along a line in the middle of Eighth Avenue to a point in the middle of 14th Street, easterly along a line in the middle of 14th Street to a point extending northerly from the eastern property line of 442 14th Street, then southerly along said line to southwest corner of 442 14th Street, then easterly along the northern property lines of 448 to 486 14th Street, northerly along the western property line of 496 14th Street to a point in the middle of 14th Street, then easterly along a line in the middle of 14th Street to a point in the middle of Prospect Park West, then southerly along said line to a point extending easterly from the northwest corner of Prospect Park West and Bartell Pritchard Square, then westerly to the western curbline, and then southerly along the curving west curbline of Prospect Park West and Bartell Pritchard Square to the point of beginning.

The Park Slope Historic District Extension, Section 2, consists of the property bounded by a line beginning at the southwest corner of 145 Prospect Park West, then extending northerly along the western property lines of 145 Prospect Park West and 574 9th Street to the middle of 9th Street, then easterly along the line in the middle of Prospect Park West, then southerly along the line in the middle of Prospect Park West to a point on a line extending from the middle of 10th Street, then westerly along said line to a point extending southerly from the western property line of 151 Prospect Park West, then northerly along said line to the southern property line of 145 Prospect Park West, then westerly to the point of beginning.

The Subcommittee on Planning, Dispositions and Concessions will hold a public hearing in the Council Committee Room, 250 Broadway, 16th Floor, New York City, New York 10007, commencing at 1:00 P.M. on Monday, July 23, 2012.

BROOK AVENUE

BRONX CB - 1 C 120161 HAX Application submitted by the Department of Housing Preservation and Development (HPD):

pursuant to Article 16 of the General Municipal 1)

General Municipal Law and §577 of the Private Housing Finance Law.

THIRD PARTY TRANSFER

BROOKLYN CB'S 2 AND 3 20125706 HAK In Rem Action No. 51: Application submitted by the Department of Finance and the Department of Housing Preservation and Development, pursuant to §11-412.1 of the Administrative Code of the City of New York and Article 16 of the General Municipal Law for the transfer and disposition of property located in Council Districts 35, 36 and 41, and related tax exemptions pursuant to §696 of the General Municipal Law and §577 of the Private Housing Finance Law.

THIRD PARTY TRANSFER **BROOKLYN CB 3** 20125707 HAK In Rem Action No. 51: Application submitted by the Department of Finance and the Department of Housing Preservation and Development, pursuant to 11-412.1 of the Administrative Code of the City of New York and Article 16 of the General Municipal Law for the transfer and disposition of property located in Council District 36, and related tax exemptions pursuant to §696 of the General Municipal Law and §577 of the Private Housing Finance Law.

jy17-23

| LAND USE DIVISION | |
|-------------------|--|
| PUBLIC HEARINGS | |

NOTICE IS HEREBY GIVEN THAT the Council has scheduled the following public hearing on the matter indicated below:

The Subcommittee on Landmarks, Public Siting and Maritime Uses will hold a public hearing on the following matter in the Council Committee Room, 16th Floor, 250 Broadway, New York City, New York 10007, commencing at 11:00 A.M. on Monday, July 23, 2012:

METRO EAST 99TH STREET

MANHATTAN CB - 11 20125797 HHM Application submitted by the New York Health and Hospitals Corporation pursuant to §7385(6) of its Enabling Act requesting the approval of the leasing of a parcel of land consisting of approximately 20,000 square feet on the Metropolitan Hospital Center campus for use by Metro Health Homes Housing Development Fund Corporation known as Metro East 99th Street, LLC, for the development of housing for low-income elderly and/or disabled individuals.

jy16-23

4.

a.

c.

b.

c.

5.

CITY PLANNING COMMISSION

■ PUBLIC HEARINGS

NOTICE IS HEREBY GIVEN THAT RESOLUTIONS Have been adopted by the City Planning Commission Scheduling public hearings on the following matters to be held at Spector Hall, 22 Reade Street, New York, NY, on Wednesday, July 25, 2012 at 10:00 A.M.

BOROUGH OF THE BRONX No. 1

SOUNDVIEW APARTMENTS

CD 9 C 120173 ZMX IN THE MATTER OF an application submitted by New York City Housing Authority pursuant to Sections 197-c and 201 of the New York City Charter, for an amendment of the Zoning Map, Section Nos. 6c and 7a, by changing from an R5 District to an R6 District property bounded by Randall Avenue (southerly portion) and its easterly centerline prolongation, Rosedale Avenue, Lacombe Avenue, Bronx River Avenue, and a line passing through a point at an angle 70 degrees southerly to the southerly street line of Randall Avenue (southerly portion) distant 180 feet easterly (as measured along the street line) from the point of intersection of the southerly street line of the southerly portion of Randall Avenue and the easterly street line of Bronx River Avenue, as shown on a diagram (for illustrative purposes only) dated April 23, 2012.

BOROUGH OF MANHATTAN

Street, Convent Avenue, West 151st Street, a line 125 feet easterly of Amsterdam Avenue, West 152nd Street, and a line 100 feet easterly of Amsterdam Avenue:

a line midway between West 151st Street $% \mathcal{T}_{\mathcal{T}}$ and West 150th Street, a line 100 feet westerly of Amsterdam Avenue, West 147th Street, and a line 100 feet easterly of Broadway;

c.

d.

- West 150th Street, a line 100 feet westerly of Convent Avenue, a line midway between West 149th Street and West 148th Street, Convent Avenue, West 149th Street, St. Nicholas Avenue, West 145th Street, a line 100 feet westerly of St. Nicholas Avenue, West 141st Street, Convent Avenue, West 140th Street, Amsterdam Avenue, West 145th Street, and a line 100 feet easterly of Amsterdam Avenue, and excluding the area bounded by a line midway between West 147th Street and West 148th Street, Convent Avenue, West 145th Street, and a line 100 feet westerly of Convent Avenue;
- a line 100 feet southerly of West 145th $\,$ e. Street, Bradhurst Avenue, the westerly center line prolongation of West 143rd Street, and a line midway between St. Nicholas Avenue and Edgecombe Avenue; and
- f. West 143rd Street, a line 500 feet easterly of Broadway, a line midway between West 142nd Street and West 141st Street, a line 450 feet easterly of Broadway, West 141st Street, and a line 100 feet easterly of Broadway;

changing from an R8 District to an R6A District property bounded by:

- West 148th Street, a line 100 feet westerly of Broadway, West 145th Street, a line 315 feet westerly of Broadway, a line midway between West 146th Street and West 145th Street, a line 250 feet westerly of Broadway, West 146th Street, a line 225 feet westerly of Broadway, a line midway between West 147th Street and West 146th Street and its westerly prolongation, the easterly boundary line of Riverside Park, West 147th Street and its westerly center line prolongation, a line 80 feet easterly of Riverside Drive, a line midway between West 148th Street and West 147th Street, and a line 105 feet easterly of Riverside Drive;
- a line midway between West 143rd Street b. and West 142nd Street and its westerly prolongation, a line 200 feet westerly of Broadway, West 142nd Street and its westerly center line prolongation, and the easterly boundary line of Riverside Park; and
 - a line midway between West 139th Street and West 138th Street, a line 100 feet westerly of Broadway, a line midway between West 138th Street and West 137th Street, a line 455 feet westerly of Broadway, West 138th Street, and a line 400 feet westerly of Broadway;

changing from an R7-2 District to an R7A District property bounded by:

West 155th Street, a line 100 feet easterly a. of Amsterdam Avenue, West 152nd Street, a line 125 feet easterly of Amsterdam Avenue, West 151st Street, Convent Avenue, West 152nd Street and its easterly center line prolongation, a line midway between St. Nicholas Place

Law of New York State for:

- the designation of property located at 493a) Brook Avenue and 457/467 East 147th Street (Block 2292, Lots 49 and 50), as an Urban Development Action Area;
- b) an Urban Development Action Area Project for such area; and
- 2)pursuant to Section 197-c of the New York City Charter for the disposition of property located at Block 2292, Lot 49 to a developer to be selected by HPD:

to facilitate development of a five-story building and a sevenstory building with a total of approximately 66 dwelling units, 1,710 square feet of commercial space, to be developed under the Department of Housing Preservation and Development's Low Income Rental Program.

THIRD PARTY TRANSFER

BROOKLYN CB'S 3, 5, 6, 8, 9, AND 17 20125705 HAK In Rem Action No. 51: Application submitted by the Department of Finance and the Department of Housing Preservation and Development, pursuant to \$11-412.1 of the Administrative Code of the City of New York and Article 16 of the General Municipal Law for the transfer and disposition of property located in Council Districts 35, 36, 39, 40, 41, and 42, and related tax exemptions pursuant to §696 of the

Nos. 2 & 3 WEST HARLEM REZONING AND TEXT AMENDMENT No. 2 CD 9

 $\mathbf{2}$.

3.

C 120309 ZMM

IN THE MATTER of an application submitted by the Department of City Planning pursuant to Sections 197-c and 201 of the New York City Charter, for an amendment of the Zoning Map, Section Nos. 3b, 5c, and 6a:

- eliminating from within an existing R8 District a 1. C1-4 District bounded by a line midway
 - between West 146th Street and West 145th Street, Broadway, a line 100 feet northerly of West 145th Street, a line 100 feet easterly of Broadway, a line 100 feet southerly of West 145th Street, Broadway, a line midway between West 145th Street and West 144th Street, and a line 100 feet westerly of Broadway;
 - changing from an R7-2 District to an R6A District property bounded by:
 - a. West 153rd Street, a line 100 feet westerly of Amsterdam Avenue, West 152nd Street, and a line 100 feet easterly of Broadway;
 - a line 100 feet southerly of West 155th b. Street, St. Nicholas Avenue, West 153rd Street, St. Nicholas Place, West 152nd

and Edgecombe Avenue, a line midway between St. Nicholas Avenue and Edgecombe Avenue, a line 100 feet northerly of West 145th Street, St. Nicholas Avenue, West 149th Street, Convent Avenue, a line midway between West 149th Street and West 148th Street, a line 100 feet westerly of Convent Avenue, West 150th Street, a line 100 feet easterly of Amsterdam Avenue, a line midway between West 146th Street and West 145th Street, Amsterdam Avenue, a line 100 feet northerly of West 145th Street, a line 100 feet easterly of Broadway, West 147th Street, a line 100 feet westerly of Amsterdam Avenue, a line midway between West 151st Street and West 150th Street, a line 100 feet easterly of Broadway, West 152nd Street, a line 100 feet westerly of Amsterdam Avenue, West 153rd Street, and Amsterdam Avenue;

a line 150 feet southerly of West 155th Street, a line midway between St. Nicholas Avenue and St. Nicholas Place, West 153rd Street, and St. Nicholas Avenue:

a line midway between West 148th Street

and West 147th Street, Convent Avenue, West 145th Street, and a line 100 feet westerly of Convent Avenue;

- a line 100 feet southerly of West 145th d. Street, Amsterdam Avenue, the southerly boundary line of Annunciation Park and its easterly and westerly prolongations, Convent Avenue, West 130th Street, Amsterdam Avenue, West 133rd Street, a line 200 feet easterly of Broadway, West 135th Street, a line 100 feet easterly of Broadway, a line 100 feet easterly of Hamilton Place, a line midway between West 138th Street and West 136th Street, Hamilton Place, West 138th Street, a line 100 feet easterly of Broadway, West 141st Street, a line 450 feet easterly of Broadway, a line midway between West 142nd Street and West 141st Street, a line 500 feet easterly of Broadway, West 143rd Street, and a line 100 feet easterly of Broadway;
- e. West 145th Street, St. Nicholas Avenue, a line 100 feet southerly of West 145th Street, a line midway between St. Nicholas Avenue and Edgecombe Avenue, the westerly center line prolongation of West 143rd Street, Bradhurst Avenue and its southerly
- f. centerline prolongation, Edgecombe Avenue, West 141st Street, and a line 100 feet westerly of St. Nicholas Avenue; and
- g. West 130th Street, St. Nicholas Terrace, West 127th Street, a line 100 feet westerly of St. Nicholas Avenue, West 126th Street, a line 100 feet westerly of Morningside Avenue, West 127th Street, a line 100 feet westerly of Convent Avenue, West 129th Street, and Convent Avenue;
- 6. changing from an R7-2 District to an R8A District property bounded by:
 - a. West 155th Street, St. Nicholas Avenue, a line 100 feet southerly of West 155th Street, and a line 100 feet easterly of Amsterdam Avenue;
 - b. Edgecombe Avenue, West 145th Street, Bradhurst Avenue, a line 100 feet southerly of West 145th Street, St. Nicholas Avenue, a line 100 feet northerly of West 145th Street, a line midway between St. Nicholas Avenue and Edgecombe Avenue, a line midway between St. Nicholas Place and Edgecombe Avenue, the easterly center line prolongation of West 152nd Street, St. Nicholas Place, West 153rd Street, a line midway between St. Nicholas Avenue and St. Nicholas Place, a line 150 feet southerly of West 155th Street, a line perpendicular to the southerly street line of West 155th Street distant 205 feet easterly (as measured along the street line) from the point of intersection of the easterly street line of St. Nicholas Avenue and the southerly street line of West 155th Street, a line 100 feet southerly of West 155th Street, St. Nicholas Place, and West 155th Street; and
 - c. a line 100 feet northerly of West 145th Street, Amsterdam Avenue, a line midway between West 146th Street and West 145th Street, a line 100 feet easterly of Amsterdam Avenue, West 145th Street, Amsterdam Avenue, a line 100 feet southerly of West 145th Street, and a line 100 feet easterly of Broadway;
 - changing from a C8-3 District to an R8A District property bounded by West 155th Street, St. Nicholas Place, a line 100 feet southerly of West

7.

and West 145th Street, a line 100 feet westerly of Broadway, West 145th Street, and a line 315 feet westerly of Broadway; and

- b. a line midway between West 146th Street and West 145th Street, a line 100 feet westerly of Convent Avenue, West 145th Street, Convent Avenue, a line midway between West 146th Street and West 145th Street, a line 100 feet westerly of St. Nicholas Avenue, a line 100 feet southerly of West 145th Street, and a line 100 feet easterly of Amsterdam Avenue;
- 12. establishing within a proposed R7A District a C1-4 District bounded by:
 - a. a line midway between West 146th Street and West 145th Street, Convent Avenue, West 145th Street, and a line 100 feet westerly of Convent Avenue;
 - b. a line 100 feet northerly of West 141st Street, a line 100 feet westerly of Amsterdam Avenue, West 141st Street, and Hamilton Place; and
 - c. a line midway between West 140th Street and West 139th Street, a line 100 feet easterly of Hamilton Place, West 138th Street, a line 100 feet easterly of Broadway, West 139th Street, and Hamilton Place;
- 13. establishing within an existing R8 District a C1-4 District bounded by West 145th Street, a line 100 feet westerly of Broadway, a line midway between West 145th street and West 144th Street, and a line 270 feet westerly of Broadway;
- 14. establishing within a proposed R8A District a C2-4 District bounded by West 155th Street, Edgecombe Avenue, a line 150 feet southerly of West 155th Street, St. Nicholas Place, a line 100 feet southerly of West 155th Street, and a line perpendicular to the southerly street line of West 155th Street distant 205 feet easterly (as measured along the street line) from the point of intersection of the easterly street line of St. Nicholas Avenue and the southerly street line of West 155th Street; and
- 15. establishing a Special Mixed Use District (MX-15) bounded by West 129th Street, a line 100 feet westerly of Convent Avenue, West 127th Street, a line 100 feet westerly of Morningside Avenue, a line midway between West 126th Street and West 125th Street/Dr. Martin Luther King Jr. Boulevard, and Amsterdam Avenue;

as shown on a diagram (for illustrative purposes only) dated May 7, 2012, and subject to the conditions of CEQR Declaration E-284.

No. 3

N 120310 ZRM CD 9 IN THE MATTER OF an application submitted by the Department of City Planning pursuant to Section 201 of the New York City Charter, for an amendment of the Zoning Resolution of the City of New York, concerning Article II, Chapter 3 (Bulk Regulations for Residential Buildings in Residence Districts), Article II, Chapter 4 (Bulk Regulations for Community Facility Buildings in Residence Districts), Article III, Chapter 3 (Bulk Regulations for Commercial and Community Facility Buildings in Commercial Districts), Article XII, Chapter 3 (Special Mixed Use Districts) for the purpose of establishing Special Mixed Use District 15, and Appendix F, relating to the application of the Inclusionary Housing Program to proposed R8A and R9X districts in Community District 9 in the Borough of Manhattan.

Matter in <u>underline</u> is new, to be added; Matter in strikeout is to be deleted; Matter with # # is defined in Section 12-10; * * * indicates where unchanged text appears in the Zoning Resolution

Article II **Residence District Regulations** Chapter 3 Bulk Regulations for Residential Buildings in **Residence Districts** 23-142 In R6, R7, R8 or R9 Districts R6 R7 R8 R9 Except as otherwise provided in the following Sections: Section 23-144 (In designated areas where the Inclusionary Housing Program is applicable) Section 23-145 (For Quality Housing buildings) (Optional provisions for certain R5 and Section 23-146 R6 Districts in Brooklyn) Section 23-147 (For non-profit residences for the elderly); In the districts indicated, the minimum required #open space ratio# and the maximum #floor area ratio# for any #zoning lot# shall be as set forth in the following table for #zoning lots# with the #height factor# indicated in the table.

* * 23-144

In designated areas where the Inclusionary Housing Program is applicable

In #Inclusionary Housing designated areas#, as listed in the table in this Section, the maximum permitted #floor area ratios# shall be as set forth in Section 23-952 (Floor area compensation in Inclusionary Housing designated areas). The locations of such areas are specified in APPENDIX F (Inclusionary Housing Designated Areas) of this Resolution.

| Community District | Zoning District |
|---------------------------------|----------------------|
| Community District 1, Bronx | R6A R7-2 R7A R7X R8A |
| Community District 4, Bronx | R8A R9D |
| Community District 7, Bronx | R7D |
| Community District 1, Brooklyn | R6 R6A R6B R7A R7-3 |
| Community District 2, Brooklyn | R7A R8A R9A |
| Community District 3, Brooklyn | R7D |
| Community District 6, Brooklyn | R7-2 |
| Community District 7, Brooklyn | R7A R8A |
| Community District 14, Brooklyn | R7A |
| Community District 3, Manhattan | R7A R8A R9A |
| Community District 6, Manhattan | R10 |
| Community District 7, Manhattan | R9A R10 |
| Community District 9, Manhattan | R8A R9X |
| Community District 1, Queens | R7A |
| Community District 2, Queens | R7X |

* * * <u>23-149</u>

Special floor area regulations for certain sites in Community District 9, Borough of Manhattan

Within the boundaries of Community District 9 in the Borough of Manhattan, all #buildings# located in R8 Districts north of West 125th Street shall be #developed# or #enlarged# pursuant to the Quality Housing Program and are subject to the #floor area# regulations set forth in Section 23-145 (For Quality Housing buildings).

<u>23-636</u>

Special height and setback regulations for certain sites in Community District 9, Borough of Manhattan

Within the boundaries of Community District 9 in the Borough of Manhattan, all #buildings# located in R8 Districts north of West 125th Street shall be #developed# or #enlarged# pursuant to the Quality Housing Program.

* * 23-952

192 or area comport

Floor area compensation in Inclusionary Housing designated areas

Maximum #Residential Floor Area Ratio#

| District Ba | ase #floor area ratio# | Maximum #floor area ratio# |
|-------------|------------------------|----------------------------|
| R6B | 2.00 | 2.20 |
| R6* | 2.20 | 2.42 |
| R6** | R6A R7-2* | 2.70 3.60 |
| R7A R7-2** | 3.45 | 4.60 |
| R7D | 4.20 | 5.60 |
| R7X | 3.75 | 5.00 |
| R8 | 5.40 | 7.20 |
| R9 | 6.00 | 8.00 |
| R9A | 6.50 | 8.50 |
| | | |
| R9D | 7.5 | 10.0 |
| <u>R9X</u> | <u>7.3</u> | <u>9.7</u> |
| R10 | 9.00 | 12.00 |
| | | |

* for #zoning lots#, or portions thereof, beyond 100 feet of a #wide street#

** for #zoning lots#, or portions thereof, within 100 feet of a #wide street#

* * * 24-523

Nicholas Place, a line 100 feet southerly of West 155th Street, and a line perpendicular to the southerly street line of West 155th Street distant 205 feet easterly (as measured along the street line) from the point of intersection of the easterly street line of St. Nicholas Avenue and the southerly street line of West 155th Street;

8. changing from an R8 District to a C6-3X District property bounded by a line midway between West 146th Street and West 145th Street, Broadway, a line 100 feet northerly of West 145th Street, a line 100 feet easterly of Broadway, a line 100 feet southerly of West 145th Street, Broadway, a line midway between West 145th Street and West 144th Street, and a line 100 feet westerly of Broadway;

- 9. changing from an M1-1 District to an M1-5/R7-2 District property bounded by West 129th Street, a line 100 feet westerly of Convent Avenue, West 127th Street, a line 100
- 10. feet westerly of Morningside Avenue, a line midway between West 126th Street and West 125th Street/Dr. Martin Luther King Jr. Boulevard, and Amsterdam Avenue;
- 11. establishing within a proposed R6A District a C1-4 District bounded by:
 - a. a line midway between West 146th Street
- Section 23-148 (For tower-on-a-base buildings in R9 Districts); and
- Section 23-149 (Special floor area regulations for certain sites in Community District 9, Borough of Manhattan)

Special height and setback regulations

R5D <u>R8</u> R10

(b)

<u>(c)</u>

(a) Community District 7, Manhattan

Within the boundaries of Community District 7 in the Borough of Manhattan, all #buildings or other structures# located in R10 Districts, except R10A or R10X Districts, shall comply with the requirements of Section 23-634 (Special height and setback regulations in R10 Districts within Community District 7, Borough of Manhattan).

Community District 9, Manhattan

Within the boundaries of Community District 9 in the Borough of Manhattan, all #buildings# located in R8 Districts located north of West 125th Street shall be #developed# or #enlarged# pursuant to the #residential bulk# regulations of the Quality Housing Program.

R5D Districts

In R5D Districts, all #buildings or other structures# shall comply with the height and setback requirements set forth in Section 23-60 (HEIGHT AND SETBACK REGULATIONS).

1896

33-433

Special height and setback regulations

- (a) Within the boundaries of Community District 7 in the Borough of Manhattan, all #buildings or other structures# located in an R10 equivalent #Commercial Districts# without a letter suffix shall comply with the requirements of Section 23-634 (Special height and setback regulations in R10 Districts within Community District7, Borough of Manhattan).
- (b) <u>Within the boundaries of Community District 9 in</u> the Borough of Manhattan, all #buildings# located in R8 Districts located north of West 125th Street shall be #developed# or #enlarged# pursuant to the #residential bulk# regulations of the Quality Housing Program.
- (c) In C1 or C2 Districts mapped within R5D Districts, all #buildings or other structures# shall comply with the height and setback requirements of Section 23-60.

* *

Article XII

Special Purpose Districts

Chapter 3 Special Mixed Use District

* *

123-662

All buildings in Special Mixed Use Districts with R6, R7, R8, R9 and R10 District designations

In #Special Mixed Use Districts# where the designated #Residence District# is an R6, R7, R8, R9 or R10 District, the height and setback regulations of Sections 23-60 and 43-40 shall not apply. In lieu thereof, all #buildings or other structures# shall comply with the height and setback regulations of this Section.

(a) Medium and high density non-contextual districts

In #Special Mixed Use Districts# where (1)the designated #Residence District# is an R6, R7, R8, R9 or R10 District, except an R6A, R6B, R7A, R7B, R7D, R7X, R8A, R8B, R8X, R9A, R9X, R10A or R10X District, the height of a #building or other structure#, or portion thereof, located within ten feet of a #wide street# or 15 feet of a #narrow street#, may not exceed the maximum base height specified in Table A of this Section, except for dormers permitted in accordance with paragraph (c) of this Section. Beyond ten feet of a #wide street# and 15 feet of a #narrow street#, the height of a #building or other structure# shall not exceed the maximum #building# height specified in Table A. However, a #building or other

> structure# may exceed such maximum #building# height by four #stories# or 40 feet, whichever is less, provided that the gross area of each #story# located above the maximum #building# height does not exceed 80 percent of the gross area of that #story# directly below it.

Table A HEIGHT AND SETBACK FOR ALL BUILDINGSIN MEDIUM AND HIGH DENSITY NON-CONTEXTUAL DISTRICTS (in feet)

| Maximum | Maximum | |
|------------------|--------------------|--------------------------|
| District | <u>Base Height</u> | <u>#Building# Height</u> |
| R6 | 60 | 110 |
| R7-1 R7-2 | 60 | 135 |
| R7-3 | 85 | 185 |
| R8 | 85 | 210 |
| R9 | 85 | 225 |
| R9-1 | 90 | 280 |
| R10 | 110 | 350 |
| | | |

In #Special Mixed Use District# 15 in the <u>(2)</u> Borough of Manhattan, where the designated #Residence District# is an R7-2 District, the height and setback regulations of paragraph (1) of this Section shall not apply. In lieu thereof, the following height and setback regulations shall apply. A #building or other structure#, or portion thereof, located within ten feet of a #wide street# or 15 feet of a #narrow street#, shall rise to a minimum height of 60 feet, and may rise to a maximum height of 85 feet, except for dormers permitted in accordance with paragraph (c) of this Section. At least 70 percent of the #aggregate width of street walls# shall be located on the #street line# and shall extend to the minimum base height of 60 feet or the height of the #building#, whichever is less. The remaining 30 percent of the #aggregate width of street walls# shall be located within eight feet of the #street line#. Existing #buildings# may be vertically #enlarged# by up to one <u>#story# or 15 feet without regard to the</u> #street wall# location provisions of this paragraph, (a)(2). Beyond ten feet of a #wide street# and 15 feet of a #narrow street#, the height of a #building or other structure# shall not exceed a maximum #building# height of 135 feet. However, a #building or other structure# may exceed a height of 135 feet by four #stories# or 40 feet, whichever is less, provided that the

gross area of each #story# located above the 135 feet does not exceed 80 percent of the gross area of that #story# directly below it.

(b) Medium and high density contextual districts

In #Special Mixed Use Districts# where the #Residence District# designation is an R6A, R6B, R7A, R7B, R7D, R7X, R8A, R8B, R8X, R9A, R9X, R10A or R10X District, no

#building or other structure# shall exceed the maximum #building# height specified in Table B of this Section.

Setbacks are required for all portions of #buildings# that exceed the maximum base height specified in Table B. Such setbacks shall be provided in accordance with the following provisions:

- (1) #Building# walls facing a #wide street# shall provide a setback at least ten feet deep from such wall of the #building# at a height not lower than the minimum base height specified in Table B. #Building# walls facing a #narrow street# shall provide a setback at least 15 feet deep from such wall of the #building# at a height not lower than the minimum base height specified in Table B.
- (2) These setback provisions are optional for any #building# wall that is either located beyond 50 feet of a #street line# or oriented so that lines drawn perpendicular to such #building# wall would intersect a #street line# at an angle of 65 degrees or less. In the case of an irregular #street line#, the line connecting the most extreme points of intersection shall be deemed to be the #street line#.
- (3) Required setback areas may be penetrated by dormers in accordance with paragraph (c) of this Section.
- (4) Where the #Residence District# designation is an R10X District, no maximum #building# height shall apply. However, the minimum coverage of any portion of a #building# that exceeds the permitted maximum base height shall be 33 percent of the #lot area# of the #zoning lot#. Such minimum #lot# coverage requirement shall not apply to the highest four #stories# of the #building#.

TABLE B HEIGHT AND SETBACK FOR ALL BUILDINGS IN MEDIUM AND HIGH DENSITY CONTEXTUAL DISTRICTS (in feet)

| | Minimum | Maximum | Maximum |
|-------------|---------|---------|------------|
| | Base | Base | #Building# |
| District | Height | Height | Height |
| R6B | 30 | 40 | 50 |
| R6A | 40 | 60 | 70 |
| R7B | 40 | 60 | 75 |
| R7A | 40 | 65 | 80 |
| R7D | 60 | 85 | 100 |
| R7X | 60 | 85 | 125 |
| R8A | 60 | 85 | 120 |
| R8B | 55 | 60 | 75 |
| R8X | 60 | 85 | 150 |
| R9A** | 60 | 95 | 135 |
| R9A* | 60 | 102 | 145 |
| R9X** | 60 | 120 | 160 |
| R9X* | 105 | 120 | 170 |
| R10A** | 60 | 125 | 185 |
| R10A* | 125 | 150 | 210 |
| R10X *** | 60 | 85 | |

* That portion of a district which is within 100 feet of a #wide street#

** That portion of a district on a #narrow street# except within a distance of 100 feet from its intersection with a The #Special Mixed Use District# is mapped in the following areas:

#Special Mixed Use District# - 14: Third Avenue/Tremont Avenue, the Bronx

The #Special Mixed Use District# - 14 is established along Third Avenue in the Bronx as indicated on the #zoning maps#.

<u>#Special Mixed Use District# - 15:</u> <u>West Harlem, Manhattan</u>

<u>The #Special Mixed Use District# - 15 is established in West</u> <u>Harlem in Manhattan as indicated on the #zoning maps#.</u>

* *

APPENDIX F: Inclusionary Housing Designated Areas * * * Manhattan

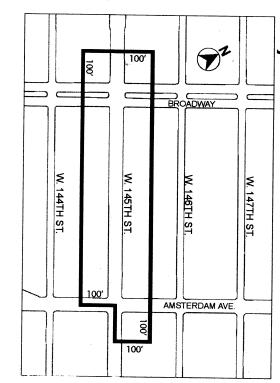
annatian * *

Manhattan Community District 9, 10 and 11

* *

In the R8A and R9X Districts within the areas shown on the following Map 2:

<u>Map 2</u>



Portions of Community District 9, Manhattan

NOTICE

On Wednesday, July 25, 2012, at 10:00 A.M., in Spector Hall, at the Department of City Planning, 22 Reade Street, in Lower Manhattan, a public hearing will be held in conjunction with the City Planning Commission's citywide public hearing pursuant to ULURP to receive comments related to a Draft **Environmental Impact Statement (DEIS) concerning** adoption of zoning map and text amendments for an area encompassing approximately 90 blocks, located in Community District 9 in Manhattan. The proposed rezoning area is currently zoned predominantly R7-2 and R8, except for an area at the southern boundary of the proposed rezoning area which is zoned M1-1 and R7A, and one lot at the northeastern corner of the proposed rezoning area which is zoned C8-3. The proposed action would rezone the area to R6A, R7A, R8Å, C6-3X, M1-5/R7-2. The proposed zoning text amendments would include zoning text amendments to establish a Special Mixed-Use District (MX 15) in West Harlem, require all R8 districts north of 125th Street to be developed pursuant to the R8 Quality Housing Program, and apply the provisions of the Inclusionary Housing Program to C6-3X (R9X equivalent zoning district) and R8A zoning districts located along West 145th Street between Broadway and Amsterdam Avenue. Comments are requested on the DEIS and will be accepted until Monday, August 6

#wide street#

*** #Buildings# may exceed a maximum base height of 85 feet in accordance with paragraph (b)(4) of this Section

(c) Permitted obstructions and dormer provisions

Obstructions shall be permitted pursuant to Sections 23-62, 24-51 or 43-42. In addition, within a required setback area, a dormer may exceed a maximum base height specified in Tables A or B of this Section and thus penetrate a required setback area, provided that, on any #street# frontage, the aggregate width of all dormers at the maximum base height does not exceed 60 percent of the length of the #street wall# of the highest #story# entirely below the maximum base height. At any level above the maximum base height, the length of a #street wall# of a dormer shall be decreased by one percent for every foot that such level of dormer exceeds the maximum base height. (See illustration of Dormer in Section 62-341).

However, all #buildings or other structures# on #waterfront blocks#, as defined in Section 62-11, shall comply with the height and setback regulations set forth for the designated #Residential District# as set forth in Section 62-34 (Height and Setback Regulations on Waterfront Blocks), inclusive.

123-90 SPECIAL MIXED USE DISTRICTS SPECIFIED 2012.

This hearing is being held pursuant to the State Environmental Quality Review Act (SEQRA) and City Environmental Quality Review (CEQR), CEQR No. 12DCP070M.

Nos. 4 & 5 *CHELSEA MARKET* No. 4

N 120142 ZRM

IN THE MATTER OF an application submitted by Jamestown Premier Chelsea Market, LP pursuant to Section 201 of the New York City Charter for an amendment of the Zoning Resolution of the City of New York, relating to Article IX, Chapter 8 (Special West Chelsea District),

Matter in <u>underline</u> is new, to be added; Matter in strike out is old, to be deleted; Matter within # # is defined in Section 12-10 (DEFINITIONS) *** indicates where unchanged text appears in the Resolution

Article IX – Special Purpose Districts

Chapter 8 Special West Chelsea District

* * * 98-03 District Plans and Maps

CD 4

The regulations of this Chapter are designed to implement the #Special West Chelsea# Plan.

The District Plan includes the following maps and illustrative diagrams in Appendices A, B and C and the special regulations in Appendices D, and E and F:

* * * Appendix E - Special Regulations for Zoning Lots Utilizing the High Line Improvement Bonus and Located Partially Within Subareas D, E and G, or within Subarea I

Appendix F - Special Regulations for Zoning Lots Utilizing the High Line Improvement Bonus Within Subarea J

* * * 98-04 Subareas and High Line Transfer Corridor

In order to carry out the provisions of this Chapter, nine ten Subareas (A through I J), and a #High Line Transfer Corridor# are established within the #Special West Chelsea District#.

Within each of the Subareas and the #High Line Transfer Corridor#, certain special regulations apply within the remainder of the #Special West Chelsea District#. The locations of the nine ten Subareas are shown in Appendix A of this Chapter.

* * *

98-14

Ground Floor Use and Transparency Requirements on Tenth Avenue

Except in Subarea J, the The-special ground floor #use# and glazing regulations of this Section apply to that portion of a #building# or other #structure# fronting on Tenth Avenue in the #Special West Chelsea District.# Ground floor #uses# in Subarea J shall be governed by the underlying #use# controls as modified by Section 98-13.

* * * <u>98-142</u>

#High Line# Level Demising Wall Requirements Within Subarea J

Any additions to the windows or other glazing located on the demising wall separating the #High Line# from any #building# located on a #zoning lot# within Subarea J at the #High Line# level shall be designed to provide for a minimum of 30 dBA noise attenuation, and any general illumination fixtures in the adjoining interior portion of the #building# shall provide a limit of 50 foot-candles of illumination within four feet of such window or glazing and shall otherwise not be pointed directly at the #High Line#.

* * * 98-21

Maximum Floor Area Ratio outside of Subareas

For all #zoning lots#, or portions thereof, located outside of Subareas A through $\underline{I} \underline{J}$, the maximum #floor area ratios# of the applicable underlying district shall apply.


* * * 98-22

Maximum Floor Area Ratio and Lot Coverage in Subareas

For all #zoning lots#, or portions thereof, located in Subareas A through I J, the maximum #floor area ratios#, #open space ratios# and #lot coverages# of the applicable underlying zoning district shall not apply.

* * *

Maximum Floor Area Ratio by Subarea



98-23 Special Floor Area and Lot Coverage Rules for Zoning Lots Over Which the High Line Passes

However, at or above the level of the #High Line bed#, #lot coverage# requirements shall apply to the entire #zoning lot#.

Within Subarea J, any easement volumes and improvements located within such volumes dedicated or granted to the City in accordance with the provisions of Appendix F in connection with an increase in the basic maximum #floor area ratio# of a #zoning lot# pursuant to Section 98-25 (High Line Improvement Bonus), shall not be considered #floor area#.

98-25

High Line Improvement Bonus

For #zoning lots# located between West 16th and West 19th Streets over which the #High Line# passes, the applicable maximum #floor area ratio# of the #zoning lot# may be increased up to the amount specified in Section 98-22 (Maximum Floor Area Ratio and Lot Coverage in Subareas), provided that:

- Prior to issuing a building permit for any (a) #development# or #enlargement# on such #zoning lot# that anticipates using #floor area# that would increase the applicable basic maximum #floor area ratio# by up to an amount specified in Section 98-22, or within Subarea J only, would cause the #floor area ratio# of a #zoning lot# to exceed the #floor area ratio# of such #zoning lot# on [INSERT EFFECTIVE DATE OF THE TEXT AMENDMENT, the Department of Buildings shall be furnished with a certification by the Chairperson of the City Planning Commission that:
 - (1) a contribution has been deposited into an escrow account or similar fund established by the City (the High Line Improvement Fund), or such contribution is secured by letter of credit or other cash equivalent instrument in a form acceptable to the City. Such contribution shall be used at the direction of the Chairperson solely for improvements to the #High Line# within the #High Line# improvement area applicable to such #zoning lot#, with such contribution being first used for improvements within that portion of the #High Line# improvement area on such #zoning lot#, or for contributions from #developments# or #enlargements# within Subarea J only, for any use with respect to the improvement, maintenance and operation of the #High Line# or the #High Line# Support Easement Volumes provided for under Appendix F, at the Chairperson's direction. Such contribution shall be made in accordance with the provisions of Appendix D, or E or F of this Chapter, as applicable;

 - (3)all additional requirements of Appendix $D_{s} \oplus E \text{ or } F$, as applicable with respect to issuance of a building permit, have been met.

* * *

- Prior to issuing a certificate of occupancy for any <u>(d)</u> portion of a #development# or #enlargement# on a #zoning lot# located within Subarea J over which the #High Line# passes that incorporates #floor area# that would cause the #floor area ratio# of a #zoning lot# to exceed the #floor area ratio# of such #zoning lot# on [INSERT EFFECTIVE DATE OF THE TEXT AMENDMENT], the Department of Buildings shall be furnished a certification by the Chairperson, that
 - (1)#High Line# Support Work has been performed on such #zoning lot#, in accordance with and to the extent required by Appendix F; and
 - <u>(2)</u> all other applicable requirements of

(g) Subarea J

The provisions set forth in paragraph (a) of this Section shall not apply to any #building# on a #zoning lot# in Subarea J. In lieu thereof the provisions of this paragraph (g) shall apply.

Mid Block Zone. (i)

The Midblock Zone shall be that portion of Subarea J located more than 150 feet west of the Ninth Avenue #street line# and more than 200 feet east of the Tenth Avenue #street line#. Within the Midblock Zone, a #building# shall have a maximum #street wall# height before setback of 130 feet, and shall have a maximum #building# height of 150 feet. Any portion of a #building# exceeding a height of 130 feet shall be set back at least 20 feet from the adjoining #street wall#.

Ninth Avenue Zone.


(ii)

The Ninth Avenue Zone shall be that portion of Subarea J within 150 feet of the Ninth Avenue #street line#. Within the Ninth Avenue Zone, any portion of a #building# shall have a maximum #street wall# height of 130 feet before setback and a maximum #building# height of 160 feet. Any #building# located above a height of 130 feet shall be set back at least 5 feet from the Ninth Avenue #street wall# and at least 15 feet from the West 15th Street and West 16th Street #street walls#.

(iii) Tenth Avenue Zone.

> The Tenth Avenue Zone shall be that portion of a #zoning lot# within 200 feet of the Tenth Avenue #street line#. Within the Tenth Avenue Zone, any portion of a #building# shall have a maximum #street wall# height of 185 feet before setback and a maximum #building# height of 230 feet. Any portion of a #building# located above a height of 185 feet shall be setback at least 10 feet from the #street line# and any portion of a #building# above a height of 200 feet shall be setback at least 25 feet from the #street line#. In addition, the #street wall# of any #enlargement# located within the Tenth Avenue Zone shall include a recess with a minimum depth of 15 feet and a minimum height of 15 feet. Such recessed #street wall# shall be located directly above the roof of any #building# existing on **INSERT EFFECTIVE DATE OF THE ZONING** TEXT AMENDMENT], shall extend at least 25 feet along the West 15th Street frontage, and shall extend along at least 70% of the Tenth Avenue #street wall#, including all of the Tenth Avenue #street wall# located within 50 feet of the West 15th Street #street line#. Permitted obstructions allowed pursuant to Section 33-42 (Permitted Obstructions) may be located within such recessed area.

Minimum and Maximum Base Height and Maximum Building Height by District or Subarea



| * | | | | | |
|-----------------|-------------|-------------|------------------------------------------|---------------|-----|
| Sub-area | Basic | Increase in | Increase in Increase in Inclusionary Hou | Inclusionary | Hou |
| | #floor area | | FAR with | FAR | Inc |
| | ratio# | #High Line | #High Line #High Line# | required to | FA |
| | (max) | Transfer | Improvement be | be | Inc |
| | | Corridor# | Bonuses (98- transferred | transferred | Ho |
| | | (98-30) | 25) | (minimum) Pro | Pro |
| | | | | | 66) |
| * * * | | | | | |
| [] ⁴ | 5.0 | NA | 2.5 | NA | NΑ |
| J | <u>5.0</u> | NA | <u>2.5</u> | NA | NA |
| F | | NA NA | 2.5 2.5 | | NA |

| Appendix F | have | been | <u>met.</u> |
|------------|------|------|-------------|
| | | | |

For temporary certificates of occupancy, certification with respect to performance of work shall be of substantial completion of the work as determined by the Chairperson. For permanent certificates of occupancy, certification with respect to performance of work shall be final completion of the work, as determined by the Chairperson.

* * *

98-421

Obstruction over the High Line

Within the #Special West Chelsea District#, the #High Line# shall remain open and unobstructed from the #High Line bed# to the sky, except for improvements constructed on the #High Line# in connection with the use of the #High Line# as a public open space and except where the #High Line# passes through and is covered by a #building# existing on [INSERT EFFECTIVE DATE OF THE ZONING TEXT AMENDMENTI.

* * *

98-423

Street wall location, minimum and maximum base heights and maximum building heights

The provisions set forth in paragraph (a) of this Section shall apply to all #developments# and #enlargements#. Such provisions are modified for certain subareas as set forth in paragraphs (b) through (f) (g) of this Section.

* *

| Minimum Height (in feet) | | NA | NA | NA |
|-----------------------------|-----|------------------------------------|----------------------------------------|--------------------------------------|
| District or Subarea | * * | Subarea J (i) Mid NA Block Zone | Subarea J (ii) Ninth NA Avenue Zone | Subarea J (iii) Tenth Avenue Zone |

* * *

6

see Section 98-423, paragraph (g) * *

98-55

Requirements for Non-Transparent Surfaces on the East Side of the High Line

Except in Subarea J, any Any portion of such #High Line

frontage# that is 40 feet or more in length and contains no transparent element between the level of the High Line bed# and an elevation of 12 feet above the level of the #High Line bed#, shall be planted with vines or other plantings or contain artwork.

98-61

High Line Access Or Support Easement Volumes Requirement

For all #developments# or #enlargements# within the #Special West Chelsea District#, an easement volume to facilitate public pedestrian access to the #High Line# via stairway and elevator (hereinafter referred to as "primary access"), shall be provided on any #zoning lot# over which the #High Line# passes that, on or after December 20, 2004, has more than 5,000 square feet of #lot area#. For all #developments# or #enlargements# within Subareas H, I and J that are developed pursuant to Section 98-25, this provision does not apply.

* * *

98-62

High Line Access Easement Regulations

The provisions of this Section shall apply to any #zoning lot# providing an access easement volume other than a #zoning lot# developed pursuant to Section 98-25, as follows:

[Amend the map in Appendix A to include the new Subarea J as follows:]

Appendix A

Special West Chelsea District and Subareas

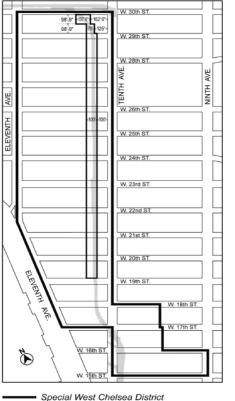


🗌 High Line

[Amend the map in Appendix B to include the Chelsea Market block in the Special West Chelsea District as follows:]

Appendix B

High Line Transfer Corridor



issuance of a building permit for such #development# or #enlargement# pursuant to paragraph (a) of Section 98-25 (High Line Improvement Bonus); (2) the performance of improvements as a condition of issuance of temporary or permanent certificates of occupancy pursuant to paragraph (d) of Section 98-25; and (3) the option of the Owner to offer to the City an additional #High Line# Support Easement Volume. The term "parties in interest" as used herein shall mean "parties-in-interest," as defined in paragraph (f)(4) of the definition of #zoning lot# in Section 12-10.

- Requirements for Issuance of Building Permit (a) Pursuant To Paragraph (a) of Section 98-25
- (1) As a condition of certification:
 - Owner shall, subject to a deduction (i) pursuant to other provisions of this Appendix F, deposit into the #High Line# Improvement Fund, or secure by letter of credit or other cash equivalent instrument in a form acceptable to the City, a contribution for each square foot of #floor area# which causes the #floor area ratio# of a #zoning lot# to exceed the #floor area ratio# of such #zoning lot# on [INSERT DATE OF THE EFFECTIVE DATE OF THE TEXT AMENDMENT], up to the amount specified in Section 98-22 (Maximum Floor Area Ratio and Lot Coverage in Subareas) Such contribution shall be \$58.08 per square foot of #floor area# as of [INSERT DATE OF THE EFFECTIVE DATE OF THE TEXT AMENDMENT], and shall be adjusted July 1 of the following year and each year thereafter by the percentage change in the Consumer Price Index for all urban consumers as defined by the U.S. Bureau of Labor Statistics
 - (ii) All parties-in-interest shall execute a restrictive declaration including easements to the City in a form acceptable to the City providing for the #High Line# Support Easement Volumes and addressing the terms described in this paragraph (a)(1)(ii):
 - Locations and Dimensions: The (a) #High Line# Support Easement Volumes shall be sized and located to accommodate the following amenities, all of which shall be located within the #buildings# located within the Tenth Avenue Zone as described in Section 98-423(g)(iii):
 - (1)Exclusive easements for public restrooms for each gender with an aggregate area of no less than 560 square feet (and which need not be more than 700 square feet) located adjacent to the #High Line# with direct access to the #High Line# for each of the male public restroom and the female public restroom;
 - (2)Exclusive easements for #High Line# support space with an aggregate area of no less than 2,400 square feet (and which need not be more than 3,000 square feet) of which up to 800 square feet may be located on a mezzanine level, such space to be located adjacent and accessible to the #High Line#;
 - (3)Exclusive easements for #High Line# support space located in the cellar level in an aggregate area no less than 800 square feet (but need not be more than 1,000 square feet);

WEDNESDAY, JULY 18, 2012

fitting-out, operating, maintaining, repairing, restoring and replacement of the #High Line# Support Easement Volumes), except that (i) the public may use the public restrooms, (ii) up to 650 square feet of space adjacent to the #High Line# may be used exclusively for educational and related programming that is at no cost to the public and (iii) if dedicated to the City in accordance with paragraph (d)of this Appendix F, the optional additional #High Line# Support Easement Volume may be accessible to the public as part of concessions or other uses that relate to the #High Line#. The City or its designee shall at all times use, operate and maintain the #High Line# Support Easement Volumes so as not to interfere with the use and enjoyment of the #buildings# located within Subarea J. The #High Line# support spaces described in paragraph (a)(1)(ii)(a)(2) and (3) shall be accessible by a dedicated freight elevator that connects to nonexclusive portions of the #building#, including a loading facility at #curb level#, through which the City or its designee shall be provided with a nonexclusive easement to enable reasonable and customary access.

Effective Date: The City's or its designee's rights to utilize the #High Line# Support Easement Volumes shall commence on the date that the #High Line# Support Work has been completed in accordance with paragraph (b)(1) of this Appendix F, or in the event of default of Owner in accordance with paragraph (c) of this Appendix F, the date that the City has notified Owner that it intends to perform such #High Line# Support Work in accordance with paragraph (c).

(c)

(d)

- Notice by the Department of City Planning of its receipt of a certified copy of the restrictive declaration shall be a precondition to issuance by the Commissioner of Buildings of any building permits including any foundation or alteration permit for any #development# of #enlargement# which causes the #floor area ratio# of a #zoning lot# to exceed the #floor area ratio# of such #zoning lot# on [INSERT DATE OF THE EFFECTIVE DATE OF THE TEXT AMENDMENT].
- (iii) Owner shall submit plans for the #High Line# Support Work described in paragraph (b)(1) that demonstrate compliance with the provisions of this Appendix F, and are consistent with New York City Department of Parks and Recreation standards and best practices governing material life and maintenance, for review and approval by the Chairperson of the City Planning Commission.
- (iv)

made pursuant to Section 98-25(a) is with respect to additional #floor area# to be added to a #building# or portion of a

Solely in the event the initial certification

High Line Transfer Corridor Hiah Line

* * *

APPENDIX F

Special Regulations for Zoning Lots Utilizing the High Line Improvement Bonus and Located Within Subarea J

This Appendix sets forth additional requirements governing #zoning lots# located within Subarea J over which the #High Line# passes with respect to a #development# or #enlargement# which involves an increase in the applicable basic maximum #floor area ratio# of the #zoning lot# up to the amount specified in Section 98-22 (Maximum Floor Area Ratio and Lot Coverage in Subareas), with respect to: (1) the (4)

(b)

Exclusive use of a dedicated freight elevator that shall provide access to the cellar level, a shared loading facility at street level, the level of the #High Line bed# and the level of the #High Line# support space described in paragraph (a)(1)(ii)(a)(2); and

- Non-exclusive easements for $\left(i\right)$ (5)access between the dedicated freight elevator and (a) the shared loading facility at grade level and (b) the #High Line# support space located in the cellar level; and (ii) use of the shared loading facility as more particularly set forth in paragraph (a)(1)(ii)(b).
 - #Use#: The #High Line# Support Easement Volumes shall not be dedicated for use by the general public but rather for use by the City or its designee for storage, delivery of materials and support of #uses# within the #High Line# (and in connection therewith, the
- #building# located outside of the Tenth Avenue Zone as described in Section 98-423(g)(iii) only, then Owner shall enter into agreements with the City or its designee, in form reasonably acceptable to the City, to provide interim access in accordance with such agreements to the #High Line# through a non-exclusive loading facility and an existing freight elevator. Such agreements shall provide that any space within the existing #building# may be used by the City or its designee at no cost, except the City or its designee shall be obligated to pay for the proportionate costs of utilities, maintenance and other building expenses associated with its use of such loading facility and elevator, and for any improvements or modifications to such space that may be requested by the City or its designee. Such interim access shall cease upon the date that the City or its designee commences utilization of the #High Line# Support Easement Volumes in accordance with paragraph (a)(1)(ii)(c) of this Appendix F.

(2)

The location of #floor area# which would cause the #floor area ratio# of a zoning lot to exceed the #floor area ratio# of such #zoning lot# on [INSERT DATE OF THE EFFECTIVE DATE OF THE TEXT

WEDNESDAY, JULY 18, 2012

AMENDMENT] and be subject to the provisions of Section 98-25, shall be considered to be the topmost portion of the #development# or #enlargement# unless, at the time of certification pursuant to Section 98-25, paragraph (a), Owner designates on plans submitted to the Chairperson of the City Planning Commission, subject to the concurrence of the Chairperson of the City Planning Commission, an alternate location.

- (b) Requirements for Issuance of Certificates of Occupancy Pursuant To Paragraph (d) of Section 98-25:
 - (1) #High Line# Support Work Pursuant to Paragraph (d) of Section 98-25
 - Owner shall perform #High Line# Support Work subject to the provisions of this paragraph, (b)(1). For temporary certificates of occupancy, certification pursuant to Section 98-25, paragraph (d), shall be the substantial completion of the work. For permanent certificates of occupancy, certification shall be of final completion of the work.
 - (ii) The #High Line# Support Work shall consist of the following:
 - (a) The construction, fit-out and delivery in an operative condition of public restrooms described in paragraph

 (a)(1)(ii)(a)(1) of this Appendix F, furnished with restroom fixtures, including six waterclosets for women, an aggregate of six waterclosets and/or urinals for men and three sinks in each restroom, and provided with utility connections.
 - The construction of the core and (b) shell of the #High Line# support space described in paragraphs (a)(1)(ii)(a)(2) and (3) of this Appendix F, including the provision of and access to separately metered gas, ventilation, water, sewers, electricity and telecommunications utilities systems commonly available in the #building# sufficient to support the anticipated uses of the support space. Within the portion of the #High Line# support space in the vicinity of the level of the #High Line bed#, the Owner will install a kitchen exhaust duct from such support space to a suitable point of discharge and will provide access to the #building# sprinkler standpipe and fire alarm system. Such support space shall also include access to a storage mezzanine pursuant to a dedicated lift, and there shall be a clear path at least five feet wide from the lift to the dedicated freight elevator described in paragraph (b)(1)(ii)(c) below. The Owner will not be responsible for distributing any utility services within the #High Line# support space or for providing any ancillary equipment for the kitchen exhaust duct.

(c)

- (c) The construction of the dedicated freight elevator described in paragraph (a)(1)(ii)(a)(2) of this Appendix F, with a minimum capacity of 3,000 pounds.
- (iii) Following the completion of the #High Line# Support Work described in paragraph (b)(1)(ii), all subsequent costs of operating, maintaining, repairing, replacing and additional fit-out of the #High Line# support space shall be exclusively the responsibility of the City and not the Owner; provided that the Owner shall be responsible for the repair and replacement of any defective #High Line# Support Work for a period of one year after completion thereof.

THE CITY RECORD

for #floor area# in a #development# or #enlargement# which causes the #floor area ratio# on a #zoning lot# to exceed the #floor area ratio# of such #zoning lot# on [INSERT DATE OF THE EFFECTIVE DATE OF THE TEXT AMENDMENT] until the #High Line# Support Work described in paragraph (b)(1) of this Appendix F shall have been substantially completed or finally completed, as the case may be.

- (vi) Notwithstanding anything to the contrary in this paragraph (b)(1), if certification is initially made pursuant to Section 98-25(a) with respect to additional #floor area# to be added to a #building# or portion of a #building# located outside of the Tenth Avenue Zone as described in Section 98-423(g)(iii) only, then the conditions to certification pursuant to Section 98-25, paragraph (d) for a permanent or temporary certificate of occupancy shall not apply to such #building# or portion of a #building# and the following conditions shall apply instead:
 - (a) Owner shall deliver a letter of credit or other security reasonably satisfactory to the City in an amount reasonably determined by the City as sufficient for the City to perform the #High Line# Support Work described in paragraph (b)(1) of this Appendix F, which letter of credit or other security may be drawn or exercised by the City in the event of a default by Owner in accordance with paragraph (c)(ii) of this Appendix F; and
 - (b) Owner shall enter into an agreement with the City in a form reasonably acceptable to the City requiring Owner to commence the #High Line# Support Work described in paragraph (b)(1) of this Appendix F no later than September 1, 2017, subject to force majeure as determined by the Chairperson, and shall thereafter diligently prosecute the same to completion pursuant to an agreed-upon schedule, subject to force majeure as determined by the Chairperson.
- In the event Owner is in default of its obligations pursuant to the agreements required by paragraph (b)(1)(vi) of this Appendix F:
 - the City shall be entitled to draw the letter of credit or exercise the other security described in paragraph (b)(1)(i)(a) and to take possession of the #High Line# Support Easement Volumes following delivery of notice to Owner that the City intends to perform the #High Line# Support Work in accordance with provisions to be set forth in the restrictive declaration described in paragraph (a)(1)(ii);
 - (2) the City shall return to Owner any contribution made to the #High Line# Improvement Fund with respect to additional #floor area# to be added to a #building# or portion of a #building# located within the Tenth Avenue Zone as described in Section 98-423(g)(iii); and
 - no additional building permit may be (3)issued pursuant to Section 98-25, paragraph (a) with respect to a #development# or #enlargement# to be located within the Tenth Avenue Zone as described in Section 98-423(g)(iii), nor may any temporary or permanent certificates of occupancy be issued pursuant to Section 98-25, paragraph (d), for #floor area# in such a #development# or #enlargement# which causes the #floor area ratio# on a #zoning lot# to exceed the #floor area ratio# of such #zoning lot# on [INSERT DATE OF THE EFFECTIVE DATE OF THE TEXT AMENDMENT].

If Owner elects to exercise such option, the Owner shall provide an appraisal from an appraiser reasonably acceptable to the City who is a member of the American Institute of Real Estate Appraisers (or its successor organization) establishing the fair market value of the additional #High Line# Support Easement Volume to be so dedicated. The term "fair market value" shall mean the price at which such additional #High Line# Support Easement Volume would change hands between

<u>(2)</u>

a willing buyer and a willing seller, both acting rationally, at arm's length, in an open and unrestricted market. The appraisal shall determine such fair market value of the additional #High Line# Support Easement Volume based on its highest and best lawful as-of-right uses, valued in an unimproved core and shell physical condition (including any existing structural elements, such as the demising wall separating the #High Line# from the additional easement volume) and considered unencumbered by any leases, mortgages or other matters that will be released or otherwise subordinate to the grant of such additional #High Line# Support Easement Volume to the City. The appraisal shall not assume that as-of-right uses of the additional #High Line# Support Easement Volume may enjoy any access to and from the #High Line#. Any other appraisal assumptions or instructions not set forth herein shall be subject to approval by the City.

- (3) If such option is exercised by Owner, the City shall have up to 60 days from the delivery of the written notice described in paragraph (d)(1) to irrevocably accept or decline the exercise of the option by written notice to Owner. If the City does not so accept or decline the option within said 60 day period, then the option shall be deemed declined and neither the City nor Owner shall have any further rights or obligations under this paragraph (d).
- (4) If such option is exercised by Owner and accepted by the City, the restrictive declaration described in paragraph (a)(1)(ii) of this Appendix F shall provide or shall be amended to include the additional #High Line# Support Easement Volume within the grant to the City, and the value of the additional #High Line# Support Easement Volume as set forth in the appraisal shall be the responsibility of the City and may be deducted in whole or in part from the #High Line# Improvement Fund contribution required pursuant to paragraph (a)(1) of this Appendix F.
- In the event that the City requests Owner <u>(5)</u> to perform any work in conjunction with the dedication of the additional #High Line# Support Easement Volume and the Owner agrees to perform such work, then the cost of such additional work shall be the responsibility of the City and may be deducted in whole or in part from the #High Line# Improvement Fund contribution required pursuant to paragraph (a)(1) of this Appendix F. All costs of fitting-out, operating, maintaining, repairing and replacing the additional #High Line# Support Easement Volume shall be exclusively the responsibility of the City and not the Owner.

- (iv) The cost to Owner of the #High Line# Support Work shall not exceed
 \$2,544,000. In the event that the City requests Owner to perform any additional work in conjunction with the #High Line# Support Work and the Owner agrees to perform such additional work, then the cost of such additional work shall be the responsibility of the City and may be deducted in whole or in part from the #High Line# Improvement Fund contribution required pursuant to paragraph (a)(1) of this Appendix F.
- Except as set forth in paragraph (b)(1)(v) below, no temporary or permanent certificates of occupancy may be issued pursuant to Section 98-25, paragraph (d),
- (d) Option to Offer an Additional #High Line# Support Easement Volume:
 - (1) Owner, at its sole option, may elect to offer to the City an easement comprising up to 7,500 square feet of #floor area# within the #building# adjacent to the #High Line# and at the vicinity of the level of the #High Line bed# as an additional #High Line# Support Easement Volume by written notice to the Chairperson of the City Planning Commission, with a copy to the Commissioner of the Department of Parks and Recreation. Such written notice shall be delivered contemporaneously with the Owner's first request for the certification

C 19014

C 120143 ZMM

IN THE MATTER OF an application submitted by Jamestown Premier Chelsea Market, LP pursuant to Sections 197-c and 201 of the New York City Charter for the amendment of the Zoning Map, Section No. 8b, by establishing a Special West Chelsea District (WCh) bounded by West 16th Street, Ninth Avenue, West 15th Street and Tenth Avenue, as shown on a diagram (for illustrative purposes only) dated April 9, 2012.

YVETTE V. GRUEL, Calendar Officer City Planning Commission 22 Reade Street, Room 2E New York, New York 10007 Telephone (212) 720-3370

jy11-25

EMPLOYEES RETIREMENT SYSTEM

INVESTMENT MEETING

CD 4

Please be advised that the next Investment Meeting of the Board of Trustees of the New York City Employees' Retirement System has been scheduled for Tuesday, July 24, 2012 at 9:30 A.M. to be held at the New York City Employees' Retirement System, 335 Adams Street, 22nd Floor Boardroom, Brooklyn, NY 11201-3751.

jy17-23

INFORMATION TECHNOLOGY AND TELECOMMUNICATIONS

FRANCHISE ADMINISTRATION

PUBLIC HEARING

NOTICE OF A FRANCHISE AND CONCESSION REVIEW COMMITTEE PUBLIC HEARING to be held on Monday, August 6, 2012 commencing at 2:30 P.M. at 22 Reade Street, Borough of Manhattan in the matter of a proposed assignment of a public pay telephone franchise from the current franchisee, Comet Communications, Inc. ("Comet"), to Vector Telecom LLC. Vector Telecom, LLC is proposing to acquire Comet's interest in, and to assume Comet's obligations under, Comet's franchise agreement with the City of New York, which grants the non-exclusive right and consent to install, operate, repair, maintain, upgrade, remove and replace public pay telephones on, over and under the inalienable property of the City.

Copies of the proposed assignment and assumption agreement and the existing franchise agreement may be viewed at the Department of Information Technology and Telecommunications, 2 Metrotech Center, 4th Floor, Brooklyn, New York 11201, from July 13, 2012 through August 6, 2012, between the hours of 9:30 A.M. and 3:30 P.M., excluding Saturdays, Sundays and holidays. Hard copies of the proposed assignment and assumption agreement and existing franchise agreement may be obtained, by appointment, at a cost of \$.25 per page. All payments shall be made at the time of pickup by check or money order made payable to the New York City Department of Finance. The proposed assignment and assumption agreement and existing franchise agreement may also be obtained in PDF form at no cost, by email request. Interested parties should contact Roxanne Chambers at (212) 788-6610 or by email at RChambers@doitt.nyc.gov.

NOTE: Individuals requesting sign language interpreters at the public hearing should contact the Mayor's Office of Contract Services, Public Hearing Unit, 253 Broadway, 9th Floor, New York, New York 10007, (212) 788-7490, no later than SEVEN (7) BUSINESS DAYS PRIOR TO THE PUBLIC HEARING. TDD users should call Verizon relay service.

The Hearing may be cablecast on NYC Media Group channels.

jy13-a6

LANDMARKS PRESERVATION COMMISSION

PUBLIC HEARINGS

NOTICE IS HEREBY GIVEN that pursuant to the provisions of Title 25, chapter 3 of the Administrative Code of the City of New York (Sections 25-307, 25-308, 25,309, 25-313, 25-318, 25-320) (formerly Chapter 8-A, Sections 207-6.0, 207-7.0, 207-12.0, 207-17.0, and 207-19.0), on Tuesday, July 24, 2012 at 9:30 A.M. in the morning of that day, a public hearing will be held in the Conference Room at 1 Centre Street, 9th Floor, Borough of Manhattan with respect to the following properties and then followed by a public meeting. Any person requiring reasonable accommodation in order to participate in the hearing or attend the meeting should call or write the Landmarks Commission no later than five (5) business days before the hearing or meeting.

CERTIFICATE OF APPROPRIATENESS

BOROUGH OF BROOKLYN 13-2905 - Block 26,5 lot 43 -50 Court Street - Borough Hall Skyscraper Historic District A Renaissance Revival style office/commercial building designed by William E. Lehman in 1913. Application is to replace a marquee. Community District 2.

CERTIFICATE OF APPROPRIATENESS

BOROUGH OF BROOKLYN 13-1085 - Block 777, lot 77-120 Montague Street - Brooklyn Heights Historic District A Greek Revival style residence constructed in 1840-1849 and altered prior to designation. Application is to install a trash enclosure. Community District 2.

CERTIFICATE OF APPROPRIATENESS

BOROUGH OF BROOKLYN 13-3663 - Block 300, lot 7-118 Congress Street - Cobble Hill Historic District

A brick rowhouse designed by John Hauser and built in 1906. Application is to legalize the replacement of the stoop, the construction of walls and a gate, and the installation of an areaway fence without Landmarks Preservation Commission permits. Community District 5.

CERTIFICATE OF APPROPRIATENESS

BOROUGH OF MANHATTAN 13-0009 - Block 46, lot 3-100 Broadway - American Surety Company Building Individual Landmark

A neo-Renaissance style office building designed by Bruce Price and built in 1894-96, and enlarged in the 1920s with additions designed by Herman Lee Meader. Application is to alter the facade and install storefront infill. Community District 1.

CERTIFICATE OF APPROPRIATENESS

BOROUGH OF MANHATTAN 13-1700 - Block 178, lot 19-225 West Broadway - Tribeca East Historic District Two dwellings built circa 1810, which were subsequently combined, and highly altered in the twentieth century. Application is to install new storefront infill, replace metal steps, and install signage. Community District 1.

CERTIFICATE OF APPROPRIATENESS

BOROUGH OF MANHATTAN 13-2707 - Block 107, lot 34-246 Front Street, aka 267 1/2 Water Street - South Street Seaport Historic District An empty lot. Application is to construct a new building.

Zoned C6-4. Community District 1.

CERTIFICATE OF APPROPRIATENESS

BOROUGH OF MANHATTAN 13-1857 - Block 521, lot 13-307-309 Mott Street - NoHo East Historic District A pair of Italianate style tenement buildings, built c. 1867-68. Application is to legalize alterations to facade while a permit is pending, legalize the installation of entrances without Landmarks Preservation Commission permits, and to install light fixtures and new windows. Community District 2.

CERTIFICATE OF APPROPRIATENESS

BOROUGH OF MANHATTAN 13-0884 - Block 544, lot 72-27 East 4th Street - NoHo Historic District Extension A garage and repair shop designed by Herman Kron and built in 1945-46. Application is to demolish the existing building and construct a new building. Zoned M1-5B. Community District 2.

CERTIFICATE OF APPROPRIATENESS

BOROUGH OF MANHATTAN 13-1414 - Block 530, lot 25-37 Great Jones Street - NoHo Historic District Extension A utilitarian style garage and warehouse building designed by Lewis C. Patton and built in 1917-18. Application is to alter the front and rear facades and construct a rooftop addition. Zoned M1-5B. Community District 2.

MODIFICATION OF USE AND BULK

BOROUGH OF MANHATTAN 13-1415 - Block 530, lot 25-37 Great Jones Street - NoHo Historic District Extension A utilitarian style garage and warehouse building designed by Lewis C. Patton and built in 1917-18. Application is to request that the Landmarks Preservation Commission issue a report to City Planning Commission relating to an application for a Modification of Use Pursuant to Section 74-711 of the Zoning Resolution. Zoned M1-5B. Community District 2.

CERTIFICATE OF APPROPRIATENESS

BOROUGH OF MANHATTAN 12-8706 - Block 567, lot 14-16 East 10th Street - Greenwich Village Historic District A Greek Revival style rowhouse with Italianate style detailing built in 1848. Application is to construct rooftop bulkheads, railings, and excavate the cellar level and rear yard. Community District 2.

CERTIFICATE OF APPROPRIATENESS

BOROUGH OF MANHATTAN 13-1729 - Block 487, lot 6-498 Broome Street - SoHo-Cast Iron Historic District A store building designed by Ernest Greis, and built in 1885. Application is to construct a rooftop addition, replace windows, and install storefront infill. Zoned M1-5A. Community District 2.

MODIFICATION OF USE AND BULK

BOROUGH OF MANHATTAN 13-1441 - Block 487, lot 6-498 Broome Street - SoHo-Cast Iron Historic District A store building designed by Ernest Greis, and built in 1885. Application is to request that the Landmarks Preservation Commission issue a report to the City Planning Commission relating to an application for Modification of Use Pursuant to 74-711 of the Zoning Resolution. Zoned M1-54 Sectio Community District 2.

A residential building with a commercial ground floor built in 1845. Application is to install storefront infill. Community District 4.

CERTIFICATE OF APPROPRIATENESS

BOROUGH OF MANHATTAN 12-6033 - Block 719, lot 44-400 West 22nd Street, aka 195 9th Avenue - Chelsea Historic District

A one-story building built as an extension to 400 West 22nd Street. Application is to install storefront infill and legalize the installation of a rooftop fence without Landmarks Preservation Commission permit(s). Community District 4.

CERTIFICATE OF APPROPRIATENESS

BOROUGH OF MANHATTAN 12-5106 - Block 830, lot 37-250-252 Fifth Avenue, aka 1-5 West 28th Street - Madison North Square Historic District

A neo-Classical style bank building designed by McKim, Meade and White and built between 1907 and 1928. Application is to construct a new building, construct a rooftop addition, replace doors, alter openings, and install a canopy. Zoned M1-6/C5-2. Community District 5.

CERTIFICATE OF APPROPRIATENESS

BOROUGH OF MANHATTAN 13-3682 - Block 805, lot 81-130 West 30th Street - 130 West 30th Street Building-Individual Landmark

An Assyrian Revival style office building designed by Cass Gilbert and built in 1927-1928. Application is to install storefront infill and a canopy, and modify the rear facade. Community District 5.

CERTIFICATE OF APPROPRIATENESS BOROUGH OF MANHATTAN 13-2619 - Block 835, lot 41-350 Fifth Avenue - The Empire State Building - Individual Landmark and Interior Landmark

An Art Deco style office building with an Art Deco style lobby, all designed by Shreve, Lamb, and Harmon, and built in 1930-31. Application is to establish a master plan governing the future installation of elevator controls. Community District 5.

ADVISORY REPORT

BOROUGH OF MANHATTAN 13-0241 - Block 1257, lot 2-Bryant Park - Scenic Landmark A formal French style garden designed in 1933 by Lusby

Simpson and reconstructed and partially redesigned by Hanna/Olin in 1988-91. Application is to establish a master plan governing seasonal installations. Community District 5.

CERTIFICATE OF APPROPRIATENESS

BOROUGH OF MANHATTAN 13-1337 - Block 1144, lot 47-136 West 73rd Street - Upper West Side/Central Park West Historic District

A neo-Grec/ Queen Anne style rowhouse designed by Gilbert A. Shellenger and built in 1882-83. Application is to construct a rear addition. Zoned R8B. Community District 7.

CERTIFICATE OF APPROPRIATENESS

BOROUGH OF MANHATTAN 13-1777 - Block 1126, lot 29-135 Central Park West - Upper West Side/ West 73-74th Street Historic District

A Beaux-Arts style apartment building designed by Clinton & Russell and built in 1904-07. Application is to replace steps at entrances. Community District 7.

BINDING REPORT

BOROUGH OF MANHATTAN 13-3171 - Block 1148, lot 14-Columbus Avenue, Between West 76th Street and West 77th Street - Upper West Side/Central Park West Historic District A commercial thoroughfare laid out in 1811. Application is to install plantings and seating, on the sidewalk. Community District 7.

CERTIFICATE OF APPROPRIATENESS

BOROUGH OF MANHATTAN 12-4384 - Block 1128, lot 11-41 West 75th Street - Upper West Side/Central Park West Historic District

A Renaissance Revival style rowhouse designed by George M. Walgrove and built in 1890-91. Application is to alter the rear facade and excavate the cellar. Community District 7.

CERTIFICATE OF APPROPRIATENESS

BOROUGH OF MANHATTAN 12-5646 - Block 1202, lot 11-53 West 88th Street - Upper West Side/Central Park West Historic District

A Romanesque Revival Style rowhouse, designed by Neville & Bagge and built in 1892-94. Application is to legalize the construction of a stoop and areaway walls in non-compliance with Certificate of No Effect 09-6151. Community District 7.

A row of four Italianate style rowhouses built c. 1850s and altered for institutional use, and a two-story building built c. 1983. Application is to alter the front and rear facades of the rowhouses and construct rooftop additions, and to demolish the modern building and construct five rowhouses. Zoned R6. Community District 6.

CERTIFICATE OF APPROPRIATENESS

BOROUGH OF BROOKLYN 13-2798 - Block 312, lot 23-244 Baltic Street - Cobble Hill Historic District An Italianate style carriage house built c. 1860. Application is to replace the garage door. Community District 6.

BINDING REPORT

BOROUGH OF QUEENS 12-7189 - Block 5917, lot 1-Building 207 and 207A - Fort Totten Historic District A Colonial Revival style semi-attached residence designed by the Office of the Quartermaster General and built in 1905. Application is to install a barrier-free access lift and ramps, and to remove windows. Community District 7.

CERTIFICATE OF APPROPRIATENESS BOROUGH OF BRONX 12-9366 - Block 5939, lot 463-5241 Independence Avenue - Riverdale Historic District

A vacant lot. Application is to construct a new house. Zoned R-1-1, NA-2. Community District 8.

CERTIFICATE OF APPROPRIATENESS

BOROUGH OF BRONX 13-2287 - Block 2829, lot 19-1989 Morris Avenue - Morris Avenue Historic District

CERTIFICATE OF APPROPRIATENESS BOROUGH OF MANHATTAN 12-6967 - Block 465, lot 10-106 East 10th Street - St. Mark's Historic District A late Italianate style rowhouse, designed by J. J. Jardine and built in 1867. Application is to construct a rooftop bulkhead, modify a parapet, and excavate the rear yard. Community District 3.

CERTIFICATE OF APPROPRIATENESS

BOROUGH OF MANHATTAN 12-7092 - Block465, lot 12-110 East 10th Street - St. Mark's Historic District A late Italianate style rowhouse, designed by J. J. Jardine and built in 1867. Application is to excavate the rear yard. Community District 3.

CERTIFICATE OF APPROPRIATENESS

BOROUGH OF MANHATTAN 13-1191 - Block 897, lot 16-Square Historic District

A Greek Revival style meeting house and seminary building designed by Charles Bunting and built in 1861. Application is to alter the areaway, install gates, deck, and a storage shed. Community District 3.

CERTIFICATE OF APPROPRIATENESS

BOROUGH OF MANHATTAN 13-1089 - Block 717, lot 43-400 West 20th Street, aka 169 9th Avenue - Chelsea Historic District

CERTIFICATE OF APPROPRIATENESS BOROUGH OF MANHATTAN 12-9093 - Block 1409, lot 50-170 East 75th Street - Upper East Side Historic District Extension

An Arts and Crafts style rowhouse designed by Hill and Stout and built in 1880-81, and converted into an automobile stable in 1902. Application is to construct additions and modify a dormer. Zoned C1-8X. Community District 8.

CERTIFICATE OF APPROPRIATENESS

BOROUGH OF MANHATTAN 13-3786 - Block 1391, lot 54-50 East 77th Street - Upper East Side Historic District An Art Deco style hotel with a separate apartment wing designed by Sylvan Bien and built in 1929-30. Application is to establish a Master Plan governing window replacement in the apartment wing. Community District 8.

ADVISORY REPORT

BOROUGH OF MANHATTAN 13-1327 - Block 1502, lot 1-2 East 91st Street - Andrew Carnegie Mansion - Individual Landmark, Carnegie Hill Historic District A neo-Georgian style mansion with Beaux-Arts elements designed by Babb, Cook & Willard, and built in 1899-1903. Application is to install an electrical sidewalk vault. Community District 8.

CERTIFICATE OF APPROPRIATENESS

BOROUGH OF MANHATTAN 12-5341 - Block 1988, lot 1-3320 Broadway - Clermont Theater Building - Individual Landmark

A neo-Renaissance style theater building designed by Gaetano Ajello and built in 1913-14. Application is to replace storefront infill, install signage, create a below grade entrance and install a lift. Community District 9.

| j | y1 | 1 | -24 | |
|---|----|---|-----|--|
| | | | | |

TRANSPORTATION

PUBLIC HEARINGS

NOTICE IS HEREBY GIVEN, pursuant to law, that the following proposed revocable consents, have been scheduled for a public hearing by the New York City Department of Transportation. The hearing will be held at 55 Water Street, 9th Floor, Room 938 commencing at 2:00 p.m. on Thursday July 19, 2012. Interested parties can obtain copies of proposed agreements or request sign-language interpreters (with at least seven days prior notice) at 55 Water Street, 9th Floor SW, New York, NY 10041, or by calling (212) 839-6550.

#1 In the matter of a proposed revocable consent authorizing Ay 35-37 Sixth, LLC to construct, maintain and use conduits, together with manholes, under, along and across 6th Avenue, between Pacific Street and Dean Street, and under, across and along Dean Street, west of 6th Avenue, in the Borough of Brooklyn. The proposed revocable consent is for a term of ten years from the date of approval by the Mayor to June 30, 2023 and provides among other terms and conditions for compensation payable to the City according to the following schedule:

From the Approval Date to June 30, 2013- \$13,778/annum

For the period July 1, 2013 to June 30, 2014 - \$14,161 For the period July 1, 2014 to June 30, 2015 - \$14,544 For the period July 1, 2015 to June 30, 2016 - \$14,927 For the period July 1, 2015 to June 30, 2016 For the period July 1, 2016 to June 30, 2017 For the period July 1, 2017 to June 30, 2018 For the period July 1, 2018 to June 30, 2019 For the period July 1, 2019 to June 30, 2020 For the period July 1, 2020 to June 30, 2021 For the period July 1, 2021 to June 30, 2022 \$15,310\$15,693 \$16,076 \$16,459 - \$16,842 - \$17,225 For the period July 1, 2022 to June 30, 2023 - \$17,608

the maintenance of a security deposit in the sum of \$13,800 and the insurance shall be in the amount of One Million Dollars (\$1,000,000) per occurrence, and Two Million Dollars (\$2,000,000) aggregate.

#2 In the matter of a proposed revocable consent authorizing The New York and Presbyterian Hospitals, Inc. to continue to maintain and use a tunnel under and across Fort Washington Avenue, north of West 165th Street, in the Borough of Manhattan. The proposed revocable consent is for a term of ten years from July 1, 2008 to June 30, 2018 and provides among other terms and conditions for compensation payable to the City according to the following schedule:

| For the period July 1, 2008 to June 30, 2009 - \$14,904 |
|---------------------------------------------------------|
| For the period July 1, 2009 to June 30, 2010 - \$15,351 |
| For the period July 1, 2010 to June 30, 2011 - \$15,821 |
| For the period July 1, 2011 to June 30, 2012 - \$16,281 |
| For the period July 1, 2012 to June 30, 2013 - \$16,755 |
| For the period July 1, 2013 to June 30, 2014 - \$17,243 |
| For the period July 1, 2014 to June 30, 2015 - \$17,731 |
| For the period July 1, 2015 to June 30, 2016 - \$18,219 |
| For the period July 1, 2016 to June 30, 2017 - \$18,707 |
| For the period July 1, 2017 to June 30, 2018 - \$19,195 |

the maintenance of a security deposit in the sum of \$19,200 and the insurance shall be in the amount of One Million Dollars (\$1,250,000) per occurrence, and Two Million Dollars (\$5,000,000) aggregate.

#3 In the matter of a proposed revocable consent authorizing Riverbay Corporation to continue to maintain and use water pipes and conduits in Hutchinson River Parkway and Hutchinson River Parkway East, in the Borough of the Bronx. The proposed revocable consent is for a term of ten years from July 1, 2006 to June 30, 2016 and provides among other terms and conditions for compensation payable to the City according to the following schedule:

For the period July 1, 2006 to June 30, 2007 - \$23,200 For the period July 1, 2006 to June 30, 2007 - \$25,200For the period July 1, 2007 to June 30, 2008 - \$23,861For the period July 1, 2008 to June 30, 2009 - \$24,577For the period July 1, 2009 to June 30, 2010 - \$25,314For the period July 1, 2010 to June 30, 2011 - \$26,089For the period July 1, 2011 to June 30, 2012 For the period July 1, 2011 to June 30, 2013 For the period July 1, 2013 to June 30, 2014 For the period July 1, 2014 to June 30, 2015 For the period July 1, 2015 to June 30, 2016 \$26,848 \$27,629 \$28,410 \$29,191 \$29,972

the maintenance of a security deposit in the sum of 30,000 and the insurance shall be the amount of One Million dollars (1,000,000) per occurrence, and Two Million Dollars (\$2,000,000) aggregate.

evocable consent authorizing **1** In the matter of a proposed r Texas Eastern Transmission, LP to construct, maintain and use a natural gas pipeline in the certain streets and Shooters Island, in the Borough of Staten Island. The proposed revocable consent is for a term of ten years from the date of approval by the Mayor to June 30, 2023 and provides among others terms and condition for compensation payable to the city according to the following schedule:

date of approval by the Mayor to June 30, 2022 and provides among other terms and conditions for compensation payable to the City according to the following schedule:

From the date of approval to June 30, 2013 - \$67,921 + \$16,500/annum (prorated from the date of Approval by the Mayor)

\$ 86,822 \$ 89,223 For the period July 1, 2013 to June 30, 2014 -For the period July 1, 2014 to June 30, 2015 -For the period July 1, 2015 to June 30, 2016 -For the period July 1, 2016 to June 30, 2017 -\$ 91,624 \$ 94,025 \$ 96,426 For the period July 1, 2017 to June 30, 2018 - \$ 96,426 For the period July 1, 2018 to June 30, 2018 - \$ 96,426 For the period July 1, 2018 to June 30, 2019 - \$ 98,827 For the period July 1, 2019 to June 30, 2020 - \$101,228For the period July 1, 2020 to June 30, 2021 - \$103,629For the period July 1, 2021 to June 30, 2022 - \$106,030

the maintenance of a security deposit in the sum of \$5,500 and the insurance shall be the amount of One Million dollars (1,000,000) per occurrence, and Two Million Dollars (\$5,000,000) aggregate.

j29-jy19

NOTICE IS HEREBY GIVEN, pursuant to law, that the following proposed revocable consents, have been scheduled for a public hearing by the New York City Department of Transportation. The hearing will be held at 55 Water Street, 9th Floor, Room 945 commencing at 2:00 P.M. on Wednesday August 1, 2012. Interested parties can obtain copies of proposed agreements or request sign-language interpreters (with at least seven days prior notice) at 55 Water Street, 9th Floor SW, New York, NY 10041, or by calling (212) 839-6550.

#1 In the matter of a proposed revocable consent authorizing Aging in America, Inc. to continue to maintain and use a tunnel under and across Fort Lurting Avenue, between Pelham Parkway South and Esplanade, in the Borough of the Bronx. The proposed revocable consent is for a term of ten years from July 1, 2011 to June 30, 2021 and provides among other terms and conditions for compensation payable to the City according to the following schedule:

For the period July 1, 2011 to June 30, 2012 - \$10,737 For the period July 1, 2012 to June 30, 2013 - \$10,800 For the period July 1, 2013 to June 30, 2014 - \$11,114 For the period July 1, 2014 to June 30, 2015 - \$11,428 For the period July 1, 2015 to June 30, 2016 - \$11,742 For the period July 1, 2016 to June 30, 2017 - \$12,056 For the period July 1, 2017 to June 30, 2018 - \$12,370 For the period July 1, 2018 to June 30, 2019 - \$12,684 For the period July 1, 2019 to June 30, 2020 - \$12,998 For the period July 1, 2020 to June 30, 2021 - \$13,312

the maintenance of a security deposit in the sum of \$13,400 and the insurance shall be in the amount of One Million Two Hundred Fifty Thousand Dollars (\$1,250,000) per occurrence, and Five Million Dollars (\$5000,000) aggregate.

#2 In the matter of a proposed revocable consent authorizing FG Forest Hills SH, LLC to continue to maintain and use light poles, together with electrical conduits, and benches on and in the sidewalk of 72nd Avenue, east of 112th Street, in the Borough of Queens. The proposed revocable consent is for a term of ten years from July 1, 2011 to June 30, 2021 and provides among other terms and conditions for compensation payable to the City according to the following schedule:

For the period from July 1, 20011 to June 30, 2021 - \$1,800 the maintenance of a security deposit in the sum of \$4,000 and the insurance shall be in the amount of One Million Dollars (\$1,000,000) per occurrence, and Two Million Dollars (\$2,000,000) aggregate.

#3 In the matter of a proposed revocable consent authorizing Ivan F. Marshalleck to continue to maintain and use a stoop and a fenced-in area on the south sidewalk of West 10th Street, between Fifth Avenue and Sixth Avenue, in the Borough of Manhattan. The proposed revocable consent is for a term of ten years from July 1, 2009 to June 30, 2019 and provides among other terms and conditions for compensation payable to the City according to the following schedule:

For the period from July 1, 2009 to June 30, 2019 - \$25

the maintenance of a security deposit in the sum of \$1,000 and the insurance shall be the amount of One Million dollars (1,000,000) per occurrence, and Two Million Dollars (\$2,000,000) aggregate.

#4 In the matter of a proposed revocable consent authorizing Seward Park Housing Corporation to continue to maintain and use (2) conduits under and across Pitt Street and Clinton Streets, in the Borough of Manhattan. The proposed revocable consent is for a term of ten years from July 1, 2008 to June 30, 2018 and provides among others terms and condition for compensation payable to the city according to the following schedule:

#6 In the matter of a proposed revocable consent authorizing Three Twenty Five Cooperative, Inc. to continue to maintain and use an accessibility ramp on the west sidewalk of Central Park West, north of West 92nd Street, in the Borough of Manhattan. The proposed revocable consent is for a term of ten years from July 1, 2011 to June 30, 2021 and provides among other terms and conditions for compensation payable to the City according to the following schedule:

For the period from July 1, 2011 to June 30, 2021 - \$25 the maintenance of a security deposit in the sum of \$10,000 and the insurance shall be the amount of One Million dollars (1,000,000) per occurrence, and Two Million Dollars (\$2,000,000) aggregate.

jy12-a1

PROPERTY DISPOSITION

CITYWIDE ADMINISTRATIVE SERVICES

OFFICE OF CITYWIDE PURCHASING SALE BY SEALED BID

SALE OF: 5 LOTS OF MISCELLANEOUS SUPPLIES/ TONER CARTRIDGES, UNUSED.

S.P.#: 12026

DUE: July 19, 2012

Use the following address unless otherwise specified in notice, to secure, examine or submit bid/proposal documents, yendor pre-qualification and other forms; specifications/ blueprints; other information; and for opening and reading of bids at date and time specified above. DCAS, Office of Citywide Purchasing, 18th Floor Bid Room, Municipal Building, New York, NY 10007. For sales proposal contact Gladys Genoves-McCauley (718) 417-2156.

jy6-19

POLICE

OWNERS ARE WANTED BY THE PROPERTY CLERK DIVISION OF THE NEW YORK CITY POLICE DEPARTMENT.

The following listed property is in the custody, of the Property Clerk Division without claimants.

Recovered, lost, abandoned property, property obtained from prisoners, emotionally disturbed, intoxicated and deceased persons; and property obtained from persons incapable of caring for themselves.

Motor vehicles, boats, bicycles, business machines, cameras, calculating machines, electrical and optical property, furniture, furs, handbags, hardware, jewelry, photographic equipment, radios, robes, sound systems, surgical and musical instruments, tools, wearing apparel, communications equipment, computers, and other miscellaneous articles.

INQUIRIES

*

Inquiries relating to such property should be made in the Borough concerned, at the following office of the Property Člerk.

FOR MOTOR VEHICLES

- (All Boroughs):
- College Auto Pound, 129-01 31 Avenue,
- College Point, NY 11354, (718) 445-0100
 - Gowanus Auto Pound, 29th Street and 2nd Avenue, Brooklyn, NY 11212, (718) 832-3852 Erie Basin Auto Pound, 700 Columbia Street, Brooklyn, NY 11231, (718) 246-2029

FOR ALL OTHER PROPERTY

- Manhattan 1 Police Plaza, New York, NY 10038, (212) 374-4925. Brooklyn 84th Precinct, 301 Gold Street,
- Brooklyn, NY 11201, (718) 875-6675
- Bronx, NY 10451, (718) 590-2806.
- Queens Property Clerk 47-07 Pearson Place, Long Island City, NY 11101, (718) 433-2678. Staten Island Property Clerk 1 Edgewater

From the Approval Date to June 30, 2013 - \$86.574/annum

For the period July 1, 2013 to June 30, 2014 - \$ 89,093 For the period July 1, 2014 to June 30, 2015 - \$ 91,612 For the period July 1, 2015 to June 30, 2016 - \$ 94,131 For the period July 1, 2016 to June 30, 2017 - \$ 96,650 For the period July 1, 2017 to June 30, 2018 - \$ 99,169 For the period July 1, 2018 to June 30, 2019 - \$101,688 For the period July 1, 2019 to June 30, 2020 - \$104,207 For the period July 1, 2020 to June 30, 2021 - \$106,726 For the period July 1, 2021 to June 30, 2022 - \$109,245 For the period July 1, 2022 to June 30, 2023 - \$111,764

the maintenance of a security deposit in the sum of \$111,800 and the insurance shall be in the amount of Two Million Dollars (\$2,000,000) per occurrence, and Thirty Five Million Dollars (\$35,000,000) aggregate.

#5 In the matter of a proposed modification revocable consent authorizing Consolidated Edison Company of New York, Inc. to construct, maintain and use additional improvements. The improvements consist of antennas equipment boxes and conduits and related appurtenances on the tops and sides of Department of Transportation street light poles, in the Boroughs of the Bronx and Staten Island. The proposed modified revocable consent is for a term of ten years from the

For the period July 1, 2008 to June 30, 2009 - \$10,387 For the period July 1, 2009 to June 30, 2010 - \$10,699 For the period July 1, 2010 to June 30, 2011 - \$11,026 For the period July 1, 2011 to June 30, 2012 - \$11,347 For the period July 1, 2012 to June 30, 2013 - \$11,677 For the period July 1, 2013 to June 30, 2014 - \$12,007 For the period July 1, 2014 to June 30, 2015 - \$12,337 For the period July 1, 2015 to June 30, 2016 - \$12,667 For the period July 1, 2016 to June 30, 2017 - \$12,997 For the period July 1, 2017 to June 30, 2018 - \$13,327

the maintenance of a security deposit in the sum of \$20,000 and the insurance shall be in the amount of One Million Dollars (\$1,000,000) per occurrence, and Two Million Dollars (\$2,000,000) aggregate.

#5 In the matter of a proposed revocable consent authorizing SNYT LLC to continue to maintain and use a logo and planted areas on the east sidewalk of Seventh Avenue, between West 52nd Street and West 53rd Street, in the Borough of Manhattan The proposed revocable consent is for a term of ten years from July 1, 2011 to June 30, 2021 and provides among other terms and conditions for compensation payable to the City according to the following schedule:

For the period from July 1, 2011 to June 30, 2021 - \$436

the maintenance of a security deposit in the sum of \$5,000 and the insurance shall be the amount of One Million dollars (1,000,000) per occurrence, and Two Million Dollars (\$2,000,000) aggregate.

Plaza, Staten Island, NY 10301, (718) 876-8484.

j1-d31

PROCUREMENT

"Compete To Win" More Contracts! Thanks to a new City initiative - "Compete to Win" - the NYC Department of Small Business Services offers a new set of FREE services to help create more opportunities for minority and women-owned businesses to compete, connect and grow their business with the City. With NYC Construction Loan, Technical Assistance, NYC Construction Mentorship, Bond Readiness, and NYC Teaming services, the City will be able to help even more small businesses than before.

• Win More Contracts at nyc.gov/competetowin

"The City of New York is committed to achieving excellence in the design and construction of its capital program, and building on the tradition of innovation in architecture and engineering that has contributed to the City's prestige as a global destination. The contracting opportunities for construction/construction services and construction-related services that appear in the individual agency listings below reflect that commitment to excellence."

ADMINISTRATION FOR CHILDREN'S SERVICES

SOLICITATIONS

Human / Client Services

NON-SECURE DETENTION GROUP HOMES Negotiated Acquisition – Judgment required in evaluating proposals - PIN# 06811N0004 – DUE 05-31-13 AT 2:00 P.M. – The Administration for Children's Services, Division of Youth and Family Justice is soliciting applications from organizations interested in operating non-secure detention group homes in New York City. This is an open-ended solicitation; applications will be accepted on a rolling basis until 2:00 P.M. on 5/31/13.

Use the following address unless otherwise specified in notice, to secure, examine or submit bid/proposal documents, yendor pre-qualification and other forms; specifications/ blueprints; other information; and for opening and reading of bids at date and time specified above. Administration for Children's Services, 150 William Street, 9th Floor, New York, NY 10038. Patricia Chabla (212) 341-3505; Fax: (212) 341-3625;

patricia.chabla@dfa.state.ny.us

j1-n14

AGING

AWARDS

Human / Client Services

SENIOR CENTERS - Negotiated Acquisition - Available only from a single source -

United Block Association, Inc. 292 Fifth Avenue, Ste. 305, New York, NY 10001 PIN#: 12513SCNA30T - \$555,983

United Block Association, Inc. 292 Fifth Avenue, Ste. 305, New York, NY 10001 PIN#: 12513SCNA32Q - \$336,802

Crown Heights Preservation Committee Corp. 483 Albany Avenue, Brooklyn, NY 11203 PIN#: 12513SCNA20B - \$292,369

Presbyterian Senior Services 2095 Broadway, Ste. 409, New York, NY 10023 PIN#: 12513SCNA10I - \$280,063

Young Israel Programs, Inc. 111 John Street, Ste. 450, New York, NY 10038 PIN#: 12513SCNA416 - \$251,975

Young Israel Programs, Inc. 111 John Street, Ste. 450, New York, NY 10038 PIN#: 12513SCNA40Z - \$287,762

Association of Black Social Workers 1969 Madison Avenue, New York, NY 10035 PIN#: 12513SCNA360 - \$390,671

Hellenic American Neighborhood Action Committee, Inc. 49 West 45th Street, 4th Fl., New York, NY 10036 PIN#: 12513SCNA412 - \$316,112

Young Mens and Young Womens Hebrew Association of Boro Park 4912 14th Avenue, Brooklyn, NY 11219 PIN#: 12513SCNA218 - \$252,199

Merrill Park Civic Association Senior Citizens Holding Corp. 137-57 Farmers Blvd., Springfield Gardens, NY 11434 PIN#: 12513SCNA402 - \$632,244

Jewish Community Council of Greater Coney Island 3001 West 37th Street, Brooklyn, NY 11224 PIN#: 12513SCNA224 - \$738,574

Bronx House, Inc. 990 Pelham Parkway, South Bronx, NY 10461 PIN#: 12513SCNA1YH - \$291,183

Community Agency for Senior Citizens 56 Bay Street, Staten Island, NY 10301 PIN#: 12513SCNA50R - \$728,426

Elmcor Youth and Adult Activities, Inc. 33-16 108th Street, Corona, NY 11368 PIN#: 12513SCNA447 - \$346,194

Hellenic American Neighborhood Action Committee, Inc. 49 West 45th Street, 4th Fl., New York, NY 10036 PIN#: 12513SCNA458 - \$639,229

Ridgewood Older Adult Center and Services, Inc. 59-14 70th Avenue, Ridgewood, NY 11385 PIN#: 12513SCNA403 - \$389,518

Collection Truck Bodies

B. Collection Truck Cab Chassis C. Major Component Parts (Engine, Transmission, etc.)

Applications for consideration of equipment products for inclusion on the acceptable brands list are available from: Mr. Edward Andersen, Procurement Analyst, Department of Citywide Administrative Services, Office of Citywide Procurement, 1 Centre Street, 18th Floor, New York, NY 10007. (212) 669-8509.

j5-d31

DESIGN & CONSTRUCTION

■ SOLICITATIONS

Construction / Construction Services HBPED700Q, PRE-SCOPING DESIGN SERVICES FOR THE PASSERELLE PEDESTRIAN BRIDGE, QUEENS Competitive Sealed Proposals – Judgment required in evaluating proposals - PIN# 8502012HW0052P – DUE 08-15-12 AT 4:00 P.M. – All qualified and interested firms are advised to download the Request for Proposal at http://ddcftp.nyc.gov/rfpweb/ or contact the person listed for this RFP. The contract resulting from this Request for Proposals will be subjected to Local Law 129 of 2005, Minority-Owned and Women-Owned Business Enterprise (M/WBĚ) Program.

Use the following address unless otherwise specified in notice, to secure, examine or submit bid/proposal documents, vendor pre-qualification and other forms; specifications/ blueprints; other information; and for opening and reading of bids at date and time specified above. Department of Design and Construction, 30-30 Thomson Avenue, 4th Floor, Long Island City, NY 11101. Carlo DiFava (718) 391-1541; Fax: (718) 391-1885; difavac@ddc.nyc.gov

🖝 jy18

ECONOMIC DEVELOPMENT **CORPORATION**

CONTRACTS

SOLICITATIONS

Goods & Services

REAL ESTATE LEGAL COUNSEL SERVICES FOR CIVIC CENTER BUILDING SALES – Request for Proposals – PIN# 4941-0 – DUE 08-01-12 AT 4:00 P.M. – NYCEDC is issuing a request for proposals ("RFP") for the provision of on-call real estate development counsel services (the "Services") in connection with the disposition of three City-owned and occupied office buildings (the "Properties"). City-owned and occupied office buildings (the "Properties"). The Properties are being offered for disposition through the "Civic Center Building Sales RFP," a separate RFP issued by NYCEDC in cooperation with the New York City Department of Citywide Administrative Services ("DCAS"). NYCEDC and DCAS expect that the party or parties ("Purchasers") selected pursuant to the Civic Center Building Sales RFP will purchase the Properties individually or as a portfolio, though each disposition will be structured as a distinct transaction. Because Property closings will occur prior to full vacancy. Because Property closings will occur prior to full vacancy, transactions will be structured as a sale with an interim lease back to the City.

Outside legal counsel is being sought to represent NYCEDC in drafting, negotiating and reviewing the transaction documents with potential Purchasers and will work together with the City's Law Department. It is anticipated that the law firm(s) selected pursuant to this RFP will provide legal services beginning in September, 2012 and continuing over a fifteen month period. The selected firm(s) will be expected to provide the Services as needed and as directed by NYCEDC. The Services are expected to include negotiation of leases and contracts for the Properties.

NYCEDC and DCAS plan to select a law firm on the basis of factors stated in the $\hat{R}FP$ which include, but are not limited to: the quality of the proposal, experience of key staff identified in the proposal, demonstrated successful experience in performing services similar to those encompassed in the RFP, and the proposed fee.

Companies who have been certified with the New York City Department of Small Business Services as Minority and Women Owned Business Enterprises ("M/WBE") are strongly encouraged to apply. To learn more about M/WBE certification and NYCEDC's M/WBE program, please visit http://www.nycedc.com/opportunitymwdbe.

Respondents may submit questions and/or request clarifications from NYCEDC no later than 4:00 P.M. on Wednesday, July 25, 2012. Questions regarding the subject matter of this RFP should be directed to CivicCenterLegal@nycedc.com. Answers to all questions will be posted by Friday, July 27, 2012 to www.nycedc.com/RFP.

published and the submission dates for the proposing vendors

Use the following address unless otherwise specified in notice, to secure, examine or submit bid/proposal documents, vendor pre-qualification and other forms; specifications/ blueprints; other information; and for opening and reading of bids at date and time specified above. Employees Retirement System, 335 Adams Street, Suite 2300, Brooklyn, NY 11201. Cheryl Greenidge (347) 643-3169; bidresponse@nycers.nyc.gov

• jy18

ENVIRONMENTAL PROTECTION

AGENCY CHIEF CONTRACTING OFFICER ■ INTENT TO AWARD

Services (Other Than Human Services)

 ${\bf CRO-522}$ – Sole Source – Available only from a single source - PIN# 82613WS00002 – DUE 07-30-12 AT 4:00 P.M. – DEP intends to enter into a Sole Source Agreement with East of Hudson Watershed Corporation for CRO-322: East of Hudson Stormwater Retrofit Program. On December 24, 2010, the New York State Department of Environmental Conservation (NYSDEC) issued DEP a Water Supply Permit to continue its Watershed Land Acquisition Program (the permit). Paragraph 34 of the Permit Instructs DEP to provide \$20 million to upstate municipalities for stormwater improvements.

Use the following address unless otherwise specified in notice, to secure, examine or submit bid/proposal documents, vendor pre-qualification and other forms; specifications/ blueprints; other information; and for opening and reading of bids at date and time specified above. Department of Environmental Protection,

59-17 Junction Blvd., 17th Floor, Flushing, NY 11373. Debra Butlien (718) 595-3423; Fax: (718) 595-3208; dbutlien@dep.nyc.gov

jy16-20

WATER AND SEWER OPERATIONS SOLICITATIONS

Services (Other Than Human Services)

FURNISHING THE SERVICES OF A VACTOR-JET FLUSHER MACHINE FOR SEWER AND CATCH FLUSHER MACHINE FOR SEWER AND CATCH BASIN CLEANING WITH OPERATING ENGINEER AND LABORER, CITYWIDE – Competitive Sealed Bids – PIN# 82613FOVAC13 – DUE 08-08-12 AT 11:30 A.M. – CONTRACT VAC-13: Document Fee \$80.00. There will be a pre-bid conference on 08/01/12 at 10:00 A.M. at 59-17 Junction Blvd., 3rd Floor Conference Room #2, Flushing, NY 11272 The Durit More are for this particut to Fibe Notes 11373. The Project Manager for this contract is Rick Nelson (718) 595-5262.

Use the following address unless otherwise specified in notice, to secure, examine or submit bid/proposal documents, vendor pre-qualification and other forms; specifications/ blueprints; other information; and for opening and reading of bids at date and time specified above. Department of Environmental Protection, 59-17 Junction Blvd., Flushing, NY 11373. Greg Hall (718) 595-3236; ghall@dep.nyc.gov

🖝 jy18

HEALTH AND HOSPITALS CORPORATION

The New York City Health and Hospitals Corporation is regularly soliciting bids for supplies and equipment at its Central Purchasing Offices, 346 Broadway, New York City, Room 516, for its Hospitals and Diagnostic and Treatment Centers. All interested parties are welcome to review the bids that are posted in Room 516 weekdays between 9:00 a.m. and 4:30 p.m. For information regarding bids and the bidding process, please call (212) 442-4018.

j1-d31

HEALTH AND MENTAL HYGIENE

■ INTENT TO AWARD

Human / Client Services HOUSING OPPORTUNITIES FOR PEOPLE LIVING WITH AIDS (HOPWA) - Government to Government -PIN# 13AE11801R0X00; 13AE11901R0X00;

Henry Street Settlement 265 Henry Street, New York, NY 10002 PIN#: 12513SCNA340 - \$592,078

Samaritan Village, Inc. 138-02 Queens Blvd., Briarwood, NY 11435 PIN#: 12513SCNA41Q - \$284,708

United Block Association, Inc. 292 Fifth Avenue, Ste. 305 PIN#: 12513SCNA30K - \$240,202

Wayside Outreach Development, Inc. 1746-60 Broadway, Brooklyn, NY 11207 PIN#: 12513SCNA21H - \$352,423

Riverdale Senior Services, Inc. 2600 Netherland Avenue, Bronx, NY 10463 PIN#: 12513SCNA188 - \$572,784

• jy18

CITYWIDE ADMINISTRATIVE SERVICES

MUNICIPAL SUPPLY SERVICES

VENDOR LISTS

Goods

EQUIPMENT FOR DEPARTMENT OF SANITATION -

In accordance with PPB Rules, Section 2.05(c)(3), an acceptable brands list will be established for the following equipment for the Department of Sanitation:

Please submit five (5) sets of your proposal.

Use the following address unless otherwise specified in notice, to secure, examine or submit bid/proposal documents, vendor pre-qualification and other forms; specifications/ blueprints; other information; and for opening and reading of bids at date and time specified above. Economic Development Corp., 110 William Street, 6th Floor,

New York, NY 10038. Maryann Catalano: (212) 312-3969; Fax: (212) 312-3918; CivicCenterLegal@nycedc.com

🖝 jy18

EMPLOYEES RETIREMENT SYSTEM

■ SOLICITATIONS

Services (Other Than Human Services)

BUSINESS ANALYST - INFORMATION TECHNOLOGY CONSULTING SERVICES – Competitive Sealed Proposals Judgment required in evaluating proposals -PIN# 0090712201201 - DUE 08-08-12 AT 5:00 P.M NYCERS seeks two Business Analysts to support the development of host integrated Filenet workflows. The RFP is available at http://www.nyc.gov/cityrecord or by contacting Cheryl Greenidge. Please note a revised RFP was posted with new schedule dates including the date the RFP is being

13AE12001R0X00 -DUE 07-19-12 AT 11:00 A.M. - NYC has been designated by HUD as the eligible applicant for the EMSA (Eligible Metropolitan Statistical Area), which consists of Rockland, Putnam, and Westchester Counties and the City of NY, for the purpose of submitting an application to HUD and receiving a grant from HUD. DOHMH intends to award these governmental entities to provide Housing Opportunities for People Living with AIDS for the period of 4/1/13 to 3/31/16:

County of Putnam 13AE12001R0X00 for \$199,533.00 County of Rockland -13AE11901R0X00 for \$1,228,374.00 County of Westchester -13AE11801R0X00 for \$6,057,687.00

Use the following address unless otherwise specified in notice, to secure, examine or submit bid/proposal documents, vendor pre-qualification and other forms; specifications/ blueprints; other information; and for opening and reading of bids at date and time specified above. Health and Mental Hygiene, 42-09 28th Street, 21st Floor. John Rojas (347) 396-7428; jrojas@health.nyc.gov

jy12-18

AGENCY CHIEF CONTRACTING OFFICER

SOLICITATIONS

Human / Client Services

NEW YORK/NY III SUPPORTED HOUSING

 $\label{eq:condition} \textbf{CONGREGATE} - \textbf{Competitive Sealed Proposals} - \textbf{Judgment}$ required in evaluating proposals -

PIN# 81608PO076300R0X00-R - DUE 09-18-12 AT 4:00 P.M.

- The Department is issuing a RFP to establish 3,000 units of citywide supportive housing in newly constructed or

Services (Other Than Human Services)

SURVEY - Government to Government - PIN# 80612T0002

Procurement Policy Board Rules of the City of New York, the New York City Department of Housing Preservation and

Government contract with the United States Bureau of the Census (USBC) for the provision of services to plan and conduct the New York City (NYC) 2014 Housing and Vacancy

Survey. Determination to utilize the government to government procurement method is based on USBC being the

only entity possessing a complete list of the addresses of all dwelling units in NYC which must be used as a sample frame for the Survey. Firms who believe they can provide these

services for future solicitations are requested to express their

New York; the Local Emergency Housing Rent Control Act (Chapter 21, Laws of New York, 1962 as amended by Chapter 657, Laws of New York 1967 and subsequent amendments)

requiring that this Survey be conducted at least once in every three years. Further, confidentiality provisions in the United

States Law prohibit release of the address list to any entity

notice, to secure, examine or submit bid/proposal documents,

blueprints; other information; and for opening and reading of

Human / Client Services

PIN# JBSRC071712 – DUE 11-02-12 AT 5:00 P.M. – The City of New York and the National Park Service are seeking

understanding of science and resilience in the urban ecosystem and coastal communities. On July 17, 2012, the

center for science and resilience in the Jamaica Bay area.

With unrivaled access to the Bay and its associated

parklands, and the support of key public and private

already home to many of the nation's leading cultural,

artistic and educational institutions. The Jamaica Bay Science and Resilience Center represents a historic

opportunity to restore the landscape and set the research

agenda of what is now taking shape as the largest park in the nation's largest city. Proposals are due November 2, 2012.

Additional information is available at the website of the Mayor's Office of Long-Term Planning and Sustainability at:

notice, to secure, examine or submit bid/proposal documents, vendor pre-qualification and other forms; specifications/ blueprints; other information; and for opening and reading of

Use the following address unless otherwise specified in

Mayor's Office, 253 Broadway, 10th Floor. Aaron Koch (212) 788-2644; Fax: (212) 788-1665;

akoch@cityhall.nyc.gov jamaicabayrfei@happoldconsulting.com

PARKS AND RECREATION

CONTRACT ADMINISTRATION

SOLICITATIONS

City and NPS released a Request for Expressions of Interest

(RFEI) to solicit proposals from organizations and academic institutions interested in partnering in the establishment of a

partners, the center will serve as a leader for future research and best-practice replication in the area. New York City is

JAMAICA BAY SCIENCE CENTER RFEI - Other

partners to establish a top-tier center to promote the

Use the following address unless otherwise specified in

vendor pre-qualification and other forms; specifications/

Housing Preservation and Development, 100 Gold Street,

Jay Bernstein (212) 863-6657; Fax: (212) 863-5455;

bids at date and time specified above.

OFFICE OF THE MAYOR

Room 8-S4, New York, NY 10038.

interest by notifying the Agency Contact no later than 5:00 P.M. on July 31, 2012.

The survey is being conducted in accordance with Section 3-13 of the Procurement Policy Board Rules of the City of

and Section 26-415 of the NYC Administrative Code

Development (HPD) intends to enter into a Government to

DUE 07-31-12 – In accordance with Section 3-13 of the

2014 NEW YORK CITY HOUSING AND VACANCY

HOUSING PRESERVATION &

DEVELOPMENT

■ INTENT TO AWARD

for any purchase.

jb1@hpd.nyc.gov

SOLICITATIONS

www.nyc.gov/planyc

LEGAL

rehabilitated single-site buildings for various homeless populations pursuant to the New York III Supported Housing agreement. The subject RFP will be open-ended and proposals will be accepted on an on-going basis. The RFP is available on-line at

http://www.nyc.gov/html/doh/html/acco/acco-rfp-nynycongregate-20070117-form.shtml. A pre-proposal conference was held on March 6, 2007 at 2:00 P.M. at 125 Worth Street, 2nd Floor Auditorium, New York, N.Y. Any questions regarding this RFP must be sent in writing in advance to Contracting Officer at the above address or e-mailed to the above address. All proposals must be hand delivered at the Agency Chief Contracting Officer, Gotham Center, CN#30A, 42-09 28th Street, 17th Floor, Queens, NY 11101-4132, no later than September 18, 2012.

As a minimum qualification requirement for (1) the serious and persistent mentally ill populations, the proposer must be incorporated as a not-for-profit organization, and (2) for the young adult populations, the proposer must document site control and identify the source of the capital funding and being used to construct or renovate the building.

Use the following address unless otherwise specified in notice, to secure, examine or submit bid/proposal documents, vendor pre-qualification and other forms; specifications/ blueprints; other information; and for opening and reading of bids at date and time specified above. Health and Mental Hygiene, ACCO, Gotham Center, CN#30A, 42-09 28th Street, 17th Floor, Queens, NY 11101-4132. Huguette Beauport (347) 396-6633; hbeaupor@health.nyc.gov

a6-s17

AWARDS

Human / Client Services

PROVIDE PRIMARY HEALTH CARE TO ADOLESCENTS – Negotiated Acquisition – Judgment required in evaluating proposals - PIN# 13SH006101R0X00 – AMT: \$272,988.83 – TO: Staten Island University Hospital, 475 Seaview Avenue, Staten Island, NY 10305.

• PROVIDE PRIMARY HEALTH CARE TO ADOLESCENTS IN SCHOOL-BASED CENTERS – Negotiated Acquisition – Judgment required in evaluating proposals - PIN# 13SH007401R0X00 – AMT: \$677,967.50 – TO: Montefiore Medical Center, 111 East 210th Street, Bronx, NY 10467.

 MENTAL HEALTH SERVICES - HOUSING – Renewal – PIN# 10AZ064501R1X00 – AMT: \$320,436.00 – TO: Center for Alternative Sentencing and Employment Services, Inc., 346 Broadway, New York, NY 10013.
 MENTAL HEALTH SERVICES – Renewal – PIN# 10AZ018801R1X00 – AMT: \$529,842.00 – TO: BronxWorks, Inc., 60 East Tremont Avenue, Bronx, NY

• MENTAL HEALTH SERVICES – Renewal – PIN# 07PO020701R2X00 – AMT: \$1,563,717.00 – TO: Baltic Street AEH, Inc., 205 Baltic Street, 1st Floor, Brooklyn, NY 11201.

• MENTAL HEALTH SERVICES – Renewal – PIN# 07PO089401R2X00 – AMT: \$361,665.00 – TO: Beth Israel Medical Center, 3201 Kings Highway, Suite 137, Brooklyn, NY 11234.

• MENTAL HEALTH SERVICES - HOUSING – Renewal – PIN# 08PO076315R1X00 – AMT: \$3,405,474.00 – TO: BronxWorks, Inc., 60 East Tremont Avenue, Bronx, NY 10453.

• MENTAL HEALTH SERVICES - HOUSING – Renewal – PIN# 08P0076312R1X00 – AMT: \$600,000.00 – TO: CAMBA, Inc., 1720 Church Avenue, 2nd Floor, Brooklyn, NY 11226.

 MENTAL HEALTH SERVICES - Renewal -PIN# 07PO021501R2X00 - AMT: \$547,026.00 -TO: Catholic Charities Neighborhood Services, Inc., 191 Joralemon Street, Brooklyn, NY 11201.
 MENTAL HEALTH SERVICES - Renewal -PIN# 07PO095801R2X00 - AMT: \$661,665.00 -TO: Center for Alternative Sentencing and Employment Services, Inc., 346 Broadway, New York, NY 10013.
 MENTAL HEALTH SERVICES - SUPPORTIVE HOUSING - Renewal - PIN# 05MH007003R2X00 -MUTA 5200 2000 - MUTAL HEALTH SERVICES - SUPPORTIVE

AMT: \$2,569,350.00 - TO: CAMBA, Inc., 1720 Church Avenue, 2nd Floor, Brooklyn, NY 11226.
MENTAL HEALTH SERVICES FOR ADULTS -Renewal - PIN# 05MH007021R1X00 - AMT: \$901,635.00 -TO: CAMBA, Inc., 1720 Church Avenue, 2nd Floor, Brooklyn,

NY 11226.
MENTAL HEALTH SERVICES – Renewal – PIN# 05MH007017R1X00 – AMT: \$832,311.00 – TO: Center for Urban Community Services, Inc., 198 East 121st Street, New York, NY 10035.

~ . . . ~

Construction / Construction Services

PURCHASING AND ACCOUNTING AWARDS

Goods & Services

SOFTWARE MAINTENANCE – Sole Source – Available only from a single source - PIN# 76125846 – AMT: \$5,625.00 – TO: Mutare, Inc., 2060 East Algonquin Road, Suite 701, Schaumburg, IL 60173.

The Department of Parks and Recreation intends to enter into Sole Source Negotiations with Mutare, Inc. located at 2060 East Algonquin Road, Suite 701, Schaumburg, IL 60173-4162. To provide Absence Reporting Line Software Maintenance, Citywide. Any firm that would like to express their interest in providing services for similar projects in the future may do so by joining the City Bidders List by filling out the NYC-FMS Vendor Enrollment Application available online at Https://a069-webapps12.nyc.gov/moc/pages/ index.cfm, and in hard copy by calling the Vendor Enrollment Center at (212) 857-1680.

jy16-20

TRANSPORTATION

SOLICITATIONS

jy16-20

Services (Other Than Human Services)

OFFSITE MAGNETIC MEDIA AND DOCUMENTATION STORAGE AND RETRIEVAL SERVICES - Negotiated Acquisition – Available only from a single source PIN# 84112MBAD630 - DUE 07-30-12 AT 3:00 P.M. - The New York City Department of Transportation has data that must continually be backed-up and transported offsite in order to be isolated from any catastrophic event that might occur at the Agency's 55 Water Street location. The Agency does not possess facilities that meet the required conditions for security and climate control necessary for the proper offsite storage of the back-up media. Therefore, the Department intends to enter into a negotiation in the amount of \$363,580.00 with Iron Mountain Information Management with offices located at 1000 Campus Drive, Collegeville, PA 19426, for the provision of secure, climate controlled off-site storage of Agency data that has been backed up onto magnetic tape.

Prospective vendors may express their interest in this procurement or may indicate their interest in future procurements of the New York City Department of Transportation by writing to Nancy Carolan, Agency Chief Contracting Officer, Department of Transportation, 55 Water Street, 8th Floor, New York, NY 10041, no later than 07-30-2012.

Use the following address unless otherwise specified in notice, to secure, examine or submit bid/proposal documents, vendor pre-qualification and other forms; specifications/ blueprints; other information; and for opening and reading of bids at date and time specified above. Department of Transportation, Agency Chief Contracting Officer, 55 Water Street, 8th Floor, New York, NY 10041. Nancy Carolan (212) 839-9292.

jy16-20

SPECIAL MATERIALS

HOUSING PRESERVATION & DEVELOPMENT

NOTICE

🖝 jy18-24

REQUEST FOR COMMENT REGARDING AN APPLICATION FOR A CERTIFICATION OF NO HARASSMENT

Notice Date: July 11, 2012

To: Occupants, Former Occupants, and Other Interested Parties

| Property: <u>Address</u> | Application # | Ŀ | <u>nquiry Period</u> |
|-------------------------------|---------------|-----|----------------------|
| 219 West 24th Street, Manhatt | an 64/12 J | une | 4, 2009 to Present |

| I | 219 West 24th Street, Manhattan | 64/12 | June 4, 2009 to Present |
|----|------------------------------------|-------|--------------------------|
| - | 221 West 24th Street, Manhattan | 65/12 | June 4, 2009 to Present |
| | 223 West 24th Street, Manhattan | 66/12 | June 4, 2009 to Present |
| | 3 East 27th Street, Manhattan | 73/12 | June 13, 2009 to Present |
| | 156 West 120th Street, Manhattan | 74/12 | June 14, 2009 to Present |
| | 560 West 162nd Street, Manhattan | 75/12 | June 15, 2009 to Present |
| | 721 St. Nicholas Avenue, Manhattan | 76/12 | June 18, 2009 to Present |
| | 158 West 58th Street, Manhattan | 78/12 | June 20, 2009 to Present |
| 3. | 400 West 57th Street, Manhattan | 79/12 | June 22, 2009 to Present |
| | a/k/a 404 West 57th Street | | |
| | | | |
| | 109 Lefferts Place, Brooklyn | 68/12 | June 4, 2009 to Present |
| | 110 South Elliott Place, Brooklyn | 70/12 | June 6, 2009 to Present |
| | 272 Dean Street, Brooklyn | 72/12 | June 11, 2009 to Present |
| | 492 Madison Street, Brooklyn | 80/12 | June 22, 2009 to Present |
| | 138 Prospect Place, Brooklyn | 82/12 | June 27, 2009 to Present |
| | 437 Greene Avenue, Brooklyn | 83/12 | June 30, 2009 to Present |
| | | | |
| | 231 Beach 121st Street, Queens | 69/12 | June 4, 2009 to Present |
| у | 90-34 171st Street, Queens | 77/12 | June 18, 2009 to Present |
| | | | |

• MENTAL HEALTH SERVICES - SUPPORTIVE HOUSING – Renewal – PIN# 05MH007001R2X00 – AMT: \$2,104,023.00 – TO: Community Access, Inc., 666 Broadway, 3rd Floor, New York, NY 10012.

• CONGREGATE SUPPORTIVE HOUSING PROGRAM – Renewal – PIN# 05MH007019R1X00 – AMT: \$1,109,706.00 – TO: Community Access, Inc., 666 Broadway, 3rd Floor, New York, NY 10012.

• MENTAL HEALTH SERVICES - HOUSING – Renewal – PIN# 10AZ046001R1X00 – AMT: \$2,108,649.00 – TO: Center for Urban Community Services, Inc., 198 East 121st Street, New York, NY 10035.

🖝 jy18

MENTAL HEALTH SUPPORTED HOUSING SERVICES

- Renewal – PIN# 81611012010REN – In accordance with Section 4-04 of the Procurement Policy Board Rules, the Department of Health and Mental Hygiene intends to exercise the option to renew the contracts with the Not for Profit Organizations noted below for the provision of Mental Health Supported Housing Services during the term and in the Borough indicated.

Any comments or questions regarding the renewal of this contract should be forward to Judi Soehren at jsoehren@health.nyc.gov

CITYWIDE 8161113285A0 11/1/2010 - 06/30/2013 St. Joseph's Hospital Yonkers 127 South Broadway, Yonkers, NY 10701 RECONSTRUCTION OF PS 183 (BEACH CHANNEL) PLAYGROUND AND CONSTRUCTION OF A BOCCE COURT IN JUNIPER VALLEY PARK – Competitive Sealed Bids – DUE 08-16-12 at 10:30 A.M. – PIN# 8462012Q403C01 - Reconst. of PS 183 PIN# 8462012Q102C02 - Const. of Bocce Court Queens, known as Contract Q403-111M. E-PIN: 84612B0083. Located between 78th and 80th Streets in Juniper Valley Park, Queens, known as Contract #Q102-111M. E-PIN: 84612B0106.

This procurement is subject to participation goals for MBEs and/or WBEs as required by Local Law 129 of 2005.

Bid documents are available for a fee of \$25.00 in the Blueprint Room, Room #64, Olmsted Center, from 8:00 A.M. to 3:00 P.M. The fee is payable by company check or money order to the City of NY, Parks and Recreation. A separate check/money order is required for each project. The Company name, address and telephone number as well as the project contract number must appear on the check/money order. Bidders should ensure that the correct company name, address, telephone and fax numbers are submitted by your company/messenger service when picking up bid documents.

Use the following address unless otherwise specified in notice, to secure, examine or submit bid/proposal documents, vendor pre-qualification and other forms; specifications/ blueprints; other information; and for opening and reading of bids at date and time specified above. Parks and Recreation, Olmsted Center, Room 64, Flushing Meadows Corona Park, Flushing, NY 11368. Juan Alban (718) 760-6771, Juan.Alban@parks.nyc.gov

Authority: SRO, Administrative Code §27-2093

Before the Department of Buildings can issue a permit for the alteration or demolition of a single room occupancy multiple dwelling, the owner must obtain a "Certification of No Harassment" from the Department of Housing Preservation and Development ("HPD") stating that there has not been harassment of the building's lawful occupants during a specified time period. Harassment is conduct by an owner that is intended to cause, or does cause, residents to leave or otherwise surrender any of their legal occupancy rights. It can include, but is not limited to, failure to provide essential services (such as heat, water, gas, or electricity),

🖝 jy18

🖝 jy18

illegally locking out building residents, starting frivolous lawsuits, and using threats or physical force.

The owner of the building identified above has applied for a Certification of No Harassment. If you have any comments or evidence of harassment at this building, please notify HPD at **CONH Unit, 100 Gold Street, 3rd Floor, New York, NY 10038** by letter postmarked not later than 30 days from the date of this notice or by an in-person statement made within the same period. To schedule an appointment for an in-person statement, please call (**212**) **863-5277**, **212**) **863-8211 or (212) 863-8298**.

jy11-18

REQUEST FOR COMMENT REGARDING AN APPLICATION FOR A CERTIFICATION OF NO HARASSMENT

| Notice Date: July 11, 2012 | | | | | | | | | |
|------------------------------------------------------------------|-------------|------------|-----------------------|--|--|--|--|--|--|
| To: Occupants, Former Occupants, and Other Interested Parties | | | | | | | | | |
| Property: <u>Address</u> | Application | <u>n #</u> | Inquiry Period | | | | | | |
| 312 West 58th Street, Manha | attan 81/12 | Jun | e 22, 1997 to Present | | | | | | |

Authority: Special Clinton District, Zoning Resolution §96-110

Before the Department of Buildings can issue a permit for the alteration or demolition of a multiple dwelling in certain areas designated in the Zoning Resolution, the owner must obtain a "Certification of No Harassment" from the Department of Housing Preservation and Development ("HPD") stating that there has not been harassment of the building's lawful occupants during a specified time period. Harassment is conduct by an owner that is intended to cause, or does cause, residents to leave or otherwise surrender any of their legal occupancy rights. It can include, but is not limited to, failure to provide essential services (such as heat, water, gas, or electricity), illegally locking out building residents, starting frivolous lawsuits, and using threats or physical force.

The owner of the building identified above has applied for a Certification of No Harassment. If you have any comments or evidence of harassment at this building, please notify HPD at **CONH Unit, 100 Gold Street, 3rd Floor, New York, NY 10038** by letter postmarked not later than 30 days from the date of this notice or by an in-person statement made within the same period. To schedule an appointment for an in-person statement, please call (212) 863-5277, (212) 863-8211 or (212) 863-8298. jy11-18

| | FICATION OF NO IIA | | | | | VPIIV | DOMINIOU | ADOL I | ¢1 0000 | ADDOTMEED | VEC | 01/01/12 |
|------------------------------------|------------------------------------------------------|---------------------------------------|-------------------------------------|-------------------|----------------------------------|-----------------------------------------|-------------------------------------|-------------------------|----------------------------------|-------------------------------------|-------------------|----------------------------------|
| CHANCES | IN PERSONNEI | ſ | | | | KELLY KENYON KHALEQUE | DOMINIQU JANICE C MOHAMMED | 9POLL 9POLL 9POLL | \$1.0000 \$1.0000 \$1.0000 | APPOINTED APPOINTED APPOINTED | YES YES YES | 01/01/12 01/01/12 01/01/12 |
| | IN FERSONNEL | | | | | KHAN KHAN KHAN | ISRAT MD L SALMA | 9POLL 9POLL 9POLL | \$1.0000 \$1.0000 \$1.0000 | APPOINTED APPOINTED APPOINTED | YES YES YES | 01/01/12 01/01/12 01/01/12 |
| | | ELECTION POLL WO LOD ENDING 06/22, | | | | KHANAM KHANDAKER | MAKSUDA NAHID | 9POLL 9POLL | \$1.0000 \$1.0000 \$1.0000 | APPOINTED APPOINTED APPOINTED | YES | 01/01/12 01/01/12 01/01/12 |
| NAME | TITLE | SALARY | ACTION | _PROV_ | EFF DATE | KHANOM KHATUN | NASIMA SHAHIDA | 9POLL 9POLL | \$1.0000 \$1.0000 | APPOINTED APPOINTED | YES YES | 01/01/12 01/01/12 |
| HILL HILL-DALEY | WILLIE E 9POLL NICOTRA 9POLL | \$1.0000 \$1.0000 | APPOINTED APPOINTED | YES YES | 01/01/12 01/01/12 | KIM KIM KIM | JENNIFER JUNG TAK NAG YOUN | 9POLL 9POLL 9POLL | \$1.0000 \$1.0000 \$1.0000 | APPOINTED APPOINTED APPOINTED | YES YES YES | 01/01/12 01/01/12 01/01/12 |
| HIMDS HODGE HODGE | GLENMORE W 9POLL RAYMOND 9POLL | \$1.0000 \$1.0000 | APPOINTED APPOINTED | YES YES YES | 01/01/12 01/01/12 06/12/12 | KIM KIM | SUSAN L YOUNG H | 9POLL 9POLL | \$1.0000 \$1.0000 \$1.0000 | APPOINTED APPOINTED APPOINTED | YES | 01/01/12 01/01/12 01/01/12 |
| HODGE HODGES HODGES | TIFFANY L 9POLL DENISE E 9POLL KAREN 9POLL | \$1.0000 \$1.0000 \$1.0000 | APPOINTED APPOINTED APPOINTED | YES YES | 06/12/12 01/01/12 01/01/12 | KINCHEN-GORDON KING | JACQUELI E AL | 9POLL 9POLL | \$1.0000 \$1.0000 | APPOINTED APPOINTED | YES YES | 01/01/12 01/01/12 |
| HOISMAN HOLDEN | LORI 9POLL TRINA Y 9POLL | \$1.0000 \$1.0000 | APPOINTED APPOINTED | YES YES | 01/01/12 01/01/12 | KITENGA KNOWLES | JESSEN J MICHAEL M | 9POLL 9POLL | \$1.0000 \$1.0000 | APPOINTED APPOINTED | YES YES | 01/01/12 01/01/12 |
| HOLDER HOLLOMON III | EUDEAN S 9POLL JAMES 9POLL | \$1.0000 \$1.0000 | APPOINTED APPOINTED | YES YES | 01/01/12 01/01/12 | KOHAN KOMATSU KOUNICHOU | HOMA IKUE LEVIS | 9POLL 9POLL 9POLL | \$1.0000 \$1.0000 \$1.0000 | APPOINTED APPOINTED APPOINTED | YES YES YES | 01/01/12 01/01/12 01/01/12 |
| HOLMAN HOLNESS HOLZMAN | DANIELLE 9POLL MICHAEL G 9POLL FRANCES M 9POLL | \$1.0000 \$1.0000 \$1.0000 | APPOINTED APPOINTED APPOINTED | YES YES YES | 01/01/12 06/04/12 01/01/12 | KOVACICH KOVALEVA | BARBARA VIKTORIY | 9POLL 9POLL | \$1.0000 \$1.0000 | APPOINTED APPOINTED | YES | 01/01/12 06/12/12 |
| HONG HOQUE | JUNG SOO 9POLL EMDADUL 9POLL | \$1.0000 \$1.0000 | APPOINTED | YES | 01/01/12 01/01/12 | KRAKOFF KRAVITZ | PENNY STANLEY | 9POLL 9POLL | \$1.0000 \$1.0000 | APPOINTED APPOINTED | YES YES | 06/13/12 01/01/12 |
| HOR | LEIGH Y 9POLL CAROLYN L 9POLL | \$1.0000 \$1.0000 | APPOINTED APPOINTED | YES YES | 01/01/12 01/01/12 | KRISS KRUG KRUSS | STEPHEN MICHAEL GOLDA | 9POLL 9POLL 9POLL | \$1.0000 \$1.0000 \$1.0000 | APPOINTED APPOINTED APPOINTED | YES YES YES | 01/01/12 01/01/12 01/01/12 |
| HORSFORD HOSSAIN HOSSAIN | RASHEEDA 9POLL MOHOMMED A 9POLL SAJJAD 9POLL | \$1.0000 \$1.0000 \$1.0000 | APPOINTED APPOINTED APPOINTED | YES YES YES | 01/01/12 01/01/12 01/01/12 | KURTIN LABORDE | PATRICIA SHABELLA | 9POLL 9POLL | \$1.0000 \$1.0000 | APPOINTED APPOINTED | YES | 01/01/12 01/01/12 |
| HOWARD | DANIELLE 9POLL MARK 9POLL | \$1.0000 \$1.0000 \$1.0000 | APPOINTED APPOINTED | YES | 01/01/12 01/01/12 01/01/12 | LACAYO LADOUCEAR | SAMIRA LYNDA | 9POLL 9POLL | \$1.0000 \$1.0000 | APPOINTED APPOINTED | YES YES | 01/01/12 01/01/12 |
| HOWZE HUGGINS | CLINTON 9POLL EBONI T 9POLL | \$1.0000 \$1.0000 | APPOINTED APPOINTED | YES YES | 01/01/12 01/01/12 | LAM LAMBERSON LAMBERT | KA YIU JAMES J FRANCIS | 9POLL 9POLL 9POLL | \$1.0000 \$1.0000 \$1.0000 | APPOINTED APPOINTED APPOINTED | YES YES YES | 01/01/12 01/01/12 06/13/12 |
| HUGHES HUND HUNT | MARIANNE P 9POLL THERESA H 9POLL OBIE 9POLL | \$1.0000 \$1.0000 \$1.0000 | APPOINTED APPOINTED APPOINTED | YES YES YES | 01/01/12 01/01/12 01/01/12 | LANSDOWNE LAQUINTA | DAWN R FINTANA | | \$1.0000 \$1.0000 | APPOINTED | YES | 01/01/12 01/01/12 |
| HUNTER IANNOTTI | NAILAH A 9POLL DONALD W 9POLL | \$1.0000 \$1.0000 \$1.0000 | APPOINTED APPOINTED | YES | 01/01/12 01/01/12 01/01/12 | LARA LAROCHE | ROBERTO VENISE | 9POLL 9POLL | \$1.0000 \$1.0000 | APPOINTED APPOINTED | YES | 01/01/12 01/01/12 |
| IBARRONDO IDOGHO | IVETTE 9POLL CHRISTIA A 9POLL | \$1.0000 \$1.0000 | APPOINTED APPOINTED | YES YES | 01/01/12 01/01/12 | LAW LAWRENCE LAWREY | GRACE TERRANCE M TAYLOR | 9POLL 9POLL 9POLL | \$1.0000 \$1.0000 \$1.0000 | APPOINTED APPOINTED APPOINTED | YES YES YES | 01/01/12 06/13/12 01/01/12 |
| ILOABACHIE ILOABACHIE IMO | CLEMENT 9POLL NONYEM 9POLL GRACE 9POLL | \$1.0000 \$1.0000 \$1.0000 | APPOINTED APPOINTED APPOINTED | YES YES YES | 01/01/12 01/01/12 01/01/12 | LEE | ALLEN S DAI YOU | 9POLL 9POLL | \$1.0000 \$1.0000 \$1.0000 | APPOINTED APPOINTED APPOINTED | YES | 01/01/12 01/01/12 |
| INNIS ISAAC | JANET 9POLL KIMBERLY 9POLL | \$1.0000 \$1.0000 \$1.0000 | APPOINTED APPOINTED APPOINTED | YES | 01/01/12 01/01/12 01/01/12 | LEE LEE | HONG SUK LATASHA D | 9POLL 9POLL | \$1.0000 \$1.0000 | APPOINTED APPOINTED | YES YES | 01/01/12 01/01/12 |
| ISLAM ISLAM | ABDUL-HA 9POLL ASMA 9POLL | \$1.0000 \$1.0000 | APPOINTED APPOINTED | YES YES | 01/01/12 01/01/12 | LEESHUE LEO LEON-LOUIS | CARMEN J ANTHONY E CARINE | 9POLL 9POLL 9POLL | \$1.0000 \$1.0000 \$1.0000 | APPOINTED APPOINTED APPOINTED | YES YES YES | 01/01/12 01/01/12 01/01/12 |
| ISLAM ISLAM ISLAM | FARIA 9POLL MUHAMMAD 9POLL NURUL 9POLL | \$1.0000 \$1.0000 \$1.0000 | APPOINTED APPOINTED APPOINTED | YES YES YES | 01/01/12 01/01/12 01/01/12 | LESSER LEVINA | GEOFFREY A TAMARA | | \$1.0000 \$1.0000 \$1.0000 | APPOINTED APPOINTED | YES | 01/01/12 01/01/12 01/01/12 |
| ISLAM ISLAM ISLAM | PARBIN 9POLL RAIDAH 9POLL | \$1.0000 \$1.0000 \$1.0000 | APPOINTED APPOINTED APPOINTED | YES | 01/01/12 01/01/12 01/01/12 | LEVITT LEWIS | ELLEN L BASILICA T | 9POLL 9POLL | \$1.0000 \$1.0000 | APPOINTED APPOINTED | YES | 01/01/12 01/01/12 |
| ISLAM ISLAR | SHAHEEN 9POLL DEBORAH 9POLL | \$1.0000 \$1.0000 | APPOINTED APPOINTED | YES YES | 01/01/12 01/01/12 | LEWIS LEWIS LEWIS | DAFFODIL TATUYANA TEQUAN | 9POLL 9POLL 9POLL | \$1.0000 \$1.0000 \$1.0000 | APPOINTED APPOINTED APPOINTED | YES YES YES | 06/13/12 01/01/12 01/01/12 |
| ISREAL JACKSON JACKSON | KARIEM M 9POLL CAROLINE 9POLL DIANE 9POLL | \$1.0000 \$1.0000 \$1.0000 | APPOINTED APPOINTED APPOINTED | YES YES YES | 01/01/12 01/01/12 01/01/12 | LI | FEI JUN | 9POLL 9POLL | \$1.0000 \$1.0000 \$1.0000 | APPOINTED APPOINTED APPOINTED | YES YES | 01/01/12 01/01/12 01/01/12 |
| JACKSON JACKSON JACKSON | FLORA 9POLL GARY T 9POLL | \$1.0000 \$1.0000 \$1.0000 | APPOINTED APPOINTED APPOINTED | YES YES | 01/01/12 01/01/12 06/12/12 | LIGIA LINARES | INFANTE LUIS A | 9POLL 9POLL | \$1.0000 \$1.0000 | APPOINTED APPOINTED | YES YES | 01/01/12 01/01/12 |
| JACKSON JACKSON | JANICE P 9POLL JERMANIE 9POLL | \$1.0000 \$1.0000 | APPOINTED APPOINTED | YES YES | 06/12/12 01/01/12 | LIPSCHIK LIRIANO LLOYD | JORDAN R RAMON CLIFFORD | 9POLL 9POLL 9POLL | \$1.0000 \$1.0000 \$1.0000 | APPOINTED APPOINTED APPOINTED | YES YES YES | 06/12/12 01/01/12 01/01/12 |
| JACKSON JACKSON | SHAVONNE 9POLL SHONDELL 9POLL | \$1.0000 \$1.0000 | APPOINTED APPOINTED APPOINTED | YES YES YES | 01/01/12 01/01/12 | LOBBAN LONG | JEAN N KEVIN C | 9POLL 9POLL | \$1.0000 \$1.0000 \$1.0000 | APPOINTED APPOINTED APPOINTED | YES | 01/01/12 01/01/12 01/01/12 |
| JACOBS JACOBS JAGLINSKI | JACQUELI 9POLL NADINE A 9POLL DEBRA 9POLL | \$1.0000 \$1.0000 \$1.0000 | APPOINTED APPOINTED APPOINTED | YES | 01/01/12 01/01/12 01/01/12 | LONUZZI LOPES | LISA ELIETY | 8POLL 9POLL | \$1.0000 \$1.0000 | APPOINTED APPOINTED | YES YES | 01/01/12 01/01/12 |
| JAMES JAMES | ANDRE 9POLL DARLENE 9POLL | \$1.0000 \$1.0000 | APPOINTED APPOINTED | YES YES | 01/01/12 01/01/12 | LOPEZ LOPEZ LOPEZ | ALYSSA JAZMINE LUCEIVA | 9POLL 9POLL 9POLL | \$1.0000 \$1.0000 \$1.0000 | APPOINTED APPOINTED APPOINTED | YES YES YES | 01/01/12 01/01/12 01/01/12 |
| JAMES JAMES | SHALONDA 9POLL SHANEL J 9POLL VICTORIA J 9POLL | \$1.0000 \$1.0000 | APPOINTED APPOINTED | YES YES YES | 01/01/12 01/01/12 | LOPEZ | PAMELA RAQUEL | 9POLL 9POLL | \$1.0000 \$1.0000 \$1.0000 | APPOINTED APPOINTED APPOINTED | YES | 01/01/12 01/01/12 01/01/12 |
| JAMES JAMIE JANSEN | VICTORIA J 9POLL BELMA 9POLL KATHERIN 9POLL | \$1.0000 \$1.0000 \$1.0000 | APPOINTED APPOINTED APPOINTED | YES | 01/01/12 01/01/12 01/01/12 | LORERIKAN LUCAS | OLUSEGUN M RONNIESH M | 9POLL 9POLL | \$1.0000 \$1.0000 | APPOINTED APPOINTED | YES YES | 01/01/12 01/01/12 |
| JEAN-NOEL JENKINS | MIREILLE 9POLL TRACEY 9POLL | \$1.0000 \$1.0000 | APPOINTED APPOINTED | YES YES | 01/01/12 01/01/12 | LUK LYONS LYONS | MARGARET H JOSEPH M NATHALY C | 9POLL 9POLL 9POLL | \$1.0000 \$1.0000 \$1.0000 | APPOINTED APPOINTED APPOINTED | YES YES YES | 01/01/12 01/01/12 01/01/12 |
| JEONG JILES JILES | LYDIA 9POLL CHASIDY B 9POLL CHASIDY C 9POLL | \$1.0000 \$1.0000 \$1.0000 | APPOINTED APPOINTED | YES YES YES | 01/01/12 01/01/12 01/01/12 | MA MACH | HUNG | 9POLL 9POLL | \$1.0000 \$1.0000 \$1.0000 | APPOINTED APPOINTED | YES | 01/01/12 01/01/12 01/01/12 |
| JIMENEZ JIMENEZ | EDWIN 9POLL KEILA 9POLL | \$1.0000 \$1.0000 \$1.0000 | APPOINTED APPOINTED APPOINTED | YES | 01/01/12 01/01/12 01/01/12 | MACKIE MAIR | ANTHONY SACLE | 9POLL 9POLL | \$1.0000 \$1.0000 | APPOINTED APPOINTED | YES YES | 01/01/12 01/01/12 |
| JOHN JOHN | BENNET 9POLL HERBERT 9POLL | \$1.0000 \$1.0000 | APPOINTED APPOINTED | YES YES | 01/01/12 06/12/12 | MALDONADO MALDONADO MALDONADO | MELISSA MONICA ROSEMARY | 9POLL 9POLL 9POLL | \$1.0000 \$1.0000 \$1.0000 | APPOINTED APPOINTED APPOINTED | YES YES YES | 01/01/12 01/01/12 01/01/12 |
| JOHNSON JOHNSON JOHNSON | ALEXIS G 9POLL ANDRE 9POLL ANDREA 9POLL | \$1.0000 \$1.0000 \$1.0000 | APPOINTED APPOINTED APPOINTED | YES YES YES | 01/01/12 06/13/12 01/01/12 | MALIK MALIK | IRUM JAMEL J | 9POLL 9POLL | \$1.0000 \$1.0000 \$1.0000 | APPOINTED | YES | 01/01/12 06/13/12 |
| JOHNSON JOHNSON | BRIAN O 9POLL CHARLES 9POLL | \$1.0000 \$1.0000 \$1.0000 | APPOINTED APPOINTED APPOINTED | YES | 01/01/12 01/01/12 01/01/12 | MALONEY MALONEY | KHADIJAH S NAOMI | 9POLL 9POLL | \$1.0000 \$1.0000 | APPOINTED APPOINTED | YES YES | 01/01/12 06/13/12 |
| JOHNSON JOHNSON | HERBERT 9POLL JEVON 9POLL | \$1.0000 \$1.0000 | APPOINTED APPOINTED | YES YES | 01/01/12 01/01/12 | MAN MANDAL MAREK | HANPIN HARA P KEITH J | 9POLL 9POLL 9POLL | \$1.0000 \$1.0000 \$1.0000 | APPOINTED APPOINTED APPOINTED | YES YES YES | 01/01/12 01/01/12 01/01/12 |
| JOHNSON JOHNSON JOHNSON | KRISTOPH 9POLL LIANNA M 9POLL LLOYD M 9POLL | \$1.0000 \$1.0000 \$1.0000 | APPOINTED APPOINTED APPOINTED | YES YES YES | 01/01/12 01/01/12 06/13/12 | MARINO MARK | NICHOLAS J CARNEY A | 8POLL 9POLL | \$1.0000 \$1.0000 | APPOINTED | YES | 01/01/12 01/01/12 |
| JOHNSON JOHNSON | MURIEL 9POLL QUOTESIA M 9POLL | \$1.0000 \$1.0000 \$1.0000 | APPOINTED APPOINTED | YES | 06/12/12 06/13/12 | MARK MARRA | ERICA JOSEPH | 9POLL 9POLL | \$1.0000 \$1.0000 | APPOINTED APPOINTED | YES YES | 01/01/12 01/01/12 |
| JOHNSON JOHNSON | SHERELLY M 9POLL STEFFANI 9POLL | \$1.0000 \$1.0000 | APPOINTED APPOINTED | YES YES | 06/13/12 01/01/12 | MARRONE MARTES | LOUISE D JUSTIN R | 9POLL 9POLL | \$1.0000 \$1.0000 | APPOINTED APPOINTED | YES | 06/06/12 01/01/12 |
| JOHNSON JOHNSON-COOPER JONES | TRACY 9POLL LISA 9POLL ALLEN 9POLL | \$1.0000 \$1.0000 \$1.0000 | APPOINTED APPOINTED APPOINTED | YES YES YES | 01/01/12 01/01/12 01/01/12 | MARTIN MARTIN | ELAINE L LORRAINE L | 9POLL 9POLL | \$1.0000 \$1.0000 | APPOINTED APPOINTED | YES YES | 01/01/12 01/01/12 |
| JONES | CHERISE 9POLL EDDIE D 9POLL | \$1.0000 \$1.0000 | APPOINTED | YES | 01/01/12 01/01/12 | MARTIN-MITCHELL MARTINEZ MARTINEZ | MALIK O MICHAEL A PATRICK | 9POLL 9POLL 9POLL | \$1.0000 \$1.0000 \$1.0000 | APPOINTED APPOINTED APPOINTED | YES YES YES | 01/01/12 01/01/12 01/01/12 |
| JONES JONES | NATASHA 9POLL ROXANNE 9POLL | \$1.0000 \$1.0000 | APPOINTED APPOINTED | YES YES | 01/01/12 01/01/12 | MARTINEZ MARTINEZ | STEPHANI STEVEN | 9POLL 9POLL | \$1.0000 \$1.0000 \$1.0000 | APPOINTED APPOINTED | YES | 01/01/12 01/01/12 01/01/12 |
| JONES JONES JONES | SHAKEMA J 9POLL SIERRA M 9POLL VINCENCE 9POLL | \$1.0000 \$1.0000 \$1.0000 | APPOINTED APPOINTED APPOINTED | YES YES YES | 01/01/12 01/01/12 01/01/12 | MARYANA MASUM | HOLNESS F MD TAHMI | 9POLL 9POLL | \$1.0000 \$1.0000 | APPOINTED APPOINTED | YES YES | 01/01/12 01/01/12 |
| JORDAN JORDAN | DANIEL 9POLL RICHARD 9POLL | \$1.0000 \$1.0000 \$1.0000 | APPOINTED APPOINTED APPOINTED | YES YES | 01/01/12 06/13/12 | MASUM MATEO | SALMA JACQUELI E | 9POLL 9POLL | \$1.0000 \$1.0000 | APPOINTED APPOINTED | YES YES | 01/01/12 01/01/12 |
| JOSEPH JOSEPH | LOYDY 9POLL MELONA 9POLL | \$1.0000 \$1.0000 | APPOINTED APPOINTED | YES YES | 01/01/12 01/01/12 | MATTHEWS MATTHEWS - VAUGHA | | 9POLL 9POLL | \$1.0000 \$1.0000 | APPOINTED APPOINTED | YES YES | 01/01/12 01/01/12 |
| JOSEPH JOSEPH JOSEY | TRAVISS W 9POLL YOLENE O 9POLL KELLY 9POLL | \$1.0000 \$1.0000 \$1.0000 | APPOINTED APPOINTED APPOINTED | YES YES YES | 01/01/12 01/01/12 01/01/12 | MAXSON MCBLAN MCCBEA | SCOTT B AUSTIN WINNIERE | 9POLL 9POLL 9POLL | \$1.0000 \$1.0000 \$1.0000 | APPOINTED APPOINTED | YES YES VES | 06/07/12 01/01/12 01/01/12 |
| JULES JUNAYED | ANDREW M 9POLL SYED 9POLL | \$1.0000 \$1.0000 | APPOINTED APPOINTED APPOINTED | YES YES YES | 01/01/12 01/01/12 01/01/12 | MCCREA MCCULLOUGH MCCULLOUGH | WINNIFRE MARIE SHURON | 9POLL 9POLL 9POLL | \$1.0000 \$1.0000 \$1.0000 | APPOINTED APPOINTED APPOINTED | YES YES YES | 01/01/12 01/01/12 01/01/12 |
| JUNG JUSTO | NORI 9POLL SHERMIN E 9POLL | \$1.0000 \$1.0000 | APPOINTED APPOINTED | YES YES | 01/01/12 01/01/12 | MCDANIEL MCDONALD | STANLEY M PAULINE V | 9POLL 9POLL | \$1.0000 \$1.0000 | APPOINTED APPOINTED | YES YES | 01/01/12 06/13/12 |
| KADEEN KAMAL KANE-MOY | MUHAMMAD 9POLL KHANDAKE 9POLL KIMBERLY A 9POLL | \$1.0000 \$1.0000 \$1.0000 | APPOINTED APPOINTED APPOINTED | YES YES YES | 01/01/12 01/01/12 01/01/12 | MCGEE MCINTYRE | CHESTER R ALEXANDR A | 9POLL 9POLL | \$1.0000 \$1.0000 | APPOINTED APPOINTED | YES YES | 01/01/12 01/01/12 |
| KANE-MOY KARIM KASPEN | MD 9POLL BERNARD 9POLL | \$1.0000 \$1.0000 \$1.0000 | APPOINTED APPOINTED APPOINTED | YES YES YES | 01/01/12 01/01/12 01/01/12 | MCKAY MCKENLEY MCKENZIE | TYRONE BETH FELICIA A | 9POLL 9POLL 9POLL | \$1.0000 \$1.0000 \$1.0000 | APPOINTED APPOINTED | YES YES VEC | 01/01/12 01/01/12 06/13/12 |
| KAUFMAN KAUR | SUSAN L 9POLL AMANDEEP 9POLL | \$1.0000 \$1.0000 | APPOINTED APPOINTED | YES YES | 06/12/12 01/01/12 | MCKENZIE MCKINLEY MCKINNON | FELICIA A STEVEN JESSICA R | 9POLL | \$1.0000 \$1.0000 \$1.0000 | APPOINTED APPOINTED APPOINTED | YES YES VES | 06/13/12 01/01/12 01/01/12 |
| KAUR KAUR KAUR | HARDEEP 9POLL PARMJIT 9POLL SATWINDE 9POLL | \$1.0000 \$1.0000 \$1.0000 | APPOINTED APPOINTED APPOINTED | YES YES YES | 01/01/12 01/01/12 01/01/12 | MCKINNON MCKOY MCLAMB-GILMORE | | 9POLL 9POLL 9POLL | \$1.0000 \$1.0000 \$1.0000 | APPOINTED APPOINTED APPOINTED | YES YES YES | 01/01/12 01/01/12 01/01/12 |
| KEDELINA KELLEHER | YVES 9POLL CATHERIN M 9POLL | \$1.0000 \$1.0000 \$1.0000 | APPOINTED APPOINTED APPOINTED | YES YES YES | 01/01/12 01/01/12 | MCLEAN MCLEAN MCMAHON | LATISA M THOMAS DOROTHEA L | 9POLL | \$1.0000 \$1.0000 \$1.0000 | APPOINTED APPOINTED APPOINTED | YES YES YES | 01/01/12 01/01/12 01/01/12 |
| KELLEY KELLY | NICOLE 9POLL AKEMA S 9POLL | \$1.0000 \$1.0000 | APPOINTED APPOINTED | YES YES | 01/01/12 01/01/12 | | Servering 1 | | 41 .0000 | | 757 | • jy18 |
| | | | | | | I | | | | | | 3310 |