

# HE CITY RECORD

Official Journal of The City of New York

THE CITY RECORD

#### **VOLUME CXXXVIV NUMBER 133**

#### WEDNESDAY, JULY 11, 2012

TABLE OF CONTENTS
PUBLIC HEARINGS & MEETINGS
City Planning Commission
Community Boards1768
Employees Retirement System1768
Franchise and Concession Review
Committee
Labor Relations
Landmarks Preservation Commission1768
Transportation
COURT NOTICES

Queens County1770
See Maps on Pages1773-1776
PROPERTY DISPOSITION
Citywide Administrative Services1771
Office of Citywide Purchasing 1771
Municipal Supply Services1771
Sale by Sealed Bids
Police
PROCUREMENT
Administration for Children's Services .1771
Citywide Administrative Comples

Municipal Supply Services1771
<i>Vendor Lists</i>
Comptroller
Audit
Vendor Lists
Bureau of Information Systems 1771
Asset Management
Finance
Fire
Health and Hospitals Corporation 1772
Health and Mental Hygiene

PRICE \$4.00
Agency Chief Contracting Officer1772
$Human \ Resources \ Administration \ \dots .1772$
Agency Chief Contracting Officer1772
Information Technology and
Telecommunications
Executive Division
Parks and Recreation
$Contract \ Administration \ \dots \ 1772$
SPECIAL MATERIALS
Housing Preservation and Development 1772
Changes in Personnel

#### THE CITY RECORD

### MICHAEL R. BLOOMBERG, Mayor

EDNA WELLS HANDY, Commissioner, Department of Citywide Administrative Services. **ELI BLACHMAN,** Editor of The City Record.

Published Monday through Friday, except legal holidays by the Department of Citywide Administrative Services of the City of New York under Authority of Section 1066 of the New York City Charter.

3.

Subscription-\$500 a year; daily, \$4.00 a copy (\$5.00 by mail) POSTMASTER: Send address changes to THE CITY RECORD, 1 Centre Street, 17th Floor, New York, N.Y. 10007 - 1602

Subscription Changes/Information

1 Centre Street, 17th Floor New York N.Y. 10007-1602 Telephone (212) 669-8252

Periodicals Postage Paid at New York, N.Y.

The City of New York Home Page provides Internet access via the world wide web to THE DAILY CITY RECORD http://www.nyc.gov/cityrecord

## PUBLIC HEARINGS AND MEETINGS

See Also: Procurement; Agency Rules

## CITY PLANNING COMMISSION

PUBLIC HEARINGS

**Editorial Office** 

1 Centre Street, 17th Floor New York N.Y. 10007-1602

Telephone (212) 669-8252

NOTICE IS HEREBY GIVEN THAT RESOLUTIONS Have been adopted by the City Planning Commission Scheduling public hearings on the following matters to be held at Spector Hall, 22 Reade Street, New York, NY, on Wednesday, July 11, 2012 at 10:00 A.M.

> BOROUGH OF STATEN ISLAND Nos. 1, 2 & 3 **WOLFE'S POND PARK**

> > No. 1

IN THE MATTER OF an application submitted by the Department of Housing Preservation and Development and the Department of Parks and Recreation, pursuant to Sections 197-c and 199 of the New York City Charter, for an amendment to the City Map involving:

- the elimination of a portion of Wolfe's Pond Park north of Hylan Boulevard and west of Luten Avenue:
- the establishment of Cornelia Avenue north of Hylan Boulevard;
- the extinguishment of various record streets between Hylan Boulevard and Eylandt Street west of Luten Avenue; and
- the adjustment of legal grades necessitated thereby.

including authorization for any acquisition or disposition of real property related thereto, in accordance with Map No. 060494 MMR (BP Map No. 4212), dated December 21, 2011 and signed by the Director of the Department of City Planning.

No. 2

C 060495 ZMR

IN THE MATTER OF an application submitted by the Department of Housing Preservation and Development and the Department of Parks and Recreation pursuant to Sections 197-c and 201 of the New York City Charter, for an amendment of the Zoning Map, Section No. 33b:

- changing from an R1-2 District to an R3X District 1. property bounded by the southeasterly street line of Hylan Boulevard, the northwesterly prolongation of the southwesterly street line of Cornelia Avenue, the northwesterly street line of Hylan Boulevard, and the northwesterly prolongation of the northeasterly street line of Cornelia Avenue;
- 2. changing from an R3-2 District to an R3X District property bounded by the southeasterly street line of Hylan Boulevard, the southeasterly prolongation of

a southwesterly boundary line of Wolfe's Pond Park, the northwesterly street line of Hylan Boulevard, and the northwesterly prolongation of the southwesterly street line of Cornelia Avenue; and

establishing within a former park an R3X District property bounded by the boundary lines of Wolfe's Pond Park, and the northwesterly street line of Hvlan Boulevard:

as shown on a diagram (for illustrative purposes only) dated April 9, 2012.

No. 3

C 060496 HAR IN THE MATTER OF an application submitted by the Department of Housing Preservation and Development (HPD):

- pursuant to Article 16 of the General Municipal Law of New York State for:
  - the designation of property located at 272-286 Cornelia Avenue (Block 6631, part of Lot 1) as an Urban Development Action Area: and
  - b) an Urban Development Action Area Project for such area: and
- 2) pursuant to Section 197-c of the New York City Charter for the disposition of such property,

to facilitate the disposition of eight single-family homes through HPD's Tenant Ownership Program or Asset Sales Program.

> Nos. 4 & 5 VETERANS PLAZA

C 110218 ZMR

IN THE MATTER OF an application submitted by The Marco Savo Irrevocable Trust, The Gino Savo Irrevocable Trust, and The Leonello Savo Jr. Irrevocable Trust and The Anthony Savo Irrevocable Trust, pursuant to Sections 197-c and 201 of the New York City Charter for an amendment of the Zoning Map, Section No. 32d, by changing an M1-1 District to a C8-2 District property bounded by Veterans Road West, a line 475 feet easterly of Waunner Street, a line 490 feet northerly of Veterans' Road West and its easterly prolongation, and a line passing through a point at an angle 125 degrees to the northerly street line of Veterans' Road distant 695 feet easterly (as measured along the street line) from the point of intersection of the northerly street line of Veterans' Road West, and the easterly street line of Waunner Street, as shown on a diagram (for illustrative purposes only), dated April 9, 2012.

No. 5

CD 3

C 110219 ZSR

IN THE MATTER OF an application submitted by The Marco Savo Irrevocable Trust, The Gino Savo Irrevocable Trust, and The Leonello Savo Jr. Irrevocable Trust and The Anthony Savo Irrevocable Trust, pursuant to Sections 197-c and 201 of the New York City Charter for the grant of a special permit pursuant to Section 74-743(a)(2) to modify the requirements of Section 33-26 (Minimum Required Rear Yard) to allow a 35-foot high 2-story portion of a building

within the 20-foot required rear yard, in connection with a proposed commercial development, within a large-scale general development on the northerly side of Veterans' Road West 475 feet easterly of Waunner Street, in a C8-2\* District, within the Special South Richmond Development District.

\*Note: The site is proposed to be rezoned by changing an M1-1 District to a C8-2 District under a concurrent related application (C 110218 ZMR).

Plans for this proposal are on file with the City Planning Commission and may be seen in Room 3N, 22 Reade Street, New York, N.Y. 10007.

#### BOROUGH OF BROOKLYN No. 6

## GRAVESEND BRANCH LIBRARY

**CD 15** C 120271 PQK

IN THE MATTER OF an application submitted by the Brooklyn Public Library and the Department of Citywide Administrative Services pursuant to Section 197-c of the New York City Charter, for acquisition of property located at 303 Avenue X (Block 7174, Lot 96) for continued use as a branch

#### **BOROUGH OF MANHATTAN** Nos. 7-18 SEWARD PARK No. 7

C 120226 ZMM

IN THE MATTER OF an application submitted by the NYC Department of Housing Preservation & Development pursuant to Sections 197-c and 201 of the New York City Charter, for amendment of the Zoning Map, Section No. 12c, by establishing within an existing R8 District a C2-5 District bounded by the westerly centerline prolongation of Delancey Street (northerly portion, at Clinton Street), Clinton Street\*\*, Delancey Street\*\* (southerly portion), a line 150 feet easterly of Clinton Street\*\*, Broome Street, Clinton  $Street^{**}, Grand \ Street^{**}, Suffolk \ Street^{**}, Broome \ Street^{**},$ and Norfolk Street\*\*, as shown on a diagram (for illustrative purposes only), dated March 26, 2012.

\*\*Note: All and/or portions of these streets are the subject of a concurrent related application (C 120156 MMM) for a change in the City Map.

No. 8

N 120227 ZRM

IN THE MATTER OF an application submitted by the Department of Housing Preservation and Development (HPD) and Department of Citywide Administrative Services (DCAS), pursuant to Section 201 of the New York City Charter, for an amendment of the Zoning Resolution of the City of New York, modifying Sections 74-743 (Special Provisions for bulk modifications) and 74-744 (Modification of use regulations) concerning special permit regulations for large scale general developments, relating to the former Seward Park Extension Urban Renewal Area.

Matter in <u>underline</u> is new, to be added; Matter in strikeout is old, to be deleted; Matter within # # is defined in Section 12-10; \* indicates where unchanged text remains in the Zoning Resolution

Chapter 4

Special Permits by the City Planning Commission

**Large-Scale General Development** 

74-743

## Special provisions for bulk modification

- For a #large-scale general development#, the City Planning Commission may permit:
  - distribution of total allowable #floor area#, #rooming units#, #dwelling units#, #lot coverage# and total required #open

space# under the applicable district regulations within a #large-scale general development# without regard for #zoning lot lines# or district boundaries, subject to the following limitations:

- (i) no distribution of #bulk# across the boundary of two districts shall be permitted for a #use# utilizing such #bulk# unless such #use# is permitted in both districts;
- (ii) when a #large-scale general development# is located partially in a #Residence District# or in a C1, C2, C3 or C4-1 District and partially in other #Commercial# or #Manufacturing Districts#, no transfer of commercial #floor area# to a #Residence District# or to a C1, C2, C3 or C4-1 District from other districts shall be permitted; except that for a #large-scale general development# located partially  $\underline{\text{or wholly within the former}}$ Seward Park Extension Urban Renewal Area, a transfer of commercial #floor area# from a C6 District to a C2 District may be permitted;
- (2)location of #buildings# without regard for the applicable #yard#, #court#, distance between #buildings#, or height and setback regulations;

- (3) in an #Inclusionary Housing designated area# in a C4-7 District within the boundaries of Manhattan Community District 7, for the purpose of applying the Inclusionary Housing Program within such #Inclusionary Housing designated area#, as set forth in a restrictive declaration:
  - (i) modification of the base and maximum #floor area ratios# specified in Section 23-952 (Floor area compensation in Inclusionary Housing designated areas), not to exceed the maximum #floor area ratios# permitted by the underlying district, based on a proportionality between #affordable floor area#, as defined in Section 23-911, and #residential floor area# in #buildings# containing multiple #uses#; and
  - (ii) modification of the requirements regarding distribution of #affordable housing units#, as defined in Section 23-911, specified in paragraph (b) of Section 23-96 (Requirements for Generating Sites); or
- within the boundaries of Community (4)District 3 in the Bronx, portions of any #building#, at any level, that contain permitted or required #accessory# offstreet parking spaces, to be excluded from the calculation of #lot coverage#-; or
- <u>(5)</u> for a #large-scale general development# located partially or wholly within the former Seward Park Extension Urban Renewal Area, waiver of the planting requirements of Section 23-892 (In R6 through R10 Districts), provided the area between the #street line# and the #street walls# of the #building# and their prolongations is to be improved as a publicly accessible widened sidewalk.

#### 74-744 Modification of use regulations

#Use# modifications (a)

<u>(3)</u> Retail Establishments

> For a #large-scale general development# located partially or wholly within the former Seward Park Extension Urban Renewal Area, the City Planning Commission may modify applicable district regulations to allow Use Groups 10, 11A and 12A except for arenas or auditoriums, skating rinks, public auction rooms, trade expositions and stadiums, provided the Commission finds that:

- such #uses# will not impair the <u>(i)</u> character of future #uses# or development of the surrounding area; and
- the #streets# providing access to <u>(ii)</u>

such #uses# will be adequate to handle the traffic generated thereby.

Modifications of #sign# regulations

(c)

- In all #Commercial# or #Manufacturing Districts#, the City Planning Commission may, for #developments# or #enlargements# subject to the provisions of paragraphs (a)(1), (a)(2) or (a)(3) of Section 74-743(Special provisions for bulk modification), permit the modification of the applicable provisions of Sections 32-64 (Surface Area and Illumination Provisions), 32-65 (Permitted Projection or Height of Signs), 32-66 (Additional Regulations for Signs Near Certain Parks and Designated Arterial Highways), 42-53 (Surface Area and Illumination Provisions), 42-54 (Permitted Projection or Height of Signs), 42-55 (Additional Regulations for Signs Near Certain Parks and Designated Arterial Highways) and the limitations on the location of #signs# in Sections 32-51 and 42-44 (Limitations on Business Entrances, Show Windows or Signs), provided the Commission finds that such modification will result in a better site
- <u>(2)</u> For a #large-scale general development# located partially or wholly within the former Seward Park Extension Urban Renewal Area, the City Planning Commission, by authorization, may make the #sign# regulations of a C6-1 District applicable to those portions of such #large-scale general development# within a C2 District, and in addition, may modify the provisions of Section 32-68 (Permitted Signs on Residential or Mixed Buildings) to allow #signs accessory# to non-#residential uses# above the level of the finished floor of the third #story#, provided such #signs# do not exceed a height of 40 feet above #curb level#. In order to grant such authorizations, the Commission shall find that such modifications are consistent with the amount, type and location of #commercial uses# that the Commission finds appropriate within such #large-scale general development#.

The Commission may prescribe appropriate conditions and safeguards to minimize adverse effects on the character of the development.

No. 9

## C 120228 ZSM

 ${\bf IN\ THE\ MATTER\ OF}$  an application submitted by the Department of Housing Preservation and Development pursuant to Sections 197-c and 201 of the New York City Charter, for the grant of special permits pursuant to the following sections of the Zoning Resolution:

- 1. 74-743(a)(1)\* to modify the applicable district regulations to allow the distribution of total allowable floor area, dwelling units and lot coverage under the applicable district regulations within a large-scale general development without regard for zoning lot lines or district boundaries;
- 2. 74-743(a)(2) to modify the applicable district regulations to allow the location of buildings without regard for the applicable yard, court, distance between buildings, height and setback regulations; and
- 3. 74-743(a)(10)\* to modify the applicable district regulations to allow the areas of the zoning lot between the street line and the street walls of the proposed buildings to be improved as publicly-accessible widened sidewalk; in connection with a proposed mixed use development, within a large-scale general development bounded by Delancey Street\*\*, a line 150 feet easterly of Clinton Street\*\*, Br Street\*\*, Clinton Street\*\*, Grand Street\*\*, Suffolk Street\*\*, Broome Street\*\*, Essex Street, a line 95.62 feet northerly of Broome Street\*\*, a line 50.54 feet westerly of Es-sex Street, Broome Street, Ludlow Street, a line 155 feet northerly of Broome Street, and Essex Street (Block 346, p/o Lot 40, Block 347, Lot 71, Block 352, Lots 1 & 28, and Block 409, Lot 56), in R8/C2-5\*\*\* and C6-1 Districts, partially within the former Seward Park Extension Urban Renewal Area.
- \* Note: Section 74-743 is proposed to be changed under a concurrent related application (N 120227 ZRM) for a zoning text amendment.
- \*\*Note: All and/or portions of these streets are the subject of a concurrent related application (C 120156 MMM) for a change in the City Map.
- \*\*\*Note: The site is proposed to be rezoned by establishing a C2-5 District within an existing R8 District under a concurrent related application (C 120226 ZMM).

Plans for this proposal are on file with the City Planning Commission and may be seen in Room 3N, 22 Reade Street, New York, N.Y. 10007.

No. 10

CD 3 C 120229 ZSM

IN THE MATTER OF an application submitted by the Department of Housing Preservation & Development

pursuant to Sections 197-c and 201 of the New York City Charter, for the grant of special permits pursuant to the following sections of the Zoning Resolution:

- 1. 74-744(a)(3)\* to modify the applicable district regulations to allow Use Groups 10, 11A and 12A except for arenas or auditoriums, skating rinks, public auction rooms, trade expositions and stadiums within the R8/C2-5\*\*\* District; and
- 2. 74-744(b) to modify the applicable district regulations to allow residential and non-residential uses to be arranged within a building without regard for the location requirements of Section 32-42;

in connection with a proposed mixed use development, within a large-scale general development bounded by Delancey Street\*\*, a line 150 feet easterly of Clinton Street\*\*, Broome Street\*\*, Clinton Street\*\*, Grand Street\*\*, Suffolk Street\*\*, Broome Street\*\*, Essex Street, a line 95.62 feet northerly of Broome Street\*\*, a line 50.54 feet westerly of Es-sex Street, Broome Street, Ludlow Street, a line 155 feet northerly of Broome Street, and Essex Street (Block 346, p/o Lot 40, Block 347, Lot 71, Block 352, Lots 1 & 28, and Block 409, Lot 56), in  $R8/C2\text{-}5\ensuremath{^{***}}$  and C6-1 Districts, partially with-in the former Seward Park Extension Urban renewal Area.

- \* Note: Section 74-744 is proposed to be changed under a concurrent related application (N 120227 ZRM) for a zoning text amendment.
- \*\*Note: All and/or portions of these streets are the subject of a concurrent related application (C  $120156\ MMM$ ) for a change in the City Map.
- \*\*\*Note: The site is proposed to be rezoned by establishing a C2-5 District within an existing R8 District under a concurrent related application (C 120226 ZMM).

Plans for this proposal are on file with the City Planning Commission and may be seen in Room 3N, 22 Reade Street,

#### No. 11

#### CD3 C 120231 ZSM

IN THE MATTER OF an application submitted by the Department of Housing Preservation and Development pursuant to Sections 197-c and 201 of the New York City Charter, for the grant of a special permit pursuant to Sections 13-562 and 74-52 of the Zoning Resolution to allow a public parking garage with a maximum capacity of 168 spaces on portions of the ground floor, cellar level 1 and cellar level 2 of a proposed development on property bounded by Delancey Street, Norfolk Street, Broome Street and Essex Street (Site 2, Block 352, p/o Lot 1 and Lot 28), in a C6-1

Plans for this proposal are on file with the City Planning Commission and may be seen in Room 3N, 22 Reade Street, New York, N.Y. 10007.

### No. 12

## C 120233 ZSM

IN THE MATTER OF an application submitted by the Department of Housing Preservation and Development pursuant to Sections 197-c and 201 of the New York City Charter, for the grant of a special permit pursuant to Sections 13-562 and 74-52 of the Zoning Resolution to allow a public parking garage with a maximum capacity of  $250\,$ spaces on portions of the ground floor, cellar level 1 and cellar level 2 of a proposed development on property bounded by Delancey Street\*\*, Suffolk Street\*\*, Broome Street\*\* and Norfolk Street ( Site 3, Block 346, p/o Lot 40), in an R8/C2-5\*\*\*District.

- \*\*Note: All and/or portions of these streets are the subject of a concurrent related application (C 120156 MMM) for a change in the City Map.
- \*\*\*Note: The site is proposed to be rezoned by establishing a  $\operatorname{C2-5}$  District within an existing R8 District under a concurrent related application (C 120226 ZMM).

Plans for this proposal are on file with the City Planning Commission and may be seen in Room 3N, 22 Reade Street, New York, N.Y. 10007.

## No. 13

#### C 120234 ZSM IN THE MATTER OF an application submitted by the New

York City Department of Housing Preservation and Development pursuant to Sections 197-c and 201 of the New York City Charter, for the grant of a special permit pursuant to Sections 13-562 and 74-52 of the Zoning Resolution to allow a public parking garage with a maximum capacity of 250 spaces on portions of the ground floor, cellar level 1 and cellar level 2 of a proposed development on property bounded by Delancey Street\*\*, Clinton Street\*\*, Broome Street\*\* and Suffolk Street (Site 4, Block 346, p/o Lot 40), in an R8/C2-5\*\*\*

- \*\*Note: All and/or portions of these streets are the subject of a concurrent related application (C 120156 MMM) for a change in the City Map.
- \*\*\*Note: The site is proposed to be rezoned by establishing a C2-5 District within an existing R8 District under a concurrent related application (C 120226 ZMM).

Plans for this proposal are on file with the City Planning Commission and may be seen in Room 3N, 22 Reade Street, New York, N.Y. 10007.

## No.14

CD3

## C 120235 ZSM

IN THE MATTER OF an application submitted by the Department of Housing Preservation and Development pursuant to Sections 197-c and 201 of the New York City Charter, for the grant of a special permit pursuant to Sections 13-562 and 74-52 of the Zoning Resolution to allow a public parking garage with a maximum capacity of 305 spaces on portions of the ground floor, cellar level 1 and cellar level 2 of a proposed development on property bounded by Broome Street\*\*, Clinton Street\*\*, Grand Street\*\* and Suffolk Street ( Site 5, Block 346, p/o Lot 40), in an R8/C2-5\*\*\* District.

\*\*Note: All and/or portions of these streets are the subject of a concurrent related application (C 120156 MMM) for a change in the City Map.

\*\*\*Note: The site is proposed to be rezoned by establishing a C2-5 District within an existing R8 District under a concurrent related application (C 120226 ZMM).

Plans for this proposal are on file with the City Planning Commission and may be seen in Room 3N, 22 Reade Street, New York, N.Y. 10007.

#### No. 15

# CD 3 N 120236 HAM IN THE MATTER OF an application submitted by the Department of Housing Preservation and Development (HPD):

- 1) pursuant to Article 16 of the General Municipal Law of New York State for:
  - a) the designation of properties located on Essex, Delancey, Norfolk, Grand, Stanton and Broome streets (Block 346, part of Lot 40; Block 347, Lot 71; Block 352, Lots 1, 28; Block 352, Lot 44; Block 354, Lots 1, 12; and Block 409, Lot 56) as an Urban Development Action Area; and
  - b) an Urban Development Action Area Project for such area;

to facilitate the development of residential, community facility and commercial uses, including the redevelopment of the Essex Street Market.

#### No. 16

#### CD 3 C 120237 PQM

**IN THE MATTER OF** an application submitted by the Department of Citywide Administrative Services pursuant to Section 197-c of the New York City Charter, for acquisition of property bounded by Essex, Delancey, Norfolk, and Broome streets (Block 353, p/o Lots 1 and 28).

#### No. 17

#### CD 3 C 120156 MMM

IN THE MATTER OF an application submitted by the Department of Housing Preservation and Development, pursuant to Sections 197-c and 199 of the New York City Charter and Section 5-430 *et seq.* of the New York City Administrative Code, for an amendment to the City Map involving:

- the establishment of Broome Street between Norfolk Street and Clinton Street;
- the establishment of Suffolk Street between Grand Street and Delancey Street;
- the narrowing, by elimination, discontinuance and closing, of Clinton Street between Grand Street and Delancey Street;
- the narrowing, by elimination, discontinuance and closing, of Delancey Street between Norfolk Street and Clinton Street;
- the establishment of the name Delancey Street for the Unnamed Street between Clinton Street and
- Franklin D. Roosevelt Drive;
  and the adjustment of grades necessitated thereby,

including authorization for any disposition or acquisition of real property related thereto, in accordance with Map No. 30236, dated March 14, 2012 and signed by the Borough President.

## No. 18

## C 120245 PPM

IN THE MATTER OF an application submitted by the Department of Housing Preservation and Development (HPD) and the New York City Department of Citywide Administrative Services (DCAS), pursuant to Section 197-c of the Charter, for disposition of city-owned property (Block 346, p/o of Lot 40; Block 347, Lot 71; Block 352, Lots 1 and 28: Block 353, Lot 44; Block 354, Lots 1 and 12; and Block 409, Lot 56), by HPD to a future developer or by DCAS to the New York City Economic Development Corporation (EDC) or a successor local development corporation, and which are subject to a restriction of compliance with the terms of the related UDAAP Project Summary (N120236HAM).

## NOTICE

On Wednesday, July 11, 2012, at 10:00 A.M., in Spector Hall, at the Department of City Planning, 22 Reade Street, in Lower Manhattan, a public hearing is being held by the Office of the Deputy Mayor for Economic Development in conjunction with the above ULURP hearing to receive comments related to a Draft Generic Environmental Impact Statement (DGEIS) concerning zoning map changes and zoning text amendments, zoning special permits for a large scale general development (LSGD) consisting of six sites and public parking garages on four sites, authorization to modify signage regulations, City map amendment to map and demap various streets within the project area, the disposition of City-owned property, approval of an Urban Development Action Area Project (UDAAP), and an acquisition for the purpose of relocating the Essex Street Market. The proposed actions would facilitate an initiative by the Office of the Deputy Mayor for Economic Development to allow for the implementation of an approximately 1.7 million gross square feet of mixed-use development on ten city-owned sites. These ten sites are located in

Manhattan Community District 3 generally along Delancey and Essex Streets on the Lower East Side. The zoning map amendment would place a C2-5 commercial overlay on four sites (Block 346, Lot 40 and Block 347, Lot 71) within the proposed LSGD. The zoning text amendments would modify ZR Sections 74-743 and 74-744 to eliminate the planting strip requirement in the proposed sidewalk widening; allow commercial floor area ratio to be shifted from the C6 district to the C2 district; allow Use Group 10, 11A, and certain 12A uses in the C2 zoning district; and, allow the modification of certain signage regulations. Mayoral and Borough Board approval of the business terms with the developer or developers to be selected pursuant to Request for Proposals (RFPs) may also be required, as applicable. Should the discretionary actions subject to ULURP be approved, an RFP process would commence to solicit proposals for development under the approvals. Construction financing for the residential buildings may come from a variety of private and public (local, state, and federal) sources. Comments are requested on the DGEIS and will be accepted until Monday, July 23, 2012. This hearing is being held pursuant to the State Environmental Quality Review Act (SEQRA) and City Environmental Quality Review (CEQR), CEQR No. 11DME012M.

YVETTE V. GRUEL, Calendar Officer City Planning Commission 22 Reade Street, Room 2E New York, New York 10007 Telephone (212) 720-3370

j26-jy11

NOTICE IS HEREBY GIVEN THAT RESOLUTIONS Have been adopted by the City Planning Commission Scheduling public hearings on the following matters to be held at Spector Hall, 22 Reade Street, New York, NY, on Wednesday, July 25, 2012 at 10:00 A.M.

#### BOROUGH OF THE BRONX No. 1 SOUNDVIEW APARTMENTS

CD 9 C 120173 ZMX

IN THE MATTER OF an application submitted by New York City Housing Authority pursuant to Sections 197-c and 201 of the New York City Charter, for an amendment of the Zoning Map, Section Nos. 6c and 7a, by changing from an R5 District to an R6 District property bounded by Randall Avenue (southerly portion) and its easterly centerline prolongation, Rosedale Avenue, Lacombe Avenue, Bronx River Avenue, and a line passing through a point at an angle 70 degrees southerly to the southerly street line of Randall Avenue (southerly portion) distant 180 feet easterly (as measured along the street line) from the point of intersection of the southerly street line of the southerly portion of Randall Avenue and the easterly street line of Bronx River Avenue, as shown on a diagram (for illustrative purposes only) dated April 23, 2012.

# BOROUGH OF MANHATTAN Nos. 2 & 3 WEST HARLEM REZONING AND TEXT AMENDMENT No. 2

CD 9 C 120309 ZMM IN THE MATTER of an application submitted by the Department of City Planning pursuant to Sections 197-c and 201 of the New York City Charter, for an amendment of the Zoning Map, Section Nos. 3b, 5c, and 6a:

- 1. eliminating from within an existing R8 District a C1-4 District bounded by a line midway
- 2. between West 146th Street and West 145th Street,
  Broadway, a line 100 feet northerly of West 145th
  Street, a line 100 feet easterly of Broadway, a line
  100 feet southerly of West 145th Street, Broadway,
  a line midway between West 145th Street and West
  144th Street, and a line 100 feet westerly of Broadway:
- - a. West 153rd Street, a line 100 feet westerly of Amsterdam Avenue, West 152nd Street, and a line 100 feet easterly of Broadway:
  - b. a line 100 feet southerly of West 155th Street, St. Nicholas Avenue, West 153rd Street, St. Nicholas Place, West 152nd Street, Convent Avenue, West 151st Street, a line 125 feet easterly of Amsterdam Avenue, West 152nd Street, and a line 100 feet easterly of Amsterdam Avenue
  - a line midway between West 151st Street and West 150th Street, a line 100 feet westerly of Amsterdam Avenue, West 147th Street, and a line 100 feet easterly of Broadway;
    - West 150th Street, a line 100 feet westerly of Convent Avenue, a line midway between West 149th Street and West 148th Street, Convent Avenue, West 149th Street, St. Nicholas Avenue, West 145th Street, a line 100 feet westerly of St. Nicholas Avenue, West 141st Street, Convent Avenue, West 140th Street, Amsterdam Avenue, West 145th Street, and a line 100 feet easterly of Amsterdam Avenue, and excluding the area bounded by a line midway between West 147th Street and West 145th Street, Convent Avenue, West 145th Street, and a line 100 feet westerly of Convent Avenue;

- e. a line 100 feet southerly of West 145th Street, Bradhurst Avenue, the westerly center line prolongation of West 143rd Street, and a line midway between St. Nicholas Avenue and Edgecombe Avenue;
- f. West 143rd Street, a line 500 feet easterly of Broadway, a line midway between West 142nd Street and West 141st Street, a line 450 feet easterly of Broadway, West 141st Street, and a line 100 feet easterly of Broadway;
- - West 148th Street, a line 100 feet westerly of Broadway, West 145th Street, a line 315 feet westerly of Broadway, a line midway between West 146th Street and West 145th Street, a line 250 feet westerly of Broadway, West 146th Street, a line 225 feet westerly of Broadway, a line midway between West 147th Street and West 146th Street and its westerly prolongation, the easterly boundary line of Riverside Park, West 147th Street and its westerly center line prolongation, a line 80 feet easterly of Riverside Drive, a line midway between West 148th Street and West 147th Street, and a line 105 feet easterly of Riverside Drive;
  - b. a line midway between West 143rd Street and West 142nd Street and its westerly prolongation, a line 200 feet westerly of Broadway, West 142nd Street and its westerly center line prolongation, and the easterly boundary line of Riverside Park;
  - c. a line midway between West 139th Street and West 138th Street, a line 100 feet westerly of Broadway, a line midway between West 138th Street and West 137th Street, a line 455 feet westerly of Broadway, West 138th Street, and a line 400 feet westerly of Broadway;
- 5. changing from an R7-2 District to an R7A District property bounded by:
  - West 155th Street, a line 100 feet easterly of Amsterdam Avenue, West 152nd Street, a line 125 feet easterly of Amsterdam Avenue, West 151st Street, Convent Avenue, West 152nd Street and its easterly center line prolongation, a line midway between St. Nicholas Place and Edgecombe Avenue, a line midway between St. Nicholas Avenue and Edgecombe Avenue, a line 100 feet northerly of West 145th Street, St. Nicholas Avenue, West 149th Street, Convent Avenue, a line midway between West 149th Street and West 148th Street, a line 100 feet westerly of Convent Avenue, West 150th Street, a line 100 feet easterly of Amsterdam Avenue, a line midway between West 146th Street and West 145th Street, Amsterdam Avenue, a line 100 feet northerly of West 145th Street, a line 100 feet easterly of Broadway, West 147th Street, a line 100 feet westerly of Amsterdam Avenue, a line midway between West 151st Street and West 150th Street, a line 100 feet easterly of Broadway, West 152nd Street, a line 100 feet westerly of Amsterdam Avenue, West 153rd Street, and Amsterdam Avenue;
  - b. a line 150 feet southerly of West 155th Street, a line midway between St. Nicholas Avenue and St. Nicholas Place, West 153rd Street, and St. Nicholas Avenue:
  - a line midway between West 148th Street and West 147th Street, Convent Avenue, West 145th Street, and a line 100 feet westerly of Convent Avenue;
  - a line 100 feet southerly of West 145th Street, Amsterdam Avenue, the southerly boundary line of Annunciation Park and its easterly and westerly prolongations, Convent Avenue, West 130th Street, Amsterdam Avenue, West 133rd Street, a line 200 feet easterly of Broadway, West 135th Street, a line 100 feet easterly of Broadway, a line 100 feet easterly of Hamilton Place, a line midway between West 138th Street and West 136th Street, Hamilton Place, West 138th Street, a line 100 feet easterly of Broadway, West 141st Street, a line 450 feet easterly of Broadway, a line midway between West 142nd Street and West 141st Street, a line 500 feet easterly of Broadway, West 143rd Street, and a line 100 feet easterly of Broadway;
  - e. West 145th Street, St. Nicholas Avenue, a line 100 feet southerly of West 145th Street, a line midway between St. Nicholas Avenue and Edgecombe Avenue, the westerly center line prolongation of West 143rd Street, Bradhurst Avenue and its southerly
  - f. centerline prolongation, Edgecombe Avenue, West 141st Street, and a line 100

feet westerly of St. Nicholas Avenue; and

- West 130th Street, St. Nicholas Terrace, g. West 127th Street, a line 100 feet westerly of St. Nicholas Avenue, West 126th Street, a line 100 feet westerly of Morningside Avenue, West 127th Street, a line 100 feet westerly of Convent Avenue, West 129th Street, and Convent
- changing from an R7-2 District to an R8A District 6. property bounded by:
  - West 155th Street, St. Nicholas Avenue, a a. line 100 feet southerly of West 155th Street, and a line 100 feet easterly of Amsterdam Avenue;
  - Edgecombe Avenue, West 145th Street, b. Bradhurst Avenue, a line 100 feet southerly of West 145th Street, St. Nicholas Avenue, a line 100 feet northerly of West 145th Street, a line midway between St. Nicholas Avenue and Edgecombe Avenue, a line midway between St. Nicholas Place and Edgecombe Avenue, the easterly center line prolongation of West 152nd Street, St. Nicholas Place, West 153rd Street, a line midway between St. Nicholas Avenue and St. Nicholas Place, a line 150 feet southerly of West 155th Street, a line perpendicular to the southerly street line of West 155th Street distant 205 feet easterly (as measured along the street line) from the point of intersection of the easterly street line of St. Nicholas Avenue and the southerly street line of West 155th Street, a line 100 feet southerly of West 155th Street, St. Nicholas Place, and West 155th Street; and
  - a line 100 feet northerly of West 145th Street, Amsterdam Avenue, a line midway between West 146th Street and West 145th Street, a line 100 feet easterly of Amsterdam Avenue, West 145th Street, Amsterdam Avenue, a line 100 feet southerly of West 145th Street, and a line 100 feet easterly of Broadway;
- changing from a C8-3 District to an R8A District 7. property bounded by West 155th Street, St. Nicholas Place, a line 100 feet southerly of West 155th Street, and a line perpendicular to the southerly street line of West 155th Street distant 205 feet easterly (as measured along the street line) from the point of intersection of the easterly street line of St. Nicholas Avenue and the southerly street
- changing from an R8 District to a C6-3X District 8. property bounded by a line midway between West 146th Street and West 145th Street, Broadway, a line 100 feet northerly of West 145th Street, a line 100 feet easterly of Broadway, a line 100 feet southerly of West 145th Street, Broadway, a line midway between West 145th Street and West 144th Street, and a line 100 feet westerly of Broadway;
- 9. changing from an M1-1 District to an M1-5/R7-2 District property bounded by West 129th Street, a line 100 feet westerly of Convent Avenue, West 127th Street, a line 100
- 10. feet westerly of Morningside Avenue, a line midway between West 126th Street and West 125th Street/Dr. Martin Luther King Jr. Boulevard, and Amsterdam Avenue;
- 11. establishing within a proposed R6A District a C1-4 District bounded by:
  - a line midway between West 146th Street a. and West 145th Street, a line 100 feet westerly of Broadway, West 145th Street, and a line 315 feet westerly of Broadway;
  - a line midway between West 146th Street and West 145th Street, a line 100 feet westerly of Convent Avenue, West 145th Street, Convent Avenue, a line midway between West 146th Street and West 145th Street, a line 100 feet westerly of St. Nicholas Avenue, a line 100 feet southerly of West 145th Street, and a line 100 feet easterly of Amsterdam Avenue;
- 12. establishing within a proposed R7A District a C1-4 District bounded by:
  - a line midway between West 146th Street and West 145th Street, Convent Avenue, West 145th Street, and a line 100 feet westerly of Convent Avenue;
  - a line 100 feet northerly of West 141st b. Street, a line 100 feet westerly of Amsterdam Avenue, West 141st Street, and Hamilton Place; and
  - a line midway between West 140th Street c. and West 139th Street, a line 100 feet easterly of Hamilton Place, West 138th Street, a line 100 feet easterly of Broadway, West 139th Street, and Hamilton Place;
- establishing within an existing R8 District a C1-413. District bounded by West 145th Street, a line 100 feet westerly of Broadway, a line midway between

West 145th street and West 144th Street, and a line 270 feet westerly of Broadway;

- establishing within a proposed R8A District a C2-4 District bounded by West 155th Street, Edgecombe 14. Avenue, a line 150 feet southerly of West 155thStreet, St. Nicholas Place, a line 100 feet southerly of West 155th Street, and a line perpendicular to the southerly street line of West 155th Street distant 205 feet easterly (as measured along the street line) from the point of intersection of the easterly street line of St. Nicholas Avenue and the southerly street line of West 155th Street; and
- establishing a Special Mixed Use District (MX-15) bounded by West 129th Street, a line 100 feet westerly of Convent Avenue, West 127th Street, a line 100 feet westerly of Morningside Avenue, a line midway between West 126th Street and West 125th 15. Street/Dr. Martin Luther King Jr. Boulevard, and Amsterdam Avenue;

as shown on a diagram (for illustrative purposes only) dated May 7, 2012, and subject to the conditions of CEQR Declaration E-284.

#### No. 3

N 120310 ZRM IN THE MATTER OF an application submitted by the Department of City Planning pursuant to Section 201 of the New York City Charter, for an amendment of the Zoning Resolution of the City of New York, concerning Article II, Chapter 3 (Bulk Regulations for Residential Buildings in Residence Districts), Article II, Chapter 4 (Bulk Regulations for Community Facility Buildings in Residence Districts), Article III, Chapter 3 (Bulk Regulations for Commercial and Community Facility Buildings in Commercial Districts), Article XII, Chapter 3 (Special Mixed Use Districts) for the purpose of establishing Special Mixed Use District 15, and Appendix F, relating to the application of the Inclusionary Housing Program to proposed R8A and R9X districts in Community District 9 in the Borough of Manhattan.

Matter in underline is new, to be added; Matter in strikeout is to be deleted; Matter with # # is defined in Section 12-10; \* indicates where unchanged text appears in the Zoning Resolution

## Article II

**Residence District Regulations** 

#### Chapter 3

Bulk Regulations for Residential Buildings in Residence Districts

In R6, R7, R8 or R9 Districts

R6 R7 R8 R9

Except as otherwise provided in the following Sections:

Section 23-144	(In designated areas where the Inclusionary Housing Program is applicable)
Section 23-145	(For Quality Housing buildings)
Section 23-146	(Optional provisions for certain R5 and R6 Districts in Brooklyn)
Section 23-147	(For non-profit residences for the elderly); and
Section 23-148	(For tower-on-a-base buildings in R9 Districts); and
Section 23-149	(Special floor area regulations for certain sites in Community District 9, Borough of Manhattan)

In the districts indicated, the minimum required #open space ratio# and the maximum #floor area ratio# for any #zoning lot# shall be as set forth in the following table for #zoning lots# with the #height factor# indicated in the table.

## 23-144

#### In designated areas where the Inclusionary Housing Program is applicable

In #Inclusionary Housing designated areas#, as listed in the table in this Section, the maximum permitted #floor area ratios# shall be as set forth in Section 23-952 (Floor area compensation in Inclusionary Housing designated areas). The locations of such areas are specified in APPENDIX F (Inclusionary Housing Designated Areas) of this Resolution.

Community District	Zoning District
Community District 1, Bronx	R6A R7-2 R7A R7X R8A
Community District 4, Bronx	R8A R9D
Community District 7, Bronx	R7D
Community District 1, Brooklyn	R6 R6A R6B R7A R7-3
Community District 2, Brooklyn	R7A R8A R9A
Community District 3, Brooklyn	R7D
Community District 6, Brooklyn	R7-2
Community District 7, Brooklyn	R7A R8A
Community District 14, Brooklyn	R7A
Community District 3, Manhattan	R7A R8A R9A
Community District 6, Manhattan	R10
Community District 7, Manhattan	R9A R10
Community District 9, Manhattan	R8A R9X
Community District 1, Queens	R7A
Community District 2, Queens	R7X

## **23-149**

#### Special floor area regulations for certain sites in Community District 9, Borough of Manhattan

Within the boundaries of Community District 9 in the Borough of Manhattan, all #buildings# located in R8 Districts north of West 125th Street shall be #developed# or

#enlarged# pursuant to the Quality Housing Program and are subject to the #floor area# regulations set forth in Section 23-145 (For Quality Housing buildings).

## **23-636**

Special height and setback regulations for certain sites in Community District 9, Borough of Manhattan

Within the boundaries of Community District 9 in the Borough of Manhattan, all #buildings# located in R8 Districts  $\underline{north\ of\ West\ 125th\ Street\ shall\ be\ \#developed\#\ or}$ #enlarged# pursuant to the Quality Housing Program.

#### 23-952

Floor area compensation in Inclusionary Housing

Maximum #Residential Floor Area Ratio#

$\underline{\mathrm{District}}$	Base #floor area ratio#	Maximum #floor area ratio#
R6B	2.00	2.20
R6*	2.20	2.42
R6**	R6A R7-2*	2.70 3.60
R7A R7-2	2** 3.45	4.60
R7D	4.20	5.60
R7X	3.75	5.00
R8	5.40	7.20
R9	6.00	8.00
R9A	6.50	8.50
R9D	7.5	10.0
R9X	<u>7.3</u>	<u>9.7</u>
R10	9.00	12.00

- \* for #zoning lots#, or portions thereof, beyond 100 feet of a #wide street#
- \*\* for #zoning lots#, or portions thereof, within 100 feet of a

## 24-523

#### Special height and setback regulations

R5D <u>R8</u> R10

(a) Community District 7, Manhattan

> Within the boundaries of Community District 7 in the Borough of Manhattan, all #buildings or other structures# located in R10 Districts, except R10A or R10X Districts, shall comply with the requirements of Section 23-634 (Special height and setback regulations in R10 Districts within Community District 7, Borough of Manhattan).

(b) Community District 9, Manhattan

> Within the boundaries of Community District 9 in the Borough of Manhattan, all #buildings# located in R8 Districts located north of West 125th Street shall be #developed# or #enlarged# pursuant to the #residential bulk# regulations of the Quality Housing Program.

<u>(c)</u> **R5D** Districts

> In R5D Districts, all #buildings or other structures#  $\,$ shall comply with the height and setback requirements set forth in Section 23-60 (HEIGHT AND SETBACK REGULATIONS).

## 33-433

## Special height and setback regulations

- Within the boundaries of Community District 7 in the Borough of Manhattan, all #buildings or other structures# located in an R10 equivalent #Commercial Districts# without a letter suffix shall comply with the requirements of Section 23-634 (Special height and setback regulations in R10 Districts within Community District7, Borough of Manhattan).
- (b) Within the boundaries of Community District 9 in the Borough of Manhattan, all #buildings# located in R8 Districts located north of West 125th Street shall be #developed# or #enlarged# pursuant to the sidential bulk# regulations of the Quality Housing Program.
- In C1 or C2 Districts mapped within R5D Districts, <u>(c)</u> all #buildings or other structures# shall comply with the height and setback requirements of Section 23-60.

#### **Article XII Special Purpose Districts**

**Special Mixed Use District** 

## 123-662

R7, R8, R9 and R10 District designations In #Special Mixed Use Districts# where the designated

All buildings in Special Mixed Use Districts with R6,

#Residence District# is an R6, R7, R8, R9 or R10 District, the height and setback regulations of Sections 23-60 and 43-40 shall not apply. In lieu thereof, all #buildings or other structures# shall comply with the height and setback regulations of this Section.

- Medium and high density non-contextual districts
  - In #Special Mixed Use Districts# where the designated #Residence District# is an R6, R7, R8, R9 or R10 District, except an R6A, R6B, R7A, R7B, R7D, R7X, R8A,

R8B, R8X, R9A, R9X, R10A or R10X District, the height of a #building or other structure#, or portion thereof, located within ten feet of a #wide street# or 15 feet of a #narrow street#, may not exceed the maximum base height specified in Table A of this Section, except for dormers permitted in accordance with paragraph (c) of this Section. Beyond ten feet of a #wide street# and 15 feet of a #narrow street#, the height of a #building or other structure# shall not exceed the maximum #building# height specified in Table A. However, a #building or other

structure# may exceed such maximum #building# height by four #stories# or 40 feet, whichever is less, provided that the gross area of each #story# located above the maximum #building# height does not exceed 80 percent of the gross area of that #story# directly below it.

Table A HEIGHT AND SETBACK FOR ALL BUILDINGSIN MEDIUM AND HIGH DENSITY NON-CONTEXTUAL DISTRICTS (in feet)

<u>(2)</u>

Maximum	Maximum	
District	Base Height	#Building# Height
R6	60	110
R7-1 R7-2	60	135
R7-3	85	185
R8	85	210
R9	85	225
R9-1	90	280
R10	110	350

In #Special Mixed Use District# 15 in the Borough of Manhattan, where the designated #Residence District# is an R7-2 District, the height and setback regulations of paragraph (1) of this Section shall not apply. In lieu thereof, the following height and setback regulations shall apply. A #building or other structure#, or portion thereof, located within ten feet of a #wide street# or 15 feet of a #narrow street#, shall rise to a minimum height of 60 feet, and may rise to a maximum height of 85 feet, except for dormers permitted in accordance with paragraph (c) of this Section. At least 70 percent of the #aggregate width of street walls# shall be located on the #street line# and shall extend to the minimum base height of 60 feet or the height of the #building#. whichever is less. The remaining 30 percent of the #aggregate width of street
walls# shall be located within eight feet of
the #street line#. Existing #buildings# may be vertically #enlarged# by up to one #story# or 15 feet without regard to the #street wall# location provisions of this paragraph, (a)(2). Beyond ten feet of a #wide street# and 15 feet of a #narrow street#, the height of a #building or other structure# shall not exceed a maximum #building# height of 135 feet. However, a #building or other structure# may exceed a height of 135 feet by four #stories# or 40 feet, whichever is less, provided that the gross area of each #story# located above the 135 feet does not exceed 80 percent of the gross area of that #story# directly

(b) Medium and high density contextual districts

> In #Special Mixed Use Districts# where the #Residence District# designation is an R6A, R6B, R7A, R7B, R7D, R7X, R8A, R8B, R8X, R9A, R9X, R10A or R10X District, no

#building or other structure# shall exceed the maximum #building# height specified in Table B of

Setbacks are required for all portions of #buildings# that exceed the maximum base height specified in Table B. Such setbacks shall be provided in accordance with the following provisions:

- **(1)** #Building# walls facing a #wide street# shall provide a setback at least ten feet deep from such wall of the #building# at a height not lower than the minimum base height specified in Table B. #Building# walls facing a #narrow street# shall provide a setback at least 15 feet deep from such wall of the #building# at a height not lower than the minimum base height specified in Table B.
- **(2)** These setback provisions are optional for any #building# wall that is either located beyond 50 feet of a #street line# or oriented so that lines drawn perpendicular to such #building# wall would intersect a #street line# at an angle of 65 degrees or less. In the case of an irregular #street line#, the line connecting the most extreme points of intersection shall be deemed to be the #street line#.
- (3) Required setback areas may be penetrated by dormers in accordance with paragraph (c) of this Section.
- **(4)** Where the #Residence District# designation is an R10X District, no maximum #building# height shall apply. However, the minimum coverage of any

portion of a #building# that exceeds the permitted maximum base height shall be 33 percent of the #lot area# of the #zoning lot#. Such minimum #lot# coverage requirement shall not apply to the highest four #stories# of the #building#.

TABLE B HEIGHT AND SETBACK FOR ALL BUILDINGS IN MEDIUM AND HIGH DENSITY CONTEXTUAL DISTRICTS (in feet)

	Minimum Base	Maximum Base	Maximum #Building#
			•
<u>District</u>	<u>Height</u>	Height	Height
R6B	30	40	50
R6A	40	60	70
R7B	40	60	75
R7A	40	65	80
R7D	60	85	100
R7X	60	85	125
R8A	60	85	. 120
R8B	55	60	75
R8X	60	85	150
R9A**	60	95	135
R9A*	60	102	145
R9X**	60	120	160
R9X*	105	120	170
R10A**	60	125	185
R10A*	125	150	210
R10X ***	60	85	

- That portion of a district which is within 100 feet of a #wide street#
- \*\* That portion of a district on a #narrow street# except within a distance of 100 feet from its intersection with a #wide street#
- \*\*\* #Buildings# may exceed a maximum base height of 85 feet in accordance with paragraph (b)(4) of this Section
- (c) Permitted obstructions and dormer provisions

Obstructions shall be permitted pursuant to Sections 23-62, 24-51 or 43-42. In addition, within a required setback area, a dormer may exceed a maximum base height specified in Tables A or B of this Section and thus penetrate a required setback area, provided that, on any #street# frontage, the aggregate width of all dormers at the maximum base height does not exceed 60 percent of the length of the #street wall# of the highest #story# entirely below the maximum base height. At any level above the maximum base height, the length of a #street wall# of a dormer shall be decreased by one percent for every foot that such level of dormer exceeds the maximum base height. (See illustration of Dormer in Section 62-341).

However, all #buildings or other structures# on #waterfront blocks#, as defined in Section 62-11, shall comply with the height and setback regulations set forth for the designated #Residential District# as set forth in Section 62-34 (Height and Setback Regulations on Waterfront Blocks), inclusive.

#### 123-90 SPECIAL MIXED USE DISTRICTS SPECIFIED

The #Special Mixed Use District# is mapped in the following

#Special Mixed Use District# - 14: Third Avenue/Tremont Avenue, the Bronx

The #Special Mixed Use District# - 14 is established along Third Avenue in the Bronx as indicated on the #zoning maps#.

Special Mixed Use District# - 15: West Harlem, Manhattan

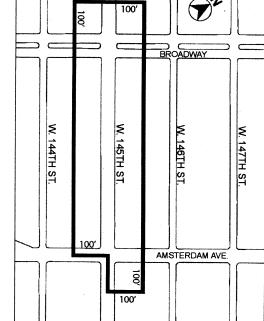
he #Special Mixed Use District# - 15 is established in West Harlem in Manhattan as indicated on the #zoning maps#.

## APPENDIX F: Inclusionary Housing Designated Areas Manhattan

## Manhattan Community District 9, 10 and 11

In the R8A and R9X Districts within the areas shown on the following Map 2:

BROADWAY



Portions of Community District 9, Manhattan

#### NOTICE

On Wednesday, July 25, 2012, at 10:00 A.M., in Spector Hall, at the Department of City Planning, 22 Reade Street, in Lower Manhattan, a public hearing will be held in conjunction with the City Planning Commission's citywide public hearing pursuant to ULURP to receive comments related to a Draft **Environmental Impact Statement (DEIS) concerning** adoption of zoning map and text amendments for an area encompassing approximately 90 blocks, located in Community District 9 in Manhattan. The proposed rezoning area is currently zoned predominantly R7-2 and R8, except for an area at the southern boundary of the proposed rezoning area which is zoned M1-1 and R7A, and one lot at the northeastern corner of the proposed rezoning area which is zoned C8-3. The proposed action would rezone the area to R6A, R7A, R8A, C6-3X, M1-5/R7-2. The proposed zoning text amendments would include zoning text amendments to establish a Special Mixed-Use District (MX 15) in West Harlem, require all R8 districts north of 125th Street to be developed pursuant to the R8 Quality Housing Program, and apply the provisions of the Inclusionary Housing Program to C6-3X (R9X equivalent zoning district) and R8A zoning districts located along West 145th Street between Broadway and Amsterdam Avenue. Comments are requested on the DEIS and will be accepted until Monday, August 6, 2012.

This hearing is being held pursuant to the State **Environmental Quality Review Act (SEQRA) and City** Environmental Quality Review (CEQR), CEQR No. 12DCP070M.

## Nos. 4 & 5 CHELSEA MARKET

No. 4 **CD 4** N 120142 ZRM

IN THE MATTER OF an application submitted by Jamestown Premier Chelsea Market, LP pursuant to Section 201 of the New York City Charter for an amendment of the Zoning Resolution of the City of New York, relating to Article IX, Chapter 8 (Special West Chelsea District),

Matter in <u>underline</u> is new, to be added; Matter in strike out is old, to be deleted; Matter within # # is defined in Section 12-10 (DEFINITIONS)

\*\*\* indicates where unchanged text appears in the Resolution

#### Article IX - Special Purpose Districts

Chapter 8 **Special West Chelsea District** 

98-03

District Plans and Maps

The regulations of this Chapter are designed to implement the #Special West Chelsea# Plan.

The District Plan includes the following maps and illustrative diagrams in Appendices A, B and C and the special regulations in Appendices D, and E and F:

Appendix E - Special Regulations for Zoning Lots Utilizing the High Line Improvement Bonus and Located Partially Within Subareas D, E and G, or within Subarea I

Appendix F - Special Regulations for Zoning Lots Utilizing the High Line Improvement Bonus Within Subarea J

98-04

## Subareas and High Line Transfer Corridor

In order to carry out the provisions of this Chapter, nine ten Subareas (A through I J), and a #High Line Transfer Corridor# are established within the #Special West Chelsea District#.

Within each of the Subareas and the #High Line Transfer Corridor#, certain special regulations apply within the remainder of the #Special West Chelsea District#. The locations of the nine ten Subareas are shown in Appendix A of this Chapter.

\* \* \* 98-14

# Ground Floor Use and Transparency Requirements on

Except in Subarea J, the The special ground floor #use# and glazing regulations of this Section apply to that portion of a #building# or other #structure# fronting on Tenth Avenue in the #Special West Chelsea District.# Ground floor #uses# in Subarea J shall be governed by the underlying #use# controls as modified by Section 98-13.

98-142 #High Line# Level Demising Wall Requirements

Within Subarea J

Any additions to the windows or other glazing located on the demising wall separating the #High Line# from any #building# located on a #zoning lot# within Subarea J at the #High Line# level shall be designed to provide for a minimum of 30 dBA noise attenuation, and any general illumination fixtures in the adjoining interior portion of the #building# shall provide a limit of 50 foot-candles of illumination within four feet of such window or glazing and shall otherwise not be pointed directly at the #High Line#.

98-21

## **Maximum Floor Area Ratio outside of Subareas**

For all #zoning lots#, or portions thereof, located outside of Subareas A through  $\frac{1}{2}$  J, the maximum #floor area ratios# of the applicable underlying district shall apply.

#### 98-22

## Maximum Floor Area Ratio and Lot Coverage in

For all #zoning lots#, or portions thereof, located in Subareas A through I J, the maximum #floor area ratios#, #open space ratios# and #lot coverages# of the applicable underlying zoning district shall not apply.

Maximum Floor Area Ratio by Subarea

-							١		
pa	area	1							
Permitted	#floor	ratio#	(max)					7.5	7.5
Housing	Increase in #floor area	FAR for	Inclusionary   (max)	Housing	Program	(98-56)		NA	NA NA
Inclusionary	FAR	required to	þe	transferred	(minimum)		-	NA	NA NA
Increase in Increase in Inclusionary Housing	FAR from FAR with FAR	#High Line# required to FAR for	Improvement be	Bonuses (98-	25)			2.5	<u>2.5</u>
Increase in			Transfer	Corridor#	(08-30)			NA	NA NA
Basic	#floor area	ratio#	(max)					5.0	5.0
Sub-area						,	* *	$\Gamma^4$	Ī

Special Floor Area and Lot Coverage Rules for Zoning Lots Over Which the High Line Passes

However, at or above the level of the #High Line bed#, #lot coverage# requirements shall apply to the entire #zoning

Within Subarea J, any easement volumes and improvements located within such volumes dedicated or granted to the City in accordance with the provisions of Appendix F in connection with an increase in the basic maximum #floor area ratio# of a #zoning lot# pursuant to Section 98-25 (High Line Improvement Bonus), shall not be considered #floor area#.

#### 98-25 **High Line Improvement Bonus**

For #zoning lots# located between West 16th 15th and West 19th Streets over which the #High Line# passes, the applicable maximum #floor area ratio# of the #zoning lot# may be increased up to the amount specified in Section 98-22 (Maximum Floor Area Ratio and Lot Coverage in Subareas), provided that:

- Prior to issuing a building permit for any (a) #development# or #enlargement# on such #zoning lot# that anticipates using #floor area# that would increase the applicable basic maximum #floor area ratio# by up to an amount specified in Section 98-22, or within Subarea J only, would cause the #floor area ratio# of a #zoning lot# to exceed the #floor area ratio# of such #zoning lot# on [INSERT EFFECTIVE DATE OF THE TEXT AMENDMENTI, the Department of Buildings shall be furnished with a certification by the Chairperson of the City Planning Commission that:
  - **(1)** a contribution has been deposited into an escrow account or similar fund established by the City (the High Line Improvement Fund), or such contribution is secured by letter of credit or other cash equivalent instrument in a form acceptable to the City. Such contribution shall be used at the direction of the Chairperson solely for improvements to the #High Line# within the #High Line# improvement area applicable to such #zoning lot#, with such contribution being first used for improvements within that portion of the #High Line# improvement area on such #zoning lot#, or for contributions from #developments# or #enlargements# within Subarea J only, for any use with respect to the improvement, maintenance and operation of the #High Line# or the #High Line# Support Easement Volumes provided for under Appendix F, at the Chairperson's direction. Such contribution shall be made

in accordance with the provisions of Appendix D, er E or F of this Chapter, as applicable;

- (3)all additional requirements of Appendix D, er E or F, as applicable with respect to issuance of a building permit, have been met.
- Prior to issuing a certificate of occupancy for any <u>(d)</u> portion of a #development# or #enlargement# on a #zoning lot# located within Subarea J over which the #High Line# passes that incorporates #floor area# that would cause the #floor area ratio# of a #zoning lot# to exceed the #floor area ratio# of such #zoning lot# on [INSERT EFFECTIVE DATE OF THE TEXT AMENDMENT, the Department of Buildings shall be furnished a certification by the Chairperson, that
  - #High Line# Support Work has been (1)performed on such #zoning lot#, in accordance with and to the extent required by Appendix F; and
  - (2)all other applicable requirements of Appendix F have been met.

For temporary certificates of occupancy, certification with respect to performance of work shall be of substantial completion of the work as determined by the Chairperson. For permanent certificates of occupancy, certification with respect to performance of work shall be final completion of the work, as determined by the Chairperson.

## 98-421 Obstruction over the High Line

Within the #Special West Chelsea District#, the #High Line# shall remain open and unobstructed from the #High Line bed# to the sky, except for improvements constructed on the #High Line# in connection with the use of the #High Line# as a public open space and except where the #High Line# passes through and is covered by a #building# existing on [INSERT EFFECTIVE DATE OF THE ZONING TEXT AMENDMENTI.

#### 98-423

Street wall location, minimum and maximum base heights and maximum building heights

The provisions set forth in paragraph (a) of this Section shall apply to all #developments# and #enlargements#. Such provisions are modified for certain subareas as set forth in paragraphs (b) through (f) (g) of this Section.

#### \* \* \* (g) Subarea J

The provisions set forth in paragraph (a) of this Section shall not apply to any #building# on a #zoning lot# in Subarea J. In lieu thereof the provisions of this paragraph (g) shall apply.

Mid Block Zone.

The Midblock Zone shall be that portion of Subarea J located more than 150 feet west of the Ninth Avenue #street line# and more than 200 feet east of the Tenth Avenue #street line#. Within the Midblock Zone, a #building# shall have a maximum #street wall# height before setback of 130 feet, and shall have a maximum #building# height of 150 feet. Any portion of a #building# exceeding a height of 130 feet shall be set back at least 20 feet from the adjoining #street wall#.

(ii) Ninth Avenue Zone.

> The Ninth Avenue Zone shall be that portion of Subarea J within 150 feet of the Ninth Avenue #street line#. Within the Ninth Avenue Zone, any portion of a #building# shall have a maximum #street wall# height of 130 feet before setback and a maximum #building# height of 160 feet. Any #building# located above a height of 130 feet shall be set back at least 5 feet from the Ninth Avenue #street wall# and at least 15 feet from the West 15th Street and West 16th Street #street walls#.

Tenth Avenue Zone.

The Tenth Avenue Zone shall be that portion of a #zoning lot# within 200 feet of the Tenth Avenue #street line#. Within the Tenth Avenue Zone, any portion of a #building# shall have a maximum #street wall# height of 185 feet before setback and a maximum #building# height of 230 feet. Any portion of a #building# located above a height of 185 feet shall be setback at least 10 feet from the #street line# and any portion of a #building# above a height of 200 feet shall be setback at least 25 feet from the #street line#. In addition, the #street wall# of any #enlargement# located within the Tenth Avenue Zone shall include a recess with a minimum depth of 15 feet and a minimum height of 15 feet. Such recessed #street wall# shall be located directly above the roof of any #building# existing on INSERT EFFECTIVE DATE OF THE ZONING TEXT AMENDMENT], shall extend at least 25 feet along the West 15th Street frontage, and shall extend along at least 70% of the Tenth Avenue #street wall#, including all of the Tenth Avenue #street wall# located within 50 feet of the West 15th Street #street line#. Permitted obstructions allowed pursuant to Section 33-42 (Permitted Obstructions) may be located within such recessed

Minimum and Maximum Base Height and Maximum Building Height by District or Subarea

Base Maximum Building Height (in feet)		150 <sup>6</sup>	1606	2306
Base Maximum Base Height (in feet)		130 <sup>6</sup>	130 <sup>6</sup>	185 <sup>6</sup>
Minimum Base Height (in feet)		NA	NA	NA
District or Subarea	* *	Subarea J (i) Mid NA Block Zone	Subarea J (ii) Ninth NA Avenue Zone	Subarea J (iii) Tenth NA Avenue Zone

6 see Section 98-423, paragraph (g)

## 98-55

#### Requirements for Non-Transparent Surfaces on the East Side of the High Line

Except in Subarea J, any Any portion of such #High Line frontage# that is 40 feet or more in length and contains no transparent element between the level of the High Line bed# and an elevation of 12 feet above the level of the #High Line bed#, shall be planted with vines or other plantings or contain artwork.

#### 98-61 High Line Access Or Support Easement Volumes Requirement

For all #developments# or #enlargements# within the #Special West Chelsea District#, an easement volume to #Special West Chelsea District#, an easement volume to facilitate public pedestrian access to the #High Line# via stairway and elevator (hereinafter referred to as "primary access"), shall be provided on any #zoning lot# over which the #High Line# passes that, on or after December 20, 2004, has more than 5,000 square feet of #lot area#. For all #developments# or #enlargements# within Subareas H, I and J that are developed pursuant to Section 98-25, this provision does not apply. does not apply.

## 98-62

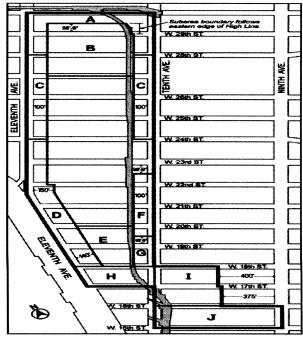
## **High Line Access Easement Regulations**

The provisions of this Section shall apply to any #zoning lot# providing an access easement volume other than a #zoning lot# developed pursuant to Section 98-25, as follows:

[Amend the map in Appendix A to include the new Subarea J as follows:]

## Appendix A

## West Chelsea District and Subareas



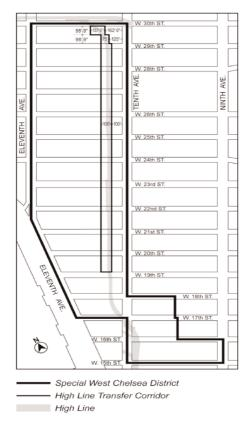
Special West Chels ea District bounda Subarea boundary

High Line

[Amend the map in Appendix B to include the Chelsea Market block in the Special West Chelsea District as follows:]

#### Appendix B

**High Line Transfer Corridor** 



## APPENDIX F

#### Special Regulations for Zoning Lots Utilizing the High Line Improvement Bonus and Located Within Subarea J

This Appendix sets forth additional requirements governing #zoning lots# located within Subarea J over which the #High Line# passes with respect to a #development# or #enlargement# which involves an increase in the applicable basic maximum #floor area ratio# of the #zoning lot# up to the amount specified in Section 98-22 (Maximum Floor Area Ratio and Lot Coverage in Subareas), with respect to: (1) the issuance of a building permit for such #development# or #enlargement# pursuant to paragraph (a) of Section 98-25 (High Line Improvement Bonus); (2) the performance of improvements as a condition of issuance of temporary or permanent certificates of occupancy pursuant to paragraph (d) of Section 98-25; and (3) the option of the Owner to offer to the City an additional #High Line# Support Easement Volume. The term "parties in interest" as used herein shall mean "parties-in-interest," as defined in paragraph (f)(4) of the definition of #zoning lot# in Section 12-10.

- (a) Requirements for Issuance of Building Permit Pursuant To Paragraph (a) of Section 98-25
- (1) As a condition of certification:
  - (i) Owner shall, subject to a deduction pursuant to other provisions of this Appendix F, deposit into the #High Line# Improvement Fund, or secure by letter of credit or other cash equivalent instrument in a form acceptable to the City, a contribution for each square foot of #floor area# which causes the #floor area ratio# of a #zoning lot# to exceed the #floor area ratio# of such #zoning lot# on [INSERT DATE OF THE EFFECTIVE DATE OF THE TEXT AMENDMENT], up to the amount specified in Section 98-22 (Maximum Floor Area Ratio and Lot Coverage in Subareas) Such contribution shall be \$58.08 per square foot of #floor area# as of [INSERT DATE OF THE EFFECTIVE DATE OF THE TEXT AMENDMENT], and shall be adjusted July 1 of the following year and each year thereafter by the percentage change in consumers as defined by the U.S. Bureau of Labor Statistics
  - (ii) All parties-in-interest shall execute a restrictive declaration including easements to the City in a form acceptable to the City providing for the #High Line# Support Easement Volumes and addressing the terms described in this paragraph (a)(1)(ii):
    - (a) Locations and Dimensions: The #High Line# Support Easement Volumes shall be sized and located to accommodate the following amenities, all of which shall be located within the #buildings# located within the Tenth Avenue Zone as described in Section 98-423(g)(iii):
    - (1) Exclusive easements for public restrooms for each gender with an aggregate area of no less than 560 square feet (and which need not be more than 700 square feet) located adjacent to the #High Line# with direct access to the #High Line# for each of the male public restroom and the female public restroom;

- (2) Exclusive easements for #High Line# support space with an aggregate area of no less than 2,400 square feet (and which need not be more than 3,000 square feet) of which up to 800 square feet may be located on a mezzanine level, such space to be located adjacent and accessible to the #High Line#;
- (3) Exclusive easements for #High Line# support space located in the cellar level in an aggregate area no less than 800 square feet (but need not be more than 1,000 square feet);
- (4) Exclusive use of a dedicated freight elevator that shall provide access to the cellar level, a shared loading facility at street level, the level of the #High Line bed# and the level of the #High Line# support space described in paragraph (a)(1)(ii)(a)(2); and
- (5) Non-exclusive easements for (i) access between the dedicated freight elevator and (a) the shared loading facility at grade level and (b) the #High Line# support space located in the cellar level; and (ii) use of the shared loading facility as more particularly set forth in paragraph (a)(1)(ii)(b).

(b)

- #Use#: The #High Line# Support Easement Volumes shall not be dedicated for use by the general public but rather for use by the City or its designee for storage, delivery of materials and support of #uses# within the #High Line# (and in connection therewith, the fitting-out, operating, maintaining, repairing, restoring and replacement of the #High Line# Support Easement Volumes), except that (i) the public may use the public restrooms, (ii) up to 650 square feet of space adjacent to the #High Line# may be used exclusively for educational and related programming that is at no cost to the public and (iii) if dedicated to the City in accordance with paragraph  $\left(d\right)$ of this Appendix F, the optional additional #High Line# Support Easement Volume may be accessible to the public as part of concessions or other uses that relate to the #High Line#. The City or its designee shall at all times use, operate and maintain the #High Line# Support Easement Volumes so as not to interfere with the use and enjoyment of the #buildings# located within Subarea J. The #High Line# support spaces described in paragraph (a)(1)(ii)(a)(2) and (3) shall be accessible by a dedicated freight elevator that connects to nonexclusive portions of the #building $\bar{\text{#}}$ , including a loading facility at #curb level#, through which the City or its designee shall be provided with a nonexclusive easement to enable reasonable and customary access.
- (c) Effective Date: The City's or its designee's rights to utilize the #High Line# Support Easement Volumes shall commence on the date that the #High Line# Support Work has been completed in accordance with paragraph (b)(1) of this Appendix F, or in the event of default of Owner in accordance with paragraph (c) of this Appendix F, the date that the City has notified Owner that it intends to perform such #High Line# Support Work in accordance with paragraph (c).
- Notice by the Department of (d) City Planning of its receipt of a certified copy of the restrictive declaration shall be a precondition to issuance by the Commissioner of Buildings of any building permits including any foundation or alteration permit for any #development# of #enlargement# which causes the #floor area ratio# of a #zoning lot# to exceed the #floor area ratio# of such #zoning lot# on [INSERT DATE OF THE EFFECTIVE DATE OF THE TEXT AMENDMENT].
- (iii) Owner shall submit plans for the #High Line# Support Work described in paragraph (b)(1) that demonstrate

- compliance with the provisions of this Appendix F, and are consistent with New York City Department of Parks and Recreation standards and best practices governing material life and maintenance, for review and approval by the Chairperson of the City Planning Commission.
- (iv) Solely in the event the initial certification made pursuant to Section 98-25(a) is with respect to additional #floor area# to be added to a #building# or portion of a #building# located outside of the Tenth Avenue Zone as described in Section 98-423(g)(iii) only, then Owner shall enter into agreements with the City or its designee, in form reasonably acceptable to the City, to provide interim access in accordance with such agreements to the #High Line# through a non-exclusive loading facility and an existing freight elevator. Such agreements shall provide that any space within the existing #building# may be used by the City or its designee at no cost, except the City or its designee shall be obligated to pay for the proportionate costs of utilities, maintenance and other building expenses associated with its use of such loading facility and elevator, and for any improvements or modifications to such space that may be requested by the City or its designee. Such interim access shall cease upon the date that the City or its designee commences utilization of the #High Line# Support Easement Volumes in accordance with paragraph (a)(1)(ii)(c) of this Appendix F.
- (2) The location of #floor area# which would cause the #floor area ratio# of a zoning lot to exceed the #floor area ratio# of such #zoning lot# on [INSERT DATE OF THE EFFECTIVE DATE OF THE TEXT AMENDMENT] and be subject to the provisions of Section 98-25, shall be considered to be the topmost portion of the #development# or #enlargement# unless, at the time of certification pursuant to Section 98-25, paragraph (a), Owner designates on plans submitted to the Chairperson of the City Planning Commission, subject to the concurrence of the Chairperson of the City Planning Commission, an alternate location.
  - Requirements for Issuance of Certificates of Occupancy Pursuant To Paragraph (d) of Section 98-25:

(b)

- (1) #High Line# Support Work Pursuant to Paragraph (d) of Section 98-25
- (i) Owner shall perform #High Line# Support Work subject to the provisions of this paragraph, (b)(1). For temporary certificates of occupancy, certification pursuant to Section 98-25, paragraph (d), shall be the substantial completion of the work. For permanent certificates of occupancy, certification shall be of final completion of the work.
- (ii) The #High Line# Support Work shall consist of the following:
  - (a) The construction, fit-out and delivery in an operative condition of public restrooms described in paragraph (a)(1)(ii)(a)(1) of this Appendix F, furnished with restroom fixtures, including six waterclosets for women, an aggregate of six waterclosets and/or urinals for men and three sinks in each restroom, and provided with utility connections.
  - (b) The construction of the core and shell of the #High Line# support space described in paragraphs (a)(1)(ii)(a)(2) and (3) of this Appendix F, including the provision of and access to separately metered gas, ventilation, water, sewers, electricity and telecommunications utilities systems commonly available in the #building# sufficient to support the anticipated uses of the support space. Within the portion of the #High Line# support space in the vicinity of the level of the #High Line bed#, the Owner will install a kitchen exhaust duct from such support space to a suitable point of discharge and will provide access to the #building# sprinkler standpipe and fire alarm system. Such support space shall also include access to a storage mezzanine pursuant to a dedicated lift, and there shall be a clear path at least five feet wide from the lift to the dedicated freight elevator described in paragraph (b)(1)(ii)(c) below. The Owner will not be responsible for distributing any utility services within the #High Line# support space or for providing any ancillary equipment for the kitchen exhaust duct.

- (c) The construction of the dedicated freight elevator described in paragraph (a)(1)(ii)(a)(2) of this Appendix F, with a minimum capacity of 3,000 pounds.
- (iii) Following the completion of the #High Line# Support Work described in paragraph (b)(1)(ii), all subsequent costs of operating, maintaining, repairing, replacing and additional fit-out of the #High Line# support space shall be exclusively the responsibility of the City and not the Owner; provided that the Owner shall be responsible for the repair and replacement of any defective #High Line# Support Work for a period of one year after completion thereof.
- (iv) The cost to Owner of the #High Line#
  Support Work shall not exceed
  \$2,544,000. In the event that the City
  requests Owner to perform any additional
  work in conjunction with the #High Line#
  Support Work and the Owner agrees to
  perform such additional work, then the
  cost of such additional work shall be the
  responsibility of the City and may be
  deducted in whole or in part from the
  #High Line# Improvement Fund
  contribution required pursuant to
  paragraph (a)(1) of this Appendix F.
- (v) Except as set forth in paragraph (b)(1)(v) below, no temporary or permanent certificates of occupancy may be issued pursuant to Section 98-25, paragraph (d), for #floor area# in a #development# or #enlargement# which causes the #floor area ratio# on a #zoning lot# to exceed the #floor area ratio# of such #zoning lot# on [INSERT DATE OF THE EFFECTIVE DATE OF THE TEXT AMENDMENT] until the #High Line# Support Work described in paragraph (b)(1) of this Appendix F shall have been substantially completed or finally completed, as the case may be.
- Notwithstanding anything to the contrary (vi) in this paragraph (b)(1), if certification is initially made pursuant to Section 98-25(a) with respect to additional #floor area# to be added to a #building# or portion of a #building# located outside of the Tenth Avenue Zone as described in Section 98-423(g)(iii) only, then the conditions to certification pursuant to Section 98-25, paragraph (d) for a permanent or temporary certificate of occupancy shall not apply to such #building# or portion of a #building# and the following conditions shall apply instead:
  - Owner shall deliver a letter of (a) credit or other security reasonably satisfactory to the City in an amount reasonably determined by the City as sufficient for the City to perform the #High Line# Support Work described in paragraph (b)(1) of this Appendix F, which letter of credit or other security may be drawn or exercised by the City in the event of a default by Owner in accordance with  $paragraph\ (c) (ii)\ of\ this$ Appendix F; and
  - (b) Owner shall enter into an agreement with the City in a form reasonably acceptable to the City requiring Owner to commence the #High Line# Support Work described in paragraph (b)(1) of this Appendix F no later than September 1, 2017, subject to force majeure as determined by thereafter diligently prosecute the same to completion pursuant to an agreed-upon schedule, subject to force majeure as determined by the Chairperson.
- (c) In the event Owner is in default of its obligations pursuant to the agreements required by paragraph (b)(1)(vi) of this Appendix F:
  - (1) the City shall be entitled to draw the letter of credit or exercise the other security described in paragraph (b)(1)(i)(a) and to take possession of the #High Line# Support Easement Volumes following delivery of notice to Owner that the City intends to perform the #High Line# Support Work in accordance with provisions to be set forth in the restrictive declaration described in paragraph (a)(1)(ii);
  - (2) the City shall return to Owner any contribution made to the #High Line# Improvement Fund with respect to additional #floor area# to be added to a #building# or portion of a #building# located within the Tenth Avenue Zone as described in Section 98-423(g)(iii); and
  - (3) no additional building permit may be

issued pursuant to Section 98-25, paragraph (a) with respect to a #development# or #enlargement# to be located within the Tenth Avenue Zone as described in Section 98-423(g)(iii), nor may any temporary or permanent certificates of occupancy be issued pursuant to Section 98-25, paragraph (d), for #floor area# in such a #development# or #enlargement# which causes the #floor area ratio# on a #zoning lot# to exceed the #floor area ratio# of such #zoning lot# on [INSERT DATE OF THE EFFECTIVE DATE OF THE TEXT AMENDMENT].

- (d) Option to Offer an Additional #High Line# Support Easement Volume:
  - (1) Owner, at its sole option, may elect to offer to the City an easement comprising up to 7,500 square feet of #floor area# within the #building# adjacent to the #High Line# and at the vicinity of the level of the #High Line bed# as an additional #High Line# Support Easement Volume by written notice to the Chairperson of the City Planning Commission, with a copy to the Commissioner of the Department of Parks and Recreation. Such written notice shall be delivered contemporaneously with the Owner's first request for the certification of the Chairperson described in paragraph (a) of Section 98-25 (High Line Improvement Bonus) that relates to a #building# or portion of a #building# within the Tenth Avenue Zone as described in Section 98-423(g)(iii).
  - (2) If Owner elects to exercise such option, the Owner shall provide an appraisal from an appraiser reasonably acceptable to the City who is a member of the American Institute of Real Estate Appraisers (or its successor organization) establishing the fair market value of the additional #High Line# Support Easement Volume to be so dedicated. The term "fair market value" shall mean the price at which such additional #High Line# Support Easement Volume would change hands between

a willing buyer and a willing seller, both acting rationally, at arm's length, in an open and unrestricted market. The appraisal shall determine such fair market value of the additional #High <u>Line# Support Easement Volume based on its</u> highest and best lawful as-of-right uses, valued in an unimproved core and shell physical condition (including any existing structural elements, such as the demising wall separating the #High Line# from the additional easement volume) and considered unencumbered by any leases, mortgages or other matters that will be released or otherwise subordinate to the grant of such additional #High Line# Support Easement Volume to the City. The appraisal shall not assume that as-of-right uses of the additional #High Line# Support Easement Volume may enjoy any access to and from the #High Line#. Any other appraisal assumptions or instructions not set forth herein shall be subject to

- (3) If such option is exercised by Owner, the City shall have up to 60 days from the delivery of the written notice described in paragraph (d)(1) to irrevocably accept or decline the exercise of the option by written notice to Owner. If the City does not so accept or decline the option within said 60 day period, then the option shall be deemed declined and neither the City nor Owner shall have any further rights or obligations under this paragraph (d).
- <u>(4)</u> If such option is exercised by Owner and accepted by the City, the restrictive declaration described in paragraph (a)(1)(ii) of this Appendix F shall provide or shall be amended to include the additional #High Line# Support olume within the grant to the City, and the value of the additional #High Line# Support Easement Volume as set forth in the appraisal shall be the responsibility of the City and may be deducted in whole or in part from the #High Line# Improvement Fund contribution required pursuant to paragraph (a)(1) of this Appendix F.
- <u>(5)</u> In the event that the City requests Owner to perform any work in conjunction with the dedication of the additional #High Line# Support Easement Volume and the Owner agrees to perform such work, then the cost of such additional work shall be the responsibility of the City and may be deducted in whole or in part from the #High Line# Improvement Fund contribution required pursuant to paragraph (a)(1) of this Appendix F. All costs of fitting-out, operating, maintaining, repairing and replacing the additional #High Line# Support Easement Volume shall be exclusively the responsibility of the City and not the Owner.

## No. 5

CD 4 C 120143 ZMM IN THE MATTER OF an application submitted by Jamestown Premier Chelsea Market, LP pursuant to

Sections 197-c and 201 of the New York City Charter for the amendment of the Zoning Map, Section No. 8b, by establishing a Special West Chelsea District (WCh) bounded by West 16th Street, Ninth Avenue, West 15th Street and Tenth Avenue, as shown on a diagram (for illustrative purposes only) dated April 9, 2012.

YVETTE V. GRUEL, Calendar Officer City Planning Commission 22 Reade Street, Room 2E New York, New York 10007 Telephone (212) 720-3370

**j**y11-25

#### **COMMUNITY BOARDS**

■ PUBLIC HEARINGS

PUBLIC NOTICE IS HEREBY GIVEN THAT the following matters have been scheduled for public hearing by Community Boards:

#### BOROUGH OF QUEENS

COMMUNITY BOARD NO. 08 - Wednesday, July 11, 2012 at 7:30 P.M., Community Board 8 Office, 197-15 Hillside Avenue, Hollis, NY

Public Hearing:

FY 2014 Capital and Expense new budget requests.

jy5-11

#### **EMPLOYEES RETIREMENT SYSTEM**

■ REGULAR MEETING

Please be advised that the next Regular Meeting of the Board of Trustees of the New York City Employees' Retirement System has been scheduled for Thursday, July 12, 2012 at 9:30 A.M. to be held at the New York City Employees' Retirement System, 335 Adams Street, 22nd Floor Boardroom, Brooklyn, NY 11201-3751.

jy5-11

## FRANCHISE AND CONCESSION REVIEW COMMITTEE

■ PUBLIC MEETING

### NOTICE OF CANCELLATION

PUBLIC NOTICE IS HEREBY GIVEN THAT the Franchise and Concession Review Committee that was to hold a Public Meeting on Wednesday, July 11, 2012, at 2:30 P.M., at 22 Reade Street, 2nd Floor Conference Room, Borough of Manhattan, has been cancelled.

NOTE: Individuals requesting Sign Language Interpreters should contact the Mayor's Office of Contract Services, Public Hearings Unit, 253 Broadway, 9th Floor, New York, NY 10007, (212) 788-7490, no later than SEVEN (7) BUSINESS DAYS PRIOR TO THE PUBLIC MEETING. TDD users should call VERIZON relay service.

jy2-11

## LABOR RELATIONS

MEETING

The New York City Deferred Compensation Plan Board will hold its next meeting on Wednesday, July 11, 2012 from 10:00 A.M. to 12:30 P.M. The meeting will be held at 40 Rector Street, 4th Floor Conference Room C, NYC.

jy9-11

## LANDMARKS PRESERVATION COMMISSION

■ PUBLIC HEARINGS

NOTICE IS HEREBY GIVEN that pursuant to the provisions of Title 25, chapter 3 of the Administrative Code of the City of New York (Sections 25-307, 25-308, 25,309, 25-313, 25-318, 25-320) (formerly Chapter 8-A, Sections 207-6.0, 207-7.0, 207-12.0, 207-17.0, and 207-19.0), on Tuesday, **July 24, 2012 at 9:30 A.M.** in the morning of that day, a public hearing will be held in the Conference Room at 1 Centre Street, 9th Floor, Borough of Manhattan with respect to the following properties and then followed by a public meeting. Any person requiring reasonable accommodation in order to participate in the hearing or attend the meeting should call or write the Landmarks Commission no later than five (5) business days before the hearing or meeting.

#### CERTIFICATE OF APPROPRIATENESS BOROUGH OF BROOKLYN 13-2905 - Block

BOROUGH OF BROOKLYN 13-2905 - Block 26,5 lot 43 - 50 Court Street - Borough Hall Skyscraper Historic District A Renaissance Revival style office/commercial building designed by William E. Lehman in 1913. Application is to replace a marquee. Community District 2.

## CERTIFICATE OF APPROPRIATENESS

BOROUGH OF BROOKLYN 13-1085 - Block 777, lot 77-120 Montague Street - Brooklyn Heights Historic District A Greek Revival style residence constructed in 1840-1849 and altered prior to designation. Application is to install a trash enclosure. Community District 2.

CERTIFICATE OF APPROPRIATENESS

BOROUGH OF BROOKLYN 13-3663 - Block 300, lot 7-118 Congress Street - Cobble Hill Historic District A row of four Italianate style rowhouses built c. 1850s and altered for institutional use, and a two-story building built c. 1983. Application is to alter the front and rear facades of the rowhouses and construct rooftop additions, and to demolish the modern building and construct five rowhouses. Zoned R6. Community District 6.

CERTIFICATE OF APPROPRIATENESS BOROUGH OF BROOKLYN 13-2798 - Block 312, lot 23-244 Baltic Street - Cobble Hill Historic District An Italianate style carriage house built c. 1860. Application is to replace the garage door. Community District 6.

#### BINDING REPORT

BOROUGH OF QUEENS 12-7189 - Block 5917, lot 1-Building 207 and 207A - Fort Totten Historic District A Colonial Revival style semi-attached residence designed by the Office of the Quartermaster General and built in 1905. Application is to install a barrier-free access lift and ramps, and to remove windows. Community District 7.

CERTIFICATE OF APPROPRIATENESS BOROUGH OF BRONX 12-9366 - Block 5939, lot 463-5241 Independence Avenue - Riverdale Historic District A vacant lot. Application is to construct a new house. Zoned R-1-1, NA-2. Community District 8.

CERTIFICATE OF APPROPRIATENESS BOROUGH OF BRONX 13-2287 - Block 2829, lot 19-1989 Morris Avenue - Morris Avenue Historic District A brick rowhouse designed by John Hauser and built in 1906. Application is to legalize the replacement of the stoop, the construction of walls and a gate, and the installation of an areaway fence without Landmarks Preservation Commission permits. Community District 5.

CERTIFICATE OF APPROPRIATENESS BOROUGH OF MANHATTAN 13-0009 - Block 46, lot 3-100 Broadway - American Surety Company Building -Individual Landmark

A neo-Renaissance style office building designed by Bruce Price and built in 1894-96, and enlarged in the 1920s with additions designed by Herman Lee Meader. Application is to alter the facade and install storefront infill. Community District 1.

CERTIFICATE OF APPROPRIATENESS BOROUGH OF MANHATTAN 13-1700 - Block 178, lot 19-225 West Broadway - Tribeca East Historic District Two dwellings built circa 1810, which were subsequently combined, and highly altered in the twentieth century. Application is to install new storefront infill, replace metal steps, and install signage. Community District 1.

CERTIFICATE OF APPROPRIATENESS BOROUGH OF MANHATTAN 13-2707 - Block 107, lot 34-246 Front Street, aka 267 1/2 Water Street - South Street Seaport Historic District

An empty lot. Application is to construct a new building. Zoned C6-4. Community District 1.

CERTIFICATE OF APPROPRIATENESS

BOROUGH OF MANHATTAN 13-1857 - Block 521, lot 13-307-309 Mott Street - NoHo East Historic District A pair of Italianate style tenement buildings, built c. 1867-68. Application is to legalize alterations to facade while a permit is pending, legalize the installation of entrances without Landmarks Preservation Commission permits, and to install light fixtures and new windows. Community District 2.

CERTIFICATE OF APPROPRIATENESS BOROUGH OF MANHATTAN 13-0884 - Block 544, lot 72-27 East 4th Street - NoHo Historic District Extension A garage and repair shop designed by Herman Kron and built in 1945-46. Application is to demolish the existing building and construct a new building. Zoned M1-5B. Community District 2.

CERTIFICATE OF APPROPRIATENESS BOROUGH OF MANHATTAN 13-1414 - Block 530, lot 25-37 Great Jones Street - NoHo Historic District Extension A utilitarian style garage and warehouse building designed by Lewis C. Patton and built in 1917-18. Application is to alter the front and rear facades and construct a rooftop addition. Zoned M1-5B. Community District 2.

MODIFICATION OF USE AND BULK BOROUGH OF MANHATTAN 13-1415 - Block 530, lot 25-37 Great Jones Street - NoHo Historic District Extension A utilitarian style garage and warehouse building designed by Lewis C. Patton and built in 1917-18. Application is to request that the Landmarks Preservation Commission issue a report to City Planning Commission relating to an application for a Modification of Use Pursuant to Section 74-711 of the Zoning Resolution. Zoned M1-5B. Community District 2.

CERTIFICATE OF APPROPRIATENESS BOROUGH OF MANHATTAN 12-8706 - Block 567, lot 14-16 East 10th Street - Greenwich Village Historic District A Greek Revival style rowhouse with Italianate style detailing built in 1848. Application is to construct rooftop bulkheads, railings, and excavate the cellar level and rear yard. Community District 2.

CERTIFICATE OF APPROPRIATENESS BOROUGH OF MANHATTAN 13-1729 - Block 487, lot 6-498 Broome Street - SoHo-Cast Iron Historic District A store building designed by Ernest Greis, and built in 1885. Application is to construct a rooftop addition, replace windows, and install storefront infill. Zoned M1-5A. Community District 2.

MODIFICATION OF USE AND BULK BOROUGH OF MANHATTAN 13-1441 - Block 487, lot 6-498 Broome Street - SoHo-Cast Iron Historic District A store building designed by Ernest Greis, and built in 1885. Application is to request that the Landmarks Preservation Commission issue a report to the City Planning Commission relating to an application for Modification of Use Pursuant to Section 74-711 of the Zoning Resolution. Zoned M1-5A. Community District 2.

CERTIFICATE OF APPROPRIATENESS BOROUGH OF MANHATTAN 12-6967 - Block 465, lot 10-106 East 10th Street - St. Mark's Historic District A late Italianate style rowhouse, designed by J. J. Jardine and built in 1867. Application is to construct a rooftop bulkhead, modify a parapet, and excavate the rear yard.

CERTIFICATE OF APPROPRIATENESS BOROUGH OF MANHATTAN 12-7092 - Block465, lot 12-110 East 10th Street - St. Mark's Historic District A late Italianate style rowhouse, designed by J. J. Jardine and built in 1867. Application is to excavate the rear yard. Community District 3.

CERTIFICATE OF APPROPRIATENESS

Community District 3.

BOROUGH OF MANHATTAN 13-1191 - Block 897, lot 16-15 Rutherford Place, aka 216 East 16th Street - Stuyvesant Square Historic District

A Greek Revival style meeting house and seminary building designed by Charles Bunting and built in 1861. Application is to alter the areaway, install gates, deck, and a storage shed. Community District 3.

CERTIFICATE OF APPROPRIATENESS BOROUGH OF MANHATTAN 13-1089 - Block 717, lot 43-400 West 20th Street, aka 169 9th Avenue - Chelsea Historic District

A residential building with a commercial ground floor built in 1845. Application is to install storefront infill. Community District 4.

CERTIFICATE OF APPROPRIATENESS

BOROUGH OF MANHATTAN 12-6033 - Block 719, lot 44-400 West 22nd Street, aka 195 9th Avenue - Chelsea Historic District

A one-story building built as an extension to 400 West 22nd Street. Application is to install storefront infill and legalize the installation of a rooftop fence without Landmarks Preservation Commission permit(s). Community District 4.

CERTIFICATE OF APPROPRIATENESS BOROUGH OF MANHATTAN 12-5106 - Block 830, lot 37-250-252 Fifth Avenue, aka 1-5 West 28th Street - Madison North Square Historic District

A neo-Classical style bank building designed by McKim, Meade and White and built between 1907 and 1928. Application is to construct a new building, construct a rooftop addition, replace doors, alter openings, and install a canopy. Zoned M1-6/C5-2. Community District 5.

CERTIFICATE OF APPROPRIATENESS BOROUGH OF MANHATTAN 13-3682 - Block 805, lot 81-130 West 30th Street - 130 West 30th Street Building-Individual Landmark

An Assyrian Revival style office building designed by Cass Gilbert and built in 1927-1928. Application is to install storefront infill and a canopy, and modify the rear facade. Community District 5.

CERTIFICATE OF APPROPRIATENESS

BOROUGH OF MANHATTAN 13-2619 - Block 835, lot 41- $350\ {\rm Fifth}\ {\rm Avenue}$  - The Empire State Building - Individual Landmark and Interior Landmark

An Art Deco style office building with an Art Deco style lobby, all designed by Shreve, Lamb, and Harmon, and built in 1930-31. Application is to establish a master plan governing the future installation of elevator controls. Community District 5.

ADVISORY REPORT

BOROUGH OF MANHATTAN 13-0241 - Block 1257, lot 2-Bryant Park - Scenic Landmark

A formal French style garden designed in 1933 by Lusby Simpson and reconstructed and partially redesigned by Hanna/Olin in 1988-91. Application is to establish a master plan governing seasonal installations. Community District 5.

CERTIFICATE OF APPROPRIATENESS

BOROUGH OF MANHATTAN 13-1337 - Block 1144, lot 47-136 West 73rd Street - Upper West Side/Central Park West Historic District

A neo-Grec/ Queen Anne style rowhouse designed by Gilbert A. Shellenger and built in 1882-83. Application is to construct a rear addition. Zoned R8B. Community District 7.

CERTIFICATE OF APPROPRIATENESS

BOROUGH OF MANHATTAN 13-1777 - Block 1126, lot 29-135 Central Park West - Upper West Side/ West 73-74th

A Beaux-Arts style apartment building designed by Clinton & Russell and built in 1904-07. Application is to replace steps at entrances. Community District 7.

BINDING REPORT

BOROUGH OF MANHATTAN 13-3171 - Block 1148, lot 14-Columbus Avenue, Between West 76th Street and West 77th Street - Upper West Side/Central Park West Historic District A commercial thoroughfare laid out in 1811. Application is to install plantings and seating, on the sidewalk. Community District 7.

CERTIFICATE OF APPROPRIATENESS

BOROUGH OF MANHATTAN 12-4384 - Block 1128, lot 11-41 West 75th Street - Upper West Side/Central Park West Historic District

A Renaissance Revival style rowhouse designed by George M. Walgrove and built in 1890-91. Application is to alter the rear facade and excavate the cellar. Community District 7.

CERTIFICATE OF APPROPRIATENESS

BOROUGH OF MANHATTAN 12-5646 - Block 1202, lot 11-53 West 88th Street - Upper West Side/Central Park West Historic District

A Romanesque Revival Style rowhouse, designed by Neville & Bagge and built in 1892-94. Application is to legalize the construction of a stoop and areaway walls in non-compliance with Certificate of No Effect 09-6151. Community District 7.

CERTIFICATE OF APPROPRIATENESS BOROUGH OF MANHATTAN 12-9093 - Block 1409, lot 50170 East 75th Street - Upper East Side Historic District Extension

An Arts and Crafts style rowhouse designed by Hill and Stout and built in 1880-81, and converted into an automobile stable in 1902. Application is to construct additions and modify a dormer. Zoned C1-8X. Community District 8.

CERTIFICATE OF APPROPRIATENESS

BOROUGH OF MANHATTAN 13-3786 - Block 1391, lot 54-50 East 77th Street - Upper East Side Historic District An Art Deco style hotel with a separate apartment wing designed by Sylvan Bien and built in 1929-30. Application is to establish a Master Plan governing window replacement in the apartment wing. Community District 8.

ADVISORY REPORT

BOROUGH OF MANHATTAN 13-1327 - Block 1502, lot 1-2 East 91st Street - Andrew Carnegie Mansion - Individual Landmark, Carnegie Hill Historic District A neo-Georgian style mansion with Beaux-Arts elements designed by Babb, Cook & Willard, and built in 1899-1903. Application is to install an electrical sidewalk vault. Community District 8.

CERTIFICATE OF APPROPRIATENESS BOROUGH OF MANHATTAN 12-5341 - Block 1988, lot 1-3320 Broadway - Clermont Theater Building - Individual Landmark

A neo-Renaissance style theater building designed by Gaetano Ajello and built in 1913-14. Application is to replace storefront infill, install signage, create a below grade entrance and install a lift. Community District 9.

**☞** jy11-24

#### TRANSPORTATION

■ PUBLIC HEARINGS

NOTICE IS HEREBY GIVEN, pursuant to law, that the following proposed revocable consents, have been scheduled for a public hearing by the New York City Department of Transportation. The hearing will be held at 55 Water Street, 9th Floor, Room 938 commencing at 2:00 p.m. on Thursday July 19, 2012. Interested parties can obtain copies of proposed agreements or request sign-language interpreters (with at least seven days prior notice) at 55 Water Street, 9th Floor SW, New York, NY 10041, or by calling (212) 839-6550.

**#1** In the matter of a proposed revocable consent authorizing Ay 35-37 Sixth, LLC to construct, maintain and use conduits, together with manholes, under, along and across 6th Avenue, between Pacific Street and Dean Street, and under, across and along Dean Street, west of 6th Avenue, in the Borough of Brooklyn. The proposed revocable consent is for a term of ten years from the date of approval by the Mayor to June 30, 2023 and provides among other terms and conditions for compensation payable to the City according to the following schedule:

From the Approval Date to June 30, 2013- 13,778

For the period July 1, 2013 to June 30, 2014 - \$14,161 For the period July 1, 2014 to June 30, 2015 - \$14,544 For the period July 1, 2015 to June 30, 2016 - \$14,927 For the period July 1, 2016 to June 30, 2017 - \$15,310 For the period July 1, 2017 to June 30, 2018 - \$15,693For the period July 1, 2018 to June 30, 2019 - \$16,076For the period July 1, 2019 to June 30, 2020 - \$16,459 For the period July 1, 2020 to June 30, 2021 - \$16,842 For the period July 1, 2021 to June 30, 2022 - \$17,225 For the period July 1, 2022 to June 30, 2023 - \$17,608

the maintenance of a security deposit in the sum of \$13,800and the insurance shall be in the amount of One Million Dollars (\$1,000,000) per occurrence, and Two Million Dollars (\$2,000,000) aggregate.

 $\pmb{#2}$  In the matter of a proposed revocable consent authorizing The New York and Presbyterian Hospitals, Inc. to continue to maintain and use a tunnel under and across Fort Washington Avenue, north of West 165th Street, in the Borough of Manhattan. The proposed revocable consent is for a term of ten years from July 1, 2008 to June 30, 2018 and provides among other terms and conditions for compensation payable to the City according to the following schedule:

For the period July 1, 2008 to June 30, 2009 For the period July 1, 2009 to June 30, 2010 - \$15,351 For the period July 1, 2010 to June 30, 2011 - \$15,821 For the period July 1, 2011 to June 30, 2012 - \$16,281 For the period July 1, 2012 to June 30, 2013 - \$16,755 For the period July 1, 2013 to June 30, 2014 - \$17,243 For the period July 1, 2014 to June 30, 2015 - \$17,731 For the period July 1, 2015 to June 30, 2016 - \$18,219 For the period July 1, 2016 to June 30, 2017 - \$18,707 For the period July 1, 2017 to June 30, 2018 - \$19,195

the maintenance of a security deposit in the sum of \$19,200and the insurance shall be in the amount of One Million Dollars (\$1,250,000) per occurrence, and Two Million Dollars (\$5,000,000) aggregate.

#3 In the matter of a proposed revocable consent authorizing Riverbay Corporation to continue to maintain and use water pipes and conduits in Hutchinson River Parkway and Hutchinson River Parkway East, in the Borough of the Bronx. The proposed revocable consent is for a term of ten years from July 1, 2006 to June 30, 2016 and provides among other terms and conditions for compensation payable to the City according to the following schedule:

For the period July 1, 2006 to June 30, 2007 - \$23,200 For the period July 1, 2007 to June 30, 2008 - \$23,861 For the period July 1, 2008 to June 30, 2009 - \$24,577 For the period July 1, 2009 to June 30, 2010 - \$25,314 For the period July 1, 2010 to June 30, 2011 - \$26,089

For the period July 1, 2011 to June 30, 2012 - \$26,848 For the period July 1, 2012 to June 30, 2013 - \$27,629 For the period July 1, 2013 to June 30, 2014 - \$28,410 For the period July 1, 2014 to June 30, 2015 - \$29,191 For the period July 1, 2015 to June 30, 2016 - \$29,972

the maintenance of a security deposit in the sum of \$30,000 and the insurance shall be the amount of One Million dollars (1,000,000) per occurrence, and Two Million Dollars (\$2,000,000) aggregate.

#4 In the matter of a proposed revocable consent authorizing Texas Eastern Transmission, LP to construct, maintain and use a natural gas pipeline in the certain streets and Shooters Island, in the Borough of Staten Island. The proposed revocable consent is for a term of ten years from the date of approval by the Mayor to June 30, 2023 and provides among others terms and condition for compensation payable to the city according to the following schedule:

From the Approval Date to June 30, 2013 - \$86.574/annum

For the period July 1, 2013 to June 30, 2014 - \$89,093 For the period July 1, 2014 to June 30, 2015 - \$91,612 For the period July 1, 2015 to June 30, 2016 - \$94,131 For the period July 1, 2016 to June 30, 2017 - \$96,650 For the period July 1, 2017 to June 30, 2018 - \$99,169 For the period July 1, 2018 to June 30, 2019 - \$101,688 For the period July 1, 2019 to June 30, 2020 - \$104,207 For the period July 1, 2020 to June 30, 2021 - \$106,726 For the period July 1, 2021 to June 30, 2022 - \$109,245 For the period July 1, 2022 to June 30, 2023 - \$111,764

the maintenance of a security deposit in the sum of \$111,800 and the insurance shall be in the amount of Two Million Dollars (\$2,000,000) per occurrence, and Thirty Five Million Dollars (\$35,000,000) aggregate.

#5 In the matter of a proposed modification revocable consent authorizing Consolidated Edison Company of New York, Inc. to construct, maintain and use additional improvements. The improvements consist of antennas equipment boxes and conduits and related appurtenances on the tops and sides of Department of Transportation street light poles, in the Boroughs of the Bronx and Staten Island. The proposed modified revocable consent is for a term of ten years from the date of approval by the Mayor to June 30, 2022 and provides among other terms and conditions for compensation payable to the City according to the following schedule:

From the date of approval to June 30, 2013 - \$67,921 + \$16,500/annum (prorated from the date of Approval by the Mayor)

For the period July 1, 2013 to June 30, 2014 - \$ 86,822 For the period July 1, 2014 to June 30, 2015 - \$ 89,223 For the period July 1, 2015 to June 30, 2016 - \$ 91,624 For the period July 1, 2016 to June 30, 2017 - \$ 94,025 For the period July 1, 2017 to June 30, 2018 - \$ 96,426 For the period July 1, 2018 to June 30, 2019 - \$ 98,827 For the period July 1, 2019 to June 30, 2020 - \$101,228 For the period July 1, 2020 to June 30, 2021 - \$103,629 For the period July 1, 2021 to June 30, 2022 - \$106,030

the maintenance of a security deposit in the sum of \$5,500 and the insurance shall be the amount of One Million dollars (1,000,000) per occurrence, and Two Million Dollars (\$5,000,000) aggregate.

j29-jy19

## **COURT NOTICES**

## SUPREME COURT

NOTICE

# QUEENS COUNTY IA PART 8 NOTICE OF PETITION INDEX NUMBER 10860/12

In the Matter of the Application of the CITY OF NEW YORK Relative to Acquiring Title in Fee Simple to All or Parts of

Beach 46th Street from Rockaway Beach Boulevard to Norton Avenue, Beach 47th Street from Rockaway Beach Boulevard to Beach Channel Drive, Beach 48th Street from Rockaway Beach Boulevard to Norton Avenue, Beach 49th Street from Rockaway Beach Boulevard to Beach Channel Drive, Norton Avenue from Beach 49th Street to Beach 45th Street, Rockaway Beach Boulevard from Beach 49th Street to Beach 46th Street

in the Borough of Queens, City and State of New York.

PLEASE TAKE NOTICE that the Corporation Counsel of the City of New York intends to make application to the Supreme Court of the State of New York, Queens County, IA Part 8, for certain relief.

The application will be made at the following time and place: At 88-11 Sutphin Blvd, Jamaica, New York, in the Borough of Queens, City and State of New York, on July 20, 2012, at 9:30 A.M., or as soon thereafter as counsel can be heard.

The application is for an order:

1) authorizing the City to file an acquisition map in the Office of the City Register;

- 2) directing that upon the filing of said map, title to the property sought to be acquired shall vest in the City:
- 3) providing that just compensation therefor be ascertained and determined by the Supreme Court without a jury; and
- 4) providing that notices of claim must be served and filed within one calendar year from the date of service of the Notice of Acquisition for this proceeding.

The City of New York, in this proceeding, intends to acquire title in fee simple absolute to certain real property where not heretofore acquired for the same purpose, for the widening and reconstruction of roadways, sidewalks and curbs, the installation of new storm sewers, and the upgrading of existing water mains, in the Borough of Queens City and State of New York.

The description of the real property to be acquired is as follows:

#### PART 1

Beginning at the corner formed by the intersection of the southwesterly line of Beach 49th Street (80 feet wide) with the southeasterly line of Beach Channel Drive (75 feet wide) as said streets are shown on Alteration Map No. 4929.

- 1. Running thence northeasterly along a line across the bed of Beach 49th Street and along the southeasterly line of Beach Channel Drive, for 80.00 feet to a point on the northeasterly line of Beach 49th Street;
- 2. Running thence southeasterly along the northeasterly line of Beach 49th Street and deflecting to the right 90 degrees 00 minutes 00 seconds from the lastmentioned course, for 687.02 feet to a point on the northwesterly line of Rockaway Beach Boulevard (75 feet wide):
- 3. Running thence northeasterly along the northwesterly line of Rockaway Beach Boulevard and deflecting to the left 92 degrees 05 minutes 56.1 seconds from the last-mentioned course, for 185.33 feet to a point on the southwesterly line of Beach 48th Street (50 feet wide);
- 4. Running thence northwesterly along the southwesterly line of Beach 48th Street and deflecting to the left 87 degrees 54 minutes 03.9 seconds from the lastmentioned course, for 680.23 feet to a point on the southeasterly line of Beach Channel Drive;
- 5. Running thence northeasterly along a line across the bed of Beach 48th Street and along the southeasterly line of Beach Channel Drive and deflecting to the right 90 degrees 00 minutes 00 seconds from the last-mentioned course, for 50.00 feet to a point on the northeasterly line of Beach 48th Street;
- 6. Running thence southeasterly along the northeasterly line of Beach 48th Street and deflecting to the right 90 degrees 00 minutes 00 seconds from the lastmentioned course, for 678.40 feet to a point on the northwesterly line of Rockaway Beach Boulevard;
- 7. Running thence northeasterly along the northwesterly line of Rockaway Beach Boulevard and deflecting to the left 92 degrees 05 minutes 56.1 seconds from the last-mentioned course, for 180.32 feet to a point on the southeasterly line of Beach 47th Street (50 feet wide);
- 8. Running thence northwesterly along the southeasterly line of Beach 47th Street and deflecting to the left 87 degrees 54 minutes 03.9 seconds from the lastmentioned course, for 671.80 feet to a point on the southeasterly line of Beach Channel Drive;
- 9. Running thence northeasterly along a line across the bed of Beach 47th Street and along the southeasterly line of Beach Channel Drive and deflecting to the right 90 degrees 00 minutes 00 seconds from the last-mentioned course, for 50.00 feet to a point on the northeasterly line of Beach 47th Street;
- 10. Running thence southeasterly along the northeasterly line of Beach 47th Street and deflecting to the right 90 degrees 00 minutes 00 seconds from the lastmentioned course, for 669.66 feet to a point on the northwesterly line of Rockaway Beach Boulevard;
- 11. Running thence northeasterly along the northwesterly line of Rockaway Beach Boulevard and deflecting to the left 92 degrees 31 minutes 48 seconds from the last-mentioned course, for 180.38 feet to a point on the southwesterly line of Beach 46th Street (50 feet wide);
- 12. Running thence northwesterly along the southwesterly line of Beach 46th Street and deflecting to the left 87 degrees 28 minutes 12 seconds from the lastmentioned course, for 661.69 feet to a point on the southeasterly line of Beach Channel Drive;
- 13. Running thence northeasterly along a line across the bed of Beach 46th Street and along the southeasterly line of Beach Channel Drive and deflecting to the right 90 degrees 00 minutes 00 seconds from the lastmentioned course, for 50.00 feet to a point on the northeasterly line of Beach 46th Street;
- 14. Running thence southeasterly along the northeasterly line of Beach 46th Street and across the bed of Rockaway Beach Boulevard and deflecting to the right 90 degrees 00 minutes 00 seconds from the last-mentioned course, for 735.86 feet to a point on the southeasterly line of Rockaway Beach Boulevard;
  - 15. Running thence southwesterly along the

southeasterly line of Rockaway Beach Boulevard, deflecting to the right 89 degrees 26 minutes 15 seconds from the last mentioned course, for 38.14 feet a point on the southeasterly line of Rockaway Beach Boulevard;

- 16. Running thence southwesterly along the southeasterly line of Rockaway Beach Boulevard, deflecting to the left 01 degrees 58 minutes 10 seconds from the last mentioned course, for 192.10 feet a point on the southeasterly line of Rockaway Beach Boulevard;
- 17. Running thence southwesterly along the southeasterly line of Rockaway Beach Boulevard, deflecting to the right 00 degrees 25 minutes 59 seconds from the last mentioned course, for 50.00 feet a point on the southeasterly line of Rockaway Beach Boulevard;
- 18. Running thence southwesterly along the southeasterly line of Rockaway Beach Boulevard, deflecting to the right 00 degrees 19 minutes 48 seconds from the last mentioned course, for 495.92 feet a point on the southeasterly line of Rockaway Beach Boulevard;
- 19. Running thence northwesterly along the southeast prolongation of the southwesterly line of Beach 49th Street, deflecting to the right 92 degrees 05 minutes 56.1 seconds from the last mentioned course, for 765.04 feet to the place and point of beginning.

#### PART 2

Beginning at the corner formed by the intersection of the northwesterly line Beach Channel Drive (75 feet wide) with the northeasterly line of Beach 48th Street (50 feet wide) as said streets are shown on Alteration Map No. 4929.

- 1. Running thence southwesterly along a line across the bed of Beach 48th Street and along the southwesterly line of Beach Channel Drive, for 50.00 feet to a point on the southwesterly line of Beach 48th Street;
- 2. Running thence northwesterly along the southwesterly line of Beach 48th Street and deflecting to the right 90 degrees 00 minutes 00 seconds from the lastmentioned course, for 427.30 feet to a point of curvature on the southeasterly line of Beach 48th Street;
- 3. Running thence southwesterly along a curve bearing to the left with a radius of 25.00 feet and a central angle of 126 degrees 52 minutes 57 seconds, an arc distance of 55.36 feet to a point of tangency on the southeasterly line of Norton Avenue(60 feet wide);
- 4. Running thence southwesterly along the southeasterly line of Norton Avenue for 181.52 feet to the corner formed by the intersection of the southeasterly line of Norton Avenue with the northeasterly line of Beach 49th Street (80 feet wide);
- 5. Running thence northwesterly along the northerly prolongation of the northeasterly line of Beach 49th Street across the beds of Norton Avenue and Elizabeth Avenue (60 feet wide) and deflecting to the right 126 degrees 52 minutes 57 seconds from the last-mentioned course, for 86.06 feet to a point on the northwesterly line of Elizabeth Avenue:
- 6. Running thence easterly along the northwesterly line of Elizabeth Avenue, deflecting to the right 89 degrees 05 minutes 43 seconds from the last mentioned course, for 14.42 feet to the corner formed by the intersection of the northwesterly line of Elizabeth Avenue with the northwesterly line of Norton Avenue;
- 7. Running thence northeasterly along the northwesterly line of Norton Avenue (width varies), deflecting to the left 37 degrees 47 minutes 14 seconds from the last mentioned course, for 962.41 feet to a point on the westerly line of Norton Avenue (50 feet wide);
- 8. Running thence northeasterly along the northwesterly line of Norton Avenue deflecting to the right 36 degrees 52 minutes 57 seconds from the last mentioned course, for 96.48 feet to a point on the southwesterly line of Beach 45th Street (50 feet wide);
- 9. Running thence southeasterly along the southwesterly line of Beach 45th Street and across the bed of Norton Avenue, and deflecting to the right 89 degrees 59 minutes 49 seconds from the last mentioned course, for 50.00 feet to a point on the southeasterly line of Norton Avenue;
- 10. Running thence southwesterly along the southeasterly line of Norton Avenue deflecting to the right 90 degrees 00 minutes 11 seconds from the last mentioned course, for 79.81 feet to a point on the southeasterly line of Norton Avenue;
- 11. Running thence southwesterly along the southeasterly line of Norton Avenue, deflecting to the left 36 degrees 52 minutes 57 seconds from the last mentioned course, for 131.64 feet a point on the northeasterly line of Beach 46th Street (50 feet wide);
- 12. Running thence southeasterly along the northeasterly line of Beach 46th Street and deflecting to the left 53 degrees 07 minutes 03 seconds from the lastmentioned course, for 872.79 feet to a point on the northwesterly line of Beach Channel Drive;
- 13. Running thence southwesterly along a line across the bed of Beach 46th Street and along the northwesterly line of Beach Channel Drive deflecting to the right 90 degrees 00 minutes 00 seconds from the last mentioned course, for 50.00 feet to a point on the southwesterly line of Beach 46th Street;
- 14. Running thence northwesterly along the southwesterly line of Beach 46th Street and deflecting to the

right 90 degrees 00 minutes 00 seconds from the lastmentioned course, for 772.76 feet to a point of curvature on the southwesterly line of Beach 46th Street;

- 15. Running thence southwesterly along a curve bearing to the left with a radius of 25.00 feet and a central angle of 126 degrees 52 minutes 57 seconds, an arc distance of 55.36 feet to a point of tangency on the southeasterly line of Norton Avenue(60 feet wide);
- 16. Running thence southwesterly along the southeasterly line of Norton Avenue for 463.07 feet to the corner formed by the intersection of the southeasterly line of Norton Avenue with the northeasterly line of Beach 48th
- 17. Running thence southeasterly along the northeasterly line of Beach 48th Street and deflecting to the left 53 degrees 07 minutes 03 seconds from the lastmentioned course, for 514.83 feet to the place and point of

The above described property shall be acquired subject to the encroachments, if any, of certain improvements standing or maintained partly upon the above described parcels and partly upon the lands and premises adjoining the same, as shown on the Damage and Acquisition Map for this proceeding, dated July 31, 2009, so long as such encroachments shall stand.

Surveys, maps or plans of the property to be acquired are on file in the office of the Corporation Counsel of the City of New York, 100 Church Street, New York, New York 10007.

PLEASE TAKE FURTHER NOTICE THAT, pursuant to EDPL §402(B)(4), any party seeking to oppose the acquisition must interpose a verified answer, which must contain specific denial of each material allegation of the petition controverted by the opponent, or any statement of new matter deemed by the opponent to be a defense to the proceeding. Pursuant to CPLR 403, said answer must be served upon the office of the Corporation Counsel at least seven (7) days before the date that the petition is noticed to be heard.

Dated: May 8, 2012, New York, New York MICHAEL A. CARDOZO Corporation Counsel of the City of New York 100 Church Street New York, New York 10007 Tel. (212) 788-0710

SEE MAPS ON BACK PAGES

j27-jy11

## PROPERTY DISPOSITION

#### CITYWIDE ADMINISTRATIVE **SERVICES**

OFFICE OF CITYWIDE PURCHASING

■ SALE BY SEALED BID

SALE OF: 5 LOTS OF MISCELLANEOUS SUPPLIES/ TONER CARTRIDGES, UNUSED.

**S.P.#:** 12026

**DUE:** July 19, 2012

Use the following address unless otherwise specified in notice, to secure, examine or submit bid/proposal documents, vendor pre-qualification and other forms; specifications/ blueprints; other information; and for opening and reading of bids at date and time specified above. DCAS, Office of Citywide Purchasing, 18th Floor Bid Room, Municipal Building, New York, NY 10007. For sales proposal contact Gladys Genoves-McCauley (718) 417-2156.

jy6-19

## MUNICIPAL SUPPLY SERVICES

■ SALE BY SEALED BID

ASSORTED CALIBER CARTRIDGE CASES. **DUE:** July 12, 2012

SALE OF: 1 LOT OF 28,800 LBS. OF ONCE FIRED

S.P.#: 12025

Use the following address unless otherwise specified in notice, to secure, examine or submit bid/proposal documents, vendor pre-qualification and other forms; specifications/ blueprints; other information; and for opening and reading of bids at date and time specified above. DCAS, Division of Municipal Supply Services, 18th Floor

Bid Room, Municipal Building, New York, NY 10007. For sales proposal contact Gladys Genoves-McCauley (718) 417-2156 for information.

j28-jy12

## **POLICE**

OWNERS ARE WANTED BY THE PROPERTY CLERK DIVISION OF THE NEW YORK CITY POLICE

The following listed property is in the custody, of the Property Clerk Division without claimants.

Recovered, lost, abandoned property, property obtained from prisoners, emotionally disturbed, intoxicated and deceased persons; and property

obtained from persons incapable of caring for themselves.

Motor vehicles, boats, bicycles, business machines, cameras, calculating machines, electrical and optical property, furniture, furs, handbags, hardware, jewelry, photographic equipment, radios, robes, sound systems, surgical and musical instruments, tools, wearing apparel, communications equipment, computers, and other miscellaneous articles.

Inquiries relating to such property should be made in the Borough concerned, at the following office of the Property Clerk.

## FOR MOTOR VEHICLES

(All Boroughs):

- College Auto Pound, 129-01 31 Avenue, College Point, NY 11354, (718) 445-0100
- Gowanus Auto Pound, 29th Street and 2nd Avenue, Brooklyn, NY 11212, (718) 832-3852
- Erie Basin Auto Pound, 700 Columbia Street, Brooklyn, NY 11231, (718) 246-2029

#### FOR ALL OTHER PROPERTY

- Manhattan 1 Police Plaza, New York, NY 10038, (212) 374-4925.
- Brooklyn 84th Precinct, 301 Gold Street, Brooklyn, NY 11201, (718) 875-6675.
- Bronx Property Clerk 215 East 161 Street, Bronx, NY 10451, (718) 590-2806.
- Queens Property Clerk 47-07 Pearson Place, Long Island City, NY 11101, (718) 433-2678.
- Staten Island Property Clerk 1 Edgewater Plaza, Staten Island, NY 10301, (718) 876-8484.

j1-d31

## **PROCUREMENT**

"Compete To Win" More Contracts! Thanks to a new City initiative - "Compete to Win" - the NYC Department of Small Business Services offers a new set of FREE services to help create more opportunities for minority and women-owned businesses to compete, connect and grow their business with the City. With NYC Construction Loan, Technical Assistance, NYC Construction Mentorship, Bond Readiness, and NYC Teaming services, the City will be able to help even more small businesses than before.

● Win More Contracts at nyc.gov/competetowin

"The City of New York is committed to achieving excellence in the design and construction of its capital program, and building on the tradition of innovation in architecture and engineering that has contributed to the City's prestige as a global destination. The contracting opportunities for construction/construction services and construction-related services that appear in the individual agency listings below reflect that commitment to excellence."

#### ADMINISTRATION FOR CHILDREN'S **SERVICES**

**■** SOLICITATIONS

Human/Client Services

NON-SECURE DETENTION GROUP HOMES Negotiated Acquisition – Judgment required in evaluating proposals - PIN# 06811N0004 – DUE 05-31-13 AT 2:00 P.M. – The Administration for Children's Services, Division of Youth and Family Justice is soliciting applications from organizations interested in operating non-secure detention group homes in New York City. This is an open-ended solicitation; applications will be accepted on a rolling basis until 2:00 P.M. on 5/31/13.

Use the following address unless otherwise specified in notice, to secure, examine or submit bid/proposal documents, vendor pre-qualification and other forms; specifications/ blueprints; other information; and for opening and reading of bids at date and time specified above.

Administration for Children's Services, 150 William Street,

9th Floor, New York, NY 10038. Patricia Chabla (212) 341-3505; Fax: (212) 341-3625; patricia.chabla@dfa.state.ny.us

j1-n14

#### CITYWIDE ADMINISTRATIVE **SERVICES**

MUNICIPAL SUPPLY SERVICES

■ SOLICITATIONS

Goods

AUTOMOBILE, ELECTRIC SEDAN - Competitive Sealed Bids - PIN# 8571200640 - DUE 08-08-12 AT 10:30 A.M. A copy of the bid can be downloaded from the City Record Online site at

http://a856-internet.nyc.gov/nycvendoronline/home.asp. Enrollment is free. Vendors may also request the bid by contacting Vendor Relations via email at dcasdmss $\bar{b}$ ids@dcas.nyc.gov, by telephone at (212) 669-8610 or by fax at (212) 669-7603.

Use the following address unless otherwise specified in notice, to secure, examine or submit bid/proposal documents, vendor pre-qualification and other forms; specifications/ blueprints; other information; and for opening and reading of bids at date and time specified above.

Department of Citywide Administrative Services, 1 Centre Street, 18th Floor, New York, NY 10007. Edward Andersen (212) 669-8509; eanderso@dcas.nyc.gov

#### AWARDS

Goods

IT EQUIPMENT - FISA - Intergovernmental Purchase -PIN# 8571200648 – AMT: \$159,000.00 – TO: Summit Sales and Marketing Inc., 15850 Crabbs Branch Way, Ste. 120, Rockville, MD 20855. GSA Contract #GS-35F-0892R.

Suppliers wishing to be considered for a contract with the General Services Administration of the Federal Government are advised to contact the Small Business Utilization Center, Jacob K. Javits Federal Building, 26 Federal Plaza, Room 18-130, NY, NY 10278 or by phone: 212-264-1234.

**☞** jy11

## DELL PC AGGREGATE PURCHASE - DYCD -

Intergovernmental Purchase - PIN# 8571200657 -AMT: \$165,000.00 - TO: Del Marketing LP, One Dell Way, RR8-07, Round Rock, TX 78682. OGS Contract #PT65340

● LEXMARK PRINTERS - DHS - Intergovernmental Purchase - PIN# 8571200638 - AMT: \$391,367.00 TO: Lexmark International Inc., 740 West New Circle Road, Lexington, KY 40550. OGS Contract #PT58730.

Suppliers wishing to be considered for a contract with the Office of General Services of New York State are advised to contact the Procurement Services Group, Corning Tower, Room 3711, Empire State Plaza, Albany, NY 12242 or by phone: 518-474-6717.

**☞** jy11

■ VENDOR LISTS

Goods

## **EQUIPMENT FOR DEPARTMENT OF SANITATION -**

In accordance with PPB Rules, Section 2.05(c)(3), an acceptable brands list will be established for the following equipment for the Department of Sanitation:

- A. Collection Truck Bodies
- B. Collection Truck Cab Chassis
- C. Major Component Parts (Engine, Transmission, etc.)

Applications for consideration of equipment products for inclusion on the acceptable brands list are available from: Mr. Edward Andersen, Procurement Analyst, Department of Citywide Administrative Services, Office of Citywide Procurement, 1 Centre Street, 18th Floor, New York, NY 10007. (212) 669-8509.

j5-d31

#### **COMPTROLLER**

AUDIT

■ VENDOR LISTS

 $Services\ (Other\ Than\ Human\ Services)$ 

PREQUALIFIED LIST-CPA FIRMS – The New York City Office of the Comptroller maintains a LIST OF PREQUALIFIED CPA FIRMS to provide auditing services and other services to City agencies. Agencies are required to solicit external CPA audit services from firms on this list.

In order to be considered for placement on the List, firms must:

- 1. Be registered with the New York State Education Department to practice in the State of New York, under the firm's current organizational status.
- 2. Have had a System peer review of the firm's auditing practice within the last 3 years, in accordance with AICPA Standards, and received an unmodified opinion.
- 3. Submit completed City Vendex Vendor and Principal Questionnaires to both the Comptroller's Office and Mayor's Office of Contract Services.

Applications to be considered for placement on the List may be downloaded from the New York City Office of the Comptroller's website at

http://www.comptroller.nyc.gov/bureaus/audit/cpaquestionaires.shtm (Application for the CPA List). You may also contact Mr. Dennis J. Hochbaum, Director Quality Assurance, at (212) 669-8887, or write to his attention at: The City of New York, Office of the Comptroller Bureau of Audit, One Centre Street, Room 1100 North, New York, NY 10007.

PPB Rule Section 3-10(e)(k)

Use the following address unless otherwise specified in notice, to secure, examine or submit bid/proposal documents, vendor pre-qualification and other forms; specifications/ blueprints; other information; and for opening and reading of bids at date and time specified above.

Comptroller's Office, 1 Centre Street, Room 1100N, New York, NY 10007. Dennis Hochbaum (212) 669-8887; dhochba@comptroller.nyc.gov

jy9-13

## **BUREAU OF INFORMATION SYSTEMS**

AWARDS

Services (Other Than Human Services)

WEB ENHANCEMENT PROJECT - Competitive Sealed Proposals – Judgment required in evaluating proposals – PIN# 01512BISWEB – AMT: \$328,800.00 – TO: Vanguard Direct Inc., 519 Eighth Avenue, New York, NY 10018. Post award for Web Enhancement Services.

**☞** jy11

## ASSET MANAGEMENT

AWARDS

 $Services\ (Other\ Than\ Human\ Services)$ 

 $\begin{tabular}{ll} \textbf{MANAGER OF MANAGERS SERVICES} - Request for \\ \end{tabular}$ Proposals – PIN# 01511814301EM – AMT: \$2,390,000.00 – TO: Attucks Asset Management LLC, 321 North Clark Street, Suite 850, Chicago, IL 60654.

• INVESTMENT MANAGEMENT SERVICES – Request for Proposals - PIN# 01510813305RS - AMT: \$3,303,000.00 -

TO: Security Capital Research Management Inc., 10 South Dearborn Street, Suite 1400, Chicago, IL 60603.

**☞** jy11

#### **FINANCE**

#### ■ SOLICITATIONS

Goods & Services

LICENSE AND MAINTAIN SERVICES FOR CLEARTRAN SOFTWARE – Sole Source – Available only from a single source - PIN# 83610N001CNVN001 – DUE 07-16-12 AT 3:00 P.M. - License and support for electronic payment processing and reporting software, proprietary to The Bank of NY Mellon.

Notice of Intent to Negotiate Sole Source Procurement per Section 3-05 of the Procurement Policy Board Rules.

Use the following address unless otherwise specified in notice, to secure, examine or submit bid/proposal documents, vendor pre-qualification and other forms; specifications/ blueprints; other information; and for opening and reading of bids at date and time specified above.

Department of Finance, 1 Centre Street, Room 1040,
New York, NY 10007. Robert Schaffer (212) 669-4477;

jy6-12

#### FIRE

#### SOLICITATIONS

schafferr@finance.nyc.gov

 $Services\ (Other\ Than\ Human\ Services)$ 

PROVISION OF CONSULTING, DATA MIGRATION, TRAINING, MAINTENANCE AND TECHNICAL SUPPORT SERVICES FOR THE PRISM LEARNING **MANAGEMENT SYSTEM** – Competitive Sealed Bids -PIN# 057130000033 - DUE 08-02-12 AT 4:00 P.M. E-PIN#: 05712B0008.

Use the following address unless otherwise specified in notice, to secure, examine or submit bid/proposal documents, vendor pre-qualification and other forms; specifications/ blueprints; other information; and for opening and reading of bids at date and time specified above.

Fire Department, 9 MetroTech Center, 5th Floor, Brooklyn, NY 11201. Kristina LeGrand (718) 999-1231; legrankm@fdny.nyc.gov

**☞** jy11

#### **HEALTH AND HOSPITALS** CORPORATION

The New York City Health and Hospitals Corporation is regularly soliciting bids for supplies and equipment at its Central Purchasing Offices, 346 Broadway, New York City, Room 516, for its Hospitals and Diagnostic and Treatment Centers. All interested parties are welcome to review the bids that are posted in Room 516 weekdays between 9:00 a.m. and 4:30 p.m. For information regarding bids and the bidding process, please call (212) 442-4018.

j1-d31

## **HEALTH AND MENTAL HYGIENE**

## AGENCY CHIEF CONTRACTING OFFICER

SOLICITATIONS

Human / Client Services

PROVISION OF RECOVERY CENTERS - Negotiated Acquisition - PIN# 12AZ032700R0X00 - DUE 07-23-12 AT 4:00 P.M. – The Bureau of Mental Health is seeking two appropriately qualified vendors to provide Recovery Center Services in New York City. Recovery Centers are self help and support centers run by individuals who have experience as recipients of Mental Health Services.

The Negotiated Acquisition will be available for pick up starting July 9th, 2012 at the address listed below, between the hours of 10:00 A.M. and 4:00 P.M. on weekdays only, any questions regarding this Negotiated Acquisition must be sent in writing to the officer below.

Use the following address unless otherwise specified in notice, to secure, examine or submit bid/proposal documents,  $\frac{1}{2}$ vendor pre-qualification and other forms; specifications/ blueprints; other information; and for opening and reading of bids at date and time specified above. Health and Mental Hygiene, 42-09 28th Street, 17th Flr., New York, NY 11101. Christophe Hunt (347) 396-6636; Fax: (347) 396-6760; recoveryNA@health.nyc.gov

jy9-13

## NEW YORK/NY III SUPPORTED HOUSING

CONGREGATE - Competitive Sealed Proposals - Judgment required in evaluating proposals

PIN# 81608PO076300R0X00-R – DUE 09-18-12 AT 4:00 P.M. – The Department is issuing a RFP to establish 3,000 units of citywide supportive housing in newly constructed or rehabilitated single-site buildings for various homeless populations pursuant to the New York III Supported Housing agreement. The subject RFP will be open-ended and proposals will be accepted on an on-going basis. The RFP is available on-line at

http://www.nyc.gov/html/doh/html/acco/acco-rfp-nynycongregate-20070117-form.shtml. A pre-proposal conference was held on March 6, 2007 at 2:00 P.M. at 125 Worth Street, 2nd Floor Auditorium, New York, N.Y. Any questions regarding this RFP must be sent in writing in advance to Contracting Officer at the above address or e-mailed to the above address. All proposals must be hand delivered at the Agency Chief Contracting Officer, Gotham Center, CN#30A, 42-09 28th Street, 17th Floor, Queens, NY 11101-4132, no later than September 18, 2012.

As a minimum qualification requirement for (1) the serious and persistent mentally ill populations, the proposer must be

incorporated as a not-for-profit organization, and (2) for the young adult populations, the proposer must document site control and identify the source of the capital funding and being used to construct or renovate the building.

Use the following address unless otherwise specified in notice, to secure, examine or submit bid/proposal documents, vendor pre-qualification and other forms; specifications/blueprints; other information; and for opening and reading of

bids at date and time specified above.

Health and Mental Hygiene, ACCO, Gotham Center, CN#30A, 42-09 28th Street, 17th Floor, Queens, NY 11101-4132.

Huguette Beauport (347) 396-6633; hbeaupor@health.nyc.gov

#### **HUMAN RESOURCES ADMINISTRATION**

#### AGENCY CHIEF CONTRACTING OFFICER

AWARDS

Human/Client Services

HOMEMAKING SERVICES TO PEOPLE WITH **HIV/AIDS** – Negotiated Acquisition – Judgment required in evaluating proposals - PIN# 06913H081305 – AMT: \$2,558,632.00 – TO: Richmond Home Needs Services, Inc., 3155 Amboy Road, Staten Island, NY 10306. Term: 7/1/2012 - 6/30/2013. E-PIN: 06908X0038CNVN002.

**☞** jy11

#### INFORMATION TECHNOLOGY AND **TELECOMMUNICATIONS**

EXECUTIVE DIVISION

■ SOLICITATIONS

 $Services\ (Other\ Than\ Human\ Services)$ 

MAINTENANCE AND MODIFICATION SERVICES FOR ECTP STAGE 1 – Negotiated Acquisition – PIN# 8580500008CNVN001 – DUE 07-16-12 AT 3:00 P.M. DolTT intends to enter into negotiations with Hewlett-Packard Company to provide support and maintenance services in support of the Emergency Communications Transformation Program (ECTP) Stage 1.

Any firm which believes it can provide the required services in the future is invited to express interest via email to acco@doitt.nyc.gov by July 16, 2012, 3:00 P.M.

The services cannot be timely procured through competitive sealed bidding or competitive sealed proposals. DoITT is utilizing the Negotiated Acquisition Extension procurement source method to provide the services in order to continue to provide uninterrupted service.

Use the following address unless otherwise specified in notice, to secure, examine or submit bid/proposal documents, vendor pre-qualification and other forms; specifications/

blueprints; other information; and for opening and reading of bids at date and time specified above.

Department of Information Technology and Telecommunications, 255 Greenwich Street, 9th Floor, New York, NY 10007. Anne Cody (212) 788-6276; Fax: (212) 788-6489; acody@doitt.nyc.gov

jy9-13

## PARKS AND RECREATION

## CONTRACT ADMINISTRATION

**■** SOLICITATIONS

 $Construction \, / \, Construction \, \, Services$ 

PLANTING OF NEW AND REPLACEMENT STREET TREES IN CB 9-12 – Competitive Sealed Bids – PIN# 8462012X000C04 – DUE 08-02-12 AT 10:30 A.M. In Community Boards 9-12, The Bronx, known as Contract #XG-412M PLaNYC. E-PIN: 84612B0109.

Bid documents are available for a fee of \$25.00 in the Blueprint Room, Room #64, Olmsted Center, from 8:00 A.M. of 3:00 P.M. The fee is payable by company check or money order to the City of NY, Parks and Recreation. A separate check/money order is required for each project. The Company name, address and telephone number as well as the project contract number must appear on the check/money order. Bidders should ensure that the correct company name, address, telephone and fax numbers are submitted by your company/messenger service when picking up bid documents.

Use the following address unless otherwise specified in notice, to secure, examine or submit bid/proposal documents, vendor pre-qualification and other forms; specifications/ lueprints; other information; and for opening and reading of bids at date and time specified above.

Parks and Recreation, Olmsted Center, Room 64, Flushing Meadows Corona Park, Flushing, NY 11368. Juan Alban (718) 760-6771, Juan.Alban@parks.nyc.gov

**☞** jy11

## **AWARDS**

Construction / Construction Services

RECONSTRUCTION OF THE PATHS AND DRIVE WAY ADJACENT TO THE OVERLOOK – Competitive Sealed Bids – PIN# 8462011Q015C02 – AMT: \$528,071.00 – TO: Dgangi Contracting and J. Pizzirusso Landscaping J.V. 7104 Avenue W, Brooklyn, NY 11234. Located at the intersection of Park Drive and Park Lane in Forest Park, known as Contract #Q015-210M.

CONSTRUCTION OF SPORTS COURTS AND A

**SKATE PARK** – Competitive Sealed Bids – PIN# 8462012Q128C01 – AMT: \$1,142,843.00 – TO: MSM Empire Construction Corp., 128 Roselle St., Mineola, NY 11501. In London Planetree Park, Queens,

N 1 1301. In London 1 lanettee 1 arx, queens, known as Contract #Q128-111M.

■ RECONSTRUCTION OF A DOG RUN BASKETBALL AND VOLLEYBALL COURTS AT GEORGE F.

TORSNEY (LOU LODATI) PLAYGROUND — Competitive Sealed Bids – PIN# 8462012Q340C01 – AMT: \$824,764.00 – TO: MSM Empire Construction Corp., 128 Roselle St., Mineola, NY 11501. Located at Skillman

Avenue and 43rd St., Queens, known as Contract #Q340-111M.

• RECONSTRUCTION AND STABILIZATION OF RETAINING WALLS AND SEA WALLS, CITYWIDE - Competitive Sealed Bids – PIN# 8462012C000C01 –

AMT: \$5,367,231.10 - TO: Trocom Construction Corp.,

AMT: \$5,367,231.10 – TO: Trocom Construction Corp., 46-27 54th Road, Maspeth, NY 11378.

Known as Contract #CNYG-1511M.

INSTALLATION OF A FIRE ALARM CENTRAL STATION AT CENTRAL COMMUNICATIONS –
Competitive Sealed Bids – PIN# 8462011C000C01 –
AMT: \$949,000.00 – TO: Champion Alarm Systems, Ltd., 25 Garfield Avenue, Bayshore, NY 11706.
Located in Building "C" Sara D. Roosevelt Park, known as Contract #CNYG-2709M.

RECONSTRUCTION OF THE SYNTHETIC TURF SOCCER FIELDS 2, 3, AND 5 IN FLUSHING MEADOWS-CORONA PARK – Competitive Sealed Bids – PIN# 8462011Q099C02 – AMT: \$1,542,486.98 – TO: CP Perma Paving and Construction, Inc., 81 Industrial Loop, Staten Island, NY 10309. Queens, known as Contract #Q099-111M.

**☞** jy11

#### SPECIAL MATERIALS

#### **HOUSING PRESERVATION & DEVELOPMENT**

NOTICE

# REQUEST FOR COMMENT REGARDING AN APPLICATION FOR A CERTIFICATION OF NO HARASSMENT

Notice Date: July 11, 2012

To: Occupants, Former Occupants, and Other **Interested Parties** 

I	Property: <u>Address</u> <u>A</u>	pplication #	<u> Inquiry Period</u>
I	219 West 24th Street, Manhattan	64/12	June 4, 2009 to Present
I	221 West 24th Street, Manhattan	65/12	June 4, 2009 to Present
I	223 West 24th Street, Manhattan	66/12	June 4, 2009 to Present
I	3 East 27th Street, Manhattan	73/12	June 13, 2009 to Present
I	156 West 120th Street, Manhattan	74/12	June 14, 2009 to Present
I	560 West 162nd Street, Manhattan	75/12	June 15, 2009 to Present
I	721 St. Nicholas Avenue, Manhattan	n 76/12	June 18, 2009 to Present
I	158 West 58th Street, Manhattan	78/12	June 20, 2009 to Present
I	400 West 57th Street, Manhattan	79/12	June 22, 2009 to Present
I	a/k/a 404 West 57th Street		
I			
I	109 Lefferts Place, Brooklyn	68/12	June 4, 2009 to Present
I	110 South Elliott Place, Brooklyn	70/12	June 6, 2009 to Present
I	272 Dean Street, Brooklyn	72/12	June 11, 2009 to Present
I	492 Madison Street, Brooklyn	80/12	June 22, 2009 to Present
I	138 Prospect Place, Brooklyn	82/12	June 27, 2009 to Present
I	437 Greene Avenue, Brooklyn	83/12	June 30, 2009 to Present
١			
١	231 Beach 121st Street, Queens	69/12	June 4, 2009 to Present
١	90-34 171st Street, Queens	77/12	June 18, 2009 to Present

## Authority: SRO, Administrative Code §27-2093

Before the Department of Buildings can issue a permit for the alteration or demolition of a single room occupancy multiple dwelling, the owner must obtain a "Certification of No Harassment" from the Department of Housing Preservation and Development ("HPD") stating that there has not been harassment of the building's lawful occupants during a specified time period. Harassment is conduct by an owner that is intended to cause, or does cause, residents to leave or otherwise surrender any of their legal occupancy rights. It can include, but is not limited to, failure to provide essential services (such as heat, water, gas, or electricity), illegally locking out building residents, starting frivolous lawsuits, and using threats or physical force.

The owner of the building identified above has applied for a Certification of No Harassment. If you have any comments or evidence of harassment at this building, please notify HPD at CONH Unit, 100 Gold Street, 3rd Floor, New York, NY 10038 by letter postmarked not later than 30 days from the date of this notice or by an in-person statement made within the same period. To schedule an appointment for an the same period. To schedule an appointment for an in-person statement, please call (212) 863-5277, 212) 863-8211 or (212) 863-8298.

**j**y11-18

## REQUEST FOR COMMENT REGARDING AN APPLICATION FOR A CERTIFICATION OF NO HARASSMENT

Notice Date: July 11, 2012

To: Occupants, Former Occupants, and Other Interested Parties

Property: Address Application # Inquiry Period

312 West 58th Street, Manhattan 81/12 June 22, 1997 to Present

## Authority: Special Clinton District, Zoning Resolution $\S 96\text{-}110$

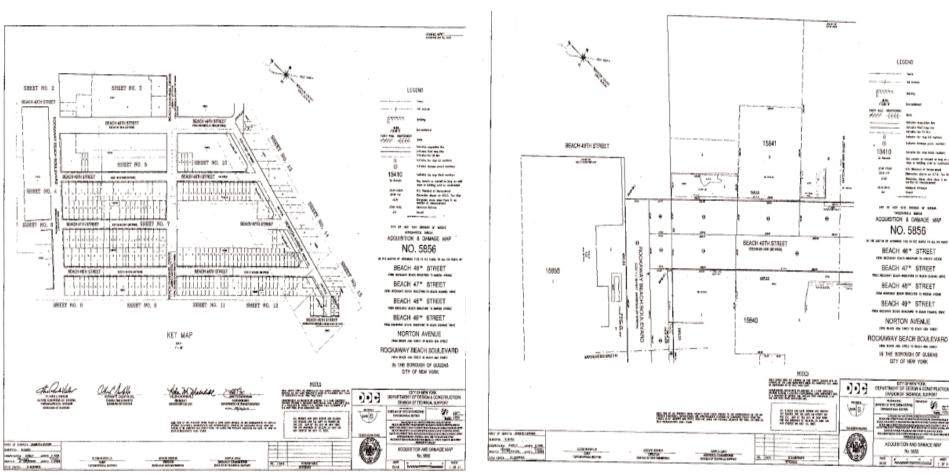
Before the Department of Buildings can issue a permit for the alteration or demolition of a multiple dwelling in certain areas designated in the Zoning Resolution, the owner must obtain a "Certification of No Harassment" from the Department of Housing Preservation and Development ("HPD") stating that there has not been harassment of the building's lawful occupants during a specified time period. Harassment is conduct by an owner that is intended to cause, or does cause, residents to leave or otherwise surrender any of their legal occupancy rights. It can include, but is not limited to, failure to provide essential services (such as heat, water, gas, or electricity), illegally locking out building residents, starting frivolous lawsuits, and using threats or physical force.

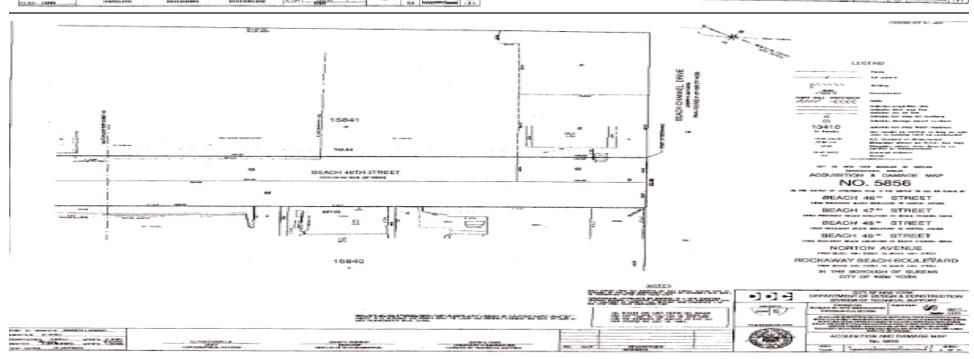
The owner of the building identified above has applied for a Certification of No Harassment. If you have any comments or evidence of harassment at this building, please notify HPD at CONH Unit, 100 Gold Street, 3rd Floor, New York, NY 10038 by letter postmarked not later than 30 days from the date of this notice or by an in-person statement made within the same period. To schedule an appointment for an in-person statement, please call (212) 863-5277, (212) 863-8211 or (212) 863-8298.


**☞** jy11-18

							JOSEPH	CHINNU	10209	\$10.7500	APPOINTED	YES	05/21/12
							JUNG	CONNIE	10209	\$10.3600	APPOINTED	YES	05/15/12
CHANGES	KAVANAGH	CORINNE F	10209	\$10.7500	APPOINTED	YES	05/29/12						
							KELLY	KATHLEEN A	10209	\$10.7500	APPOINTED	YES	05/30/12
			LIMOUSINE COMM				KIM	JANET S	10209	\$9.4100	APPOINTED	YES	06/08/12
	LANZO	KERRY E	10209	\$10.7500	APPOINTED	YES	05/30/12						
	LAURADIN	VANESA	10209	\$10.3600	APPOINTED	YES	05/21/12						
		TITLE					LEE	MICHELLE	10209	\$9.4100	APPOINTED	YES	05/20/12
NAME		NUM	SALARY	ACTION	PROV	EFF DATE	LEE		10209	\$9.0000	APPOINTED	YES	05/01/12
AHSAN		35116	\$39205.0000	RESIGNED	NO	06/08/12	LIN		10209	\$9.4100	APPOINTED	YES	05/15/12
BAPTISTE	AYOKA	56057	\$17.6900	INCREASE	YES	06/03/12	LIU	-	10209	\$10.3600	APPOINTED	YES	05/15/12
BAPTISTE	AYOKA	10250	\$13.6100	APPOINTED	NO	06/03/12	MACAPAGAL		10209	\$10.3600	APPOINTED	YES	06/01/12
CHOWDHURY		10250	\$24859.0000	RESIGNED	NO	06/10/12	MONTOYA		10209	\$9.0000	APPOINTED	YES	06/04/12
GIBSON	UMILTA	10251	\$31998.0000	RETIRED	NO	06/12/12	NERI	TERESA G	10209	\$10.7500	APPOINTED	YES	05/30/12
MARKS		35116	\$34695.0000	RESIGNED	NO	06/10/12	NOCIOLO		10209	\$10.7500	APPOINTED	YES	05/30/12
MARRERO	RUDOLF	10124	\$66890.0000	RETIRED	YES	06/15/12	OKAFOR		10209	\$10.3600	APPOINTED	YES	06/01/12
MARRERO	RUDOLF	35143	\$62662.0000	RETIRED	NO	06/15/12	PARK		10209	\$10.3600	APPOINTED	YES	05/20/12
NG	THOMAS	35143	\$46119.0000	DEMOTED	NO	06/10/12	PATEL		10209	\$10.3600	APPOINTED	YES	05/20/12
OBERMAN	IGOR	95005	\$82500.0000	APPOINTED	YES	06/10/12	PERROTTO		10209	\$10.7500	APPOINTED	YES	05/30/12
PONCE		56057	\$37169.0000	APPOINTED	YES	06/03/12	PERSIN		10209	\$8.5000	APPOINTED	YES	06/01/12
SHADY		12627	\$73944.0000	RESIGNED	YES	06/15/12	PIZZINGRILLI		10209	\$10.7500	APPOINTED	YES	05/30/12
VENTURA	PATRICIA	56056	\$27421.0000	APPOINTED	YES	06/13/12	RAMLOCHAN		10209	\$10.7500	APPOINTED	YES	05/30/12
							ROBERTSON		10209	\$10.5000	APPOINTED	YES	06/08/12
PUBLIC SERVICE CORPS							RUSSELL		10209	\$10.3600	APPOINTED	YES	05/20/12
			IOD ENDING 06/22	2/12			RYAN		10209	\$10.7500	APPOINTED	YES	05/30/12
		TITLE					SARMADI		10209	\$10.7500	APPOINTED	YES	05/29/12
NAME		_NUM_	SALARY	ACTION	PROV	EFF DATE	SAYEEM	ABDULLAH A		\$9.4100	APPOINTED	YES	05/21/12
ADMANS		10209	\$10.7500	APPOINTED	YES	05/30/12	SCHALLERT		10209	\$10.3600	APPOINTED	YES	06/01/12
ALHASHIDI		10209	\$8.5000	APPOINTED	YES	08/06/11	SCOTT		10209	\$8.5000	APPOINTED	YES	06/11/12
AYSHA	SHAMSI	10209	\$10.3600	APPOINTED	YES	05/20/12	SITU		10209	\$10.3600	APPOINTED	YES	05/15/12
BAKHOUM BECK		10209 10209	\$9.4100	APPOINTED	YES YES	05/15/12	SPREHN		10209	\$10.3600	APPOINTED	YES	05/15/12
BELL		10209	\$10.7500 \$10.3600	APPOINTED APPOINTED	YES	05/30/12 05/15/12	STURNIOLO		10209	\$10.7500	APPOINTED	YES	05/30/12
BESSELYANOV	EAMARI M VALERYAN	10209	\$10.3600	APPOINTED	YES	05/15/12	SULIMA		10209	\$10.3600	APPOINTED	YES	05/15/12
BO	CHRISTOP	10209	\$10.3600	APPOINTED	YES	06/01/12	SUMMERS SYLLA		10209 10209	\$10.7500 \$8.5000	APPOINTED APPOINTED	YES YES	05/30/12 06/11/12
CABASSO		10209	\$10.7500	APPOINTED	YES	05/30/12	TRULLINGER		10209	\$10.3600	APPOINTED	YES	05/20/12
CAI	ANGELA	10209	\$10.7500	APPOINTED	YES	05/15/12	TUCKER		10209	\$10.3600	APPOINTED	YES	05/20/12
CAMEROTA		10209	\$10.3600	APPOINTED	YES	05/20/12	VALLE	JOSE A	10209	\$10.3600	APPOINTED	YES	06/01/12
CHAN	FRANKIE	10209	\$10.3600	APPOINTED	YES	05/20/12	VELEZ DE VILLA		10209	\$9.4100	APPOINTED	YES	05/15/12
CHAN		10209	\$9.4100	APPOINTED	YES	05/20/12	VERSOZA		10209	\$10.7500	APPOINTED	YES	06/04/12
CHEN	-	10209	\$9.4100	APPOINTED	YES	05/20/12	WONG		10209	\$10.7500	APPOINTED	YES	05/29/12
CHERIAN	MEGHA	10209	\$9.4100	APPOINTED	YES	05/20/12	WU YANG		10209 10209	\$10.3600 \$10.7500	APPOINTED APPOINTED	YES YES	05/20/12 05/30/12
CHOW	CHRISTOP	10209	\$10.3600	APPOINTED	YES	05/21/12	YOUSSEF	CHRISTIN M		\$10.7500	APPOINTED	YES	05/15/12
CHUN		10209	\$9.4100	APPOINTED	YES	05/15/12	ZHENG		10209	\$9.4100	APPOINTED	YES	05/15/12
COPELAND		10209	\$9.4100	APPOINTED	YES	05/15/12	ZINONOS		10209	\$10.7500	APPOINTED	YES	05/30/12
FENG	JENNY	10209	\$9.4100	APPOINTED	YES	05/20/12	ZINONOD	DIKON Z	10205	Q10.7500	AFFOINIED	1110	03/30/12
GREENBAUM		10209	\$10.3600	APPOINTED	YES	06/01/12		שת	ውጥ ሰፑ ነ	OUTH & COMM DEV	CDVC		
GUERRA	·		FOR PERIOD ENDING 06/22/12										
HAHN	EUBIN	10209	\$9.4100	APPOINTED	YES	05/20/12			TITLE	CIOD ENDING 00/22	./ 12		
HARDIAL		10209	\$11.0000	RESIGNED	YES	06/01/12	NAME		NUM	SALARY	ACTION	PROV	EFF DATE
HICKMAN		10209	\$9.4100	APPOINTED	YES	05/20/12	MANFREDI	MICHAEL T	10124	\$45578.0000	APPOINTED	NO NO	06/10/12
HUANG	KENT	10209	\$10.3600	APPOINTED	YES	05/15/12	WONG		40562	\$58365.0000	RESIGNED	YES	05/15/12
HUNG	KEVIN	10209	\$9.4100	APPOINTED	YES	05/20/12			-0302	<b>430303.0000</b>	KEDI GRED	110	05/15/12
JEFFREY	SHENIQUA T		\$10.3600	APPOINTED	YES	05/15/12							<b>☞</b> jy11

## COURT NOTICE MAPS FOR BEACH 46/ROCKAWAYS



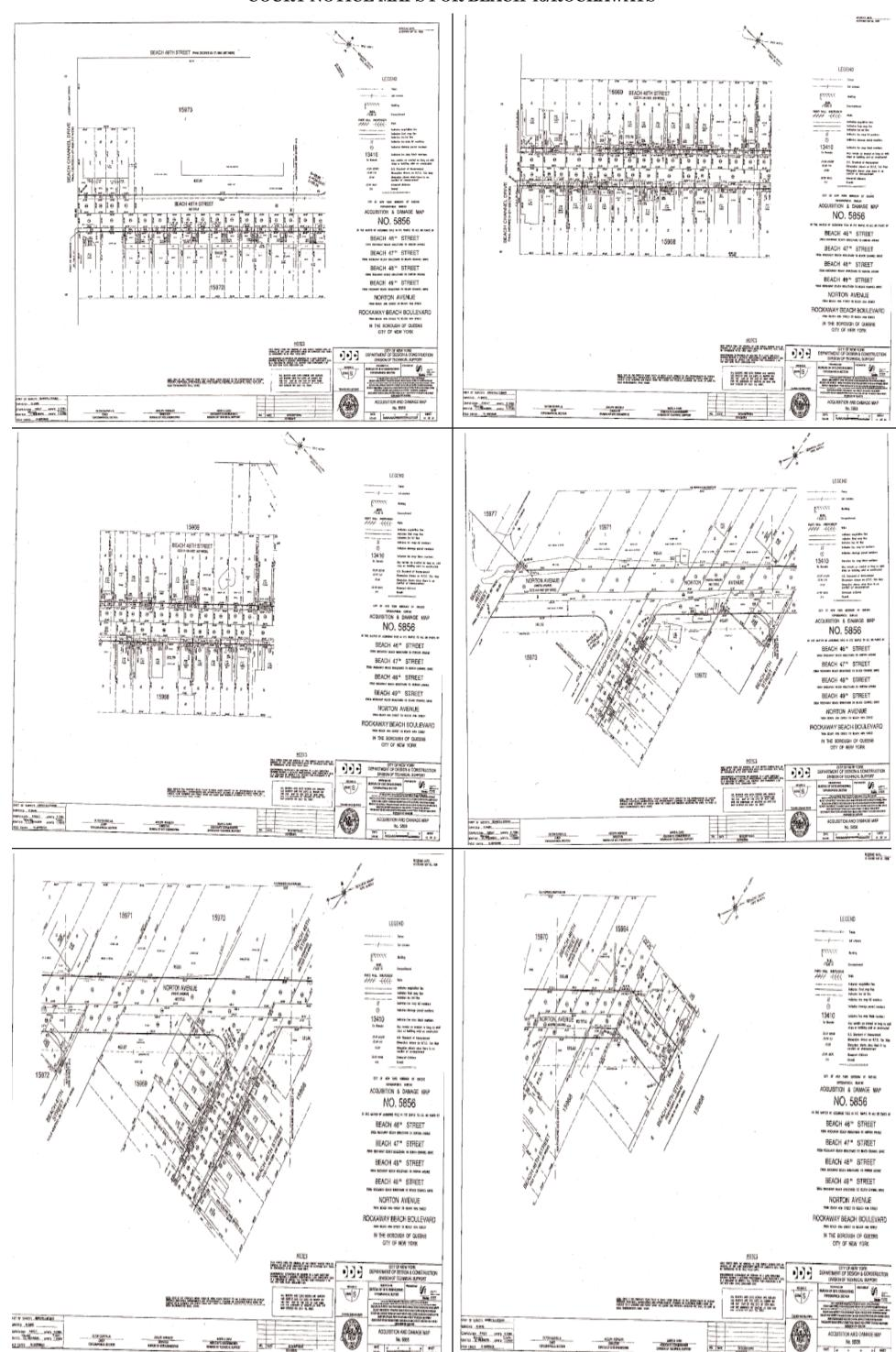




TOWNSON, MICH.

No. 6555

### COURT NOTICE MAPS FOR BEACH 46/ROCKAWAYS



## COURT NOTICE MAPS FOR BEACH 46/ROCKAWAYS

