


La

THE CITY RECORI

Official Journal of The City of New York

THE CITY RECORD

PRICE \$4.00



VOLUME CXXXVIV NUMBER 117

MONDAY, JUNE 18, 2012

	PROPERTY DISPOSITION
TABLE OF CONTENTS	Citywide Administrative Services 1560
PUBLIC HEARINGS & MEETINGS	Police
Board Meeting	PROCUREMENT
Brooklyn Borough President	Administration for Children's Services .1561
Manhattan Borough President1553	
City Council	Aging
City Planning Commission1557	Chief Medical Examiner
Community Boards1558	Citywide Administrative Services 1561
Environmental Control Board	Municipal Supply Services1561
Independent Budget Office1558	Vendor Lists
Landmarks Preservation Commission1558	Design and Construction
Transportation	Contracts

Economic Development Corporation1561
<i>Contracts</i>
Education
Contracts and Purchasing
Environmental Protection
Wastewater Treatment
Health and Hospitals Corporation 1561
Health and Mental Hygiene
Agency Chief Contracting Officer1562
Housing Authority
General Services
Parks and Recreation
Contract Administration
Transportation

THE CITY RECORD

Editorial Office

MICHAEL R. BLOOMBERG, Mayor

EDNA WELLS HANDY, Commissioner, Department of Citywide Administrative Services. **ELI BLACHMAN,** Editor of The City Record.

Published Monday through Friday, except legal holidays by the Department of Citywide Administrative Services of the City of New York under Authority of Section 1066 of the New York City Charter.

Subscription-\$500 a year; daily, \$4.00 a copy (\$5.00 by mail) POSTMASTER: Send address changes to THE CITY RECORD, 1 Centre Street, 17th Floor, New York, N.Y. 10007 - 1602

1 Centre Street, 17th Floor New York N.Y. 10007-1602 Telephone (212) 669-8252

Subscription Changes/Information 1 Centre Street, 17th Floor New York N.Y. 10007-1602 Telephone (212) 669-8252

The City of New York Home Page provides Internet access via the world wide web to THE DAILY CITY RECORD http://www.nyc.gov/cityrecord

Periodicals Postage Paid at New York, N.Y.

PUBLIC HEARINGS AND MEETINGS

See Also: Procurement; Agency Rules

BOARD MEETINGS

■ NOTICE OF MEETINGS

City Planning Commission

Meets in Spector Hall, 22 Reade Street, New York, New York 10007, twice monthly on Wednesday, at 10:00 A.M., unless otherwise ordered by the Commission.

City Council

Meets by Charter twice a month in Councilman's Chamber, City Hall, Manhattan, New York 10007, at 1:30 P.M.

Contract Awards Public Hearing

Meets in Spector Hall, 22 Reade Street, Main Floor, Manhattan, weekly, on Thursday, commencing 10:00 A.M., and other days, times and location as warranted.

Civilian Complaint Review Board

Generally meets at 10:00 A.M. on the second Wednesday of each month at 40 Rector Street, 2nd Floor, New York, NY 10006. Visit http://www.nyc.gov/html/ccrb/html/meeting.html for additional information and scheduling changes

Design Commission

Meets at 253 Broadway, 5th Floor, New York, New York 10007. For meeting schedule, please visit nyc.gov/designcommission or call (212) 788-3071.

Department of Education

Meets in the Hall of the Board for a monthly business meeting on the Third Wednesday, of each month at 6:00 P.M. The Annual Meeting is held on the first Tuesday of July at 10:00

Board of Elections

32 Broadway, 7th Floor, New York, NY 10004, on Tuesday, at 1:30 P.M. and at the call of the Commissioner.

Environmental Control Board

Meets at 40 Rector Street, OATH Lecture Room, 14th Floor, New York, NY 10006 at 9:15 A.M., once a month at the call of the Chairman.

Board of Health

Meets in Room 330, 125 Worth Street, Manhattan, New York 10013, at 10:00 A.M., at the call of the Chairman.

Health Insurance Board

Meets in Room 530, Municipal Building, Manhattan, New York 10007, at call of the Chairman.

Board of Higher Education

Meets at 535 East 80th Street, Manhattan, New York 10021, at 5:30 P.M., on fourth Monday in January, February, March, April, June, September, October, November and December. Annual meeting held on fourth Monday in May.

Citywide Administrative Services

Division Of Citywide Personnel Services will hold hearings as needed in Room 2203, 2 Washington Street, New York, N.Y.

Commission on Human Rights

Meets on 10th floor in the Commission's Central Office, 40 Rector Street, New York, New York 10006, on the fourth Wednesday of each month, at 8:00 A.M.

In Rem Foreclosure Release Board

Meets in Spector Hall, 22 Reade Street, Main Floor, Manhattan, Monthly on Tuesdays, commencing 10:00 A.M., and other days, times and location as warranted. Franchise And Concession Review Committee Meets in Spector Hall, 22 Reade Street, Main Floor, Manhattan, Monthly on Wednesdays, commencing 2:30 P.M., and other day

BROOKLYN BOROUGH PRESIDENT

■ PUBLIC HEARINGS

UNIFORM LAND USE REVIEW PROCEDURE

NOTICE IS HEREBY GIVEN that, pursuant to Sections 82 Borough President will hold a public hearing on the following matters in the Borough President's Conference Room, Brooklyn Borough Hall, 209 Joralemon Street, Brooklyn, New York 11201, commencing at 5:30 P.M. on Monday, June 18, 2012. and 197-C of the New York City Charter, the Brooklyn

CALENDAR ITEM 1 GRAVESEND BRANCH LIBRARY PROPERTY ACQUISITION COMMUNITY DISTRICT 15 120271 PQK

In the matter of an application submitted by the Brooklyn Public Library and the Department of Citywide Administrative Services pursuant to Section 197-c of the New York City Charter for acquisition of property located at 303 Avenue X for continued use as a branch library.

CALENDAR ITEM 2 BEDFORD-STUYVESANT NORTH REZONING ZONING MAP/TEXT AMENDMENT COMMUNITY DISTRICT 3 120294 ZMK - 120295 ZRK - 120296 ZRY

In the matter of applications submitted by the Department of City Planning pursuant to Sections 197-c and 201 of the New York City Charter for an amendment of the Zoning Map and Zoning Text for an approximate 140 block area in the northern half of the Bedford-Stuyvesant neighborhood. The zoning proposal aims to preserve neighborhood scale and character by replacing non-contextual zoning with contextual zoning districts with height limits; allow for modest residential growth with affordable housing incentives along major commercial corridors such as Broadway, Myrtle and Bedford Avenues; reinforce commercial character by establishing regulations that promote pedestrian friendly ground floor use and design; and, tailor the depth of commercial overlays in the area to better reflect commercial activity while preventing possible intrusion of commercial activity onto residential side streets.

Note: To request a sign language interpreter, or to request TTD services, call Mr. Kevin Parris at (718) 802-3856 at least five business days before the day of the hearing.

j12-18

MANHATTAN BOROUGH PRESIDENT

■ PUBLIC HEARINGS

A public hearing on the proposed changes to the Waterfront Revitalization Program.

NOTICE IS HEREBY GIVEN THAT Manhattan Borough President Scott M. Stringer will hold a meeting of the

Manhattan Borough Board on: Thursday, June 21, 2012 8:30 A.M., 163 West 125th Street, 8th Floor, New York, New York 10027.

j15-21

CITY COUNCIL

■ PUBLIC HEARINGS

NOTICE IS HEREBY GIVEN THAT the Council has scheduled the following public hearings on the matters indicated below:

The Subcommittee on Zoning and Franchises will hold a public hearing on the following matters in the Council Committee Room, 250 Broadway, 16th Floor, New York City, New York 10007, commencing at 9:30 A.M. on Tuesday, June 19, 2012:

UPPER WEST SIDE NEIGHBORHOOD RETAIL STREETS

MANHATTAN CB - 07

N 120144 ZRM

Application submitted by the New York City Department of City Planning pursuant to Section 201 of the New York City Charter, for an amendment of the Zoning Resolution of the City of New York, concerning Article XIII, Chapter 2 (Special Enhanced Commercial District), along Broadway, Amsterdam and Columbus avenues.

Matter in <u>underline</u> is new, to be added; Matter in strikeout is old, to be deleted; Matter within # # is defined in Section 12-10; * * indicate where unchanged text appears in the Zoning Resolution

Article I: General Provisions

Title, Establishment of Controls and Interpretation of Regulations

Establishment of Districts

Districts established

Special Purpose Districts

Establishment of the Special 125th Street District

Establishment of the Special Enhanced Commercial District

In order to carry out the special purposes of this Resolution as set forth in Article XIII, Chapter 2, the #Special Enhanced

Commercial District# is hereby established.

Establishment of the Special Fourth Avenue Enhanced Commercial District

In order to carry out the special purposes of this Resolution as set forth in Article XIII, Chapter 2, the #Special Fourth Avenue Enhanced Commercial District# is hereby established.

Chapter 2 - Construction of Language and Definitions

Definitions

Special Enhanced Commercial District

The "Special Enhanced Commercial District" is a Special Purpose District designated by the letters "EC" in which special regulations set forth in Article XIII, Chapter 2, apply.

* * *

* * *

Special Fourth Avenue Enhanced Commercial District

The "Special Fourth Avenue Enhanced Commercial District" is a Special Purpose District designated by the letters "EC" in which special regulations set forth in Article XIII, Chapter 2 apply.

Chapter 4 - Sidewalk Cafe Regulations

Cafes are Permitted

Special Zoning Districts Where Certain Sidewalk

#Enclosed# or #unenclosed sidewalk cafes# shall be permitted, as indicated, in the following special zoning districts, where allowed by the underlying zoning. #Small sidewalk cafes#, however, may be located on #streets# or portions of #streets# within special zoning districts pursuant to the provisions of Section 14-43 (Locations Where Only Small Sidewalk Cafes Are Permitted).

Manhattan	#Enclosed Sidewalk Cafe#	#Unenclosed Sidewalk Cafe#
125th Street District	Yes	Yes
Battery Park City District	Yes	Yes
Clinton District	Yes	Yes
Enhanced Commercial District 2 (Columbus and Amsterdam Aven	ues) Yes	Yes
Enhanced Commercial District 3 (Broadway)	Yes	Yes
Limited Commercial District	No	No*
Lincoln Square District	No	Yes
Little Italy District	No	Yes
Lower Manhattan District	No	Yes**
Manhattanville Mixed Use Distri	ct No***	Yes
Transit Land Use District	Yes	Yes
Tribeca Mixed Use District	Yes	Yes
United Nations Development Dis	trict No	Yes

[#]Unenclosed sidewalk cafes# are allowed on Greenwich Avenue #Unenclosed sidewalk cafes# are not allowed on State,

[#]Enclosed sidewalk cafes# are allowed in Subdistrict B

Brooklyn	#Enclosed Sidewalk Cafe#	#Unenclosed Sidewalk Cafe#
Fourth Avenue Enhanced Commercial District	₩e	Yes
Bay Ridge District	Yes	Yes
Coney Island District	No	Yes
Coney Island Mixed Use District	Yes	Yes
Downtown Brooklyn District	Yes	Yes
Enhanced Commercial District 1 (Fourth Avenue)	<u>No</u>	Yes
Mixed Use District-8 (Greenpoint-Williamsburg)	Yes	Yes
Ocean Parkway District*	Yes	Yes
Sheepshead Bay District	No	Yes

[#]Sidewalk cafes# are not allowed on Ocean Parkway

Article XIII: Special Purpose Districts

Chapter 2 Special Fourth Avenue Enhanced Commercial District

132-00 **GENERAL PURPOSES**

The #Special Fourth Avenue-Enhanced Commercial District#, in the Berough of Brooklyn, established in this Chapter of the Resolution is designed to promote and protect public health, safety and general welfare. These general goals include, among others, the promotion and maintenance of a lively and engaging pedestrian experience along commercial avenues and the following specific purposes:

- in #Special Enhanced Commercial District# 1, to (a) enhance the character vitality of emerging commercial districts the area by ensuring that a majority of the ground floor space within buildings is occupied by <u>commercial</u> establishments <u>that</u> enliven the pedestrian experience along the street that promote a lively and engaging pedestrian experience along Fourth Avenue;
- (b) in #Special Enhanced Commercial District# 2, to enhance the vitality of well-established commercial districts by ensuring that ground floor frontages continue to reflect the multi-store character that defines such commercial blocks;

to limit the number of curb cuts along Fourth Avenue in order to minimize conflicts between vehicles and pedestrians; and

- in #Special Enhanced Commercial District# 3, to (c) enhance the vitality of well-established commercial districts by limiting the ground floor presence of inactive #street wall# frontages; and
- (d) to promote the most desirable use of land in the area and thus preserve, protect and enhance the value of land and buildings and thereby protect City tax revenues.

132 01 **Definitions**

Ground floor level

For the purposes of this Chapter, "ground floor level" shall mean a #building's# lowest #story# located within 30 feet of the Fourth Avenue #street wall# of the #building#.

GENERAL PROVISIONS

The provisions of this Chapter shall apply to all #buildings# with Fourth Avenue-#street# frontage along a #designated commercial street#.

The regulations of all other Chapters of this Resolution are applicable, except as superseded, supplemented or modified by the provisions of this Chapter. In the event of a conflict between the provisions of this Chapter and other regulations of this Resolution, the provisions of this Chapter shall control.

Special Enhanced Commercial Districts Specified

The #Special Enhanced Commercial District# is mapped in the following areas:

#Special Enhanced Commercial District# 1: (11/29/11) (a)

> The #Special Enhanced Commercial District# 1 is established on the following #designated commercial streets# as indicated on the #zoning maps#:

- Fourth Avenue, in the Borough of Brooklyn, generally between 24th Street and Atlantic Avenue.
- <u>(b)</u> #Special Enhanced Commercial District# 2: (date of

The #Special Enhanced Commercial District# 2 is established on the following #designated commercial streets# as indicated on the #zoning maps#:

- <u>(1)</u> Amsterdam Avenue, in the Borough of Manhattan, generally between West 73rd Street and West 110th Street; and
- <u>(2)</u> Columbus Avenue, in the Borough of Manhattan, generally between West 72nd Street and West 87th Street.
- #Special Enhanced Commercial District# 3: (date of <u>(c)</u>

The #Special Enhanced Commercial District# 3 is established on the following #designated commercial streets# as indicated on the #zoning maps#:

Broadway, in the Borough of Manhattan, generally between West 72nd Street and West 110th Street.

<u>132-12</u> **Definitions**

Ground floor level

For the purposes of this Chapter, "ground floor level" shall mean a #building's# lowest #story# located within 30 feet of the #building's street wall# along a #designated commercial street#.

Designated commercial street

For the purposes of this Chapter, "designated commercial street" shall be the portions of those #streets# specified in Section 132-11 (Special Enhanced Commercial Districts Specified).

Applicability of Special Use, Transparency and Parking Regulations

The special #use#, transparency and parking regulations of this Chapter shall apply to #buildings# in #Special Enhanced Commercial Districts# as designated in the following Table, except as otherwise provided in Sections 132-21, 132-31, and <u>132-41.</u>

	Parking Regulations		Curb Cuts (132-43)	×		
	Parking		Location of Parking Spaces (132-42)	×		
SPECIAL REGULATIONS FOR ENHANCED COMMERCIAL DISTRICTS	Transparency Regulations		Ground Floor Transparency (132-32)	×	×	×
NCED COMME		Width	#Residential# lobbics (132-24(c))	×	×	х
NS FOR ENHAR	3	Maximum #Street Wall# Width	Other non- #residential# establishments (132-24(b))		X	
REGULATIO	#Use# Regulations	Maxir	Banks and loan offices (132-24(a))		×	×
SPECIAL	'		Minimum Number of Establishments (132-23)		×	
			Minimum Percentage of #Commercial Uses# (132-22)	×		
			#Special Enhanced Commercial District#	EC-1 (Fourth Avenue, Brooklyn)	EC-2 (Columbus and Amsterdam Avenues, Manhattan)	EC 3 (Broadway, Manhattan)

132-20 SPECIAL USE REGULATIONS

The special #use# regulations of this Section shall apply to the Fourth Avenue #street walls# of #developments# and to #buildings enlarged# on the #ground floor level#, where such ound floor level# fronts upon Fourth Avenue. uildings# fronting along multiple #streets#, the required

ecrtain #uses#, as set forth in this Section, shall apply only to the portion of the #building's ground floor level# fronting

The following shall be exempt from the #use# provision this Section:

- #buildings# located in #Commercial Districts# o #zoning let# with a width of less than 20 feet, as measured along the Fourth Avenue #street line#. provided such #zoning lot# existed on (date of
- any #community facility building# used exclusively for either a #school#, as listed in Use Group 3, or a use of worship, as listed in Use Group 4

The special #use# regulations of this Section, inclusive, shall apply to #buildings# in the #Special Enhanced Commercial Districts# designated in Section 132-13 (Applicability of Special Use, Transparency and Parking Regulations), except as otherwise provided in Section 132-21 (Applicability of Use

In all #Special Enhanced Commercial Districts#:

- the finished floor of the #ground floor level# for #developments# or #ground floor level enlargements#, shall be located not higher than two feet above nor lower than two feet below the asbuilt level of the adjacent sidewalk along a #deciment of the adjacent sidewalk along a (a) #designated commercial street#; and
- where regulations apply to existing #buildings# in #Special Enhanced Commercial Districts# 2 and 3, constructed prior to (date of adoption), the finished floor of the #ground floor level# shall be located not higher than five feet above nor lower than five feet below the as-built level of the adjacent sidewalk along a #designated commercial street# (b) along a #designated commercial street#.

Applicability of Use Regulations Special Ground Floor Level Use Requirements in Commercial Districts

In #Commorcial Districts#, the following #use# provisions shall apply to the #ground floor level# of a #building#. In addition to these provisions, permitted #uses# shall with the provisions of Sections 132 30 (SPECIAL) PANSPARENCY RECULATIONS), and 132 40 (SPECIAL PARKING REGULATIONS)

Mandatory commercial uses for a portion of the #ground floor level#

Mandatory #commercial use# regulations shall apply to an area of a #building's ground floor le defined by an aggregate width equal to at least 50 percent of a #building's# Fourth Avenue #street wall# and a dopth equal to at least 20 feet, as measured from the Fourth Avenue #street wa Such an area on the #ground floor level# shall be occupied by #commercial uses# listed in Use Group 5, 6A, 6C excluding banks and lean offices, 7B, 8A, 8B, and 9A.

Remaining portion of #ground floor level#-

The remaining portion of the #ground floor level# shall be occupied by any non #residential use# permitted by the underlying district regulations, except that:

- #residential# lobbies, and an associated vertical circulation core shall be permitted in such remaining area, provided that the #street wall# width of such lobbics shall not exceed 25 feet, as measured along the Fourth Avenue #street line#. In addition, the 30 feet depth requirement for #commorcial uses# pursuant to paragraph (a) of this Section may be encroached upon where necessary to accommodate a vertical circulation core associated with such #residential# lobby; and
- off street parking spaces and entrances to such spaces shall comply with the provisions of Section 132 40 (SPECIAL PARKING REGULATIONS).

ion of #ground floor level#

The finished floor of the #ground floor level# shall be located not higher than two feet above nor lower than two feet below the as built level of the adjacent Fourth Avenue public sidewalk.

In #Special Enhanced Commercial Districts# the applicable special #use# provisions set forth in Section 132-13 (Applicability of Special Use, Transparency and Parking Regulations) shall apply as follows:

(a) **Enhanced Commercial District 1**

> In the #Commercial Districts# located within the #Special Enhanced Commercial District# 1, the applicable special #use# provisions indicated in the Table in Section 132-13 shall apply to #developments# and to #buildings enlarged# on the #ground floor level#, where such #ground floor level# fronts upon a #designated commercial street#, except that such provisions shall not apply to #zoning lots# with a width of less than 20 feet, as measured along the #street line# of the #designated commercial street#, provided such #zoning lot# existed on November 29, 2011.

(b) Enhanced Commercial Districts 2 and 3

> In #Special Enhanced Commercial Districts# 2 and 3, the applicable special #use# provisions indicated in the Table in Section 132-13 shall apply to all #buildings# with frontage along a #designated commercial street#, except that such provisions shall not apply to:

the portion of a #ground floor level# of a #building# containing a #commercial use# continuously existing since (date of adoption), where the average depth of such #commercial use# is less than 30 feet, as measured from the #street wall# of the #building# fronting upon the

Whitehall or Chambers Streets or Broadway

#designated commercial street#;

<u>(2)</u>

(3)

any establishment which has been lawfully issued a building permit on or before (date of adoption) authorizing "other construction", as set forth in paragraph (c)(3) of Section 11-31 (General Provisions), that would create a #street wall# width exceeding the maximum #street wall# width set forth in Section 132-24, provided that such "other construction" is completed by (six months after date of adoption). However, where such establishment is located within a <u>landmark #building# or within an</u> Historic District designated by the Landmarks Preservation Commission, and a completed application has been filed at the Landmarks Preservation Commission on or before the (date of adoption), such "other construction" shall be completed within six months after a Certificate of Appropriateness or other permit approving the #building# design was obtained from the Landmarks Preservation Commission.

In the event that such "other construction" has been commenced but not completed before the applicable date set forth in this paragraph (b)(2), the building permit shall automatically lapse and the right to continue construction shall terminate. An application to renew the building permit may be made to the Board of Standards and Appeals not more than 30 days after the lapse of such building permit. The Board may renew the building permit pursuant to the provisions set forth in paragraph (b) of Section 11-332 (Extension of period to complete construction); and

in Enhanced Commercial District 2, the portion of a #ground floor level# of a #building# containing a food store, as listed in Use Group 6A, where at least 6,000 square feet of #floor area#, or #cellar# space utilized for retailing, is utilized for the sale of a general line of food and non-food grocery products, such as dairy, canned and frozen foods, fresh fruits and vegetables, fresh and prepared meats, fish and poultry, intended for home preparation, consumption and utilization. Such retail space utilized for the sale of a general line of food and non food grocery products shall be distributed as follows:

- (i) at least 3,000 square feet or 50 percent of such retail space, whichever is greater, shall be utilized for the sale of a general line of food products intended for home preparation, consumption and utilization; and
- (ii) at least 2,000 square feet or 30 percent of such retail space, whichever is greater, shall be utilized for the sale of perishable goods that shall include dairy, fresh produce, frozen foods and fresh meats, of which at least 500 square feet of such retail space shall be designated for the sale of fresh produce.

In addition, in #Special Enhanced Commercial Districts# 1, 2 and 3 the applicable special #use# provisions indicated in the Table in Section 132-13 shall not apply to any #community facility building# used exclusively for either a #school#, as listed in Use Group 3, or a house of worship, as listed in Use Group 4.

132-211 Non-Conforming Uses

In #Special Enhanced Commercial Districts# 2 and 3, the regulations of Article V, Chapter 2 shall be modified as follows.

For the purposes of this Chapter, #non-conforming uses# shall include #ground floor level uses# exceeding the applicable maximum #street wall# widths set forth in Section 132-24 (Maximum Street Wall Width).

Any #ground floor level use# with a #non-conforming street wall# width may be continued or changed to another #use# permitted by the applicable district regulations, provided that such change of #use# does not create a new #non-conformance# or increase the degree of #non-conformance# with regard to the permitted #street wall# width of such proposed #use#. The discontinuance provisions of Section 52-60 shall not apply to such change of #use# within establishments with #non-conforming street wall# widths.

132-22

Minimum Percentage of Commercial Uses Special Ground Floor Level Use Requirements in Residence Districts

In #Residence Districts#, all #uses# permitted by the underlying district regulations are permitted on the #ground floor level#, provided such #uses# comply with the provisions of Sections 132-30 (SPECIAL TRANSPARENCY REGULATIONS), where applicable, and 132-40 (SPECIAL PARKING REGULATIONS).

In the applicable #Special Enhanced Commercial Districts# indicated in the Table in Section 132-13 (Applicability of Special Use, Transparency and Parking Regulations), the following provisions shall apply to the #ground floor level

street walls# of #buildings# fronting along a #designated commercial street#. For #buildings# fronting along multiple #streets#, the required percentage of #ground floor level street wall# allocated to certain #uses#, as set forth in this Section, shall apply only to the portion of the #building's ground floor level# fronting upon a #designated commercial street#.

(a) Mandatory #commercial uses# for a portion of the #ground floor level#

Mandatory #commercial use# regulations shall apply to an area of a #building's ground floor level# defined by an aggregate width equal to at least 50 percent of a #building's street wall# along a #designated commercial street# and a depth equal to at least 30 feet, as measured from the #street wall# along the #designated commercial street#. Such an area on the #ground floor level# shall be occupied by #commercial uses# listed in Use Groups 5, 6A, 6C excluding banks and loan offices, 7B, 8A, 8B, or 9A.

(b) Remaining portion of #ground floor level#

The remaining portion of the #ground floor level# shall be occupied by any non-#residential use# permitted by the underlying district regulations, except that:

- (1) #residential# lobbies, and an associated vertical circulation core, shall be permitted in such remaining area, provided that such lobbies comply with the applicable maximum width provisions of paragraph (c) of Section 132-24 (Maximum Street Wall Width). In addition, the 30 foot depth requirement for #commercial uses# pursuant to paragraph (a) of this Section may be encroached upon where necessary to accommodate a vertical circulation core associated with such #residential# lobby; and
- (2) off-street parking spaces and entrances to such spaces, where permitted, shall comply with the provisions of Section 132-40 (SPECIAL PARKING REGULATIONS).

132-23 Minimum Number of Establishments

In the applicable #Special Enhanced Commercial Districts# indicated in the Table in Section 132-13 (Applicability of Special Use, Transparency and Parking Regulations), the following provisions shall apply to the #ground floor level# of all #buildings# with #street# frontage along a #designated commercial street#.

For #zoning lots# with a #lot width# of 50 feet or more, as measured along the #street line# of the #designated commercial street#, a minimum of two non-#residential# establishments shall be required for every 50 feet of #street# frontage. In addition, each such #ground floor level# establishment shall have an average depth equal to at least 30 feet, as measured from the #street wall# along the #designated commercial street#. However, such depth requirement may be reduced where necessary in order to accommodate a vertical circulation core associated with a #residential# lobby.

132-24 Maximum Street Wall Width

In the applicable #Special Enhanced Commercial Districts# indicated in the Table in Section 132-13 (Applicability of Special Use, Transparency and Parking Regulations), the following provisions shall apply to the #ground floor level# of all #buildings# with #street# frontage along a #designated commercial street#.

(a) Banks and loan offices

In the applicable #Special Enhanced Commercial Districts#, within 30 feet of a #building's street wall# along a #designated street#, the maximum #street wall# width of a bank or loan office, as listed in Use Group 6C, on a #ground floor level# shall not exceed 25 feet.

 $\underline{(b)} \qquad \underline{Other\ non\text{-\#residential\# establishments}}$

In the applicable #Special Enhanced Commercial Districts#, the maximum #street wall# width of any non-#residential ground floor level# establishment, other than a bank or loan office, shall not exceed 40 feet, as measured along the #street line# of a #designated commercial street#.

(c) #Residential# lobbies

In the applicable #Special Enhanced Commercial Districts#, the maximum #street wall# width of any #ground floor level residential# lobby shall not exceed 25 feet, as measured along the #street line# of a #designated commercial street#.

132-30 SPECIAL TRANSPARENCY REGULATIONS

The special transparency regulations of this Section shall apply to the Fourth Avenue #street walls# of #developments# and to portions of #buildings enlarged# on the #ground floor level#, where such #ground floor level# fronts upon Fourth Avenue. For #buildings# fronting along multiple #streets#, the required percentage of #ground floor level street wall#

allocated to transparent materials, as set forth in this Section, shall apply only to the portion of the #building's ground floor level# fronting upon Fourth Avenue.

The following shall be exempt from the transparency

- (a) #buildings# in #Residence Districts# where the
 #ground floor level# of such #buildings# contains
 #dwelling units# or #rooming units#; and
- (b) #buildings# located in #Commercial Districts# on a
 #zoning lot# with a width of less than 20 feet, as
 measured along the Fourth Avenue #street line#,
 provided such #zoning lot# existed on (date of
 adoption): and
- (c) any #community facility building# used exclusively for either a #school# or a house of worship.

The special transparency regulations of this Section, inclusive, shall apply to #buildings# in the #Special Enhanced Commercial Districts# indicated in the Table in Section 132-13 (Applicability of Special Use, Transparency and Parking Regulations), except as otherwise provided in Section 132-31 (Applicability of Transparency Regulations).

132-31 Applicability of Transparency Regulations Special Ground Floor Level Transparency Requirements

The #ground floor level street wall# shall be glazed with transparent materials which may include show windo transom windows or glazed portions of doors, provided such transparent materials have a minimum width of two feet. Such transparency shall occupy at least 50 percent of the surface area of each such #ground floor level street wall# between a height of two feet, and 12 feet, or the height of the ground floor ceiling, whichever is higher as measured from the adjoining sidewalk. The lowest point of any transparency that is provided to satisfy the requirements of this Section shall not be higher than two feet, six inches above the #eurb level#, with the exception of transom windows, or portions of windows separated by mullions or other structural dividers. In addition, the maximum width of a portion of the #ground floor level street wall# without transparency shall not exceed ten feet.

However, where an entrance to an off street parking facility is permitted on Fourth Avenue in accordance with the provisions of Section 132-42 (Special Curb Cut Requirements), the transparency requirements of this Section shall not apply to the portion of the #ground floor level street wall# occupied by such entrance.

In #Special Enhanced Commercial Districts#, the special transparency provisions indicated in the Table in Section 132-13 shall apply to #developments# and to #buildings enlarged# on the #ground floor level#, where such #ground floor level# fronts upon a #designated commercial street#, except that such provisions shall not apply:

- to #zoning lots# in #Commercial Districts# with a width of less than 20 feet, as measured along the #street line# of a #designated commercial street#, provided such #zoning lots# existed on:
 - (1) November 29, 2011 for #Special Enhanced Commercial District# 1; and
 - (2) (date of adoption) for #Special Enhanced Commercial Districts# 2 and 3;
- (b) to any #community facility building# used
 exclusively for either a #school#, as listed in Use
 Group 3, or a house of worship, as listed in Use
 Group 4: and
- (c) in #Special Enhanced Commercial District# 1, to #buildings# in #Residence Districts# where the #ground floor level# contains #dwelling units# or #rooming units#.

132-32 Ground Floor Level Transparency Requirements

In the applicable #Special Enhanced Commercial Districts#, as indicated in the Table in Section 132-13 (Applicability of Special Use, Transparency and Parking Regulations), the special transparency regulations of this Section shall apply to the #ground floor level street walls# of #buildings# fronting along a #designated commercial street#. For #buildings# fronting along multiple #streets#, the required percentage of #ground floor level street wall# allocated to transparent materials, as set forth in this Section, shall apply only to the portion of the #building's ground floor level# fronting upon a #designated commercial street#.

The #ground floor level street wall# shall be glazed with transparent materials which may include #show windows#, transom windows or glazed portions of doors. Such transparent materials may be provided anywhere on such #ground floor level street wall#, except that:

- (a) transparent materials shall occupy at least 50 percent of the surface area of such #ground floor level street wall# between a height of two feet and 12 feet, or the height of the ground floor ceiling, whichever is higher, as measured from the adjoining sidewalk. Transparent materials provided to satisfy such 50 percent requirement shall:
 - (1) not begin higher than 2 feet, 6 inches above the level of the adjoining sidewalk, with the exception of transom windows, or portions of windows separated by mullions or other structural dividers; and

- (2) have a minimum width of two feet; and
- (b) the maximum width of a portion of the #ground floor level street wall# without transparency shall not exceed ten feet.

However, where an entrance to an off-street parking facility is permitted on a #designated commercial street# in accordance with the provisions of Section 132-43 (Curb Cut Requirements), the transparency requirements of this Section shall not apply to the portion of the #ground floor level street wall# occupied by such entrance.

132-40 SPECIAL PARKING REGULATIONS

The provisions of this Section shall apply to all #buildings# with Fourth Avenue #street# frontage.

The special parking regulations of this Section, inclusive, shall apply to all #buildings# in the #Special Enhanced Commercial Districts# indicated in the Table in Section 132-13 (Applicability of Special Use, Transparency and Parking Regulations).

132-41

Applicability of Parking Regulations Special Location of Parking Spaces Requirements

All off street parking spaces shall be located within a #completely enclosed building#. Enclosed, off street parking spaces shall be permitted on the ground floor of a #building# only where they are located beyond 30 feet of such #building's# Fourth Avenue #street wall#. Entrances to such spaces along Fourth Avenue shall be permitted only where a curb cut is allowed in accordance with the provisions of Section 132 42 (Special Curb Cut Requirements).

In #Special Enhanced Commercial Districts#, the applicable special parking provisions indicated in the Table in Section 132-13 (Applicability of Special Use, Transparency and Parking Regulations) shall apply to all #buildings# with frontage along a #designated commercial street#.

132-42 Location of Parking Spaces Special Curb Cut Requirements

For #zoning lots# with frontage along Fourth Avenue and another #street#, eurb cuts accessing off street parking spaces shall not be permitted along Fourth Avenue.

Curb cuts accessing off street parking spaces shall be permitted on Fourth Avenue only where such curb cut is located on a #zoning lot# that:

- (a) is an #interior lot# fronting along Fourth Avenue;
- (b) existed on (date of adoption);
- (e) has a width of at least 60 feet, as measured along the Fourth Avenue #street line#; and

$(d) \hspace{1cm} \text{has a \#lot area\# of at least 5,700 square feet.}$

In the applicable #Special Enhanced Commercial Districts#, as indicated in the Table in Section 132-13 (Applicability of Special Use, Transparency and Parking Regulations), the following provisions shall apply to the ground floor of all #buildings# with #street# frontage along a #designated commercial street#.

All off-street parking spaces shall be located within a #completely enclosed building#.

Enclosed, off-street parking spaces shall be permitted on the ground floor of a #building# only where they are located beyond 30 feet of such #building's street wall# along a #designated commercial street#. Entrances to such spaces along a #designated commercial street# shall be permitted only where a curb cut is allowed in accordance with the provisions of Section 132-43 (Curb Cut Requirements).

132-43 Curb Cut Requirements

In the applicable #Special Enhanced Commercial Districts#, as indicated in the Table in Section 132-13 (Applicability of Special Use, Transparency and Parking Regulations), the following provisions shall apply to the ground floor of all #buildings# with #street# frontage along a #designated commercial street#.

For #zoning lots# with frontage along a #designated commercial street# and another #street#, curb cuts accessing off-street parking spaces shall not be permitted along a #designated commercial street#.

Curb cuts accessing off-street parking spaces shall be permitted on a #designated commercial street# -only where such curb cut is located on a #zoning lot# that:

- (a) is an #interior lot# fronting along a #designated commercial street#;
- (b) existed on November 29, 2011 in #Special Enhanced Commercial District# 1;
- (c) has a width of at least 60 feet, as measured along the #street line# of the #designated commercial street#: and
- (d) has a #lot area# of at least 5,700 square feet.

132-50 CERTIFICATIONS AND AUTHORIZATIONS

$\frac{132\text{-}51}{\text{Certification to Allow a Limited Increase in Street}} \\ \text{Wall Width}$

In #Special Enhanced Commercial District# 2, an establishment may #extend#, thereby exceeding the maximum #street wall# width for non-#residential#

- establishments set forth in paragraph (b) of Section 132-24 (Maximum Street Wall Width), and may reduce the number of establishments required pursuant to 132-23 (Minimum Number of Establishments) upon certification by the Chairperson of the City Planning Commission to the Department of Buildings that:
- (a) the proposed establishment does not exceed a maximum #street wall# width of 60 feet;
- (b) the applicant has submitted an affidavit attesting to and including information that:
 - (1) at the time of application for #extension#, the #use# has existed within such #building# for a period of one year; and
 - (2) such existing establishment cannot #extend# without increasing the #street wall# width for such establishment because of:
 - (1) physical restrictions created by the #building# design, including, but not limited to the location of existing structural walls and vertical circulation cores;
 - (2) the presence of other #uses#
 with ongoing or expected
 occupancy within such
 #building#; or
 - (3) regulatory limitations; and
- (c) the applicant has demonstrated that at the time of application not more than one non-#residential# establishment has a #street wall# width exceeding 40 feet on either the same #block# frontage containing the applicant's establishment, or on the #block# frontage directly across the #street# from the #block# containing such establishment, or on the #blocks# fronting on the #commercial street# immediately adjacent to the north and south of the #block# containing such applicant's establishment.

In order to demonstrate such conditions, the applicant shall:

- (1) submit photographs or dimensioned elevation drawings to verify compliance with the conditions specified in this paragraph (c); and
- (2) verify that at the time of application no other approved applications exist for certifications or authorizations under Section 132-50 (CERTFICATIONS AND AUTHORIZATIONS) in the geographic boundaries set forth in this paragraph (c).

A copy of an application for certification pursuant to this Section shall be sent by the Department of City Planning to the affected Community Board, which may review such proposal and submit comments to the Chairperson of the City Planning Commission. If the Community Board elects to comment on such application, it must be done within 30 days of receipt of such application. The Chairperson will not act on such application until the Community Board's comments have been received, or the 30 day comment period has expired, whichever is earlier.

A certification granted pursuant to this Section shall automatically lapse if substantial construction in accordance with the plans for which such certification was granted, has not been completed within one year from the effective date of such certification.

132-52 Authorization to Modify Maximum Street Wall Widths of Establishments

In #Special Enhanced Commercial Districts# 2 and 3, the City Planning Commission may authorize a modification of the maximum #street wall# width of non-#residential# establishments, as set forth in paragraphs (a) and (b) of Section 132-24 (Maximum Street Wall Width), provided the Commission finds that:

- (a) such additional frontage space is required for the operation of such proposed #use#, and such #use# cannot be reasonably configured within the permitted #street wall# width; or
- (b) a high ground floor vacancy rate exists within a reasonable distance of the proposed #use#, and such high vacancy rate is a consequence of adverse market conditions.

The land use application for an authorization pursuant to this Section shall be sent to the applicable Community Board. If the Community Board elects to comment on such application, it must be done within 30 days of receipt of such application. The Chairperson will not act on such application until the Community Board's comments have been received, or the 30 day comment period has expired, whichever is earlier.

UPPER WEST SIDE NEIGHBORHOOD RETAIL STREETS

MANHATTAN CB - 07 C 120145 ZMM

Application submitted by the Department of City Planning pursuant to Sections 197-c and 201 of the New York City Charter for an amendment of the Zoning Map, Sections Nos. 5d & 8c:

- establishing within an existing R10A District a C1-5 District bounded by West 77th Street, a line 100 feet easterly of Columbus Avenue, a line midway between West 76th Street and West 77th Street, and Columbus Avenue;
- 2. establishing a Special Enhanced Commercial District- 2 (EC-2) bounded by:

- a. Cathedral Parkway, Amsterdam Avenue, West 109th Street, a line 100 feet easterly of Amsterdam Avenue, West 105th Street, Amsterdam Avenue, West 103rd Street, and a line 100 feet westerly of Amsterdam Avenue:
- b. West 102nd Street, Amsterdam Avenue, West 101st Street, and a line 100 feet westerly of Amsterdam Avenue;
- c. West 100th Street, Amsterdam Avenue,
 West 87th Street, a line 100 feet easterly
 of Amsterdam Avenue, West 73rd Street,
 Amsterdam Avenue, West 75th Street,
 and a line 100 feet westerly of Amsterdam
 Avenue; and
- d. West 87th Street, a line 100 feet easterly of Columbus Avenue, West 81st Street, Columbus Avenue, West 77th Street, a line 100 feet easterly of Columbus Avenue, West 72nd Street, Columbus Avenue, a line midway between West 72nd Street and West 73rd Street, and a line 100 feet westerly of Columbus Avenue; and
- 3. establishing a Special Enhanced Commercial District- 3 (EC-3) bounded by Cathedral Parkway, a line 100 feet easterly of Broadway, West 78th Street, a line 100 feet westerly of Amsterdam Avenue, West 75th Street, Amsterdam Avenue, West 74th Street, Broadway, West 72nd Street, a line 100 feet westerly of Broadway, West 105th Street, West End Avenue, West 107th Street, and a line 100 feet westerly of Broadway.

as shown in a diagram (for illustrative purposes only) dated January $3,\,2012.$

WOODHAVEN-RICHMOND HILL REZONING

QUEENS CB - 09 C 120195 ZMQ Application submitted by the Department of City Planning pursuant to Sections 197-c and 201 of the New York City Charter for an amendment of the Zoning Map, Section Nos. 14b, 14d, 17c, 18a, and 18c:

- 1. eliminating from an existing R3-1 District a C1-2
 District bounded by a line 100 feet northerly of
 Jamaica Avenue, 85th Street, a line 150 feet
 northerly of Jamaica Avenue, Woodhaven
 Boulevard, 86th Drive, 94th Street, a line 150 feet
 northerly of Jamaica Avenue, 98th Street, a line
 150 feet southerly of Jamaica Avenue, 85th Street,
 a line 100 feet southerly of Jamaica Avenue, 80th
 Street, Jamaica Avenue, and 80th Street;
- 2. eliminating from an existing R3-1 District a C2-2 District bounded by:
 - a. a line 100 feet northerly of Jamaica
 Avenue, 76th Street, a line 150 feet
 northerly of Jamaica Avenue, 80th Street,
 Jamaica Avenue, 80th Street, a line 100
 feet southerly of Jamaica Avenue, 78th
 Street, a line 150 feet southerly of
 Jamaica Avenue, 75th Street, a line 100
 feet southerly of Jamaica Avenue, and
 Dexter Court and its southerly centerline
 prolongation;
 - b. a line 150 feet northwesterly of Atlantic Avenue, 112th Street, a line 100 feet northwesterly of Atlantic Avenue, and 108th Street; and
 - c. and a line 150 feet northwesterly of Atlantic Avenue, 121st Street, a line 100 feet northwesterly of Atlantic Avenue, and 114th Street;
- 3. eliminating from an existing R5 District a C2-2
 District bounded by a line 100 feet northwesterly of
 Atlantic Avenue, 121st Street, Atlantic Avenue,
 Lefferts Boulevard, 94th Avenue, 120th Street, a
 line 150 feet southeasterly of 94th Avenue, Lefferts
 Boulevard, a line 150 feet southeasterly of Atlantic
 Avenue, 107th Street, Atlantic Avenue, and 108th
 Street;
- 4. changing from an R3-1 District to an R3A District property bounded by:
 - a. a line 100 feet southerly of Jamaica
 Avenue, a line 80 feet northeasterly of
 90th Street, 88th Avenue, a line 100 feet
 southwesterly of Woodhaven Boulevard,
 89th Avenue, Woodhaven Boulevard, 91st
 Avenue, 88th Street, a line 80 feet
 northerly of 91st Avenue, and a line
 midway between 88th Street and 89th
 Street; and
 - b. Park Lane South, the northeasterly boundary line of the Long Island Railroad right-of-way (Rockaway Beach Division), a line 100 feet northerly of Jamaica Avenue, 98th Street, a line 250 feet northerly of Jamaica Avenue, and a line 100 feet easterly of 96th Street;
- 5. changing from an R3-1 District to an R3X District property bounded by:
 - a. Park Lane South, 89th Street, a line 150 feet southerly of 85th Road, a line midway between 88th Street and 89th Street, a line 100 feet northerly of Jamaica Avenue, 86th Street, 86th Avenue, a line 290 feet northeasterly of Forest Parkway, a line 100 feet northerly of Jamaica Avenue, Forest Parkway, southeasterly

- street line of 86th Road and its northeasterly prolongation, and a line 100 feet southwesterly of Forest Parkway;
- b. Park Lane South, a line 100 feet easterly of 96th Street, a line 150 feet northerly of Jamaica Avenue, 96th Street, a line 100 feet southerly of 86th Road, 94th Street, 86th Drive, Woodhaven Boulevard, 86th Road, 91st Street, a line 150 feet northerly of 85th Road, and a line midway between 91st Street and 90th Street; and
- c. a line 100 feet southerly of Jamaica
 Avenue, 98th Street, a line 175 feet
 southerly of Jamaica Avenue, a line 140
 feet northeasterly of 98th Street, a line
 225 feet southeasterly of 91st Avenue,
 98th Street, a line 100 feet northwesterly
 of Atlantic Avenue, 96th Street, 91st
 Avenue, 96th Street, 89th Avenue, and
 Woodhaven Boulevard;
- 6. changing from an R5 District to an R4-1 District property bounded by:
 - a. 95th Avenue, 104th Street, 94th Avenue, a line 90 feet northeasterly of 104th Street, 95th Avenue, a line midway between 106th Street and 105th Street, a line 100 feet northwesterly of 101st Avenue, and 102nd Street;
 - b. a line 100 feet southeasterly of 101st
 Avenue, a line midway between 112th
 Street and 113th Street, a line 100 feet
 northwesterly of 103rdAvenue, and a line
 midway between 101st Street and 102nd
 Street; and
 - c. Atlantic Avenue, 124th Street, a line 100 feet northwesterly of 95th Avenue, and 121st Street;
- 7. changing from an M1-1 District to an R4-1 District property bounded by 94th Avenue, 104th Street, 95th Avenue, and 102nd Street;
- changing from an R3-1 District to an R4A District 8. property bounded by a line 100 feet southeasterly of Jamaica Avenue, a line midway between 114th Street and 115th Street, a line perpendicular to the southwesterly street line of 115th Street distant 290 feet southeasterly (as measured along the street line) from the point of intersection of the southeasterly street line of Jamaica Avenue and the southwesterly street line of 115th Street, 115th Street, a line 200 feet southeasterly of Jamaica Avenue, 116th Street, a line 100 feet southeasterly of Jamaica Avenue, Lefferts Boulevard, 89th Avenue, 121st Street, a line 100 feet northwesterly of Atlantic Avenue, 112th Street, 89th Avenue and its southwesterly centerline prolongation, and 113th Street;
- - a. Atlantic Avenue, 96th Street, 95th Avenue, and Woodhaven Boulevard;
 - 94th Avenue, 106th Street, a line 100 feet b. southeasterly of Atlantic Avenue, Lefferts Boulevard, a line 200 feet northwesterly of 95th Avenue, 120th Street, a line 150 feet northwesterly of 95th Avenue, 121st Street, a line 100 feet southeasterly of 95th Avenue, 124th Street, 94th Avenue, 125th Street, Atlantic Avenue, 127th Street, 94th Avenue, 129th Street, a line 150 feet southeasterly of Atlantic Avenue, 130th Street, a line 100 feet southeasterly of Atlantic Avenue, a line 100 feet northeasterly of 134th Street, a line 100feet northwesterly of 95th Avenue, a line 100 feet southwesterly of the Van Wyck Expressway, a line 100 feet northwesterly of 101st Avenue, a line midway between 105th Street and 106th Street, 95th Avenue, and a line 90 feet northeasterly of 104th Street; and
 - c. a line 100 feet southeasterly of 101st
 Avenue, 135th Street, 102nd Avenue, Van
 Wyck Expressway, a line 100 feet
 northwesterly of 103rd Avenue, 133rd
 Street, 103rd Avenue, 127th Street, a line
 90 feet northwesterly of 103rdAvenue,
 114th Street, a line 100 feet northwesterly of
 103rdAvenue, and a line midway between
 112th Street and 113th Street;
- 10. changing from an R5 District to an R4B District property bounded by a line 100 feet northwesterly of 95th Avenue, 124th Street, a line 100 feet southeasterly of 95th Avenue, and 121st Street;
- 11. changing from an R3-1 District to an R6A District property bounded by:
 - a. a line 100 feet northerly of Jamaica
 Avenue, a line 85 feet westerly of 76th
 Street, a line 100 feet northerly of
 Jamaica Avenue, Woodhaven Boulevard,
 86th Drive, 94th Street-, a line 100 feet
 southerly of 86th Road, 96th Street, a line
 150 feet northerly of Jamaica Avenue, a
 line 100 feet easterly of 96th Street, a line
 250 feet northerly of Jamaica Avenue,
 98th Street, a line 100 feet southerly of
 Jamaica Avenue, and Dexter Court and
 its southerly centerline prolongation;
 - b. a line 150 feet southerly of Jamaica Avenue, a line 100 feet southwesterly of 102nd Street, a line 175 feet southerly of Jamaica Avenue, and 98th Street; and

- c. a line 100 feet southeasterly of Jamaica
 Avenue, 116th Street, a line 200 feet
 southeasterly of Jamaica Avenue, 115th
 Street, a line perpendicular to the
 southwesterly street line of 115th Street
 distant 290 feet southeasterly (as
 measured along the street line) from the
 point of intersection of the southeasterly
 street line of Jamaica Avenue and the
 southwesterly street line of 115th Street,
 and a line midway between 114th Street
 and 115th Street;
- 12. changing from an R3-2 District to an R6A District property bounded by a line 130 feet northerly of Jamaica Avenue, a line 85 feet westerly of 76th Street, a line 100 feet northerly of Jamaica Avenue; and Dexter Court;
- 13. changing from an R5 District to an R6A District property bounded by a line midway between 93rd Avenue and Atlantic Avenue and its northeasterly prolongation, 108th Street, a line 100 feet northwesterly of Atlantic Avenue, 121st Street, Atlantic Avenue, Lefferts Boulevard, a line 100 feet southeasterly of Atlantic Avenue, 106th Street, 94th Avenue, and a line 100 feet northeasterly of 104th Street:
- 14. changing from a C8-1 District to an R6A District property bounded by:
 - a. Jamaica Avenue, the southerly prolongation of Dexter Court, a line 100 feet southerly of Jamaica Avenue, and Eldert Lane; and
 - b. a line 100 feet northerly of Jamaica
 Avenue, the northeasterly boundary line
 of the Long Island Railroad right-of-way
 (Rockaway Beach Division), a line
 perpendicular to the southwesterly street
 line of 101st Street distant 240 feet
 northwesterly (as measured along the
 street line) from the point of intersection
 of the northerly street line of Jamaica
 Avenue to the southwesterly street line of
 101st Street, 101st Street, Jamaica
 Avenue, a line 100 feet southwesterly of 1
 02nd Street, a line 150 feet southerly of
 Jamaica Avenue, and 98th Street;
- 15. establishing within a proposed R4A District a C2-3
 District bounded by a line 150 feet southeasterly of
 Jamaica Avenue, Lefferts Boulevard, a line 535 feet
 southeasterly of Jamaica Avenue, and a line
 midway between Lefferts Boulevard and 118th
 Street;
- 16. establishing within an existing R5 District a C2-3 District bounded by:
 - a. 94th Avenue, 120th Street, a line 100 feet southeasterly of 94th Avenue, and Lefferts Boulevard;
 - b. Atlantic Avenue, a line 100 feet northeasterly of 130th Street, a line 100 feet southeasterly of Atlantic Avenue, 129th Street, 94th Avenue, and 127th
 - c. Atlantic Avenue, 134th Street, a line 100 feet southeasterly of Atlantic Avenue, and 133rd Street; and
 - d. a line 100 feet southeasterly of Atlantic
 Avenue, the southwesterly service road of
 Van Wyck Expressway, a line 100 feet
 southeasterly of 95th Avenue, a line 100
 feet southwesterly of Van Wyck
 Expressway, and a line 100 feet
 northwesterly of 95th Avenue, and a line
 100 feet northeasterly of 134th Street;
- 17. establishing within a proposed R6A District a C1-4
 District bounded by a line 100 feet northerly of
 Jamaica Avenue, Woodhaven Boulevard, 86th
 Drive, 94th Street, a line 100 feet southerly of 86th
 Road, 96th Street, a line 100 feet northerly of
 Jamaica Avenue, 98th Street, a line 100 feet
 southerly of Jamaica Avenue, 80th Street, Jamaica
 Avenue, and 80th Street;
- 18. establishing within a proposed R6A District a C2-3
 District bounded by a line midway between 93rd
 Avenue and Atlantic Avenue and its northeasterly
 prolongation, 108th Street, a line 100 feet
 northwesterly of Atlantic Avenue, 121st Street,
 Atlantic Avenue, Lefferts Boulevard, a line 100 feet
 southeasterly of Atlantic Avenue, 106th Street,
 Atlantic Avenue, and a line 100 feet northeasterly
 of 104th Street; and
- 19. establishing within a proposed R6A District a C2-4 District bounded by:
 - a. Jamaica Avenue, Dexter Court, a line 130 feet northerly of Jamaica Avenue, a line 85 feet westerly of 76th Street, a line 100 feet northerly of Jamaica Avenue, 80th Street, Jamaica Avenue, 80th Street, a line 100 feet southerly of Jamaica Avenue, and Eldert Lane; and
 - b. a line 100 feet northerly of Jamaica Avenue, the northeasterly boundary line of the Long Island Railroad right-of-way (Rockaway Beach Division), a line

perpendicular to the southwesterly street line of 101st Street distant 240 feet northwesterly (as measured along the street line) from the point of intersection of the northerly street line of Jamaica Avenue to the southwesterly street line of 101st Street, 101st Street, Jamaica Avenue, a line 100 feet southwesterly of 1 02nd Street, a line 175 feet southerly of Jamaica Avenue, and 98th Street;

as shown on a diagram (for illustrative purposes only) dated February 27, 2012, and subject to the conditions of CEQR Declaration E-281.

The Subcommittee on Landmarks, Public Siting and Maritime Uses will hold a public hearing on the following matters in the Committee Room, 250 Broadway, 16th Floor, New York City, New York 10007, commencing at 11:00 A.M. on Tuesday, June 19, 2012:

32 DOMINICK STREET HOUSE

MANHATTAN CB - 02 20125554 HKM (N 120263 HKM) Designation (List No. 453/LP-2480) by the Landmarks Preservation Commission pursuant to Section 3020 of the New York City Charter regarding the landmark designation of the 32 Dominick Street House (Tax Map Block 578, Lot 64), as an historic landmark.

34 DOMINICK STREET HOUSE

MANHATTAN CB - 02 20125555 HKM (N 120264 HKM)
Designation (List No. 453/LP-2481) by the Landmarks
Preservation Commission pursuant to Section 3020 of the
New York City Charter regarding the landmark designation
of the 34 Dominick Street House (Tax Map Block 578, Lot
63), as an historic landmark.

36 DOMINICK STREET HOUSE

MANHATTAN CB - 02 20125556 HKM (N 120265 HKM) Designation (List No. 453/LP-2482) by the Landmarks Preservation Commission pursuant to Section 3020 of the New York City Charter regarding the landmark designation of the 36 Dominick Street House (Tax Map Block 578, Lot 62), as an historic landmark.

DENNISON AND LYDIA WOOD HOUSE

MANHATTAN CB - 02 20125557 HKM (N 120266 HKM)
Designation (List No. 453/LP-2486) by the Landmarks
Preservation Commission pursuant to Section 3020 of the
New York City Charter regarding the landmark designation
of the Dennison and Lydia Wood House, located at 310
Spring Street (Tax Map Block 594, Lot 34), as an historic
landmark.

The Subcommittee on Planning, Dispositions and Concessions will hold a public hearing in the Council Committee Room, 250 Broadway, 16th Floor, New York City, New York 10007, commencing at 1:00 P.M. on Tuesday, June 19, 2012.

j13-19

CITY PLANNING COMMISSION

■ PUBLIC HEARINGS

NOTICE IS HEREBY GIVEN THAT RESOLUTIONS Have been adopted by the City Planning Commission Scheduling public hearings on the following matters to be held at Spector Hall, 22 Reade Street, New York, NY, on Wednesday, June 20, 2012 at 10:00 A.M.

BOROUGH OF THE BRONX No. 1

 $\begin{array}{ccc} \textit{HIGHBRIDGE CHILD CARE/SENIOR CENTER} \\ \text{CD 4} & \text{C 120140 PQX} \\ \text{IN THE MATTER OF an application submitted by the} \end{array}$

Administration for Children's Services, the Department for the Aging, and the Department of Citywide Administrative Services, pursuant to Section 197-c of the New York City Charter, for the acquisition of property located at 1181 Nelson Avenue (Block 2516, Lot 51), for continued use as a child care center and senior center.

BOROUGH OF BROOKLYN Nos. 2 & 3 59 WALTON STREET REZONING & TEXT AMENDMENT No. 2

CD 1 C 100041 ZMK IN THE MATTER OF an application submitted by the Walton Realty Associates pursuant to Sections 197-c and 201 of the New York City Charter for an amendment of the Zoning Map, Section No. 13b:

- changing from an M1-2 District to an R6A District property bounded by Middleton Street, Union Avenue, Lorimer Street, and Marcy Avenue;
- 2. changing from an M3-1 District to an R7A District property bounded by Lorimer Street, Union Avenue, Wallabout Street, and Marcy Avenue; and
- 3. establishing within a proposed R7A District a C2-4
 District bounded by Lorimer Street, a line 150 feet
 northeasterly of Marcy Avenue, Walton Street, and
 Marcy Avenue;

as shown in a diagram (for illustrative purposes only) dated March 26, 2012 and subject to the conditions of CEQR Declaration E-282.

No. 3

CD 1 N 100042 ZRK
IN THE MATTER OF an application submitted by Walton

Realty Associates pursuant to Section 201 of the New York City Charter, for an amendment of the Zoning Resolution of the City of New York, concerning Appendix F (Inclusionary Housing Designated Areas), relating to the extension of the Inclusionary Housing Program to a proposed R7A district.

Matter <u>Underlined</u> is new, to be added; Matter in Strikeout is old, to be deleted: Matter within # # is defined in Section 12-10; * * indicates where unchanged text appears in the Zoning Resolution

APPENDIX F **Inclusionary Housing Designated Areas**

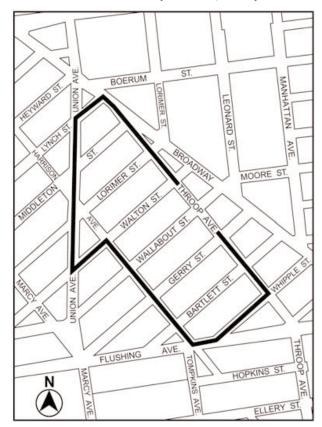
The boundaries of #Inclusionary Housing designated areas# are shown on the maps listed in this Appendix F. The #Residence Districts# listed for such areas shall include #Commercial Districts# where #residential buildings# or the #residential# portion of #mixed buildings# are governed by the #bulk# regulations of such #Residence Districts#. Where #Inclusionary Housing designated areas# are mapped in #Commercial Districts#, the residential district equivalent has instead been specified for each map.

Brooklyn, Community District 1

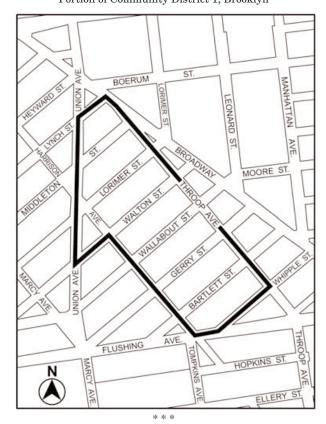
In Waterfront Access Plan BK-1 and in the R6, R6A, R6B, R7A, R7-3 and R8 Districts within the areas shown on the following Maps 1, 2, 3 and 4:

EXISTING (TO BE DELETED) Map 4 (12/21/09)

Portion of Community District 1, Brooklyn



PROPOSED (TO REPLACE EXISTING) Map 4 Portion of Community District 1, Brooklyn



No. 4 74 WALLABOUT STREET REZONING

C 110390 ZMK IN THE MATTER OF an application submitted by 74 Wallabout LLC, pursuant to Sections 197-c and 201 of the New York City Charter for an amendment of the Zoning Map, Sections No. 12d:

- 1. changing from an M1-2 District to an R7-1 District property bounded by Wallabout Street, Franklin Avenue, Flushing Avenue, and Kent Avenue; and
- 2. establishing within a proposed R7-1 District a C1-5District bounded by Wallabout Street, Franklin Avenue, Flushing Avenue; and Kent Avenue;

as shown in a diagram (for illustrative purposes only) dated March 26, 2012 and subject to the conditions of CEQR Declaration E-283.

BOROUGH OF MANHATTAN No. 5

FORDHAM UNIVERSITY PASSAGEWAY **CD 7** C 120172 ZSM

IN THE MATTER OF an application submitted by Fordham University, West 62nd Street LLC and West 60th Realty LLC, pursuant to Sections 197-c and 201 of the New York City Charter for the grant of a special permit pursuant to Section 82-33 of the Zoning Resolution to modify the minimum distance between buildings requirements of Section 23-711 (Standard minimum distance between buildings), in connection with the proposed expansion of Fordham University, Lincoln Center Campus, bounded by Amsterdam Avenue, West 62nd Street, Columbus Avenue, West 60th Street, Amsterdam Avenue, West 61st Street, a line 200 feet easterly of Amsterdam Avenue, and a line 90 feet southerly of West 62nd Street (Block 1132, Lots 1, 20, 21, 22 and 35), in a C4-7 District, within the Special LincolnSquare District.

Plans for this proposal are on file with the City Planning Commission and may be seen in Room 3N, 22 Reade Street, New York, N.Y. 10007.

No. 6

120 EAST 125TH STREET FIREHOUSE CD 11 N 120248 HAM

IN THE MATTER OF an application submitted by the Department of Housing Preservation and Development (HPD):

- 1) pursuant to Article 16 of the General Municipal Law of New York State for:
 - the designation of property located at 120 East $125 \mathrm{th}$ Street (Block 1773, Lot 62) as an Urban Development Action Area;
 - and an Urban Development Action Area Project for such an area;

to facilitate the rehabilitation of an existing four-story building for community facility and art-related uses.

YVETTE V. GRUEL, Calendar Officer **City Planning Commission** 22 Reade Street, Room 2E New York, New York 10007 Telephone (212) 720-3370

j7-20

COMMUNITY BOARDS

■ PUBLIC HEARINGS

PUBLIC NOTICE IS HEREBY GIVEN THAT the following matters have been scheduled for public hearing by Community Boards:

BOROUGH OF BROOKLYN

COMMUNITY BOARD NO. 02 - Wednesday, June 20, 2012, 6:00 P.M., Polytechnic Institute, Dibner Library, Room LC 400, 5 Metrotech Center, Brooklyn, NY

#N120384ZRK

Downtown Brooklyn Parking

IN THE MATTER OF an application submitted by the Department of City Planning pursuant to Section 201 of the New York City Charter, for an amendment of the Zoning Resolution; to modify the parking regulations of the Special Downtown Brooklyn District.

IN THE MATTER OF an application to be filed at the Board of Standards and Appeals (BSA) to allow the reconversion of an existing community facility hotel back to its original transient hotel use in a C1-3/R7-1 and R6 zoning district, where transient hotel use is not otherwise allowed.

j14-20

PUBLIC NOTICE IS HEREBY GIVEN THAT the following matters have been scheduled for public hearing by Community Boards:

BOROUGH OF BROOKLYN

COMMUNITY BOARD NO.18 - Wednesday, June 20, 2012 at 7:00 P.M., Community Board Office, 1097 Bergen Avenue, Brooklyn, NY

IN THE MATTER OF an application submitted by the New York City Department of Small Business Services, pursuant to Section 384(b)4 of the New York City Charter for the disposition of city-owned property located at 2875 Flatbush Avenue (a.k.a. Mill Basin Project).

BSA# 337-90-BZ

Premises: 1415 East 92nd Street (a.k.a 9201-11 Avenue L) A public hearing on an application filed pursuant to Section 11-411 of the Zoning Resolution to waive the Rules of Practice and Procedure to extend the time to obtain a Certificate of Occupancy and to re-open and extend the term of variance, for a term of ten (10) years; to permit the continued operation of an automotive service station, and automobile repair establishment.

j14-20

PUBLIC NOTICE IS HEREBY GIVEN THAT the following matters have been scheduled for public hearing by Community Boards:

BOROUGH OF BROOKLYN

COMMUNITY BOARD NO. 10 - Monday, June 18, 2012, 7:15 P.M., Shore Hill Community Room, 9000 Shore Road, Brooklyn, NY

BSA# 115-12-BZ

Premises: 701/745 64th Street, Brooklyn, NY An application pursuant to Section 73-44 ZR for a special permit for the proposed reduction in the number of accessory off-street parking spaces required by the provisions of Section 36-21 ZR for uses in parking requirement category B1 in Use Group 6 and ambulatory diagnostic or treatment facilities in Use Group 4 at the Premises.

j12-18

PUBLIC NOTICE IS HEREBY GIVEN THAT the following matters have been scheduled for public hearing by Community Boards:

BOROUGH OF MANHATTAN

COMMUNITY BOARD NO. 09 - Monday, June 18, 2012, 6:30 P.M., 3333 Broadway (Tower A) Community Room, (Handicap accessibility entrance at 134th St.) New York, NY

Purpose:

The Department of City Planning (DCP) is proposing zoning map changes and zoning text amendment to the 90-block area within the West Harlem neighborhoods; Hamilton Heights, Sugar Hill and Manhattanville South. The affected area is generally bounded by West 126th Street to the south, West 155th Street to the north, Edgecombe, Bradhurst and Convent avenues to the east and Riverside Drive to the west.

j12-18

ENVIRONMENTAL CONTROL BOARD

MEETING

OFFICE OF ADMINISTRATIVE TRIALSAND HEARINGS/ ENVIRONMENTAL CONTROL BOARD

The next meeting will take place on Thursday, June 28, 2012 at 40 Rector Street, OATH Lecture Room, 14th Floor, New York, N.Y. 10006 at 9:15 A.M., at the call of the Chairman.

☞ j18-20

INDEPENDENT BUDGET OFFICE

MEETING

The New York City Independent Budget Office Advisory Board will hold a meeting on Tuesday, June 26, 2012, beginning at 8:30 A.M. at the offices of the NYC Independent Budget Office, 110 William Street, 14th Floor. There will be an opportunity for the public to address the advisory board during the public portion of the meeting.

☞ j18-19

LANDMARKS PRESERVATION **COMMISSION**

■ PUBLIC HEARINGS

NOTICE IS HEREBY GIVEN THAT PURSUANT to the provisions of 3020 of the New York City Charter and Chapter 3 of Title 24 of the Administrative Code of the City of New York (Sections 25-303 and 25-313) that on Tuesday, June 26, 2012 at 3:30 P.M., at the Landmarks Preservation Commission will conduct a public hearing in the Public Meeting Room of the Landmarks Preservation Commission, located at The Municipal Building, 1 Centre Street, 9th Floor North, City of New York with respect to the following proposed Historic District. Any person requiring reasonable accommodation in order to participate in the hearing should call or write the Landmarks Preservation Commission, [Municipal Building, 1 Centre Street, 9th Floor North, New York, NY 10007, (212) 669-7700] no later than five (5) business days before the hearing. There will also be a public meeting on that day.

ITEM TO BE HEARD

PUBLIC MEETING ITEM NO. 1

 $\underline{PROPOSED}\;\underline{EAST}\;\underline{VILLAGE/LOWER}\;\underline{EAST}\;\underline{SIDE}$ HISTORIC DISTRICT, Borough of Manhattan.

Boundary Description

The proposed East Village/Lower East Side Historic District consists of the property bounded by a line beginning at the northeast corner of Second Avenue and East 2nd Street, extending westerly across Second Avenue and continuing westerly along the northern curbline of East 2nd Street to its intersection with a line extending southerly from the western side wall of 26 East 2nd Street, northerly along the western side wall of 26 East 2nd Street, easterly along the northern property line of 26 East 2nd Street and a portion of the northern property line of 28 East 2nd Street, northerly along a portion of the western property line of 28 East 2nd Street, easterly along a portion of the northern property line of 28 East 2nd Street and the northern property lines of 30 to 36 East 2nd Street to the western curbline of Second Avenue, northerly along the western curbline of Second Avenue to its intersection with a line extending easterly from the southern property line of 43 Second Avenue, westerly along the southern property line of 43 Second Avenue, northerly along the western property lines of 43 to 45-47 Second Avenue, westerly along a portion of the southern property line of 30 East 3rd Street to the northern curbline of East 3rd Street, westerly along the southern curbline of East 3rd Street to its

intersection with a line extending southerly from the western property line of 7 East 3rd Street, northerly along the western property line of 7 East 3rd Street, westerly along the southern property line of 56 East 4th Street and a portion of the southern property line of 54 East 4th Street, northerly along a portion of the western property line of 54 East 7th Street, westerly along a portion of the southern property line of 54 East 7th Street, northerly along a portion of the western property line of 54 East 7th Street to the northern curbline of East 4th Street, easterly along the northern curbline of East 4th Street to its intersection with a line extending southerly from the western property line of 57 East 4th Street, northerly along the western property line of 57 East 4th Street, westerly along a portion of the southern property line of 210-214 East 5th Street, northerly along the western property line of 210-214 East 5th Street to the northern curbline of East 5th Street, westerly along the northern curbline of East 5th Street to its intersection with a line extending southerly from the western property line of 207 East 5th Street, northerly along the western property line of 207 East 5th Street, easterly along the northern property lines of 207 to 223 East 5th Street and a portion of the northern property line of 225 East 5th Street, northerly along the western property line of 226 East 6th Street to the southern curbline of East 6th Street, easterly along the southern curbline of East 6th Street to its intersection with a line extending southerly from the western property line of 103 Second Avenue (aka 239 East 6th Street), northerly along the western property lines of 103 Second Avenue (aka 239 East 6th Street) and 105 Second Avenue and a portion of the western property line of 107-113 Second Avenue, easterly along a portion of the northern property line of 107-113 Second Avenue, northerly along a portion of the western property line of 107-113 Second Avenue and the western property line of 46 East 7th Street to the northern curbline of East 7th Street, westerly along the northern property line of East 7th Street to its intersection with a line extending southerly from the western property line of 11 East 7th Street, northerly along the western property line of 11 East 7th Street, easterly along the northern property lines of 11 to 39 East 7th Street and a portion of the northern property line of 41-43 East 7th Street, northerly along western property line of 125 Second Avenue, easterly along a portion of the northern property line of 125 Second Avenue, northerly along the western property lines of 127 Second Avenue to 131 Second Avenue (aka 36 St. Mark's Place) to the southern curbline of St. Mark's Place, easterly along the southern curbline of St. Mark's Place, southerly along the western curbline of Second Avenue to the southwest corner of Second Avenue and East 7th Street, easterly along the southern curbline of East 7th Street to its intersection with a line extending southerly from the western property line of 49 East 7th Street, northerly along the western property line of 49 East 7th Street, easterly along the northern property line of 49 East 7th Street, northerly along a portion of the western property line of 51 East 7th Street, easterly along the northern property lines of 51 to 65 East 7th Street, southerly along a portion of the eastern property line of 65 East 7thStreet, easterly along the northern property lines of 67 to 69 East 7th Street, northerly along a portion of the western property line of 71 East 7th Street, easterly along the northern property lines of 71 to 73-75 East 7th Street, southerly along a portion of the eastern property line of 73-75 East 7th Street, easterly along the northern property line of 77 East 7th Street, northerly along a portion of the western property line of 79 East 7th Street, easterly along the northern property lines of 79 to 85 East 7th Street, southerly along the eastern property line of 85 East 7th Street to the northern curbline of East 7th Street, westerly along the northern curbline of East 7th Street to its intersection with a line extending northerly from the eastern property line of 84 East 7th Street, southerly along the eastern property line of 84 East 7th Street, westerly along the southern property line of 84 East 7th Street, southerly along portions of the eastern property lines of 82 East 7th Street and 341 East 6th Street, easterly along the northern property line of 99 First Avenue (aka 343-347 East 6th Street) to the western curbline of First Avenue, southerly along the Western curbline of First Avenue to its intersection with a line extending westerly from the northern property line of 100 First Avenue (aka 401-403 East 6th Street), easterly along the northern property line of 100 First Avenue (aka 401-403 East 6th Street), northerly along portions of the western property lines of 405 East 6th Street and 92 East 7th Street, westerly along the southern property line of 112 First Avenue to the eastern curbline of First Avenue, northerly along the eastern curbline of First Avenue to its intersection with a line extending westerly from the northern property line of 122 First Avenue, easterly along the northern property line 122 First Avenue, northerly along a portion of the western property line of 95 East 7th Street, easterly along the northern property lines of 95 to 109 East 7th Street, southerly along a portion of the eastern property along the north property line of 111-115 East 7th Street, southerly along a portion of the eastern property ling of 117-119 East 7th Street, easterly the northern property lines of 117-119 to 129 East 7th Street, southerly along the eastern property line of 129 East 7th Street to the northern curbline of East 7th Street, westerly along the northern curbline of East 7th Street to its intersection with a line extending northerly from the eastern property line of 122 East 7th Street, southerly along the eastern property line of 122 East 7th Street, easterly along the northern property lines of 439 to 441 East 6th Street and 101 Avenue A to the western curbline of Avenue A, southerly along the western curbline of Avenue A to the northern curbline of East 6th Street, westerly along the northern curbline of East 6th Street to its intersection with a line extending northerly from the eastern property line of 340 East 6th Street, southerly along the eastern property line of 340 East 6th Street, westerly along the southern property lines of 340 to 306-308 East 6th Street, southerly along the eastern property line of 92-94 Second Avenue, westerly along a portion of the southern property line of 92-94 Second Avenue, southerly along the eastern property line of 88-90 Second Avenue (aka 301 East 5th Street) to the southern curbline of East 5th Street, easterly along the southern curbline of East 5th Street to its intersection with a line extending northerly from the eastern property line of 86 Second Avenue (aka 300 East 5th Street), southerly along the eastern property lines of 86 Second Avenue (aka 300 East 5th Street) to 72 Second Avenue (aka 91 East 4th Street) to the northern curbline of East 4th Street, westerly along the northern curbline of East 4th Street to its intersection with a line extending northerly from

the eastern property line of 68-70 Second Avenue (aka 86 East 4th Street), southerly along the eastern property lines of 68-70 Second Avenue (aka 86 East 4th Street) to 64 Second Avenue, easterly along a portion of the northern property line of 60-62 Second Avenue, southerly along the eastern property line of 60-62 Second Avenue, easterly along a portion of the northern property line of 51-55 East 3rd Street, northerly along a portion of the western property line of 51-55 East 3rd Street, easterly along a portion of the northern property line of 51-55 East 3rd Street and the northern property line of 57 East 3rd Street, southerly along the eastern property line of 57 East 3rd Street to the southern curbline of East 3rd Street, easterly along said curbline to a point on a line extending northerly from the eastern property line of 64 East 3rd Street, southerly along the eastern property line of 64 East 3rd Street, easterly along a portion of the northern property line of 52-74 East 2nd Street, southerly along the eastern property line of 52-74 East 2nd Street, westerly along a portion of the southern property line of 52-74 East 2nd Street, southerly along the eastern property line of 80 East 2nd Street to the northern curbline of East 2nd Street, westerly along said curbline to a point on a line extending northerly from the eastern property line of 77 East 2nd Street, southerly along said line and the eastern property line of 77 East 2nd Street, westerly along the southern property lines of 77 and 75 East 2nd Street, southerly along a portion of the eastern property line of 67-69 East 2nd Street, westerly along the southern property lines of 67-69 and 59-63 East 2nd Street, northerly along a portion of the western property line of 59-63 East 2nd Street, westerly along the southern property line of 47-55 East 2nd Street, southerly along a portion of the eastern property line of 43-45 East 2nd Street (aka 32-34 Second Avenue), westerly along the southern property line of 43-45 East 2nd Street to the eastern curbline of Second Avenue, northerly along said curbline, easterly along the southern curbline of East 2nd Street to a point on a line extending southerly from the western property line of 52-74 East 2nd Street, northerly along said line and the western property line of 52-74 East 2nd Street, westerly along the southern property lines of 54-56 and 50-52 East 3rd Street, northerly along a portion of the western property line of 50-52 East 3rd Street, westerly along the southern property lines of 48 through 40-42 East 2nd Street (aka 50-52 Second Avenue) to the eastern curbline of Second Avenue, and southerly along said curbline to the point or place of

[Community Board 3]

NOTICE IS HEREBY GIVEN that pursuant to the provisions of Title 25, chapter 3 of the Administrative Code of the City of New York (Sections 25-307, 25-308, 25,309, 25-313, 25-318, 25-320) (formerly Chapter 8-A, Sections 207-6.0, 207-7.0, 207-12.0, 207-17.0, and 207-19.0), on Tuesday,**June 19, 2012 at** 9:30 A.M. in the morning of that day, a public hearing will be held in the Conference Room at 1 Centre Street, 9th Floor, Borough of Manhattan with respect to the following properties and then followed by a public meeting. Any person requiring reasonable accommodation in order to participate in the hearing or attend the meeting should call or write the Landmarks Commission no later than five (5) business days before the hearing or meeting.

CERTIFICATE OF APPROPRIATENESS BOROUGH OF BROOKLYN 13-2666 - Block 2102, lot 62-141-147 Lafayette Avenue - Fort Greene Historic District A group of 4 Italianate style rowhouses built c. 1860, and redesigned as a multiple dwelling by Horace B. Mann in 1938; and a two-story brick structure with a central entrance built circa 1860. Application is to replace the roof at the existing back-house. Community District 2.

CERTIFICATE OF APPROPRIATENESS BOROUGH OF BROOKLYN 13-0961 - Block 1065, lot 23-854 Union Street - Park Slope Historic District A neo-Classical style rowhouse designed by Axel Hedman and built in 1902. Application is to construct a stair bulkhead and roof deck and raise the parapet. Community District 6.

CERTIFICATE OF APPROPRIATENESS BOROUGH OF BROOKLYN 12-9066 -Block 942, lot16 -100 Park Place - Park Slope Historic District A neo-Grec style rowhouse designed by Parfitt Brothers and built in 1877. Application is to enlarge an existing tree pit. Community District 6.

CERTIFICATE OF APPROPRIATENESS BOROUGH OF BROOKLYN 12-2348 - Block 322, lot 12-37 Cheever Place - Cobble Hill Historic District An Italianate style rowhouse built circa 1853. Application is to construct a rear yard addition. Zoned R6-B. Community District 6

CERTIFICATE OF APPROPRIATENESS BOROUGH OF BROOKLYN 13-0518 - Block 1165, lot 66 -307 Sterling Place - Prospect Heights Historic District A Renaissance/Romanesque Revival style rowhouse designed by William H. Reynolds and built circa 1897. Application is to construct a rear yard addition. Zoned R-6B. Community District 8.

CERTIFICATE OF APPROPRIATENESS BOROUGH OF THE BRONX 12-9366 - Block 5939, lot 463-5241 Independence Avenue - Riverdale Historic District A vacant lot. Application is to construct a new house. Zoned R-1-1, NA-2. Community District 8.

BINDING REPORT BOROUGH OF MANHATTAN 13-1350 - Block 1211, lot 1-1 Centre Street - Municipal Building - Individual Landmark A Beaux-Arts style skyscraper designed by William M. Kendall of McKim, Mead & White, and built in 1909-14. Application is to install rooftop mechanical equipment. Community District 1.

CERTIFICATE OF APPROPRIATENESS BOROUGH OF MANHATTAN 12-5920 - Block 194, lot 40-405 Broadway - Tribeca East Historic District A store and loft building built in 1853-1854 and altered by Clarence L. Sefert in 1908. Application is to establish a Master Plan governing the future installation of painted wall signs. Zoned M1-5. Community District 1.

CERTIFICATE OF APPROPRIATENESS BOROUGH OF MANHATTAN 13-1630 - Block 225, lot 7501-125 Watts Street - Tribeca North Historic District A Romanesque Revival style warehouse built in 1884-85. Application is to construct a rooftop addition and install a glass railing. Community District 1.

CERTIFICATE OF APPROPRIATENESS BOROUGH OF MANHATTAN 13-2358 - Block 97, lot 10-12-104-106 South Street - South Street Seaport Historic District A commercial building constructed in 1823 and altered between 1855-66; a commercial building constructed in 1824-25 and altered in 1870; and a commercial building constructed in 1823 and altered in 1855. Application is to construct rooftop additions, replace windows, enlarge window openings, and install storefront infill. Zoned C6-2A. Community District 1.

CERTIFICATE OF APPROPRIATENESS BOROUGH OF MANHATTAN 13-1778 - Block 515, lot 13-475 West Broadway - SoHo-Cast Iron Historic District A neo-Grec style tenement building designed by Frederick H. Gross and built in 1878-79. Application is to establish a Master Plan governing the future installation of painted wall signs. Zoned M1-5A. Community District 2.

CERTIFICATE OF APPROPRIATENESS BOROUGH OF MANHATTAN 12-9676 - Block 229, lot 1-341 Canal Street - SoHo-Cast Iron Historic District A vacant lot. Application is to construct a new six-story building. Zoned M1-5B. Community District 2.

CERTIFICATE OF APPROPRIATENESS BOROUGH OF MANHATTAN 13-1729 - Block 487, lot 6-498 Broome Street - SoHo-Cast Iron Historic District A store building designed by Ernest Greis, and built in 1885. Application is to construct a rooftop addition, replace windows, and install storefront infill. Community District 2.

MODIFICATION OF USE AND BULK BOROUGH OF MANHATTAN 13-1441 - Block 487, lot 6-498 Broome Street - SoHo-Cast Iron Historic District A store building designed by Ernest Greis, and built in 1885. Application is to request that the Landmarks Preservation Commission issue a report to the City Planning Commission relating to an application for Modification of Use Pursuant to Section 15-20(b) of the Zoning Resolution. Zoned M1-5A. Community District 2.

CERTIFICATE OF APPROPRIATENESS BOROUGH OF MANHATTAN 13-0754 - Block 502, lot 33- $422~\mathrm{West}$ Broadway - SoHo-Cast Iron Historic District Extension

An Italianate style store building designed by John H. Whitenack, and built in 1873-74. Application is to construct a rooftop addition. Zoned M1-5A. Community District 2.

CERTIFICATE OF APPROPRIATENESS BOROUGH OF MANHATTAN 12-9527 - Block 583, lot 38-28 7th Avenue South - Greenwich Village Historic District A one-story brick building built in 1921. Application is to legalize the installation of rooftop HVAC in non-compliance with Miscellaneous Amendment 12-1361 issued 6/7/2011. Community District 2.

CERTIFICATE OF APPROPRIATENESS BOROUGH OF MANHATTAN 12-7177 - Block 592, lot 1-1-2 Sheridan Square - Greenwich Village Historic District A loft building designed by Mulliken & Moeller and built in 1902-03. Application is to replace a window.

Community District 2. CERTIFICATE OF APPROPRIATENESS

BOROUGH OF MANHATTAN 13-1429 - Block 621, lot 24-91 Charles Street, aka 368 Bleecker Street - Greenwich Village Historic District A rowhouse built between 1847 and 1853. Application is to construct a barrier-free access ramp. Community District 2.

CERTIFICATE OF APPROPRIATENESS BOROUGH OF MANHATTAN 12-8461 - Block 619, lot 1-125 Christopher Street - Greenwich Village Historic District An apartment building designed by H.I. Feldman and built in 1944. Application is to construct a barrier-free access ramp. Community District 2.

CERTIFICATE OF APPROPRIATENESS BOROUGH OF MANHATTAN 13-1687 - Block 631, lot 64-705 Greenwich Street - Greenwich Village Historic District A building originally built as a Federal style house in 1828, and later altered in the mid-19th Century. Application is to legalize alterations at the ground floor and signage installed without Landmarks Preservation Commission permits. Community District 2.

CERTIFICATE OF APPROPRIATENESS BOROUGH OF MANHATTAN 13-1857 - Block 521, lot 13-307-309 Mott Street - NoHo East Historic District A pair of Italianate style tenement buildings built c. 1867-68. Application is to legalize alterations to facade while a permit is pending, legalize the installation of entrances without Landmarks Preservation Commission permits, and to install light fixtures and new windows. Community District 2.

CERTIFICATE OF APPROPRIATENESS BOROUGH OF MANHATTAN 13-0884 - Block 544, lot 72-27 East 4th Street - NoHo Historic District Extension A garage and repair shop designed by Herman Kron and built in 1945-46. Application is to demolish the existing building and construct a new building. Zoned M1-5B. Community District 2.

CERTIFICATE OF APPROPRIATENESS BOROUGH OF MANHATTAN 13-0180 - Block 530, lot 7504-50 Bond Street - NoHo Historic District Extension A Classical Revival style store and loft building designed by Cleverdon and Putzel and built in 1896-97. Application is to alter a roof deck. Community District 2.

CERTIFICATE OF APPROPRIATENESS

BOROUGH OF MANHATTAN 13-0624 - Block 643, lot 43-68 Gansevoort Street - Gansevoort Market Historic District A tenement built by John Glass in 1880-81, altered and combined into a two-story market building by Voorhees, Foley, Walker & Smith in 1940. Application is to install an internally illuminated bracket sign. Community District 2.

CERTIFICATE OF APPROPRIATENESS

BOROUGH OF MANHATTAN 13-2458 - Block 712, lot 14-431 West 14th Street - Gansevoort Market Historic District An Arts and Crafts style market building designed by James S. Maher and built in 1914. Application is to install storefront infill and an awning. Community District 2.

CERTIFICATE OF APPROPRIATENESS

BOROUGH OF MANHATTAN 12-7265 - Block 820, lot 33-7 West 18th Street - Ladies' Mile Historic District A neo-Renaissance style store and loft building designed by Buchman & Deisler and built in 1896-97. Application is to install new storefront infill. Community District 5.

CERTIFICATE OF APPROPRIATENESS

BOROUGH OF MANHATTAN 13-1886 - Block 843, lot 37-18 East 16th Street - Ladies' Mile Historic District A Beaux-Arts style store and loft building designed by Benjamin Levitan and built in 1905-07. Application is to install storefront infill, signage, lighting and an awning. Community District 5.

CERTIFICATE OF APPROPRIATENESS

BOROUGH OF MANHATTAN 12-7553 - Block 828, lot 39-224 Fifth Avenue - Madison Square North Historic District A mid-19th century house altered in 1981-82. Application is to install signage. Community District 5.

CERTIFICATE OF APPROPRIATENESS

BOROUGH OF MANHATTAN 13-0104 - Block 829, lot 36-236-238 Fifth Avenue - Madison Square North Historic District

A Beaux Arts style lofts building designed by Buchman and Fox and built in 1906-1907. Application to legalize the installation of windows and facade work without Landmarks Preservation Commission permits. Community District 5.

CERTIFICATE OF APPROPRIATENESS

BOROUGH OF MANHATTAN 13-1299 - Block 1274, lot 55-22 Central Park South - Plaza Hotel - Individual Landmark A building, originally built circa 1897, and enlarged and redesigned as a studio building by George M. McCabe in 1908-1909, included in the designated site of the Plaza Hotel, a French Renaissance style hotel designed by Henry J. Hardenberg and built in 1905-07, with an addition designed by Warren and Wetmore and built in 1921. Application to redesign the front and rear facades and construct an addition. Zoned R10H. Community District 5.

CERTIFICATE OF APPROPRIATENESS

BOROUGH OF MANHATTAN 13-0360 - Block 1286, lot 53-457 Madison Avenue - The Villard Houses - Individual Landmark

A complex of Italian Renaissance style brownstone townhouses combined into a single monumental U-shaped unit set around an open court, designed by McKim, Mead & White and built in 1882-85. Application is to alter a portion of the protected interior, install an HVAC louver and also an entrance door. Community District 5.

CERTIFICATE OF APPROPRIATENESS

BOROUGH OF MANHATTAN 13-1008 - Block 1029, lot 53-5 Columbus Circle, aka 1790 Broadway - (former) US Rubber Company Building – Individual Landmark

A Beaux-Arts style office building designed by Carrere & Hastings, and built in 1911-12, and altered in 1959. Application is to install signage. Community District 5.

CERTIFICATE OF APPROPRIATENESS

BOROUGH OF MANHATTAN 13-2283 - Block 1270, lot 34-1 West 54th Street - The University Club - Individual Landmark

An Italian Renaissance style clubhouse designed by McKim, Mead and White and built in 1899. Application is to install a new entrance and canopy. Community District 5.

CERTIFICATE OF APPROPRIATENESS

BOROUGH OF MANHATTAN 13-1110 - Block 1335, lot 5-320 East 43rd Street, aka 321 East 42nd Street - The Ford Foundation Building - Interior Landmark, Individual Landmark

A Modern style office building designed by Kevin Roche & John Dinkeloo Associates and built in 1963-67. Application is to alter a pathway, install a doorway and install Ipad stands. Community District 6.

CERTIFICATE OF APPROPRIATENESS

BOROUGH OF MANHATTAN 13-0767 - Block 1203, lot 8-63 West 89th Street - Upper West Side/Central Park West Historic District

A Renaissance Revival style rowhouse, designed by Neville and Bagge and built in 1895. Application is to combine windows vertically on the rear facade. Community District 7.

CERTIFICATE OF APPROPRIATENESS

BOROUGH OF MANHATTAN 12-6519 - Block 1115, lot 7501-25 Central Park West -The Century Apartments - Individual Landmark -Upper West Side /Central Park West Historic District An Art Deco style apartment building designed by Irwin S. Chanin, and built in 1931. Application is to establish a Master Plan governing the future installation of throughthe-wall air conditioners. Community District 7.

CERTIFICATE OF APPROPRIATENESS

BOROUGH OF MANHATTAN 13-0063 - Block 1150, lot 8-159 West 78th Street - Upper West Side/Central Park West Historic District

A Renaissance Revival style rowhouse with neo-Grec style elements, designed by Thom & Wilson and built in 1890. Application is to construct a rooftop addition and alter window openings at the rear facade. Zoned R8B. Community District 7.

CERTIFICATE OF APPROPRIATENESS

BOROUGH OF MANHATTAN 13-2554 - Block 1386, lot 16-19 East 71st Street - Upper East Side Historic District A rowhouse with Queen Anne style features built in 1889-90 and later altered in 1937 by Joseph Furman. Application is to install awnings and signage. Community District 8.

CERTIFICATE OF APPROPRIATENESS

BOROUGH OF MANHATTAN 12-9093 - Block 1409, lot 50-170 East 75th Street - Upper East Side Historic District Extension

An Arts and Crafts style rowhouse designed by Hill and Stout and built in 1880-81, and converted into an automobile stable in 1902. Application is to construct additions and modify a dormer. Zoned C1-8X. Community District 8.

CERTIFICATE OF APPROPRIATENESS

BOROUGH OF MANHATTAN 12-7073 - Block 1384, lot 24-21 East 69th Street - Upper East Side Historic District A residence built in 1885-86 and altered in the neo-Georgian style in 1926-27 by Sloan and Robertson, Application is to construct a rear yard addition. Zoned C5-1 MP. Community District 8.

CERTIFICATE OF APPROPRIATENESS

BOROUGH OF MANHATTAN 12-2424 - Block 1496, lot 1-1030 Fifth Avenue - Metropolitan Museum Historic District An apartment building designed by J.E.R. Carpenter and built in 1924-25. Application is to construct a rooftop addition at the penthouse. Zoned R10 (P1). Community District 8.

CERTIFICATE OF APPROPRIATENESS

BOROUGH OF MANHATTAN 13-0875 - Block 1498, lot 1-1050Fifth Avenue - Carnegie Hill Historic District A Modern style apartment building designed by Wechsler & Schimenti and built in 1958. Application is to create a new window opening. Community District 8.

CERTIFICATE OF APPROPRIATENESS

BOROUGH OF MANHATTAN 12-8722 - Block 1504, lot 29-63 East 92nd Street - Carnegie Hill Historic District A rowhouse built in 1886 and altered in the neo-Colonial style by Edward Webber in 1928. Application is to construct rooftop and rear yard additions and alter front and rear facades. Zoned R8B. Community District 8.

i6-19

TRANSPORTATION

■ PUBLIC HEARINGS

NOTICE IS HEREBY GIVEN, pursuant to law, that the $\,$ following proposed revocable consents, have been scheduled for a public hearing by the New York City Department of Transportation. The hearing will be held at 55 Water Street, 9th Floor, Room 945 commencing at 2:00 P.M. on Wednesday, June 27, 2012. Interested parties can obtain copies of proposed agreements or request sign-language interpreters (with at least seven days prior notice) at 55 Water Street, 9th Floor SW, New York, NY 10041, or by calling (212) 839-6550.

#1 In the matter of a proposed revocable consent authorizing The Trustee of Columbia University in the City of New York to construct, maintain and use a conduit, together with pull boxes, under and along West 168th Street and under, across and along Audubon Avenue, in the Borough of Manhattan The proposed revocable consent is for a term of ten years from the date of approval by the Mayor to June 30, 2023 and provides among other terms and conditions for compensation payable to the City according to the following schedule:

From the Approval Date to June 30, 2013- \$7,536/annum.

For the period July 1, 2013 to June 30, 2014 - \$7,755 For the period July 1, 2014 to June 30, 2015 - \$7,974 For the period July 1, 2015 to June 30, 2016 - \$8,193 For the period July 1, 2016 to June 30, 2017 - \$8,412 For the period July 1, 2017 to June 30, 2018 - \$8,631 For the period July 1, 2018 to June 30, 2019 - \$8,850 For the period July 1, 2019 to June 30, 2020 - \$9,069 For the period July 1, 2020 to June 30, 2021 - \$9,288 For the period July 1, 2021 to June 30, 2021 - \$9,507 For the period July 1, 2021 to June 30, 2022 - \$9,507 For the period July 1, 2022 to June 30, 2023 - \$9,726

the maintenance of a security deposit in the sum of \$9,800 and the insurance shall be in the amount of One Million Dollars (\$1,000,000) per occurrence, and Two Million Dollars (\$2,000,000) aggregate.

#2 In the matter of a proposed revocable consent authorizing Richard Cantor and Esther Altmann to construct, maintain and use a stoop on the south sidewalk of West 87th Street. west of West End Avenue, in the Borough of Manhattan. The proposed revocable consent is for a term of ten years from the date of approval by the Mayor to June 30, 2023 and provides among other terms and conditions for compensation payable to the City according to the following schedule:

From the Approval Date to June 30, 2023 - 25/annum.

the maintenance of a security deposit in the sum of \$2,000 and the insurance shall be in the amount of One Million Dollars (\$1,000,000) per occurrence, and Two Million Dollars (\$2,000,000) aggregate.

#3 In the matter of a proposed revocable consent authorizing Francesco Scattone and Judith Gibbons to construct, maintain and use a stoop and a fenced-in area on the south sidewalk of East 93rd Street, west of Madison Avenue, in the Borough of Manhattan. The proposed revocable consent is for a term of ten years from the date of approval by the Mayor to June 30, 2023 and provides among other terms and conditions for compensation payable to the city according to the following schedule:

From the Approval Date to June 30, 2023 - \$25/annum.

the maintenance of a security deposit in the sum of \$5,000 and the insurance shall be the amount of One Million dollars (1,000,000) per occurrence, and Two Million Dollars (\$2,000,000) aggregate.

#4 In the matter of a proposed revocable consent authorizing Kurt W. Rueloffs Jr. and Shyanne Rueloffs to construct, maintain and use a stoop and a stair on the south sidewalk of West 88th Street, east of Central Park West, in the Borough of Manhattan. The proposed revocable consent is for a term of ten years from the date of approval by the Mayor to June 30, 2023 and provides among others terms and condition for compensation payable to the city according to the following

From the Approval Date to June 30, 2023 - \$25/annum.

the maintenance of a security deposit in the sum of \$5,000 and the insurance shall be in the amount of One Million Dollars (\$1,000,000) per occurrence, and Two Million Dollars (\$2,000,000) aggregate.

PROPERTY DISPOSITION

CITYWIDE ADMINISTRATIVE SERVICES

OFFICE OF CITYWIDE PURCHASING

■ SALE BY SEALED BID

SALE OF: METAL MEZZANINE AND GAS HEATERS, USED.

S.P.#: 12023

DUE: June 28, 2012

Use the following address unless otherwise specified in notice, to secure, examine or submit bid/proposal documents, vendor pre-qualification and other forms; specifications/ blueprints; other information; and for opening and reading of bids at date and time specified above. DCAS, Office of Citywide Purchasing, 18th Floor Bid Room, Municipal Building, New York, NY 10007. For sales proposal, contact Gladys Genoves-McCauley (718) 417-2156.

j15-28

POLICE

OWNERS ARE WANTED BY THE PROPERTY CLERK DIVISION OF THE NEW YORK CITY POLICE DEPARTMENT.

The following listed property is in the custody, of the Property Clerk Division without claimants.

Recovered, lost, abandoned property, property obtained from prisoners, emotionally disturbed, intoxicated and deceased persons; and property obtained from persons incapable of caring for

Motor vehicles, boats, bicycles, business machines, cameras, calculating machines, electrical and optical property, furniture, furs, handbags, hardware, jewelry, photographic equipment, radios, robes, sound systems, surgical and musical instruments, tools, wearing apparel, communications equipment, computers, and other miscellaneous articles.

INQUIRIES

Inquiries relating to such property should be made in the Borough concerned, at the following office of the Property Clerk.

FOR MOTOR VEHICLES

(All Boroughs):

* College Auto Pound, 129-01 31 Avenue, College Point, NY 11354, (718) 445-0100 Gowanus Auto Pound, 29th Street and 2nd Avenue, Brooklyn, NY 11212, (718) 832-3852 Erie Basin Auto Pound, 700 Columbia Street, Brooklyn, NY 11231, (718) 246-2029

FOR ALL OTHER PROPERTY

Manhattan - 1 Police Plaza, New York, NY 10038, (212) 374-4925.

Brooklyn - 84th Precinct, 301 Gold Street, Brooklyn, NY 11201, (718) 875-6675. Bronx Property Clerk - 215 East 161 Street, Bronx, NY 10451, (718) 590-2806.

Queens Property Clerk - 47-07 Pearson Place, Long Island City, NY 11101, (718) 433-2678.

Staten Island Property Clerk - 1 Edgewater Plaza, Staten Island, NY 10301, (718) 876-8484.

j1-d31

PROCUREMENT

"Compete To Win" More Contracts! Thanks to a new City initiative - "Compete to Win" - the NYC Department of Small Business Services offers a new set of FREE services to help create more opportunities for minority and women-owned businesses to compete, connect and grow their business with the City. With NYC Construction Loan, Technical Assistance, NYC Construction Mentorship, Bond Readiness, and NYC Teaming services, the City will be able to help even more small businesses than before.

● Win More Contracts at nyc.gov/competetowin

"The City of New York is committed to achieving excellence in the design and construction of its capital program, and building on the tradition of innovation in architecture and engineering that has contributed

to the City's prestige as a global destination. The contracting opportunities for construction/construction services and construction-related services that appear in the individual agency listings below reflect that commitment to excellence.'

ADMINISTRATION FOR CHILDREN'S **SERVICES**

SOLICITATIONS

Human / Client Services

NON-SECURE DETENTION GROUP HOMES -Negotiated Acquisition – Judgment required in evaluating proposals - PIN# 06811N0004 – DUE 05-31-13 AT 2:00 P.M. – The Administration for Children's Services, Division of Youth and Family Justice is soliciting applications from organizations interested in operating non-secure detention group homes in New York City. This is an open-ended solicitation; applications will be accepted on a rolling basis until 2:00 P.M. on 5/31/13.

Use the following address unless otherwise specified in notice, to secure, examine or submit bid/proposal documents, vendor pre-qualification and other forms; specifications/blueprints; other information; and for opening and reading of bids at date and time specified above. Administration for Children's Services, 150 William Street, 9th Floor, New York, NY 10038. Patricia Chabla (212) 341-3505; Fax: (212) 341-3625;

j1-n14

AGING

■ INTENT TO AWARD

patricia.chabla@dfa.state.ny.us

Human / Client Services

BILL PAYER PROGRAM – Demonstration Project – Available only from a single source - PIN# 12512D0001 – DUE 06-20-12 AT 10:00 A.M. – This notice is for informational purposes only.

The Department for the Aging intends to award a contract for a demonstration project for two years starting 7/1/12 to test the feasibility of a Bill Payer Program (BPP) through the Council of Senior Centers and Services of NYC. The program would assist older adults referred by DFTA funded case management agencies with a third-party bill paying service that would provide financial and social services

Use the following address unless otherwise specified in notice, to secure, examine or submit bid/proposal documents, vendor pre-qualification and other forms; specifications/ blueprints; other information; and for opening and reading of bids at date and time specified above.

Department for the Aging, 2 Lafayette Street, Room 400, New York, NY 10007. Margaret McSheffrey (212) 442-1373; mmcsheffrey@aging.nyc.gov

j13-19

CHIEF MEDICAL EXAMINER

CONTRACTS

■ SOLICITATIONS

Goods & Services

CORRECTION: OCME DNA FORENSIC SWAB AND SWAB KIT - Competitive Sealed Proposals - Judgment required in evaluating proposals - PIN# 81609ME0010 DUE 09-13-12 AT 3:00 P.M. – This is a concessions RFP for the license rights or the right to act as licensing agent for the manufacture, sale and distribution of OCME DNA forensic swab and swab kit.

Use the following address unless otherwise specified in notice, to secure, examine or submit bid/proposal documents, vendor pre-qualification and other forms; specifications/ blueprints; other information; and for opening and reading of bids at date and time specified above.

Office of Chief Medical Examiner, 421 East 26th Street, 10th Floor, New York, NY 10016.

Althea Samuels (212) 323-1730; Fax: (646) 500-5548;

asamuels@ocme.nyc.gov

j14-27

CITYWIDE ADMINISTRATIVE **SERVICES**

MUNICIPAL SUPPLY SERVICES

AWARDS

Goods

WILLOUGHBY FIXTURES AND PARTS (BRAND SPECIFIC) – Competitive Sealed Bids – PIN# 8571200058 - AMT: \$3,001,364.06 – TO: Stat Plumbing Supply, Inc. dba Stat Supply, 1662 Utica Avenue, Brooklyn, NY 11234.

FITTINGS, WIRE ROPE - Competitive Sealed Bids PIN# 8571200405 – AMT: \$26,120.50 – TO: Barbato Nursery Corp., 1600 Railroad Avenue, Holbrook, NY 11741.

■ VENDOR LISTS

Goods

EQUIPMENT FOR DEPARTMENT OF SANITATION In accordance with PPB Rules, Section 2.05(c)(3), an acceptable brands list will be established for the following equipment for the Department of Sanitation:

A. Collection Truck Bodies

B. Collection Truck Cab Chassis

C. Major Component Parts (Engine, Transmission, etc.)

Applications for consideration of equipment products for inclusion on the acceptable brands list are available from: Mr. Edward Andersen, Procurement Analyst, Department of Citywide Administrative Services, Office of Citywide Procurement, 1 Centre Street, 18th Floor, New York, NY 10007. (212) 669-8509.

j5-d31

DESIGN & CONSTRUCTION

CONTRACT

■ SOLICITATIONS

Construction / Construction Services

WATER MAIN REPLACEMENT IN VARIOUS **LOCATIONS** – Competitive Sealed Bids PIN# 85012B0069 – DUE 07-10-12 AT 11:00 A.M. PROJECT NO: QED989/DDC PIN: 8502012WM0005C. Union Turnpike between 164th Street and Utopia Parkway, etc., Queens.

Experience Requirements. Apprenticeship participation requirements apply to this contract.

Bid documents are available at: http://www.nyc.gov/buildnyc This bid solicitation includes M/WBE participation goal(s) for subcontracted work. For the M/WBE goals, please visit our website at www.nyc.gov/buildnyc see "Bid Opportunities."
For more information about M/WBE certification, please call $311~{
m or}~{
m go}~{
m to}~{
m www.nyc.gov/getcertified}.$ Vendor Source ID#: 80302

Use the following address unless otherwise specified in notice, to secure, examine or submit bid/proposal documents, vendor pre-qualification and other forms; specifications/ blueprints; other information; and for opening and reading of bids at date and time specified above. Bid Document Deposit - \$35.00 per set. Company check or money order only. No cash accepted. Late bids will not be accepted. Department of Design and Construction, 30-30 Thomson Avenue, 1st Floor, Long Island City, NY 11101. Ben Perrone (718) 391-2200; Fax: (718) 391-2615.

☞ j18

ECONOMIC DEVELOPMENT CORPORATION

CONTRACTS

■ SOLICITATIONS

Goods & Services

WEST 125TH STREET STREETSCAPE IMPROVEMENT, CONSTRUCTION SERVICES - Public Bid - PIN# 1826-0004 - DUE 07-18-12 AT 11:00 A.M. - TheWest 125th Street Streetscape Improvements Project is located along West 125th Street from Marginal Street to just east of Old Broadway; West 126th Street from Broadway to Old Broadway; West 129th Street from Marginal Street to West 125th Street; and Broadway from West 129th Street to Tiemann Place., Manhattan. The project includes new street furniture such as new benches, bicycle racks; new landscaping items such as street trees and planter areas, new stone paving at public plazas, concrete sidewalks and curbs; new concrete roadway construction and asphalt roadway construction; new drainage items, water-main construction; new plaza lighting and street lighting; and new architectural lighting at the underside of the 12th Avenue MTA viaduct and at the bridge of MTA #1 train At this time, NYCEDC is soliciting bids for the construction of the proposed West 125th Street Streetscape Improvements.

The cost of the Bid package is \$150.00. The only form of payment accepted will be certified check or money order payable to NYCEDC.

This project is being funded with Federal transportation funds, through the New York State Department of Transportation and has Disadvantaged Business Enterprise ("DBE") participation goals.

NYCEDC, in accordance with Title VI of the Civil Rights Act of 1064, 78 Stat. 252, 42 U.S.C. 2000d to 2000d-4 and Title 49, Code of Federal Regulations, Department of Transportation, Subtitle A, Office of the Secretary, Part 21, Nondiscrimination in Federally - assisted programs of the Department of Transportation and Title 23 Code of Federal Regulations, Part 200, Title VI Program and Related Statutes, as amended, issued pursuant to such Act, hereby notifies all who respond to this NYCEDC IFB that it will affirmatively insure that in any contract entered into pursuant to this advertisement, DBEs will be afforded full opportunity to submit bids in response to this invitation and will not be discriminated against on the grounds of race, color, national origin, sex, age, disability/handicap and income status in consideration for an award.

All respondents will be required to submit a DBE Utilization Plan with their response. A list of certified DBEs can be found at http://biznet.nysucp.net/. Minority and Women Owned Business Enterprises ("M/WBE") are also encouraged

M/W/DBE Mobilization Loan Program: NYCEDC has established the M/W/DBE Mobilization Loan Program for M/WBEs and DBEs ("M/W/DBE") interested in working on NYCEDC construction projects. The M/W/DBE Mobilization Loan Program facilitates financing for short-term mobilization needs such as insurance, labor, supplies and equipment. Bidders/subcontractors are strongly encouraged to visit the NYCEDC website at www.nycedc.com/opportunitymwdbe to learn more about the

An optional pre-bid meeting is scheduled for Tuesday, June 26, 2012 at 2:00 P.M. Attendees are requested to meet at the NYCEDC home office at 110 William Street, NY 10038

Respondents may submit questions and/or request clarifications, with regards to the subject matter of the project, from NYCEDC no later than Friday, June 29, 2012 at 5:00 P.M. These questions should be directed to west125thstreetstreetscapeifb@nycedc.com. Any questions or requests for clarifications received after this date will not be answered. Answers to all questions will be posted Tuesday, July 10, 2012 to www.nycedc.com/IFB, so as to be available to all respondents, if NYCEDC determines that such answers provide material clarification to the Bid. Bids will be opened publicly at the office of NYCEDC at the date and time specified above.

Use the following address unless otherwise specified in notice, to secure, examine or submit bid/proposal documents, vendor pre-qualification and other forms; specifications/

blueprints; other information; and for opening and reading of bids at date and time specified above.

Economic Development Corp., 110 William Street, 6th Floor, New York, NY 10038. Maryann Catalano (212) 312-3969; Fax: (212) 312-3918:

west 125 th streets treets cape if b@nycedc.com

☞ j18

EDUCATION

CONTRACTS AND PURCHASING

■ SOLICITATIONS

Goods & Services

FLAGPOLE REPAIRS - Competitive Sealed Bids -PIN# B2046040 – DUE 07-17-12 AT 4:00 P.M. – The Contractor shall provide maintenance, repair and replacement of Flagpoles. If you cannot download this BID, please send an e-mail to VendorHotline@schools.nyc.gov with the BID number and title in the subject line of your e-mail. For all questions related to this BID, please send an e-mail to sepstei@schools.nyc.gov with the Bid number and title in the subject line of your e-mail.

There will be a pre-bid conference on Thursday, June 21st, 2012 at 10:30 A.M. at 65 Court Street, 12th Floor, Conference Room 1201, Brooklyn, NY 11201.

Bid Opening Date and Time: July 18th, 2012 at 11:00 A.M.

Use the following address unless otherwise specified in notice, to secure, examine or submit bid/proposal documents, vendor pre-qualification and other forms; specifications/ blueprints; other information; and for opening and reading of

bids at date and time specified above.

Department of Education, 65 Court Street, Room 1201,
Brooklyn, NY 11201. Vendor Hotline (718) 935-2300; Vendorhotline@schools.nyc.gov

☞ j18

GLASS AND SYNTHETIC LIGHTS – Competitive Sealed Bids – PIN# B2124040 – DUE 07-25-12 AT 4:00 P.M. – The Contractor shall provide all labor, materials and supervision required and necessary for the removal of old and damaged glass, and the installation of new glass and synthetic lights in windows, doors, transoms, stair partitions, and other broken glass. If you cannot download this BID, please send an e-mail to VendorHotline@schools.nyc.gov with the Bid number and title in the subject line of your e-mail. For all questions related to this BID, please send an e-mail to sepstei@schools.nyc.gov with the BID number and title in the subject line of your e-mail.

There will be a pre-bid conference on Thursday, June 21st, 2012 at 11:30 A.M. at 65 Court Street, 12th Floor, Conference Room 1201, Brooklyn, NY 11201.

Bid opening date and time: July 26th, 2012 at 11:00 A.M.

Use the following address unless otherwise specified in notice, to secure, examine or submit bid/proposal documents, vendor pre-qualification and other forms; specifications/ blueprints; other information; and for opening and reading of bids at date and time specified above.

Department of Education, 65 Court Street, Room 1201, Brooklyn, NY 11201. Vendor Hotline (718) 935-2300; vendor hot line@schools.nyc.gov

ENVIRONMENTAL PROTECTION

WASTEWATER TREATMENT

Services (Other Than Human Services)

EXTERMINATING SERVICES AT VARIOUS WPCP'S AND ASSOCIATED DEP FACILITIES, CITYWIDE -Competitive Sealed Bids – PIN# 826131317EXT DUE 07-10-12 AT 11:30 A.M. – CONTRACT 1317-EXT. Document Fee: \$40.00. There will be a pre-bid conference on 6/27/12 at 10:00 A.M. at the Hunts Point WPCP Administration Building, (718) 589-1300, 1270 Rayawa Avenue, Bronx, NY 10474. The Project Manager for this job is Robert Chasan, (718) 595-5030.

Use the following address unless otherwise specified in notice, to secure, examine or submit bid/proposal documents, vendor pre-qualification and other forms; specifications/ blueprints; other information; and for opening and reading of bids at date and time specified above. Department of Environmental Protection, 59-17 Junction

Boulevard, 17th Floor, Flushing, NY 11373. Greg Hall (718) 595-3236; ghall@dep.nyc.gov

☞ j18

HEALTH AND HOSPITALS CORPORATION

The New York City Health and Hospitals Corporation is regularly soliciting bids for supplies and equipment at its Central Purchasing Offices, 346 Broadway, New York City, Room 516, for its Hospitals and Diagnostic and Treatment Centers. All interested parties are welcome to review the bids that are posted in Room 516 weekdays between 9:00 a.m. and 4:30 p.m. For information regarding bids and the bidding process, please call (212) 442-4018. j1-d31

■ SOLICITATIONS

SALES BID 2007 FORD TRUCK - Competitive Sealed Bids - PIN# 1-5511200023 - DUE 07-06-12 AT 2:00 P.M.

Use the following address unless otherwise specified in notice, to secure, examine or submit bid/proposal documents, vendor pre-qualification and other forms; specifications/ blueprints; other information; and for opening and reading of bids at date and time specified above.

Sea View Hospital, 460 Brielle Avenue, Room 134, Staten Island, NY 10314. Pedro Irizarry (718) 317-3375; pedro.irizarry@seaviewsi.nychhc.org

☞ j18

HEALTH AND MENTAL HYGIENE

AGENCY CHIEF CONTRACTING OFFICER

SOLICITATIONS

Human/Client Services

NEW YORK/NY III SUPPORTED HOUSING CONGREGATE – Competitive Sealed Proposals – Judgment required in evaluating proposals -

PIN# 81608PO076300R0X00-R – DUE 09-18-12 AT 4:00 P.M. – The Department is issuing a RFP to establish 3,000 units of citywide supportive housing in newly constructed or rehabilitated single-site buildings for various homeless populations pursuant to the New York III Supported Housing agreement. The subject RFP will be open-ended and proposals will be accepted on an on-going basis. The RFP is available on-line at

http://www.nyc.gov/html/doh/html/acco/acco-rfp-nynycongregate-20070117-form.shtml. A pre-proposal conference was held on March 6, 2007 at 2:00 P.M. at 125 Worth Street, 2nd Floor Auditorium, New York, N.Y. Any questions regarding this RFP must be sent in writing in advance to Contracting Officer at the above address or e-mailed to the above address. All proposals must be hand delivered at the Agency Chief Contracting Officer, Gotham Center, CN#30A, 42-09 28th Street, 17th Floor, Queens, NY 11101-4132, no later than September 18, 2012.

As a minimum qualification requirement for (1) the serious and persistent mentally ill populations, the proposer must be incorporated as a not-for-profit organization, and (2) for the young adult populations, the proposer must document site control and identify the source of the capital funding and being used to construct or renovate the building.

Use the following address unless otherwise specified in notice, to secure, examine or submit bid/proposal documents, vendor pre-qualification and other forms; specifications/blueprints; other information; and for opening and reading of bids at date and time specified above.

Health and Mental Hygiene, ACCO, Gotham Center, CN#30A,

Health and Mental Hygiene, ACCO, Gotham Center, CN#30A, 42-09 28th Street, 17th Floor, Queens, NY 11101-4132. Huguette Beauport (347) 396-6633; hbeaupor@health.nyc.gov

a6-s17

HOUSING AUTHORITY

GENERAL SERVICES

SOLICITATIONS

Goods and Services

GSD_ASBESTOS BULK SAMPLE ANALYSIS AND REPORTS – Small Purchase – PIN# 29667 – DUE 06-29-12 AT 10:00 A.M. - Various Developments in all Five (5) Boroughs. This contract is meant to be a quality control measure against such laboratory analysis of NYCHA asbestos bulk sample contracts. Due to the potential organizational conflict of interest, any contractor that currently holds a NYCHA contract for laboratory analysis of asbestos bulk samples will not be eligible to bid on, and/or be awarded this contract."

* This contract is meant to be a quality control measure against such laboratory analysis of NYCHA asbestos bulk sample contracts. Due to the potential organizational conflict of interest, any contractor that currently holds a NYCHA contract for laboratory analysis of asbestos bulk samples will not be eligible to bid on, and/or be awarded this contract.*

Please ensure that bid response includes documentation as required and attached/included in electronic bid proposal submittal. Failure to comply will result in your bid being deemed non-responsive.

Interested firms may obtain a copy on the NYCHA's website: Http://www.nyc.gov/nychabusiness Click on "Doing Business With NYCHA". Vendors are instructed to access the "Selling Goods and Services to NYCHA" link; then click on "Getting Started" to access and create a log-in. Upon access, reference applicable RFQ number per solicitation ID.

Vendors electing to obtain a non-electronic bid (paper document) will be subject to a \$25.00 non-refundable fee; payable to NYCHA by USPS-Money Order/Certified Check only, for each RFQ document(s) requested. Remit payment to NYCHA Finance at 90 Church Street, 6th Floor, obtain receipt (*) and present it to 12th Floor, General Services Procurement Group. A bid package will be generated at time of request. Note (*): Vendor/Supplier submitting sealed non-electronic ("paper") bids must include a copy of your receipt/proof of purchase.

Use the following address unless otherwise specified in notice, to secure, examine or submit bid/proposal documents, vendor pre-qualification and other forms; specifications/ blueprints; other information; and for opening and reading of bids at date and time specified above.

Housing Authority, 90 Church Street, 12th Floor, New York, NY 10007. Sabrina Steverson (212) 306-6771; sabrina.steverson@nycha.nyc.gov.

☞ j18

GSD_ADMINISTRATION OF NYCHA'S PARKING PERMIT PROGRAM – Request for Proposals – PIN# 29664 – DUE 07-20-12 AT 2:00 P.M. - NYCHA seeks the services of a service provider in connection with NYCHA's parking permit program, to provide services which shall generally include, but shall not be limited to, processing parking applications and receipts of payments, responding to customer inquiries, entering and maintaining data in a computerized system, issuing parking stickers, maintaining waiting lists, and ensuring and enforcing compliance with the NYCHA parking permit regulations and processes of the 220 Developments with parking facilities to be evaluated in

connection with this RFP. In order to be considered, each proposer must evidence at least five (5) years of previous experience in providing the same or similar as those outlined in Section II (2.2), Scope of Services.

A Proposers' Conference will be held at 10:00 A.M., Thursday, June 28, 2012 in the Ceremonial Room located at 90 Church Street, 5th Floor, New York, NY 10007. Attendance is strongly encouraged. Proposers must RSVP to the Solicitation Coordinator by Monday, June 25, 2012 at 4:30 P.M. Proposers must submit any questions in writing for the Proposers' Conference to the Solicitation Coordinator, Melvin Akerman, via e-mail Melvin.Akerman@nycha.nyc.gov (c:Sunny.Philip@nycha.nyc.gov) or delivered to NYCHA, General Services Department, 90 Church Street, 12th Floor, New York, NY 10007 in an envelope marked "Proposers' Conference Questions, Administration of NYCHA's Parking Permit Program, RFP# 29664" by Monday, June 25, 2012 at 4:30 P.M. All questions posed and NYCHA's responses will be shared with all the Proposers receiving this RFP through NYCHA's Advanced Procurement System. The Proposer must include a representative's name, telephone number and email address with their written question(s). Proposers will be permitted to ask additional questions at the Proposers' Conference.

In the event that a Proposer has a question in regard to this RFP, they should be submitted by email to NYCHA's Solicitation Coordinator at Melvin.Akerman@nycha.nyc.gov no later than July 9, 2012 at 2:00 P.M. The subject line of the e-mail must clearly denote the title of the RFP for which questions are being asked. The proposer must include with the written questions the name, title and telephone number of the individual to whom responses to the Proposers' questions should be given. All questions and answers will be shared with all the Proposers receiving this RFP.

Proposers electing to obtain a non-electronic paper document will be subject to a \$25.00 non-refundable fee; payable to NYCHA by USPS-Money Order/Certified Check only for each set of RFP documents requested. Remit payment to NYCHA Finance Department at 90 Church Street, 6th Floor; obtain receipt and present it to 12th Floor, General Services Procurement Group. A RFP package will be generated at time of request. Proposers should refer to Section- III.1 Proposal Packaging and Submission Requirements and IV. Proposal Content Requirements, of this RFP for details on the submission procedures and requirements. Electronic Responses are not permissible. Each proposer is required to submit one (1) signed original and six (6) copies of its proposal package, which includes all items require by Section IV.1 to: NYCHA, General Services Dept., 90 Church St., 12th Fl., New York, NY 10007, Attn: Melvin Akerman, Solicitation Coordinator-RFP# 29664.

Interested firms may obtain a copy on the NYCHA's website: Http://www.nyc.gov/nychabusiness Click on "Doing Business With NYCHA". Vendors are instructed to access the "Selling Goods and Services to NYCHA" link; then click on "Getting Started" to access and create a log-in. Upon access, reference applicable RFQ number per solicitation ID.

Proposers failure to respond in accordance to III.1 Proposal Package and Submission Requirements will be deemed non-responsive.

Use the following address unless otherwise specified in notice, to secure, examine or submit bid/proposal documents, vendor pre-qualification and other forms; specifications/ blueprints; other information; and for opening and reading of bids at date and time specified above. Housing Authority, 90 Church Street, 12th Floor, New York, NY 10007. Melvin Akerman (212) 306-4364; melvin.akerman@nycha.nyc.gov

☞ j18

PARKS AND RECREATION

SOLICITATIONS

Goods & Services

MEDIEVAL FESTIVAL – Sole Source – Available only from a single source - PIN# 84612S0020 – DUE 06-25-12 AT 5:00 P.M. – Department of Parks and Recreation intends to enter into a sole source negotiation with Washington Heights and Inwood Development Corporation to develop and conduct the Medieval Festival at Fort Tryon Park. Any firm that would like to express their interest in providing services for similar projects in the future may do so by joining the City Bidders list by filling out the NYC-FMS vendor enrollment application available on-line at "NYC.gov/selltonyc" and in hard copy by calling the Vendor Enrollment Center at (212) 856-1680.

Use the following address unless otherwise specified in notice, to secure, examine or submit bid/proposal documents, vendor pre-qualification and other forms; specifications/ blueprints; other information; and for opening and reading of bids at date and time specified above.

Parks and Recreation 24 West 61st Street 3rd Floor NV.

Parks and Recreation, 24 West 61st Street, 3rd Floor, NY, NY 10023. Oishi Ahmed (212) 830-7964; oishi.ahmed@parks.nyc.gov i13-19

CONTRACT ADMINISTRATION

SOLICITATIONS

Construction / Construction Services

PLANTING OF NEW AND REPLACEMENT STREET
TREES – Competitive Sealed Bids – DUE 07-11-12 AT 10:30 A.M.
PIN# 8462012Q000C03 - Contract QG-412M PLaNYC CB1-6
PIN# 8462012Q000C04 - Contract QG-512M PLaNYC

CB 7-9 and 11

PIN# 8462012R000C02 - Contract RG-112M PLaNYC CB 1-3 PIN# 8462012X000C05 - Contract XG-312M PLaNYC CB 1-8

In Community Boards 1-6, Borough of Queens, known as Contract #QG-412M PLaNYC. E-PIN: 84612B0113. In Community Boards 7-9 and 11, Borough of Queens, known as Contract #QG-512M PLaNYC. E-PIN: 84612B0114.

In Community Boards 1-3, Borough of Staten Island, known as Contract #RG-112M PLaNYC. E-PIN: 84612B0116. In Community Boards 1-8, Borough of The Bronx, known as Contract #XG-312M PLaNYC. E-PIN: 84612B0110.

Bid documents are available for a fee of \$25.00 in the Blueprint Room, Room #64, Olmsted Center, from 8:00 A.M. to 3:00 P.M. The fee is payable by Company check or money order to the City of NY, Parks and Recreation. A separate check/money order is required for each project. The Company name, address and telephone number as well as the project contract number must appear on the check/money order. Bidders should ensure that the corret company name, address, telephone and fax numbers are submitted by your company/messenger service when picking up bid documents.

Use the following address unless otherwise specified in notice, to secure, examine or submit bid/proposal documents, vendor pre-qualification and other forms; specifications/ blueprints; other information; and for opening and reading of bids at date and time specified above. Parks and Recreation, Olmsted Center, Room 64, Flushing Meadows Corona Park, Flushing, NY 11368.

Juan Alban (718) 760-6771; Juan.Alban@parks.nyc.gov

☞ j18

TRANSPORTATION

TRAFFIC

■ SOLICITATIONS

Construction Related Services

FURNISHING, INSTALLATION OR REMOVAL OF ELECTRICAL TRAFFIC SIGNAL EQUIPMENT TO CONTROL TRAFFIC, IN THE FIVE BOROUGHS – Competitive Sealed Bids – PIN# 84112MBTR622 – DUE 07-13-12 AT 11:00 A.M. – A printed copy of the solicitation can also be purchased. A deposit of \$50.00 is required for the specifications book in the form of a certified check or money order payable to: New York City Department of Transportation. No cash accepted. Company address, telephone and fax numbers are required when picking up

A pre-bid meeting (optional) will be held on June 22, 2012 at 10:00 A.M. at 34-02 Queens Blvd., 2nd Floor Conference Room, Long Island City, N.Y. For additional information, please contact Frank Caiazzo at (718) 786-4061.

Use the following address unless otherwise specified in notice, to secure, examine or submit bid/proposal documents, vendor pre-qualification and other forms; specifications/ blueprints; other information; and for opening and reading of bids at date and time specified above.

Department of Transportation, Office of the Agency Chief Contracting Officer, Contract Management Unit, 55 Water Street, Ground Floor, New York, NY 10041.

Bid Window (212) 839-9435.

☞ j18

TRAFFIC AND PLANNING

SOLICITATIONS

 $Services\ (Other\ Than\ Human\ Services)$

CITY OF NEW YORK PARKING SYSTEM PRIVATE MANAGEMENT AGREEMENT – Request for Qualifications – PIN# 84112PMA – DUE 07-31-12 AT 3:00 P.M. – The proposed Request for Qualifications is to seek statements of qualifications from companies in order to establish a Pre-Qualified List (PQL) who may compete for a potential City of New York Parking System Private Management Agreement. DOT's intent in developing a Pre-Qualified List is to establish a list of competent and experienced firms for a potential PMA procurement, consistent with the overall policies, goals, and requirements of the City.

Request for Qualification can be downloaded free of charge from the City Record Website at http://a856-internet.nyc.gov/nycvendoronline/home.asp

A printed copy of the Request for Qualifications can also be obtained.

Use the following address unless otherwise specified in notice, to secure, examine or submit bid/proposal documents, vendor pre-qualification and other forms; specifications/ blueprints; other information; and for opening and reading of bids at date and time specified above.

Department of Transportation, Office of the Agency Chief Contracting Officer, Contract Management Unit, 55 Water Street, Ground Floor, New York, NY 10041. Hours 9:00 A.M. - 3:00 P.M. Bid Window (212) 839-9435; parkingRFQ@dot.nyc.gov

j13-19

TRIBOROUGH BRIDGE & TUNNEL AUTHORITY

SOLICITATIONS

Construction / Construction Services
CONCRETE REPAIRS TO THE BRONX ANCHORAGE

AND INSTALLATION OF A DEHUMIDIFICATION SYSTEM IN THE BRONX AND QUEENS ANCHORAGE CHAMBERS AT THE BRONX WHITESTONE BRIDGE – Competitive Sealed Bids – PIN# BW97BW97B000 – DUE 07-19-12 AT 3:00 P.M. – A site tour is scheduled for 06/22/12 at 11:00 A.M. Please contact Harold Booth, Contract Manager at (646) 376-0034 or send an email to HBooth@mtabt.org no later than 48 hours prior to tours.

Use the following address unless otherwise specified in notice, to secure, examine or submit bid/proposal documents, vendor pre-qualification and other forms; specifications/ blueprints; other information; and for opening and reading of bids at date and time specified above.

Triborough Bridge and Tunnel Authority, 2 Broadway, 24th Floor, New York, NY 10004. Victoria Warren (646) 252-7092; Fax: (646) 252-7077; vprocure@mtabt.org

☞ j18

AGENCY RULES

BUILDINGS

■ NOTICE

NOTICE OF ADOPTION OF RULE

NOTICE IS HEREBY GIVEN, pursuant to the authority vested in the Commissioner of the Department of Buildings by Section 643 of the New York City Charter and in accordance with Section 1043 of the Charter, that the Department of Buildings hereby adopts the amendments to section 102-01 of subchapter B of Chapter 100 of Title 1 of the Official Compilation of the Rules of the City of New York, regarding classification of violations for concrete washout water and unsafe facades.

This rule was first published on May 2, 2012 and a public hearing thereon was held on June 1, 2012.

Dated: June 11, 2012 New York, New York

Robert D. LiMandri Commissioner

STATEMENT OF BASIS AND PURPOSE

The rule amendments are pursuant to the authority of the Commissioner of Buildings under Sections 643 and 1043(a) of the New York City Charter and Article 302 of the Administrative Code.

The amendments:

- Change the title of the section to reflect new classifications of violations.
- Add a new charge for violation of Local Law 70 of 2011 governing concrete washout water, which will take effect on July 1, 2012. This local law regulates wastewater generated from the rinsing of equipment used to mix, transport, convey, and/or place concrete. The failure to perform proper concrete washout procedures would damage the City's environment, sewers and drains.
- Add a new charge when a registered design professional fails to immediately notify the Department when there is an unsafe condition in a façade. When the Department is not immediately notified, the unsafe conditions may present a risk to public safety. The amendment would classify this charge as an Immediately Hazardous (Class 1) violation.
- Add a new charge for failure to secure public safety when there is an unsafe condition in a façade. When unsafe conditions are reported by the registered design professional to the Department and the owner, the owner must take immediate steps to remedy the conditions and take required measures to protect the public from the unsafe conditions. The Department believes that the lack of these safety measures presents an immediate danger to the public. Therefore, the amendment would classify this charge as an Immediately Hazardous (Class 1).
- Add a new charge for removal of public protection from unsafe façade without approval from the Department. Where required safety measures are already in place for unsafe façades, Department rules require Department permission before removing the protection to ensure public safety.

"Shall" and "must" denote mandatory requirements and may be used interchangeably in the rules of this department, unless otherwise specified or unless the context clearly indicates otherwise.

New matter <u>underlined</u>; deleted matter is [in brackets].

Section 1. The title of section 102-01 of subchapter B of chapter 100 of Title 1 of the Rules of the City of New York is amended to read as follows:

\$102-01 Violation [reclassification] $\underline{\text{classification}}$ and certification of correction.

§2. Subdivision (j) of section 102-01 is amended by adding, in numerical order, new entries relating to Sections 28-302.3 and 28-302.5 of the New York City Administrative Code and BC 3303.15 of the New York City Building Code, as follows:

Section of Law	Classification	Violation Description
BC 3303.15	Class 2	Failure to perform proper concrete washout water procedures
28-302.3	Class 1	<u>Failure to immediately</u> <u>notify the department of</u> <u>unsafe façade condition(s)</u>
<u>28-302.5</u>	Class 1	<u>Failure to take required</u> <u>measures to secure public</u> <u>safety – unsafe façade</u>
1 RCNY 103-04 (b)(5)(iii)	Class 2	Removal of public protection from unsafe façade without approval from the department

j18

TAXI AND LIMOUSINE COMMISSION

NOTICE

Notice of Promulgation of Rules

Notice is hereby given in accordance with section 1043(b) of the Charter of the City of New York ("Charter") that the Taxi and Limousine Commission ("TLC") promulgates rules changing the maximum horsepower allowed for vehicles operating with alternative fuel medallions.

These rules are promulgated pursuant to sections 1043 and 2303(b) of the Charter and section 19-503 of the Administrative Code of the City of New York.

On May 31, 2012, a public hearing was held by the TLC at the TLC's offices at 33 Beaver St., 19th Floor, New York, New York. These rules were approved at the hearing on May 31. These rules will take effect 30 days after publication.

Statement of Basis and Purpose of Proposed Rule

This proposed rule amends the Taxi and Limousine Commission's taxicab vehicle specifications by increasing the maximum horsepower allowed for vehicles operating with alternative fuel medallions. Specifically, the proposed rule increases from 290 to 295 the maximum allowable horsepower of hybrid-electric vehicles used with alternative fuel medallions.

This change qualifies the 2012 Lexus RX 450H as eligible for taxicab service, which increases the vehicle options for taxicab owners, diversifies the existing taxicab fleet, and suits the needs of taxicab drivers who, as the TLC knows, spend many hours in their cars.

New material is underlined.

[Material inside brackets indicates deleted material.]

Section 67-05(f) of Title 35 of the Rules of the City of New York is amended to read as follows:

§67-05 Standard Taxicab Specifications for Alternative Fuel Medallions

An Alternative Fuel Medallion can be used with a vehicle that complies with this Rule and is a Hybrid Electric Vehicle or is powered by compressed natural gas.

(f) Engine Size. The vehicle may not be equipped with an engine in which the maximum horsepower exceeds [290] 295. The horsepower of a hybrid-electric vehicle is determined by combining the electric power and the internal combustion power of the vehicle's engine.

☞ j18

SPECIAL MATERIALS

HEALTH AND MENTAL HYGIENE

NOTICE

NOTICE OF THE ESTABLISHMENT OF MOBILE FOOD VENDOR PERMIT WAITING LISTS BY THE NEW YORK CITY DEPARTMENT OF HEALTH AND MENTAL HYGIENE

On Friday, August 10, 2012, the Department of Health and Mental Hygiene (DOHMH) will establish, utilizing a random selection process, five (5) separate waiting lists for Green Cart permits — two-year, full-term mobile food vendor unit permits authorizing the holders thereof to sell only raw, whole fresh fruits and vegetables within designated areas of the City — for the Bronx, Brooklyn, Manhattan, Queens and Staten Island.

Application packages with detailed instructions for inclusion in the selection process for the Green Cart permit waiting lists may be obtained via the internet at www.nyc.gov/greencarts, by calling 311, or in person at the New York City Department of Consumer Affairs Licensing Center, located at 42 Broadway, 5th Floor, New York, New York 10004, Monday through Friday from 9:00 AM to 5:00 PM.

In order to be eligible for inclusion in the selection process to establish these waiting lists, the applicant must have a valid mobile food vendor license (ID badge) issued by the Department of Health and Mental Hygiene on or before Tuesday, July 31, 2012, and the applicant must submit a completed waiting list application form by mail only to the address listed on the application form with a postmark dated on or before Tuesday, July 31, 2012.

All eligible waiting list applications will secure a waiting list position.

In accordance with Local Law No. 9 of 2008, preference or priority for a waiting list position will be given to those applicants who are members of a "preference category" listed in Local Law No.9. This preference or priority will be established by the giving of additional points to those applicants who are:

- already on an existing DOHMH mobile food
- vending permit waiting listUnited States veterans
- disabled persons

Applicants who do not belong to a preference category/ priority group will secure a waiting list position after those who belong to a preference category/priority group.

For each borough list, all applications will be randomly assigned a number on each waiting list. Preference category/priority group applicants will be randomized separately and prioritized accordingly. If the applicant secures a waiting list position based upon a claim of being in one or more of the preference categories/priority groups mentioned above, the applicant will have to provide proof of such claim when the applicant is notified to apply for the Green Cart permit. If an applicant fails to do so, he or she will be disqualified from all Green Cart waiting lists.

<u>Mobile Food Vendor License Applications:</u> Application packages for a mobile food vendor operator's license (ID

badge) may also be obtained via the internet at www.nyc.gov/greencarts, by calling 311, or in person at the New York City Department of Consumer Affairs Licensing Center, located at 42 Broadway, 5th Floor, New York, New York 10004, Monday through Friday from 9:00 A.M. to 5:00 P.M. Interested persons should allow at least twenty-five (25) business days to receive the necessary tax documentation and register for and pass the Department's "Mobile Food Vendor Food Protection Course", both of which are required prior to applying for a mobile food vending license.

☞ j18-22

HOUSING PRESERVATION & DEVELOPMENT

NOTICE

REQUEST FOR COMMENT REGARDING AN APPLICATION FOR A CERTIFICATION OF NO HARASSMENT

Notice Date: June 11, 2012

Property: Address

To: Occupants, Former Occupants, and Other Interested Parties

107 West 120th Street, Manhattan 55/12 May 2, 2009 to Present 2032 5th Avenue, Manhattan 56/12 May 10, 2009 to Present 319 West 112th Street, Manhattan 58/12 May 18, 2009 to Present 257 West 134th Street, Manhattan 59/12 May 21, 2009 to Present 85 Irving Place, Manhattan 60/12 May 21, 2009 to Present a/k/a 18 Gramercy Pk. So. 130 West 127th Street, Manhattan 62/12 May 23, 2009 to Present

Application # Inquiry Period

270 Clifton Place, Brooklyn 61/12 May 22, 2009 to Present

Authority: SRO, Administrative Code §27-2093

Before the Department of Buildings can issue a permit for the alteration or demolition of a single room occupancy multiple dwelling, the owner must obtain a "Certification of No Harassment" from the Department of Housing Preservation and Development ("HPD") stating that there has not been harassment of the building's lawful occupants during a specified time period. Harassment is conduct by an owner that is intended to cause, or does cause, residents to leave or otherwise surrender any of their legal occupancy rights. It can include, but is not limited to, failure to provide essential services (such as heat, water, gas, or electricity), illegally locking out building residents, starting frivolous lawsuits, and using threats or physical force.

The owner of the building identified above has applied for a Certification of No Harassment. If you have any comments or evidence of harassment at this building, please notify HPD at CONH Unit, 100 Gold Street, 3rd Floor, New York, NY 10038 by letter postmarked not later than 30 days from the date of this notice or by an in-person statement made within the same period. To schedule an appointment for an in-person statement, please call (212) 863-5277, (212) 863-8211 or (212) 863-8298.

j11-18

REQUEST FOR COMMENT REGARDING AN APPLICATION FOR A CERTIFICATION OF NO HARASSMENT

Notice Date: June 11, 2012

To: Occupants, Former Occupants, And Other Interested Parties

Property: AddressApplication #Inquiry Period295 North 7th Street, Brooklyn63/12October 4, 2004 to Present

Authority: Greenpoint-Williamsburg Anti-Harassment Area, Zoning Resolution §§23-013, 93-90

Before the Department of Buildings can issue a permit for the alteration or demolition of a multiple dwelling in certain areas designated in the Zoning Resolution, the owner must obtain a "Certification of No Harassment" from the Department of Housing Preservation and Development ("HPD") stating that there has not been harassment of the building's lawful occupants during a specified time period. Harassment is conduct by an owner that is intended to cause, or does cause, residents to leave or otherwise surrender any of their legal occupancy rights. It can include, but is not limited to, failure to provide essential services (such as heat, water, gas, or electricity), illegally locking out building residents, starting frivolous lawsuits, and using threats or physical force.

The owner of the building identified above has applied for a Certification of No Harassment. If you have any comments or evidence of harassment at this building, please notify HPD at CONH Unit, 100 Gold Street, 3rd Floor, New York, NY 10038 by letter postmarked not later than 30 days from the date of this notice or by an in-person statement made within the same period. To schedule an appointment for an in-person statement, please call (212) 863-5277, (212) 863-8211 or (212) 863-8298.

j11-18

MAYOR'S OFFICE OF ENVIRONMENTAL REMEDIATION

NOTICE

The New York City Office of Environmental Remediation (OER) has received a NYC Voluntary Cleanup Program (VCP) application from Fuertes Gunhill Road, LLCC for a

site located at 801-849 and 881-885 East Gunhill Road, Block 4670, and Lots 2 and 5 in Williamsbridge section of Bronx, New York. Site No. 12CVCP065X is assigned to this project.

Information regarding this site, including the site cleanup plan, can be found at:

http://www.nyc.gov/html/oer/html/repository/RBronx.shtml

The public comment period on the cleanup plan ends on July 10, 2012. Please send comments to Shaminder Chawla, NYC OER, 253 Broadway, 14th Fl., New York, NY 10007 or to shaminderc@dep.nyc.gov

The New York City Office of Environmental Remediation

(OER) has received a NYC Voluntary Cleanup Program (VCP) application from North 7th Management, LLC for a site located at 247-251 North 7th, 253-255 North 7th street and 248 North 8th Street, Block 2322, and Lots 30, 28, 11 and 10 in Williamsburg section of Brooklyn, New York. Site No. 12CVCP063K is assigned to this project.

Information regarding this site, including the site cleanup plan, can be found at:

http://www.nyc.gov/html/oer/html/repository/RBrooklyn.shtml

The public comment period on the cleanup plan ends on July 11, 2012. Please send comments to Shaminder Chawla, NYC OER, 253 Broadway, 14th Fl., New York, NY 10007 or to shaminderc@dep.nyc.gov

The New York City Office of Environmental Remediation (OER) has received a NYC Voluntary Cleanup Program (VCP) application from Equity One Inc. for a site located at 189 West 230th Street, Block 3266, and Lot 13 in Kingsbridge section of Bronx, New York. Site No. 12CVCP062X is assigned to this project.

Information regarding this site, including the site cleanup plan, can be found at: http://www.nyc.gov/html/oer/html/repository/RBronx.shtml

The public comment period on the cleanup plan ends on July 12, 2012. Please send comments to Shaminder Chawla, NYC OER, 253 Broadway, 14th Fl., New York, NY 10007 or to shaminderc@dep.nyc.gov

The New York City Office of Environmental Remediation (OER) has received a NYC Voluntary Cleanup Program (VCP) application from 856 East 213 Associates, LLC. for a site located at 856 East 213th Street, Block 4671, and Lot 64 in Williamsbridge section of Bronx, New York. Site No. 12CVCP061X is assigned to this project.

Information regarding this site, including the site cleanup plan, can be found at:

 $\underline{http:/\!/www.nyc.gov/\!html/oer/\!html/repository/\!RBronx.shtml}$ The public comment period on the cleanup plan ends on July 12, 2012. Please send comments to Shaminder Chawla, NYC OER, 253 Broadway, 14th Fl., New York, NY 10007 or to $\underline{shaminderc@dep.nyc.gov}$

SPECIAL MATERIALS

CHANGES IN PERSONNEL

		C	оммпитт	Y COLLEGE (KINGSB	OPO)		
		C		RIOD ENDING 05/25			
			TITLE	KIOD ENDING 03/23	/ 12		
NAME			NUM	SALARY	ACTION	PROV	EFF DATE
SILVERIO-LANGON	JOSELVN		04625	\$13.2720	APPOINTED	YES	05/06/12
SINGER	RACHEL		04097	\$122055.0000	RETIRED	YES	05/19/12
VELASCO	ANDREA		04689	\$329.8500	APPOINTED	YES	05/06/12
WILLIAMS	OCTAVIOU		04861	\$29962.0000	RESIGNED	YES	05/06/12
WRIGHT	ANN	U	04689	\$247.3875	APPOINTED	YES	04/22/12
WRIGHT	MELISSA	K	10102	\$12.1800	APPOINTED	YES	03/02/12
		C	OMMUNIT	Y COLLEGE (MANHAT	TAN)		
			FOR PE	RIOD ENDING 05/25	/12		
			TITLE	·	•		
NAME			NUM	SALARY	ACTION	PROV	EFF DATE
AIZKALNS	LAURA	M	04625	\$42.0000	APPOINTED	YES	04/17/12
ANAGBOSA	OGOCHUKW	J	10102	\$9.8500	APPOINTED	YES	05/02/12
BRAGA	FE	В	04294	\$55.3560	DECREASE	YES	05/06/12
BRILLHART	SUSAN	J	04294	\$180.1485	INCREASE	YES	05/06/12
CHANDLER	MARK	C	04625	\$96.0000	APPOINTED	YES	05/03/12
CHARLES	AISHA	N	10102	\$9.8500	APPOINTED	YES	05/02/12
CHARLES	KETSIA		10102	\$9.8500	APPOINTED	YES	05/02/12
CHEN	LING		04607	\$148.6670	INCREASE	YES	05/06/12
DAVIS	CHAUNTE	E	10102	\$11.0000	APPOINTED	YES	05/14/12
GALAGEDARA	PIYAL		10102	\$10.9900	RESIGNED	YES	03/20/12
GAYEN	TAPOSH	K	04293	\$67.9935	DECREASE	YES	05/06/12
GINESE	JOSEPH		04099	\$61903.0000	APPOINTED	YES	05/13/12
GLISSON	LANE		04090	\$51195.0000	APPOINTED	YES	05/16/12
GLISSON	LANE		04689	\$38.9100	APPOINTED	YES	05/01/12
GRAHAM	TAMEKA		04841	\$11.4700	RESIGNED	YES	08/01/11
JOHN	MICHELLE		10102	\$9.8500	INCREASE	YES	05/02/12
KAAYA	NICHOLAS	F	10102	\$9.8500	DECREASE	YES	05/02/12
KELLY	MARY		04294	\$79.4290	APPOINTED	YES	03/25/12
LIN	TAMMY		10102	\$10.2400	RESIGNED	YES	02/01/11
LYNCH	TENESHA		04099	\$51195.0000	APPOINTED	YES	05/06/12
MAHADESWARASWAM	CHANDANA		04625	\$42.0000	APPOINTED	YES	04/28/12
MARTE	RIKELMI		10102	\$9.8500	RESIGNED	YES	04/01/12
RIVERA	JANNET		04071	\$46328.0000	APPOINTED	YES	05/13/12
ROSSER	JONATHAN		04075	\$60067.0000	APPOINTED	YES	05/13/12
SOMERVILLE	LEIGH	Α	04625	\$42.0000	APPOINTED	YES	04/20/12
WILSON	AMANDA	M	04625	\$42.0000	APPOINTED	YES	04/17/12

			FOR PER	TOD ENDING 05/2	5/14		
			TITLE				
NAME			_NUM_	SALARY	ACTION	PROV	EFF DATE
BEDUS	KATARZYN	ſ	10102	\$16.0000	RESIGNED	YES	05/17/12
CUSTODIO	MAYI		10102	\$9.8500	APPOINTED	YES	05/01/12
GUZMAN	ROBERT	Α	10102	\$14.6400	APPOINTED	YES	09/08/11
ISAAC	MARC	E	04875	\$25.5600	APPOINTED	YES	05/14/12
ISAAC	MARC	E	04875	\$25.5600	APPOINTED	YES	05/14/12
LABRADOR	COLETTE	R	04097	\$74346.0000	RESIGNED	YES	05/20/12
OSBORNE	SHAVOHN	C	10102	\$10.2400	APPOINTED	YES	05/09/12
PERALTA	ILSE		10102	\$9.8500	APPOINTED	YES	05/01/12
SOLOMON	SAFIYA	A	04099	\$42873.0000	APPOINTED	YES	05/06/12
TURNER	LINDA		04689	\$38.9100	APPOINTED	YES	05/07/12

COMMUNITY COLLEGE (HOSTOS)

COMMUNITY COLLEGE (LAGUARDIA)							
			FOR PER	IOD ENDING 05/25	/12		
			TITLE				
NAME			NUM	SALARY	ACTION	PROV	EFF DATE
AHMED	ZAKARIA		04601	\$25.6000	APPOINTED	YES	05/17/12
BELLISSIMO	ANDREA	J	10102	\$18.0000	APPOINTED	YES	05/17/12
BELLISSIMO	ANDREA	J	10102	\$18.0000	APPOINTED	YES	05/07/12
BELLO	VICKI		10102	\$15.0000	APPOINTED	YES	04/26/12
BENJAMIN	NATASHA	A	10102	\$15.0000	APPOINTED	YES	05/01/12
CHAN	CHARLENE	H	10102	\$18.0000	APPOINTED	YES	05/07/12
CUERVO	MARIA		04865	\$42683.0000	RETIRED	NO	05/01/12
DOODNAUTH	BRANDAN		10102	\$10.0000	APPOINTED	YES	04/23/12
GOLDOFSKY	ZAHAVA	T	10102	\$18.0000	APPOINTED	YES	05/07/12
HERRERA	ALEJANDR		10102	\$15.0000	APPOINTED	YES	04/18/12
KHAN	ASHFAQ	M	10102	\$13.9200	APPOINTED	YES	04/26/12
LAI	HEI MEI		10102	\$10.0000	APPOINTED	YES	05/07/12
MCCANTS	ANDREW		10102	\$10.0000	APPOINTED	YES	04/30/12
MOROCHO QUITO	CARLOS	F	10102	\$10.9900	APPOINTED	YES	05/14/12
OSKARBSKA	KATARZYN	P	10102	\$18.0000	APPOINTED	YES	05/07/12
PENA	KIMBERLY	M	10102	\$10.0000	APPOINTED	YES	04/23/12
PINCHASOV	ROBI CHA		10102	\$10.3600	APPOINTED	YES	05/01/12
POTTINGER-FRANC	SASHEEN	P	04058	\$36795.0000	APPOINTED	YES	04/15/12
RADKAR	RADHA	A	10102	\$12.4800	APPOINTED	YES	04/14/12
RIES	NICOLAS		10102	\$10.3600	APPOINTED	YES	04/24/12
SNODDY	ALFREDA		10102	\$13.0000	APPOINTED	YES	04/02/12
TURPO	JEREMY	С	10102	\$10.0000	APPOINTED	YES	04/24/12

		F	OR PER	RIOD ENDING 05/2	5/12			
		1	TITLE					
NAME			NUM	SALARY	ACTION	PROV	EFF DATE	
CALDERON	EMANUELA	C	4135	\$54329.0000	APPOINTED	YES	04/15/12	
MENG	VICTORIA	C	4617	\$154.9700	APPOINTED	YES	04/29/12	
WATSON	YULONDA	в 1	L0102	\$9.7200	APPOINTED	YES	04/29/12	
BROOKLYN COMMUNITY BOARD #1 FOR PERIOD ENDING 05/25/12 TITLE								

HUNTER COLLEGE HIGH SCHOOL

NAME			NUM	SALARY	ACTION	PROV	EFF DATE
ESPOSITO	GERALD	A	56086	\$111683.0000	INCREASE	YES	07/01/11
		_					
		D	EPARTMEI	NT OF EDUCATION	ADMIN		
			FOR PE	RIOD ENDING 05/2	5/12		
			TITLE				
NAME			_NUM_	SALARY	ACTION	PROV	EFF DATE
AMODIO	PAUL		54511	\$45164.0000	RETIRED	YES	05/16/12
BACKENROTH	DEVORA		06216	\$56094.0000	APPOINTED	YES	05/09/12
BAIK	JEAN		10062	\$88000.0000	INCREASE	YES	01/17/12
BAKER	WILLIAM	W	10026	\$115731.0000	RESIGNED	YES	05/06/12
BAREK	LARRY		06786	\$39474.0000	APPOINTED	YES	04/22/12

BELLO	ADEREMI		12629	\$70234.0000	RETIRED	NO	05/14/12
BELOVSKY	JACQUELI		10251	\$45677.0000	RETIRED	NO	04/11/12
BERLINSKY	JOEL	S	1262D	\$75828.0000	RETIRED	NO	05/05/12
BOHLIN	MARY	K	06216	\$56094.0000	APPOINTED	YES	05/03/12
BONO	LEA		06217	\$60731.0000	INCREASE	YES	01/05/12
BOVELL-JOHN	ALESHA	V	40526	\$42357.0000	RESIGNED	YES	05/13/12
CARAWAY	SHARENE		56057	\$41382.0000	APPOINTED	YES	04/10/12
CARVALHO	KATIA		54513	\$35564.0000	INCREASE	YES	04/01/12
CHENG	XIAOYAN		10026	\$55000.0000	APPOINTED	YES	05/02/12
CHU	RAN		40526	\$37197.0000	APPOINTED	NO	05/13/12
COLLINS	MEGHAN	E	1263A	\$57774.0000	INCREASE	YES	05/06/12
CROSS	LAUREN		06688	\$49059.0000	INCREASE	YES	05/06/12
CRUZ	RAMON	A	92005	\$291.9700	RETIRED	NO	05/13/12
DAVIS	DALE		1263A	\$57774.0000	RETIRED	NO	04/26/12
DOCKERY SMITH	CECILIA	L	06217	\$61798.0000	RESIGNED	YES	09/06/11
ELKIN	KATHERIN	M	10026	\$75000.0000	RESIGNED	YES	05/06/12
ENRIQUEZ	ERIKA		56057	\$32237.0000	APPOINTED	YES	04/24/12
FALSTROM	GENTIAN		10062	\$95000.0000	INCREASE	YES	03/06/12
FARR DEMEGLIO	LISA	A	54503	\$22305.0000	APPOINTED	YES	05/06/12
FELDMAN	LINDSAY	G	10026	\$75000.0000	INCREASE	YES	05/08/12
FERNANDEZ	ROSA		56058	\$55120.0000	INCREASE	YES	04/25/12
GONZALEZ	CRISALIA		06745	\$75000.0000	APPOINTED	YES	04/26/12
GRANIERI	CLAIRE		06216	\$56094.0000	APPOINTED	YES	05/04/12
GREENE	CACHAREL	A	10252	\$45913.0000	RESIGNED	NO	11/30/08
GUL	TARIO		10031	\$81000.0000	APPOINTED	YES	05/13/12
HALL	DAWN	М	13631	\$80500.0000	APPOINTED	YES	05/01/12
HAYES	MEGAN	A	06216	\$56094.0000	APPOINTED	YES	05/03/12
HOWARD	KIMBERLY		10026	\$81000.0000	RESIGNED	YES	04/06/12
HUGHES	FRANKO	b	54512	\$32689.0000	INCREASE	YES	03/11/12
HUMPHRIES	SELMA		06217	\$60731.0000	INCREASE	YES	01/19/12
JACK			56058	•		YES	
	ANGELA			\$52322.0000	RESIGNED		05/14/12
JACKSON LOH	SHEILA	_	56058	\$52322.0000	INCREASE	YES	05/01/12
JACQUES	DORANDA	A	56057	\$44818.0000	APPOINTED	YES	05/13/12
KAPOVICH	NEVENKA		54512	\$32689.0000	RETIRED	YES	05/09/12
KHAN	HUSSHAM		10026	\$111000.0000	INCREASE	YES	04/13/12
KLEIN	REGINA	G	06216	\$56094.0000	APPOINTED	YES	05/03/12
KORNITZER	HENNA	D	06216	\$56094.0000	APPOINTED	YES	05/06/12
LABANOW	CORY		10031	\$88000.0000	RESIGNED	YES	04/28/12
LABBAN	DANYA		10026	\$88000.0000	INCREASE	YES	05/13/12
LAVORINI	PETER	A	12634	\$75920.0000	RESIGNED	YES	05/10/12
LEACH	BRIDGETT	В	40502	\$54312.0000	APPOINTED	NO	04/04/12
LEWIN	CHANTEL		60888	\$27349.0000	APPOINTED	YES	04/29/12
MALFUCCI	KATHERIN	A	06216	\$56094.0000	APPOINTED	YES	05/06/12
MC PHERSON	SHIRLEY	В	54512	\$32689.0000	APPOINTED	YES	04/01/12
MCLEOD	ROSHOWN		56058	\$45497.0000	APPOINTED	YES	05/06/12
MITTENTHAL	MATTHEW	D	10026	\$88000.0000	INCREASE	YES	02/12/12
MORGANO	JAMES	_	1263A	\$57774.0000	APPOINTED	YES	05/01/12
NATER	CHARLYN		56057	\$37072.0000	RESIGNED	YES	05/06/12
NIEVES	CHRISTIN	т.	56058	\$45497.0000	RESIGNED	YES	04/26/12
1111111	CHRIDIIN	U	20020	Ç13437.0000	MEDIGNED	1110	04/20/12

☞ j18

LATE NOTICE

AGENCY PUBLIC HEARINGS ON CONTRACT AWARDS

NOTE: Individuals requesting Sign Language Interpreters should contact the Mayor's Office of Contract Services, Public Hearings Unit, 253 Broadway, 9th Floor, New York, N.Y. 10007, (212) 788-7490, no later than SEVEN (7) BUSINESS DAYS PRIOR TO THE PUBLIC HEARING. TDD users should call Verizon relay services.

MAYOR'S OFFICE OF CONTRACT SERVICES

■ PUBLIC HEARINGS

CANCELLATION OF PUBLIC HEARING

NOTICE IS HEREBY GIVEN that a Special Public Hearing will be held on Thursday, June 21, 2012, in Spector Hall, 22 Reade Street, Main Floor, Borough of Manhattan, commencing at 9:30 A.M. on the following:

PUBLIC HEARING conducted by the Mayor's Office of Contract Services on the draft annual Human Services Plan (HS Plan) for fiscal year 2013. Pursuant to $\S2-04(c)$ of the Procurement Policy Board Rules, City agencies that contract for human services are required to publish a plan describing their proposed procurement actions with regard to their human service contracts, including all existing and anticipated contracts for the covered planning period of October 1, 2012 through September 30, 2013.

Posting of the final HS plans will occur by September 30, 2012.

Interested parties can access draft copies of Human Services Plans (by agency) at http://www.nyc.gov/html/mocs/html/research/human_services.shtml. Printed copies of the Human Services Plans are also available for public inspection at the Mayor's Office of Contract Services, 253 Broadway, 9th Floor, New York, NY 10007, between the hours of 9:30 A.M. and 5:00 P.M., Monday through Friday, exclusive of holidays, from June 13, 2012 to August 31,

Anyone who wishes to speak at this Public Hearing should request to do so in writing. The written request must be received by MOCS no later than June 11, 2012. Written requests to speak should be sent to: Jacqueline Galory, Assistant Director, Public Hearings Unit jgalory@cityhall.nyc.gov. If the Mayor's Office of Contract Services receives no written requests to speak within the prescribed time, MOCS reserves the right not to conduct the public hearing.