

# THE CITY RECORD

Official Journal of The City of New York

# Printed on paper containing 40% post-consumer material

### **VOLUME CXXXVIV NUMBER 220**

#### THURSDAY, NOVEMBER 15, 2012

#### **PRICE \$4.00**

THE CITY RECORD

TABLE OF CONTENTS		
PUBLIC HEARINGS & MEETINGS		
Bronx Borough President		
Citywide Administrative Services 2977		
City Planning Commission2977		
Community Boards		
Districting Commission		
Employees Retirement System2985		
Landmarks Preservation Commission2985		

Board of Standards and Appeals2985
PROPERTY DISPOSITION
Citywide Administrative Services2986
Asset Management
Citywide Purchasing2986
Police
PROCUREMENT
Citywide Administrative Services2986
Citywide Purchasing2986

Municipal Supply Services 2986	Human Resources Administration 2987
Vendor Lists	Agency Chief Contracting Officer 2987
Correction	Transportation
Central Office of Procurement	Bridges
Environmental Protection2987	SPECIAL MATERIALS
Agency Chief Contracting Officer2987	Housing Preservation and Development 2987
Health and Hospitals Corporation 2987	Changes In Personnel
Purchasing	READER'S GUIDE

.2986	Human Resources Administration 2987
.2986	Agency Chief Contracting Officer2987
.2986	Transportation
.2986	Bridges
.2987	SPECIAL MATERIALS
.2987	Housing Preservation and Development 2987
.2987	Changes In Personnel

#### THE CITY RECORD

### MICHAEL R. BLOOMBERG, Mayor

EDNA WELLS HANDY, Commissioner, Department of Citywide Administrative Services. **ELI BLACHMAN,** Editor of The City Record.

Published Monday through Friday, except legal holidays by the Department of Citywide Administrative Services of the City of New York under Authority of Section 1066 of the New York City Charter.

Subscription–\$500 a year; daily, \$4.00 a copy (\$5.00 by mail) POSTMASTER: Send address changes to THE CITY RECORD, 1 Centre Street, 17th Floor, New York, N.Y. 10007 - 1602

**Editorial Office** 

PUBLIC HEARINGS AND

See Also: Procurement; Agency Rules

BRONX BOROUGH PRESIDENT

1 Centre Street, 17th Floor New York N.Y. 10007-1602 Telephone (212) 669-8252

MEETINGS

PUBLIC HEARINGS

on the following matter:

Subscription Changes/Information 1 Centre Street, 17th Floor New York N.Y. 10007-1602 Telephone (212) 669-8252

The City of New York Home Page provides Internet access via the world wide web to THE DAILY CITY RECORD http://www.nyc.gov/cityrecord

Periodicals Postage Paid at New York, N.Y.

2000 North, New York, NY 10007. To schedule an inspection, please contact Chris Fleming at (212) 386-0315.

Individuals requesting Sign Language Interpreters should contact the Mayor's Office of Contract Services, Public Hearings Unit, 253 Broadway, Room 915, New York, NY 10007, (212) 788-7490, no later than FIVE (5) BUSINESS

TDD users should call VERIZON relay services.

■ PUBLIC HEARINGS

A PUBLIC HEARING IS BEING CALLED by the President of the Borough of The Bronx, Honorable Ruben Diaz Jr. on Tuesday, November 20, 2012, commencing at 11:00 A.M. The hearing will be held in the office of the Borough President, 851 Grand Concourse, Room 206, The Bronx, New York 10451

CD 3-ULURP APPLICATION NO: C 120259 PQX - IN THE MATTER OF AN application submitted by the Administration for Children Services and the Department of Citywide Administrative Services, pursuant to Section 197-c of the New York City Charter for the acquisition of property located at 1600 Crotona Park East (Block 2939, Lot 90) Borough of The Bronx, Community District 3, for continued use as a child care center.

ANYONE WISHING TO SPEAK MAY REGISTER AT THE HEARING. PLEASE DIRECT ANY QUESTIONS CONCERNING THIS MATTER TO THE ATTENTION OF THE BOROUGH PRESIDENT AT (718) 590-6124.

n13-19

### CITYWIDE ADMINISTRATIVE **SERVICES**

■ PUBLIC HEARINGS

NOTICE IS HEREBY GIVEN THAT A REAL PROPERTY ACQUISITIONS AND DISPOSITIONS PUBLIC HEARING, in accordance with Section 824 of the New York City Charter, will be held at 10:00 A.M. on December 5, 2012 in the 2nd floor conference room, 22 Reade Street, in Manhattan in the matter of a proposed lease renewal for the City of New York, as Tenant, of approximately 17,000 rentable square feet of space consisting of 12,750 rentable square feet of interior space and 4,250 rentable square feet of roof play area, in a building located at 152 Manhattan Avenue (Block 3043, Lot 1), in the Borough of Brooklyn, for the Administration for Children's Services to use as a Day Care Center.

The proposed renewal of the lease shall be for a period of six (6) years from Lease Execution at an annual rent of \$183,005.05 (\$10.77 per square foot), payable in equal monthly installments at the end of each month.

The lease may be terminated by the Tenant provided Tenant gives the Landlord twelve (12) months prior written notice.

Further information, including public inspection of the proposed lease may be obtained at One Centre Street, Room

DAYS PRIOR TO THE PUBLIC HEARING.

CITY PLANNING COMMISSION

NOTICE IS HEREBY GIVEN THAT RESOLUTIONS Have been adopted by the City Planning Commission Scheduling public hearings on the following matters to be held at Spector Hall, 22 Reade Street, New York, NY, on Wednesday, November 28, 2012 at 10:00 A.M.

### BOROUGH OF THE BRONX No. 1 CROTONA PARK CHILD CARE CENTER

C 120259 PQX IN THE MATTER OF an application submitted by the

Administration for Children's Services and the Department of Citywide Administrative Services, pursuant to Section 197-c of the New York City Charter for the acquisition of property located at 1600 Crotona Park East (Block 2939, Lot 90), for continued use as a child care center.

#### BOROUGH OF MANHATTAN Nos. 2, 3 & 4 SPECIAL HUDSON SQUARE REZONING & TEXT **AMENDMENT**

C 120380 ZMM IN THE MATTER OF an application submitted by The

Rector, Church-Wardens and Vestrymen of Trinity Church in the City of New York pursuant to Sections 197-c and 201 of the New York City Charter for the amendment of the Zoning Map, Section No. 12a:

- changing from an M1-5B District to an M1-6 District property bounded by the former centerline of the Avenue of the Americas and its southerly prolongation, Canal Street, and the Avenue of the Americas and its southerly centerline prolongation; and
- establishing a Special Hudson Square District 2. bounded by West Houston Street, a line 100 feet easterly of Varick Street, Vandam Street, Avenue of the Americas, Spring Street, Avenue of the Americas and its southerly centerline prolongation, Canal Street, Hudson Street, Spring Street, and Greenwich Street:

as shown on a diagram (for illustrative purposes only) dated August 20, 2012, and subject to the conditions of CEQR Declaration E-288.

No. 3

N 120381 ZRM IN THE MATTER OF an application submitted by The

Rector, Church-Wardens and Vestrymen of Trinity Church in the City of New York pursuant to Section 201 of the New York City Charter for an amendment of the Zoning Resolution of the City of New York, to add Article VIII Chapter 8, establishing the Special Hudson Square District in Community District 2, Borough of Manhattan and to modify related Sections.

Matter in <u>underline</u> is new, to be added; Matter in strikeout is to be deleted; Matter with # # is defined in Section 12-10; \* indicates where unchanged text appears in the Zoning Resolution

#### Article 1 **General Provisions**

Title, Establishment of Controls and Interpretation of Regulations

11-12

# **Establishment of Districts**

Establishment of the Special Hillsides Preservation District

In order to carry out the special purposes of this Resolution as set forth in Article XI, Chapter 9, the #Special Hillsides Preservation District# is hereby established.

Establishment of the Special Hudson Square District

In order to carry out the special purposes of this Resolution as set forth in Article VIII, Chapter 8, the #Special Hudson Square District# is hereby established.

Establishment of the Special Hudson Yards District

In order to carry out the special purposes of this Resolution as set forth in Article IX, Chapter 3, the #Special Hudson Yards District# is hereby established.

# Chapter 2

# **Construction of Language and Definitions**

12-10 **Definitions** 

Special Hillsides Preservation District (2/2/11)

The "Special Hillsides Preservation District" is a Special Purpose District mapped in Staten Island designated by the letters "HS" in which special regulations set forth in Article XI, Chapter 9, apply.

Special Hudson Square District

The #Special Hudson Square District# is a Special Purpose District designated by the letters "HSQ", in which special regulations set forth in Article VIII, Chapter 8, apply.

Special Hudson Yards District (2/2/11)

The "Special Hudson Yards District" is a Special Purpose District designated by the letters "HY" in which special regulations set forth in Article IX, Chapter 3, apply.

**Article VII - Administration** 

Chapter 3 - Special Permits by the Board of Standards and Appeals

In C2, C3, C4\*, C6-4\*\*, M1-5A, M1-5B, M1-5M and M1-6M Districts, the Special Hudson Square District and the Special Tribeca Mixed Use District

In C2, C3, C4\*, C6-4\*\*, M1-5A, M1-5B, M1-5M and M1-6M

Districts, the Special Hudson Square District and the #Special Tribeca Mixed Use District#, the Board of Standards and Appeals may permit eating or drinking establishments with entertainment and a capacity of more than 200 persons or establishments of any capacity with dancing, for a term not to exceed three years, provided that the following findings are made:

- that a minimum of four square feet of waiting area (a) within the #zoning lot# shall be provided for each person permitted under the occupant capacity as determined by the New York City Building Code. The required waiting area shall be in an enclosed lobby and shall not include space occupied by stairs, corridors or restrooms. A plan shall be provided to the Board to ensure that the operation of the establishment will not result in the gathering of crowds or the formation of lines on the #street#;
- (b) that the entrance to such #use# shall be a minimum of 100 feet from the nearest #Residence District# boundary;
- that such #use# will not cause undue vehicular or (c) pedestrian congestion in local #streets#;
- (d) that such #use# will not impair the character or the future use or development of the surrounding residential or mixed use neighborhoods;
- (e) that such #use# will not cause the sound level in any affected conforming #residential use#, #joint living-work quarters for artists# or #loft dwelling# to exceed the limits set forth in any applicable provision of the New York City Noise Control Code;
- (f) that the application is made jointly by the owner of the #building# and the operators of such eating or drinking establishment.

The Board shall prescribe appropriate controls to minimize  $\,$ adverse effects on the character of the surrounding area, including, but not limited to, location of entrances and operable windows, provision of sound-lock vestibules, specification of acoustical insulation, maximum size of establishment, kinds of amplification of musical instruments or voices, shielding of flood lights, adequate screening, curb

Any violation of the terms of a special permit may be grounds for its revocation.

- In C4 Districts where such #use# is within 100 feet from a #Residence District# boundary
- \*\* In C6-4 Districts mapped within that portion of Community District 5, Manhattan, bounded by West 22nd Street, a line 100 feet west of Fifth Avenue, a line midway between West 16th Street and West 17th Street, and a line 100 feet east of Sixth Avenue

# **Article VIII - Special Purpose Districts**

### Chapter 8 Special Hudson Square District

# GENERAL PURPOSES

The Special Hudson Square District established in this Resolution is designed to promote and protect public health, safety and general welfare. These general goals include, among others, the following specific purposes:

- support the growth of a mixed residential, <u>(a)</u> commercial and industrial neighborhood by permitting expansion and new development of residential, commercial and community facility uses while promoting the retention of commercial uses and light manufacturing uses;
- recognize and enhance the vitality and character of <u>(b)</u> the neighborhood for workers and residents;
- <u>(c)</u> encourage the development of buildings compatible <u>with existing development;</u>
- (<u>d</u>) regulate conversion of buildings while preserving continued manufacturing or commercial use;
- <u>(e)</u> encourage the development of affordable housing;
- promote the opportunity for workers to live in the vicinity of their work; <u>(f)</u>
- retain jobs within New York City; and (g)
- promote the most desirable use of land in accordance with a well-considered plan and thus conserve the value of land and buildings, and <u>(h)</u> thereby protect City tax revenues.

#### **88-01 Definitions**

<u>Definitions specifically applicable to this Chapter are set</u> forth in this Section. The definitions of other defined terms are set forth in Section 12-10 (DEFINITIONS). Qualifying building

For the purposes of this Chapter, a "qualifying #building#" shall be any #building# that contained at least 70,000 square feet of #floor area# on (date of referral).

# **General Provisions**

In harmony with the general purposes and intent of this

Resolution and the general purposes of the #Special Hudson Square District#, the provisions of this Chapter shall apply within the #Special Hudson Square District#. The regulations of all other Chapters of this Resolution are applicable, except as superseded, supplemented or modified by the provisions of this Chapter. In the event of a conflict between the provisions of this Chapter and other regulations of this Resolution, the provisions of this Chapter shall control.

# **District Plan and Maps**

The regulations of this Chapter are designed to implement the #Special Hudson Square District# Plan.

The District Plan includes the following map in the Appendix to this Chapter:

Map 1 Special Hudson Square District and Subdistricts

This map is hereby incorporated and made part of this Resolution for the purpose of specifying locations where the special regulations and requirements set forth in this <u>Chapter apply.</u>

#### 88-04 **Subdistricts**

In order to carry out the purposes and provisions of this Chapter, two subdistricts are established as follows:

Subdistrict A

Subdistrict B.

The Subdistricts are specified on Map 1 (Special Hudson Square District and Subdistricts) in the Appendix to this Chapter.

#### **Applicability of District Regulations**

#### Applicability of Article I, Chapter 5

The conversion to #dwelling units# of non-#residential buildings# erected prior to January 1, 1977, or portions thereof, shall be permitted subject to Sections 15-11 (Bulk Regulations), 15-12 (Open Space Equivalent) and 15-30 (Minor Modifications), paragraph (b), except as superseded or modified by the provisions of this Chapter.

# SUPPLEMENTAL USE REGULATIONS

All permitted #uses# in the underlying districts, as set forth in Section 42-10 (USES PERMITTED AS-OF-RIGHT), shall comply with the provisions set forth in this Section, inclusive.

#### <u>88-11</u> Residential Use

#Residential use# shall be permitted in accordance with the provisions of this Section.

Residential use as-of-right

 $\underline{\texttt{\#Residential use\# shall be permitted as-of-right on}}$ any #zoning lot# that, on (date of referral), was not occupied by a qualifying #building#. As a condition to receiving a building permit, such absence of a qualifying #building# on the #zoning lot# must be demonstrated to the satisfaction of the Department of Buildings.

<u>(b)</u> Residential use by certification

> #Residential use# shall be permitted on a #zoning lot# that, on (date of referral), was occupied by one or more qualifying #buildings#, only upon certification by the Chairperson of the City Planning Commission that the #zoning lot#, as it existed on (date of referral), will contain at least the amount of non-#residential floor area# that existed within such qualifying #buildings# on the zoning lot on (date of referral), subject to the following:

- <u>(1)</u> non-#residential floor area# that is preserved within existing non-qualifying #buildings# on the #zoning lot# through restrictive declaration may count toward meeting the requirements of this certification; and
- (2)#floor area# from #community facility uses# with sleeping accommodations shall not count toward meeting the requirements of this certification.

However, non-#residential floor area# converted to #residential# vertical circulation space and lobby space need not be replaced as non-#residential floor

A restrictive declaration acceptable to the Department of City Planning shall be executed and recorded, binding the owners, successors and assigns to maintain the amount of non-#residential floor area# that existed within such qualifying #buildings# on (date of referral) on the #zoning lot#. Such restrictive declaration shall be recorded in the Office of the City Register. A copy of such declaration shall be provided to the Department of Buildings upon application for any building permit related to a change in #use# from non-#residential# to #residential#, or for any #development# containing #residences#.

# **Community Facility Use**

The #community facility use# regulations applicable in M1 Districts shall not apply in the #Special Hudson Square District#. In lieu thereof, all #community facility uses# listed in Use Groups 3 and 4 shall be permitted, except that #community facilities# with sleeping accommodations shall only be permitted in accordance with paragraphs (a) or (b) of this Section, as applicable.

- #Community facilities# with sleeping accommodations shall be permitted as-of-right on any #zoning lot# that, on (date of referral), was not occupied by a qualifying #building#. As a condition to receiving a building permit, such absence of a qualifying #building# on the #zoning lot# shall be demonstrated to the satisfaction of the Department of Buildings.
- <u>(b)</u> #Community facilities# with sleeping accommodations shall be permitted on a #zoning lot# that, on (date of referral), was occupied by one or more qualifying #buildings#, only upon certification by the Chairperson of the City Planning Commission that the #zoning lot# will contain at least the amount of non-#residential floor area# that existed within qualifying #buildings# on the zoning lot on (date of referral), subject to the following:
  - non-#residential floor area# that is <u>(1)</u> preserved within existing non-qualifying #buildings# on the #zoning lot# through restrictive declaration may count toward meeting the requirements of this certification; and
  - <u>(2)</u> #floor area# from #community facility uses# with sleeping accommodations shall not count toward meeting the requirements of this certification.

However, non-#residential floor area# converted to vertical circulation and lobby space associated with a #community facility# with sleeping accommodations need not be replaced as non-#residential floor area#.

A restrictive declaration acceptable to the Department of City Planning shall be executed and recorded, binding the owners, successors and assigns to maintain the amount of non-#residential floor area# that existed within such qualifying #buildings# on (date of referral) on the #zoning lot#. Such restrictive declaration shall be recorded in the Office of the City Register. A copy of such declaration shall be provided to the Department of Buildings upon application for any building permit related to a change in #use# from non-#residential# to #community facility uses# with sleeping accommodations, or for any #development# containing #community facility uses# with sleeping accommodations.

(c) Ground floor #community facility uses# shall be subject to the streetscape provisions set forth in Section 88-131 (Streetscape Provisions).

#### 88-13 **Commercial Use**

 $\underline{\text{The \#commercial use\# regulations applicable in M1 Districts}}$ shall apply in the #Special Hudson Square District#, except that:

- <u>(a)</u> food stores, including supermarkets, grocery stores, or delicatessen stores, shall not be limited as to the
- <u>(b)</u> #uses# listed in Use Group 6A, other than food stores, Use Groups 6C, pursuant to Section 42-13, 6E, 10 and 12B, shall be limited to 10,000 square feet of #floor area# at the ground floor level, per establishment. Portions of such establishments located above or below ground floor level shall not be limited in size;
- ground floor #commercial uses# shall be subject to (c) special streetscape provisions set forth in Section 88-131 (Streetscape provisions);
- #commercial uses# permitted in M1 Districts shall <u>(d)</u> be subject to the modifications set forth in Section 123-22 (Modification of Use Groups 16, 17 and 18), inclusive;
- <u>(e)</u> #transient hotels# shall be allowed, except that:
  - #development# or #enlargement# of (1)#transient hotels# with greater than 100 sleeping units on #zoning lots# where #residential use# is permitted as-of-right, in accordance with paragraph (a) of Section 88-11, shall only be allowed upon certification by the Chairperson of the City Planning Commission to the Commissioner of Buildings that the

"residential development goal" has been met for the #Special Hudson Square District# as set forth in this paragraph, (e)(1), or,

(2) where such "residential development goal" has not been met, by special permit pursuant to Section 88-132 (Special permit for large transient hotels):

Residential Development Goal

The residential development goal shall be met when at least 2,255 #dwelling units#, permitted pursuant to the provisions of Section 88-11 (Residential Use), within the #Special Hudson Square District# have received temporary or final certificates of occupancy subsequent to [date of enactment].

- (3) A change of #use# within a qualifying
  #building# to a #transient hotel# with
  greater than 100 sleeping units shall only
  be allowed by special permit, pursuant to
  Section 88-132;
- (f) eating or drinking establishments with entertainment and a capacity of more than 200 persons, or establishments of any capacity with dancing, are permitted only by special permit of the Board of Standards and Appeals, pursuant to Section 73-244.

#### 88-131 Streetscape provisions

For #zoning lots# with #street# frontage of 50 feet or more, the location of certain #uses# shall be subject to the following #use# requirements:

- (a) For #uses# located on the ground floor or within five feet of #curb level#, limited to Use Groups 6A, 6C, 7B, 8A, 8B, 9A, 10A, 12A and 12B, shall have a depth of at least 30 feet from the #building wall# facing the #street# and shall extend along a minimum of 50 percent of the width of the #street# frontage of the #zoning lot#.
- (b) The remainder of the #street# frontage of the #zoning lot# may be occupied by any permitted #uses#, lobbies or entrances to parking spaces, except that lobbies shall be limited to a total width of 40 feet per #street# frontage. The 30 foot minimum depth requirement shall not apply where a reduction in such depth is necessary in order to accommodate a #residential lobby# or vertical circulation core.
- (c) In Subdistrict A, for portions of a #building#
  bounding a #public park#, the ground floor #use#
  requirements of paragraph (a) of this Section shall
  apply to 100 percent of the width of the #street#
  frontage of the #zoning lot#, and #residential#
  lobbies and #schools# shall be permitted #uses# on
  the ground floor for purposes of compliance with
  paragraph (a) of this Section.

For #zoning lots# with #street frontage# of less than 50 feet, no special ground floor #use# requirements shall apply.

Enclosed parking spaces, or parking spaces covered by a #building#, including such spaces #accessory# to #residences#, shall be permitted to occupy the ground floor provided they are located beyond 30 feet from the #building wall# facing the #street#.

Any ground floor #street wall# of a #development# or #enlargement# that contains #uses# listed in Use Groups 1 through 15, not including #dwelling units#, shall be glazed with transparent materials which may include #show windows#, transom windows or glazed portions of doors, provided such transparent materials have a minimum width of two feet. Such transparency shall occupy at least 50 percent of the surface area of each such ground floor #street wall# between a height of two feet, and 12 feet or the height of the ground floor ceiling, whichever is higher, as measured from the adjoining sidewalk. The lowest level of any transparency that is provided to satisfy the requirements of this Section shall not be higher than four feet above the #curb level#, with the exception of transom windows. In addition, the maximum width of a portion of the ground floor level #street wall# without transparency shall not exceed ten feet. However, where an entrance to a parking facility is provided, the requirements of this Section shall not apply to that portion of the ground floor #street wall# occupied by such an entrance.

#### 88-132 Special permit for large transient hotels

(a) <u>Developments or enlargements</u>

In the #Special Hudson Square District#, prior to the "residential development goal" set forth in paragraph (f) of Section 88-13 (Commercial Use) having been achieved, the City Planning Commission may permit #developments# or #enlargements# of #transient hotels# with greater than 100 sleeping units on #zoning lots# where #residential use# is permitted as-of-right, in accordance with paragraph (a) of Section 88-11 (Residential Use), provided the Commission finds

that:

- (1) sufficient development sites are available in the area to meet the "residential development goal"; or
- (2) a harmonious mix of #residential# and non-#residential uses# has been established in the surrounding area, and such #transient hotel# resulting from a #development# or #enlargement# is consistent with the character of such surrounding area.

#### (b) Changes of use

In the #Special Hudson Square District#, the City Planning Commission may permit the change of #use# of #floor area# within qualifying #buildings# to a Use Group 5 #transient hotel# with greater than 100 sleeping units provided that, at minimum, the amount of #floor area# changed to such #transient hotel# is:

- (1) preserved for Use Group 6B office #use#
  within a qualifying #building# located
  within the #Special Hudson Square
  District#, or
- (2) created for Use Group 6B office #use#
  within a #building developed# after (date
  of referral), or within the #enlarged#
  portion of a #building#, where such
  #enlargement# was constructed within
  one year of the date an application
  pursuant to this Section is filed with the
  Department of City Planning (DCP). Such
  #developed# or #enlarged buildings# may
  be located anywhere within the #Special
  Hudson Square District#, and shall have
  either temporary or final certificates of
  occupancy for Use Group 6B office #use#.

In order to permit such change of #use#, the Commission shall find that the proposed #transient hotel# is so located as not to impair the essential character, or the future use or development, of the surrounding area.

A restrictive declaration acceptable to the DCP shall be executed and recorded, binding the owners, successors and assigns to preserve an amount of Use Group 6B office #use# within a qualifying #building#, or created within a #development# or #enlargement#, as applicable. Such restrictive declaration shall be recorded in the Office of the City Register. A copy of such declaration shall be provided to the Department of Buildings upon application for any building permit related to a change in #use# from Use Group 6B office #use# to any other #use#.

The Commission may prescribe additional conditions and safeguards to minimize adverse effects on the character of the surrounding area.

#### 88-14 Manufacturing Use

In the #Special Hudson Square District#, #manufacturing uses# permitted in M1 Districts shall be subject to the modifications set forth in Section 123-22 (Modification of Use Groups 16, 17 and 18), inclusive.

# SIGN REGULATIONS

In the #Special Hudson Square District#, #signs# are subject to the regulations applicable in C6-4 Districts, as set forth in Section 32-60, inclusive.

#### 88-30 SPECIAL BULK REGULATIONS

Except as modified in this Chapter, the following bulk regulations shall apply:

- (a) For #developments#, #enlargements#, or changes of
  #use# containing #residences#, the #bulk#
  regulations of an R10 District, as set forth in
  Article II, Chapter 3 (Bulk Regulations for
  Residential Buildings in Residence Districts) shall
  apply:
- (b) For #developments#, #enlargements#, or changes of
  #use# containing #manufacturing#, #commercial#
  or #community facility uses#, the #bulk#
  regulations set forth in Article IV, Chapter 3 (Bulk
  Regulations), shall apply.

For the purposes of applying the regulations of this Section, Greenwich Street shall be a #wide street#.

# Floor Area Regulations

Except in Subdistricts A and B, the maximum #floor area# ratio for #zoning lots# that do not contain #residences# shall be 10.0; no #floor area# bonuses shall apply.

The maximum base #floor area ratio# for #zoning lots# that contain #residences# shall be 9.0 plus an amount equal to

0.25 times the non-#residential floor area ratio# provided on the #zoning lot#, provided that such base #floor area ratio# does not exceed 10.0. Such #floor area ratio# may be increased to a maximum of 12.0 only as set forth in Section 88-32 (Inclusionary Housing).

#### 88-311 Special floor area regulations in Subdistrict A

For #zoning lots# in Subdistrict A that do not contain #residences#, the maximum #floor area# ratio shall be 10.0; no #floor area# bonuses shall apply.

For #zoning lots# in Subdistrict A containing #residences#, the maximum #floor area ratio# shall be 9.0 plus an amount equal to 0.25 times the non-#residential floor area ratio# provided on the #zoning lot#, provided that such base #floor area ratio# does not exceed 10.0.

Any floor space designated for #use# as a #school# shall be exempted from the definition of #floor area# for the purposes of calculating the permitted #floor area ratio# for #community facility uses# and the total maximum #floor area ratio# of the #zoning lot#, provided that such school is either:

- (a) a public school, subject to the jurisdiction of the
  New York City Department of Education, pursuant
  to an agreement accepted by the School
  Construction Authority; or
- (b) a charter school, subject to the New York State
  Education Law, pursuant to an agreement with a
  charter school organization.

#### 88-312 Special floor area regulations in Subdistrict B

The maximum #floor area ratios# in Subdistrict B shall be as set forth in the following table:

#Residential Use#  $5.4^{\frac{1}{2}}$ #Community Facility Use# 6.5#Commercial Use# 6.0#Manufacturing Use# 6.0

1 May be increased to a maximum of 7.2 only as set forth in Section 88-32 (Inclusionary Housing)

#### 88-32 Inclusionary Housing

The #Special Hudson Square District#, except Subdistrict A, shall be an #Inclusionary Housing designated area#, and the provisions of Section 23-90 (INCLUSIONARY HOUSING) applicable to R10 Districts shall apply, except that within Subdistrict B, the provisions of Section 23-90 applicable to R8 Districts shall apply.

#### 88-33 Height and Setback

In the #Special Hudson Square District#, the height and setback regulations of the underlying districts shall not apply. In lieu thereof, the provisions of this Section shall apply to all #buildings#.

# (a) Rooftop regulations

# (1) Permitted obstructions

The provisions of Section 33-42 shall apply to all #buildings#, except that elevator or stair bulkheads, roof water tanks, cooling towers or other mechanical equipment (including enclosures), may penetrate a maximum height limit, provided that either the product, in square feet, of the #aggregate width of street walls# of such obstructions facing each #street# frontage, times their average height, in feet, shall not exceed a figure equal to eight times the width, in <u>feet, of the #street wall# of the #building#</u> facing such frontage; or that the #lot coverage# of all such obstructions does not exceed 20 percent of the #lot coverage# of the #building#, and the height of all such obstructions does not exceed 40 feet.

In addition, dormers may penetrate a maximum base height provided that on any #street# frontage, the aggregate width of all dormers at the maximum base height does not exceed 60 percent of the length of the #street wall# of the highest #story# entirely below the maximum base height. For each foot of height above the maximum base height, the aggregate width of all such dormers shall be decreased by one percent of the #street wall# width of the highest #story# entirely below the maximum base height.

(2) Screening requirements for mechanical equipment

For all #developments#, #enlargements# and #conversions# of non-#residential floor area# to #residences#, all mechanical equipment located on any roof of a #building or other structure# shall be fully screened on all sides. However, no such screening requirements shall apply to water tanks.

### (b) Height and setback

#### (1) #Street wall# location

On #wide streets#, and on #narrow streets# within 50 feet of their intersection with a #wide street#, the #street wall# shall be located on the #street line# and extend along the entire #street# frontage of the #zoning lot# up to the minimum base height or the height of the #building#, whichever is less. On #narrow streets# beyond 50 feet of their intersection with a #wide street#, the #street wall# shall be located on the #street line#. For the purposes of this paragraph, (b), portions of #street walls# located up to 18 inches from a #street line# shall be considered to be located on the #street line# where a vertical element of such #street wall# is located on the #street line# and rises without setback from ground level to the top of the second #story# at intervals of at least once every 15 feet in plan and, above the level of the second #story#, where a vertical element rises without setback to the applicable minimum base height at an interval of at least once every 30 feet in plan.

On the ground floor, recesses shall be permitted where required to provide access to the #building#, provided such recesses do not exceed three feet in depth as measured from the #street line#.

Above the level of the ground floor, recesses shall be permitted beyond 20 feet of an adjacent #building# and beyond 30 feet of the intersection of two #street lines#, as follows:

#### (i) Along #wide streets#

Recesses shall be provided at the level of each #story# entirely above a height of 60 feet, up to the maximum base height of the #building#. Such recesses shall have a minimum depth of five feet and a width between 10 and 40 percent of the #aggregate width of street wall# of the #building# at the level of any #story#.

# (ii) Along #narrow streets#

Above the level of the second #story#, recesses in #street walls# deeper than 18 inches shall be permitted. Such recesses may not exceed 30 percent of the #aggregate width of street wall# of the #building# at the level of any #story.

# (2) Base height

On #wide streets#, and on #narrow streets# within 50 feet of their intersection with a #wide street#, the #street wall# of a #building# shall rise without setback to a minimum base height of 125 feet and a maximum base height of 150 feet.

On #narrow streets#, beyond 50 feet of their intersection with a #wide street#, the #street wall# of a #building# shall rise without setback to a minimum base height of 60 feet, or the height of the #building#, whichever is less, up to a maximum base height of 125 feet.

As an alternative, the minimum and maximum base heights applicable to a #wide street# may apply along a #narrow street# to a distance of 100 feet from its intersection with a #wide street#.

# (3) Required setbacks and maximum #building# heights

# (i) Along #wide streets#

The provisions of this paragraph, (b)(3)(i), shall apply to #buildings#, or portions thereof, located on #wide streets#, and on #narrow streets# within 100 feet from their intersection with a #wide street#. The portion of such #building# above a height of 150 feet shall be set back from the #street wall# of the #building# at least 10 feet along a #wide street# and at least 15 feet

along a #narrow street#, except such dimensions may include the depth of any permitted recesses in the #street wall#. The maximum height of such #buildings# shall be 320 feet. In addition, the gross area of each of either the highest two or three #stories# of such #building# located entirely above a height of 230 feet, shall not exceed 80 percent of the gross area of the #story# directly below such highest two or three #stories#.

#### (ii) Along #narrow streets#

The provisions of this paragraph, (b)(3)(ii), shall apply to #buildings#, or portions thereof, located on #narrow streets# beyond 100 feet from their intersection with a #wide street#.

The portion of such #building# above a height of 125 feet shall be set back from the #street wall# of the #building# at least 15 feet, except such dimensions may include the depth of any permitted recesses in the #street wall#.

The maximum height of such #buildings# shall be 185 feet. For #buildings# containing #residences#, no portion of such #building# exceeding a height of 125 feet shall be nearer to a #rear yard line# than ten feet.

#### (4) Maximum length of #building wall#

The maximum length of any #story# located entirely above a height of 150 feet shall not exceed 150 feet. Such length shall be measured in plan view by inscribing within a rectangle the outermost walls at the level of each #story# entirely above a level of 150 feet.

## (5) Vertical #enlargements#

- (i) Existing #buildings# may be vertically #enlarged# by up to one #story# or 15 feet without regard to the #street wall# location requirements of paragraphs (b)(1) and (b)(2) of this Section.
- (ii) Existing #buildings# with

  #street walls# that rise without
  setback to a height of at least 80
  feet may be vertically #enlarged#
  in excess of one #story# or 15
  feet without regard to the
  #street wall# location
  requirements of paragraphs
  (b)(1) and (b)(2) of this Section,
  provided such #enlarged#
  portion is located at least 10 feet
  from a #wide street# and at
  least 15 feet from a #narrow
  street#.

# 88-331 Special height and setback regulations in Subdistrict A

For #zoning lots# in Subdistrict A, the regulations in paragraph (b) of Section 88-33 applicable to #wide streets# shall apply, except where modified or superseded by the regulations of this Section.

# (a) Maximum #building# height

The maximum height of #buildings# shall be 430 feet.

# (b) <u>Lot coverage</u>

Below a height of 290 feet, #buildings# shall have a minimum #floor area# coverage of at least 30 percent of the #lot area# of the #zoning lot#. Above a height of 290 feet, #buildings# shall have a minimum #floor area# coverage of at least 20 percent of the #lot area# of the #zoning lot#.

# (c) Modification of #bulk# regulations for #zoning lots# bounding a #public park#

In the case of a #zoning lot line# #abutting# the boundary of a #public park#, such #zoning lot line# shall be considered to be a #wide street line# for the purposes of applying all #bulk# regulations of this Resolution except for #street wall# regulations. For the purposes of applying #street wall# regulations in the case of a #zoning lot line# #abutting# the boundary of a #public park#, a line no more than 45 feet west of and parallel to the nearest boundary line of the #public park# shall be considered a #wide street line#.

(d) #Street wall# location

The #street wall# provisions of this Chapter shall apply, except that, for the portion of a #building# bounding a #public park#, the #street wall# shall be located at the #street line# for at least 50 percent of the frontage bounding the #public park# and shall rise to the minimum base height, but not higher than the maximum base height.

### <u>88-332</u>

#### Special height and setback regulations in Subdistrict B

For #zoning lots# in Subdistrict B, the regulations in paragraph (b) of Section 88-33 shall not apply. In lieu thereof, the height and setback regulations applicable in a C6-2A District shall apply.

#### 88-333 Courts

Those portions of #buildings# that contain #residences# shall be subject to the court provisions applicable in R10 Districts as set forth in Section 23-80 (Court Regulations, Minimum Distance between Windows and Walls or Lot Lines and Open Area Requirements), inclusive.

#### 88-40 YARD REGULATIONS

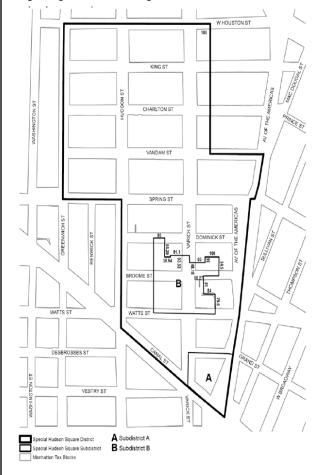
In the #Special Hudson Square District#, the yard provisions applicable in C6 Districts shall apply.

#### 88-50

# PARKING AND LOADING REGULATIONS AND CURB CUT LOCATIONS

In the #Special Hudson Square District#, the parking regulations applicable in C6-4 Districts, as set forth in Article III, Chapter 6, and as modified, pursuant to Article I, Chapter 3 (Comprehensive Off-Street Parking Regulations in Community Districts 1,2,3,4,5,6,7 and 8 in the Borough of Manhattan and a Portion of Community Districts 1 and 2 in the Borough of Queens) shall apply.

# ${\bf Appendix} \ {\bf A} \\ {\bf Map 1 - Special \ Hudson \ Square \ District \ and \ Subdistricts} \\$



# APPENDIX F

# Inclusionary Housing Designated Areas

The boundaries of #Inclusionary Housing designated areas# are shown on the maps listed in this Appendix F. The #Residence Districts# listed for such areas shall include #Commercial Districts# where #residential buildings# or the #residential# portion of #mixed buildings# are governed by the #bulk# regulations of such #Residence Districts#. Where #Inclusionary Housing designated areas# are mapped in #Commercial Districts#, the residential district equivalent has instead been specified for each map.

Table of Inclusionary Housing Designated Areas

# by Zoning Map

**Zoning Map** 

		Housing Designated Areas
* * *	* * *	* * *
9b	Queens CD 2	Map 1
9d	Queens CD 2	Map 1, Map 2
12a	Manhattan CD 1	Map 1
<u>12a</u>	Manhattan CD 2	<u>Map 1</u>
12c	Manhattan CD 3	Map 1
12c	Brooklyn CD 1	<b>Map 1, Map 2</b>
* * *	* * *	* * *

Community District Maps of Inclusionary

# Manhattan

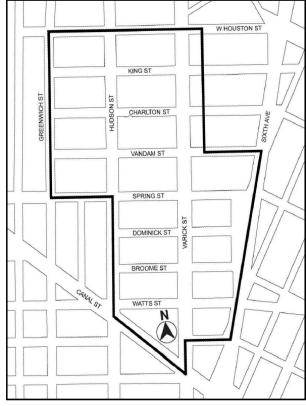
Manhattan Community District 1

Manhattan Community District 2

In the M1-6 Districts within the areas shown on the following

<u>Map 1</u>

## #Special Hudson Square District# - see Section 88-32



Portion of Community District 2, Manhattan

#### No. 4

#### CD 2 N 120381 (A) ZRM

IN THE MATTER OF an application submitted by The Rector, Church-Wardens and Vestrymen of Trinity Church in the City of New York pursuant to Section 201 of the New York City Charter for an amendment of the Zoning Resolution of the City of New York, to add Article VIII Chapter 8, establishing the Special Hudson Square District in Community District 2, Borough of Manhattan and to modify related Sections.

Matter in <u>underline</u> is new, to be added; Matter in strikeout is to be deleted; Matter with # # is defined in Section 12-10; \* \* indicates where unchanged text appears in the Zoning Resolution

#### Article 1 **General Provisions**

# Chapter 1

Title, Establishment of Controls and Interpretation of

Regulations

#### 11-12 **Establishment of Districts**

Establishment of the Special Hillsides Preservation District

In order to carry out the special purposes of this Resolution as set forth in Article XI, Chapter 9, the #Special Hillsides Preservation District# is hereby established.

Establishment of the Special Hudson Square District

In order to carry out the special purposes of this Resolution as set forth in Article VIII, Chapter 8, the #Special Hudson Square District# is hereby established.

Establishment of the Special Hudson Yards District

In order to carry out the special purposes of this Resolution as set forth in Article IX, Chapter 3, the #Special Hudson Yards District# is hereby established.

#### \* Chapter 2

# **Construction of Language and Definitions**

12-10

**Definitions** 

Special Hillsides Preservation District (2/2/11)

The "Special Hillsides Preservation District" is a Special Purpose District mapped in Staten Island designated by the letters "HS" in which special regulations set forth in Article XI, Chapter 9, apply.

Special Hudson Square District

The #Special Hudson Square District# is a Special Purpose  $\underline{\text{District designated by the letters "HSQ"}}, in which special$ regulations set forth in Article VIII, Chapter 8, apply.

Special Hudson Yards District (2/2/11)

The "Special Hudson Yards District" is a Special Purpose District designated by the letters "HY" in which special regulations set forth in Article IX, Chapter 3, apply.

#### Article VII - Administration

Chapter 3 - Special Permits by the Board of Standards and Appeals

#### 73-244

In C2, C3, C4\*, C6-4\*\*, M1-5A, M1-5B, M1-5M and M1-6M Districts, the Special Hudson Square District and the Special Tribeca Mixed Use District

In C2, C3, C4\*, C6-4\*\*, M1-5A, M1-5B, M1-5M and M1-6M Districts, the Special Hudson Square District and the #Special Tribeca Mixed Use District#, the Board of Standards and Appeals may permit eating or drinking establishments with entertainment and a capacity of more than 200 persons or establishments of any capacity with dancing, for a term not to exceed three years, provided that the following findings are made:

- that a minimum of four square feet of waiting area within the #zoning lot# shall be provided for each person permitted under the occupant capacity as determined by the New York City Building Code. The required waiting area shall be in an enclosed lobby and shall not include space occupied by stairs, corridors or restrooms. A plan shall be provided to the Board to ensure that the operation of the establishment will not result in the gathering of crowds or the formation of lines on the #street#;
- that the entrance to such #use# shall be a (b) minimum of 100 feet from the nearest #Residence District# boundary;
- that such #use# will not cause undue vehicular or (c) pedestrian congestion in local #streets#;
- that such #use# will not impair the character or the (d) future use or development of the surrounding residential or mixed use neighborhoods;
- that such #use# will not cause the sound level in (e) any affected conforming #residential use#, #joint living-work quarters for artists# or #loft dwelling# to exceed the limits set forth in any applicable provision of the New York City Noise Control Code;
- (f) that the application is made jointly by the owner of the #building# and the operators of such eating or drinking establishment.

The Board shall prescribe appropriate controls to minimize  $\,$ adverse effects on the character of the surrounding area, including, but not limited to, location of entrances and operable windows, provision of sound-lock vestibules, specification of acoustical insulation, maximum size of establishment, kinds of amplification of musical instruments or voices, shielding of flood lights, adequate screening, curb cuts or parking.

Any violation of the terms of a special permit may be grounds for its revocation.

- In C4 Districts where such #use# is within 100 feet from a #Residence District# boundary
- In C6-4 Districts mapped within that portion of Community District 5, Manhattan, bounded by West 22nd Street, a line 100 feet west of Fifth Avenue, a line midway between West 16th Street and West 17th Street, and a line 100 feet east of Sixth Avenue

# **Article VIII - Special Purpose Districts**

#### Chapter 8 **Special Hudson Square District**

#### **88-00** GENERAL PURPOSES

The Special Hudson Square District established in this Resolution is designed to promote and protect public health, safety and general welfare. These general goals include, among others, the following specific purposes:

- support the growth of a mixed residential, (a) commercial and industrial neighborhood by permitting expansion and new development of residential, commercial and community facility uses while promoting the retention of commercial uses and light manufacturing uses;
- recognize and enhance the vitality and character of <u>(b)</u> the neighborhood for workers and residents;
- encourage the development of buildings compatible <u>(c)</u> with existing development;
- <u>(d)</u> regulate conversion of buildings while preserving continued manufacturing or commercial use;
- <u>(e)</u> encourage the development of affordable housing; <u>(f)</u> promote the opportunity for workers to live in the vicinity of their work;

- retain jobs within New York City; and (g)
- <u>(h)</u> promote the most desirable use of land in accordance with a well-considered plan and thus conserve the value of land and buildings, and thereby protect City tax revenues.

#### <u>88-01</u> **Definitions**

<u>Definitions specifically applicable to this Chapter are set</u> forth in this Section. The definitions of other defined terms are set forth in Section 12-10 (DEFINITIONS).

Qualifying building

For the purposes of this Chapter, a "qualifying #building#" shall be any #building# that contained at least 70,000 square feet of #floor area# on (date of referral).

# **General Provisions**

<u>In harmony with the general purposes and intent of this</u> Resolution and the general purposes of the #Special Hudson Square District#, the provisions of this Chapter shall apply within the #Special Hudson Square District#. The regulations of all other Chapters of this Resolution are applicable, except as superseded, supplemented or modified by the provisions of this Chapter. In the event of a conflict between the provisions of this Chapter and other regulations of this Resolution, the provisions of this Chapter shall control.

#### 88-03 **District Plan and Maps**

The regulations of this Chapter are designed to implement the #Special Hudson Square District# Plan.

The District Plan includes the following map in the Appendix to this Chapter:

Map 1 Special Hudson Square District and Subdistrict

This map is hereby incorporated and made part of this Resolution for the purpose of specifying locations where the special regulations and requirements set forth in this Chapter apply.

#### **88-04 Subdistricts**

In order to carry out the purposes and provisions of this Chapter, the following subdistrict is established:

Subdistrict A

The Subdistrict is specified on Map 1 (Special Hudson Square District and Subdistrict) in the Appendix to this Chapter.

# **Applicability of District Regulations**

# Applicability of Article I, Chapter 5

The conversion to #dwelling units# of non-#residential buildings# erected prior to January 1, 1977, or portions thereof, shall be permitted subject to Sections 15-11 (Bulk  $\underline{Regulations)},\,15\text{-}12\ (\underline{Open\ Space\ Equivalent})\ and\ 15\text{-}30$ (Minor Modifications), paragraph (b), except as superseded or modified by the provisions of this Chapter.

# SUPPLEMENTAL USE REGULATIONS

All permitted #uses# in the underlying districts, as set forth in Section 42-10 (USES PERMITTED AS-OF-RIGHT), shall comply with the provisions set forth in this Section, inclusive.

#### 88-11 Residential Use

#Residential use# shall be permitted in accordance with the provisions of this Section.

Residential use as-of-right

#Residential use# shall be permitted as-of-right on any #zoning lot# that, on (date of referral), was not occupied by a qualifying #building#. As a condition to receiving a building permit, such absence of a qualifying #building# on the #zoning lot# must be demonstrated to the satisfaction of the Department of Buildings.

<u>(b)</u> Residential use by certification

> #Residential use# shall be permitted on a #zoning lot# that, on (date of referral), was occupied by one or more qualifying #buildings#, only upon certification by the Chairperson of the City Planning Commission that the #zoning lot#, as it existed on (date of referral), will contain at least the amount of non-#residential floor area# that existed within such qualifying #buildings# on the zoning lot on (date of referral), subject to the following:

- non-#residential floor area# that is (1)preserved within existing non-qualifying #buildings# on the #zoning lot# through restrictive declaration may count toward meeting the requirements of this certification; and
- <u>(2)</u> #floor area# from #community facility uses# with sleeping accommodations shall not count toward meeting the

requirements of this certification.

However, non-#residential floor area# converted to #residential# vertical circulation space and lobby space need not be replaced as non-#residential floor area#.

A restrictive declaration acceptable to the Department of City Planning shall be executed and recorded, binding the owners, successors and assigns to maintain the amount of non-#residential floor area# that existed within such qualifying #buildings# on (date of referral) on the #zoning lot#. Such restrictive declaration shall be recorded in the Office of the City Register. A copy of such declaration shall be provided to the Department of Buildings upon application for any building permit related to a change in #use# from non-#residential# to #residential#, or for any #development# containing #residences#.

#### 88-12 Community Facility Use

The #community facility use# regulations applicable in M1 Districts shall not apply in the #Special Hudson Square District#. In lieu thereof, all #community facility uses# listed in Use Groups 3 and 4 shall be permitted, except that #community facilities# with sleeping accommodations shall only be permitted in accordance with paragraphs (a) or (b) of this Section, as applicable.

- (a) #Community facilities# with sleeping
  accommodations shall be permitted as-of-right on
  any #zoning lot# that, on (date of referral), was not
  occupied by a qualifying #building#. As a condition
  to receiving a building permit, such absence of a
  qualifying #building# on the #zoning lot# shall be
  demonstrated to the satisfaction of the Department
  of Buildings.
- (b) #Community facilities# with sleeping
  accommodations shall be permitted on a #zoning
  lot# that, on (date of referral), was occupied by one
  or more qualifying #buildings#, only upon
  certification by the Chairperson of the City
  Planning Commission that the #zoning lot# will
  contain at least the amount of non-#residential
  floor area# that existed within qualifying
  #buildings# on the zoning lot on (date of referral),
  subject to the following:
  - (1) non-#residential floor area# that is preserved within existing non-qualifying #buildings# on the #zoning lot# through restrictive declaration may count toward meeting the requirements of this certification; and
  - (2) #floor area# from #community facility
    uses# with sleeping accommodations shall
    not count toward meeting the
    requirements of this certification.

However, non-#residential floor area# converted to vertical circulation and lobby space associated with a #community facility# with sleeping accommodations need not be replaced as non-#residential floor area#.

A restrictive declaration acceptable to the Department of City Planning shall be executed and recorded, binding the owners, successors and assigns to maintain the amount of non-#residential floor area# that existed within such qualifying #buildings# on (date of referral) on the #zoning lot#. Such restrictive declaration shall be recorded in the Office of the City Register. A copy of such declaration shall be provided to the Department of Buildings upon application for any building permit related to a change in #use# from non-#residential# to #community facility uses# with sleeping accommodations, or for any #development# containing #community facility uses# with sleeping accommodations.

(c) Ground floor #community facility uses# shall be subject to the streetscape provisions set forth in Section 88-131 (Streetscape Provisions).

#### 88-13 Commercial Use

The #commercial use# regulations applicable in M1 Districts shall apply in the #Special Hudson Square District#, except that:

- (a) food stores, including supermarkets, grocery stores, or delicatessen stores, shall not be limited as to the size of the establishment;
- (b) #uses# listed in Use Group 6A, other than food stores, Use Groups 6C, pursuant to Section 42-13, 6E, 10 and 12B, shall be limited to 10,000 square feet of #floor area# at the ground floor level, per establishment. Portions of such establishments located above or below ground floor level shall not be limited in size;
- (c) ground floor #commercial uses# shall be subject to special streetscape provisions set forth in Section 88-131 (Streetscape provisions);
- (d) #commercial uses# permitted in M1 Districts shall be subject to the modifications set forth in Section 123-22 (Modification of Use Groups 16, 17 and 18), inclusive;
- (e) #transient hotels# shall be allowed, except that:

<u>(4)</u> #development# or #enlargement# of #transient hotels# with greater than 100 sleeping units on #zoning lots# where #residential use# is permitted as-of-right, in accordance with paragraph (a) of Section 88-11, shall only be allowed upon certification by the Chairperson of the City Planning Commission to the Commissioner of Buildings that the "residential development goal" has been met for the #Special Hudson Square District# as set forth in this paragraph, (e)(1), or, where such "residential development goal" has not been met, by special permit pursuant to Section 88-132 (Special permit for large transient hotels):

#### Residential Development Goal

The residential development goal shall be met when at least 2,255 #dwelling units#, permitted pursuant to the provisions of Section 88-11 (Residential Use), within the #Special Hudson Square District# have received temporary or final certificates of occupancy subsequent to [date of enactment].

- (5) A change of #use# within a qualifying #building# to a #transient hotel# with greater than 100 sleeping units shall only be allowed by special permit, pursuant to Section 88-132;
- (f) eating or drinking establishments with entertainment and a capacity of more than 200 persons, or establishments of any capacity with dancing, are permitted only by special permit of the Board of Standards and Appeals, pursuant to Section 73-244.

#### 88-131 Streetscape provisions

For #zoning lots# with #street# frontage of 50 feet or more, the location of certain #uses# shall be subject to the following #use# requirements:

- (d) For #uses# located on the ground floor or within five feet of #curb level#, limited to Use Groups 6A, 6C, 7B, 8A, 8B, 9A, 10A, 12A and 12B, shall have a depth of at least 30 feet from the #building wall# facing the #street# and shall extend along a minimum of 50 percent of the width of the #street# frontage of the #zoning lot#.
- (e) The remainder of the #street# frontage of the #zoning lot# may be occupied by any permitted #uses#, lobbies or entrances to parking spaces, except that lobbies shall be limited to a total width of 40 feet per #street# frontage. The 30 foot minimum depth requirement shall not apply where a reduction in such depth is necessary in order to accommodate a #residential lobby# or vertical circulation core.
- (f) In Subdistrict A, for portions of a #building#
  bounding a #public park#, the ground floor #use#
  requirements of paragraph (a) of this Section shall
  apply to 100 percent of the width of the #street#
  frontage of the #zoning lot#, and #residential#
  lobbies and #schools# shall be permitted #uses# on
  the ground floor for purposes of compliance with
  paragraph (a) of this Section.

For #zoning lots# with #street frontage# of less than 50 feet, no special ground floor #use# requirements shall apply.

Enclosed parking spaces, or parking spaces covered by a #building#, including such spaces #accessory# to #residences#, shall be permitted to occupy the ground floor provided they are located beyond 30 feet from the #building wall# facing the #street#.

Any ground floor #street wall# of a #development# or #enlargement# that contains #uses# listed in Use Groups 1 through 15, not including #dwelling units#, shall be glazed ith transparent materials which may include # windows#, transom windows or glazed portions of doors, provided such transparent materials have a minimum width of two feet. Such transparency shall occupy at least 50 percent of the surface area of each such ground floor #street wall# between a height of two feet, and 12 feet or the height of the ground floor ceiling, whichever is higher, as measured from the adjoining sidewalk. The lowest level of any transparency that is provided to satisfy the requirements of this Section shall not be higher than four feet above the #curb level#, with the exception of transom windows. In addition, the maximum width of a portion of the ground floor level #street wall# without transparency shall not exceed ten feet. However, where an entrance to a parking facility is provided, the requirements of this Section shall not apply to that portion of the ground floor #street wall# occupied by such an entrance.

#### 88-132 Special permit for large transient hotels

(c) <u>Developments or enlargements</u>

In the #Special Hudson Square District#, prior to the "residential development goal" set forth in paragraph (f) of Section 88-13 (Commercial Use) having been achieved, the City Planning Commission may permit #developments# or #enlargements# of #transient hotels# with greater than 100 sleeping units on #zoning lots# where #residential use# is permitted as-of-right, in

accordance with paragraph (a) of Section 88-11 (Residential Use), provided the Commission finds that:

- (1) sufficient development sites are available in the area to meet the "residential development goal"; or
- (2) a harmonious mix of #residential# and non-#residential uses# has been established in the surrounding area, and such #transient hotel# resulting from a #development# or #enlargement# is consistent with the character of such surrounding area.

#### (d) Changes of use

In the #Special Hudson Square District#, the City Planning Commission may permit the change of #use# of #floor area# within qualifying #buildings# to a Use Group 5 #transient hotel# with greater than 100 sleeping units provided that, at minimum, the amount of #floor area# changed to such #transient hotel# is:

- (2) preserved for Use Group 6B office #use# within a qualifying #building# located within the #Special Hudson Square District#, or
- (2) created for Use Group 6B office #use#
  within a #building developed# after (date
  of referral), or within the #enlarged#
  portion of a #building#, where such
  #enlargement# was constructed within
  one year of the date an application
  pursuant to this Section is filed with the
  Department of City Planning (DCP). Such
  #developed# or #enlarged buildings# may
  be located anywhere within the #Special
  Hudson Square District#, and shall have
  either temporary or final certificates of
  occupancy for Use Group 6B office #use#.

In order to permit such change of #use#, the Commission shall find that the proposed #transient hotel# is so located as not to impair the essential character, or the future use or development, of the surrounding area.

A restrictive declaration acceptable to the DCP shall be executed and recorded, binding the owners, successors and assigns to preserve an amount of Use Group 6B office #use# within a qualifying #building#, or created within a #development# or #enlargement#, as applicable. Such restrictive declaration shall be recorded in the Office of the City Register. A copy of such declaration shall be provided to the Department of Buildings upon application for any building permit related to a change in #use# from Use Group 6B office #use# to any other #use#.

The Commission may prescribe additional conditions and safeguards to minimize adverse effects on the character of the surrounding area.

#### 88-14 Manufacturing Use

In the #Special Hudson Square District#, #manufacturing uses# permitted in M1 Districts shall be subject to the modifications set forth in Section 123-22 (Modification of Use Groups 16, 17 and 18), inclusive.

#### 88-20 SIGN REGULATIONS

In the #Special Hudson Square District#, #signs# are subject to the regulations applicable in C6-4 Districts, as set forth in Section 32-60, inclusive.

# SPECIAL BULK REGULATIONS

Except as modified in this Chapter, the following bulk regulations shall apply:

- (c) For #developments#, #enlargements#, or changes of #use# containing #residences#, the #bulk# regulations of an R10 District, as set forth in Article II, Chapter 3 (Bulk Regulations for Residential Buildings in Residence Districts) shall apply;
- (d) For #developments#, #enlargements#, or changes of
  #use# containing #manufacturing#, #commercial#
  or #community facility uses#, the #bulk#
  regulations set forth in Article IV, Chapter 3 (Bulk
  Regulations), shall apply.

For the purposes of applying the regulations of this Section, Greenwich Street shall be a #wide street#.

#### 88-31 Floor Area Regulations

Except in Subdistrict A, the maximum #floor area# ratio for #zoning lots# that do not contain #residences# shall be 10.0; no #floor area# bonuses shall apply.

The maximum base #floor area ratio# for #zoning lots# that contain #residences# shall be 9.0 plus an amount equal to 0.25 times the non-#residential floor area ratio# provided on the #zoning lot#, provided that such base #floor area ratio# does not exceed 10.0. Such #floor area ratio# may be increased to a maximum of 12.0 only as set forth in Section

88-32 (Inclusionary Housing).

# 88-311 Special floor area regulations in Subdistrict A

For #zoning lots# in Subdistrict A that do not contain #residences#, the maximum #floor area# ratio shall be 10.0; no #floor area# bonuses shall apply.

For #zoning lots# in Subdistrict A containing #residences#, the maximum #floor area ratio# shall be 9.0 plus an amount equal to 0.25 times the non-#residential floor area ratio# provided on the #zoning lot#, provided that such base #floor area ratio# does not exceed 10.0.

Any floor space designated for #use# as a #school# shall be exempted from the definition of #floor area# for the purposes of calculating the permitted #floor area ratio# for #community facility uses# and the total maximum #floor area ratio# of the #zoning lot#, provided that such school is either:

- (a) a public school, subject to the jurisdiction of the
  New York City Department of Education, pursuant
  to an agreement accepted by the School
  Construction Authority; or
- (b) a charter school, subject to the New York State Education Law, pursuant to an agreement with a charter school organization.

#### 88-32 Inclusionary Housing

The #Special Hudson Square District#, except Subdistrict A, shall be an #Inclusionary Housing designated area#, and the provisions of Section 23-90 (INCLUSIONARY HOUSING) applicable to R10 Districts shall apply.

#### 88-33 Height and Setback

In the #Special Hudson Square District#, the height and setback regulations of the underlying districts shall not apply. In lieu thereof, the provisions of this Section shall apply to all #buildings#.

- (a) Rooftop regulations
  - (1) Permitted obstructions

The provisions of Section 33-42 shall apply to all #buildings#, except that elevator or stair bulkheads, roof water tanks, cooling towers or other mechanical equipment (including enclosures), may penetrate a maximum height limit, provided that either the product, in square feet, of the #aggregate width of street walls# of such obstructions facing each #street# frontage, times their average height, in feet, shall not exceed a figure equal to eight times the width, in feet, of the #street wall# of the #building# facing such frontage; or that the #lot coverage# of all such obstructions does not exceed 20 percent of the #lot coverage# of the #building#, and the height of all such obstructions does not exceed 40 feet.

In addition, dormers may penetrate a maximum base height provided that on any #street# frontage, the aggregate width of all dormers at the maximum base height does not exceed 60 percent of the length of the #street wall# of the highest #story# entirely below the maximum base height. For each foot of height above the maximum base height, the aggregate width of all such dormers shall be decreased by one percent of the #street wall# width of the highest #story# entirely below the maximum base height.

(2) Screening requirements for mechanical equipment

For all #developments#, #enlargements# and #conversions# of non-#residential floor area# to #residences#, all mechanical equipment located on any roof of a #building or other structure# shall be fully screened on all sides. However, no such screening requirements shall apply to water tanks.

# (b) Height and setback

(1) #Street wall# location

On #wide streets#, and on #narrow streets# within 50 feet of their intersection with a #wide street#, the #street wall# shall be located on the #street line# and extend along the entire #street# frontage of the #zoning lot# up to the minimum base height or the height of the #building#, whichever is less. On #narrow streets# beyond 50 feet of their intersection with a #wide street#, the #street wall# shall be located on the #street line#. For the purposes of this paragraph, (b), portions of #street walls# located up to 18 inches from a #street <u>line# shall be considered to be located on</u> the #street line# where a vertical element of such #street wall# is located on the #street line# and rises without setback

from ground level to the top of the second #story# at intervals of at least once every 15 feet in plan and, above the level of the second #story#, where a vertical element rises without setback to the applicable minimum base height at an interval of at least once every 30 feet in plan.

On the ground floor, recesses shall be permitted where required to provide access to the #building#, provided such recesses do not exceed three feet in depth as measured from the #street line#.

Above the level of the ground floor, recesses shall be permitted beyond 20 feet of an adjacent #building# and beyond 30 feet of the intersection of two #street lines#, as follows:

(i) Along #wide streets#

Recesses shall be provided at the level of each #story# entirely above a height of 60 feet, up to the maximum base height of the #building#. Such recesses shall have a minimum depth of five feet and a width between 10 and 40 percent of the #aggregate width of street wall# of the #building# at the level of any #story#.

(ii) Along #narrow streets#

Above the level of the second #story#, recesses in #street walls# deeper than 18 inches shall be permitted. Such recesses may not exceed 30 percent of the #aggregate width of street wall# of the #building# at the level of any #story.

(2) Base height

On #wide streets#, and on #narrow streets# within 50 feet of their intersection with a #wide street#, the #street wall# of a #building# shall rise without setback to a minimum base height of 125 feet and a maximum base height of 150 feet.

On #narrow streets#, beyond 50 feet of their intersection with a #wide street#, the #street wall# of a #building# shall rise without setback to a minimum base height of 60 feet, or the height of the #building#, whichever is less, up to a maximum base height of 125 feet.

As an alternative, the minimum and maximum base heights applicable to a #wide street# may apply along a #narrow street# to a distance of 100 feet from its intersection with a #wide street#.

- (3) Required setbacks and maximum #building# heights
  - (i) Along #wide streets#

The provisions of this paragraph, (b)(3)(i), shall apply to #buildings#, or portions thereof, located on #wide streets#, and on #narrow streets# within 100 feet from their intersection with a #wide street#. The portion of such #building# above a height of 150 feet shall be set back  $\underline{from\ the\ \#street\ wall\#\ of\ the}$ #building# at least 10 feet along a #wide street# and at least 15 feet along a #narrow street#, except such dimensions may permitted recesses in the #street wall#. The maximum height of such #buildings# shall be 320 feet. In addition, the gross area of each of either the highest two or three #stories# of such #building# located entirely above a height of 230 feet, shall  $\underline{not\ exceed\ 80\ percent\ of\ the}$ gross area of the #story# directly below such highest two or three #stories#.

(ii) Along #narrow streets#

The provisions of this paragraph, (b)(3)(ii), shall apply to #buildings#, or portions thereof, located on #narrow streets# beyond 100 feet from their intersection with a #wide street#.

The portion of such #building# above a height of 125 feet shall be set back from the #street wall# of the #building# at least 15 feet, except such dimensions may include the depth of any permitted recesses in the #street wall#.

The maximum height of such #buildings# shall be 185 feet.

For #buildings# containing #residences#, no portion of such #building# exceeding a height of 125 feet shall be nearer to a #rear yard line# than ten feet.

(4) Maximum length of #building wall#

The maximum length of any #story# located entirely above a height of 150 feet shall not exceed 150 feet. Such length shall be measured in plan view by inscribing within a rectangle the outermost walls at the level of each #story# entirely above a level of 150 feet.

(5) Vertical #enlargements#

- (i) Existing #buildings# may be vertically #enlarged# by up to one #story# or 15 feet without regard to the #street wall# location requirements of paragraphs (b)(1) and (b)(2) of this Section.
- (ii) Existing #buildings# with
  #street walls# that rise without
  setback to a height of at least 80
  feet may be vertically
  #enlarged# in excess of one
  #story# or 15 feet without
  regard to the #street wall#
  location requirements of
  paragraphs (b)(1) and (b)(2) of
  this Section, provided such
  #enlarged# portion is located at
  least 10 feet from a #wide
  street# and at least 15 feet from
  a #narrow street#.

#### 88-331 Special height and setback regulations in Subdistrict A

For #zoning lots# in Subdistrict A, the regulations in paragraph (b) of Section 88-33 applicable to #wide streets# shall apply, except where modified or superseded by the regulations of this Section.

- (a) Maximum #building# height
  The maximum height of #buildings# shall be 430 feet.
- (b) Lot coverage

Below a height of 290 feet, #buildings# shall have a minimum #floor area# coverage of at least 30 percent of the #lot area# of the #zoning lot#. Above a height of 290 feet, #buildings# shall have a minimum #floor area# coverage of at least 20 percent of the #lot area# of the #zoning lot#.

(c) Modification of #bulk# regulations for #zoning lots# bounding a #public park#

In the case of a #zoning lot line# #abutting# the boundary of a #public park#, such #zoning lot line# shall be considered to be a #wide street line# for the purposes of applying all #bulk# regulations of this Resolution except for #street wall# regulations. For the purposes of applying #street wall# regulations in the case of a #zoning lot line# #abutting# the boundary of a #public park#, a line no more than 45 feet west of and parallel to the nearest boundary line of the #public park# shall be considered a #wide street line#.

(d) #Street wall# location

The #street wall# provisions of this Chapter shall apply, except that, for the portion of a #building# bounding a #public park#, the #street wall# shall be located at the #street line# for at least 50 percent of the frontage bounding the #public park# and shall rise to the minimum base height, but not higher than the maximum base height.

#### 88-332 Courts

Those portions of #buildings# that contain #residences# shall be subject to the court provisions applicable in R10 Districts as set forth in Section 23-80 (Court Regulations, Minimum Distance between Windows and Walls or Lot Lines and Open Area Requirements), inclusive.

#### 88-40 YARD REGULATIONS

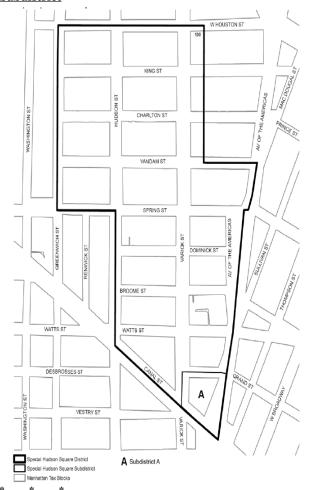
In the #Special Hudson Square District#, the yard provisions applicable in C6 Districts shall apply.

# 88-50 PARKING AND LOADING REGULATIONS AND CURB CUT LOCATIONS

In the #Special Hudson Square District#, the parking regulations applicable in C6-4 Districts, as set forth in Article III, Chapter 6, and as modified, pursuant to Article I, Chapter 3 (Comprehensive Off-Street Parking Regulations in Community Districts 1,2,3,4,5,6,7 and 8 in the Borough of Manhattan and a Portion of Community Districts 1 and 2 in the Borough of Queens) shall apply

#### Appendix A

<u>Map 1 - Special Hudson Square District and</u> Subdistrict



# APPENDIX F Inclusionary Housing Designated Areas

The boundaries of #Inclusionary Housing designated areas# are shown on the maps listed in this Appendix F. The #Residence Districts# listed for such areas shall include #Commercial Districts# where #residential buildings# or the #residential# portion of #mixed buildings# are governed by the #bulk# regulations of such #Residence Districts#. Where #Inclusionary Housing designated areas# are mapped in #Commercial Districts#, the residential district equivalent has instead been specified for each map.

Inclusionary Housing Designated Areas

### by Zoning Map

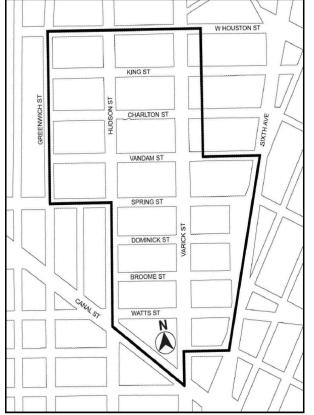
~, 201111g 1:10	-P	
Zoning Map	Community Distr	ict Maps of Inclusionary Housing Designated Areas
* * *	* * *	* * *
9b	Queens CD 2	Map 1
9d	Queens CD 2	Map 1, Map 2
12a	Manhattan CD 1	Map 1
<u>12a</u>	Manhattan CD 2	<u>Map 1</u>
12c	Manhattan CD 3	Map 1
12c	Brooklyn CD 1	<b>Map 1, Map 2</b>
* * *	* * *	* * *
* * *		
Manhattan		
Manhattan Co	mmunity District 1	
* * *		

Manhattan Community District 2

In the M1-6 Districts within the areas shown on the following Map 1:

<u>Map 1</u>

# ${\tt \#Special\ Hudson\ Square\ District\#-see\ Section\ 88-32}$



Portion of Community District 2, Manhattan

#### NOTIC

On Wednesday, November 28, 2012, at 10:00AM in Spector Hall, at the Department of City Planning, 22 Reade Street, in Lower Manhattan, a public hearing is being held by the City Planning Commission in conjunction with the above ULURP hearing to receive comments related to a Draft Environmental Impact Statement (DEIS) (CEQR # 12DCP045M) concerning zoning map and zoning text amendments affecting an 18-block area within the Hudson Square neighborhood of Manhattan Community District 2. The affected area is bounded generally by West Houston and Vandam Streets to the north, Avenue of the Americas and approximately 100 feet east of Varick Street to the east, Canal and Spring Streets to the south, and Hudson and Greenwich Streets to the west. The Proposed Action would facilitate a proposal by the applicant, the Rector, Church-Wardens and Vestrymen of Trinity Church in the City of New York, to create a Special Purpose zoning district (the "Special Hudson Square District"), within the affected area, allow new residential development to occur in the Special Hudson Square District, incentivize affordable housing, institute provisions to limit conversions of non-residential buildings to residential use and retain certain commercial uses. The public hearing will also consider a modification to the Proposed Action, (ULURP No. 120381ZRM(A)). Written comments on the DEIS are requested and would be received and considered by the Lead Agency until Monday, December 10, 2012.

This hearing is being held pursuant to the State Environmental Quality Review Act (SEQRA) and City Environmental Quality Review (CEQR), CEQR No. 12DCP045M.

#### BOROUGH OF QUEENS No. 5 PROLOGIS JFK SITE

C 130023 PPQ
IN THE MATTER OF an application submitted by the NYC
Department of Citywide Administrative Services (DCAS),
pursuant to Section 197-c of the New York City Charter, for
the disposition of city-owned property located in the JFK
Industrial Business Zone, on the south side of 146th Avenue,
between 153rd Court and 157th Street (Block 14260, p/o Lot
1), pursuant to zoning.

#### BOROUGH OF BROOKLYN No. 6 4 METROTECH PLAZA OFFICE SPACE

N 130111 PXK

CD 2

IN THE MATTER OF a Notice of Intent to acquire office space submitted by the Department of Citywide Administrative Services, pursuant to Section 195 of the New York City Charter for use of property located at 4 MetroTech (Block 2059, Lot 1) (HRA offices).

#### BOROUGH OF MANHATTAN No. 7 1112 ST. NICHOLAS AVENUE OFFICE SPACE CD 12 N 130106 PXM

IN THE MATTER OF a Notice of Intent to acquire office space submitted by the Department of Citywide Administrative Services, pursuant to Section 195 of the New York City Charter for use of property located at 1112 St. Nicholas Avenue (Block 2124, Lot 1) (CB 12 offices).

#### 

IN THE MATTER OF a communication dated October 19, 2012, from the Executive Director of the Landmarks Preservation Commission regarding the landmark designation of the East Village/Lower East Side Historic District, by the Landmarks Preservation Commission on October 9, 2012 (Designation List No. 460/LP-2491). The district houndaries are:

district boundaries are: Area I of the East Village/Lower East Side Historic District consists of the property bounded by a line beginning at the northeast corner of Second Avenue and East 2nd Street, extending westerly across Second Avenue and continuing westerly along the northern curbline of East 2nd Street to its intersection with a line extending southerly from the western side wall of 26 East 2nd Street, northerly along the western side wall of 26 East 2nd Street, easterly along the northern property line of 26 East 2nd Street and a portion of the northern property line of 28 East 2nd Street, northerly along a portion of the western property line of 28 East 2nd Street, easterly along a portion of the northern property line of 28 East 2nd Street and the northern property lines of 30 to 36 East 2nd Street to the western curbline of Second Avenue, northerly along the western curbline of Second Avenue to its intersection with a line extending easterly from the southern property line of 43 Second Avenue, westerly along the southern property line of 43 Second Avenue, northerly along the western property lines of 43 to 45-47 Second Avenue, westerly along a portion of the southern property line of 30 East 3rd Street to the northern curbline of East 3rd Street, westerly along the southern curbline of East 3rd Street to its intersection with a line extending southerly from the western property line of 7 East 3rd Street, northerly along the western property line of 7 East 3rd Street, westerly along the southern property line of 56 East 4th Street and a portion of the southern property line of 54 East 4th Street, northerly along a portion of the western property line of 54 East 7th Street, westerly along a portion of the southern property line of 54 East 7th Street, northerly along a portion of the western property line of 54 East 7th Street to the northern curbline of East 4th Street, easterly along the northern curbline of East 4th Street to its intersection with a line extending southerly from the western property line of 57 East 4th Street, northerly along the western property line of 57 East 4th Street, westerly along a portion of the southern property line of 210-214 East 5th Street, northerly along the western property line of 210-214 East 5th Street to the northern curbline of East 5th Street, westerly along the northern curbline of East 5th Street to its intersection with a line extending southerly from the western property line of 207 East 5th Street, northerly along the western property line of 207 East 5th Street, easterly along the northern property lines of 207 to 223 East 5th Street and a portion of the northern property line of 225 East 5th Street, northerly along the western property line of 226 East 6th Street to the southern curbline of East 6th Street, easterly along the southern curbline of East 6th Street to its intersection with a line extending southerly from the western property line of 103 Second Avenue (aka 239 East 6th Street), northerly along the western property lines of 103 Second Avenue (aka 239 East 6th Street) and 105 Second Avenue and a portion of the western property line of 107-113 Second Avenue, easterly along a portion of the northern property line of 107-113
Second Avenue, northerly along a portion of the western property line of 107-113 Second Avenue and the western property line of 46 East 7th Street to the northern curbline of East 7th Street, westerly along the northern property line of East 7th Street, to its intersection with a line or the street of the st

East 7th Street to its intersection with a line extending

southerly from the western property line of 11 East 7th Street, northerly along the western property line of 11 East 7th Street, easterly along the northern property lines of 11 to 39 East 7th Street and a portion of the northern property line of 41-43 East 7th Street, northerly along western property line of 125 Second Avenue, easterly along a portion of the northern property line of 125 Second Avenue, northerly along the western property lines of 127 Second Avenue to 131 Second Avenue (aka 36 St. Mark's Place) to the southern curbline of St. Mark's Place, easterly along the southern curbline of St. Mark's Place, southerly along the western curbline of Second Avenue to the southwest corner of Second Avenue and East 7th Street, easterly along the southern curbline of East 7th Street to its intersection with a line extending southerly from the western property line of 49 East 7th Street, northerly along the western property line of 49 East 7th Street, easterly along the northern property line of 49 East 7th Street, northerly along a portion of the western property line of 51 East 7th Street, easterly along the northern property lines of 51 to 65 East 7th Street, southerly along a portion of the eastern property line of 65 East 7th Street, easterly along the northern property lines of 67 to 69 East 7th Street, northerly along a portion of the western property line of 71 East 7th Street, easterly along the northern property lines of 71 to 73-75 East 7th Street, southerly along a portion of the eastern property line of 73-75 East 7th Street, easterly along the northern property line of 77 East 7th Street, northerly along a portion of the western property line of 79 East 7th Street, easterly along the northern property lines of 79 to 85 East 7th Street, southerly along the eastern property line of 85 East 7th Street to the northern curbline of East 7th Street, westerly along the northern curbline of East 7th Street to its intersection with a line extending northerly from the eastern property line of 84 East 7th Street, southerly along the eastern property line of 84 East 7th Street, westerly along the southern property line of 84 East 7th Street, southerly along a portion of the eastern property line of 82 East 7th Street and the eastern property line of 341 East 6th Street, continuing across East 6th Street and along the eastern property line of 340 East 6th Street, westerly along the southern property lines of 340 to 306.308 westerly along the southern property lines of 340 to 306-308 East 6th Street, southerly along the eastern property line of 92-94 Second Avenue, westerly along a portion of the southern property line of 92-94 Second Avenue, southerly along the eastern property line of 88-90 Second Avenue (aka 301 East 5th Street) to the southern curbline of East 5th Street, easterly along the southern curbline of East 5th Street to its intersection with a line extending northerly from the eastern property line of 86 Second Avenue (aka 300 East 5th Street), southerly along the eastern property lines of 86 Second Avenue (aka 300 East 5th Street) to 72 Second Avenue (aka 91 East 4th Street) to the northern curbline of East 4th Street, westerly along the northern curbline of East 4th Street to its intersection with a line extending northerly from the eastern property line of 68-70 Second Avenue (aka 86 East 4th Street), southerly along the eastern property lines of 68-70 Second Avenue (aka 86 East 4th Street) to 64 Second Avenue, easterly along a portion of the northern property line of 60-62 Second Avenue, southerly along the eastern property line of 60-62 Second Avenue, easterly along a portion of the northern property line of 51-55 East 3rd Street, northerly along a portion of the western property line of 51-55 East 3rd Street, easterly along a portion of the northern property line of 51-55 East 3rd Street and the northern property line of 57 East 3rd Street, southerly along the eastern property line of 57 East 3rd Street to the southern curbline of East 3rd Street, easterly along said curbline to a point on a line extending northerly from the eastern property line of 64 East 3rd Street, southerly along the eastern property line of 64 East 3rd Street, easterly along a portion of the northern property line of 52-74 East 2nd Street, southerly along the eastern property line of 52-74 East 2nd Street, westerly along a portion of the southern property line of 52-74 East 2nd Street, southerly along the eastern property line of 80 East 2nd Street to the northern curbline of East 2nd Street, westerly along said curbline to a point on a line extending northerly from the eastern property line of 77 East 2nd Street, southerly along said line and the eastern property line of 77 East 2nd Street, westerly along the southern property lines of 77 and 75 East 2nd Street, southerly along a portion of the eastern property line of 67-69 East 2nd Street, westerly along the southern property lines of 67-69 and 59-63 East 2nd Street, northerly along a portion of the western property line of 59-63 East 2nd Street, westerly along the southern property line of 47-55 East 2nd Street southerly along a portion of the eastern property line of 43-45 East 2nd Street (aka 32-34 Second Avenue), westerly along the southern property line of 43-45 East 2nd Street to the eastern curbline of Second Avenue, northerly along said curbline, easterly along the southern curbline of East 2nd Street to a point on a line extending southerly from the western property line of 52-74 East 2nd Street, northerly along said line and the western property line of 52-74 East 2nd Street, westerly along the southern property lines of 54-56 and 50-52 East 3rd Street, northerly along a portion of the western property line of 50-52 East 3rd Street, westerly along the southern property lines of 48 through 40-42 East 2nd Street (aka 50-52 Second Avenue) to the eastern curbline of Second Avenue, and southerly along said curbline to the

point or place of beginning.

Area II of the East Village/Lower East Side Historic District consists of the property bounded by a line beginning at the northeast corner of First Avenue and East 7th Street, extending northerly along the eastern curbline of First Avenue to its intersection with a line extending westerly from the northern property line of 122 First Avenue, easterly along the northern property line 122 First Avenue, northerly along a portion of the western property line of 95 East 7th Street, asterly along the northern property lines of 95 to 109 East 7th Street, southerly along a portion of the eastern property line of 109 East 7th Street, easterly along the northern property line of 111-115 East 7th Street, southerly along a portion of the eastern property ling of 117-119 East 7th Street, easterly the northern property lines of 117-119 to 129 East 7th Street, southerly along the eastern property line of 129 East 7th Street to the northern curbline of East 7th Street, westerly along the northern curbline of East 7th Street to its intersection with a line extending northerly from the eastern property line of 122 East 7th Street, southerly along the eastern property line of 122 East 7th Street, easterly along the northern property lines of 439 to 441 East 6th Street and 101 Avenue A to the western curbline of Avenue A, southerly along the western curbline of Avenue A to the northern curbline of East 6th Street, westerly along the northern curbline of East 6th Street to its intersection with a line extending southerly from the western property line of 405 East 6th Street, northerly along said property line, easterly along the northern property line of 405 East 6th Street, northerly along the western property line of 94 East 7th Street and across East 7th Street to its northern curbline, and westerly along the northern curbline of East 7th Street to the point of the beginning.  $\,$ 

YVETTE V. GRUEL, Calendar Officer City Planning Commission 22 Reade Street, Room 2E New York, New York 10007 Telephone (212) 720-3370

#### **COMMUNITY BOARDS**

PUBLIC HEARINGS

PUBLIC NOTICE IS HEREBY GIVEN THAT the following matters have been scheduled for public hearing by Community Boards:

#### BOROUGH OF BROOKLYN

COMMUNITY BOARD NO. 18 - Wednesday, November 21, 2012, 7:00 P.M., Community Board Office, 1097 Bergen Avenue, Brooklyn, NY

#### BSA# 206-12-BZ

Premises: 2372 East 70th Street between Avenues W and X An application filed pursuant to Section 23-141 of the Zoning Resolution for a special permit to legalize removal of existing one-car garage and convert the area into recreational use in a R3-1 zoning district.

**☞** n15-21

PUBLIC NOTICE IS HEREBY GIVEN THAT the following matters have been scheduled for public hearing by Community Boards:

#### BOROUGH OF BROOKLYN

COMMUNITY BOARD NO. 10 - Monday, November 19, 2012, 7:15 P.M., Norwegian Christian Home, 1250 67th Street, Brooklyn, NY

DCA renewal application for unenclosed sidewalk cafe for 9 tables and 19 seats at 8406 Third Avenue Restaurant Corp. d/b/a Sofia, 8406 Third Avenue.

n13-19

## **DISTRICTING COMMISSION**

■ PUBLIC MEETING

#### AMENDED NOTICE OF PUBLIC MEETING

NOTICE IS HEREBY GIVEN THAT the City of New York 2012-2013 Districting Commission will hold a public meeting on November 15, 2012 at 7:00 P.M. at New York Law School Auditorium, 185 West Broadway, New York, NY 10013. It is anticipated that videoconferencing will be used to allow for the participation of two Commission members; one member will be located in Washington, DC, and the second member will be located in international waters. The public has the right to attend the meeting at any of the locations. Please contact the Commission at (212) 442-6940 for specific locations, if needed. The New York meeting location is fully accessible to those with physical disabilities.

# EMPLOYEES RETIREMENT SYSTEM

■ INVESTMENT MEETING

Please be advised that the next Investment Meeting of the Board of Trustees of the New York City Employees' Retirement System has been scheduled for Tuesday, November 20, 2012 at 9:30 A.M. to be held at the New York City Employees' Retirement System, 335 Adams Street, 22nd Floor Boardroom, Brooklyn, NY 11201-3751.

n13-19

### LANDMARKS PRESERVATION COMMISSION

PUBLIC HEARINGS

NOTICE IS HEREBY GIVEN that pursuant to the provisions of Title 25, chapter 3 of the Administrative Code of the City of New York (Sections 25-307, 25-308, 25,309, 25-313, 25-318, 25-320) (formerly Chapter 8-A, Sections 207-6.0, 207-7.0, 207-12.0, 207-17.0, and 207-19.0), on Tuesday, **November 27, 2012 at 9:00 A.M.** in the morning of that day, a public hearing will be held in the Conference Room at 1 Centre Street Oth Fleer Persugae of Manhattan with respect to the Street, 9th Floor, Borough of Manhattan with respect to the following properties and then followed by a public meeting. Any person requiring reasonable accommodation in order to participate in the hearing or attend the meeting should call or write the Landmarks Commission no later than five (5) business days before the hearing or meeting.

CERTIFICATE OF APPROPRIATENESS BOROUGH OF QUEENS 12-2297 - Block 1266, lot 7501-79-15 35th Avenue - Jackson Heights Historic District A neo-Georgian style apartment building designed by Cohn Brothers and built in 1936-37. Application is to legalize the installation of an areaway fence without Landmarks Preservation Commission permit(s). Community District 3.

CERTIFICATE OF APPROPRIATENESS BOROUGH OF BROOKLYN 13-5383 - Block 2563, lot 72-127 Milton Street - Greenpoint Historic District An Italianate style rowhouse designed by Thomas C. Smith and built c. 1876. Application is to alter window openings at the rear elevation and excavate the rear yard. Community District 1.

CERTIFICATE OF APPROPRIATENESS BOROUGH OF BROOKLYN 13-2190 - Block 249, lot 34-146 Montague Street - Brooklyn Heights Historic District A 19th century rowhouse, later altered with Gothic style elements. Application is to legalize a display box installed without a Landmarks Preservation Commission permit. Zoned R7-1, C1-3. Community District 2.

CERTIFICATE OF APPROPRIATENESS BOROUGH OF BROOKLYN 13-6245 - Block 244, lot 17-177 Montague Street - Former Brooklyn Trust Company Building- Individual & Interior Landmark A neo-Italian Renaissance style bank building and banking hall designed by York & Sawyer and built in 1913-16. Application is to alter the facade, and install a canopy. Community District 2.

CERTIFICATE OF APPROPRIATENESS BOROUGH OF BROOKLYN 12-2916 - Block 261, lot 29-90 Joralemon Street - Brooklyn Heights Historic District A Greek Revival style rowhouse built in 1855. Application is to install a cornice. Community District 2.

CERTIFICATE OF APPROPRIATENESS BOROUGH OF BROOKLYN 13-1756 - Block 221, lot 29-70 Henry Street - Brooklyn Heights Historic District A one-story store building built in the 19th Century and later altered. Application is to demolish the existing building and construct a new building. Zoned R7-1, C1-5. Community District 2.

CERTIFICATE OF APPROPRIATENESS BOROUGH OF BROOKLYN 13-7280 - Block 238, lot 8-1 Pierrepont Street - Brooklyn Heights Historic District A brick apartment house with neo-Gothic style features designed by Caughey & Evans and built in 1924. Application is to establish a Master Plan governing the future installation of windows at the 11th and 12th floors. Community District 2.

CERTIFICATE OF APPROPRIATENESS BOROUGH OF BROOKLYN 13-6583 - Block 1922, lot 1-171-185 Steuben Street - Pratt Institute Faculty Rowhouses-Individual Landmark

Eight Colonial Revival style rowhouses designed by Hobart A. Walker and built in 1907. Application is to replace windows. Community District 2.

CERTIFICATE OF APPROPRIATENESS BOROUGH OF BROOKLYN 13-6265 -Block 235, lot 37-105 Willow Street - Brooklyn Heights Historic District An Eclectic-Diverse style rowhouse built between 1861-1879. Application is to construct a rooftop bulkhead and railing and alter windows on the rear facade. Community District 2.

CERTIFICATE OF APPROPRIATENESS BOROUGH OF BROOKLYN 13-6099 - Block 1073, lot 14-20 Montgomery Place - Park Slope Historic District A rowhouse with Romanesque Revival style elements built in 1897-98. Application is to excavate the cellar. Zoned R7B. Community District 6.

CERTIFICATE OF APPROPRIATENESS BOROUGH OF BROOKLYN 13-4696 - Block 1151, lot 80-175 Prospect Place - Prospect Heights Historic District An altered Italianate style rowhouse built circa 1870. Application is to excavate the rear yard and to construct a rear yard addition. Zoned R6B. Community District 6.

CERTIFICATE OF APPROPRIATENESS BOROUGH OF MANHATTAN 13-7939 - Block 172, lot 5-372 Broadway - Tribeca East Historic District An Italianate style store and loft building built in 1852-54. Application is to construct a rooftop addition, alter the lotline facade and fire-escapes, and install storefront infill. Zoned C6-4A. Community District 1.

CERTIFICATE OF APPROPRIATENESS BOROUGH OF MANHATTAN 13-5558 - Block 294, lot 8-54 Canal Street - S. Jarmulowsky Bank Building - Individual Landmark

A neo-Renaissance style bank and office building designed by Rouse & Goldstone and built in 1911-12. Application is to construct a rooftop addition, and to install windows, balconies and ground-floor infill. Zoned C6-2C. Community District 1.

CERTIFICATE OF APPROPRIATENESS BOROUGH OF MANHATTAN 13-6664 - Block 617, lot 1-76 Greenwich Avenue - Greenwich Village Historic District A brick building built in the mid -1980's and designed by Ferrenz and Taylor. Application is to amend Certificate of Appropriateness 12-7254 for the demolition of the building and the construction of a park. Community District 2.

CERTIFICATE OF APPROPRIATENESS BOROUGH OF MANHATTAN 11-7958 - Block 592, 79 lot -123 Washington Place - Greenwich Village Historic District A transitional Federal style rowhouse built in 1831. Application is to construct a rear yard addition, alter a dormer window, and excavate the rear yard. Zoned R6. Community District 2.

CERTIFICATE OF APPROPRIATENESS BOROUGH OF MANHATTAN 13-3756 - Block 590, lot 10-275 Bleecker Street - Greenwich Village Historic District -

Extension II A Federal/Italianate style row house, built c.1818 and altered in 1876. Application is to modify storefront cladding installed without Landmarks Preservation Commission permits. Community District 2.

CERTIFICATE OF APPROPRIATENESS BOROUGH OF MANHATTAN 13-6318 - Block 672, lot 1-601 West 26th Street - Starrett-Lehigh Building - Individual

An International style warehouse building designed by Russell G. and Walter M. Cory with Yasuo Matsui and built in 1930-31. Application is to replace windows. Community District 4.

CERTIFICATE OF APPROPRIATENESS BOROUGH OF MANHATTAN 13-6228 - Block 1015, lot 29-1501 Broadway - Paramount Building - Individual I A French Beaux-Arts style-inspired skyscraper designed by Rapp and Rapp and built in 1926-1927. Application is to install a marquee with LED lighting and to create window openings. Community District 5.

CERTIFICATE OF APPROPRIATENESS BOROUGH OF MANHATTAN 13-6206 - Block 875, lot 35-141 East 19th Street - Gramercy Park Historic District A rowhose with Italianate style details built in 1842 and altered in the early 20th Century. Application is to construct an addition and stair bulkhead. Zoned R8B, LH1. Community District 6.

CERTIFICATE OF APPROPRIATENESS BOROUGH OF MANHATTAN 13-6148 - Block 1198, lot 60-70 West 85th Street - Upper West Side/Central Park Historic

A Romanesque Revival style rowhouse designed by John G. Prague and built in 1894-95. Application is to construct rooftop and rear yard additions. Community District 7.

CERTIFICATE OF APPROPRIATENESS BOROUGH OF MANHATTAN 13-1690 - Block 1249, lot 16-337 West 87th Street -Riverside-West End Historic District A Renaissance Revival style rowhouse design by Thom and Wilson and built in 1893. Application is to construct a rear vard addition. Zoned R8. Community District 7.

CERTIFICATE OF APPROPRIATENESS BOROUGH OF MANHATTAN 13-6410 - Block 1501, lot 1-1080 Fifth Avenue - Expanded Carnegie Hill Historic District A Modern style apartment building designed by Wechsler & Schimenti and built in 1960-61. Application is to modify the door surround and replace window and door grilles. Community District 8.

CERTIFICATE OF APPROPRIATENESS BOROUGH OF MANHATTAN 13-6306 - Block 1379, lot 51-30 East 65th Street - Upper East Side Historic District An apartment house designed by Kikkins & Lyras and built

in 1959. Application is to modify the vestibule and replace the canopy. Community District 8. CERTIFICATE OF APPROPRIATENESS BOROUGH OF MANHATTAN 13-6628 - Block 1405, lot 14-

131 East 70th Street, aka 960 Lexington Avenue - Upper

East Side Historic District An rowhouse designed by Robert Mook and built circa 1871, and altered in the Anglo- Italianate style by Grosvenor Atterbury in 1909-11. Application is to replace an existing rear addition. Zoned C1-5, R9X. Community District 8.

CERTIFICATE OF APPROPRIATENESS BOROUGH OF MANHATTAN 13-5210 - Block 1383, lot 36-686 Park Avenue - Upper East Side Historic District A neo-Federal style residence designed by Delano and Aldrich built in 1917-19. Application is to install an LED sign box. Zoned R-10. Community District 8.

n13-27

#### PUBLIC MEETING

NOTICE IS HEREBY GIVEN THAT PURSUANT to the provisions of Title 25, Chapter 3 of the Administrative Code of the City of New York that on Tuesday, November 20, 2012, there will be a Public Meeting of the Landmarks Preservation Commission in the Public Hearing Chamber at 1 Centre Street, 9th Floor North, Borough of Manhattan, City of New York. For information about the Public Meeting agenda, please contact the Public Information Officer at (212) 669-7817.

#### **BOARD OF STANDARDS AND APPEALS**

■ PUBLIC HEARING

#### NOVEMBER 27, 2012, 10:00 A.M.

NOTICE IS HEREBY GIVEN of a public hearing, Tuesday morning, November 27, 2012, 10:00 A.M., at 40 Rector Street, 6th Floor, New York, N.Y. 10006, on the following matters:

#### SPECIAL ORDER CALENDAR

743-59-BZAPPLICANT - Peter Hirshman, for VM 30 Park, LLC,

SUBJECT – Application June 14, 2012 – Extension of Term of a previously approved variance, granted pursuant to Section 7e of the 1916 zoning resolution and Section 60 (1d) of the Multiple Dwelling Law, which permitted attended transient parking limited to twenty (20) unused or surplus spaces, which expired on June 14, 2011; Waiver of the Rules.

R10 & R9x zoning district.
PREMISES AFFECTED – 30 Park Avenue, southwest corner of East 36th Street and Park Avenue, Block 865, Lot 40, Borough of Manhattan.

**COMMUNITY BOARD #6M** 

# APPEALS CALENDAR

APPLICANT – Fried Frank by Richard G. Leland, Esq., for Take Two Outdoor Media LLC c/o Van Wagner Communication LLC.

OWNER OF PREMISES - G.A.L. Manufacturing Company SUBJECT – Application April 6, 2012 –Appeal from determination of Bronx Borough Commissioner of the Department of Buildings regarding right to maintain existing advertising sign in manufacturing district. MI-1 Zoning District PREMISES AFFECTED – 50 East 153rd Street, bounded by Metro North and the Metro North Station; an off ramp to the Major Deegan Expressway, E. 157th Street, E. 153rd Street and the Bronx Terminal Market, Block 2539, Lot 132, Borough of Bronx.
COMMUNITY BOARD #4BX

90-12-A
APPLICANT – Fried Frank by Richard G. Leland, Esq., for Van Wagner Communication LLC.
OWNER OF PREMISES – Robal Arlington Corporation.
SUBJECT – Application April 11, 2012 – Appeal from determination of Manhattan Borough Commissioner of the Department of Revilding progradies right to maintain exists. Department of Buildings regarding right to maintain existing advertising sign in manufacturing district.

PREMISES AFFECTED – 111 Varick Street, between

Broome and Dominick Street, Block 578, Lot 71, Borough of

Manhattan.
COMMUNITY BOARD #2M

# NOVEMBER 27, 2012, 1:30 P.M.

NOTICE IS HEREBY GIVEN of a public hearing, Tuesday Street, 6th Floor, New York, N.Y. 10006, on the following

ZONING CALENDAR

 $\mathbf{106\text{-}12\text{-}BZ}$ APPLICANT - Eric Palatnik, P.C., for Edgar Soto, owner; Autozone, Inc., lessee. SUBJECT – Application April 17, 2012 – Special Permit (§73-50) to permit the development of a new one-story Use Group 6 retail store contrary to rear yard §33-292. C8-3

zoning district.
PREMISES AFFECTED – 2102 Jerome Avenue between

East Burnside Avenue and East 181st Street, Block 3179, Lot

COMMUNITY BOARD #5BX

156-12-BZ

APPLICANT – Sheldon Lobel, for Prospect Equities Operation, LLC, owner. SUBJECT – Application May 17, 2012 – Variance (§72-21) to

permit construction of a mixed-use affordable housing building with ground floor commercial use contrary to \$23-851 (minimum inner court dimensions). C1-4/R7A zoning district. PREMISES AFFECTED – 816 Washington Avenue, southwest corner of Washington Avenue and St. John's Place, Block 1176, Lot 90, Borough of Brooklyn. COMMUNITY BOARD #8BK

276-12-BZ

APPLICANT – Rothkrug Rothkrug & Spector LLP, for 833 Flatbush, LLC c/o Jem Realty, owner; Blink 833 Flatbush

Avenue Inc., lessee.

SUBJECT – Application September 11, 2012 – Special

Permit (§73-36) to permit a physical culture establishment

(Blink) within portions of existing commercial building in a C2-4 zoning district.

PREMISES AFFECTED – 833/45 Flatbush Avenue aka 2/12Linden Boulevard, northeast corner of Flatbush Avenue and Linden Boulevard, Block 5086, Lot 8, Borough of Brooklyn. COMMUNITY BOARD #14BK

APPLICANT – John M. Marmora, Esq., for Robert J. Panzarella, BSB Real Estate Holdings LLC, J & J Real Estate Holdings LLC, owners.

SUBJECT – Application September 18, 2012 – Special Permit (§73-52) to extend by 25'-0" a commercial use into a residential zoning district to permit the development of a proposed eating and drinking establishment (McDonald's) with accessory drive thru. C8-2 and R5 zoning district. PREMISES AFFECTED – 3143 Atlantic Avenue, northwest corner of Atlantic Avenue between Hale Avenue and Norwood Avenue, Block 3960, Lot 58, Borough of Brooklyn COMMUNITY BOARD #5BK

Jeff Mulligan, Executive Director

**☞** n15-16

## PROPERTY DISPOSITION

#### CITYWIDE ADMINISTRATIVE **SERVICES**

ASSET MANAGEMENT

■ PUBLIC AUCTION

PROPOSED LEASES OF CERTAIN NEW YORK CITY REAL PROPERTY SEALED BID PUBLIC LEASE AUCTION

PUBLIC NOTICE IS HEREBY GIVEN THAT The Department of Citywide Administrative Services, Asset Management will conduct a Sealed Bid Public Lease Auction pertaining to Long-Term Leases, Short-Term Leases and Licenses on December 4, 2012, at 1 Centre Street, 18th floor Bid Room, New York, New York 10007. Sealed bids will be accepted from 10:00 A.M. to 11:00 A.M. and opened at 11:00

The offerings, including Terms and Conditions and Special Terms and Conditions, are set forth in a brochure which will be available on November 1, 2012. For further information, including a brochure and a bid packet, please visit the DCAS website after November 1, 2012 at nyc.gov/dcas or contact Shelley Goldman at 212-386-0608.

In accordance with Section 384 of the City Charter, long term leases will be offered for the properties listed below at Sealed Bid Public Lease Auction. A Public Hearing was held on August 15, 2012 at 22 Reade Street, in the Borough of Manhattan in the matter of the two properties listed below.

Brooklyn, Block 6036, Part of Lot 1

Property Address: 8501 Fifth Avenue Property Type: Ground floor retail store and basement space

Minimum Annua<u>l</u> Bid:

Thursday, November 8, 2012, Inspection Dates: 11:00 A.M. to 12:00 P.M.

Friday, November 16, 2012, 10:00 A.M. to 11:00 A.M.

Brooklyn, Block 6036, Part of Lot 1

8509 Fifth Avenue Property Address: Property Type: Ground floor retail store and basement space

Minimum Annual Bid: \$85,680

Thursday, November 8, 2012, Inspection Dates: 10:00 A.M. to 11:00 A.M. Friday, November 16, 2012, 11:00 A.M. to 12:00 P.M.

NOTE: Individuals requesting Sign Language Interpreters should contact the Mayor's Office of Contract Services, Public Hearings Unit, 253 Broadway, Room 915, New York, NY 10007, (212) 788-7490, no later than fourteen (14) days prior

TDD users should call VERIZON relay services.

o16-d4

#### PROPOSED LEASES OF CERTAIN NEW YORK CITY REAL PROPERTY SEALED BID PUBLIC LEASE AUCTION

PUBLIC NOTICE IS HEREBY GIVEN THAT The Department of Citywide Administrative Services, Asset Management will conduct a Sealed Bid Public Lease Auction pertaining to Long-Term Leases, Short-Term Leases and Licenses on December 4, 2012, at 1 Centre Street, 18th floor Bid Room, New York, New York 10007. Sealed bids will be accepted from 10:00 A.M. to 11:00 A.M. and opened at 11:00

The offerings, including Terms and Conditions and Special Terms and Conditions, are set forth in a brochure which will be available on November 1, 2012. For further information, including a brochure and a bid packet, please visit the DCAS website after November 1, 2012 at nyc.gov/dcas, or contact us at 212-386-0335.

In accordance with New York Administrative Code Section 4-203, the properties listed below will be offered at Sealed Bid Public Lease Auction:

# Queens, Block 3880, Lot 91

Property Description:

Unimproved land located approximately 167 feet from the north west corner of Margaret Place and Trotting Course

Minimum Monthly Bid:

Inspection Dates: Tuesday, November 13, 2012,

1:00 P.M. to 2:00 P.M. Tuesday, November 20, 2012, 11:00 A.M. to 12:00 P.M.

#### Staten Island, Block 1107, Lot 100

Property Description: Unimproved land and adjacent land underwater located approximately 86 feet north of Richmond Terrace between Winant Street and Newark Avenue

Minimum Monthly Bid: \$6,000 Inspection Dates:

Friday, November 9, 2012, 12:00 P.M. to 1:00 P.M. Thursday, November 15, 2012, 11:00 A.M. to 12:00 P.M.

Brooklyn, Block 2896, Lot 999

Property Description: Unimproved land (bed-of-street) located at the bed of Skillman Street between Morgan Avenue and Vandervoort Avenue

Minimum Monthly Bid:

Inspection Dates:

Wednesday, November 14, 2012, 11:00 A.M. to 12:00 P.M.
Tuesday, November 20, 2012, 1:00 P.M. to 2:00 P.M.

# Queens, Block 13420, Lots: 8 and 999

Property Description:

Unimproved land located west side of 183rd Street, 200 feet south of the southwest corner of 150th Drive and 183rd

Minimum Monthly Bid: Inspection Dates:

Thursday, November 15, 2012, 12:00 P.M. to 1:00 P.M. Wednesday, November 21, 2012, 11:00 A.M. to 12:00 P.M.

Queens, Block 13432, Lots: Part of Lot 6, Part of Lot 20, Part of Lot 21, Part of Lot 40, Part of Lot 46, Part of Lot 49, Part of Lot 53;

Block 13433, Lots: Part of Lot 2, 5, 10, Part of Lot 15, Part of Lot 20, Part of Lot 23, Part of Lot 29, Part of Lot 34, Part of Lot 36, Part of Lot 53, Part of Lot 55, Part of Lot 57, 59, 69, Part of Lot 999 (formerly known as 150th Road) Property Description:

Unimproved land located on the east side of 183rd Street, 80 feet north of Rockaway Bouleyard

Minimum Monthly Bid: \$23,460

Inspection Dates:

Thursday, November 15, 2012, 1:00 P.M. to 2:00 P.M. Wednesday, November 21, 2012, 12:00 P.M. to 1:00 P.M.

NOTE: Individuals requesting Sign Language Interpreters should contact the Mayor's Office of Contract Services, Public Hearings Unit, 253 Broadway, Room 915, New York, NY 10007, (212) 788-7490, no later than fourteen (14) days prior to the auction.

TDD users should call VERIZON relay services.

n1-d4

## CITYWIDE PURCHASING

■ NOTICE

The Department of Citywide Administrative Services, Office of Citywide Purchasing is currently selling surplus assets on the internet. Visit

http://www.publicsurplus.com/sms/nycdcas.ny/browse/home. To begin bidding, simply click on 'Register' on the home page. There are no fees to register. Offerings may include but are not limited to: office supplies/equipment, furniture, building supplies, machine tools, HVAC/plumbing/electrical equipment, lab equipment, marine equipment, and more. Public access to computer workstations and assistance with placing bids is available at the following locations:

- DCAS Central Storehouse, 66-26 Metropolitan Avenue,
- Middle Village, NY 11379
   DCAS, Office of Citywide Purchasing, 1 Centre Street, 18th Floor, New York, NY 10007.

n1-d4

# **POLICE**

OWNERS ARE WANTED BY THE PROPERTY CLERK DIVISION OF THE NEW YORK CITY POLICE DEPARTMENT.

The following listed property is in the custody, of the Property Clerk Division without claimants.

Recovered, lost, abandoned property, property obtained from prisoners, emotionally disturbed, intoxicated and deceased persons; and property obtained from persons incapable of caring for

Motor vehicles, boats, bicycles, business machines, cameras, calculating machines, electrical and optical property, furniture, furs, handbags, hardware, jewelry, photographic equipment, radios, robes, sound systems, surgical and musical instruments, tools, wearing apparel, communications equipment, computers, and other miscellaneous articles.

Inquiries relating to such property should be made in the Borough concerned, at the following office of the Property Člerk. FOR MOTOR VEHICLES

(All Boroughs): College Auto Pound, 129-01 31 Avenue, College Point, NY 11354, (718) 445-0100

Gowanus Auto Pound, 29th Street and 2nd Avenue, Brooklyn, NY 11212, (718) 832-3852 Erie Basin Auto Pound, 700 Columbia Street,

Brooklyn, NY 11231, (718) 246-2029

# FOR ALL OTHER PROPERTY

Manhattan - 1 Police Plaza, New York, NY 10038, (212) 374-4925.

Brooklyn - 84th Precinct, 301 Gold Street, Brooklyn, NY 11201, (718) 875-6675. Bronx Property Clerk - 215 East 161 Street, Bronx, NY 10451, (718) 590-2806.

Queens Property Clerk - 47-07 Pearson Place, Long Island City, NY 11101, (718) 433-2678. Staten Island Property Clerk - 1 Edgewater Plaza, Staten Island, NY 10301, (718) 876-8484.

# **PROCUREMENT**

"Compete To Win" More Contracts! Thanks to a new City initiative - "Compete to Win" - the NYC Department of Small Business Services offers a new set of FREE services to help create more opportunities for minority and women-owned businesses to compete, connect and grow their business with the City. With NYC Construction Loan, Technical Assistance, NYC Construction Mentorship, Bond Readiness, and NYC Teaming services, the City will be able to help even more small businesses than before.

● Win More Contracts at nyc.gov/competetowin

"The City of New York is committed to achieving excellence in the design and construction of its capital program, and building on the tradition of innovation in architecture and engineering that has contributed to the City's prestige as a global destination. The contracting opportunities for construction/construction services and construction-related services that appear in the individual agency listings below reflect that commitment to excellence.

### CITYWIDE ADMINISTRATIVE **SERVICES**

CITYWIDE PURCHASING

SOLICITATIONS

Services (Other Than Human Services)

PUBLIC SURPLUS ONLINE AUCTION - Other -PIN# 0000000000 - DUE 12-31-14

Use the following address unless otherwise specified in notice, to secure, examine or submit bid/proposal documents, vendor pre-qualification and other forms; specifications/ blueprints; other information; and for opening and reading of bids at date and time specified above.

Department of Citywide Administrative Services, 66-26 Metropolitan Avenue, Queens Village, NY 11379. Donald Lepore (718) 417-2152; Fax: (212) 313-3135; dlepore@dcas.nyc.gov

s6-f25

#### MUNICIPAL SUPPLY SERVICES

AWARDS

Goods

HP PRINTER SUPPLIES - DOB - Intergovernmental Purchase – PIN# 8571300130 – AMT: \$150,000.00 – TO: Calculator and Computer Center, Inc., 555 Theodore Fremd Avenue, Suite B102, Rye, NY 10580. OGS PT#58424.

• PRINTER AGGREGATE PURCHASE - NYPD Intergovernmental Purchase - PIN# 8571300087 -AMT: \$173,975.00 – TO: Corporate Computer Solutions, Inc., 55 Halstead Avenue, Harrison, NY 10528. OGS PT#59176.

Suppliers wishing to be considered for a contract with the Office of General Services of New York State are advised to contact the Procurement Services Group, Corning Tower, Room 3711, Empire State Plaza, Albany, NY 12242 or by phone: 518-474-6717.

**☞** n15

■ VENDOR LISTS

Goods

**EQUIPMENT FOR DEPARTMENT OF SANITATION -**In accordance with PPB Rules, Section 2.05(c)(3), an acceptable brands list will be established for the following equipment for the Department of Sanitation:

- A. Collection Truck Bodies B. Collection Truck Cab Chassis
- C. Major Component Parts (Engine, Transmission, etc.)

Applications for consideration of equipment products for inclusion on the acceptable brands list are available from: Mr. Edward Andersen, Procurement Analyst, Department of Citywide Administrative Services, Office of Citywide Procurement, 1 Centre Street, 18th Floor, New York, NY 10007. (212) 669-8509.

j5-d31

# CORRECTION

# CENTRAL OFFICE OF PROCUREMENT

Services (Other Than Human Services)

ASSESSMENT TOOL FOR THE INDIVIDUALIZED CORRECTIONS ACHIEVEMENT NETWORK (ICAN) PROGRAM – Negotiated Acquisition – PIN# 072201325SPP – DUE 11-19-12 AT 2:00 P.M. – The Department is seeking an interview-based assessment tool that can be administered in 30 minutes or less, that has been validated nationally and that can be administered to males and females, adults, and

A copy of the solicitation and RFP can be downloaded from the DOC website at http://www.nyc.gov/html/doc/html/  $\,$  $contracting/contracting.\\ shtml$ 

There is a limited number of suppliers available and able to perform the work. I-CAN will provide skill-building and discharge preparation services to eligible pre-trial and sentenced male and female inmates during their incarceration and post-release in the community.

Use the following address unless otherwise specified in notice, to secure, examine or submit bid/proposal documents, yendor pre-qualification and other forms; specifications/ blueprints; other information; and for opening and reading of bids at date and time specified above.

Department of Correction, The Bulova Corporate Center, 75-20 Astoria Blvd., Suite 160, East Elmhurst, NY 11370. Shaneza Shinath (718) 546-0684; Fax: (718) 278-6218; shaneza. shinath@doc.nyc.gov

o30-n15

#### ENVIRONMENTAL PROTECTION

#### AGENCY CHIEF CONTRACTING OFFICER

INTENT TO AWARD

Services (Other Than Human Services)

CAT-415 - Sole Source - Available only from a single source - PIN# 82613S0005 – DUE 12-05-12 – DEP intends to enter into a Sole Source Agreement with the Catskill Watershed Corporation for CAT-415: Septic System Rehabilitation and Replacement Program IV-Home Reimbursement. This Capital contract was negotiated with the Catskill Watershed Corporation ("CWC") pursuant to the 2007 FAD Part II,(2012-2017) and consistent with the 2010 Water Supply Permit whereby DEP will provide Thirty-six million dollars (\$36,000,000) for the continuation and implementation of the Residential Septic Repair and Remediation Program, to be known here as the Septic IV Program. The City has agreed to commit significant new resources for the continuation and expansion of key watershed protection and partnership programs in the City's watershed that lies west of the Hudson River ("West of Hudson Watershed") which were initially funded and implemented pursuant to the 1997 Watershed Memorandum of Agreement ("Watershed MOA"). Any firm which believes it can also provide the required service IN THE FUTURE is invited to so, indicated by letter which must be received no later than December 05, 2012, 4:00PM at : Department of Environmental Protection, Agency Chief Contracting Officer, 59-17 Junction Blvd, 17th Floor, Flushing, NY 11373, ATTN: Ms. Debra Butlien, dbutlien@dep.nyc.gov, (718) 595-3423.

Use the following address unless otherwise specified in notice, to secure, examine or submit bid/proposal documents, vendor pre-qualification and other forms; specifications/ blueprints; other information; and for opening and reading of bids at date and time specified above.

Department of Environmental Protection, 59-17 Junction Blvd., 17th Floor, Flushing, NY 11373. Glorivee Roman (718) 595-3226; Fax: (718) 595-3208; glroman@dep.nyc.gov

**☞** n15-21

#### **HEALTH AND HOSPITALS** CORPORATION

The New York City Health and Hospitals Corporation is regularly soliciting bids for supplies and equipment at its Central Purchasing Offices, 346 Broadway, New York City, Room 516, for its Hospitals and Diagnostic and Treatment Centers. All interested parties are welcome to review the bids that are posted in Room 516 weekdays between 9:00 a.m. and 4:30 p.m. For information regarding bids and the bidding process, please call (212) 442-4018.

j1-d31

# PURCHASING

ROMEY

RONDALL

RONDON

FRANKIE

KRISTI

KELVIN

9POLL

9POLL

9POLL

L

■ SOLICITATIONS

Goods

COCHLEAR BAHA IMPLANTS – Competitive Sealed Bids – PIN# QHN2013-1052EHC – DUE 12-12-12 AT 2:00 P.M.

Use the following address unless otherwise specified in notice, to secure, examine or submit bid/proposal documents, vendor pre-qualification and other forms; specifications/ blueprints; other information; and for opening and reading of bids at date and time specified above.

Health and Hospitals Corporation, 82-68 164th Street, "S" Building, 2nd Floor, Jamaica, NY 11432. Prasanna Vidyasagar (718) 883-6006; Fax: (718) 883-6220; Vidyasp@nychhc.org

#### **HUMAN RESOURCES ADMINISTRATION**

AGENCY CHIEF CONTRACTING OFFICER

AWARDS

Human / Client Services

NON-RESIDENTIAL SERVICES TO VICTIMS OF DOMESTIC VIOLENCE - Negotiated Acquisition -Judgment required in evaluating proposals -PIN# 06913H082202 – AMT: \$176,972.00 – TO: Edwin Gould Services for Children and Families, 151 Lawrence Street, 5th Floor, Brooklyn, NY 11201.Term: 10/1/2012-9/30/2013. E-PIN: 06906X0070CNVN004.

PERMANENT CONGREGATE HOUSING AND SUPPORTIVE SERVICES FOR PLWAS – Negotiated Acquisition – Judgment required in evaluating proposals - PIN# 06913H082901 – AMT: \$563,434.00 – TO: Doe Fund, Inc., 232 East 84th Street, NY, NY 10028.Term: 12/1/2012 - 6/30/2013. E-PIN: 06906X0042CNVN002.

**☞** n15

#### **TRANSPORTATION**

**BRIDGES** 

■ SOLICITATIONS

Construction / Construction Services

BID EXTENSION: REPLACEMENT OF CITY ISLAND ROAD BRIDGE OVER EASTCHESTER BAY, BRONX Competitive Sealed Bids – PIN# 84112BXBR618 – DUE 01-16-13 AT 11:00 A.M. – BID EXTENSION: This Project is Federally aided and is subject to the provision of Title 23, U.S. code, as amended, and applicable New York State Statutes. In compliance with these provisions the minimum wages to be paid to laborers and mechanics are included in wage schedules that are set out in the bid

Disadvantaged Business Enterprises (DBE) will be afforded full opportunity to submit bids and the City of New York hereby notifies all bidders that it will affirmatively ensure that any contract entered into pursuant to this advertisement will be awarded to the lowest responsible bidder without discrimination on the basis of race, color, sex, sexual orientation, national origin, age or place of residence. Prospective bidder's attention is also directed to the requirements of schedule "H" in the proposal concerning DBE participation in the contract. The schedule of proposed DBE participation is to be submitted by the apparent low bidder within seven (7) calendar days after the date of opening of

Non-compliance with the 7 day submittal requirement, the stipulations of Schedule "H" or submittal of bids in which any of the prices for lump sum or unit items are significantly unbalanced to the potential detriment of the Department may be cause for a determination of non-responsiveness and the rejection of the bid. The award of this contract is subject to the approval of the New York State Department of Transportation and the Federal Highway Administration.

Solicitation documents (Specifications ONLY) will be available for download free of charge from the City Record Website at City Record On-Line (http://a856-\_ internet.nyc.gov/nycvendoronline/home.asp) Drawings are not available for download and MUST be purchased. A printed copy of the solicitation and drawing set can be purchased at: New York City Department of Transportation, Office of the Agency Chief Contracting Officer, Contract Management Unit, 55 Water Street, Ground Floor, New York, New York 10041, between 9:00 A.M. - 3:00 P.M., Monday to Friday, excluding holidays. The entrance is located on the South side of the Building facing the Vietnam Veterans Memorial. You will not be allowed in the building without government issued identification (driver's license, passport, etc.) A deposit of \$50.00 is required for the specification book and a deposit of \$50.00 is required for drawings set in the form of a certified check or money order

payable to the New York City Department of Transportation. No cash or personal checks accepted. Please be advised that the deadline for receiving questions from prospective bidders has been extended to November 21,

All questions shall be submitted in writing to Mr. Krishan Batra, P.E., Project Manager, Division of Bridges, New York City Department of Transportation, 59 Maiden Lane, 36th Floor, New York, New York 10038, Telephone No. (212) 839-4627; Fax No.: (212) 839-4699. Vendor Source ID#: 81842.

Use the following address unless otherwise specified in notice, to secure, examine or submit bid/proposal documents, vendor pre-qualification and other forms; specifications/ blueprints; other information; and for opening and reading of bids at date and time specified above. Department of Transportation, Office of the Agency Chief Contracting Officer, Contract Management Unit, 55 Water Street, Ground Floor, New York, NY 10041.

● n15

### SPECIAL MATERIALS

Bid Window (212) 839-9435.

#### **HOUSING PRESERVATION & DEVELOPMENT**

■ NOTICE

#### REQUEST FOR COMMENT REGARDING AN APPLICATION FOR A CERTIFICATION OF NO HARASSMENT

Notice Date: November 13, 2012 To: Occupants, Former Occupants, and Other Interested Parties

Property: Address A	Application #	Inquiry Period
225 Bowery, Manhattan a/k/a 223½ -225 Bowery	117/12	October 1, 2009 to Present
136 West 127th Street, Manhat	ttan 118/12	October 1, 2009 to Present
17 West 127th Street, Manhatt		October 9, 2009 to Present
255 West 121st Street, Manhat		October 10, 2009 to Present
118 West 127th Street, Manhat		October 18, 2009 to Present
4 West 31st Street, Manhattan a/k/a 4-10 West 31st Street	124/12	October 18, 2009 to Present
104 East 10th Street, Manhatta	an 127/12	October 26, 2009 to Present
563 Walton Avenue, Bronx	119/12	October 1, 2009 to Present

### Authority: SRO, Administrative Code §27-2093

Before the Department of Buildings can issue a permit for the alteration or demolition of a single room occupancy multiple dwelling, the owner must obtain a "Certification of No Harassment" from the Department of Housing Preservation and Development ("HPD") stating that there has not been harassment of the building's lawful occupants during a specified time period. Harassment is conduct by an owner that is intended to cause, or does cause, residents to leave or otherwise surrender any of their legal occupancy rights. It can include, but is not limited to, failure to provide essential services (such as heat, water, gas, or electricity), illegally locking out building residents, starting frivolous lawsuits, and using threats or physical force.

The owner of the building identified above has applied for a Certification of No Harassment. If you have any comments or evidence of harassment at this building, please notify HPD at CONH Unit, 100 Gold Street, 3rd Floor, New York, NY 10038 by letter postmarked not later than 30 days from the date of this notice or by an in-person statement made within the same period. To schedule an appointment for an in-person statement, please call (212) 863-5277, (212) 863-8211 or (212) 863-8298.

n13-20

# HANGES IN PERSONNEL

BOARD OF ELECTION POLL WORKERS FOR PERIOD ENDING 10/12/12 TITLE NAME NUM SALARY ACTION PROV EFF DATE \$1.0000 APPOINTED ROBERTS TERRANCE R ROBINSON \$1.0000 APPOINTED BARBARA 9POLL YES 01/01/12 ROBINSON DARRELL E 9POLL \$1.0000 APPOINTED 01/01/12 YES ROBINSON \$1.0000 APPOINTED LEONARD 9POLL YES 01/01/12 ROBINSON MET.TSS 9POLI \$1.0000 A P P O T N T E D 01/01/12 ROBINSON NATASHA \$1.0000 APPOINTED 01/01/12 9POLL YES ROBINSON NICOLE 9POLL \$1.0000 APPOINTED YES 01/01/12 01/01/12 01/01/12 01/01/12 RAPHEL SHANEQUA D APPOINTED APPOINTED ROBINSON \$1.0000 YES 9POLL ROBINSON APPOINTED TANIOUA 9POLL \$1.0000 YES 01/01/12 01/01/12 01/01/12 ROBINSON CHERETTA J 9POLL \$1.0000 APPOINTED YES RODNEY CARMETA 9POLL \$1.0000 APPOINTED YES 01/01/12 ANTHONY CAROL 01/01/12 01/01/12 01/01/12 RODRIGUEZ APPOINTED APPOINTED 9POLL \$1.0000 YES RODRIGUEZ DANIEL 9POLL \$1.0000 APPOINTED YES 10/01/12 DENISE ELIZABET 01/01/12 01/01/12 RODRIGUEZ YES \$1.0000 APPOINTED RODRIGUEZ GRACE 9POLL \$1.0000 APPOINTED YES 01/01/12 JENNIFER 01/01/12 01/01/12 01/01/12 RODRIGUEZ RODRIGUEZ APPOINTED APPOINTED YES YES 9POLL \$1.0000 RODRIGUEZ JIMMY 9POLL \$1.0000 APPOINTED YES 01/01/12 01/01/12 01/01/12 01/01/12 RODRIGUEZ MARIA YES \$1.0000 APPOINTED RODRIGUEZ REYNA 9POLL \$1.0000 APPOINTED YES 01/01/12 STEPHANI L SUHELLY 01/01/12 01/01/12 01/01/12 RODRIGUEZ RODRIGUEZ APPOINTED APPOINTED \$1.0000 YES 9POLL RODRIGUEZ SYLVIA 9POLL \$1.0000 APPOINTED YES 01/01/12 01/01/12 01/01/12 01/01/12 \$1.0000 APPOINTED YES ROGERS CLARENCE L 9POLL \$1.0000 APPOINTED YES 01/01/12 KAREN XAVIER 01/01/12 01/01/12 01/01/12 ROJAS ROLDAN APPOINTED APPOINTED \$1.0000 YES 9POLL SIII.ETMA ROLLINS 9POLL \$1.0000 APPOINTED YES 01/01/12 JESSE \$1.0000 YES ROLSTON JENNIFER F 9POLL \$1.0000 APPOINTED YES 01/01/12 ROMAN \$1.0000 APPOINTED YES 01/01/12 ADAM 9POLL APPOINTED 01/01/12 ROMAN EVELYN 9POLL \$1.0000 YES ROMAN JR CARLOS 9POLL \$1.0000 APPOINTED YES 01/01/12 ROMERO DARIANA \$1.0000 APPOINTED YES 01/01/12 9POLL

\$1.0000

\$1.0000

\$1.0000

APPOINTED

APPOINTED

APPOINTED

YES

YES

YES

01/01/12

01/01/12

01/01/12

	ROOSA	GREGORY	P	9POLL	\$1.0000	APPOINTED	YES	01/01/12
Ξ Ι	ROPER	VANESSA		9POLL	\$1.0000	APPOINTED	YES	01/01/12
- 1	ROQUES	SHARLENN		9POLL	\$1.0000	APPOINTED	YES	01/01/12
	ROSA	ANTHONY		9POLL	\$1.0000	APPOINTED	YES	09/29/12
-	ROSA	ZOESHA	N	9POLL	\$1.0000	APPOINTED	YES	01/01/12
	ROSARIO	XAVIER	A	9POLL	\$1.0000	APPOINTED	YES	01/01/12
- 1	ROSE	DONNA	R	9POLL	\$1.0000	APPOINTED	YES	01/01/12
- 1	ROSE	MARCUS	D	9POLL	\$1.0000	APPOINTED	YES	01/01/12
	ROSE-HENRY	CHERYLAN	ם	9POLL	\$1.0000	APPOINTED	YES	01/01/12
- 1	ROSENBERG	MARLENE	s	9POLL	\$1.0000	APPOINTED	YES	01/01/12
- 1	ROSS	PAULA	v	9POLL	\$1.0000	APPOINTED	YES	01/01/12
	ROVERANO	ROSA	A	9POLL	\$1.0000	APPOINTED	YES	01/01/12
- 1	ROWE	EUNICE	м	9POLL	\$1.0000	APPOINTED	YES	01/01/12
- 1	ROWE	FREDRIOU	N	9POLL	\$1.0000	APPOINTED	YES	01/01/12
- 1	ROWE	JACQUELI		9POLL	\$1.0000	APPOINTED	YES	01/01/12
- 1	ROYSTON	ROBIN	M	9POLL	\$1.0000	APPOINTED	YES	01/01/12
	RUBEL	SCOTT	A	9POLL	\$1.0000	APPOINTED	YES	01/01/12
- 1	RUBIN	CARY		9POLL	\$1.0000	APPOINTED	YES	01/01/12
- 1	RUCKERT	KAREN	J	9POLL	\$1.0000	APPOINTED	YES	01/01/12
- 1	RUDOLPH	TRACEY	C	9POLL	\$1.0000	APPOINTED	YES	01/01/12
- 1	RUGGIERO	ANTHONY		9POLL	\$1.0000	APPOINTED	YES	01/01/12
- 1	RUIZ	BENITA		9POLL	\$1.0000	APPOINTED	YES	01/01/12
	RUIZ	JULIO		9POLL	\$1.0000	APPOINTED	YES	01/01/12
	RUIZ-MEJIA	YANY	ĸ	9POLL	\$1.0000	APPOINTED	YES	01/01/12
	RUSSELL	JACK	W	9POLL	\$1.0000	APPOINTED	YES	01/01/12
- 1	RYALL	CHRISTIN	Α	9POLL	\$1.0000	APPOINTED	YES	01/01/12
	RYNCZAK-GORA	EWA		9POLL	\$1.0000	APPOINTED	YES	01/01/12
- 1	SABATINO	CHARLES	A	9POLL	\$1.0000	APPOINTED	YES	01/01/12
	SABIO	REGOBERT		9POLL	\$1.0000	APPOINTED	YES	01/01/12
- 1	SABO	ANNE	F	9POLL	\$1.0000	APPOINTED	YES	01/01/12
- 1	SAEZ	CHRISTIN	_	9POLL	\$1.0000	APPOINTED	YES	09/22/12
	SAJJAD	HUMAIRA		9POLL	\$1.0000	APPOINTED	YES	09/29/12
- 1	SALCEDO	OLGA	M	9POLL	\$1.0000	APPOINTED	YES	01/01/12
- 1	SALEM	CRISTINA	L	9POLL	\$1.0000	APPOINTED	YES	01/01/12
	SALMON	TRISH	T	9POLL	\$1.0000	APPOINTED	YES	01/01/12
- 1	SAMAROO	DONALD		9POLL	\$1.0000	APPOINTED	YES	01/01/12
	SAMUEL	DAVID	В	9POLL	\$1.0000	APPOINTED	YES	01/01/12
	SANCHEZ	JESSICA		9POLL	\$1.0000	APPOINTED	YES	01/01/12
- 1	SANCHEZ	LYANA		9POLL	\$1.0000	APPOINTED	YES	01/01/12
	SANDERS	JOAN	M	9POLL	\$1.0000	APPOINTED	YES	01/01/12
- 1	SANDIFORD	FITZ	R	9POLL	\$1.0000	APPOINTED	YES	01/01/12
	SANKROFT	SHON	E	9POLL	\$1.0000	APPOINTED	YES	01/01/12
ı	SANTANA	KARIMEL		9POLL	\$1.0000	APPOINTED	YES	01/01/12
ı	SANTANA	ROSA		9POLL	\$1.0000	APPOINTED	YES	01/01/12
ı	SANTANA	SARAI	F	9POLL	\$1.0000	APPOINTED	YES	01/01/12
ı	SANTIAGO	DESHIREE	_	9POLL	\$1.0000	APPOINTED	YES	01/01/12
ı	SANTIAGO	GERADO	S	9POLL	\$1.0000	APPOINTED	YES	01/01/12
ı	SANTORO	JUSTIN	P	9POLL	\$1.0000	APPOINTED	YES YES	01/01/12
- 1	SANTOS	JULISSA		9POLL	\$1.0000	APPOINTED	TED	01/01/12

**☞** n14

# **READER'S GUIDE**

The City Record (CR) is published each business day and includes notices of proposed New York City procurement actions, contract awards, and other procurement-related information. Solicitation notices for most procurements valued at or above \$100,000 for information technology and for construction and construction related services, above \$50,000 for other services, and above \$25,000 for other goods are published for at least one day. Other types of procurements, such as sole source, require notice in The City Record for five consecutive days. Unless otherwise specified, the agencies and offices listed are open for business Monday through Friday from 9:00 A.M. to 5:00 P.M., except on legal holidays.

#### NOTICE TO ALL NEW YORK CITY CONTRACTORS

The New York State Constitution ensures that all laborers, workers or mechanics employed by a contractor or subcontractor doing public work are to be paid the same wage rate that prevails in the trade where the public work is being done. Additionally, New York State Labor Law §§ 220 and 230 provide that a contractor or subcontractor doing public work in construction or building service must pay its employees no less than the prevailing wage. Section 6-109 (the Living Wage Law) of the New York City Administrative Code also provides for a "living wage", as well as prevailing wage, to be paid to workers employed by City contractors in certain occupations. The Comptroller of the City of New York is mandated to enforce prevailing wage. Contact the NYC Comptroller's Office at www.comptroller.nyc.gov, and click on Prevailing Wage Schedules to view rates.

#### CONSTRUCTION/CONSTRUCTION SERVICES OR CONSTRUCTION-RELATED SERVICES

The City of New York is committed to achieving excellence in the design and construction of its capital program, and building on the tradition of innovation in architecture and engineering that has contributed to the City's prestige as a global destination.

### VENDOR ENROLLMENT APPLICATION

New York City procures approximately \$17 billion worth of goods, services, construction and construction-related services every year. The NYC Procurement Policy Board Rules require that agencies primarily solicit from established mailing lists called bidder/proposer lists. Registration for these lists is free of charge. To register for these lists, prospective suppliers should fill out and submit the NYC-FMS Vendor Enrollment application, which can be found online at www.nyc.gov/selltonyc. To request a paper copy of the application, or if you are uncertain whether you have already submitted an application, call the Vendor Enrollment Center at (212) 857-1680.

# SELLING TO GOVERNMENT TRAINING WORKSHOP

New and experienced vendors are encouraged to register for a free training course on how to do business with New York City. "Selling to Government" workshops are conducted by the Department of Small Business Services at 110 William Street, New York, NY 10038. Sessions are convened on the second Tuesday of each month from 10:00A.M. to 12:00 P.M. For more information, and to register, call (212) 618-8845 or visit www.nyc.gov/html/sbs/nycbiz and click on Summary of Services, followed by Selling to Government.

# PRE-QUALIFIED LISTS

New York City procurement policy permits agencies to develop and solicit from pre-qualified lists of vendors, under prescribed circumstances. When an agency decides to develop a pre-qualified list, criteria for pre-qualification must be clearly explained in the solicitation and notice of the opportunity to pre-qualify for that solicitation must be published in at least five issues of the CR. Information and qualification questionnaires for inclusion on such lists may be obtained directly from the Agency Chief Contracting Officer at each agency (see Vendor Information Manual). A completed qualification questionnaire may be submitted to an Agency Chief Contracting Officer at any time, unless otherwise indicated, and action (approval or denial) shall be taken by the agency within 90 days from the date of submission. Any denial or revocation of pre-qualified status can be appealed to the Office of Administrative Trials and Hearings (OATH). Section 3-10 of the Procurement Policy Board Rules describes the criteria for the general use of pre-qualified lists. For information regarding specific pre-qualified lists, please visit www.nyc.gov/selltonyc.

# NON-MAYORAL ENTITIES

The following agencies are not subject to Procurement Policy Board Rules and do not follow all of the above procedures: City University, Department of Education, Metropolitan Transportation Authority, Health & Hospitals Corporation, and the Housing Authority. Suppliers interested in applying for inclusion on bidders lists for Non-Mayoral entities should contact these entities directly at the addresses given in the Vendor Information Manual.

#### PUBLIC ACCESS CENTER

The Public Access Center is available to suppliers and the public as a central source for supplier-related information through on-line computer access. The Center is located at 253 Broadway, 9th floor, in lower Manhattan, and is open Monday through Friday from 9:30 A.M. to 5:00 P.M., except on legal holidays. For more information, contact the Mayor's Office of Contract Services at (212) 341-0933 or visit www.nvc.gov/mocs.

#### ATTENTION: NEW YORK CITY MINORITY AND WOMEN-OWNED BUSINESS ENTERPRISES

Join the growing number of Minority and Women-Owned Business Enterprises (M/WBEs) that are competing for New York City's business. In order to become certified for the program, your company must substantiate that it: (1) is at least fifty-one percent (51%) owned, operated and controlled by a minority or woman and (2) is either located in New York City or has a significant tie to New York City's business community. To obtain a copy of the certification application and to learn more about this program, contact the Department of Small Business Services at (212) 513-6311 or visit www.nyc.gov/sbs and click on M/WBE Certification and Access.

#### PROMPT PAYMENT

It is the policy of the City of New York to pay its bills promptly. The Procurement Policy Board Rules generally require that the City pay its bills within 30 days after the receipt of a proper invoice. The City pays interest on all late invoices. However, there are certain types of payments that are not eligible for interest; these are listed in Section 4-06 of the Procurement Policy Board Rules. The Comptroller and OMB determine the interest rate on late payments twice a year: in January and in July.

#### PROCUREMENT POLICY BOARD RULES

ACCO Agency Chief Contracting Officer

The Rules may also be accessed on the City's website at www.nyc.gov/selltonyc

### COMMON ABBREVIATIONS USED IN THE CR

The CR contains many abbreviations. Listed below are simple explanations of some of the most common ones appearing in the CR:

AMT	Amount of Contract
CSB	Competitive Sealed Bid including multi-step
CSP	Competitive Sealed Proposal including multi-st
CR	The City Record newspaper
DP	Demonstration Project
DUE	Bid/Proposal due date; bid opening date
$\mathbf{EM}$	Emergency Procurement
FCRC	Franchise and Concession Review Committee
IFB	Invitation to Bid
IG	Intergovernmental Purchasing
LBE	Locally Based Business Enterprise
M/WBE	Minority/Women's Business Enterprise
NA	Negotiated Acquisition
OLB	Award to Other Than Lowest Responsive
	Bidder/Proposer
PIN	Procurement Identification Number
PPB	Procurement Policy Board
PQL	Pre-qualified Vendors List
RFEI	Request for Expressions of Interest
RFI	Request for Information
RFP	Request for Proposals
RFQ	Request for Qualifications
SS	Sole Source Procurement
ST/FED	Subject to State and/or Federal requirements

# KEY TO METHODS OF SOURCE SELECTION

CSB

The Procurement Policy Board (PPB) of the City of New York has by rule defined the appropriate methods of source selection for City procurement and reasons justifying their use. The CR procurement notices of many agencies include an abbreviated reference to the source selection method utilized. The following is a list of those methods and the abbreviations used:

> Competitive Sealed Bidding including multi-step Special Case Solicitations/Summary of

ν,
Circumstances:
Competitive Sealed Proposal including multi-step
Specifications not sufficiently definite
Judgement required in best interest of City
Testing required to evaluate
CSB or CSP from Pre-qualified Vendor List/
Advance qualification screening needed
Demonstration Project
Sole Source Procurement/only one source
Procurement from a Required Source/ST/FED
Negotiated Acquisition
For ongoing construction project only:
Compelling programmatic needs
New contractor needed for changed/additional
work
Change in scope, essential to solicit one or limited

number of contractors

NA/11	Immediate successor contractor required due to	
	termination/default	
	For Legal services only:	
NA/12	Specialized legal devices needed; CSP not	
	advantageous	
WA	Solicitation Based on Waiver/Summary of	
	Circumstances (Client Services / CSB or CSP only)	
WA1	Prevent loss of sudden outside funding	
WA2	Existing contractor unavailable/immediate need	
WA3	Unsuccessful efforts to contract/need continues	
IG	Intergovernmental Purchasing (award only)	
IG/F	Federal	
IG/S	State	
IG/O	Other	
$\mathbf{E}\mathbf{M}$	Emergency Procurement (award only):	
	An unforeseen danger to:	
EM/A	Life	
EM/B	Safety	
EM/C	Property	
EM/D	A necessary service	
AC	Accelerated Procurement/markets with significant	
	short-term price fluctuations	
SCE	Service Contract Extension/insufficient time;	
	necessary service; fair price	
	$Award\ to\ Other\ Than\ Lowest\ Responsible\ \&$	
	$Responsive\ Bidder\ or\ Proposer/Reason$	
	(award only)	
OLB/a	anti-apartheid preference	
OLB/b	local vendor preference	
OLB/c	recycled preference	

### HOW TO READ CR PROCUREMENT NOTICES

 $OLB/d \quad other: (specify)$ 

Procurement notices in the CR are arranged by alphabetically listed Agencies, and within Agency, by Division if any. The notices for each Agency (or Division) are further divided into three subsections: Solicitations, Awards; and Lists & Miscellaneous notices. Each of these subsections separately lists notices pertaining to Goods, Services, or Construction.

Notices of Public Hearings on Contract Awards appear at the end of the Procurement Section.

At the end of each Agency (or Division) listing is a paragraph giving the specific address to contact to secure, examine and/or to submit bid or proposal documents, forms, plans, specifications, and other information, as well as where bids will be publicly opened and read. This address should be used for the purpose specified unless a different one is given in the individual notice. In that event, the directions in the individual notice should be followed.

The following is a SAMPLE notice and an explanation of the notice format used by the CR.

# SAMPLE NOTICE:

# POLICE

# DEPARTMENT OF YOUTH SERVICES

**■** SOLICITATIONS

Services (Other Than Human Services)

BUS SERVICES FOR CITY YOUTH PROGRAM - Competitive Sealed Bids- PIN# 056020000293 - DUE 04-21-03 AT 11:00 A.M.

 $\label{the continuous} Use the following address \ unless otherwise specified in notice, to secure, examine or submit bid/proposal documents, vendor pre-qualification and other forms; specifications/blueprints; other information; and for opening and reading$ of bids at date and time specified above.

NYPD, Contract Administration Unit, 51 Chambers Street, Room 310, New

York, NY 10007. Manuel Cruz (646) 610-5225.

,	<b>☞</b> m27-30
ITEM	EXPLANATION
POLICE DEPARTMENT	Name of contracting agency
DEPARTMENT OF YOUTH SERVICES	Name of contracting division
■ SOLICITATIONS	Type of Procurement action
Services (Other Than Human Services)	Category of procurement
BUS SERVICES FOR CITY YOUTH PROGRAM	Short Title
CSB	Method of source selection
PIN # 056020000293	Procurement identification number
DUE 04-21-03 AT 11:00 am	Bid submission due 4-21-03 by 11:00 am; bid opening date/time is the same.
Use the following address unless otherwise specified in notice, to secure, examine or submit bid/proposal documents; etc.	Paragraph at the end of Agency Division listing providing Agency contact information
	NYPD, Contract Administration Unit 51 Chambers Street, Room 310 New York, NY 10007. Manuel Cruz (646) 610-5225.
•	Indicates New Ad
m27-30	Date that notice appears in The City