# Official Journal of The City of New York

### **VOLUME CXLV NUMBER 49**

TUESDAY, MARCH 13, 2018

**PROCUREMENT** 

Price: \$4.00

TABLE OF CONTENTS	Citywide Administrative Services 1278	THE CITY RECORD
	Office of Citywide Procurement 1278	BILL DE BLASIO
DUDI IC HEADING AND MEETING	Comptroller 1278	Mayor
PUBLIC HEARINGS AND MEETINGS	Board of Elections 1278	LISETTE CAMILO
City Planning Commission 1261	Health and Mental Hygiene 1278	Commissioner, Department of Citywide
Community Boards 1271	Agency Chief Contracting Officer 1279	Administrative Services
Board of Correction 1272	NYC Health + Hospitals 1279	
Franchise and Concession Review	Contract Services 1279	ELI BLACHMAN
Committee 1272	Parks and Recreation 1280	Editor, The City Record
Housing Authority 1272	Contracts	Published Monday through Friday except legal
Landmarks Preservation Commission 1272		holidays by the New York City Department of
Office of the Mayor	Transportation	Citywide Administrative Services under Authority
Gracie Mansion Conservancy 1273	Staten Island Ferry 1280	of Section 1066 of the New York City Charter.
Transportation	CONTRACT AWARD HEARINGS	Subscription \$500 a year, \$4.00 daily (\$5.00 by
		mail). Periodicals Postage Paid at New York, N.Y.
COURT NOTICES	Aging 1280	POSTMASTER: Send address changes to
Supreme Court 1275	SPECIAL MATERIALS	THE CITY RECORD, 1 Centre Street,
Bronx County 1275		17th Floor, New York, N.Y. 10007-1602
Bronk County         1215           Richmond County         1277	Housing Preservation and Development 1281	Editorial Office/Subscription Changes:
	Mayor's Office of Contract Services 1282	The City Record, 1 Centre Street, 17th Floor,
<i>Court Notice Map</i> 1284	Changes in Personnel 1282	New York, N.Y. 10007-1602 (212) 386-0055
PROPERTY DISPOSITION		Visit The New City Record Online (CROL)
Citywide Administrative Services 1277	LATE NOTICE	at www.nyc.gov/cityrecord for a searchable database of all notices published
0	Borough President - Manhattan 1282	in the City Record.
Office of Citywide Procurement 1277		in the end wood u
Police	<b>READER'S GUIDE</b> 1283	

**CD** 1

### PUBLIC HEARINGS AND MEETINGS

See Also: Procurement; Agency Rules

### **CITY PLANNING COMMISSION**

PUBLIC HEARINGS

**NOTICE IS HEREBY GIVEN** that resolutions have been adopted by the City Planning Commission, scheduling a public hearing on the following matters to be held at, NYC City Planning Commission Hearing Room, Lower Concourse, 120 Broadway, New York, NY, on Wednesday, March 14, 2018, at 10:00 A.M.

#### BOROUGH OF THE BRONX Nos. 1 & 2 WILLOW AVENUE REZONING No. 1

C 180088 ZMX

**IN THE MATTER OF** an application submitted by Markland 745 LLC, pursuant to Sections 197-c and 201 of the New York City Charter for the amendment of the Zoning Map, Section No. 6b:

- 1. changing from an M1-2 District to an M1-2/R6A District property bounded by a line 280 feet northwesterly of Willow Avenue, East 134th Street, a line 100 feet northwesterly of Willow Avenue, and a line 100 feet northeasterly of East 133rd Street;
- 2. changing from an M1-2 District to an M1-4/R7D District property bounded by a line 100 feet northwesterly of Willow Avenue, East 134th Street, Willow Avenue, East 133rd Street, a line 80 feet northwesterly of Willow Avenue, and a line 100 feet northeasterly of East 133rd Street;
- 3. changing from an M1-2/R6A District to an M1-4/R7D District property bounded by a line 100 feet northwesterly of Willow Avenue, a line 100 feet northeasterly of East 133rd Street, a line 80 feet northwesterly of Willow Avenue, and East 133rd Street; and
- establishing a Special Mixed Use District (MX-1) bounded by a line 280 feet northwesterly of Willow Avenue, East 134th Street, Willow Avenue, East 133rd Street, a line 80 feet northwesterly of Willow Avenue, and a line 100 feet northeasterly of East 133rd Street;

as shown on a diagram (for illustrative purposes only) dated November 27, 2017, and subject to the conditions of the CEQR Declaration E-454.

No. 2 CD 1 N 180089 ZRX IN THE MATTER OF an application submitted by Markland 445 LLC, pursuant to Section 201 of the New York City Charter, for an amendment of the Zoning Resolution of the City of New York, modifying Article XII, Chapter 3 (Special Mixed Use District) and modifying Appendix F for the purpose of establishing a Mandatory Inclusionary Housing area. Matter underlined is new, to be added; Matter struck out is to be deleted; Matter within # # is defined in Section 12-10; \* indicates where unchanged text appears in the Zoning Resolution.

ARTICLE XII SPECIAL PURPOSE DISTRICTS

Chapter 3 **Special Mixed Use District** 

123-60 SPECIAL BULK REGULATIONS

123-63

**Maximum Floor Area Ratio and Lot Coverage Requirements** for Zoning Lots Containing Only Residential Buildings in R6, **R7, R8 and R9 Districts** 

\* \*

Where the designated #Residence District# is an R6, R7, R8 or R9 District, the minimum required #open space ratio# and maximum #floor area ratio# provisions of Section 23-151 (Basic regulations for R6 through R9 Districts) shall not apply. In lieu thereof, all #residential buildings#, regardless of whether they are required to be #developed# or #enlarged#, pursuant to the Quality Housing Program, shall comply with the maximum #floor area ratio# and #lot coverage# requirements set forth for the designated district in Sections 23-153 (For Quality Housing buildings) or 23-155 (Affordable independent residences for seniors), as applicable.

Where the designated district is an R7-3 District, the maximum #floor area ratio# shall be 5.0 and the maximum #lot coverage# shall be 70 percent on an #interior# or #through lot# and 100 percent on a #corner lot#.

Where the designated district is an R9-1 District, the maximum #floor area ratio# shall be 9.0, and the maximum #lot coverage# shall be 70 percent on an #interior# or #through lot# and 100 percent on a #corner lot#.

The provisions of this Section shall not apply on #waterfront blocks#, as defined in Section 62-11. In lieu thereof, the applicable maximum #floor area ratio# and #lot coverage# requirements set forth for #residential uses# in Sections 62-30 (SPECIAL BULK REGULATIONS) through 62-32 (Maximum Floor Area Ratio and Lot Coverage on Waterfront Blocks), inclusive, shall apply.

However, in #Inclusionary Housing designated areas# and #Mandatory Inclusionary Housing areas#, as listed in the table in this Section, the maximum permitted #floor area ratio# shall be as set forth in Section 23-154 (Inclusionary Housing). The locations of such districts are specified in APPENDIX F of this Resolution.

#Special Mixed Use District#	Designated #Residence District#
MX-1 – Community District 1,	R6A R7D
Bronx	R7A R8A
MX 2 - Community District 2, Brooklyn	R6A
MX 4 – Community District 3, Brooklyn	
MX 8 - Community District 1, Brooklyn	R6 R6A R6B R7A
MX 11 - Community District 6, Brooklyn	R7-2
MX 13 – Community District 1, The Bronx	R6A R7A R7X R8A
MX 14 - Community District 6, The Bronx	R7A R7X
MX 16 - Community Districts 5 and 16 Brooklyn	R6A R7A R7D R8A

APPENDIX F

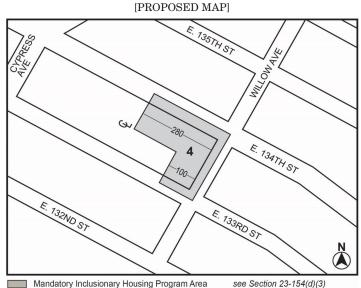
**Inclusionary Housing Designated Areas and Mandatory Inclusionary Housing Areas** 

\* \* \*

\* \* \*

### THE BRONX

**The Bronx Community District 1** 



Area 4 - [date of adoption] MIH Program Option 1

### Portion of Community District 1, The Bronx

Resolution for adoption scheduling March 14, 2018 for a public hearing.

#### **BOROUGH OF MANHATTAN** No. 3 45 BROAD STREET

C 180063 ZSM

**CD** 1 IN THE MATTER OF an application submitted by Madison 45 Broad Development LLC, pursuant to Sections 197-c and 201 of the New York City Charter for the grant of a special permit, pursuant to Sections 91-251 and 74-634 of the Zoning Resolution to allow a floor area bonus not to exceed 20 percent of the basic maximum floor area ratio for a development, located on a zoning lot where major improvements to adjacent subway stations are provided in accordance with the provisions of Section 74-634, in connection with a proposed mixed-use development on property, located at 45 Broad Street (Block 25, Lots 7 and 10), in a C5-5 District, within the Special Lower Manhattan District.

Plans for this proposal are on file with the City Planning Commission and may be seen at 120 Broadway, 31st Floor, New York, NY 10271.

#### Nos. 4-8 601 WEST 29TH STREET - DOUGLASTON **No. 4**

#### C 180127 ZMM

**CD 4** IN THE MATTER OF an application submitted by DD West 29th LLC, pursuant to Sections 197-c and 201 of the New York City Charter for the amendment of the Zoning Map, Section No. 8b:

- changing from an M2-3 District to a C6-4X District property 1. bounded by West 30th Street, Eleventh Avenue, West 29<sup>th</sup> Street, a line perpendicular to the northerly street line of West 29th Street distant 260 feet easterly (as measured along the street line) from the point of intersection of the northerly street line of West 29th Street and the easterly street line of Twelfth Avenue, a line midway between West 30th Street and West 29th Street, and a line a line 100 feet westerly of Eleventh Avenue; and
- 2 establishing a Special Hudson River Park District (HRP) bounded by:
  - West 30th Street, Eleventh Avenue, West 29th Street, a line a. perpendicular to the northerly street line of West 29th Street distant 260 feet easterly (as measured along the street line) from the point of intersection of the northerly street line of West 29<sup>th</sup> Street and the easterly street line of Twelfth Avenue, a line midway between West 30<sup>th</sup> Street and West 29<sup>th</sup> Street, and a line 100 feet westerly of Eleventh Avenue; and
  - a line perpendicular to the U.S. Bulkhead Line distant i. b. 71 feet northerly (as measured along the U.S. Bulkhead Line) from the point of intersection of the westerly prolongation of the northerly street line of West 21st Street and the U.S. Bulkhead Line;
    - ii. the U.S. Pierhead Line,
    - iii. a line 1125 feet southerly of the first named course; and
    - a line 78 feet easterly of the U.S. Bulkhead Line; iv

as shown on a diagram (for illustrative purposes only) dated November 27, 2017, and subject to the conditions of the CEQR Declaration E-455. No. 5

**CD 4** 

N 180128 ZRM IN THE MATTER OF an application submitted by DD West 29th LLC, pursuant to Section 201 of the New York City Charter, for an amendment of the Zoning Resolution of the City of New York, modifying Article VIII, Chapter 9 (Special Hudson River Park District), and related Sections, and modifying Appendix F for the purpose of establishing a Mandatory Inclusionary Housing area.

Matter <u>underlined</u> is new, to be added; Matter struck out is to be deleted; Matter within # # is defined in Section 12-10;

\*\*\* indicates where unchanged text appears in the Zoning Resolution **ARTICLE VIII** 

### SPECIAL PURPOSE DISTRICTS

**Chapter 9** 

```
Special Hudson River Park District
```

\* \* \*

### 89-02

### Definitions

For the purposes of this Chapter Section, matter in italics is defined in Section 12-10 (DEFINITIONS) or within this Section.

### Granting site

Within the #Special Hudson River Park District#, the a "granting site" is a #zoning lot#, or a portion of a #zoning lot#, within the areas identified as "A1" and "B1" on the maps in the Appendix to this Chapter, upon which development is regulated by contract, lease, covenant, declaration or otherwise to assure compliance with the purposes of this Special District and from which #floor area# may be transferred. A #granting site# may only transfer #floor area# to a #receiving site# that shares the same letter designation. For example, #granting site# "A1" may transfer #floor area# to #receiving site# "A2," but not to #receiving site# "B2."

### Receiving site

Within the #Special Hudson River Park District#, the a "receiving site" is a #zoning lot#, within the areas identified as "A2" or "B2" on the maps in the Appendix to this Chapter, to which #floor area# of the a #granting site# may be transferred.

\* \*

### 89-10 USE AND BULK REGULATIONS

### 89-11

### Use and Bulk Regulations on Receiving Sites

The #use# and #bulk# regulations applicable to the a #receiving site# shall be modified as follows:

C6-4 Districts (a)

> Within the area identified as "A2" on the maps in the Appendix, the The #use# and #bulk# regulations of the underlying C6-4 District shall not apply. In lieu thereof, the #use# and #bulk# regulations of an M1-5 District shall apply.

Within the area identified as "B2" on the maps in the Appendix, the #use# and #bulk# regulations of the underlying C6-4X District shall not apply. In lieu thereof, the #use# and #bulk# regulations of an M2-3 District shall apply.

(b) C6-3 and M1-5 Districts

> The #use# and #bulk# regulations of the underlying C6-3 and M1-5 Districts shall not apply. In lieu thereof, the #use# and #bulk# regulations of an M2-4 District shall apply.

However, on a #receiving site#, for any #development#, #enlargement# or #conversion# that is the subject of a special permit granted by the City Planning Commission, pursuant to Section 89-21 (Transfer of Floor Area From Hudson River Park), the #use# and #bulk# regulations of the underlying C6-3, C6-4 or M1-5 District shall only apply to such approved #development#, #enlargement# or #conversion#.

### 89-12

### Special Floor Area Regulations Within Area B2

Within the area identified as B2 on the maps in the Appendix, where the Commission has granted a special permit, pursuant to Section 89-21, the #bulk# regulations of the underlying C6-4X District shall apply, pursuant to the provisions of Section 89-11 (Use and Bulk Regulations on Receiving Sites). However, the #floor area ratio# of the underlying district shall not apply. In lieu thereof, the maximum base #floor area ratio# shall be 10.0 within a #Mandatory Inclusionary Housing area#, and such maximum #floor area ratio# may be increased to a maximum of 12.0 only as set forth in Section 89-21 (Transfer of Floor Area From Hudson River Park).

### 89-20

### SPECIAL PERMITS

89-21

### **Transfer of Floor Area From Hudson River Park**

The City Planning Commission may permit a transfer of #floor area# from a #granting site# to a #receiving site#, may permit distribution of total allowable #floor area# of a #receiving site# without regard for zoning district boundaries, may permit that such #receiving site# be treated as a single #zoning lot# for all purposes of this Resolution, and may modify #bulk# regulations, except #floor area# regulations, for a #development#, #enlargement# or #conversion# located on such #receiving site#. \* \* \*

(b) Conditions and limitations

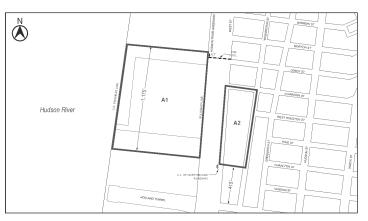
All applications for a special permit, pursuant to this Section shall comply with the following conditions:

- for the #receiving site# within the area identified as "A2" on (6)the map in the Appendix:
  - the portion of the #receiving site#, located over West (i) Houston Street shall not generate #floor area# for the proposed special permit #development#, and no #floor area# shall be located directly above West Houston Street:
  - (7)(ii) the height and setback requirements of the applicable district shall apply to the portions of the #receiving site#, located on each side of the mapped #street lines# of West Houston Street: and
- (8)(7) no more than 200,000 square feet of #floor area#, in the aggregate, shall be transferred to #receiving sites#, located within the boundaries of Manhattan Community District 2.

### Appendix

### **Special Hudson River Park District Plan**

Map 1. Transfer of Floor Area - Granting and Receiving Sites within Areas AI and A2

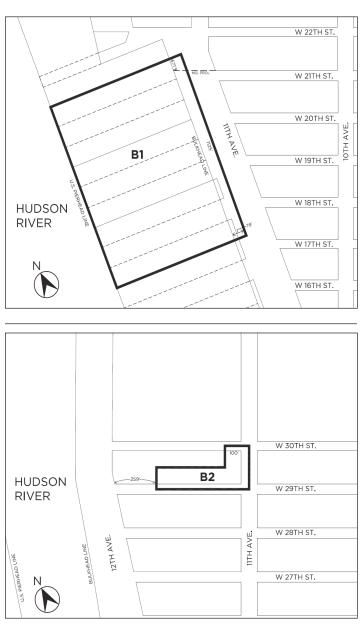


#Special Hudson River Park District#

- Al Area within which a #granting site# may be located
- A2 Area within which a #receiving site# may be located

[PROPOSED MAP]





Bl Area within which a #granting site# may be located

B2 Area within which a #receiving site# may be located

### APPENDIX F

Inclusionary Housing Designated Areas and Mandatory Inclusionary Housing Areas

\* \* \*

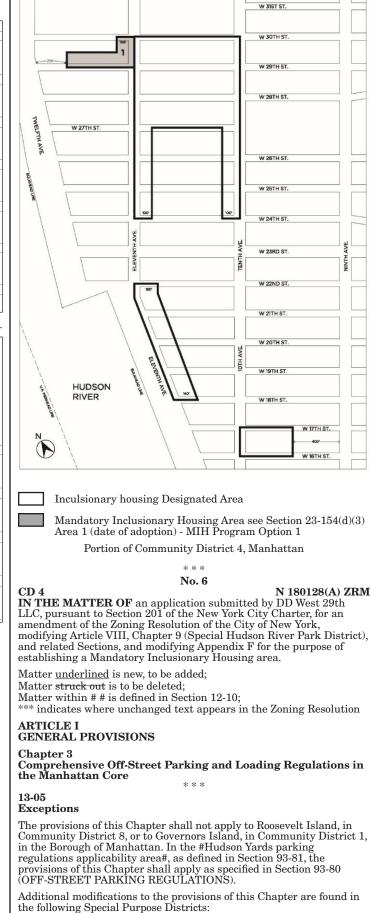
\* \* \*

### Manhattan

\* \* \*

### Manhattan Community District 4

In the C6-3D District within the area shown on the following Map 1:



\* \* \*

(k) the #Special Hudson River Park District#, as set forth in Section 89-21 (Transfer of Floor Area From Hudson River Park).

\* \* \*

### ARTICLE VIII SPECIAL PURPOSE DISTRICTS

Chapter 9 Special Hudson River Park District

\* \* \*

### 89-02

### Definitions

For the purposes of this <del>Chapter</del> <u>Section</u>, matter in italics is defined in Section 12-10 (DEFINITIONS) <u>or within this Section</u>.

### Granting site

Within the #Special Hudson River Park District#, the <u>a</u> "granting site" is a #zoning lot#, or <u>a portion of a #zoning lot</u>#, within the area<u>s</u> identified as "A1" <u>and "B1</u>" on the maps in the Appendix to this Chapter, upon which development is regulated by contract, lease, covenant, declaration or otherwise to assure compliance with the purposes of this Special District and from which #floor area# may be transferred. <u>A</u> #granting site# may only transfer #floor area# to a #receiving site# that shares the same letter designation. For example, #granting site# "A1" may transfer #floor area# to #receiving site# "A2," but not to #receiving <u>site# "B2."</u>

### Receiving site

Within the #Special Hudson River Park District#, the <u>a</u> "receiving site" is a #zoning lot#, within the area<u>s</u> identified as "A2" <u>or "B2"</u> on the map<u>s</u> in the Appendix to this Chapter, to which #floor area# of the <u>a</u> #granting site# may be transferred.

\* \* \*

### 89-10 USE AND BULK REGULATIONS

### <u>89-11</u>

### Use and Bulk Regulations on Receiving Sites

The #use# and #bulk# regulations applicable to the  $\underline{a}$  #receiving site# shall be modified as follows:

(a) C6-4 Districts

Within the area identified as "A2" on the maps in the Appendix, the The #use# and #bulk# regulations of the underlying C6-4 District shall not apply. In lieu thereof, the #use# and #bulk# regulations of an M1-5 District shall apply.

Within the area identified as "B2" on the maps in the Appendix, the #use# and #bulk# regulations of the underlying C6-4X District shall not apply. In lieu thereof, the #use# and #bulk# regulations of an M2-3 District shall apply.

(b) C6-3 and M1-5 Districts

The #use# and #bulk# regulations of the <u>underlying</u> C6-3 and M1-5 Districts shall not apply. In lieu thereof, the #use# and #bulk# regulations of an M2-4 District shall apply.

However, on a #receiving site#, for any #development#, #enlargement# or #conversion# that is the subject of a special permit granted by the City Planning Commission, pursuant to Section 89-21 (Transfer of Floor Area From Hudson River Park), the #use# and #bulk# regulations of the underlying C6-3, C6-4 or M1-5 District shall only apply to such approved #development#, #enlargement# or #conversion#.

### <u>89-12</u>

### Special Floor Area Regulations Within Area B2

Within the area identified as B2 on the maps in the Appendix, where the Commission has granted a special permit, pursuant to Section 89-21, the #bulk# regulations of the underlying C6-4X District shall apply, pursuant to the provisions of Section 89-11 (Use and Bulk Regulations on Receiving Sites). However, the #floor area ratio# of the underlying district shall not apply. In lieu thereof, the maximum base #floor area ratio# shall be 10.0 within a #Mandatory Inclusionary Housing area#, and such maximum #floor area ratio# may be increased to a maximum of 12.0 only as set forth in Section 89-21 (Transfer of Floor Area From Hudson River Park).

### 89-20 SPECIAL PERMITS

### 89-21

### **Transfer of Floor Area From Hudson River Park**

The City Planning Commission may permit a transfer of #floor area# from a #granting site# to a #receiving site#, may permit distribution of total allowable #floor area# of a #receiving site# without regard for zoning district boundaries, may permit that such #receiving site# be treated as a single #zoning lot# for all purposes of this Resolution, and may modify #bulk# regulations, except #floor area# regulations, for a #development#, #enlargement# or #conversion# located on such #receiving site#. In addition, for #receiving sites# within the area labeled "B2" on the maps in the Appendix, the Commission may exempt any floor space in a #building# allocated to an ambulance station from the definition of #floor area#, and may increase the maximum number of #accessory# off-street parking spaces permitted for such station.

(b) Conditions and limitations

All applications for a special permit, pursuant to this Section shall comply with the following conditions:

\* \* \*

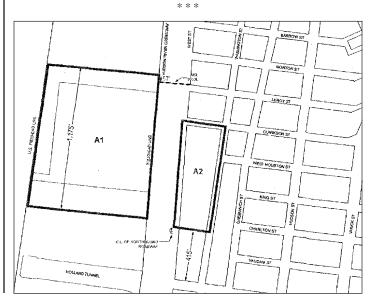
\* \* \*

- (6) for the #receiving site# within the area identified as "A2" on the map in the Appendix:
  - (i) the portion of the #receiving site#, located over West Houston Street shall not generate #floor area# for the proposed special permit #development#, and no #floor area# shall be, located directly above West Houston Street;
  - (7)(<u>ii</u>) the height and setback requirements of the applicable district shall apply to the portions of the #receiving site#, located on each side of the mapped #street lines# of West Houston Street; and
- (8)(7) no more than 200,000 square feet of #floor area#, in the aggregate, shall be transferred to #receiving sites# located within the boundaries of Manhattan Community District 2.
- (c) Findings

The Commission may grant the transfer of #floor area# and any associated #bulk# modifications, provided that:

\* \* \*

(4) the Commission, in consultation with the Fire Department, determines that the anticipated floor space in such ambulance station is reasonable in order to provide a necessary service to the surrounding area.



### Appendix

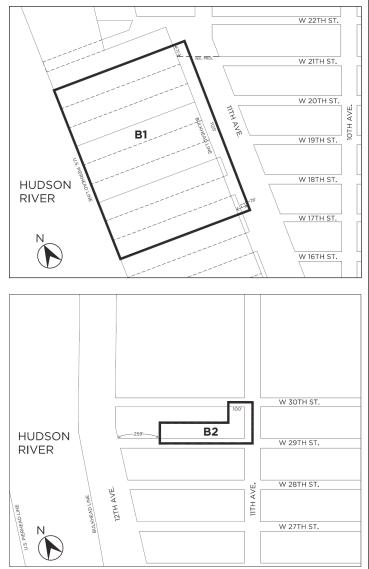
### Special Hudson River Park District Plan

Map 1. Transfer of Floor Area - Granting and Receiving Sites within Areas AI and A2

#Special Hudson River Park District#

- Al Area within which a #granting site# may be located
- A2 Area within which a #receiving site# may be located

Map 2. Transfer of Floor Area - Granting and Receiving Sites within Areas B1 and B2



Area within which a #granting site# may be located **B2** Area within which a #receiving site# may be located

APPENDIX F

**Inclusionary Housing Designated Areas and Mandatory Inclusionary Housing Areas** 

\* \* \*

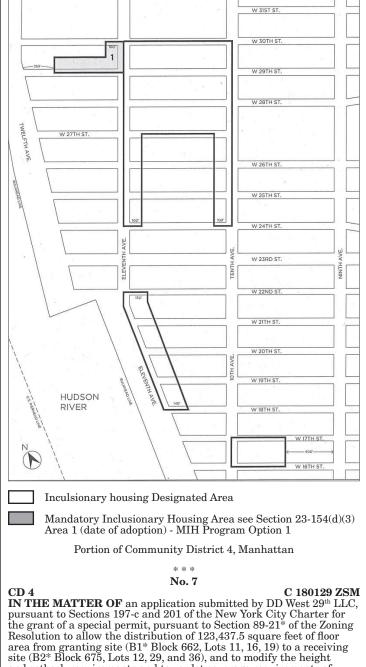
\* \* \*

\* \* \*

Manhattan

**Manhattan Community District 4** 

In the C6-4X District within the area shown on the following Map 1: \* \* \*



[PROPOSED MAP]

and setback requirements and tower lot coverage requirements of Section 35-65 (Height and Setback Requirements for Quality Housing Buildings) and Section 23-60 (Height and Setback Regulations), in connection with a proposed mixed used development on property located at 601-613 West 29th Street (Block 675, Lots 11, 16, and 19). in a C6-4X\*\* District, within the Special Hudson River Park District (HRP)\*\*

\*Note: a zoning text amendment is proposed to modify several sections of Article VIII, Chapter 9 (Special Hudson River Park District) under a concurrent related application (N 180128 ZRM).

\*\*Note: the development site is proposed to be rezoned by changing an M2-3 District to C6-4X District, and by establishing a Special Hudson River Park District (HRP), under a concurrent related application (C 180127 ZMM).

Plans for this proposal are on file with the City Planning Commission and may be seen at 120 Broadway, 31st Floor, New York, NY 10271-0001. No. 8

C 180129(A) ZSM

IN THE MATTER OF an application submitted by DD West 29th LLC, pursuant to Sections 197-c and 201 and proposed for modification, Pursuant to Section 206(c)(1) of the Uniform Land Use Review Procedure of the New York City Charter for the grant of a special permit, pursuant to Section 89-21\* of the Zoning Resolution:

**CD 4** 

- to allow the distribution of 123,437.5 square feet of floor area from 1. granting site (B1\* Block 662, Lots 11, 16, 19) to a receiving site (B2\* Block 675, Lots 12, 29, and 36);
- to modify the height and setback requirements and tower lot 2 coverage requirements of Section 35-65 (Height and Setback Requirements for Quality Housing Buildings) and Section 23-60 (Height and Setback Regulations);
- to exempt a maximum of 18,500 square feet of floor area allocated 3. to an ambulance station to be exempted from the definition of #floor area# as set forth in Section 12-10 (DEFINITIONS); and
- to modify the requirements of Section 13-12 (Permitted Parking 4. for Non-Residential Uses) to allow a maximum of 18 permitted off-street parking spaces accessory an ambulance station;

in connection with a proposed mixed used development on property, located at 601-613 West 29th Street (Block 675, Lots 11, 16, and 19), in a C6-4X\*\* District, within the Special Hudson River Park District (HRP)\*\*.

\*Note: a zoning text amendment is proposed to modify several sections of Article VIII, Chapter 9 (Special Hudson River Park District) under a concurrent related application (N 180128(A) ZRM).

\*\*Note: the development site is proposed to be rezoned by changing an M2-3 District to C6-4X District, and by establishing a Special Hudson River Park District (HRP), under a concurrent related application (C 180127 ZMM)

Plans for this proposal are on file with the City Planning Commission and may be seen at 120 Broadway, 31st Floor, New York, NY 10271-0001.

### NOTICE

On Wednesday, March 14, 2018, at 10:00 A.M., at 120 Broadway, Lower Concourse, in Lower Manhattan, a public hearing is being held by the City Planning Commission in conjunction with the above-referenced ULURP hearing. The public hearing is being held to receive comments related to a Draft Environmental Impact Statement (DEIS) concerning an application by DD West 29th LLC (ULURP Nos. 180127 ZMM, N180128 ZRM and 180129 ZSM) requesting discretionary actions to facilitate the redevelopment of a project site in the West Chelsea neighborhood of Manhattan Community District 4. The project site is, located at 601 West 29th Street (Block 675, Lots 12, 29, and 36), which is bounded by West 29th and West 30th Streets, Route 9A/Twelfth Avenue and Eleventh Avenue. The proposed actions include a zoning text amendment to Article VIII Chapter 9 of the Zoning Resolution (Special Hudson River Park District), an amendment to Appendix F of the Zoning Resolution to map a Mandatory Inclusionary Housing (MIH) area, and special permits (and subsequent Chair Certifications), pursuant to Section 89-21 of the Special Hudson River Park District. The applicant is also seeking a zoning map amendment to rezone the affected area from an M2-3 manufacturing district to a C6-4X commercial district. The proposed actions would facilitate a proposal by the applicant to develop a mixed-use residential and commercial building, which may include a FDNY-EMS facility.

The public hearing will also consider a modified applications proposed by the applicant (ULURP Nos. N 180128(A) ZRM and C 180129(A) ZSM).

Written comments on the DEIS are requested and will be received and considered by the Department of City Planning, the Lead Agency, until Monday, March 26, 2018, at 5:00 P.M.

This hearing is being held, pursuant to the State Environmental Quality Review Act (SEQRA) and City Environmental Quality Review (CEQR), CEQR No. 17DCP159M.

\*The Block 675 DEIS (CEQR No.17DCP159M) considers, in addition to the above-referenced application, an application by West 30th Street LLC (ULURP Nos. 180150 ZMM, N180151 ZRM and 180152 ZSM). These two land use applications are being considered as part of a single environmental review due to the adjacency of the proposed projects, similarity of land use actions being proposed, and concurrent development schedules of the projects.

#### Nos. 9-13 606 WEST 30<sup>TH</sup> STREET - LALEZARIAN No. 9

**CD 4** 

### C 180150 ZMM

IN THE MATTER OF an application submitted by West  $30^{\text{th}}$  Street LLC, pursuant to Sections 197-c and 201 of the New York City Charter for the amendment of the Zoning Map, Section No. 8b:

- 1. changing from an M2-3 District to a C6-4X District property bounded by West 30<sup>th</sup> Street, a line 100 feet westerly of Eleventh Avenue, a line midway between West 29th Street and West 30th Street, and a line 525 feet easterly of Twelfth Avenue, and
- $\mathbf{2}$ . establishing a Special Hudson River Park District bounded by:
  - West 30<sup>th</sup> Street, a line 100 feet westerly of Eleventh Avenue, a. a line midway between West 29th Street and West 30th Street, and a line 525 feet easterly of Twelfth Avenue; and
  - b. i. a line perpendicular to the U.S. Bulkhead Line distant 71 feet northerly (as measured along the U.S. Bulkhead Line) from the point of intersection of the westerly prolongation of the northerly street line of West 21st Street and the U.S. Bulkhead Line;
    - the U.S. Pierhead Line. ii.
    - iii. a line 1125 feet southerly of the first named course; and
    - a line 78 feet easterly of the U.S. Bulkhead Line; iv.

as shown on a diagram (for illustrative purposes only) dated November 27, 2017, and subject to the conditions of the CEQR Declaration E-455.

### Resolution for adoption scheduling March 14, 2018 for a public hearing.

### No. 10

**CD 4** N 180151 ZRM IN THE MATTER OF an application submitted by West 30th Street LLC, pursuant to Section 201 of the New York City Charter, for an amendment of the Zoning Resolution of the City of New York, modifying Article VIII, Chapter 9 (Special Hudson River Park District) and modifying Appendix F for the purpose of establishing a Mandatory Inclusionary Housing area.

Matter <u>underlined</u> is new, to be added; Matter struck out is to be deleted; Matter within # # is defined in Section 12-10; \*\*\* indicates where unchanged text appears in the Zoning Resolution.

\* \* \*

### Article VIII - Special Purpose Districts

Chapter 9 **Special Hudson River Park District** 

89.00

GENERAL PURPOSES

89-02

Definitions

For the purposes of this Section, matter in italics is defined in Section 12-10 (DEFINITIONS) or within this Section.

\* \* \*

### Granting site

Within the #Special Hudson River Park District#, a the "granting site" is a #zoning lot#, or a portion of a #zoning lot#, within the areas identified as "A1" and "B1" on the maps in the Appendix to this Chapter, upon which development is regulated by contract, lease, covenant, declaration or otherwise to assure compliance with the purposes of this Special District and from which #floor area# may be transferred. A #granting site# may only transfer #floor area# to a #receiving site# that shares the same letter designation. For example, #granting site# "A1" may transfer #floor area# to #receiving site# "A2," but not to #receiving site# "B2."

### Receiving site

Within the #Special Hudson River Park District#, a the "receiving site" is a #zoning lot#, within the area identified as "A2" and "B2" on the maps in the Appendix to this Chapter, to which #floor area# of a the #granting site# may be transferred.

### Required funds

Within the #Special Hudson River Park District#, the "required funds" are the specified amount of funds required to effectuate the transfer of #floor area#, pursuant to paragraph (a) of Section 89-21, set forth in a statement from the Hudson River Park Trust.

### 89-10 USE AND BULK REGULATIONS

### <u>89-11</u>

### Use and Bulk Regulations on Receiving Sites

The #use# and #bulk# regulations applicable to the #receiving site# shall be modified as follows:

(a) C6-4 Districts

Within the area labeled "A2" on the maps in the Appendix, the The #use# and #bulk# regulations of the C6-4 District shall not apply. In lieu thereof, the #use# and #bulk# regulations of an M1-5 District shall apply.

Within the area labeled "B2" on the maps in the Appendix, the #use# and #bulk# regulations of the C6-4X District shall not apply. In lieu thereof, the #use# and #bulk# regulations of an M2-3 District shall apply.

(b) C6-3 and M1-5 Districts

The #use# and #bulk# regulations of the C6-3 and M1-5 Districts shall not apply. In lieu thereof, the #use# and #bulk# regulations of an M2-4 District shall apply.

However, on a #receiving site#, for any #development#, #enlargement# or #conversion# that is the subject of a special permit granted by the City Planning Commission, pursuant to Section 89-21 (Transfer of Floor Area From Hudson River Park), the #use# and #bulk# regulations of the underlying C6-3,C6-4, <u>C6-4X</u> or M1-5 District shall only apply to such approved #development#, #enlargement# or #conversion#.

### <u>89-12</u>

### Special Floor Area Regulations in Manhattan Community District 4

Within the area labeled "B2" on the maps in the Appendix, where the #bulk# regulations of the underlying C6-4X District apply, pursuant to the provisions of Section 89-11, the #floor area ratio# of the underlying district shall not apply. In lieu thereof, the maximum base #floor area ratio# shall be 10.0 within a #Mandatory Inclusionary Housing Area#, and such maximum #floor area ratio# may be increased to a maximum of 12.0 only as set forth in Section 89-21 (Transfer of Floor Area From Hudson River Park).

### 89-20

### SPECIAL PERMITS 89-21

### **Transfer of Floor Area From Hudson River Park**

The City Planning Commission may permit a transfer of #floor area# from a #granting site# to a #receiving site#, may permit distribution of total allowable #floor area# of a #receiving site# without regard for zoning district boundaries, may permit that such #receiving site# be treated as a single #zoning lot# for all purposes of this Resolution, and may modify #bulk# regulations, except #floor area# regulations, for a #development#, #enlargement# or #conversion# located on such #receiving site#. \* \* \*

(b) Conditions and limitations

All applications for a special permit, pursuant to this Section shall comply with the following conditions:

\* \* \*

- (6) for the #receiving site# within the area identified as "A2" on the map in the Appendix:
  - (i) the portion of the #receiving site#, located over West Houston Street shall not generate #floor area# for the proposed special permit #development#, and no #floor area# shall be, located directly above West Houston Street;
- (7)(ii) the height and setback requirements of the applicable district shall apply to the portions of the #receiving site#, located on each side of the mapped #street lines# of West Houston Street; and

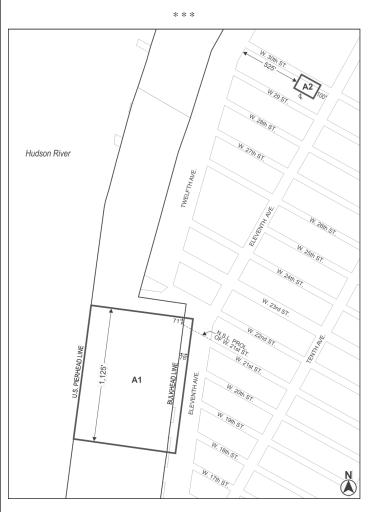
(8)(7) no more than 200,000 square feet of #floor area#, in the aggregate, shall be transferred to #receiving sites# located within the boundaries of Manhattan Community <del>Board</del> <u>District</u> 2.

\* \* \*

### Appendix

### Special Hudson River Park District Plan

Transfer of Floor Area - Granting and Receiving Sites



- #Special Hudson River Park District#
- B1 #Granting Site#
- **B2** #Receiving Site#

### APPENDIX F

Inclusionary Housing Designated Areas and Mandatory Inclusionary Housing Areas

\* \* \*

\* \* \*

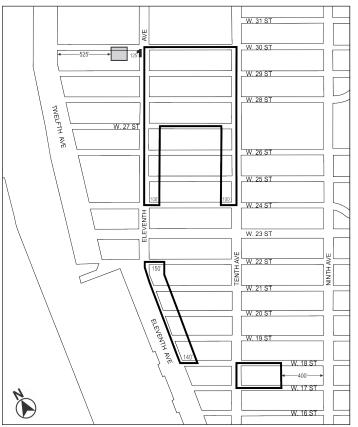
Manhattan

### Manhattan Community District 4

In <u>the C6-4X District within the area shown on the following Map 1,</u> <u>and in</u> portions of the #Special West Chelsea District# - see Section 98-26:

Map 1 - [date of adoption]

### [PROPOSED MAP]



Inculsionary housing Designated Area

 $\frac{Mandatory\ Inclusionary\ Housing\ Area\ (MIHA) - see\ Section}{23-154(d)(3)}$ 

<u>Area 1 — [date of adoption] — MIH Program [Option 1 and Option 2]</u>

Portion of Community District 4, Manhattan
\*\*\*

### No. 11

CD 4 N 180151(A) ZRM IN THE MATTER OF an application submitted by West 30th Street LLC, pursuant to Section 201 of the New York City Charter, for an amendment of the Zoning Resolution of the City of New York, modifying Article VIII, Chapter 9 (Special Hudson River Park District) and modifying Appendix F for the purpose of establishing a Mandatory Inclusionary Housing area.

Matter <u>underlined</u> is new, to be added;

Matter struck out is to be deleted;

Matter within # # is defined in Section 12-10; \*\*\* indicates where unchanged text appears in the Zoning Resolution.

### ARTICLE VIII SPECIAL PURPOSE DISTRICTS

Chapter 9 Special Hudson River Park District 89-00

GENERAL PURPOSES

\*\*\*

#### 89-02 Definitions

1

For the purposes of this Section, matter in italics is defined in Section 12-10 (DEFINITIONS) or within this Section.

Granting site

Within the #Special Hudson River Park District#, <u>a the</u> "granting site" is a #zoning lot#, <u>or a portion of a #zoning lot#</u>, within the areas identified as "A1" <u>and "B1"</u> on the maps in the Appendix to this Chapter, upon which development is regulated by contract, lease, covenant, declaration or otherwise to assure compliance with the purposes of this Special District and from which #floor area# may be transferred. <u>A #granting site# may only transfer #floor area# to a</u> <u>#receiving site# that shares the same letter designation. For example,</u> <u>#granting site# "A1" may transfer #floor area# to #receiving site# "A2,"</u> but not to #receiving site# "B2."

### Receiving site

Within the #Special Hudson River Park District#, <u>a the</u> "receiving site" is a #zoning lot#, within the area identified as "A2" <u>and "B2"</u> on the maps in the Appendix to this Chapter, to which #floor area# of <u>a the</u> #granting site# may be transferred.

### Required funds

Within the #Special Hudson River Park District#, the "required funds" are the specified amount of funds required to effectuate the transfer of #floor area#, pursuant to paragraph (a) of Section 89-21, set forth in a statement from the Hudson River Park Trust.

#### 89-10 USE AND BULK REGULATIONS

### 89-11

### Use and Bulk Regulations on Receiving Sites

The #use# and #bulk# regulations applicable to the #receiving site# shall be modified as follows:

(a) C6-4 Districts

Within the area labeled "A2" on the maps in the Appendix, the The #use# and #bulk# regulations of the C6-4 District shall not apply. In lieu thereof, the #use# and #bulk# regulations of an M1-5 District shall apply.\_

Within the area labeled "B2" on the maps in the Appendix, the #use# and #bulk# regulations of the C6-4X District shall not apply. In lieu thereof, the #use# and #bulk# regulations of an M2-3 District shall apply.

(b) C6-3 and M1-5 Districts

The #use# and #bulk# regulations of the C6-3 and M1-5 Districts shall not apply. In lieu thereof, the #use# and #bulk# regulations of an M2-4 District shall apply.

However, on a #receiving site#, for any #development#, #enlargement# or #conversion# that is the subject of a special permit granted by the City Planning Commission, pursuant to Section 89-21 (Transfer of Floor Area From Hudson River Park), the #use# and #bulk# regulations of the underlying C6-3,C6-4, <u>C6-4X</u> or M1-5 District shall only apply to such approved #development#, #enlargement# or #conversion#.

### <u>89-12</u>

### Special Floor Area Regulations in Manhattan Community District 4

Within the area labeled "B2" on the maps in the Appendix, where the #bulk# regulations of the underlying C6-4X District apply, pursuant to the provisions of Section 89-11, the #floor area ratio# of the underlying district shall not apply. In lieu thereof, the maximum base #floor area ratio# shall be 10.0 within a #Mandatory Inclusionary Housing Area#, and such maximum #floor area ratio# may be increased to a maximum of 12.0 only as set forth in Section 89-21 (Transfer of Floor Area From Hudson River Park).

#### 89-20 SPECIAL PERMITS

### 89-21

### Transfer of Floor Area From Hudson River Park

The City Planning Commission may permit a transfer of #floor area# from a #granting site# to a #receiving site#, may permit distribution of total allowable #floor area# of a #receiving site# without regard for zoning district boundaries, may permit that such #receiving site# be treated as a single #zoning lot# for all purposes of this Resolution, and may modify #bulk# regulations, <u>except #floor area# regulations, for</u> a #development#, #enlargement# or #conversion# located on such #receiving site#.



(b) Conditions and limitations

All applications for a special permit, pursuant to this Section shall comply with the following conditions:

- (6) for the #receiving site# within the area identified as "A2" on the map in the Appendix:
  - (i) the portion of the #receiving site# located over West Houston Street shall not generate #floor area# for the proposed special permit #development#, and no #floor area# shall be, located directly above West Houston Street;
- (7)(<u>ii</u>) the height and setback requirements of the applicable district shall apply to the portions of the #receiving

site#, located on each side of the mapped #street lines# of West Houston Street; and

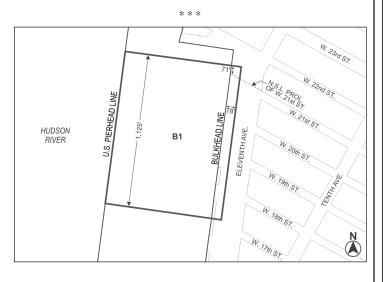
(8)(7) no more than 200,000 square feet of #floor area#, in the aggregate, shall be transferred to #receiving sites#, located within the boundaries of Manhattan Community <del>Board</del> <u>District</u> 2.

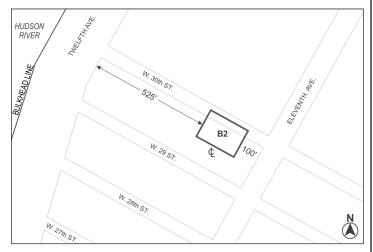
\* \* \*

### Appendix

### Special Hudson River Park District Plan

Transfer of Floor Area - Granting and Receiving Sites





- #Special Hudson River Park District#
- **B1** #Granting Site#
- B2 #Receiving Site#

\* \* \*

### APPENDIX F

Inclusionary Housing Designated Areas and Mandatory Inclusionary Housing Areas

### Manhattan

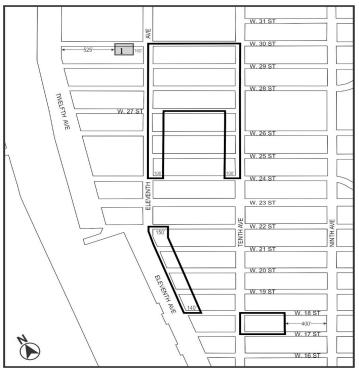
### **Manhattan Community District 4**

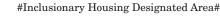
In <u>the C6-4X District within the area shown on the following Map 1, and</u> <u>in portions of the #Special West Chelsea District# - see Section 98-26:</u>

\* \* \*

	_										
								W. 31ST ST.			_
							1			[	
	AVE.										
	4							W. 30TH ST.			_
	Т						L				
	Т						L				
	Т					_	Ы	W. 29TH ST.		ſ	_
	Т						L				
	н						Ľ	W. 28TH ST.			_
	Т						L	<u>vv. 20111 01.</u>			
	Т						L				
W. 27TH ST.	н	1					L				
	Т						L				
	н						L				
	L						Ŀ	W. 26TH ST.		ſ	
	Т						L				
	Т						Ľ	W. 25TH ST.		l	
	Т						L				
	Т	100'				100'	L				
						-		W. 24TH ST.		1	
	Ξ										
	EN1							W. 23RD ST.			
	ELEVENTH						1	VV. 23RD 51.		[	
	Щ										
	1_		-					W. 22ND ST.			_
	J	150	)'				ш			ш	
		$\langle \rangle$	1				AVE.			AVE.	
						_	т	W. 21ST ST.		τı	_
$\backslash$		1					TENTH			NINTH	
		_ \					۳	W. 20TH ST.		Ξl	_
		E									
		12		$\rightarrow$				W. 19TH ST.		I	_
		7.	31	140							
		4	AVENTH AVE.	140'			E.		W. 18TH ST.	l	
M		1	Z						≪−400'→>		
	)		1 4								
			7						W. 17TH ST.	[	
			7		<u> </u>				W. 16TH ST.	I r	
			7		$\backslash$						

### [PROPOSED MAP]





[EXISTING MAP]



Mandatory Inclusionary Housing Program Area see Section 23-154(d)(3)

<u>Area 1 [date of adoption] — MIH Program Option 1 and</u> Option 2

Portion of Community District 4, Manhattan

### \* \* \* No. 12

### C 180152 ZSM

**CD 4** IN THE MATTER OF an application submitted by West 30th Street LLC, pursuant to Sections 197-c and 201 of the New York City Charter for the grant of a special permit, pursuant to Section 89-21\* of the Zoning Resolution to allow the distribution of 29,625 square feet of floor area from a granting site (B1\*, Block 662, Lots 11, 16 & 19) to a receiving site (B2\*, Block 675, Lot 39), to modify the height and setback requirements and tower lot coverage requirements of Section 35-65 (Height and Setback Requirements for Quality Housing Buildings) and Section 23-60 (Height and Setback Regulations), and to modify the rear yard requirements of Section 33-26 (Minimum Required Rear Yards), in connection with a proposed mixed use development on property, located at 606-616 West 30<sup>th</sup> Street (Block 675, Lot 39), in a C6-4X<sup>\*\*</sup> District, within the Special Hudson River Park District (HRP)\*\*.

\*Note: a zoning text amendment is proposed to modify several sections of Article VIII, Chapter 9 (Special Hudson River Park District) under a concurrent related application (N 180151 ZRM).

\*\*Note: the development site is proposed to be rezoned by changing an M2-3 District to a C6-4X District, and by establishing a Special Hudson River Park District (HRP), under a concurrent related application (C 180150 ZMM).

Plans for this proposal are on file with the City Planning Commission and may be seen at 120 Broadway,  $31^{st}$  Floor, New York, NY 10271-0001. No. 13

### **CD** 4

C 180152(A) ZSM

IN THE MATTER OF an application submitted by West  $30^{\text{th}}$  Street LLC, pursuant to Section 2 06(c)(1) of the Uniform Land Use Review Procedure of the New York City Charter for the grant of a special permit, pursuant to Section 89-21\* of the Zoning Resolution:

- to allow the distribution of 34,562.5 square feet of floor area from 1. a granting site (B1\*, Block 662, Lots 11, 16 & 19) to a receiving site (B2\*, Block 675, Lots 38 & 39);
- 2 to modify the height and setback requirements and tower lot coverage requirements of Section 35-65 (Height and Setback Requirements for Quality Housing Buildings) and Section 23-60 (Height and Setback Regulations); and
- to modify the rear yard requirements of Section 33-26 (Minimum 3. Required Rear Yards); in connection with a proposed mixed use development on property, located at 606-616 West 30<sup>th</sup> Street (Block 675, Lots 38 & 39), in a C6-4X\*\* District, within the Special Hudson River Park District (HRP)\*\*.

\*Note: a zoning text amendment is proposed to modify several sections of Article VIII, Chapter 9 (Special Hudson River Park District) under a concurrent related application (N 180151 ZRM).

\*\*Note: the development site is proposed to be rezoned by changing an M2-3 District to a C6-4X District, and by establishing a Special Hudson River Park District (HRP), under a concurrent related application (C 180150 ZMM).

Plans for this proposal are on file with the City Planning Commission and may be seen at 120 Broadway,  $31^{\rm st}$  Floor, New York, NY 10271-0001.

### NOTICE

On Wednesday, March 14, 2018, at 10:00 A.M., at 120 Broadway, Lower Concourse, in Lower Manhattan, a public hearing is being held by the City Planning Commission in conjunction with the above-referenced ULURP hearing. The public\_ hearing is being held to receive comments related to a Draft Environmental Impact Statement (DEIS) concerning an application by West 30th Street LLC (ULURP Nos. 180150 ZMM, N180151 ZRM and 180152 ZSM) requesting discretionary actions to facilitate the redevelopment of a project site in the West Chelsea neighborhood of Manhattan Community District 4. The project site is located, at 606 West 30th Street (Block 675, Lot 39), which is bounded by West 29th and West 30th Streets, Route 9A/Twelfth Avenue and Eleventh Avenue. The proposed actions include a zoning text amendment to Article VIII Chapter 9 of the Zoning Resolution (Special Hudson River Park District), an amendment to Appendix F of the Zoning Resolution to map a Mandatory Inclusionary Housing (MIH) area, and special permits (and subsequent Chair Certifications), pursuant to Section 89-21 of the Special Hudson River Park District. The applicant is also seeking a zoning map amendment to rezone the affected area from an M2-3

manufacturing district to a C6-4X commercial district. The proposed actions would facilitate a proposal by the applicant to develop a mixed-use residential and commercial building.

The public hearing will also consider a modified applications proposed by the applicant (ULURP Nos. N180151(A) ZRM and C.180152(A) ZSM).

Written comments on the DEIS are requested and will be received and considered by the Department of City Planning, the Lead Agency, until Monday, March 26, 2018, at 5:00 P.M.

This hearing is being held, pursuant to the State Environmental Quality Review Act (SEQRA) and City Environmental Quality Review (CEQR), CEQR No. 17DCP159M.

The Block 675 DEIS (CEQR No.17DCP159M) considers, in addition to the above-referenced application, an application by DD West 29th LLC (ULURP Nos. 180127 ZMM, N180128 ZRM and 180129 ZSM). These two land use applications are being considered as part of a single environmental review due to the adjacency of the proposed projects, similarity of land use actions being proposed, and concurrent development schedules of the projects.

YVETTE V. GRUEL, Calendar Officer City Planning Commission 120 Broadway, 31st Floor, New York, NY 10271 Telephone (212) 720-3370

ð

f28-m14

### **COMMUNITY BOARDS**

■ PUBLIC HEARINGS

NOTICE IS HEREBY GIVEN that the following matters have been scheduled for public hearing by Community Board:

### BOROUGH OF BROOKLYN

COMMUNITY BOARD NO. 02 - Thursday, March 15, 2018, 6:00 P.M., Long Island University, Library Learning Center, Room 515, Dekalb and Hudson Avenues, Brooklyn, NY.

Department of Consumer Affairs Application #3475-2018-ASWC 77 Sands Street, Brooklyn, NY

IN THE MATTER OF an application by 77 Sands RG LLC, doing business as Randolph Beer, for review, pursuant to Section 20-226(b) of the New York City Administrative Code, to operate an unenclosed sidewalk café with 14 tables and 50 seats nominally, at 77 Sands Street, but physically located on Prospect Street, (82 Prospect Street) between Pearl and Jay streets, in the Borough of Brooklyn.

m9-15

NOTICE IS HEREBY GIVEN that the following matters have been scheduled for public hearing by Community Board:

### BOROUGH OF QUEENS

COMMUNITY BOARD NO. 04 - Tuesday, March 13, 2018, 7:00 P.M., Elmhurst Hospital, A1-22 Auditorium, 79-01 Broadway, Elmhurst, NY.

### C180098 ZMQ

40-31 82nd Street Rezoning

IN THE MATTER OF an application submitted by AA 304 GC TIC LLC, pursuant to Sections 197-c and 201 of the New York City Charter for an amendment of the Zoning Map, Section No. 9d; eliminating from within an existing R6 District a C1-3 District, bounded by a line 180 feet southerly of Roosevelt Avenue, Baxter Avenue, the northwesterly centerline prolongation of Ithaca Street, and 82nd Street; and changing from an R6 District to a C4-5X district property, bounded by a line 180 feet southerly of Roosevelt Avenue, Baxter Avenue the northwesterly centerline prolongation of Ithaca Street and 82nd Street.

m7-13

NOTICE IS HEREBY GIVEN that the following matters have been scheduled for public hearing by Community Board:

### BOROUGH OF STATEN ISLAND

COMMUNITY BOARD NO. 01 - Tuesday, March 13, 2018, 6:45 P.M. All Saints Episcopal Church, 2329 Victory Boulevard, Staten Island, NY.

AGENDA

Board of Standards & Appeals Application No. 340-04-BZ - 1579 Forest Avenue, Amendment to a variance previously granted, permitting construction of a new drug store (Walgreen's) without required parking

to allow change in use to a food store (Top Tomato) with different parking requirement.

Board of Standards and Appeals Application Nos. 2016-325 through 2016-328 BZ - Variances requested to allow for the construction of four two-family attached homes (8 units) contrary to use regulations ZR 22-12 and to allow for a portion of the required parking to be located within the prolongation of the front building wall line contrary to ZR 21-622.

m7-13

### **BOARD OF CORRECTION**

### ■ MEETING

Please take note that the next meeting of the Board of Correction, will be held on March 13th, at 9:00 A.M. The location of the meeting will be, 125 Worth Street, New York, NY 10013, in the Auditorium, on the  $2^{nd}$  Floor.

At that time there will be a discussion of various issues concerning New York City's correctional system.

m7-13

### FRANCHISE AND CONCESSION REVIEW COMMITTEE

■ MEETING

**PUBLIC NOTICE IS HEREBY GIVEN** that the Franchise and Concession Review Committee, will hold a public meeting on Wednesday, March 14, 2018, at 2:30 P.M., at 2 Lafayette Street, 14<sup>th</sup> Floor Conference Room, Borough of Manhattan.

NOTE: Individuals requesting Sign Language Interpreters, should contact the Mayor's Office of Contract Services, 253 Broadway, 9<sup>th</sup> Floor, New York, NY 10007 (212-788-0010), no later than **SEVEN (7) BUSINESS DAYS PRIOR TO THE PUBLIC MEETING.** 

m5-14

### HOUSING AUTHORITY

MEETING

The next Board Meeting of the New York City Housing Authority is scheduled for Wednesday, March 28, 2018, at 10:00 A.M., in the Board Room, on the 12th Floor, of 250 Broadway, New York, NY, (unless otherwise noted). Copies of the Calendar are available on NYCHA's website or can be picked up at the Office of the Corporate Secretary, at 250 Broadway, 12th Floor, New York, NY, no earlier than 24 hours before the upcoming Board Meeting. Copies of the Minutes are also available on NYCHA's website or can be picked up at the Office of the Corporate Secretary, no earlier than 3:00 P.M. on the Thursday after the Board Meeting.

Any changes to the schedule will be posted here and on NYCHA's website at http://www1.nyc.gov/site/nycha/about/board-calendar.page to the extent practicable at a reasonable time before the meeting.

The meeting is open to the public. Pre-Registration at least 45 minutes before the scheduled Board Meeting, is required by all speakers. Comments are limited to the items on the Calendar. Speaking time will be limited to three minutes. The public comment period will conclude upon all speakers being heard or at the expiration of 30 minutes allotted by law for public comment, whichever occurs first.

For additional information, please visit NYCHA's website or contact  $\left(212\right)$  306-6088.

Accessibility questions: Office of the Corporate Secretary by phone at (212) 306-6088 or by email at corporate.secretary@nycha.nyc.gov, by: Wednesday, March 14, 2018, 5:00 P.M.

Ci Large Print

### **m7-28**

The next Audit Committee Meeting of the New York City Housing Authority is scheduled for Thursday, March 15, 2018, at 10:00 A.M., in the Board Room on the 12th Floor, of 250 Broadway, New York, NY. Copies of the Agenda are available on NYCHA's website or can be picked up at the Office of the Audit Director, at 250 Broadway, 3rd Floor, New York, NY, no earlier than 24 hours before the upcoming Audit Committee Meeting. Copies of the Minutes are also available on NYCHA's website or can be picked up at the Office of the Audit Director, no later than 3:00 P.M., on the Monday after the Audit Committee approval, in a subsequent Audit Committee Meeting.

Accessibility questions: Paula Mejia (212) 306-3441, by: Wednesday, March 14, 2018, 3:00 P.M.

ð

m5-15

### LANDMARKS PRESERVATION COMMISSION

### PUBLIC HEARINGS

**NOTICE IS HEREBY GIVEN** that, pursuant to the provisions of Title 25, Chapter 3 of the Administrative Code of the City of New York (Sections 25-303, 25-307, 25-308, 25-309, 25-313, 25-318, 25-320) on Tuesday, March 20, 2018, a public hearing will be held, at 1 Centre Street, 9th Floor, Borough of Manhattan with respect to the following properties and then followed by a public meeting. The final order and estimated times for each application will be posted on the Landmarks Preservation Commission website, the Friday before the hearing. Any person requiring reasonable accommodation in order to participate in the hearing or attend the meeting should contact the Landmarks Commission no later than five (5) business days before the hearing or meeting.

### 34-47 87th Street - Jackson Heights Historic District LPC-18-7842 - Block 1448 - Lot 43 - Zoning: R5 CERTIFICATE OF APPROPRIATENESS

An Anglo-American style garden home designed by Roger Tabban and built in 1925. Application is to legalize window replacement, areaway alterations and installation of mechanical equipment without Landmarks Preservation Commission permit(s).

1879 Putnam Avenue - Ridgewood South Historic District LPC-19-09416 - Block 3471 - Lot 38 - Zoning: R6B CERTIFICATE OF APPROPRIATENESS

A Renaissance and Romanesque Revival style tenement building designed by Louis Allmendinger and built in 1911. Application is to replace windows installed in non-compliance with Certificate of No Effect 14-2494.

76 St. Mark's Avenue - Park Slope Historic District Extension II LPC-19-15382 - Block 936 - Lot 8 - Zoning: R7A R6B CERTIFICATE OF APPROPRIATENESS

A Queen Anne style apartment building designed by Montrose W. Morris and built in 1885. Application is to install storefront infill and construct a rear yard addition.

608 5th Street - Park Slope Historic District LPC-19-20425 - Block 1085 - Lot 35- Zoning: R7B R7A CERTIFICATE OF APPROPRIATENESS

A Romanesque Revival style townhouse designed by Magnus Dahlander, built in 1892. Application is to replace windows, modify masonry openings, and install a bulkhead and railings.

8-12 Jay Street - Tribeca West Historic District LPC-19-17917 - Block 143 - Lot 7501 - Zoning: C6-2A CERTIFICATE OF APPROPRIATENESS A Renaissance Revival style store and office building designed by John

DeHart and built in 1896. Application is to modify masonry openings, replace storefront infill and windows, and install signage and a ramp.

140 Broadway - Individual Landmark LPC-19-20734 - Block 48 - Lot 1 - Zoning: C5-5 CERTIFICATE OF APPROPRIATENESS A mid-20th century modern style office tower designed by Skidmore, Owings & Merrill and built in 1964-68. Application is to install planters, paving, and lighting at the plaza.

62 Thomas Street, aka 137 Duane Street - Tribeca West Historic District

LPC-19-14629 - Block 147 - Lot 7509 - Zoning: C6-2A CERTIFICATE OF APPROPRIATENESS A Gothic Revival style store and loft building, built in 1863-64.

Application is to install louvers, doors, a canopy, and lighting.

**357 Canal Street - SoHo-Cast Iron Historic District LPC-19-21071** - Block 228 - Lot 1- **Zoning:** M1-5B **CERTIFICATE OF APPROPRIATENESS** A store and loft building designed by W.T. Beers, built in 1855, and altered in 1866. Application is to replace windows.

56 Bank Street - Greenwich Village Historic District LPC-19-18570 - Block 623 - Lot 36 - Zoning: R6 CERTIFICATE OF APPROPRIATENESS

A Greek Revival style rowhouse, built in 1833. Application is to construct a rooftop addition, create lot line window openings, and replace windows.

### 6th Avenue and Waverly Place - Greenwich Village Historic District

LPC-19-15675 - Block - Lot - Zoning: R7-2, R6 CERTIFICATE OF APPROPRIATENESS Southwest corner of 6th Avenue and Waverly Place. Application is to install a newsstand at the sidewalk.

### 971 Lexington Avenue - Upper East Side Historic District Extension

LPC-19-19082 - Block 1405 - Lot 20 - Zoning: R9X CERTIFICATE OF APPROPRIATENESS An altered rowhouse originally designed by Thom & Wilson and built in 1887-1888. Application is to install signage.

# 1065 Park Avenue - Park Avenue Historic District LPC-19-13316 - Block 1516 - Lot 1- Zoning: R10 CERTIFICATE OF APPROPRIATENESS

A Modern style apartment building designed by Stephen C. Lyras and built in 1969-73. Application is to establish a master plan governing the future installation of windows.

m7-20

**NOTICE IS HEREBY GIVEN** that, pursuant to the provisions of Title 25, Chapter 3 of the Administrative Code of the City of New York (Sections 25-303, 25-307, 25-308, 25-309, 25-313, 25-318, 25-320) on Tuesday, March 13, 2018, a public hearing will be held, at 1 Centre Street, 9th Floor, Borough of Manhattan with respect to the following properties and then followed by a public meeting. The final order and estimated times for each application will be protected on the 1 and marks. estimated times for each application will be posted on the Landmarks Preservation Commission website the Friday before the hearing. Any person requiring reasonable accommodation in order to participate in the hearing or attend the meeting, should contact the Landmarks Commission no later than five (5) business days before the hearing or meeting.

### 135 Montague Street - Brooklyn Heights Historic District LPC-19-17747 - Block 243 - Lot 20 - Zoning: R7-1 CERTIFICATE OF APPROPRIATENESS

A commercial building built in the 1920s. Application is to construct a rooftop addition and alter the rear façade.

# 203 Washington Park - Fort Greene Historic District LPC-19-12045 - Block 2089 - Lot 7 - Zoning: R6B CERTIFICATE OF APPROPRIATENESS

An Italianate style house designed by Thanas Skelly and built c. 1865. Application is to construct a rooftop bulkhead, install railings, planters, and benches, and extend a flue and vents.

### 12 Verona Place - Bedford Historic District LPC-19-8071 - Block 1849 - Lot 29 - Zoning: R6B CERTIFICATE OF APPROPRIATENESS

A Second Empire style rowhouse designed by Charles Werner and built in 1881. Application is to modify a rooftop bulkhead constructed without Landmarks Preservation Commission permit(s), and install a railing

# 638 10th Street - Park Slope Historic District Extension LPC-19-20904 - Block 1095 - Lot 9 - Zoning: R6B CERTIFICATE OF APPROPRIATENESS

A Renaissance Revival style rowhouse with alterations, built c. 1895. Application is to install a rooftop bulkhead and railings.

### 115 West Broadway, aka 115-123 West Broadway and 150-152 Duane Street - Tribeca South Historic District LPC-19-20010 - Block 146 - Lot 7502 - Zoning: C6-2A CERTIFICATE OF APPROPRIATENESS

An Italianate/Second Empire style store and loft building built in 1864-65. Application is to construct a barrier-free access ramp and platform

# 52 Thomas Street - Tribeca South Historic District LPC-19-18781 - Block 147 - Lot 7508 - Zoning: C6-2A CERTIFICATE OF APPROPRIATENESS

A simplified Neo-Classical style store and office building designed by Jardine, Hill and Murdock and built in 1927-1928. Application is to install rooftop mechanical equipment.

# 622 Broadway - NoHo Historic District LPC-19-18102 - Block 522 - Lot 5 - Zoning: M1-5B CERTIFICATE OF APPROPRIATENESS

A Neo-Grec style store and loft building designed by Henry Fernbach and built in 1880-82. Application is to install rooftop mechanical equipment and screen

# 11 West 18th Street - Ladies' Mile Historic District LPC-19-20426 - Block 820 - Lot 7502 - Zoning: C6-4A CERTIFICATE OF APPROPRIATENESS

An early 20th century Commercial style converted dwelling built in 1849 and altered in 1921. Application is to establish a master plan governing the future installation of windows.

**625 Fifth Avenue - Individual Landmark LPC-19-21794** - Block 1286 - Lot 1 - Zoning: C5-3, C5-2.5

### MODIFICATION OF USE AND BULK

A complex of buildings including a Gothic Revival style cathedral, rectory, and Cardinal's residence, designed by James Renwick, Jr., and built in 1858-1880; and a French Gothic Revival style Lady Chapel, designed by Charles T. Matthews and built in 1906. Application is to approve a program for the continuing maintenance of the complex in connection with future development right transfers, pursuant to applicable provisions of the Zoning Resolution, including Sections 81-632 and 81-642 of the East Midtown Subdistrict, and Section 74-79.

#### 768 Fifth Avenue - Individual and Interior Landmark LPC-19-16515 - Block 1274 - Lot 25 - Zoning: R10H, C5-2.5 **CERTIFICATE OF APPROPRIATENESS**

A French Renaissance style hotel designed by Henry Janeway Hardenbergh and built in 1905-1907, with an addition designed by Warren & Wetmore and built in 1921. Application is to legalize the installation of exterior heaters, an HVAC unit, and a display box without Landmarks Preservation Commission permit(s); legalize the installation of exterior in neuronal commission permit(s); legalize the installation of a storefront in non-compliance with Certificate of Appropriateness 06-2975; and modify a penthouse extension and garage entrance, constructed in non-compliance with Certificate of Appropriateness 06-2975.

### 119 West 87th Street - Upper West Side/Central Park West

Historic District LPC-19-15121 - Block 1218 - Lot 26 - Zoning: R7-2 CERTIFICATE OF APPROPRIATENESS

A Neo-Grec style rowhouse built in 1884. Application is to enlarge an existing rear yard addition.

### 2012 Broadway - Upper West Side/Central Park West Historic District

LPC-19-8512 - Block 1140 - Lot 46 - Zoning: C4-64 R8B CERTIFICATE OF APPROPRIATENESS

A Beaux-Arts style apartment building designed by Mulliken & Moeller and built in 1904-1905, and altered in the early 20th century with a commercial ground floor. Application is to alter the base and install storefront infill.

### 1047 Amsterdam Avenue - Individual Landmark LPC-19-22284 - Block 1865 - Lot 1 - Zoning: R7-2 CERTIFICATE OF APPROPRIATENESS

A Gothic style cathedral within a church complex of Romanesque, Byzantine, Greek Revival and Gothic style religious and institutional buildings designed by Ithiel Town, Heins & LaFarge, Cram, Goodhue & Ferguson, Hoyle, Doran & Berry, Cook & Welch, Ralph Adams Cram, and C. Grant LaFarge built over the course of the 19th and 20th Centuries. Application is to establish a master plan governing the future installation of signage.

### 110 West 123rd Street - Mount Morris Park Historic District Extension

LPC-19-19855 - Block 1907 - Lot 40 - Zoning: R7-2 CERTIFICATE OF APPROPRIATENESS A vacant lot. Application is to construct a new building.

f28-m13

### **OFFICE OF THE MAYOR**

### GRACIE MANSION CONSERVANCY

### ■ MEETING

GRACIE MANSION CONSERVANCY Board of Directors Meeting, Annual Audit Review and Approval FY'17, March 14, 2018, 10:30 A.M., The Conference Room Suite 602 (Mayor's Fund), 253 Broadway, New York, NY 10007, Official Contact: Paul Gunther, Executive Director (212) 676-3060

m9-13

### TRANSPORTATION

PUBLIC HEARINGS

**NOTICE IS HEREBY GIVEN,** pursuant to law, that the following proposed revocable consents, have been scheduled for a public hearing by the New York City Department of Transportation. The hearing will be held, at 55 Water Street, 9<sup>th</sup> Floor, Room 945, commencing at, 2:00 P.M. on Wednesday, March 28, 2018. Interested parties can obtain copies of proposed agreements or request sign-language interpreters (with at least seven days prior notice), at 55 Water Street, 9<sup>th</sup> Floor SW, New York, NY 10041, or by calling (212) 839-6550.

**IN THE MATTER OF** a proposed revocable consent authorizing 333 West 84th Street Owners, Inc., to continue to maintain and use a

stoop, stair, storage and planted area on the north sidewalk of West 84<sup>th</sup> Street, between West End Avenue and Riverside Drive, in the Borough of Manhattan. The proposed revocable consent is for a term of ten years from July 1 2014 to June 30, 2024, and provides among other terms and conditions for compensation payable to the City according to the following schedule: **R.P. # 1895** 

For the period July 1, 2014 to June 30, 2015 - \$1,558
For the period July 1, 2015 to June 30, 2016 - \$1,602
For the period July 1, 2016 to June 30, 2017 - \$1,646
For the period July 1, 2017 to June 30, 2018 - \$1,690
For the period July 1, 2018 to June 30, 2019 - \$1,734
For the period July 1, 2019 to June 30, 2020 - \$1,778
For the period July 1, 2020 to June 30, 2021 - \$1,822
For the period July 1, 2021 to June 30, 2022 - \$1,866
For the period July 1, 2022 to June 30, 2023 - \$1,910
For the period July 1, 2023 to June 30, 2024 - \$1,954

the maintenance of a security deposit in the sum of \$2,000 and the insurance shall be in the amount of Two Million Dollars (\$2,000,000) per occurrence for bodily injury and property damage, One Million Dollars (\$1,000,000) for personal and advertising injury, Two Million Dollars (\$2,000,000) aggregate, and Two Million Dollars (\$2,000,000) products/completed operations.

**#2** IN THE MATTER OF a proposed revocable consent authorizing AIMCO Properties, L.P., to construct, maintain and use an ADA lift with steps and railing in the south sidewalk of West 69<sup>th</sup> Street, between Columbus Avenue and Central Park West, in the Borough of Manhattan. The proposed revocable consent is for a term of ten years from Approval Date by the Mayor, and provides among other terms and conditions for compensation payable to the City according to the following schedule: **R.P. #2428** 

the maintenance of a security deposit in the sum of \$10,000 and the insurance shall be in the amount of Two Million Dollars (\$2,000,000) per occurrence for bodily injury and property damage, One Million Dollars (\$1,000,000) for personal and advertising injury, Two Million Dollars (\$2,000,000) aggregate, and Two Million Dollars (\$2,000,000) products/completed operations.

**#3** IN THE MATTER OF a proposed revocable consent authorizing Donna Furey, to construct, maintain and use a wheelchair lift and stairs with railing on the south sidewalk of Broadway east of 44<sup>th</sup> Street, in the Borough of Queens. The proposed revocable consent is for a term of ten years from Approval Date by the Mayor, and provides among other terms and conditions for compensation payable to the City according to the following schedule: **R.P. # 2404** 

> From the Approval Date by the Mayor to June 30, 2028-\$3,000/per annum For the period July 1. 2018 to June 30, 2019 - \$3,053 For the period July 1, 2019 to June 30, 2020 - \$3,106 For the period July 1, 2020 to June 30, 2021 - \$3,159

For the period July 1, 2021 to June 30, 2022 - \$3,212
For the period July 1, 2022 to June 30, 2023 - \$3,265
For the period July 1, 2023 to June 30, 2024 - \$3,318
For the period July 1, 2024 to June 30, 2025 - \$3,371
For the period July 1, 2025 to June 30, 2026 - \$3,424
For the period July 1, 2026 to June 30, 2027 - \$3,477
For the period July 1, 2027 to June 30, 2028 - \$3,530

the maintenance of a security deposit in the sum of \$3,500 and the insurance shall be in the amount of Two Million Dollars (\$2,000,000) per occurrence for bodily injury and property damage, One Million Dollars (\$1,000,000) for personal and advertising injury, Two Million Dollars (\$2,000,000) aggregate, and Two Million Dollars (\$2,000,000) products/completed operations.

**#4 IN THE MATTER OF** a proposed revocable consent authorizing Mark Goodman and Judith Goodman, to continue to maintain and use a fenced-in area on the south sidewalk of East 70<sup>th</sup> Street, east of Lexington Avenue, in the borough of Manhattan. The proposed revocable consent is for a term of ten years from July 1, 2017 to June 30, 2027, and provides among other terms and conditions for compensation payable to the City according to the following schedule: **R.P. #1985** 

From July 1, 2017 to June 30, 2027 - \$25/per annum

the maintenance of a security deposit in the sum of \$5,000 and the insurance shall be in the amount of Two Million Dollars (\$2,000,000) per occurrence for bodily injury and property damage, One Million

Dollars (\$1,000,000) for personal and advertising injury, Two Million Dollars (\$2,000,000) aggregate, and Two Million Dollars (\$2,000,000) products/completed operations.

**#5** IN THE MATTER OF a proposed revocable consent authorizing MIP One Wall Street Acquisition LLC, to continue to maintain and use eighty one (81) bollards along the south sidewalk of Wall Street, east of Broadway and north sidewalk of Exchange Place, in the Borough of Manhattan. The proposed revocable consent is for a term of ten years from July 1, 2017 to June 30, 2027 and provides among other terms and conditions for compensation payable to the City according to the following schedule: **R.P. #1857** 

For the period from July 1, 2017 to June 30, 2027 - \$10,125/per annum

the maintenance of a security deposit in the sum of \$10,150 and the insurance shall be in the amount of Two Million Dollars (\$2,000,000) per occurrence for bodily injury and property damage, One Million Dollars (\$1,000,000) for personal and advertising injury, Two Million Dollars (\$2,000,000) aggregate, and Two Million Dollars (\$2,000,000) products/completed operations.

**#6** IN THE MATTER OF a proposed revocable consent authorizing St. John's Episcopal Health Services Inc., to continue to maintain and use a conduit under and across Plainview Avenue, west of Beach 19<sup>th</sup> Street, in the Borough of Queens. The proposed revocable consent is for a term of ten years from July 1, 2015 to June 30, 2025, and provides among other terms and conditions for compensation payable to the City according to the following schedule: **R.P. #757** 

For the period July 1, 2015 to June 30, 2016 - \$2,470
For the period July 1, 2016 to June 30, 2017 - \$2,537
For the period July 1, 2017 to June 30, 2018 - \$2,604
For the period July 1, 2018 to June 30, 2019 - \$2,671
For the period July 1, 2019 to June 30, 2020 - \$2,738
For the period July 1, 2020 to June 30, 2021 - \$2,805
For the period July 1, 2021 to June 30, 2022 - \$2,872
For the period July 1, 2022 to June 30, 2023 - \$2,939
For the period July 1, 2023 to June 30, 2024 - \$3,006
For the period July 1, 2024 to June 30, 2025 - \$3,073

the maintenance of a security deposit in the sum of \$3,100 and the insurance shall be in the amount of Two Million Dollars (\$2,000,000) per occurrence for bodily injury and property damage, One Million Dollars (\$1,000,000) for personal and advertising injury, Two Million Dollars (\$2,000,000) aggregate, and Two Million Dollars (\$2,000,000) products/completed operations.

**#7 IN THE MATTER OF** a proposed revocable consent authorizing The Rector, Churchwardens and Vestrymen of Trinity Church, to continue to maintain and use a pipe under and across Vandam Street, east of Hudson Street, in the Borough of Manhattan. The proposed revocable consent is for a term of ten years from July 1, 2017 to June 30, 2027, and provides among other terms and conditions for compensation payable to the City according to the following schedule: **R.P. #147** 

For the period July 1, 2017 to June 30, 2018 - \$2,711
For the period July 1, 2018 to June 30, 2019 - \$2,772
For the period July 1, 2019 to June 30, 2020 - \$2,833
For the period July 1, 2020 to June 30, 2021 - \$2,894
For the period July 1, 2021 to June 30, 2022 - \$2,955
For the period July 1, 2022 to June 30, 2023 - \$3,016
For the period July 1, 2023 to June 30, 2024 - \$3,077
For the period July 1, 2024 to June 30, 2025 - \$3,138
For the period July 1, 2025 to June 30, 2026 - \$3,199
For the period July 1, 2026 to June 30, 2027 - \$3,260

the maintenance of a security deposit in the sum of \$3,300 and the insurance shall be in the amount of Two Million Dollars (\$2,000,000) per occurrence for bodily injury and property damage, One Million Dollars (\$1,000,000) for personal and advertising injury, Two Million Dollars (\$2,000,000) aggregate, and Two Million Dollars (\$2,000,000) products/completed operations.

**#8** IN THE MATTER OF a proposed revocable consent authorizing Times Square Hotel Owner LLC to construct, maintain and use an overhead building projection consisting of balconies, escalators and stage on the east side of Seventh Avenue, between West 46<sup>th</sup> Street and West 47<sup>th</sup> Street, and on the south side of West 47<sup>th</sup> Street, between Seven Avenue and Sixth Avenue, in the Borough of Manhattan. The proposed revocable consent is for a term of ten years from the Approval Date by the Mayor, and provides among other terms and conditions for compensation payable to the City according to the following schedule: **R.P. #2429** 

 $\begin{array}{l} \label{eq:spectral_spe$ 

For the period July 1, 2025 to June 30, 2026 - \$295,246For the period July 1, 2026 to June 30, 2027 - \$299,801For the period July 1, 2027 to June 30, 2028 - \$304,356

the maintenance of a security deposit in the sum of \$305,000 and the insurance shall be in the amount of Two Million Dollars (\$2,000,000) per occurrence for bodily injury and property damage, One Million Dollars (\$2,000,000) for personal and advertising injury, Two Million Dollars (\$2,000,000) aggregate, and Two Million Dollars (\$2,000,000) products/completed operations.

**#9 IN THE MATTER OF** a proposed revocable consent authorizing Yarrow LLC, to continue to maintain and use steps on the west sidewalk of Front Street, north of Beekman Street, in the Borough of Manhattan. The proposed revocable consent is for a term of ten years from July 1, 2017 to June 30, 2027, and provides among other terms and conditions for compensation payable to the City according to the following schedule: **R.P. #2003** 

For the period July 1, 2017 to June 30, 2018 - \$863
For the period July 1, 2018 to June 30, 2019 - \$878
For the period July 1, 2019 to June 30, 2020 - \$893
For the period July 1, 2020 to June 30, 2021 - \$908
For the period July 1, 2021 to June 30, 2022 - \$923
For the period July 1, 2022 to June 30, 2023 - \$938
For the period July 1, 2023 to June 30, 2024 - \$953
For the period July 1, 2024 to June 30, 2025 - \$968
For the period July 1, 2025 to June 30, 2026 - \$983
For the period July 1, 2026 to June 30, 2027 - \$998

the maintenance of a security deposit in the sum of \$5,400 and the insurance shall be in the amount of Two Million Dollars (\$2,000,000) per occurrence for bodily injury and property damage, One Million Dollars (\$1,000,000) for personal and advertising injury, Two Million Dollars (\$2,000,000) aggregate, and Two Million Dollars (\$2,000,000) products/completed operations.

**#10 IN THE MATTER OF** a proposed revocable consent authorizing Young Sun Bang and Kwon Suk Bang, to continue to maintain and use a fenced-in planted area and steps on the west sidewalk of 203nd Street, north of 42nd Avenue, in the Borough of Queens. The proposed revocable consent is for a term of ten years from July 1, 2017 to June 30, 2027, and provides among other terms and conditions for compensation payable to the City according to the following schedule: **R.P. #2004** 

For the period July 1, 2017 to June 30, 2018 - \$410
For the period July 1, 2018 to June 30, 2019 - \$419
For the period July 1, 2019 to June 30, 2020 - \$428
For the period July 1, 2020 to June 30, 2021 - \$437
For the period July 1, 2021 to June 30, 2022 - \$446
For the period July 1, 2022 to June 30, 2023 - \$455
For the period July 1, 2023 to June 30, 2024 - \$464
For the period July 1, 2024 to June 30, 2025 - \$473
For the period July 1, 2025 to June 30, 2026 - \$482
For the period July 1, 2026 to June 30, 2027 - \$491

the maintenance of a security deposit in the sum of \$2,000 and the insurance shall be in the amount of Two Million Dollars (\$2,000,000) per occurrence for bodily injury and property damage, One Million Dollars (\$1,000,000) for personal and advertising injury, Two Million Dollars (\$2,000,000) aggregate, and Two Million Dollars (\$2,000,000) products/completed operations.

m8-28

### **COURT NOTICES**

### SUPREME COURT

BRONX COUNTY

■ NOTICE

BRONX COUNTY IA PART 21 NOTICE OF PETITION INDEX NUMBER 42104/2018E CONDEMNATION PROCEEDING

**IN THE MATTER OF** the Application of the CITY OF NEW YORK Relative to Acquiring a Permanent Storm Sewer and Water Main Easements in Block 5636, Part of Lot 100 and a Permanent Storm Sewer Easement in Block 5636, Part of Lot 177, located in the Bronx, for the construction of the CITY ISLAND WATER MAIN AND STORM SEWER OUTFALLS PROJECT,

Located on land under the waters of Eastchester Bay in the vicinity of Kilroe Street, and both upland and lands under the waters of Eastchester Bay in the vicinity of Minnieford Avenue, in the Borough of the Bronx, City and State of New York.

**PLEASE TAKE NOTICE** that the City of New York (the "City") intend to make an application to the Supreme Court of the State of New York, Bronx County, IA Part 21, for certain relief.

The application will be made at the following time and place: At the Bronx County Courthouse, located at Room 704, in the Borough of Bronx, City and State of New York, on March 26, 2018 at 9:30 A.M., or as soon thereafter as counsel can be heard.

The application is for an order:

- a. Authorizing the City to file an acquisition map in the Office of the City Register;
- b. Directing that, upon the filing of the order granting the relief in this petition and the filing of the acquisition map, title to the property sought to be acquired and described below shall vest in the City;
- c. Providing that the compensation which should be made to the owners of the interest in real property sought to be acquired and described above be ascertained and determined by the Court without a jury;
- d. Directing that within thirty days of the vesting of title to the permanent easements, the City shall cause a notice of acquisition to be published in at least ten successive issues of The City Record, an official newspaper published in the City of New York, and shall serve a copy of such notice by first class mail on each condemnee or his, her, or its attorney of record;
- e. Directing that each condemnee shall have a period of one calendar year from the vesting date for this proceeding, in which to file a written claim, demand or notice of appearance with the Clerk of this Court and to serve a copy of the same upon the Corporation Counsel of the City of New York, 100 Church Street, New York, NY 10007.

The City, in this proceeding, intends to acquire permanent easements in, over, through and beneath the lands herein described, for the City's free right to enter into and upon the easement for the purpose of constructing, inspecting, using, operating, maintaining, repairing or replacing sewers and/or water mains, and, pursuant to the Terms of Permanent Easements, delineated below. The permanent easements to be acquired in the proceeding, for the construction of water mains and a sewer outfall, in the Borough of the Bronx, City and State of New York, are more particularly bounded and described as follows:

### PROPOSED SEWER AND WATER MAIN EASEMENTS IN LOT

DAMAGE PARCEL 1- Part of Lot 100 in Block 5636

All that certain plot, piece or parcel of land, with improvements thereof erected, situate, lying and being in the Borough and County of the Bronx, City and State of New York, as bounded and described as follows:

Beginning at a point of the westerly line of the said City Island Avenue, said point being distant 61.17 feet northwestwardly from the intersection of the southwesterly line of the said City Island Avenue with the northerly line of the said Kilroe Street;

Running thence, southeastwardly and along the southwesterly line of the said City Island Avenue, a distance of 60.00 feet to a point being distant 1.17 feet northwestwardly from the intersection of the southwesterly line of the said City Island Avenue (varied width) with the northerly line of the said Kilroe Street;

Thence, eastwardly, forming an interior angle of 257°23'42"", with the previous course and through the bed of City Island Avenue, a distance of 40.74 feet to a northwesterly prolongation of a southwesterly line of City Island Avenue (80 feet wide).

Thence, southeastwardly, forming an interior angle of 101°12'06", with the previous course, along the said northwesterly prolongation of the southwesterly line of City Island Avenue (80 feet wide) and through the bed of City Island Avenue, a distance of 35.44 feet to a point on the northerly line of lot 645 as shown on the "Map of Estate of Elizabeth R. B. King", filed as Map No. 53 on May 26, 1883.

Thence, westwardly, forming an interior angle of  $79^{\circ}20'06''$ , with the previous course and through the beds of City Island Avenue and the said Kilroe Street (westward extent of Kilroe Street not shown on Final Map) and along the said northerly line of lot 645 as shown on the "Map of Estate of Elizabeth R. B. King" and its westerly prolongation, a distance of 355.23 feet to point of the exterior line of the water grant to Benjamin Palmer and others, dated May 27, 1763.

Thence, northwestwardly, forming an interior angle of 98°59'51", with the previous course and along the said exterior line of water grant to Benjamin Palmer and others, dated May 27, 1763, a distance of 350.00 feet to a point.

Thence, southeastwardly, forming an interior angle of 41°00'18", with the previous course and through tax lot 100 in the Bronx tax block 5636, distance of 391.77 feet to a point.

Thence, eastwardly, forming an interior angle of  $219^{\circ}59'51$ ", with the previous course and through tax lot 100 in the Bronx tax block 5636, a distance of 50.00 feet to the point of beginning.

This parcel consists of part of tax lot 100 in the Bronx tax block 5636 and comprises an area of 63,548 square feet or 1.45886 of an acre.

### PROPOSED SEWER EASEMENT IN LOT 177 BLOCK 5636 DAMAGE PARCEL 2 - Part of Lot 177 in Block 5636

All that certain plot, piece or parcel of land, with improvements thereof erected, situated, lying and being in the Borough and County of the Bronx, City and State of New York, as bounded and described as follows:

Beginning at a point on the westerly line of Minnieford Avenue (48.10 feet wide) where the same is intersected by the northerly line of lot 629 as shown on the "Map of Estate of Elizabeth R. B. King", filed as Map No. 53 on May 26, 1883, said point being distant 75.70 feet northwardly from the intersection of the westerly line of the said Minnieford Avenue with the northerly line of the said Bridge Street;

Running thence, northwestwardly, forming an angle 63°26'30", on its northerly side with the westerly line of the said Minnieford Avenue and along the said northerly line of lot 629 as shown on the "Map of Estate of Elizabeth R. B. King", a distance 179 feet more or less to a point of the mean high water line as shown on the "Map of Estate of Elizabeth R. B. King", filed as Map No. 53 on May 26, 1883.

Thence, northeastwardly, forming an approximate interior angle of 65°17' with the previous course and along the said mean high water line as shown on the "Map of Estate of Elizabeth R. B. King", filed as Map No. 53 on May 26, 1833, through tax lot 177 in the Bronx tax block 5636, a distance of 28 feet more or less feet to a point on the said mean high water line.

Thence, northeastwardly, forming an approximate interior angle of 190°21' with the previous course and continuing along the said mean high water line as shown on the "Map of Estate of Elizabeth R. B. King", filed as Map No. 53 on May 26, 1883, through tax lot 177 in the Bronx tax block 5636, a distance of 10 feet more or less feet to a point.

Thence, southeastwardly, forming an approximate interior angle of 104°35' with the previous course, and through lot 177 in the Bronx tax block 5636, a distance of 147 feet more or less to a point of the westerly line of the said Minnieford Avenue.

Thence, southwardly, forming an interior angle of 116°33'30", with the previous course and along the westerly line of the said Minnieford Avenue, a distance of 39.13 feet to the point of beginning. This parcel consists of part of tax lot 177 in the Bronx tax block 5636 and comprises an area of approximately 5,687 square feet or 0.13056 of an acre more or less.

### DAMAGE PARCEL 3 - Part of Lot 177 in Block 5636 and adjacent lands under water

All that certain plot, piece or parcel of land, with improvements thereof erected, situate, lying and being in the Borough and County of the Bronx, City and State of New York, as bounded and described as follows:

Commencing at a point on the westerly line of Minnieford Avenue (48.10 feet wide) where the same is intersected by the northerly line of lot 629 as shown on the "Map of Estate of Elizabeth R. B. King", filed as Map No. 53 on May 26, 1883, said point being distant 75.70 feet northwardly from the intersection of the westerly line of the said Minnieford Avenue with the northerly line of the said Bridge Street; thence northwestwardly, forming an angle of 63°26'30", on its northerly side with the westerly line of the said Minnieford Avenue and along the said northerly line of lot 629 as shown on the "Map of Estate of Elizabeth R. B. King", a distance of 179 feet more or less to a point on the mean high water line as shown on the "Map of Estate of Elizabeth R. B. King", filed as Map No. 53 on May 26, 1883, said point being the point of beginning;

Running thence, northwestwardly, continuing in the direction of the previous course, a distance of 20 feet more or less to a point on the mean high water line as located by NYC Department of Design and Construction in May 2014.

Thence, northeastwardly, forming an approximate interior angle of 78°23' with the previous course and along the said mean high water line, as located by NYC Department of Design and Construction in May 2014, a distance of 35.7 feet to a point of the said mean high water line.

Thence, southeastwardly, forming an approximate interior angle of 101°37' with the previous course, and part of the distance through tax lot 177 in the Bronx tax block 5636, a distance of 27 feet more or less to a point on the mean high water line as shown on the "Map of Estate of Elizabeth R. B. King", filed as Map No. 53 on May 26, 1883.

Thence, southwestwardly, forming an approximate interior angle of 75°25" with the previous course and along the said mean high water line as shown on the "Map of Estate of Elizabeth R. B. King", filed as Map No. 53 on May 26, 1883, through tax lot 177 in the Bronx tax block 5636, a distance of 10 feet more or less feet to a point.

Thence, forming an approximate interior angel of 169°39', with the previous course and continuing along the said mean high water line as shown on the "Map of Estate of Elizabeth R. B. King", filed as Map No. 53 on May 26, 1883, through tax lot 177 in the Bronx tax block 5636, a distance of 28 feet more or less feet to the point of beginning.

This parcel consists of an area between mean high water line as located by NYC Department of Design and Construction in May 2014 and the mean high water line as shown on the "Map of Estate of Elizabeth R. B. King", filed as Map No. 53 on May 26, 1883 partially located within tax lot 177 in the Bronx tax block 5636, and comprises an area of approximately 861 square feet or 0.00198 of an acre more or less. This property is being acquired subject to the interests of the State of New York, if any.

### TERMS OF PERMANENT EASEMENTS

In order to allow the City, its agents, servants, workers or contractors, together with their tools, equipment, vehicle and materials, at all times to install, operate, maintain and reconstruct certain storm sewers and appurtenant structures, and/or water mains, the restrictions described below are placed in perpetuity upon the easement areas:

- a. No permanent structure of any kind shall be erected within, above, or under the easement areas without the prior written approval of the New York City Department of Environmental Protection.
- b. Vehicular access at all times shall be available to the City or its agents, public or private, to construct, reconstruct, lay, relay, maintain, operate and inspect the existing/proposed sewers and/or water mains within the easements.
- c. No materials or equipment of any kind shall be placed for storage within or over said easements.
- d. No trees or shrubs of any kind shall be planted within or over said easement areas.
- e. All new footing to be constructed for any new structures shall be completely outside of the easements and located at such elevation so that no loading of any kind is transmitted from the footing to the existing/proposed sewers.
- f. Within the easement areas the condemnee will be permitted to grade, place pavement for use as a parking area and erect any nonpermanent improvement, but if access to the sewers and/or water mains are required for the purpose of constructing, maintaining, repairing or reconstruction of the existing/proposed sewers and/or water mains within the easement areas, the condemnee, his heirs, assigns and successors shall bear the cost of removing and replacing the pavement and nonpermanent improvement installed by the condemnee.

Surveys, maps or plans of the property, to be acquired are on file in the office of the Corporation Counsel of the City of New York, 100 Church Street, New York, NY 10007.

**PLEASE TAKE FURTHER NOTICE THAT,** pursuant to Eminent Domain Procedure Law § 402(B)(4), any party seeking to oppose the acquisition must interpose a verified answer, which must contain specific denial of each material allegation of the petition controverted by the opponent, or any statement of new matter deemed by the opponent to be a defense to the proceeding. Pursuant to CPLR § 403, said answer must be served upon the office of the Corporation Counsel at least seven (7) days before the date that the petition is noticed to be heard.

Dated: February 12, 2018 New York, NY ZACHARY W. CARTER Corporation Counsel of the City of New York Attorney for the Condemnor, 100 Church Street, New York, NY 10007 (212) 356-2140

See Map(s) On Back Pages

### RICHMOND COUNTY

■ NOTICE

### RICHMOND COUNTY IA PART 81 NOTICE OF ACQUISITION INDEX NUMBER CY4551/2017 CONDEMNATION PROCEEDING

**IN THE MATTER OF** the Application of the CITY OF NEW YORK Relative to Acquiring a Permanent Sewer Easement in Block 2772, Part of Lots 36 and 37, located in Staten Island, for the construction of

### TRAVIS NEIGHBORHOOD STORM WATER SEWER PROJECT - STAGE I

Located in the area generally located at, Cannon Avenue, Prices Lane, and Burke Avenue in the Borough of Staten Island, City and State of New York

**PLEASE TAKE NOTICE,** that by order of the Supreme Court of the State of New York, County of Richmond, IA Part 89 (Hon. Wayne P. Saitta, J.S.C.), duly entered in the office of the Clerk of the County of Richmond on February 9, 2018, and filed on February 21, 2018, the application of the City of New York to acquire certain interests in real property, where not heretofore acquired for the same purpose, for the acquisition of a permanent sewer easement, was granted and the City was thereby authorized to file an acquisition map with the Clerk of Richmond County. Said map, showing the property acquired by the City, was filed by the Clerk of Richmond County on February 21, 2018. Title to the real property vested in the City of New York on February 21, 2018.

**PLEASE TAKE FURTHER NOTICE,** that the City has acquired the following interests in real property:

Damage Parcel	Block	Lot	<b>Property Interest Acquired</b>
1	2772	Part of 36	Permanent Sewer Easement
2	2772	Part of 37	Permanent Sewer Easement

**PLEASE TAKE FURTHER NOTICE,** that pursuant to said Order, and to §§ 503 and 504 of the Eminent Domain Procedure Law of the State of New York, each and every person interested in the interests in real property acquired in the above-referenced proceeding and having any claim or demand on account thereof has a period of two calendar years from the date of service of the Notice of Acquisition for this proceeding in which to file a written claim with the Clerk of the Court of Richmond County, and to serve within the same time a copy thereof on the Corporation Counsel of the City of New York, Tax and Bankruptcy Litigation Division, 100 Church Street, New York, NY 10007. Pursuant to EDPL § 504, the claim shall include:

- a. the name and post office address of the condemnee;
- b. reasonable identification by reference to the acquisition map, or otherwise, of the property interest affected by the acquisition, and the condemnee's interest therein;
- c. a general statement of the nature and type of damages claimed, including a schedule of fixture items which comprise part or all of the damages claimed; and,
- d. if represented by an attorney, the name, address and telephone number of the condemnee's attorney.

Pursuant to EDPL § 503(C), in the event a claim is made for fixtures or for any interest other than the fee in the real property acquired, a copy of the claim, together with the schedule of fixture items, if applicable, shall also be served upon the fee owner of said real property.

**PLEASE TAKE FURTHER NOTICE,** that pursuant to § 5-310 of the New York City Administrative Code, proof of title shall be submitted to the Corporation Counsel of the City of New York, Tax and Bankruptcy Litigation Division, 100 Church Street, New York, NY 10007 on or before February 15, 2020, (which is two (2) calendar years from the title vesting date).

Dated: March 1, 2018 New York, NY ZACHARY W. CARTER Corporation Counsel of the City of New York 100 Church Street New York, NY 10007 (212) 356-2170

### PROPERTY DISPOSITION

### CITYWIDE ADMINISTRATIVE SERVICES

### SALE

The City of New York in partnership with PropertyRoom.com posts vehicle and heavy machinery auctions online every week at: https://www.propertyroom.com/s/nyc+fleet

All auctions are open to the public and registration is free.

Vehicles can be viewed in person by appointment at: Kenben Industries Ltd., 1908 Shore Parkway, Brooklyn, NY 11214. Phone: (718) 802-0022

o11-m29

### OFFICE OF CITYWIDE PROCUREMENT

### ■ NOTICE

The Department of Citywide Administrative Services, Office of Citywide Procurement is currently selling surplus assets on the internet. Visit http://www.publicsurplus.com/sms/nycdcas.ny/browse/home

To begin bidding, simply click on 'Register' on the home page.

There are no fees to register. Offerings may include but are not limited to: office supplies/equipment, furniture, building supplies, machine tools, HVAC/plumbing/electrical equipment, lab equipment, marine equipment, and more.

Public access to computer workstations and assistance with placing bids is available at the following locations:

- DCAS Central Storehouse, 66-26 Metropolitan Avenue, Middle Village, NY 11379
- DCAS, Office of Citywide Procurement, 1 Centre Street, 18th Floor, New York, NY 10007

j2-d31

### POLICE

■ NOTICE

### OWNERS ARE WANTED BY THE PROPERTY CLERK DIVISION OF THE NEW YORK CITY POLICE DEPARTMENT

The following list of properties is in the custody of the Property Clerk Division without claimants:

Motor vehicles, boats, bicycles, business machines, cameras, calculating machines, electrical and optical property, furniture, furs, handbags, hardware, jewelry, photographic equipment, radios, robes, sound systems, surgical and musical instruments, tools, wearing apparel, communications equipment, computers, and other miscellaneous articles.

Items are recovered, lost, abandoned property obtained from prisoners, emotionally disturbed, intoxicated and deceased persons; and property obtained from persons incapable of caring for themselves.

### **INQUIRIES**

Inquiries relating to such property should be made in the Borough concerned, at the following office of the Property Clerk.

### FOR MOTOR VEHICLES (All Boroughs):

- Springfield Gardens Auto Pound, 174-20 North Boundary Road, Queens, NY 11430, (718) 553-9555
- Erie Basin Auto Pound, 700 Columbia Street, Brooklyn, NY 11231, (718) 246-2030

### FOR ALL OTHER PROPERTY

- Manhattan 1 Police Plaza, New York, NY 10038, (646) 610-5906
- Brooklyn 84th Precinct, 301 Gold Street, Brooklyn, NY 11201, (718) 875-6675

- Bronx Property Clerk 215 East 161 Street, Bronx, NY 10451, (718) 590-2806
- Queens Property Clerk 47-07 Pearson Place, Long Island City, NY 11101, (718) 433-2678
- Staten Island Property Clerk 1 Edgewater Plaza, Staten Island, NY 10301, (718) 876-8484 •

j2-d31

### PROCUREMENT

"Compete To Win" More Contracts!

Thanks to a new City initiative - "Compete To Win" - the NYC Department of Small Business Services offers a new set of FREE services to help create more opportunities for minority and women-owned businesses to compete, connect and grow their business with the City. With NYC Construction Loan, Technical Assistance, NYC Construction Mentorship, Bond Readiness, and NYC Teaming services, the City will be able to help even more small businesses than before.

• Win More Contracts at nyc.gov/competetowin

"The City of New York is committed to achieving excellence in the design and construction of its capital program, and building on the tradition of innovation in architecture and engineering that has contributed to the City's prestige as a global destination. The contracting opportunities for construction/construction services and construction-related services that appear in the individual agency listings below reflect that commitment to excellence."

### HHS ACCELERATOR

To respond to human services Requests for Proposals (RFPs), in accordance with Section 3-16 of the Procurement Policy Board Rules of the City of New York ("PPB Rules"), vendors must first complete and submit an electronic prequalification application using the City's Health and Human Services (HHS) Accelerator System. The HHS Accelerator System is a web-based system maintained by the City of New York for use by its human services Agencies to manage procurement. The process removes redundancy by capturing information about boards, filings, policies, and general service experience centrally. As a result, specific proposals for funding are more focused on program design, scope, and budget. funding are more focused on program design, scope, and budget.

Important information about the new method

- Prequalification applications are required every three years.
- Documents related to annual corporate filings must be submitted on an annual basis to remain eligible to compete.
- Prequalification applications will be reviewed to validate compliance with corporate filings, organizational capacity, and relevant service experience.
- Approved organizations will be eligible to compete and would submit electronic proposals through the system.

The Client and Community Service Catalog, which lists all Prequalification service categories and the NYC Procurement Roadmap, which lists all RFPs to be managed by HHS Accelerator may be viewed at http://www.nyc.gov/html/hhsaccelerator/html/ hsaccelerator.html/ roadmap/roadmap.shtml. All current and prospective vendors should frequently review information listed on roadmap to take full advantage of upcoming opportunities for funding.

### **Participating NYC Agencies**

HHS Accelerator, led by the Office of the Mayor, is governed by an Executive Steering Committee of Agency Heads who represent the following NYC Agencies:

- Administration for Children's Services (ACS)

- Administration for Children's Services (ACS) Department of the Aging (DFTA) Department of Consumer Affairs (DCA) Department of Corrections (DOC) Department of Health and Mental Hygiene (DOHMH) Department of Homeless Services (DHS) Department of Probation (DOP) Department of Small Business Services (SBS) Department of Youth and Community Development (DYCD)

Housing and Preservation Department (HPD) Human Resources Administration (HRA) Office of the Criminal Justice Coordinator (CJC)

To sign up for training on the new system, and for additional information about HHS Accelerator, including background materials, user guides and video tutorials, please visit www.nyc.gov/hhsaccelerator

### CITYWIDE ADMINISTRATIVE SERVICES

### OFFICE OF CITYWIDE PROCUREMENT

AWARD

Goods

LIGHT TOWER, PORTABLE, SOLAR POWERED - Competitive Sealed Bids - PIN#8571700339 - AMT: \$747,440.00 - TO: Mobilight International, 7272 South Airport Road, West Jordan, UT 84084.

• m13

### COMPTROLLER

■ INTENT TO AWARD

Goods and Services

CORRECTION: DEFINED BENEFIT INVESTMENT COST BENCHMARKING, ANALYSIS AND RESEARCH - Sole Source Available only from a single source - PIN#015-188-215-00 IS -Due 3-26-18 at 5:00 P.M.

In accordance with Section 3-05 of the New York City Procurement Policy Board Rules, the Office of the New York City Čomptroller as custodian and investment advisor to the five (5) New York City Retirement Systems (combined, the "Systems"), is seeking the services of CEM Benchmarking, Inc. "CEM", to provide the Bureau of Asset Management (BAM) with investment cost benchmarking, analysis and research. CEM is the only vendor capable of providing comprehensive investment cost benchmarking services that utilize actual cost and performance data collected from large U.S. pension funds. Prospective firms should express their interest in writing to Gilbert Turenne at gturenn@comptroller.nyc.gov.

Use the following address unless otherwise specified in notice, to secure, examine or submit bid/proposal documents, vendor pre-qualification and other forms; specifications/blueprints; other information; and for opening and reading of bids at date and time specified above. Comptroller, 1 Centre Street, 8th Floor South, New York, NY 10007. Sheri Surujbali (212) 669-3619; ssurujb@comptroller.nyc.gov

m7-13

### **BOARD OF ELECTIONS**

SOLICITATION

Goods and Services

PERMANENT INSTALLATION OF HANDRAILS ADA **EQUIPMENT AT POLL SITES** - Competitive Sealed Bids -PIN#003201820216 - Due 4-23-18 at 10:00 A.M.

Use the following address unless otherwise specified in notice, to secure, examine or submit bid/proposal documents, vendor pre-qualification and other forms; specifications/blueprints; other information; and for opening and reading of bids at date and time

specified above. Board of Elections, 32 Broadway, 7th Floor, New York, NY 10004. Gwendolyn Youngblood (212) 487-7213; Fax: (212) 487-5343; gyoungblood@boe.nyc.ny.us

Accessibility questions: John O'Grady (212) 487-5457, by: Monday, April 16, 2018, 5:00 P.M.

ð

• m13

### HEALTH AND MENTAL HYGIENE

AWARD

Goods and Services

RAPID DIAGNOSTIC CAPABILITIES FOR MOLECULAR **IDENTIFICATION OF BACTERIA AND VIRUSES TESTING** - Sole Source - Available only from a single source -

PIN#18LB008301R0X00 - AMT: \$100,000.00 - TO: Cepheid, 904 Caribbean Drive, Sunnyvale, CA 94089.

### 🖝 m13

Human Services / Client Services

MENTAL HEALTH SERVICES FOR VULNERABLE POPULATIONS - BP/City Council Discretionary -PIN#18AZ037901R0X00 - AMT: \$255,000.00 - TO: Bailey House, Inc, 1751 Park Avenue, New York, NY 10035.

 DEVELOPMENTAL DISABILITIES SERVICES - Negotiated Acquisition - Other - PIN# 18MR008702R0X00 - AMT: \$282,631.00 -TO: Community Assistance Resources and Extended Services, Inc., 465 Grand Street, 2nd Floor, New York, NY 10002.
 RECREATIONAL SERVICES FOR INDIVIDUALS WITH

• RECREATIONAL SERVICES FOR INDIVIDUALS WITH AUTISM SPECTRUM DISORDERS - Negotiated Acquisition - Other - PIN# 18MR008605R0X00 - AMT: \$152,320.00 - TO: Edith and Carl Marks Jewish Community House of Bensonhurst, Inc., 7802 Bay Parkway, Brooklyn, NY 11214.

 Parkway, Brooklyn, NY 11214.
 PCAP-IMMIGRANT HEALTH SERVICES - BP/City Council Discretionary - PIN#18HN034101R0X00 - AMT: \$117,187.00 - TO: Community Health Center, Inc., 268 Canal Street, New York, NY 10013.
 HOME DELIVERED MEALS TO SERIOUSLY ILL CHILDREN AND CAREGIVERS - BP/City Council Discretionary -PIN#18FB041901R0X00 - AMT: \$150,500.00 - TO: God's Love We Delivered, Inc., 630 Flushing Avenue, Brooklyn, NY 11206.

• m13

 SOCIALIZATION SERVICES FOR INDIVIDUALS WITH AUTISM SPECTRUM DISORDERS - Negotiated Acquisition - Other - PIN# 18MR008610R0X00 - AMT: \$126,174.00 - TO: NYSARC Inc, New York City Chapter, 83 Maiden Lane, New York, NY 10038.
 MENTAL HYGIENE CHILDREN AND YOUTH SERVICES - Required Method (including Preferred Source) -PIN# 18A0011201R0X00 - AMT: \$1,997,500.00 - TO: New York Foundling Hospital, 590 Avenue of the Americas, New York, NY 10011.
 MENTAL HYGIENE SERVICES - Required Method (including MENTAL HYGIENE SERVICES - Required Method (including

Preferred Source) - PIN# 15AZ004101R1X00 - AMT: \$1,045,686.00 - TO: Project Hospitality Inc., 100 Park Avenue, New York, NY 10017. • MENTAL HYGIENE SERVICES - Required Method (including Preferred Source) - PIN# 12AZ022601R2X00 - AMT: \$6,586,641.00 - TO: Puerto Rican Family Institute, Inc., 145 West 15 Street, New York, NY 10017

• **REPRODUCTIVE HEALTH PROJECT FOR NYC HIGH** SCHOOL - Negotiated Acquisition - Other - PIN# 18SH002011R0X00 - AMT: \$300,000.00 - TO: The Mount Sinai Hospital, 1 Gustave L Levy Place, New York, NY 10029.

• RÉCREATIONAL SERVICES FOR INDIVIDUALS WITH AUTISM SPECTRUM DISORDERS - Negotiated Acquisition - Other - PIN# 18MR008620R0X00 - AMT: \$106,667.00 - TO: Young Men's and Women Hebrew Association, Washington Heights and Inwood, 54 Nagle Avenue, New York, NY 10040.

• m13

■ INTENT TO AWARD

Services (other than human services)

MONITORING AND MAINTAINING THE DEPARTMENT CORE INTRUSION DETECTION SYSTEM. - Sole Source - Available only from a single source - PIN# 19MI007601R0X00 - Due 3-23-18 at 11:00 A.M.

DOHMH intends to enter into a Sole Source Contract with Center for Internet Security Inc., to provide monitoring, management services for cyber security to assist in detecting, protecting, responding to and recovering from cyber threats. Center for Internet Security Inc., will provide the Department with CIS 24/7/365 security device monitoring that includes vital manual security event analysis and notification. This comprehensive monitoring is key to minimize the potential business impact of increasingly sophisticated and targeted attacks by reducing the time it takes to detect, assess and respond to security incidents. DOHMH has determined that the Center for internet security, operates the Multi-State Information Sharing and Analysis Center (MS-ISAC), which is the sole organization designated by the U.S. Department of Homeland Security (DHS) as the key resource for cyber threat prevention, protection, response and recovery for the nation's state, local, tribal, and territorial (SLTT) governments.

Any vendor who believes that they may also be able to provide services, is welcome to submit an expression of interest via email to Mnapolitano@health.nyc.gov by no later than 11:00 A.M. on 3/23/2018. All questions and concerns should also be submitted via email.

*Use the following address* unless otherwise specified in notice, to secure, examine or submit bid/proposal documents, vendor prequalification and other forms; specifications/blueprints; other information; and for opening and reading of bids at date and time specified above. Health and Mental Hygiene, 42-09 28th Street, 17th Floor, Queens, NY 11101-4132. Marcella Napolitano (347) 396-6680; Fax: (347) 396-6759; mnapolitano@health.nyc.gov

m7-13

### AGENCY CHIEF CONTRACTING OFFICER

■ INTENT TO AWARD

#### Human Services/Client Services

**RENEWAL OF SCHOOL BASED HEALTH CENTER SERVICES** - Renewal - PIN# 16SH0001 - Due 3-14-18

New York City Department of Health and Mental Hygiene (DOHMH) intends to enter a renewal agreement for an additional three (3) years, with the following vendors, for the provision of comprehensive primary preventive care, to students enrolled in School Based Health Centers:

Staten Island University Hospital - 16SH000106R1X00 475 Seaview Avenue, Staten Island, NY 10305

New York and Presbyterian Hospital - 16SH000104R1X00 525 East 68th Street, New York, NY 10065

Long Island Jewish Medical Center - 16SH000102R1X00 270-05 76th Avenue, New Hyde Park, NY 11040

Morris Heights Health Center - 16SH000103R1X00 85 West Burnside Avenue, Bronx, NY 10453

Montefiore Medical Center - 16SH000101R1X00 111 East 210th Street, Bronx, NY 10467

Sunset Park Health Council Inc - 16SH005701R1X00 150 55th Street, Brooklyn, NY 11220

The Mount Sinai Hospital - 16SH000105R1X00 One Gustave L. Levy Place, New York, NY 10029

*Use the following address* unless otherwise specified in notice, to secure, examine or submit bid/proposal documents, vendor prequalification and other forms; specifications/blueprints; other information; and for opening and reading of bids at date and time specified above.

Health and Mental Hygiene, 42-09 28th Street, 17th Floor, CN30A, Long Island City, NY 11101. Brianna Nedd (347) 396-6799; Fax: (347) 396-6759; bnedd@health.nyc.gov

• m13

### NYC HEALTH + HOSPITALS

CONTRACT SERVICES

SOLICITATION

Construction Related Services

**BELLEVUE - GC WORK (INCLUDES MIC: HVAC, PLMB AND ELEC) WORK 550K - 650K** - Competitive Sealed Bids - PIN#11201705 - Due 5-13-18 at 1:30 P.M.

Bellevue Hospital Center, Roche Chemistry Lab, 4th Floor, Buiding "H", 462 1st Avenue, New York, NY. Bid Documents Fee \$30 (Company Check or Money Order) Payable to NYCHH and the fee is nonrefundable.

All Bids shall be in accordance with the terms of the NYC Health and Hospitals (HHC) Project Labor Agreement.

Technical Questions must be submitted in writing by email, no later than three (3) calendar days after the Mandatory Pre-Bid Meetings are held.

Mandatory Meetings/Site Tours are scheduled for Tuesday, March 27, 2018, at 10:00 A.M., and Wednesday, March 28, 2018, at 10:00 A.M., 9th Floor, Conference Room in Administration Building. All bidders must attend one of the Mandatory Pre-Bid Meetings in order to bid.

Requires Trade Licenses (Where Applicable). Under Article 15A of The State of New York, The Following M/WBE Goals apply to this contract, MBE 20 percent and WBE 10 percent. These Goals apply to any Bid Submitted of \$100,000 or more. Bidders not complying with these Terms will have their bids declared Non-Responsive.

*Use the following address* unless otherwise specified in notice, to secure, examine or submit bid/proposal documents, vendor prequalification and other forms; specifications/blueprints; other information; and for opening and reading of bids at date and time specified above.

NYC Health + Hospitals, 55 Water Street, 25th Floor, New York, NY 10041. Clifton Mc Laughlin (212) 442-3658; mclaughc@nychhc.org

### PARKS AND RECREATION

VENDOR LIST

Construction Related Services

#### PREQUALIFIED VENDOR LIST: GENERAL CONSTRUCTION, NON-COMPLEX GENERAL CONSTRUCTION SITE WORK ASSOCIATED WITH NEW YORK CITY DEPARTMENT OF PARKS AND RECREATION ("DPR" AND/OR "PARKS") PARKS AND PLAYGROUNDS CONSTRUCTION AND RECONSTRUCTION PROJECTS.

DPR is seeking to evaluate and pre-qualify a list of general contractors (a "PQL") exclusively to conduct non-complex general construction site work involving the construction and reconstruction of DPR parks and playgrounds projects not exceeding \$3 million per contract ("General Construction").

By establishing contractor's qualification and experience in advance, DPR will have a pool of competent contractors from which it can draw to promptly and effectively reconstruct and construct its parks, playgrounds, beaches, gardens and green-streets. DPR will select contractors from the General Construction PQL for non-complex general construction site work of up to \$3,000,000.00 per contract, through the use of a Competitive Sealed Bid solicited from the PQL generated from this RFQ.

The vendors selected for inclusion in the General Construction PQL will be invited to participate in the NYC Construction Mentorship. NYC Construction Mentorship focuses on increasing the use of small NYC contracts, and winning larger contracts with larger values. Firms participating in NYC Construction Mentorship will have the opportunity to take management classes and receive on-the-job training provided by a construction management firm.

DPR will only consider applications for this General Construction PQL from contractors who meet any one of the following criteria:

- 1) The submitting entity must be a Certified Minority/Woman Business enterprise (M/WBE)\*;
- 2) The submitting entity must be a registered joint venture or have a valid legal agreement as a joint venture, with at least one of the entities in the joint venture being a certified M/WBE\*;
- 3) The submitting entity must indicate a commitment to sub-contract no less than 50 percent of any awarded job to a certified M/WBE for every work order awarded.

\* Firms that are in the process of becoming a New York City-Certified M/WBE, may submit a PQL application and submit a M/WBE Acknowledgement Letter, which states the Department of Small Business Services has begun the Certification process.

Application documents may also be obtained online at: http://a856-internet.nyc.gov/nycvendoronline/home.asap.; or http:www.nycgovparks.org/opportunities/business.

*Use the following address* unless otherwise specified in notice, to secure, examine or submit bid/proposal documents, vendor prequalification and other forms; specifications/blueprints; other information; and for opening and reading of bids at date and time specified above.

Parks and Recreation, Olmsted Center Annex, Flushing Meadows– Corona Park, Flushing, NY 11368. Alicia H. Williams (718) 760-6925; Fax: (718) 760-6885; dmwbe.capital@parks.nyc.gov

j2-d31

### CONTRACTS

### SOLICITATION

Construction/Construction Services

### FAIRVIEW PARK MULTI-PURPOSE AND LANDSCAPING CONSTRUCTION - Competitive Sealed Bids - PIN#R153-118M -Due 4-10-18 at 10:30 A.M.

Construction of Multi-Purpose Field, Parking Area, Bio-Retention Areas, Paths and Landscape in Fairview Park, located on Mohr Street between Arthur Kill Road and Veterans Road West, Borough of Staten Island. E-Pin#: 84618B0049.

Pre-Bid Meeting: Tuesday, March 27, 2018, Time: 11:30 A.M., Location: On Site-2900 Veteran Road West, Staten Island, NY 10309. Small Side Parking Lot of Target b/t the Target Building and Bricktown Way (North of Target).

This procurement is subject to participation goals for MBEs and/or WBEs as required by Local Law 1 of 2013. This Contract is subject to Apprenticeship Program Requirements.

Bid Security: Bid Deposit in the amount of 5 percent of Bid Amount or Bid Bond in the amount of 10 percent of Bid Amount. The cost estimate range: Greater than \$10,000,000.00.

To request the Plan Holder's List, please call the Blue Print Room at  $(718)\ 760\text{-}6576.$ 

Bid documents are available for a fee of \$25.00 in the Blueprint Room, Room #64, Olmsted Center, from 8:00 A.M. to 3:00 P.M. The fee is payable by company check or money order to the City of New York, Parks and Recreation. A separate check/money order is required for each project. The company name, address and telephone number as well as the project contract number must appear on the check/money order. Bidders should ensure that the correct company name, address, telephone and fax numbers are submitted by your company/messenger service when picking up bid documents.

*Use the following address* unless otherwise specified in notice, to secure, examine or submit bid/proposal documents, vendor prequalification and other forms; specifications/blueprints; other information; and for opening and reading of bids at date and time specified above.

Parks and Recreation, Olmsted Center, Room 64, Flushing Meadows-Corona Park, Flushing, NY 11368. Susana Hersh (718) 760-6855; susana.hersh@parks.nyc.gov

• m13

### TRANSPORTATION

STATEN ISLAND FERRY

### ■ INTENT TO AWARD

Services (other than human services)

**SUNY MARITIME COLLEGE PROFESSIONAL MARITIME CONSULTING AND TRAINING SERVICES** - Government to Government - PIN#84118MBSI245 - Due 3-16-18 at 2:00 P.M.

Pursuant to Section 3-13 of the Procurement Policy Board Rules, the New York City Department of Transportation (NYCDOT) intends to enter into a contact with State of New York Maritime College to procure via Government-to-Government purchases for SUNY Maritime Professional Consulting and Training Services for three (3) years.

Qualified vendors may express their interest in providing such services in the future, by contacting Nicola Rahman at (212) 839-8167 or nrahman@dot.nyc.gov, no later than March 16, 2018, at 2:00 P.M.

Use the following address unless otherwise specified in notice, to secure, examine or submit bid/proposal documents, vendor prequalification and other forms; specifications/blueprints; other information; and for opening and reading of bids at date and time specified above.

specified above. Transportation, Contract Management Unit, 55 Water Street, Ground Floor, New York, NY 10041. Nicola Rahman (212) 839-8167.

m9-15

### CONTRACT AWARD HEARINGS

NOTE: INDIVIDUALS REQUESTING SIGN LANGUAGE INTERPRETERS/TRANSLATORS SHOULD CONTACT THE MAYOR'S OFFICE OF CONTRACT SERVICES, PUBLIC HEARINGS UNIT, 253 BROADWAY, 9TH FLOOR, NEW YORK, NY 10007, (212) 788-7490, NO LATER THAN TEN (10) BUSINESS DAYS PRIOR TO THE PUBLIC HEARING. TDD USERS SHOULD CALL VERIZON RELAY SERVICES.

### AGING

PUBLIC HEARINGS

### CANCELLATION OF PUBLIC HEARING

**NOTICE IS HEREBY GIVEN** that a Contract Public Hearing will be held on Thursday, March 15, 2018, at the Department for the Aging, 2 Lafayette Street, 4<sup>th</sup> Floor Conference Room, Borough of Manhattan, commencing at 11:30 A.M., on the following:

**IN THE MATTER OF** a proposed contract between the City of New York Department for the Aging and VISIONS Services for the Blind and Visually Impaired, Inc., located at 500 Greenwich Street, 3<sup>rd</sup> Floor,

New York, NY 10013, for the provision of senior services for the blind and visually impaired elderly. The program will be serving all Community Districts in the boroughs of the Bronx, Brooklyn, Manhattan, and Queens. The contract amount is \$113,000. The contract term shall be from July 1, 2017 to June 30, 2018. The proposed contract will have an EPIN number of: 12518L0146001 and DFTA PIN # of: 12518DISC6WG.

The proposed contract is being funded through discretionary funds, pursuant to Section 1-02 (e) of the Procurement Policy Board Rules.

A draft copy of the proposed contract is available for public inspection at the Office of the Department for the Aging, Contract Procurement and Support Services, 2 Lafayette Street, Room 400, New York, NY 10007, on business days, from March 5, 2018 to March 15, 2018, excluding holidays, from 10:00 A.M. to 4:00 P.M.

Anyone who wishes to speak at this Public Hearing should request to do so in writing. The written request must be received by the Agency within 5 business days after publication of this notice. Written request to speak should be sent to Erkan Solak, Agency Chief Contracting Officer, at the Department for the Aging (DFTA), 2 Lafayette Street, Room 400, New York, NY 10007. If DFTA receives no written requests to speak within the prescribed time, DFTA reserves the right not to conduct the Public Hearing.

• m13

### SPECIAL MATERIALS

### HOUSING PRESERVATION AND DEVELOPMENT

■ NOTICE

P

### REQUEST FOR COMMENT REGARDING AN APPLICATION FOR A CERTIFICATION OF NO HARASSMENT

Notice Date: March 12, 2018

#### To: Occupants, Former Occupants, and Other Interested Parties

Property:	Address	Application #	<b>Inquiry Period</b>
	250 West 132 <sup>nd</sup> Street, Manhattan	10/18	February 2, 2015 to Present
	129 West 136 <sup>th</sup> Street, Manhattan	15/18	February 13, 2015 to Present
	263 West 131 <sup>st</sup> Street, Manhattan	18/18	February 15, 2015 to Present
	58 West 91 <sup>st</sup> Street, Manhattan	20/18	February 23, 2015 to Present
	429 West 147 <sup>th</sup> Street, Manhattan	23/18	February 28, 2015 to Present
	1323 Dean Street, Brooklyn	11/18	February 5, 2015 to Present
	17 Jefferson Avenue, Brooklyn	12/18	February 7, 2015 to Present
	465 Halsey Street, Brooklyn	21/18	February 23, 2015 to Present

### Authority: SRO, Administrative Code §27-2093

Before the Department of Buildings can issue a permit for the alteration or demolition of a single room occupancy multiple dwelling, the owner must obtain a "Certification of No Harassment" from the Department of Housing Preservation and Development ("HPD") stating that there has not been harassment of the building's lawful occupants during a specified time period. Harassment is conduct by an owner that is intended to cause, or does cause, residents to leave or otherwise surrender any of their legal occupancy rights. It can include, but is not limited to, failure to provide essential services (such as heat, water, gas, or electricity), illegally locking out building residents, starting frivolous lawsuits, and using threats or physical force.

The owner of the building identified above has applied for a Certification of No Harassment. If you have any comments or evidence of harassment at this building, please notify HPD at CONH Unit, 100 Gold Street, 6<sup>th</sup> Floor, New York, NY 10038, by letter postmarked not later than

30 days from the date of this notice or by an in-person statement made within the same period. To schedule an appointment for an in-person statement, please call **(212)** 863-5277 or **(212)** 863-8211.

m12-20

### REQUEST FOR COMMENT REGARDING AN APPLICATION FOR A CERTIFICATION OF NO HARASSMENT

Notice Date: March 12, 2018

### To: Occupants, Former Occupants, and Other Interested Parties

Property:	Address	Application #	<b>Inquiry Period</b>
	78 Greenpoint Avenue, Brooklyn	16/18	October 4, 2004 to Present
	109 Franklin Street, Brooklyn a/k/a 109A Franklin Street	17/18	October 4, 2004 to Present

### Authority: Greenpoint-Williamsburg Anti-Harassment Area, Zoning Resolution §§23-013, 93-90

Before the Department of Buildings can issue a permit for the alteration or demolition of a multiple dwelling in certain areas designated in the Zoning Resolution, the owner must obtain a "Certification of No Harassment" from the Department of Housing Preservation and Development ("HPD") stating that there has not been harassment of the building's lawful occupants during a specified time period. Harassment is conduct by an owner that is intended to cause, or does cause, residents to leave or otherwise surrender any of their legal occupancy rights. It can include, but is not limited to, failure to provide essential services (such as heat, water, gas, or electricity), illegally locking out building residents, starting frivolous lawsuits, and using threats or physical force.

The owner of the building identified above has applied for a Certification of No Harassment. If you have any comments or evidence of harassment at this building, please notify HPD at **CONH Unit**, **100 Gold Street**, **6<sup>th</sup> Floor, New York, NY 10038**, by letter postmarked not later than 30 days from the date of this notice or by an in-person statement made within the same period. To schedule an appointment for an in-person statement, please call (**212**) **863-5277 or (212) 863-8211**.

m12-20

### REQUEST FOR COMMENT REGARDING AN APPLICATION FOR A CERTIFICATION OF NO HARASSMENT

Notice Date: March 12, 2018

To: Occupants, Former Occupants, and Other Interested Parties

<b>Property:</b>	Address	Application #	Inquiry Period
	355 REAR West 39 <sup>th</sup> Street, Manhattan	13/18	June 21, 2004 to Present
	357 West 39 <sup>th</sup> Street, Manhattan	14/17	June 21, 2004 to Present

### Authority: Special Hudson Yards District, Zoning Resolution §93-90

Before the Department of Buildings can issue a permit for the alteration or demolition of a multiple dwelling in certain areas designated in the Zoning Resolution, the owner must obtain a "Certification of No Harassment" from the Department of Housing Preservation and Development ("HPD") stating that there has not been harassment of the building's lawful occupants during a specified time period. Harassment is conduct by an owner that is intended to cause, or does cause, residents to leave or otherwise surrender any of their legal occupancy rights. It can include, but is not limited to, failure to provide essential services (such as heat, water, gas, or electricity), illegally locking out building residents, starting frivolous lawsuits, and using threats or physical force.

The owner of the building identified above has applied for a Certification of No Harassment. If you have any comments or evidence of harassment at this building, please notify HPD at **CONH Unit**, **100 Gold Street**, **6<sup>th</sup> Floor, New York, NY 10038**, by letter postmarked not later than 30 days from the date of this notice or by an in-person statement made within the same period. To schedule an appointment for an in-person statement, please call (**212**) **863-5277 or (212) 863-821**.

N Y

#### TUESDAY, MARCH 13, 2018

806

806

806

806

806

806

806

806

806

### MAYOR'S OFFICE OF CONTRACT SERVICES

### ■ NOTICE

<u>Notice of Intent to Extend Contract(s) Not Included in FY 2018 Annual</u> <u>Contracting Plan and Schedule</u>

**NOTICE IS HEREBY GIVEN** that the Mayor will be entering into the following extension(s) of (a) contract(s) not included in the FY 2018 Annual Contracting Plan and Schedule that is published, pursuant to New York City Charter § 312(a):

Agency: Administration for Children's Services

FMS Contract #: CT106820161415992

Vendor: Controltec, Inc.

Description of services: Implementation of an automated child care provider time and attendance payment system

Award method of original contract: Sole Source FMS Contract type: CT1

End date of original contract: 6/30/2020

Method of renewal/extension the agency intends to utilize:

Discretionary extension

New start date of the proposed renewed/extended contract: 6/30/2020 New end date of the proposed renewed/extended contract: 6/30/2021 Modifications sought to the nature of services performed under the contract: None

Reason(s) the agency intends to renew/extend the contract: Continuity of services

Personnel in substantially similar titles within agency: None

Headcount of personnel in substantially similar titles within agency: 0 • m13

Notice of Intent to Issue New Solicitation(s) Not Included in FY 2018 Annual Contracting Plan and Schedule

**NOTICE IS HEREBY GIVEN** that the Mayor will be issuing the following solicitation(s) not included in the FY 2018 Annual Contracting Plan and Schedule that is published, pursuant to New York City Charter § 312(a):

Agency: Department of Sanitation

Description of services sought: Construction Management services Start date of the proposed contract: 10/8/2018

End date of the proposed contract: 10/8/2027

Method of solicitation the agency intends to utilize: Competitive Sealed Proposal

Titles of Personnel in substantially similar titles within agency: Project Manager, Associate Project Manager, Administrative Project Manager & Construction Manager

Headcount of personnel in substantially similar titles within agency: 11

• m13

### **CHANGES IN PERSONNEL**

#### HOUSING PRESERVATION & DVLPMNT FOR PERIOD ENDING 02/09/18

	FOR FERIOD ENDING 02/05/10							
			TITLE					
NAME			NUM	SALARY	ACTION	PROV	EFF DATE	AGENCY
CLOTHER	KENT	R	34202	\$61104.0000	RETIRED	YES	02/02/18	806
CLOTHER	KENT	R	31311	\$43679.0000	RETIRED	NO	02/02/18	806
COLLINS	KEISHA		10251	\$31563.0000	APPOINTED	NO	12/31/17	806
GHANI	MUHAMMAD	S	10050	\$113768.0000	INCREASE	YES	01/07/18	806
HEWITT	FRANZ	A	22507	\$90000.0000	INCREASE	YES	11/19/17	806
HOPPENWORTH	NICOLE	J	34202	\$72535.0000	APPOINTED	NO	01/28/18	806
KALMYKOV	KIRILL		22507	\$57916.0000	APPOINTED	YES	01/28/18	806
KAWITZKY	SIMON	A	10053	\$135000.0000	INCREASE	YES	10/03/17	806
KELLY	GREGORY	в	10050	\$100468.0000	INCREASE	YES	01/07/18	806
KURLAND	KENNETH	н	30085	\$64602.0000	RETIRED	NO	01/27/18	806

HOUSIN	IG PRESI	ERVATION	- S	DVLPMNT
FOR	PERIOD	ENDING	02/	/09/18

			TITLE					
NAME			NUM	SALARY	ACTION	PROV	EFF DATE	AGENCY
LAMBERT	MICHAEL	L	13644	\$87731.0000	INCREASE	YES	01/07/18	806
LI	TONY	т	34202	\$53560.0000	APPOINTED	NO	01/28/18	806
LOWERY	ANGELA	D	12627	\$86982.0000	RESIGNED	NO	01/27/18	806
MARTINEZ	JORGE		31670	\$49862.0000	APPOINTED	YES	01/28/18	806
MCNEIL	CHAD	Е	34202	\$80340.0000	APPOINTED	NO	01/28/18	806
NUSUM-GORDON	NICKETA		10251	\$38956.0000	APPOINTED	NO	11/26/17	806
OHRIALA	IYKE	F	34202	\$61104.0000	RETIRED	YES	01/31/18	806
OHRIALA	IYKE	F	31305	\$45951.0000	RETIRED	NO	01/31/18	806
OSGOOD	EMILY	М	22508	\$101524.0000	INCREASE	YES	11/19/17	806
PADILLA	ZAIDA	D	56057	\$44638.0000	INCREASE	YES	01/21/18	806
PANG	LEONG	Ρ	56058	\$72500.0000	RESIGNED	YES	01/20/18	806
PEREZ	RAFAEL	0	06688	\$53560.0000	RESIGNED	YES	01/27/18	806
OUISPE SOSSA	ROBERTO	K	34202	\$73184.0000	APPOINTED	NO	01/28/18	806

RAHMAN RICKETTS	MD. ZOBA CHESTER	31670 34202	\$57341.0000 \$76431.0000	RETIRED RETIRED	NO NO	01/25/18 02/02/18
RODRIGUEZ	ANDRIC	34202	\$61104.0000	APPOINTED	NO	01/28/18
ROSSI SAID	ELISSA MARIA	95005 56057	\$120000.0000 \$43988.0000	RESIGNED INCREASE	YES YES	01/21/18 11/19/17
SANTIAGO	ANNMARIE	95551	\$184750.0000	INCREASE	YES	01/21/18
STEPHENSON	ANTOINET B	56058	\$62436.0000	RESIGNED	YES	01/23/18
SUH	EUNICE	10053	\$135000.0000	INCREASE	YES	10/17/17
VIDAL	SABRINA L	56057	\$35683.0000	APPOINTED	YES	01/28/18

#### DEPARTMENT OF BUILDINGS FOR PERIOD ENDING 02/09/18

			TITLE					
NAME			NUM	SALARY	ACTION	PROV	EFF DATE	AGENCY
AHMED	KAZI	0	13631	\$71294.0000	APPOINTED	NO	01/14/18	810
ALVAREZ	MARCUS	D	10209	\$13.3000	RESIGNED	YES	02/01/18	810
AMONTE	ALYSSA	R	10209	\$13.3000	RESIGNED	YES	02/01/18	810
BELLAMY	SHEILA	М	1002C	\$75685.0000	RETIRED	NO	01/30/18	810
BELLO	EDGAR		22401	\$66950.0000	RESIGNED	YES	01/28/18	810
BHUIYAN	SALEH	A	20215	\$75000.0000	TERMINATED	NO	01/23/18	810
BILLERA	MICHAEL	R	10209	\$13.3000	RESIGNED	YES	01/18/18	810
CARBONE	ANTHONY		31642	\$80340.0000	RETIRED	NO	01/20/18	810
CARRASQUILLA	LAURA		10209	\$13.3000	RESIGNED	YES	01/21/18	810
CHAMBERS	DAVINA	Ν	10209	\$13.3000	RESIGNED	YES	01/28/18	810
CREEL	JOSHUA	М	31624	\$61800.0000	RESIGNED	YES	01/24/18	810
DALY	ROBERT	J	10073	\$118275.0000	RETIRED	YES	06/02/17	810
DEVITO	ANTHONY	М	1001A	\$99910.0000	RESIGNED	YES	02/03/18	810
ELZOGHABY	MOATAZ	Η	20215	\$96470.0000	TRANSFER	NO	01/02/18	810
ESKANDER	MOHEB	Z	22410	\$82000.0000	INCREASE	YES	01/28/18	810
HU	MINGJIAN		13631	\$76764.0000	APPOINTED	NO	01/14/18	810
NG	TONY	С	10251	\$45800.0000	INCREASE	NO	01/28/18	810
SINGH	ANIL	J	30087	\$63719.0000	INCREASE	YES	01/28/18	810
WILLIAMS	TIMOTHY	J	31622	\$61800.0000	RESIGNED	NO	01/21/18	810

DEPARTMENT OF BUILDINGS FOR PERIOD ENDING 02/09/18

		1 010	I DIGIOD DIDDING	5 02/05/10			
		TITLE					
NAME		NUM	SALARY	ACTION	PROV	EFF DATE	AGENCY
YELLAPRAGADA	SRINAGES	13631	\$81985.0000	APPOINTED	NO	01/14/18	810

### DEPT OF HEALTH/MENTAL HYGIENE FOR PERIOD ENDING 02/09/18

			TITLE					
NAME			NUM	SALARY	ACTION	PROV	EFF DATE	AGENCY
ABELL	SEAN	W	81815	\$16.3600	RESIGNED	YES	01/31/18	816
ADESANYA	ROSELINE	0	51022	\$32.6000	RESIGNED	NO	01/13/18	816
ALAM	MOHAMMED		10209	\$11.5000	APPOINTED	YES	01/21/18	816
AMBRIS	KALEISH	J	31215	\$50619.0000	INCREASE	NO	10/03/17	816
AMEDEE	SAUNDRA	С	10124	\$50763.0000	TERMINATED	NO	01/23/18	816
ARGUELLES	KENNETH	G	51195	\$19.9200	APPOINTED	YES	01/28/18	816
BISOONDYAL	TARA	М	31215	\$42563.0000	RESIGNED	YES	01/25/18	816
BLASKOVIC	ROMANA		31220	\$64787.0000	RETIRED	NO	02/02/18	816
BRAU-DIAZ	ADRIANA		56058	\$65000.0000	APPOINTED	YES	01/21/18	816
BUCKLEY	ANTOINET	H	12627	\$77083.0000	RETIRED	NO	02/02/18	816
CAMACHO	DAMARIS		21512	\$44438.0000	INCREASE	NO	05/08/16	816
CAMPOS	ALEXIS		81803	\$32221.0000	APPOINTED	YES	01/21/18	816
CANCEL	RACHEL		40510	\$59000.0000	APPOINTED	YES	01/21/18	816
CARR	KELLY	С	30087	\$97873.0000	RESIGNED	YES	01/28/18	816
CASSEUS	RUTHZAR		21849	\$48277.0000	RESIGNED	YES	01/21/18	816
CHAN	GRACE	K	31215	\$42563.0000	RESIGNED	NO	02/01/18	816
CHARLES	KERRYANN		10032	\$103000.0000	INCREASE	YES	01/14/18	816
CHOWDHURY	BEGUM	J	10250	\$31563.0000	RESIGNED	NO	12/22/17	816
CIURO	CHRISTOP		90510	\$45000.0000	APPOINTED	NO	01/07/18	816
COMBS	MATTHEW	A	10209	\$15.9000	RESIGNED	YES	12/08/17	816
CRUZADO	RAFAELA	K	40561	\$60985.0000	INCREASE	YES	01/28/18	816
CUBELA	REBECA	X	10038	\$69000.0000	APPOINTED	YES	01/28/18	816
DAVIS	XUSANA	R	21744	\$91000.0000	APPOINTED	YES	01/28/18	816
DORSINVILLE	ALAN	J	21744	\$59708.0000	APPOINTED	YES	01/21/18	816
DOWNES	NEVILLE		10069	\$50510.0000	DECEASED	NO	01/24/18	816
DOWNES	NEVILLE		51191	\$52857.0000	DECEASED	NO	01/24/18	816

### LATE NOTICE

### **BOROUGH PRESIDENT - MANHATTAN**

### MEETING

The March 2018 Manhattan Borough Board Meeting will be held on Thursday, March 15th, at 8:30 A.M., at 1 Centre Street, 19th Floor South, New York, NY 10007. The Manhattan Borough Board will vote on a resolution regarding FY 2019 Budget Priorities.

Accessibility questions: Brian Lafferty, Special Projects Coordinator, (212) 669-8300, blafferty@manhattanbp.nyc.gov, by: Wednesday, March 14, 2018, 5:00 P.M.

### **READER'S GUIDE**

The City Record (CR) is published each business day. The Procurement section of the City Record is comprised of notices of proposed New York City procurement actions, contract awards, and other procurement-related information. Notice of solicitations and other notices for prote memory methods when do the relation 2000 000 most procurement methods valued at or above \$100,000 for goods, services, and construction must be published once in the City Record, among other requirements. Other procurement methods authorized by law, such as sole source procurements, require notice in the City Record for five consecutive editions. Unless otherwise specified, the agencies and offices listed are open for business Monday through Friday from 9:00 A.M. to 5:00 P.M., except on legal holidays.

### NOTICE TO ALL NEW YORK CITY CONTRACTORS

**CONTRACTORS** The New York State Constitution ensures that all laborers, workers or mechanics employed by a contractor or subcontractor doing public work are to be paid the same wage rate that prevails in the trade where the public work is being done. Additionally, New York State Labor Law §§ 220 and 230 provide that a contractor or subcontractor doing public work in construction or building service must pay its employees no less than the prevailing wage. Section 6-109 (the Living Wage Law) of the New York City Administrative Code also provides for a "living wage", as well as prevailing wage, to be paid to workers employed by City contractors in certain occupations. The Comptroller of the City of New York is mandated to enforce prevailing wage. Contact the NYC Comptroller's Office at www.comptroller.nyc.gov, and click on Prevailing Wage Schedules to view rates.

### CONSTRUCTION/CONSTRUCTION SERVICES OR CONSTRUCTION-RELATED SERVICES

The City of New York is committed to achieving excellence in the design and construction of its capital program, and building on the tradition of innovation in architecture and engineering that has contributed to the City's prestige as a global destination.

### VENDOR ENROLLMENT APPLICATION

VENDOR ENROLLMENT APPLICATION New York City procures approximately \$17 billion worth of goods, services, construction and construction-related services every year. The NYC Procurement Policy Board Rules require that agencies primarily solicit from established mailing lists called bidder/proposer lists. Registration for these lists is free of charge. To register for these lists, prospective suppliers should fill out and submit the NYC-FMS Vendor Enrollment application, which can be found online at www.nyc.gov/selltonyc. To request a paper copy of the application, or if you are uncertain whether you have already submitted an application, call the Vendor Enrollment Center at (212) 857-1680.

### SELLING TO GOVERNMENT TRAINING WORKSHOP

New and experienced vendors are encouraged to register New and experienced vendors are encouraged to registe for a free training course on how to do business with New York City. "Selling to Government" workshops are conducted by the Department of Small Business Services at 110 William Street, New York, NY 10038. Sessions are convened on the second Tuesday of each month from 10:00 A.M. to 12:00 P.M. For more information, and to register, call (212) 618-8845 or visit www.nyc.gov/html/sbs/nycbiz and click on Summary of Services, followed by Selling to Government.

### PRE-QUALIFIED LISTS

PRE-QUALIFIED LISTS New York City procurement policy permits agencies to develop and solicit from pre-qualified lists of vendors, under prescribed circumstances. When an agency decides to develop a pre-qualified list, criteria for pre-qualification must be clearly explained in the solicitation and notice of the opportunity to pre-qualify for that solicitation must be published in at least five issues of the CR. Information and qualification questionnaires for inclusion on such lists may be obtained directly from the Agency Chief Contracting questionnaires for inclusion on such lists may be obtained directly from the Agency Chief Contracting Officer at each agency (see Vendor Information Manual). A completed qualification questionnaire may be submitted to an Agency Chief Contracting Officer at any time, unless otherwise indicated, and action (approval or denial) shall be taken by the agency within 90 days from the date of submission. Any denial or revocation of pre-qualified status can be appealed to the Office of Administrative Trials and Hearings (OATH). Section 3-10 of the Procurement Policy Board Rules describes the criteria for the general use of pre-qualified lists. For information regarding specific pre-qualified lists, please visit www.nyc.gov/selltonyc.

### NON-MAYORAL ENTITIES

The following agencies are not subject to Procurement Policy Board Rules and do not follow all of the above procedures: City University, Department of Education, Metropolitan Transportation Authority, Health & Hospitals Corporation, and the Housing Authority. Suppliers interested in applying for inclusion on bidders lists for Non-Mayoral entities should contact these

entities directly at the addresses given in the Vendor Information Manual.

### PUBLIC ACCESS CENTER

The Public Access Center is available to suppliers and the public as a central source for supplier-related information through on-line computer access. The Center is located at 253 Broadway, 9th floor, in lower Manhattan, and is open Monday through Friday from 9:30 A.M. to 5:00 P.M., except on legal holidays. For more information, contact the Mayor's Office of Contract Services at (212) 341-0933 or visit www.nyc.gov/mocs.

### ATTENTION: NEW YORK CITY MINORITY AND WOMEN-OWNED BUSINESS ENTERPRISES

Join the growing number of Minority and Women-Owned Business Enterprises (M/WBEs) that are competing for New York City's business. In order to become certified for the program, your company must substantiate that it: (1) is at least fifty-one percent (51%) owned, operated and controlled by a minority or woman and (2) is either located in New York City or has a significant tie to New York City's business community. To obtain a copy of the certification application and to learn more about this program, contact the Department of Small Business Services at (212) 513-6311 or visit www.nyc.gov/sbs and click on M/WBE Certification and Access.

### PROMPT PAYMENT

It is the policy of the City of New York to pay its bills promptly. The Procurement Policy Board Rules generally require that the City pay its bills within 30 days after the receipt of a proper invoice. The City pays interest on all late invoices. However, there are certain types of payments that are not eligible for interest; these are listed in Section 4-06 of the Procurement Policy Board Rules. The Comptroller and OMB determine the interest rate on late payments twice a year: in January and in July.

### PROCUREMENT POLICY BOARD RULES

The Rules may also be accessed on the City's website at www.nyc.gov/selltonyc  $% \mathcal{A} = \mathcal{A} = \mathcal{A} = \mathcal{A}$ 

### COMMON ABBREVIATIONS USED IN THE CR

The CR contains many abbreviations. Listed below are simple explanations of some of the most common ones appearing in the CR:

- ACCO Agency Chief Contracting Officer
- Amount of Contract Competitive Sealed Bid including multi-step Competitive Sealed Proposal including multi-AMT CSB CSP step
- CR DP The City Record newspaper
- Demonstration Project Bid/Proposal due date; bid opening date
- DUE
- EM FCRC IFB Emergency Procurement Franchise and Concession Review Committee
- Invitation to Bid
- Intergovernmental Purchasing IG LBE
- Locally Based Business Enterprise Minority/Women's Business Enterprise M/WBE
- Negotiated Acquisition Award to Other Than Lowest Responsive
- **ÖLB**
- Bidder/Proposer Procurement Identification Number PIN
- PPB
- PQL RFEI
- Procurement Policy Board Pre-qualified Vendors List Request for Expressions of Interest Request for Information
- RFI RFP
- RFQ
- Request for Proposals Request for Qualifications Sole Source Procurement Subject to State and/or Federal requirements

### ST/FED KEY TO METHODS OF SOURCE SELECTION

The Procurement Policy Board (PPB) of the City of New York has by rule defined the appropriate methods of source selection for City procurement and reasons justifying their use. The CR procurement and reasons many agencies include an abbreviated reference to the source selection method utilized. The following is a list of those methods and the abbreviations used:

- Competitive Sealed Bidding including multi-step Special Case Solicitations/Summary of Circumstances: Competitive Sealed Proposal including multi-CSB
- CSP step
- CP/1Specifications not sufficiently definite
- CP/2 CP/3 Judgement required in best interest of City Testing required to evaluate
- CB/PQ/4 CP/PQ/4
- CSB or CSP from Pre-qualified Vendor List/ Advance qualification screening needed Demonstration Project Sole Source Procurement/only one source Procurement from a Required Source/ST/FED Norstition DP
- SS RS NA Negotiated Acquisition
- For ongoing construction project only: Compelling programmatic needs NA/8
- New contractor needed for changed/additional work Change in scope, essential to solicit one or limited number of contractors NA/9 NA/10
- NA/11 Immediate successor contractor required due to termination/default
  - For Legal services only:

- NA/12 Specialized legal devices needed; CSP not advantageous Solicitation Based on Waiver/Summary of Circumstances (Client Services/CSB or CSP only) Prevent loss of sudden outside funding Existing contractor unavailable/immediate WA1 WA2 need WA3 Unsuccessful efforts to contract/need continues IG/F
  - Intergovernmental Purchasing (award only) Federal State
- IG/S IG/O Other EM

WA

IG

- Emergency Procurement (award only): An unforeseen danger to:
- EM/A Life
- EM/B EM/C
- EM/D
- Life Safety Property A necessary service Accelerated Procurement/markets with significant short-term price fluctuations Service Contend Protographics fluctuations AC signincant short-term price fluctuations Service Contract Extension/insufficient time; necessary service; fair price Award to Other Than Lowest Responsible & Responsive Bidder or Proposer/Reason (award only) anti-apartheid preference local vendor preference recycled preference ethory (arceifn) SCE OLB/a
- OLB/b OLB/c
- OLB/d other: (specify)

### HOW TO READ CR PROCUREMENT NOTICES

Procurement notices in the CR are arranged by alphabetically listed Agencies, and within Agenci Division if any. The notices for each Agency (or Division) are further divided into three subsections: Solicitations, Awards; and Lists & Miscellaneous notices. Each of these subsections separately lists notices pertaining to Goods, Services, or Construction.

Notices of Public Hearings on Contract Awards appear at the end of the Procurement Section.

at the end of the Procurement Section. At the end of each Agency (or Division) listing is a paragraph giving the specific address to contact to secure, examine and/or to submit bid or proposal documents, forms, plans, specifications, and other information, as well as where bids will be publicly opened and read. This address should be used for the purpose specified unless a different one is given in the individual notice. In that event, the directions in the individual notice should be followed.

The following is a SAMPLE notice and an explanation of the notice format used by the CR.

### SAMPLE NOTICE

### POLICE

### DEPARTMENT OF YOUTH SERVICES

■ SOLICITATIONS

Services (Other Than Human Services)

BUS SERVICES FOR CITY YOUTH PROGRAM -Competitive Sealed Bids- PIN#056020000293 DUE 04-21-03 AT 11:00 A.M.

Use the following address unless otherwise specified in notice, to secure, examine or submit bid/proposal documents, vendor pre-qualification and other forms; specifications/blueprints; other information; and for opening and reading of bids at date and time

No opening with retaining of blas to date that time specified above. NYPD, Contract Administration Unit, 51 Chambers Street, Room 310, New York, NY 10007. Manuel Cruz (646) 610-5225.

		•m27-30
	ITEM	EXPLANATION
	POLICE DEPARTMENT	Name of contracting agency
	DEPARTMENT OF	Name of contracting division
	YOUTH SERVICES	
	SOLICITATIONS	Type of Procurement action
	Services (Other Than Human Services)	Category of procurement
	BUS SERVICES FOR CITY YOUTH PROGRAM	Short Title
	CSB	Method of source selection
	PIN #056020000293	Procurement identification number
)	DUE 04-21-03 AT 11:00 A.M.	Bid submission due 4-21-03 by 11:00 A.M.; bid opening date/ time is the same.
1	Use the following address unless otherwise specified or submit bid/proposal documents; etc.	Paragraph at the end of Agency Division listing providing Agency
	Ŧ	Indicates New Ad
	m27-30	Date that notice appears in The City Record

# COURT NOTICE MAP FOR CITY ISLAND WATER MAIN AND STORM SEWER OUTFALLS PROJECT

