

THIRD AVENUE

School Safety Improvements

Presentation to CB 6

May 18, 2017





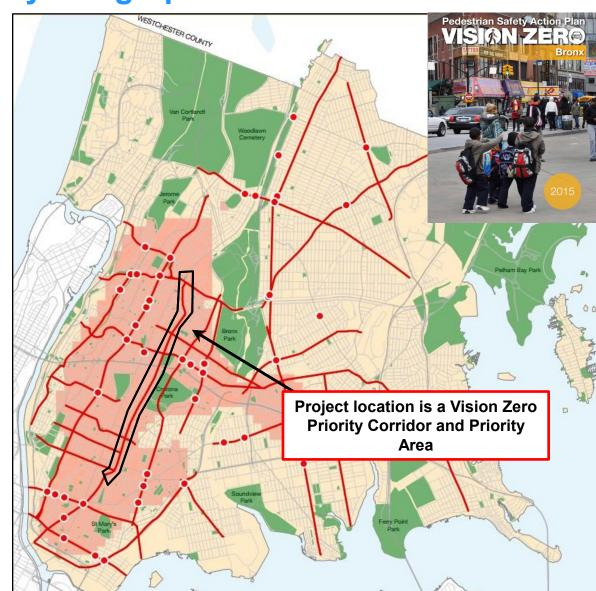
Bronx Vision Zero Priority Geographies

Vision Zero

- Multi-agency effort to reduce traffic fatalities in NYC
- Borough Action Plans released in 2015
- Priority Intersections,
 Corridors, and Areas
 identified for each borough

Third Ave

- Priority Corridor
- Priority Area



Schools

More than 40 schools within a 5-minute walk of Third Ave, between E 189 St and E 161 St





BACKGROUND JEROME AV GRAND CONCOURSE Safety Data – Project Area 654 total injuries 25 severe injuries 48% of severe injuries are pedestrians Left turns and rear-end collisions comprise 43% of motor vehicle crashes **Injuries Fatalities** (2010-2014)(2010-2014)Community District 6 THIRD AVE Third Ave, E 189 St – E 161 St **School** CROTON Injury Summary, 2010-2014 (5 Years) PARK

, , , , , , , , , , , , , , , , , , ,	Total	Severe	Fatalities	KSI
	Injuries	Injuries		
Pedestrian	147	12	0	12
Bicyclist	25	5	1	6
Motor Vehicle Occupant	482	8	1	9
Total	654	25	2	27

Fatalities, 01/01/2010-9/19/2016: 2

Source: Fatalities: NYCDOT Injuries: NYSDOT

KSI: Persons Killed or Severely Injured

BOSTON RD

Community


District 3

Overview of Proposal



Corridor Safety – Shared Through / Left Turn Lane

- Local truck route
- Bx15 bus route
- Shared through/ left turn lane causes unpredictable maneuvers





Intersection Safety


- Long pedestrian crossings
- Driver confusion
- Drivers take turns at high speeds





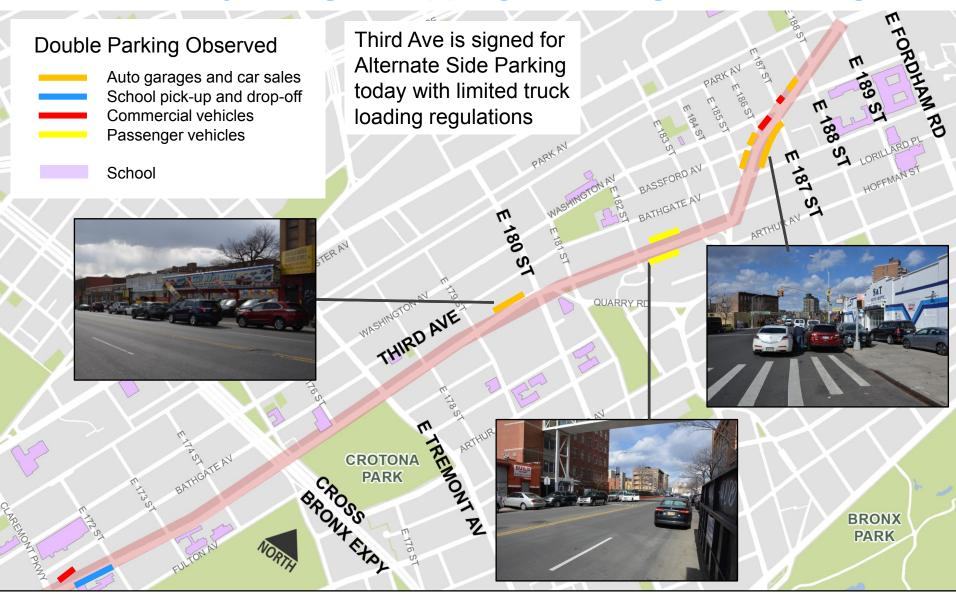
Corridor Safety – Illegal Stopping, Standing, and Parking

- Creates dangerous conditions:
 - Poor visibility for pedestrians
 - Unpredictable vehicle movements
 - Passengers boarding/alighting in travel lane
- Includes:
 - Auto repair and sales
 - School pick-up and drop-off
 - Commercial vehicles
 - Passenger vehicles

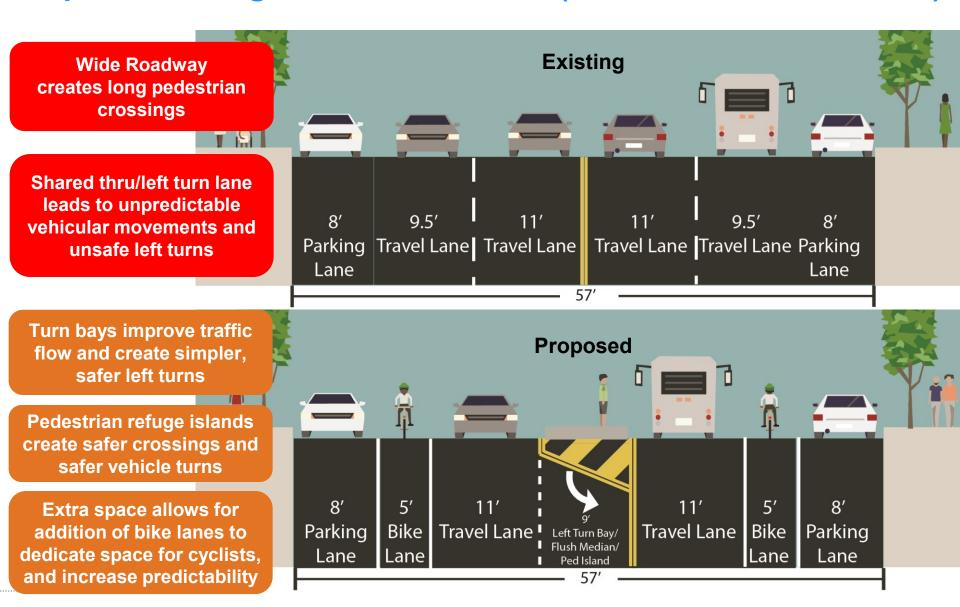




Corridor Safety – Illegal Stopping, Standing, and Parking

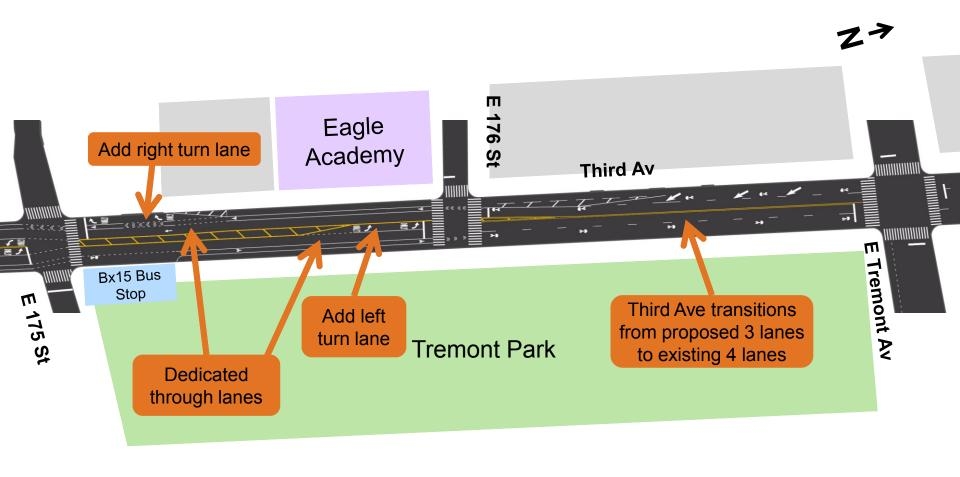


Proposed Configuration - Third Ave (E 164 St – E Tremont Av)



PROPOSAL - DRAFT THIRD AVE DESIGN

Proposed Configuration - Third Ave (E 175 St – E Tremont Av)



Evaluation of Lane Removal

Congested Lane

700 vehicles per hour or above

Existing (2 lanes)

Maximum* 251 vehicles per lane

Proposal (1 lane + left turn bays)

Maximum 502 vehicles per lane

*Maximum Recorded Peak Volume (AM & PM) at Third Ave, between E Tremont Ave and E 176 St

Signal Timing

 Modify signal timing on Third Ave between E Tremont Ave and Cross Bronx Expy to improve traffic flow and improve left turns

700 Vehicles per Hour 502 Proposal Max Lane Volume 251 **Existing Max** Lane Volume

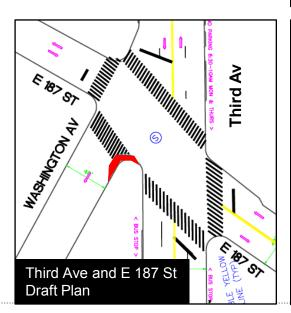
Safety Results From Similar Treatments



PROPOSAL

Concrete Curb Extension at E 187 St and Washington Av

- Complex intersection
- Existing width of crossing encourages unsafe vehicle turns onto Washington Av
- Proposed concrete curb extension on southwest corner of Washington Av at Third Av:
 - controls vehicle turns
 - shortens pedestrian crossing
 - aligns intersection
 - improves safety





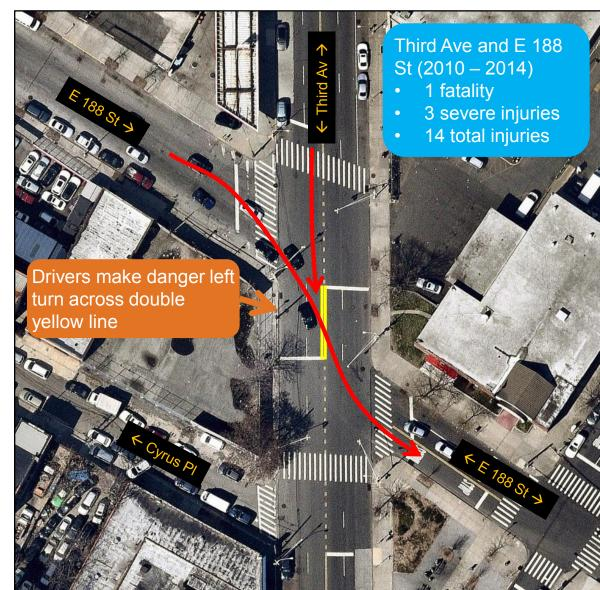


PROPOSAL

Hardened Centerline at E 188th St

- Offset intersection
- Drivers make unsafe left turns onto E 188 St across double yellow line
- Proposed hardened centerline:
 - calms left turns
 - increases motorist visibility of pedestrians in crosswalk





Questions?



Contact: NYCDOT Bronx Borough Commissioner's Office – (212) 748-6680

