

SOUNDVIEW AVE

Presentation to CB9

June 7th, 2018





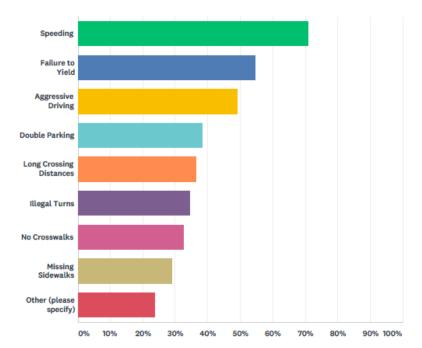
BACKGROUND – SOUNDVIEW AVE

- Soundview Ave from Lafayette Ave to Cornell Ave is a high crash corridor with one pedestrian fatality at Taylor Ave
- Diagonal roadway though a grid which creates irregular intersection geometry
- No subway access, bus is the primary transit option
- NYC Ferry at Clason Point Park launching Summer 2018
- Community requests to install missing crosswalks along Soundview and for traffic improvements at Cornell Ave and Pugsley Ave



BACKGROUND – AMBASSADOR OUTREACH

- In December 2017 and April 2018 the Street Ambassador team deployed and spoke to the community in Soundview
- ~100 surveys and mapping exercises were conducted over 5 days and top traffic safety issues are were:



 On Monday June 11th the Ambassadors will be outside Rite Aid at Story Ave and Soundview Ave from 4-6 pm and more outreach is planned





EXISTING PEDESTRIAN CONDITIONS

- Many irregular intersections with missing crosswalks creates an incomplete pedestrian network with long crossing distances
- Triangles either lack sidewalks or are not ADA compliant

Cornell Ave/Pugsley Ave

St Lawrence Ave

Taylor Ave

Lafayette Ave

Long Crossing

Missing Crosswalk

Missing Sidewalk


Distances

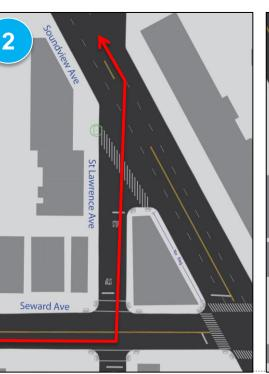
EXISTING VEHICULAR CONDITIONS

1

3

- Inconsistent turn bans and existing turn bans are not obeyed
- Vehicles use slip roads to avoid signals
- Soft turns allow for high speeds
- Multi-leg intersection where Soundview Ave, Lacombe Ave, and Leland Ave meet







EXISTING CONDITIONS – RANDALL AND THERIOT

- Theriot Ave is closed to traffic on school days for student safety and the Principal has requested the street be closed permanently
- Strong pedestrian desire line to cross Soundview midblock at PS 69



Existing Conditions at School Dismissal

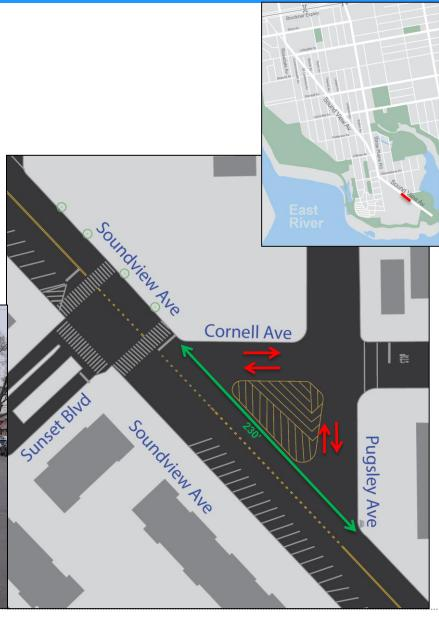




EXISTING CONDITIONS- CORNELL AVE AND PUGSLEY AVE

- Missing crosswalks and no pedestrian refuge at long crossing
- Large channelized triangle used for Bx27 and Bx39 layover
- Cornell Ave and Pugsley Ave are both two-way around the triangle
- New signal installed at Soundview and Sunset Blvd






PROPOSAL



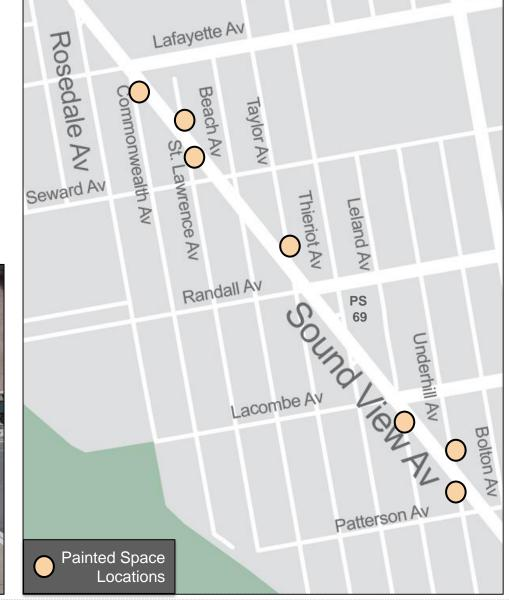
TOOLKIT



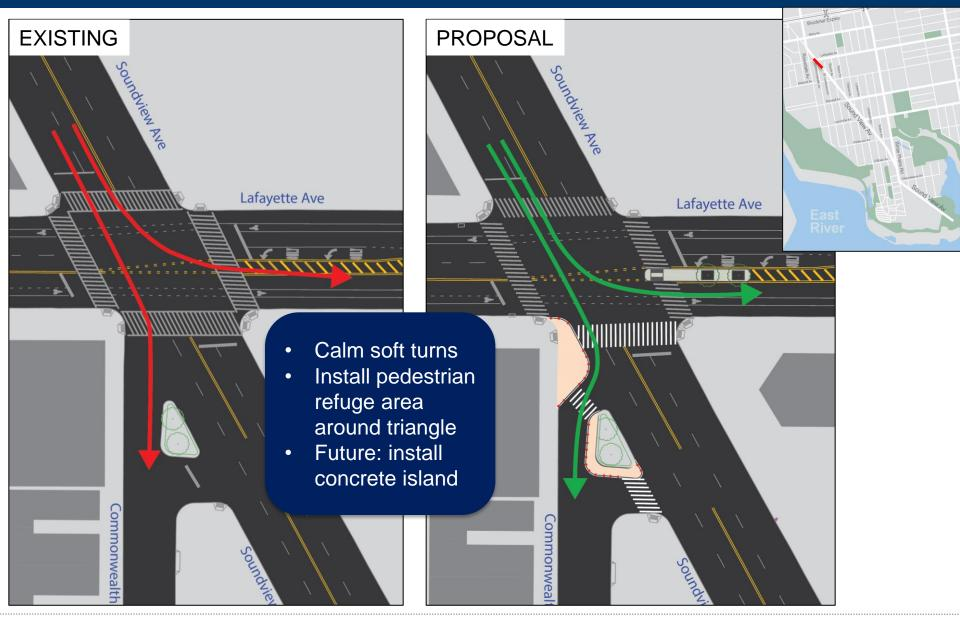
PROPOSAL –LAFAYETTE AVE TO BOLTON AVE

- Install missing crosswalks and paint triangles, sidewalks, and curb extensions to complete the pedestrian network and shorten crossing distances
- Future concrete build out to be investigated



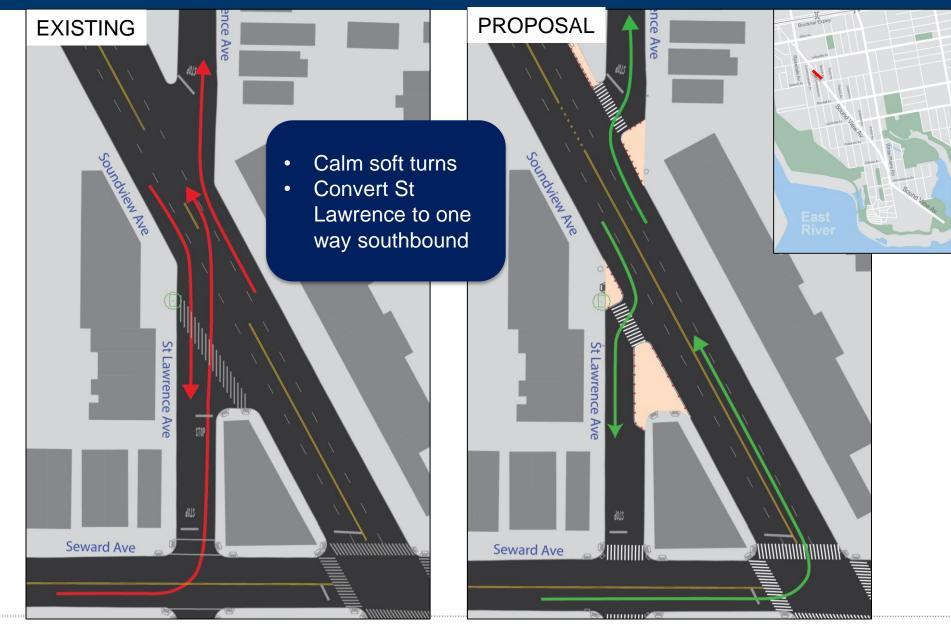


LAFAYETTE AVE



nyc.gov/dot

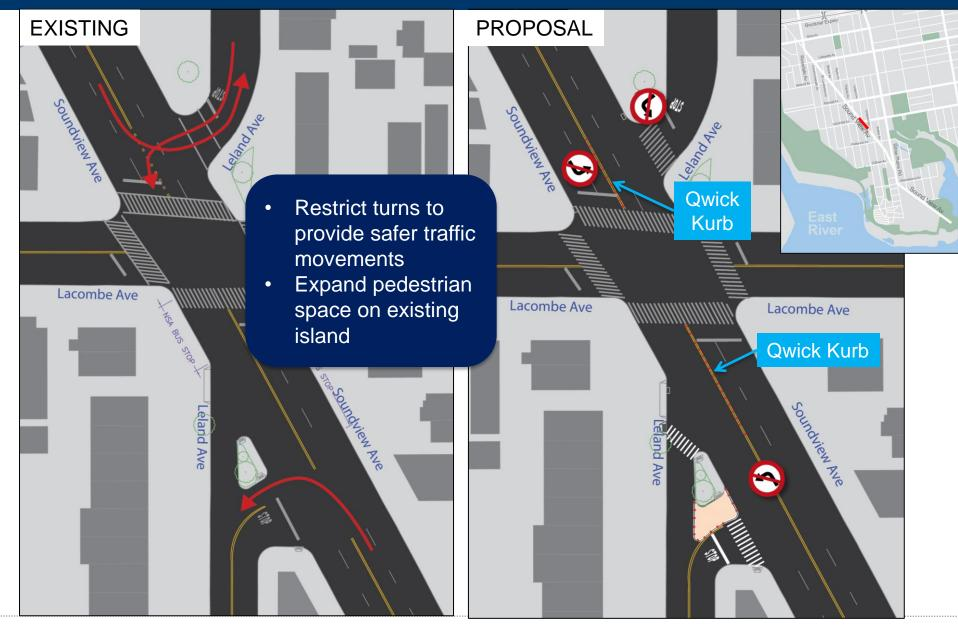
ST LAWRENCE AVE/SEWARD AVE



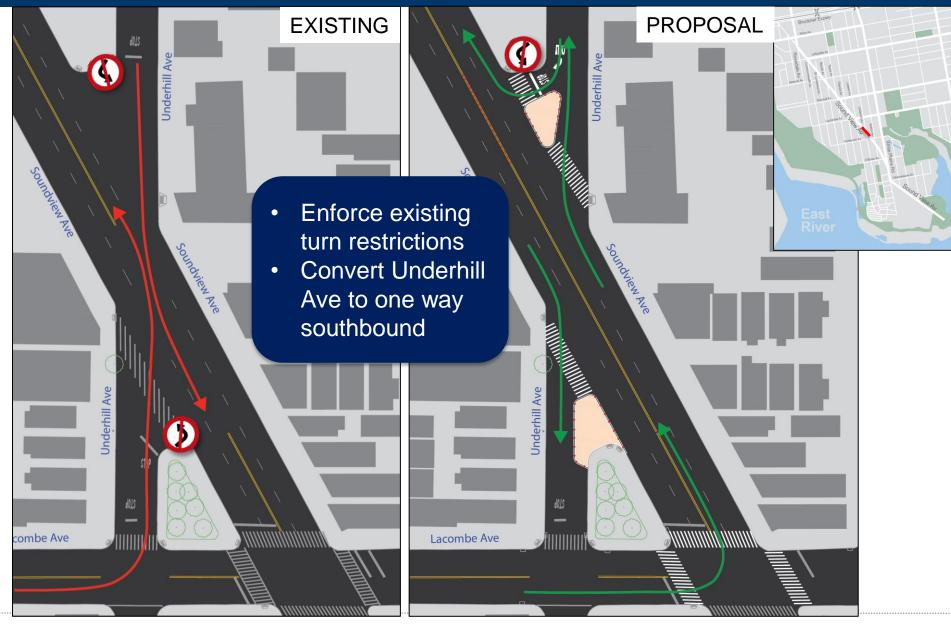
TAYLOR AVE



LELAND AVE / LACOMBE AVE



UNDERHILL AVE/LACOMBE AVE



PROPOSAL – RANDALL AND THERIOT

- Close Theriot Ave between Randall Ave and Soundview Ave permanently, but still allow access for official vehicles to parking lot entrance
- In discussion to install mural on closed roadway
- Installation of new signal on Soundview Ave at pedestrian desire line between Randall Ave and Theriot Ave under review

Proposed Configuration: Cardinal Hayes HS Grand Concourse and 153rd St

nyc.gov/dot

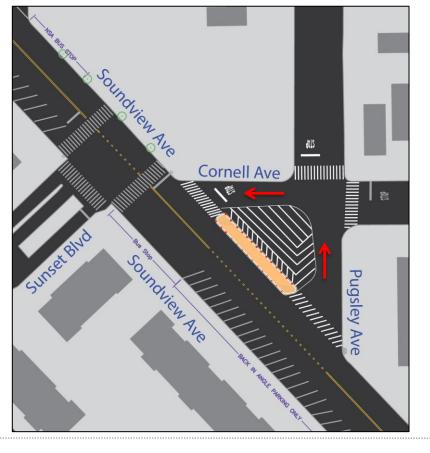


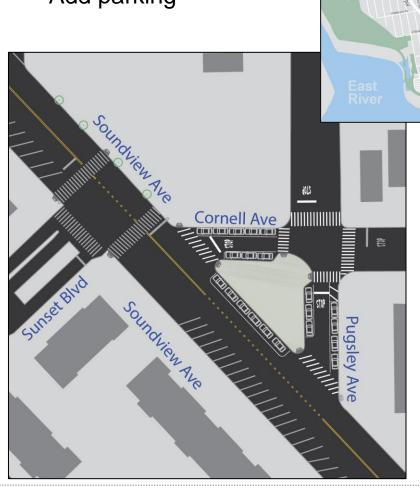
PROPOSAL – CORNELL AVE/PUGSLEY AVE

- Install crosswalks and pedestrian refuge along bus layover triangle
- Convert Cornell Ave and Pugsley Ave to one way



- Build triangle in concrete
- Add parking





SUMMARY

- Install missing crosswalks and install painted curb extensions, sidewalks, and triangles to complete the pedestrian network along Soundview Ave
- Add ~8 parking spaces
- Convert two slip roads on Underhill Ave and St Lawrence Ave to oneway southbound
- Enforce existing turn bans at Underhill Ave and create new turn bans at Leland Ave
- Permanently close Theriot Ave between Randall Ave and Soundview Ave in front of PS 69
- Possibly new signal on Soundview Ave at PS 69
- Convert Cornell Ave and Pugsley Ave to one way around bus layover triangle



THANK YOU!

Questions?



Existing Conditions: St Lawrence Ave and Soundview







nyc.gov/dot