

## PARK ROW ACCESS

Bike and Pedestrian Connections

Presented to Manhattan Community Board 3, September 19, 2017

### **Park Row: Presentation Overview**



### **Background**

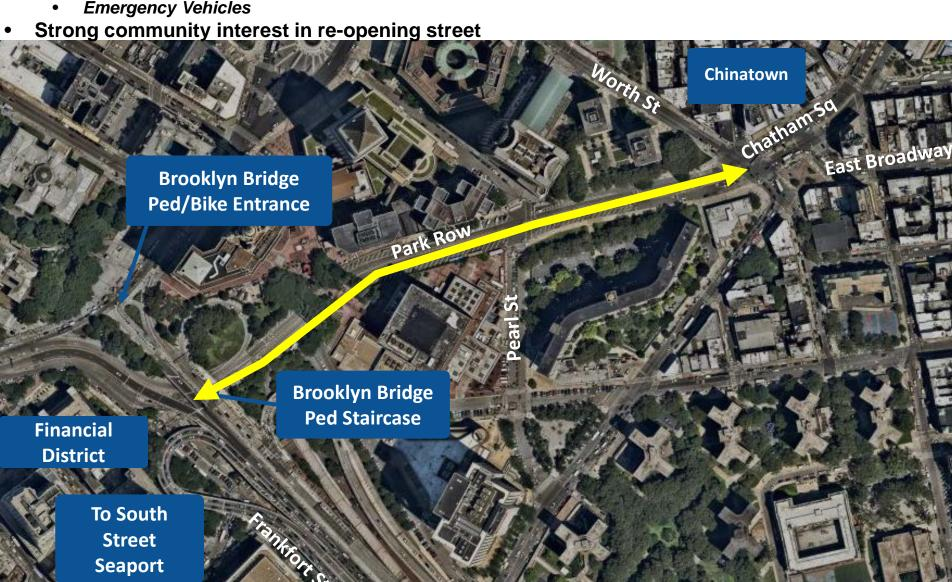
- Park Row Closure
- **Proposal Overview**

### Park Row, Brooklyn Bridge Connection

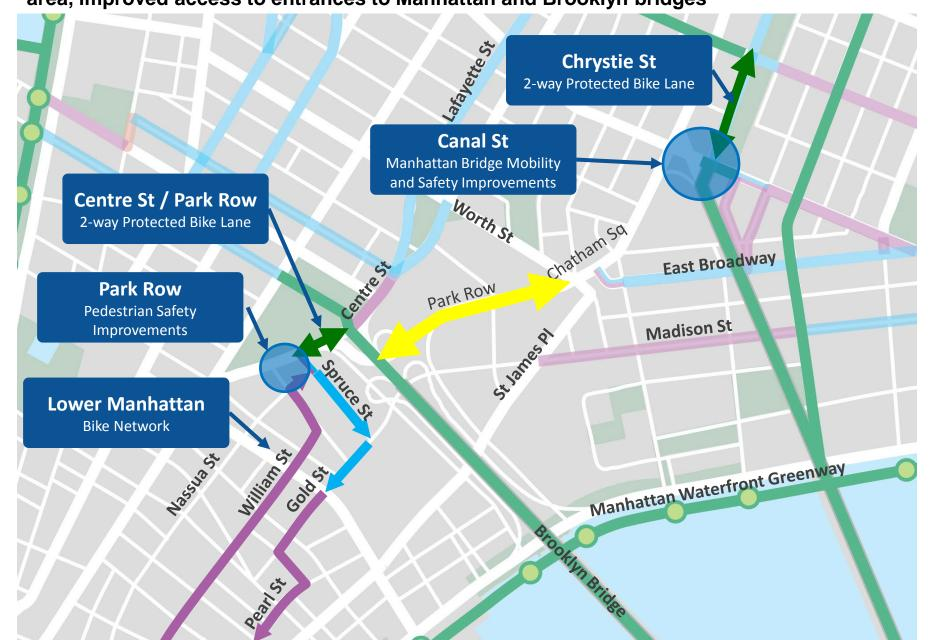
- Pedestrian and Bike Access
- Connection to Brooklyn Bridge

### **Summary**

- Park Row provides a key connection between important destinations
- Closed since September 11<sup>th</sup> between Frankfort St and Chatham Sq, access limited to:
  - NYPD personnel
  - M103 and M9 Bus Routes
  - **Emergency Vehicles**



DOT has recently implemented pedestrian and bike safety and mobility enhancements in the area, improved access to entrances to Manhattan and Brooklyn bridges



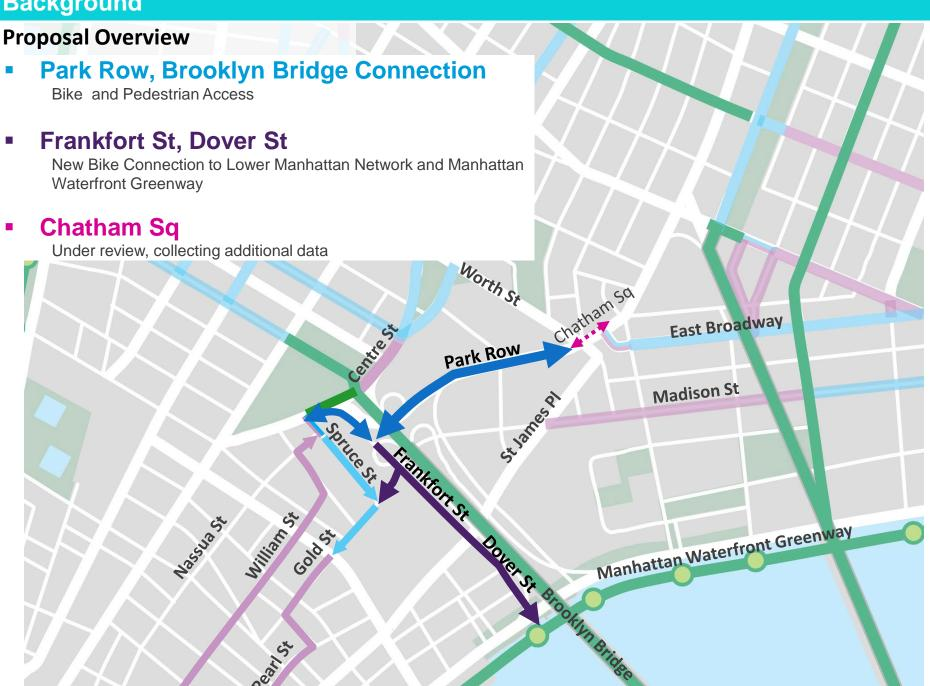
- NYPD and DOT are working together to increase access while maintaining necessary security around One Police Plaza and other critical civil institutions
- NYPD has agreed to allow pedestrian and bike access
- At this time NYPD will continue to restrict access for unauthorized motor vehicles



#### **Project Timeline**

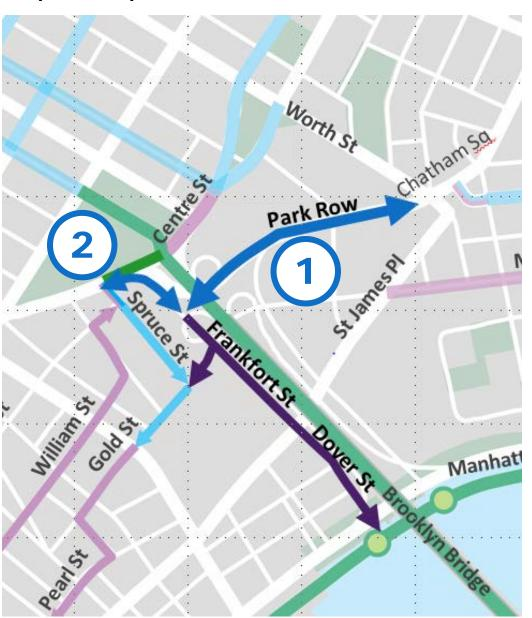
- June August 2017:
  - Series of site visits and meetings to examine feasibility of opening Park Row to pedestrians and cyclists (DOT, NYPD, City Hall, DEP)
  - Development of proposed project
- August 2017: Elected official and Community Board notifications; DOT/City Hall press conference
- **September October 2017:** Community Board presentations
- Fall 2017: Preliminary implementation, including NYPD removal of conflicting infrastructure, DOT resurfacing and wayfinding installation
- **Spring 2018:** Complete implementation of bike and pedestrian improvements







### **Proposed Improvements**



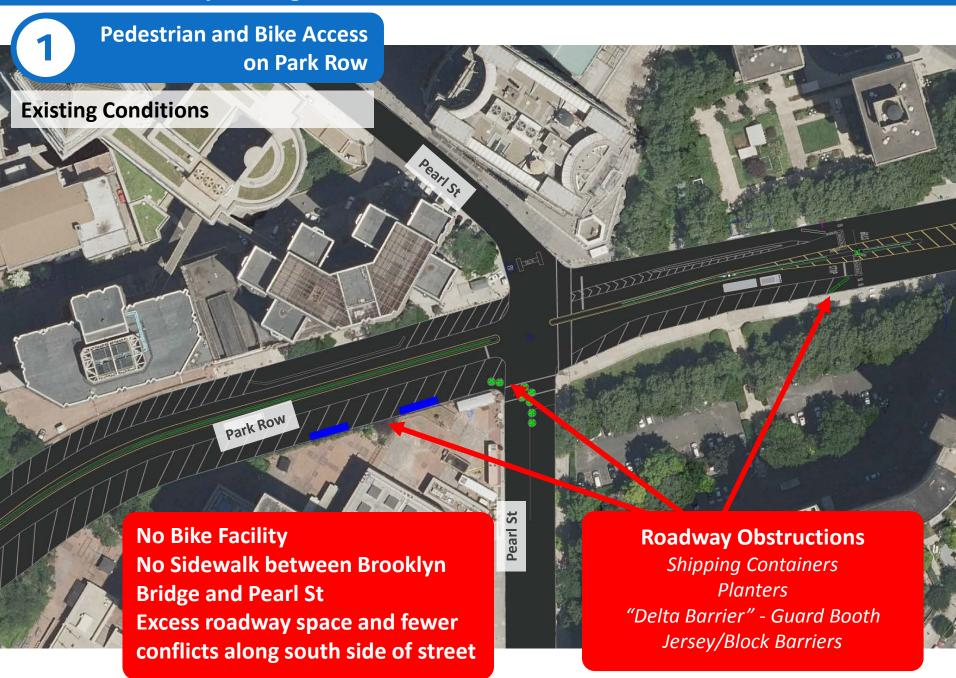
Pedestrian and Bike Access on Park Row

**2** Two-way Protected Bike Lane on Frankfort St





Park Row, Brooklyn Bridge Connection **Pedestrian and Bike Access Two-way Parking Protected Bike Lane** on Park Row & Pedestrian Space on South Side of Street Creates new access for bikes and peds **Proposed Improvements** Maintains M103 and M9 Bus Routes and Bus Stops Provides space for NYPD parking green bike path for *illustrative* purposes





### Park Row, Brooklyn Bridge Connection **Two-way Protected Bike Lane Park Row** on Frankfort St Roadway narrows **Additional barriers Existing Conditions** New protected bike connection to **Brooklyn Bridge** ter transmission transmission **Frankfort St** No Dedicated Bike connection to Brooklyn Bridge **Unclear Brooklyn Bridge Pedestrian Access** Jersey Barriers **PD Parking** Frankfort St, looking south towards Park Row

# Park Row, Brooklyn Bridge Connection Park Row at Frankfort St **Shared Bike/Ped Space** Pinch point requires shared space, designated with markings and signage **Two-way Jersey Barrier Protected Bike Lane** Extends bike connection to Frankfort St green bike path for

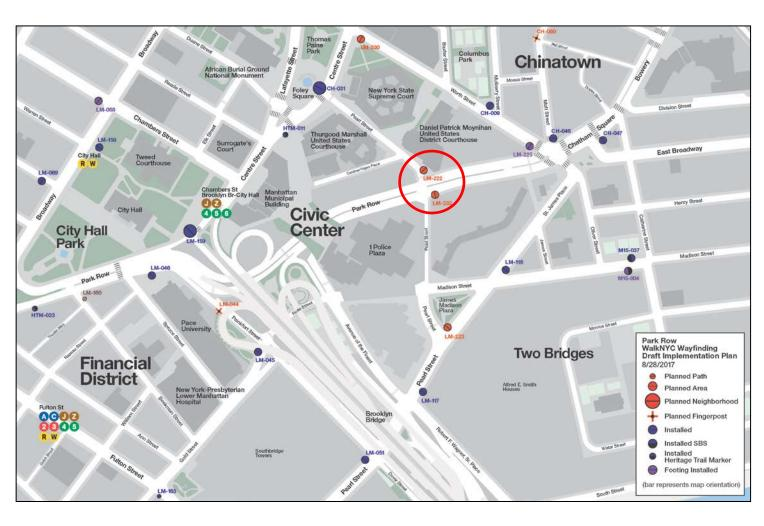
illustrative purposes

### **Protected Two-way Bike Path on Frankfort St**

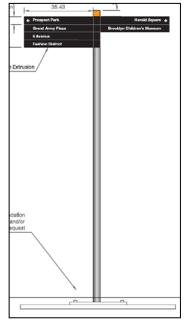
Completes connection to Brooklyn Bridge Requires relocation of parking to west side and the loss of 6 parking spots Upgrade pedestrian connection to Brooklyn Bridge staircase

Remove barriers Relocate NYPD parking New crossing as feasible

### Wayfinding









### El – Space: BK Bridge Arches Pilot

#### "Under the Elevated" Pilot Project and partnership with Old Seaport Alliance

- Proposed wayfinding graphics "wrap" on Brooklyn Bridge stairs at Frankfort St
- New vendor will be based in container at Frankfort St and Gold St (September)









Summary



### **Summary**

#### **BENEFITS OF DESIGN ELEMENTS**

# Roadway markings Vehicles (NYPD and Buses)

- Organize the roadway
- Improves safety
- Improve alignment, and visibility
- Establish standard width; discourage speeding

### Cyclists

- Dedicated space for cyclists
- Increase predictability of cyclists location
- Direct connections to existing network
- Provide wayfinding

# Pedestrian space and high visibility crosswalks

- Creates large pedestrian space
- Creates safer pedestrian crossings
- Improves alignment at intersections
- Discourage drivers from encroaching into crosswalk



## **Questions?**

### **THANK YOU!**

