

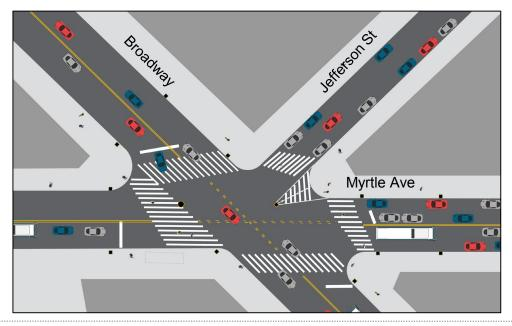




PROJECT LOCATION

- Myrtle Avenue and Broadway
- December 2017 request for safety improvements from Community Board 3
- Intersection is located underneath Myrtle Ave/Broadway J/M/Z subway station and contains B46, B47, and B54 bus stops
- Myrtle Ave and Broadway are both local truck routes





NYC DOT OUTREACH

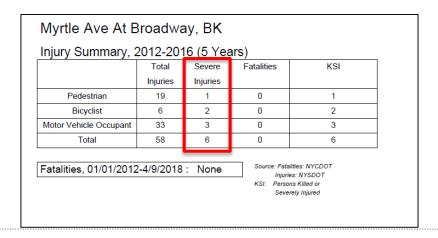
- Throughout 2018, NYC DOT
 Street Ambassadors conducted
 extensive outreach in Bedford
 Stuyvesant & Ocean Hill Brownsville neighborhoods
- Myrtle Ave and Broadway was one of the 10 most frequently mentioned intersections by survey respondents
- Vehicles failing to yield was the top concern for pedestrians surveyed within Community Board 3



INTERSECTION SAFETY

Vision Zero

- 58 total injuries at the intersection
- 6 severe injuries, 2011 pedestrian fatality
- Both Myrtle Ave and Broadway are Vision Zero Priority Corridors within a Vision Zero Priority Area





Difficult, Dangerous Movements

- Myrtle Ave and
 Broadway intersect at a sharp angle making turns difficult, especially for larger vehicles
- Multiple subway columns in roadway provide obstacles for turns and hide pedestrians
- Visibility challenges under the elevated tracks



Column Placement

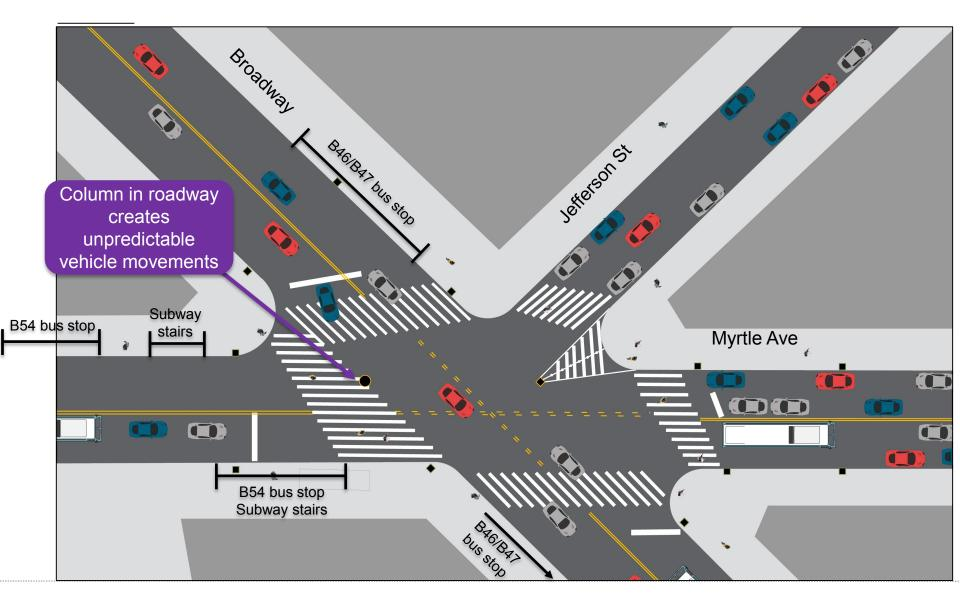
- Column located in the middle of westbound travel lane on Myrtle Ave
- Unpredictable vehicle movements to avoid it
- Vehicles turn and drive around either side of column
- Reduces visibility between pedestrians and drivers, increasing conflicts



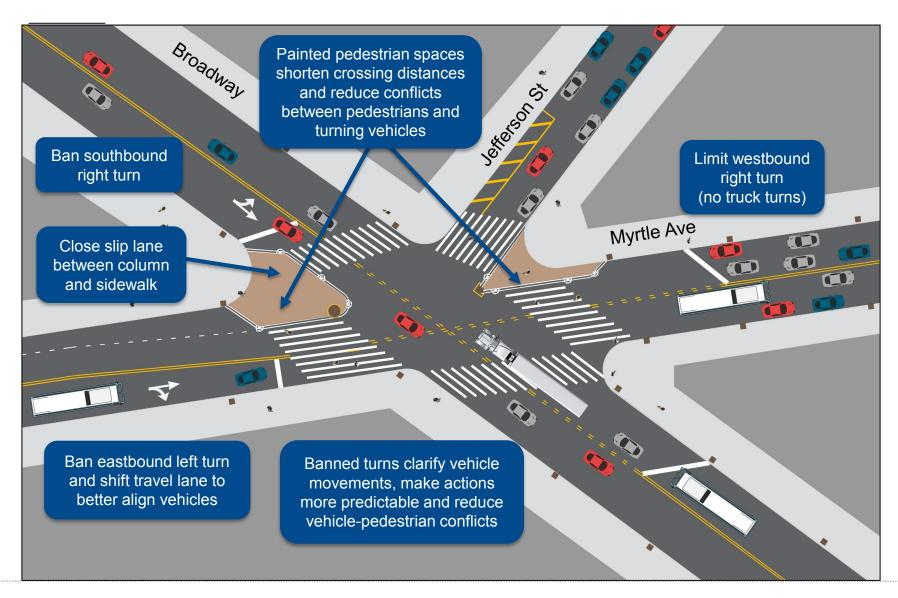
Heavy Pedestrian Volumes

- J, M, and Z Myrtle Ave / Broadway subway station
- B46, B47, and B54 bus stops at intersection
- Lack of sufficient pedestrian space, especially at rush hours

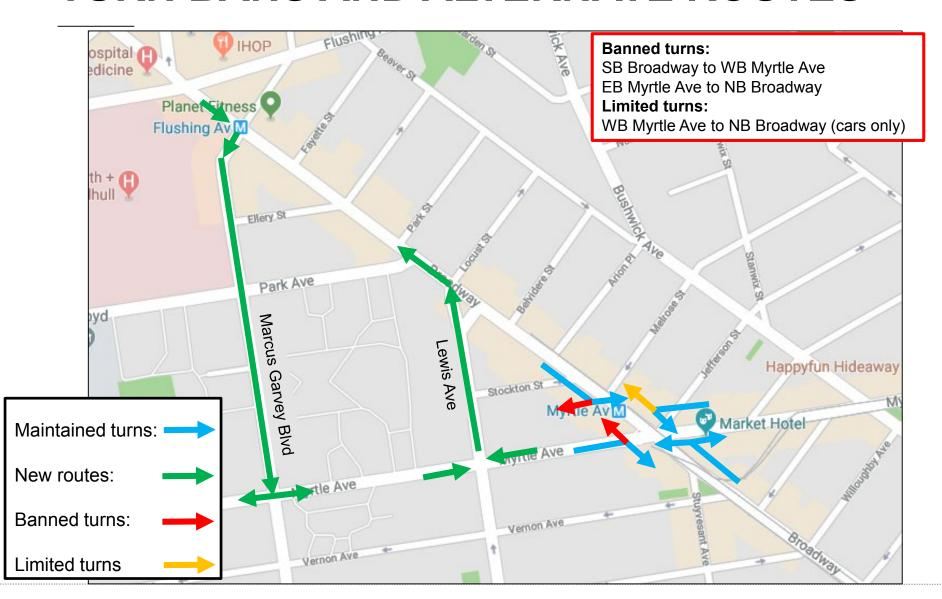




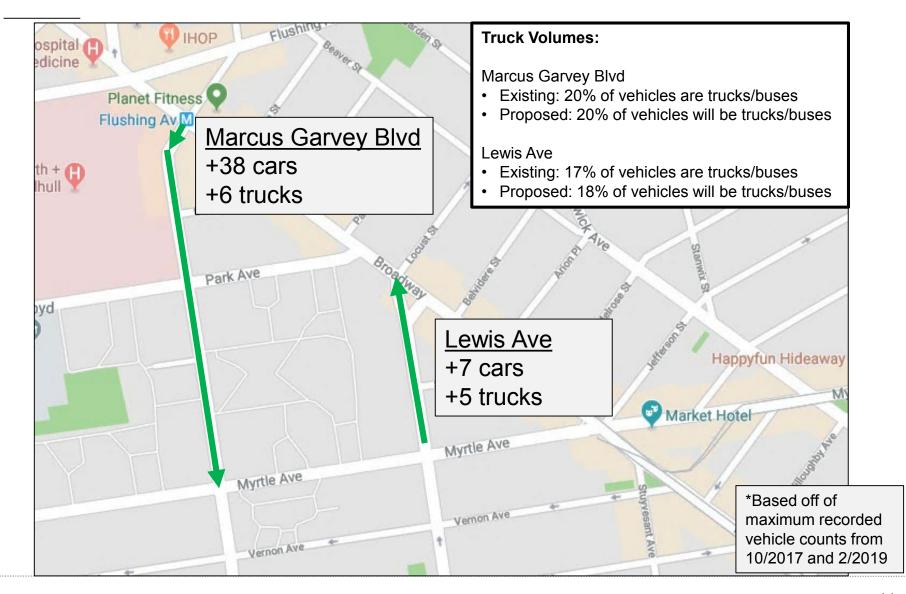
PROPOSED CONDITIONS



TURN BANS AND ALTERNATE ROUTES



CHANGES IN TRAFFIC VOLUMES



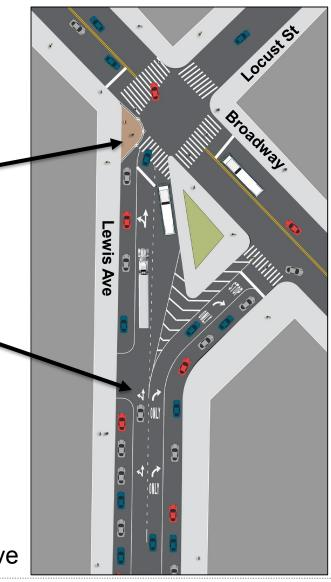
ADDITIONAL SAFETY IMPROVEMENTS

Lewis Ave

- Parking lane stripe between Myrtle Ave and Broadway organizes vehicles
- Painted curb extension at Lewis Ave and Broadway creates slower, safer turns and shortens pedestrian crossing distances
- Lane delineation and signage to clarify movements on Lewis Ave at Broadway
- Loss of 1 parking spot at intersection of Lewis Ave and Broadway

Marcus Garvey Blvd

 Stripe parking lane to define travel lanes and organize vehicles between Broadway and Myrtle Ave



BENEFITS OF PROPOSAL

- Realigns roadway to create simpler, safer movements through intersection by eliminating dangerous movements around subway columns
- Eliminates difficult turns with heavy vehicle/pedestrian conflicts
- Creates additional pedestrian space and shorter, safer crossings at a crowded transit hub
- Provides additional clarity and predictability at challenging intersection



THANK YOU!

Questions?











