

Hillside Ave (Hollis Court Blvd to 212 St)

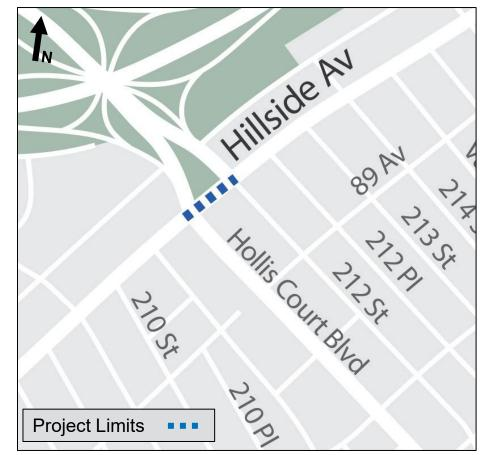
Community Board 8 and 13

Spring 2023

Project Location

Hillside Ave

- Project limits: Hillside Ave between Hollis Court Blvd and 212 St
- Community request from New Giant Farm for safety improvements at Hillside Ave and Hollis Court Blvd
- Commercial and residential land use
- Q1, Q43, Q63, N22, N22A, N22x, and N26 bus routes
- Through truck routes on Hillside Ave and Clearview Expressway

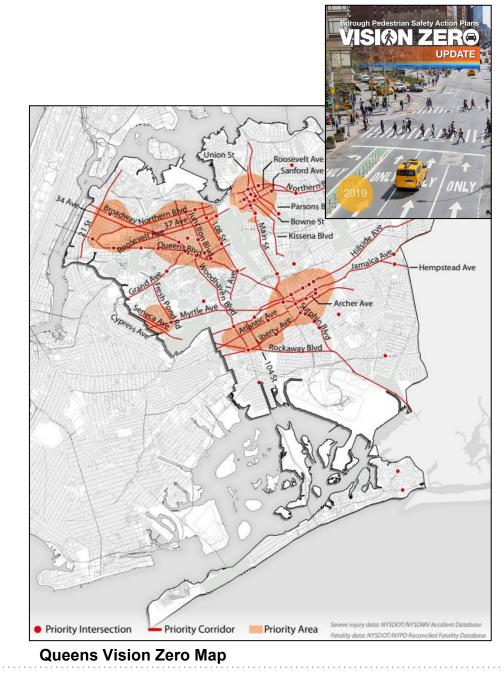


Hillside Ave, Hollis Court Blvd to 212 St

Safety Data

Vision Zero

- Multi-agency effort to reduce traffic fatalities in NYC
- Priority Intersections, Corridors, and Areas identified for each borough
 - Hillside Ave is a Vision Zero Priority Corridor with 5.2 KSI per mile



Safety Data

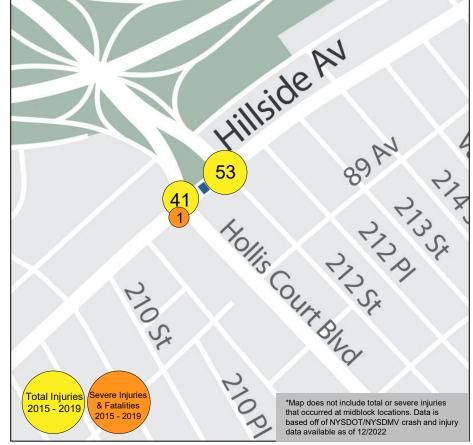
Vision Zero

- From 2016-2020 there were a total of 94 injuries
- 1 motor vehicle crash resulting in severe injuries
- 15% of motor vehicle injuries from rear end collisions
- 50% of pedestrian injuries occurred while a pedestrian was crossing with the signal in their favor

Injury Summary, 2016-2020 (5 Years)

Mode	Total Injuries	Severe Injuries	Fatalities	KSI
Pedestrian	7	0	0	0
Bicyclist	2	0	0	0
Motor Vehicle Occupant	85	1	0	1
Other Motorized	0	0	0	0
Total	94	1	0	1

Source: Fatalities: NYCDOT, Injuries: NYSDOT KSI: Persons Killed or Severely Injured



Hillside Ave, Hollis Court Blvd to 212 St

Existing Conditions



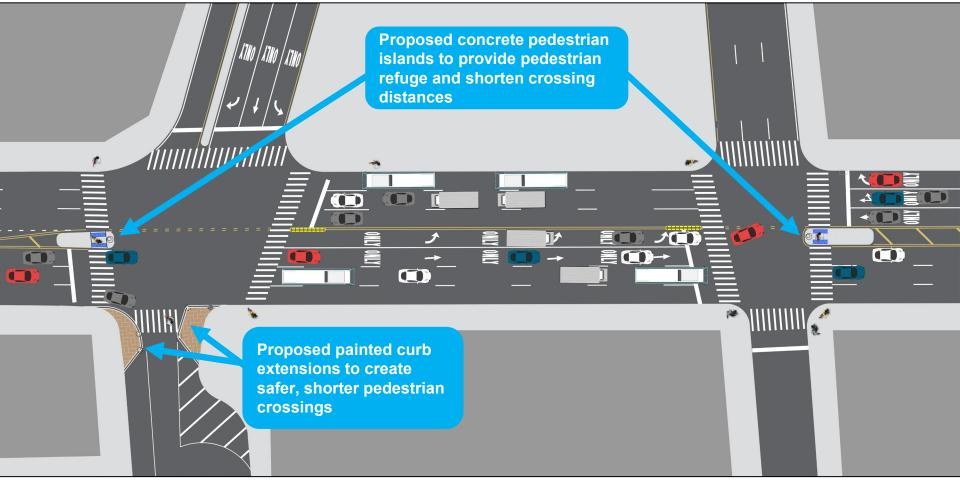






Proposal

Hillside Ave between Hollis Court Blvd to 212 St



Project Benefits

- Reduces crossing distance by providing pedestrian refuge
- Improves pedestrian visibility
- Creates slower, safer turns
- Upgrades existing pedestrian ramps to ADA compliance



Similar Configuration: Hillside Ave and 172 St, Queens

Thank You!





nyc.gov/visionzero