

BROADWAY, LAFAYETTE AVE AND PATCHEN AVE

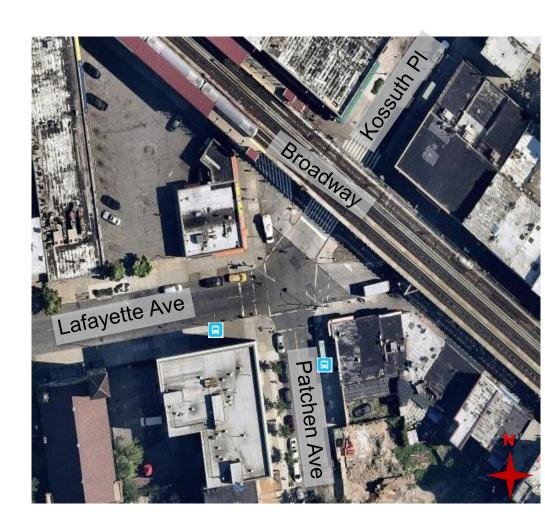
Brooklyn Community Board 3
March 2020





PROJECT LOCATION

- Multi-leg intersection, located on the boarder of Bushwick and Bedford-Stuyvesant
- B38 and Q24 Bus stations and Kosciuszko Street (J) station
- Primarily commercial land use along Broadway, with residential land use along Patchen Ave and Lafayette Ave
- Broadway is a local truck route
- The intersection falls within a Senior Pedestrian Focus Area



NYC DOT OUTREACH

- Throughout 2018, NYC DOT Street Ambassadors conducted extensive outreach in Bedford Stuyvesant & the Ocean Hill-Brownsville neighborhoods
- Respondents were asked what safety treatments they would most like to see in their neighborhood from NYC DOT's toolbox.
 - Over half of the respondents requested more pedestrian refuge space
- Vehicles failing to yield was the top concern for pedestrians surveyed within Community Board 3



SAFETY DATA

- Broadway is a Vision Zero Priority Corridor
- 59% of crashes are vehicle on vehicle; with a majority of them being rear end or left turn crashes caused by sudden stopping or a failure to yield to other vehicles
- Majority of pedestrian or cyclist crashes involved vehicles making a left turn, or were head on crashes
- 1 pedestrian fatality at the west crosswalk of Lafayette Ave and Patchen Ave in 2015

Broadway - Lafayette Ave to Patchen Ave, BK Injury Summary, 2013-2017 (5 Years)

| | Total | Severe | Fatalities | KSI |
|------------------------|----------|----------|------------|-----|
| | Injuries | Injuries | | |
| Pedestrian | 8 | 2 | 1 | 3 |
| Bicyclist | 3 | 0 | 0 | 0 |
| Motor Vehicle Occupant | 20 | 2 | 0 | 2 |
| Total | 31 | 4 | 1 | 5 |


Fatalities, 01/01/2013-2/24/2020: 1

Source: Fatalities: NYCDOT

KSI: Persons Killed or Severely Injured



EXISTING CONDITIONS



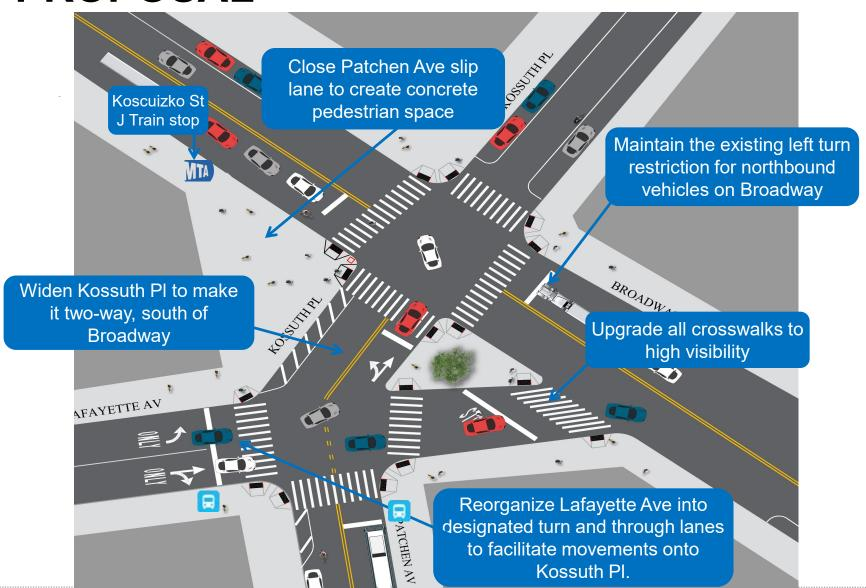
EXISTING CONDITIONS





Disjointed crossings and long crossing distances create conflicts between vehicles and pedestrians and encourage unpredictable movements

PROPOSAL



SUMMARY

- Shortens crossing distances and expands pedestrian space at a busy subway station
- Rerouting of southbound right off of Broadway onto Kossuth PI will encourage slower, safer turns off Broadway
- Improves visibility and clarity of roadway movements for drivers and pedestrians
- Closing of Patchen Ave slip lane discourages speeding and removes conflicts between vehicles and pedestrians





THANK YOU!

Questions?













NYC DOT NYC DOT nyc_dot

NYC DOT

APPENDIX



TURN BANS AND ALTERNATE ROUTES

