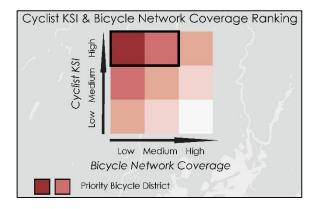




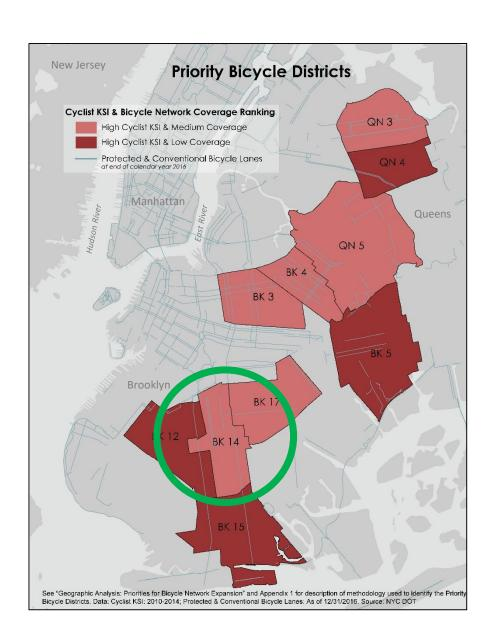


PRIORITY BICYCLE DISTRICTS

- Identified 10 Priority Bicycle Districts
- Priority Bicycle Districts have High Cyclist KSI &
 Low or Medium Bicycle Network Coverage



- 10 Priority Bicycle Districts:
 - 7 districts in Brooklyn & 3 districts in Queens
 - 14% of City's bicycle lane network
 - 23% of City's cyclist KSI
- NYC DOT will create/enhance 75 lane miles of bicycle facilities in these districts by 2022



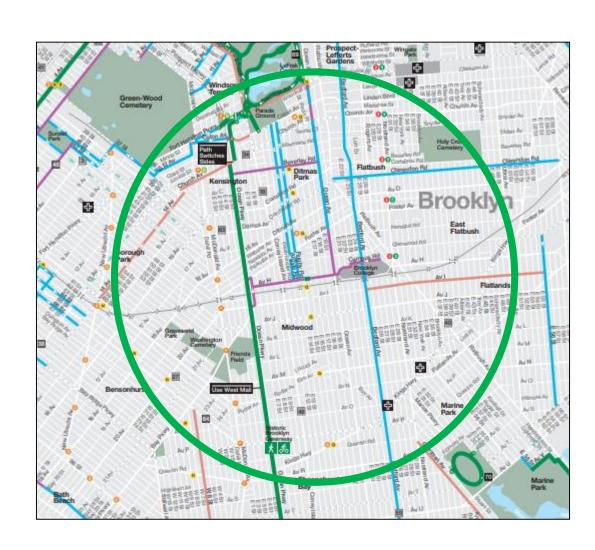
IMPROVING SAFETY

Streets with bike lanes are safer for people walking, biking, and driving.

On streets that include bike lanes, crashes that result in injuries or fatalities are reduced by 40%.

How can we:

- Make it safer for New Yorkers?
- Minimize parking loss?
- Not hinder vehicular traffic?



CD 14 COMMUNITY OUTREACH LOCATIONS & RESPONSES










Brooklyn CD 14:

- 1. Wed, September 19, 2018 Hillel Plaza
- 2. Sun, September 30, 2018 Cortelyou Greenmarket
- 3. Fri, November 16, 2018 Midwood Public Library

Summary of Community Responses:

- Request for bicycle infrastructure
- Safety concerns
- Fun and enjoyment of biking



Bike Counts



Counts



Cortelyou Rd (Argyle Rd to Rugby Rd) 496 weekend 374 weekday

2

Dorchester Rd

(E 16 St to E 17 St)

246 weekend

239 weekday

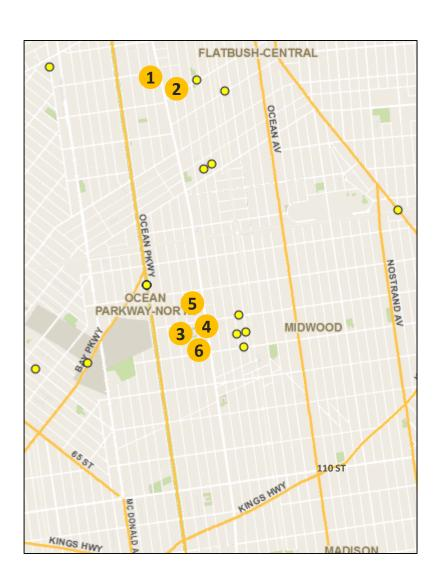
3

East 15 St

(Av K to Av L)

37 weekend

57 weekday



4

East 14 St (Av K to Av L) 81 weekend 92 weekday

5

Av L (E 14 St to E 15 St) **172** weekend

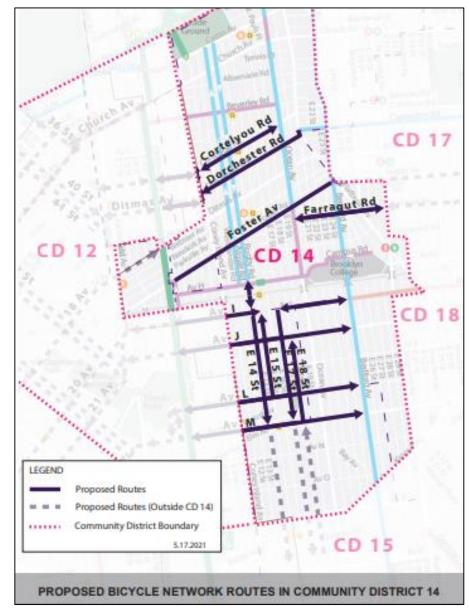
188 weekday

6

Av K (East 14 to E 15 St) **172** weekend **188** weekday

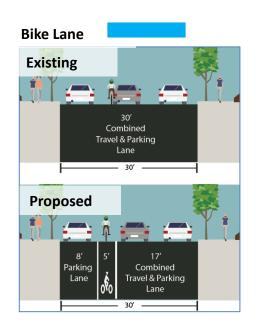
Proposed Bike Network Routes

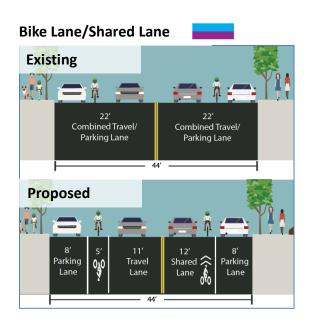
- Existing bike network primarily located north of Av H
- Routes primarily north-south; eastwest routes missing
- Majority of east-west route to connect to Ocean Parkway Greenway in CB 12
- Work with CB 12 on the connections

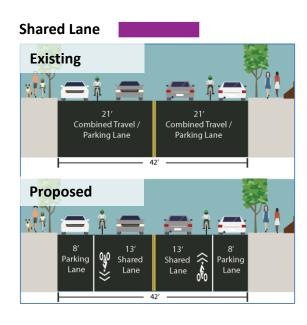


parkwa

PROPOSED BICYCLE FACILITY DESIGN







- Dorchester Rd
- E 14 St
- E 15 St
- E 17 St
- E 18 ST

- Cortelyou Rd
- Foster Av
- Farragut Rd
- Av I
- Av J
- Av L
- Av M

- Cortelyou Rd
- Rugby Rd/E 14 St
- Av I
- Av J
- Av M

PROJECT BENEFITS AND SUMMARY

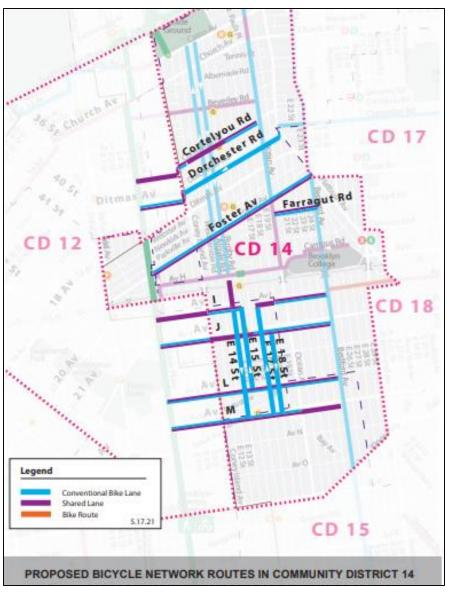
Cyclists

- Responds to community input
- Fulfill the goals established by the Safer Cycling Report
- Provide dedicated space
- Increase predictability of cyclists location
- Improves safety
- Connection to existing network improving access and circulation around the community
- Provide wayfinding

Vehicles

- Organize the roadway
- Improves safety
- Establishes standard width; discourage speeding
- No parking loss or travel lane removal

Map of Bicycle Facility Types



Questions?

THANK YOU!











NYCDOT