# 111th Street

Transportation Improvements



NEW YORK CITY

#### Background





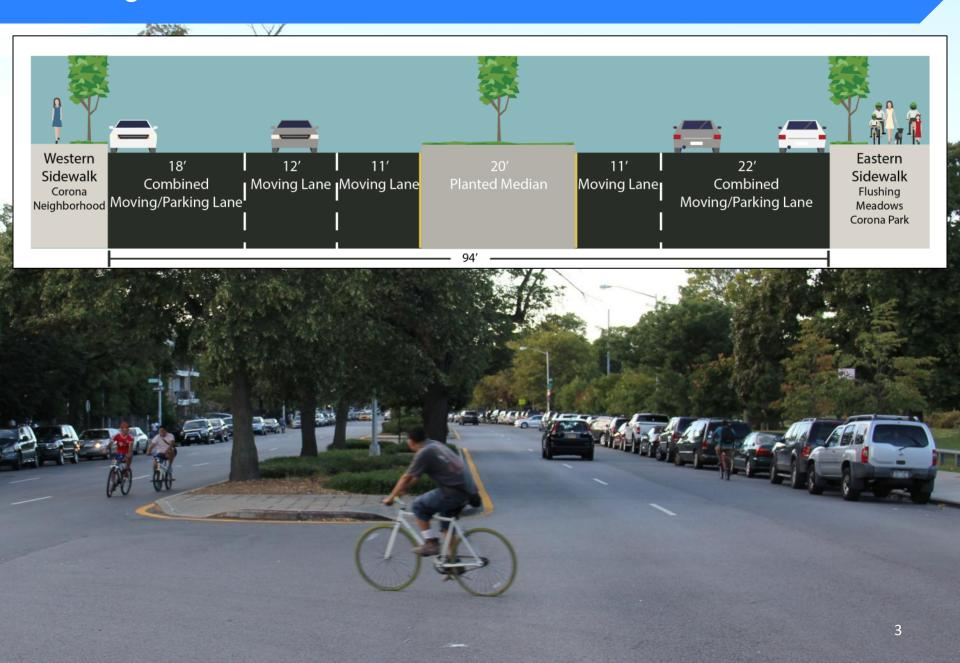
#### Vision Zero Priority Corridor (2009-2013 data):

- Averaged 6 traffic-related serious injuries per mile ranking in the worst third of Queens corridors
- 17 pedestrian crashes, 22 bicycle crashes, 93 motor vehicle crashes between 43.
   Ave and Corona Ave

#### CM Ferreras Corona & Jackson Heights Workshops

- Widespread interest in redesigning 111 St to better serve people walking and biking
- 9/12/2014 correspondence to DOT from Council Member Ferreras requesting various improvements including enhancements to 111 St adjacent to Flushing Meadows-Corona Park

## Existing Conditions: 111 St, 46 Av to Corona Av

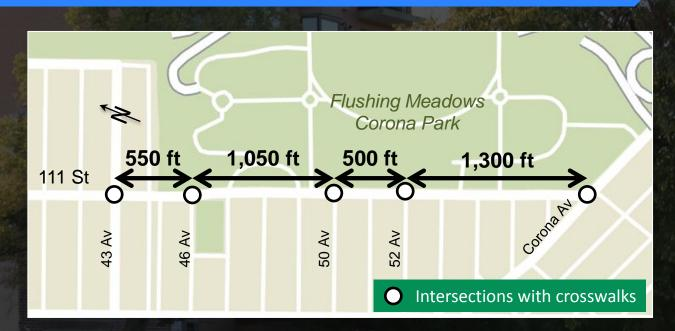


## Existing Conditions: 111 St Driving Environment



#### Existing Conditions: 111 St Pedestrian Environment

- Park is a major destination
- Long distances between crossings
- Long crossing distance (94')





# Existing Conditions: 111 St Bicycling Environment Park is a major destination High bicycle volume: 884 cyclists, 84% riding on the sidewalk No bicycle route facilities \* Weekday Sept. 2013, 47 Av - 48 Av, 7am-7pm

#### 111 St, 46 Av to Corona Av Summary

#### Major Issues:

- Roadway design is dangerously inconsistent with land use
- Street acts as a barrier to the park rather than a gateway

#### **Project Goals:**

- Improve safety for all roadway users
- Improve access to Flushing Meadows
   Corona Park



## Rapid Response Toolkit

- Pavement markings
- Signal modifications
- New signage
- Painted and/or textured surfaces
- Flexible delineators



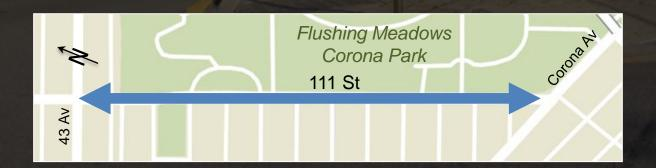




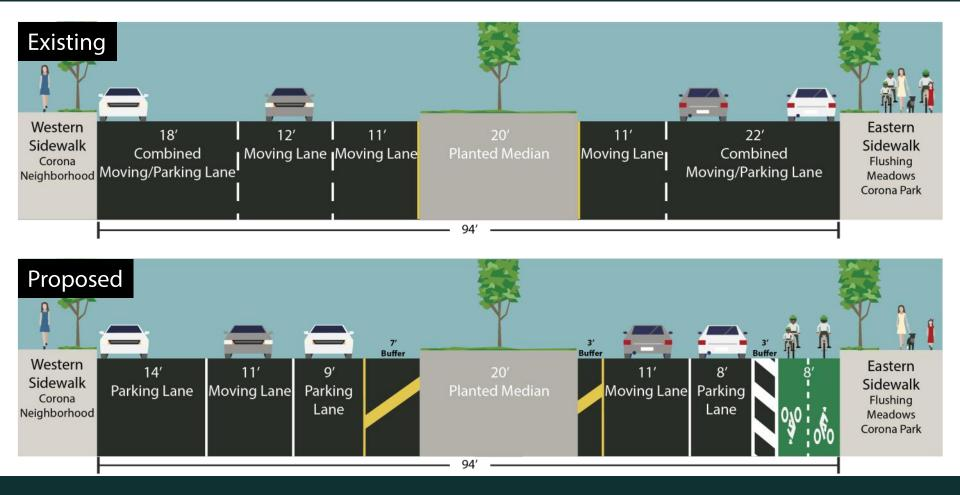


#### **Future Capital Improvements**

- Proposed 2015 project would be done in-house using temporary materials
- CM Ferreras has allocated \$2.7 million in capital funds for safety improvements along 111 St including the rebuilding of the existing medians
- Capital upgrades to be implemented in the future
  - Scoping to begin late 2015/early 2016

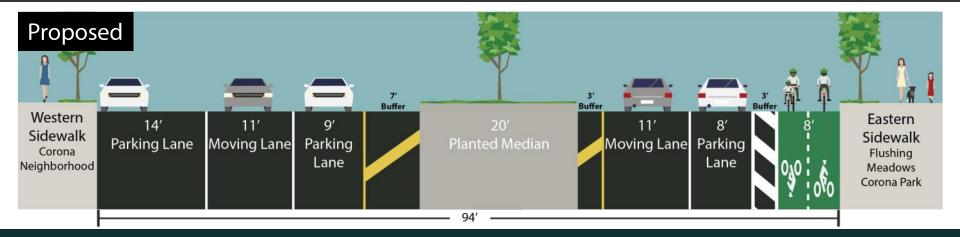


#### 111 St Proposed Enhancement: Improved Lane Configuration



#### 111 St Proposed Enhancement: Improved Lane Configuration

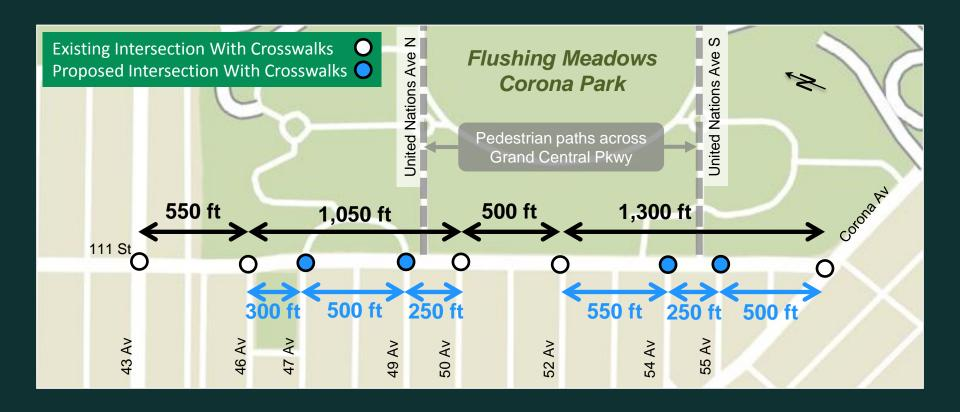
- Exist morthbound travel lane and 1 southbound travel lane
- Parking protected 2-way bicycle path along Flushing Meadows Corona Park
- Maintain all existing parking
- Additional vehicle parking on the west side of the median



## Example of Parking-Protected 2-way Bicycle Path

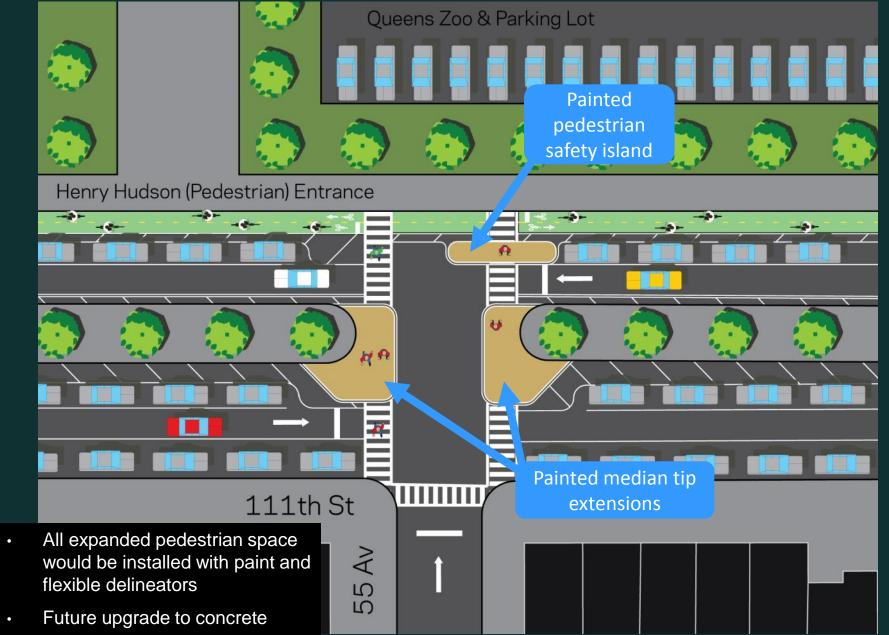


#### 111 St Proposed Enhancement: New Pedestrian Crossings



- Install crosswalks at 4 unsignalized intersections: 47 Av, 49 Av, 54 Av & 55 Av
- Reduces maximum distance between pedestrian crossings to 550 feet or 2 blocks
- Improves access to pedestrian paths that cross the Grand Central Pkwy

#### 111 St Proposed Enhancement: Expanded Pedestrian Space



## Examples of Expanded Pedestrian Space



Painted median tip extensions

Adam Clayton Powell Jr. Blvd, Manhattan



Painted pedestrian island in floating parking lane Prospect Park West, Brooklyn

#### 111 St Proposed Enhancement: Expanded Pedestrian Space

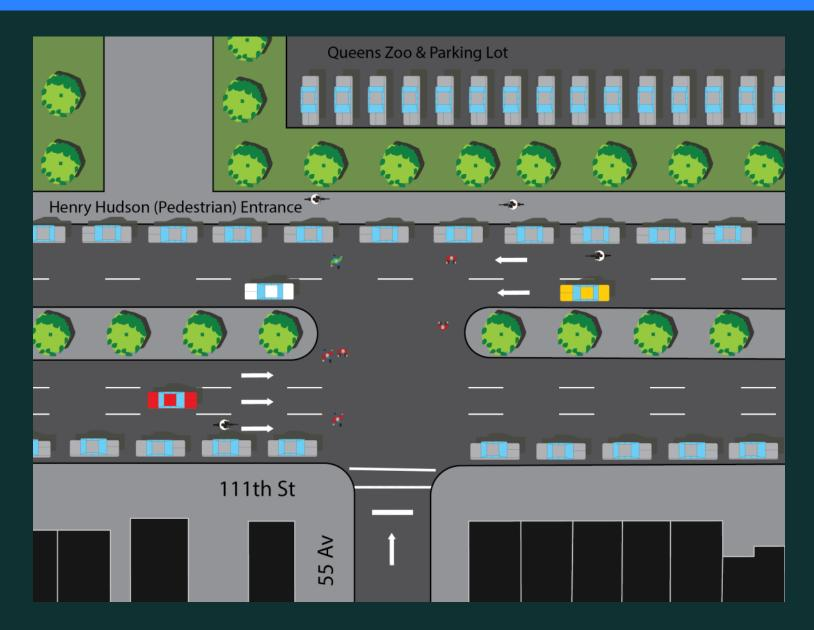


- Install 2 median tip extensions per intersection at 47 Av, 49 Av, 50 Av, 52 Av, 54 Av, 55 Av and Corona Av
- Install 1 painted pedestrian safety island per intersection at 47 Av, 49 Av, 50 Av, 54 Av and 55 Av.

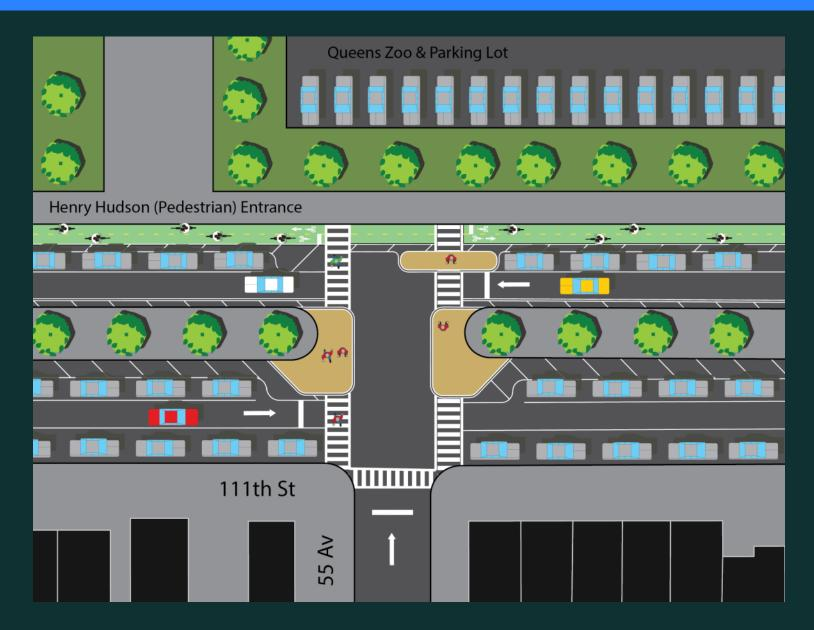
## Rendering of Proposed Conditions on 111 St



## Existing Conditions: 111 St, 46 Av to Corona Av



## Proposed Conditions: 111 St, 46 Av to Corona Av



#### Community Concerns About Traffic Congestion

At the March 2015 Queens Community Board 4 Transportation Committee meeting, board members raised concerns about traffic congestion on 111 St during special events

For the following 2 months, DOT monitored traffic during special events and reached out to several stakeholders

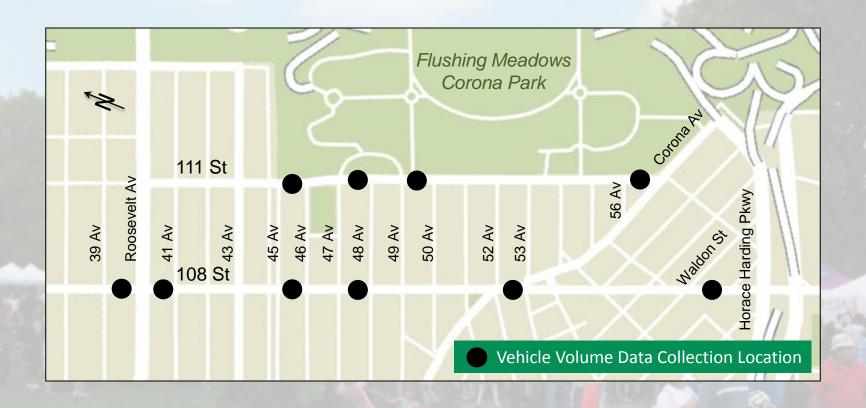
#### Stakeholders meetings:

- March 24<sup>th</sup>: FDNY Captain Ressner
- April 8<sup>th</sup>: NY Hall of Science
- April 13<sup>th</sup>: NYPD 110<sup>th</sup> Precinct Highway Safety Officer Chafee
- May 13<sup>th</sup>: NYPD Chief of Transportation's Office

#### Observations of traffic conditions:

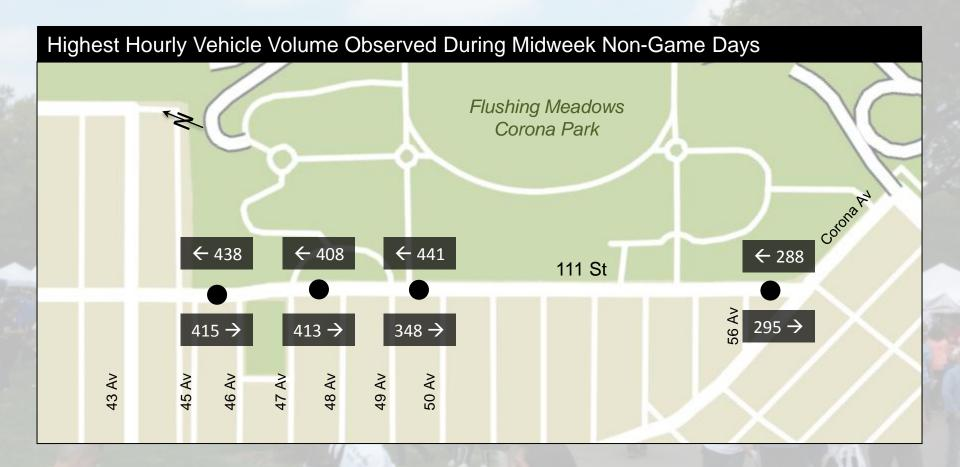
- April 13<sup>th</sup>: Mets opening home game & weekday evening peak period (Monday)
- April 17<sup>th</sup>: Mets game & weekday evening peak period (Friday)
- May 2<sup>nd</sup>: Mets game & Queens Night Market (Saturday)
- May 7<sup>th</sup>: Non-game day peak hours and start of school at PS28 (Thursday)
- May 10<sup>th</sup>: Cinco de Mayo celebration (Sunday)

#### **Data Collection Locations**



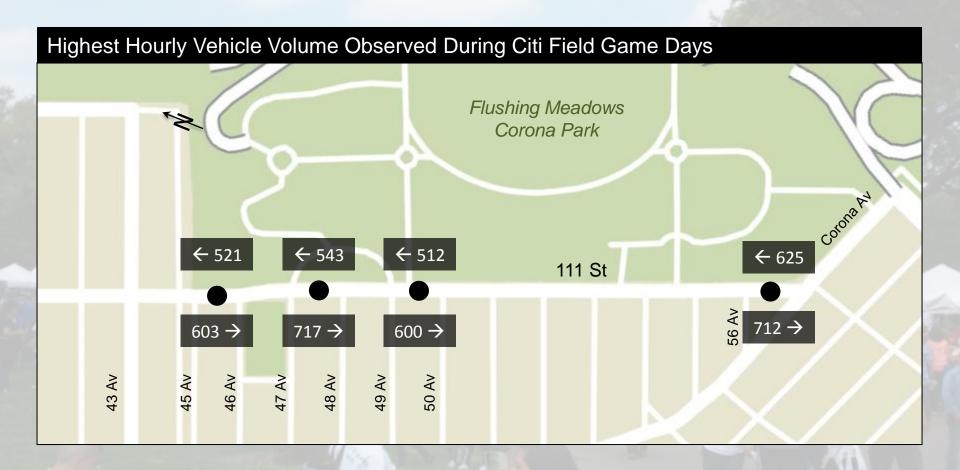
- Data collected at 10 locations along 111 St and 108 St
- Date range: April 22<sup>nd</sup> through May 6<sup>th</sup>, 2015
  - Includes 8 Mets games, Queens Night Markets

## Non-Game Day Midweek Vehicle Volume



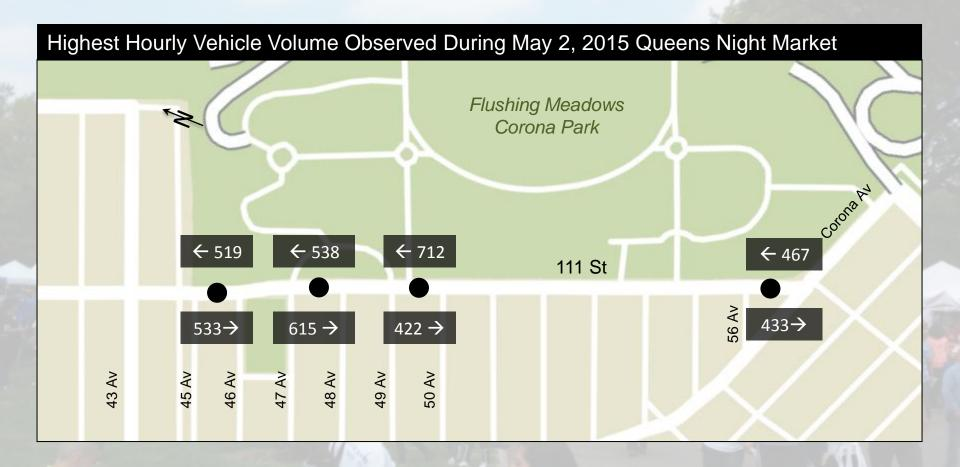
Dates: April 28-29, 2015

#### Game Day Vehicle Volume



Dates: April 22-23, April 30, May 1, May 3, May 6, 2015

#### **Queens Night Market**



Date: May 2, 2015

#### **Results of Traffic Monitoring**

- During special events there is occasionally northbound congestion on 111 St approaching 43 Av and on 111 St approaching Roosevelt Ave
- All observed congestion occurred within the segment of 111 St that features a 2lane operation
- Traffic congestion is not expected to increase as a result of the proposed travel lane reduction on 111 St south of 46 Av

#### Planned mitigation measures:

- Adjust the signal timing at 111 St & 43 Av to give more green time to 111 St
- Update signage on highways and parkways to direct Citifield-bound traffic directly to the stadium parking lot and not through the neighborhood
- NYPD agreed to work with DOT to deploy traffic enforcement agents on and around
   111 St when needed

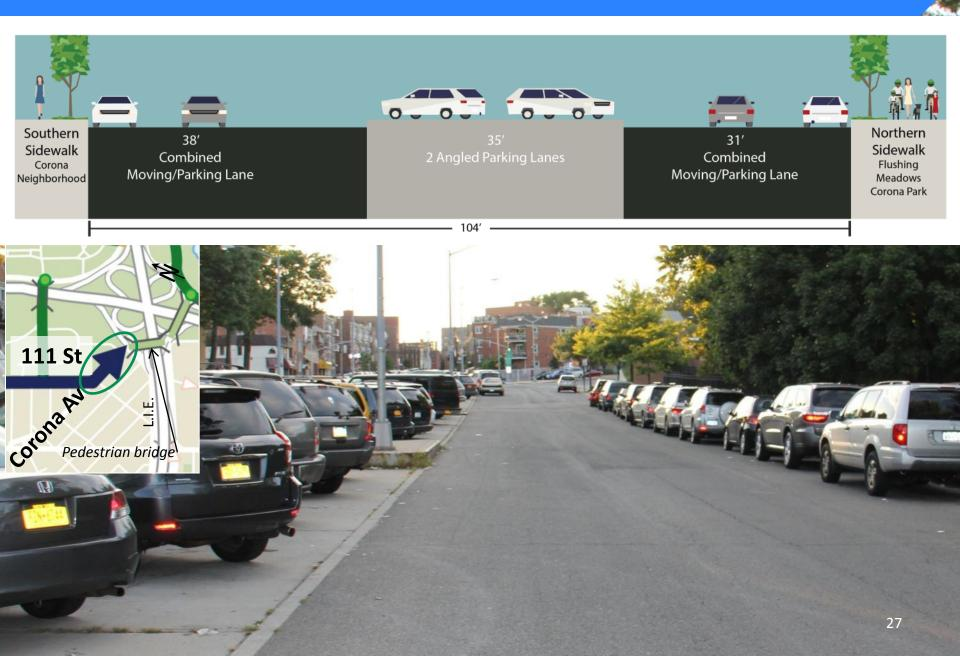
#### **Proposed Bicycle Network Connections**

#### Connect to the existing bicycle network at:

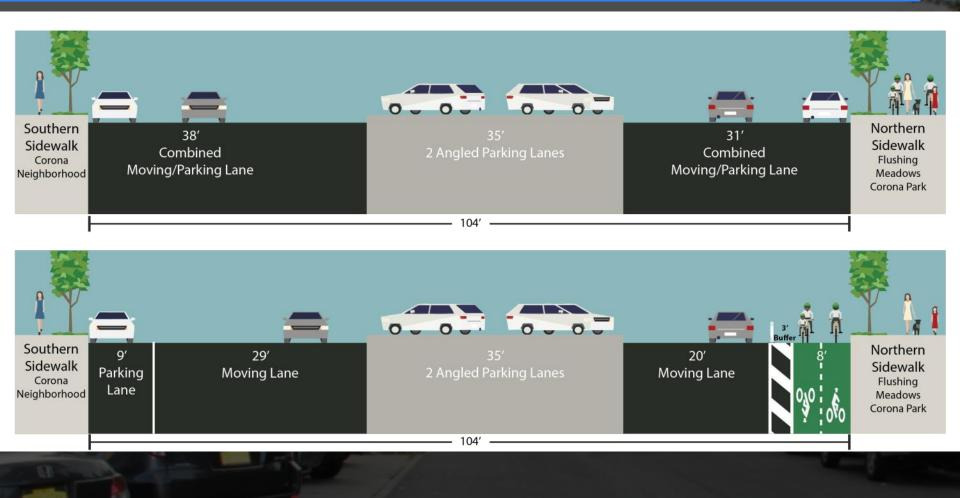
- LIE pedestrian bridge via Corona Av
- 34 Av bicycle lanes and Flushing Bay Promenade via 43 Av, 108 St



## Existing Conditions: Corona Av, 111 St to LIE Service Road



#### Proposed Conditions: Corona Av, 111 St to LIE Service Road



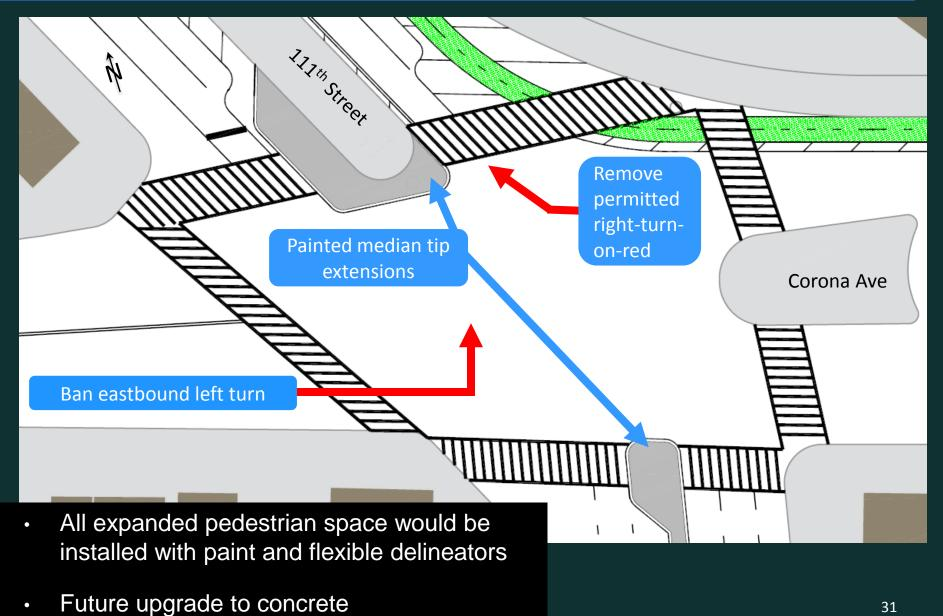
# Example of Protected 2-way Bicycle Path



## Existing Conditions: 111 St/Corona Ave/Sautell Ave



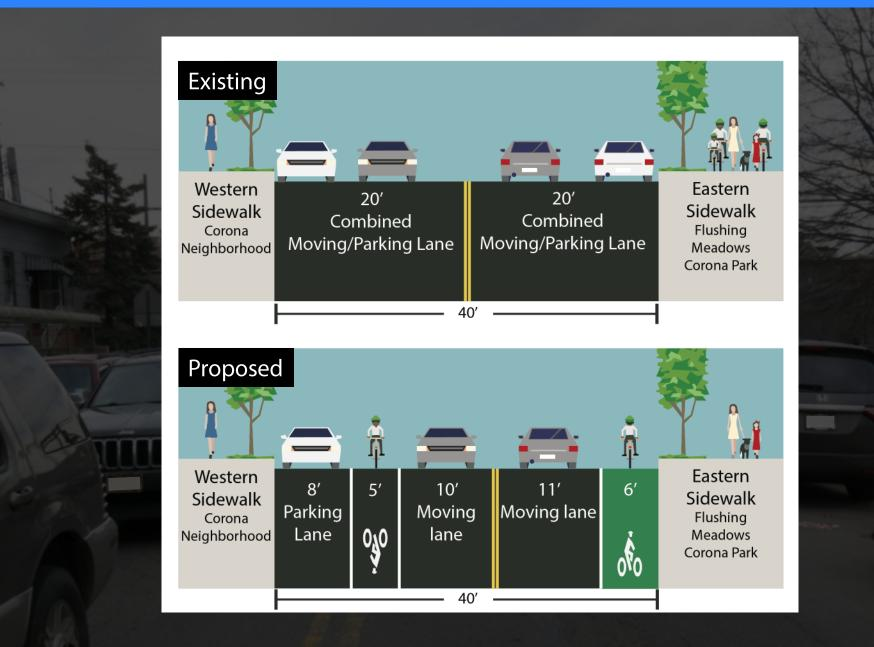
#### Proposed Conditions: 111 St/Corona Ave/Sautell Ave



#### Existing Conditions: 111 St, 46 Av to 44 Av



#### Proposed Conditions: 111 St, 46 Av to 44 Av

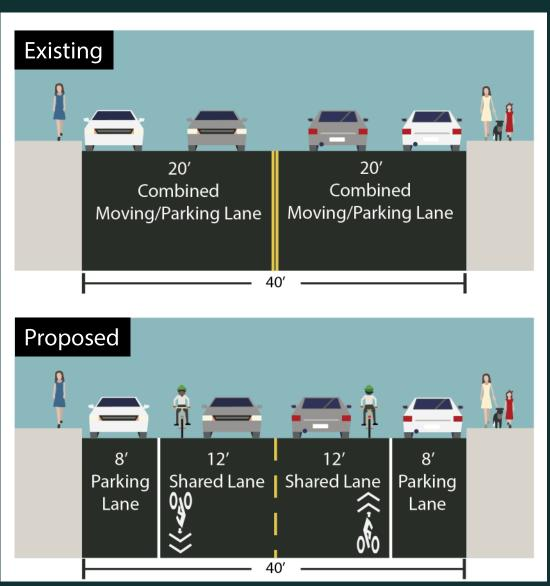


#### Proposed Bicycle Network Connections: 111 St, 43 Av

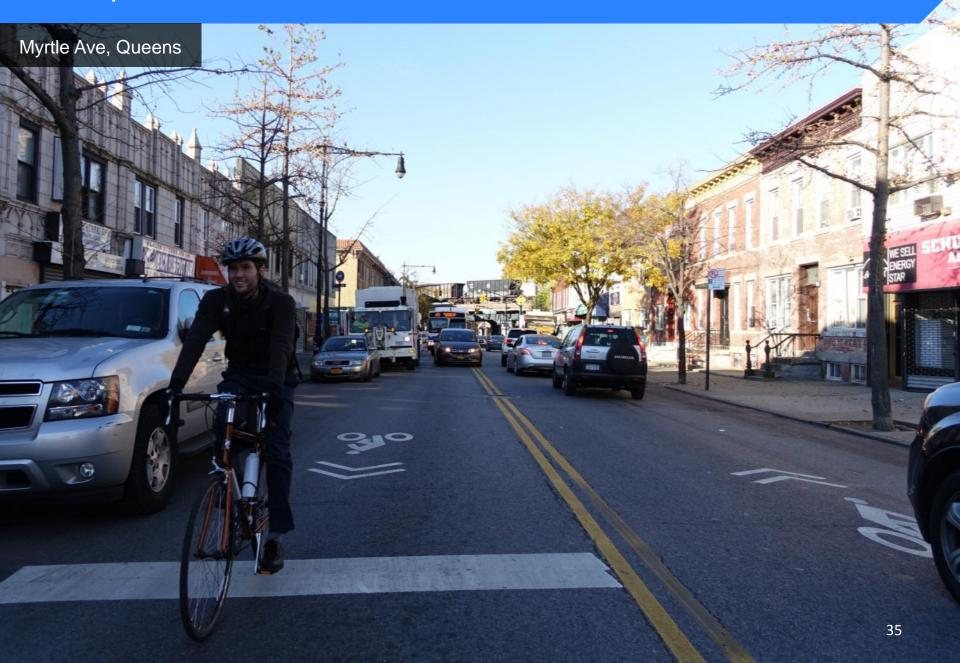
#### Proposed design for:

- 111 St, 44 Av to 43 Av
- 43 Av, 111 St to 108 St





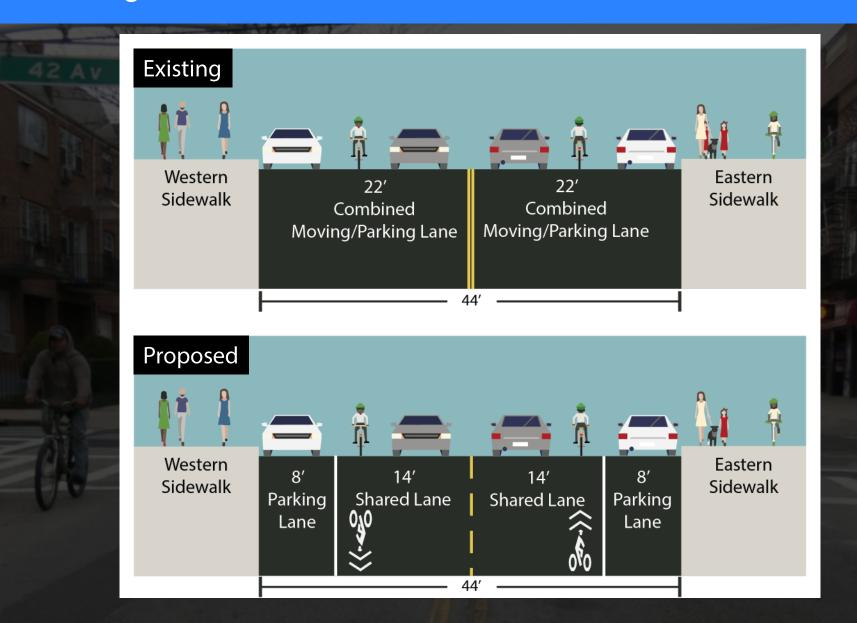
## Example of Shared Lanes



# Existing Conditions: 108 St, 43 Av to Roosevelt Av



#### Existing Conditions: 108 St, 43 Av to Roosevelt Av

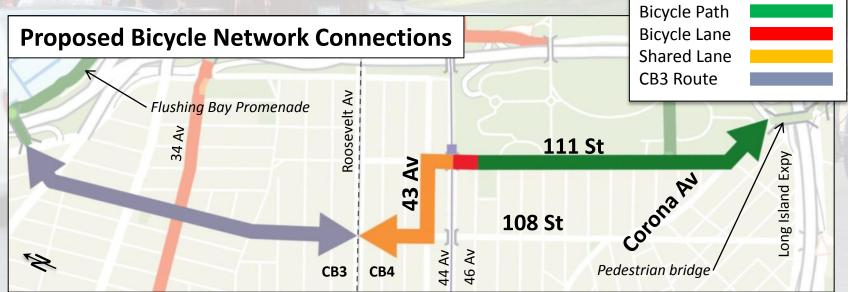


#### **Summary of Proposed Enhancements**

#### 111 St, 46 Av to Corona Av

- Maintain 1 northbound travel lane and 1 southbound travel lane
- Maintain all existing parking
- Install a parking protected 2-way bicycle path along Flushing Meadows Corona Park
- Add additional vehicle parking on the west side of the median
- Install crosswalks at 4 unsignalized intersections: 47 Av, 49 Av, 54 Av & 55 Av
- Install painted median tip extensions and pedestrian safety islands

#### Parking net gain of 10 spaces



# Questions?



#### **Outreach Meetings**

- March 27, 2015: Council Member Ferreras, local advocacy groups, Community Board 4 district manager
- April 8, 2015: New York Hall of Science
- April 13, 2015: NYPD 110<sup>th</sup> Precinct field meeting
- April 13, 2015: State Senator Peralta
- April 14, 2015: Assembly Member Moya
- April 16, 2015: Congressman Crowley
- May 13, 2015: NYPD Office of the Chief of Transportation
- May 27, 2015: Borough President Katz (2015 bike project briefing)
- May 29, 2015: Congressman Crowley and Assembly Member Moya on-site

#### **Community Board Meetings**

- March 31, 2015: Community Board 4 Transportation Committee
- May 11, 2015: Community Board 3 Transportation Committee
- May 21, 2015: Community Board 3
  - Approved bicycle lanes and shared lane markings on 108 St/31 Dr from Flushing Bay Promenade to Roosevelt Ave
- June 1, 2015: Community Board 4 Transportation Committee
- June 9, 2015: Community Board 4