Clinton St & South Street

Manhattan Waterfront Greenway Enhancement

New York City Department of Transportation Presented to CB3 Transportation & Public Safety Committee, April 22, 2015

9L44



litore"

YIELD

Project Issues

Pedestrian Safety on Clinton St

- School safety
- Ped & bicycle connection to Williamsburg Bridge

Neighborhood Greenway Access

- Substandard Greenway condition
- Local gateway to borough-wide network

East River

South Street

Manhattan Bridge

Icey Street

FDR Drive



Williamsburg Bridge

East River Park

Pedestrian Safety on Clinton St Clinton St – existing issues

- High concentration of schools, children & families using crosswalks
- Drivers use as access from South St to Williamsburg Bridge, wide travel lane encourages speeding
- Clinton St connects to direct pedestrian & bicycle Williamsburg Bridge access





Pedestrian Safety on Clinton St

Clinton St – proposed improvements

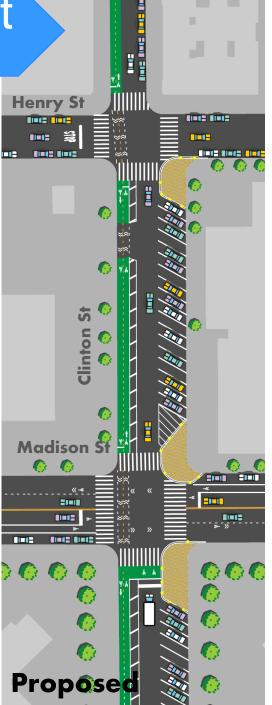
Add 2 way separated bike lanes

- Narrows vehicle lane, calms traffic
- Establishes bike to bridge connection

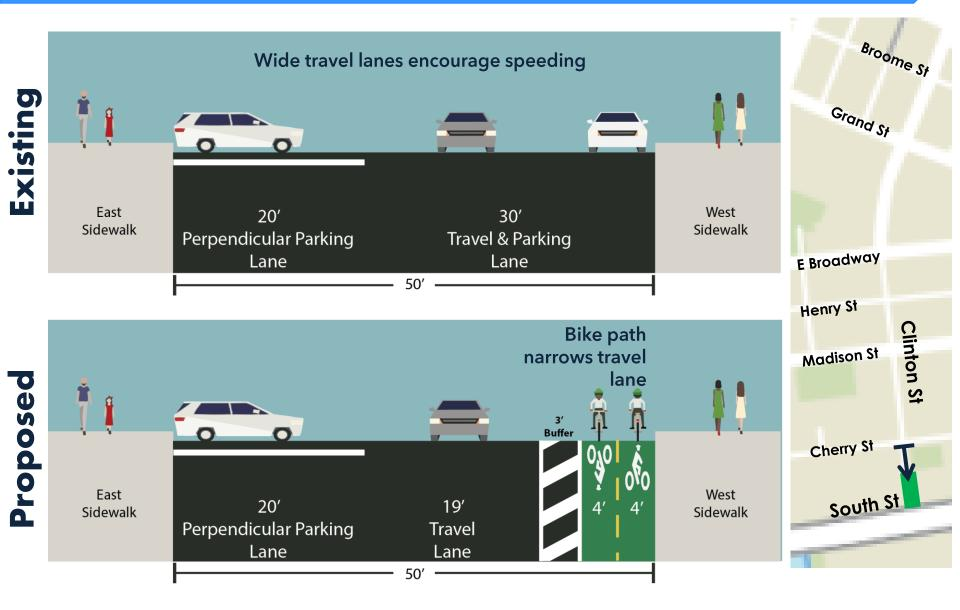
Convert parking from parallel to angled

- Adds pedestrian space
- Straightens and shortens crosswalks
- Retains largest number
 of spaces

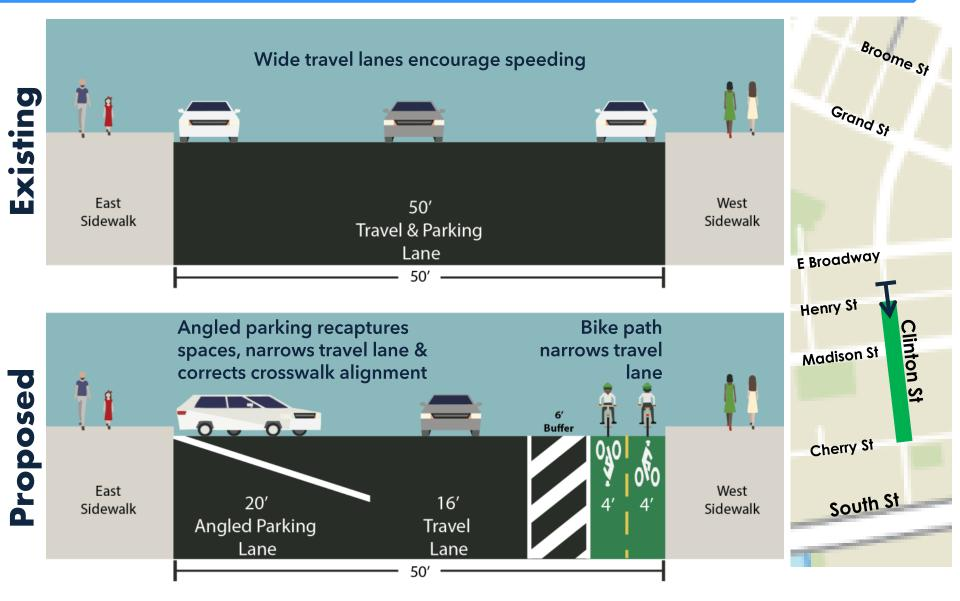




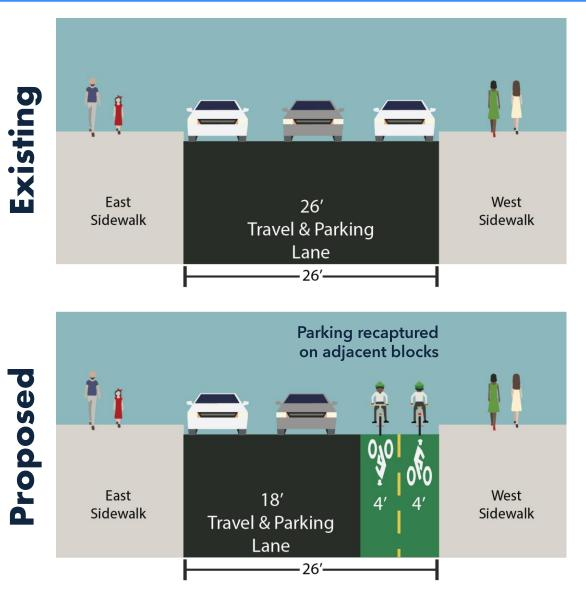
Pedestrian Safety on Clinton St Clinton St, South St to Cherry St - proposed



Pedestrian Safety on Clinton St Clinton St, Cherry St to Henry St - proposed

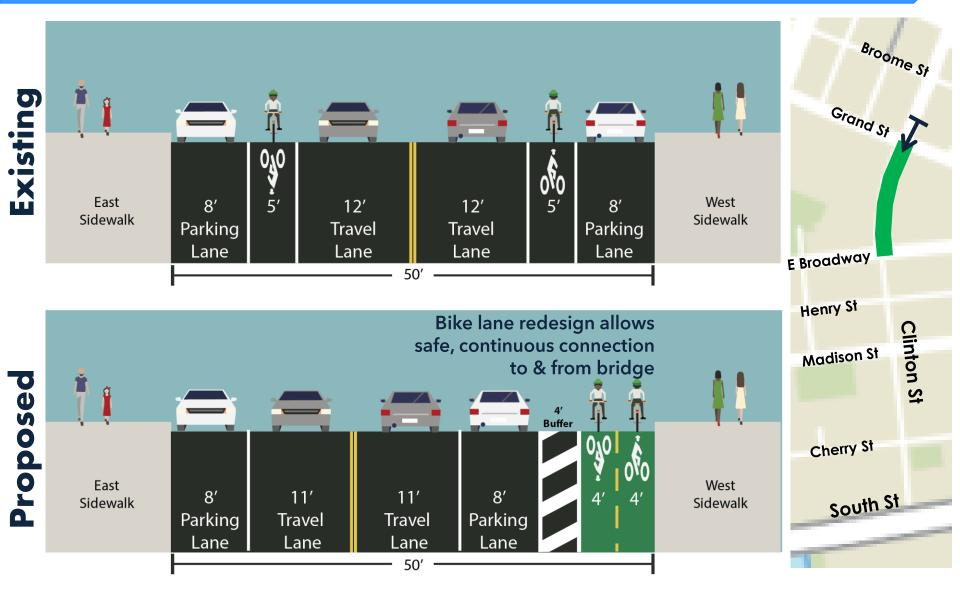


Pedestrian Safety on Clinton St Clinton St, Cherry St to Henry St - proposed





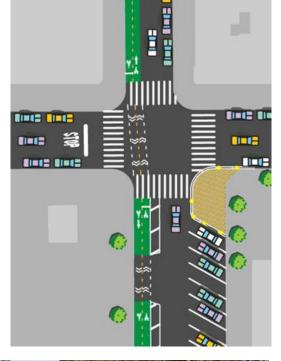
Pedestrian Safety on Clinton St Clinton St, E Broadway to Grand St - proposed



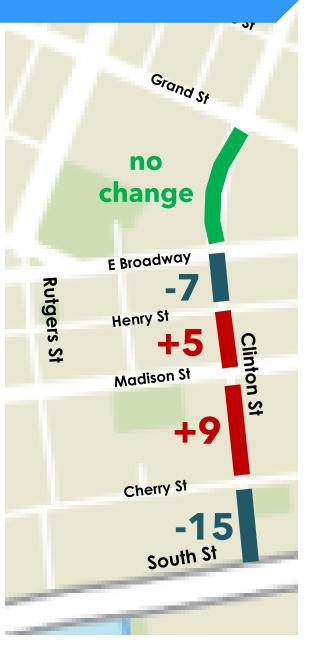
Pedestrian Safety on Clinton St

Clinton St – proposed parking adjustments

 Angle parking narrows roadway, adds parking on some blocks







Neighborhood Greenway Access South St- existing



Neighborhood Greenway Access South St- existing

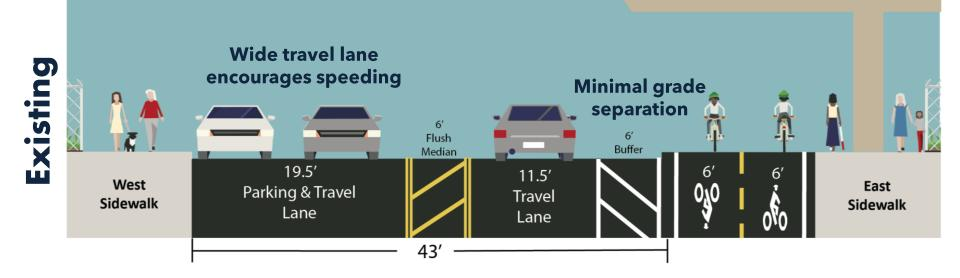
Proposed

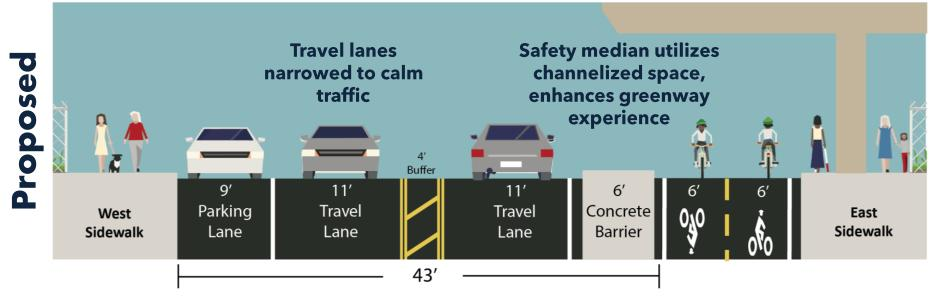
6" raised safety median separates path from vehicle traffic

Current path bordered by substandard curb & channelized space

Existing

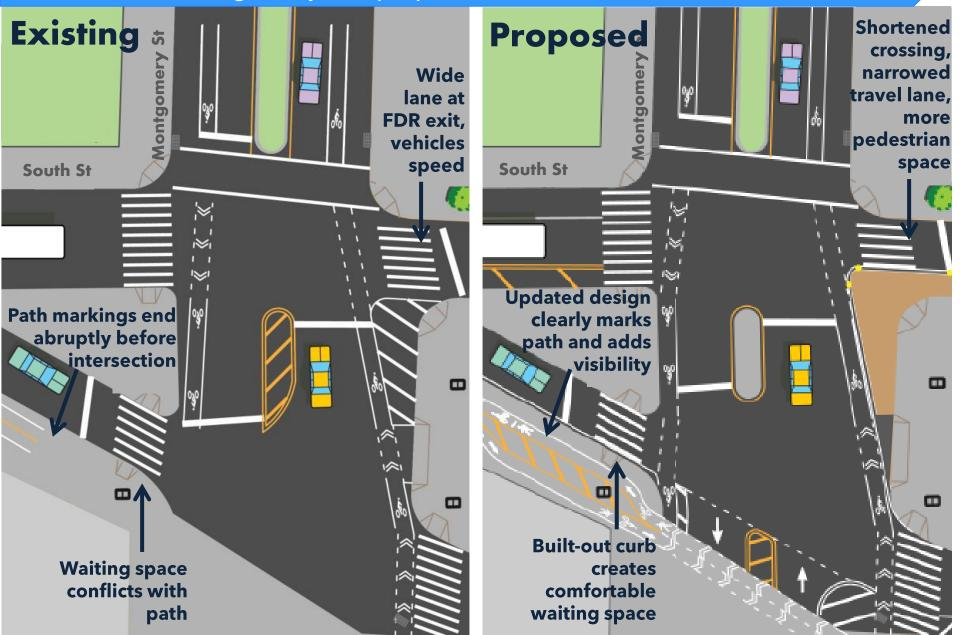
Neighborhood Greenway Access South St, Rutgers Slip to Montgomery St - proposed





Neighborhood Greenway Access

South St at Montgomery St - proposed



Neighborhood Greenway Access South St- proposed

Median provides location for potential public art installation

Partnership with Paths to Pier 42 Coalition outreach starts soon





Summary

Design for pedestrian safety on Clinton St

- Improve alignment at school crossings
- Add ped space
- Create bike to bridge connection

Enhance Greenway on South St Upgrade neighborhood waterfront access

Delancey St Williamsburg Bridge Broome St Grand St Pitt St E Broadway Henry St Montgomery St **Rutgers St** Madison St **Clinton St** Cherry St Manhattan Waterfront Greenway South St

www.nyc.gov/dot

Thank You