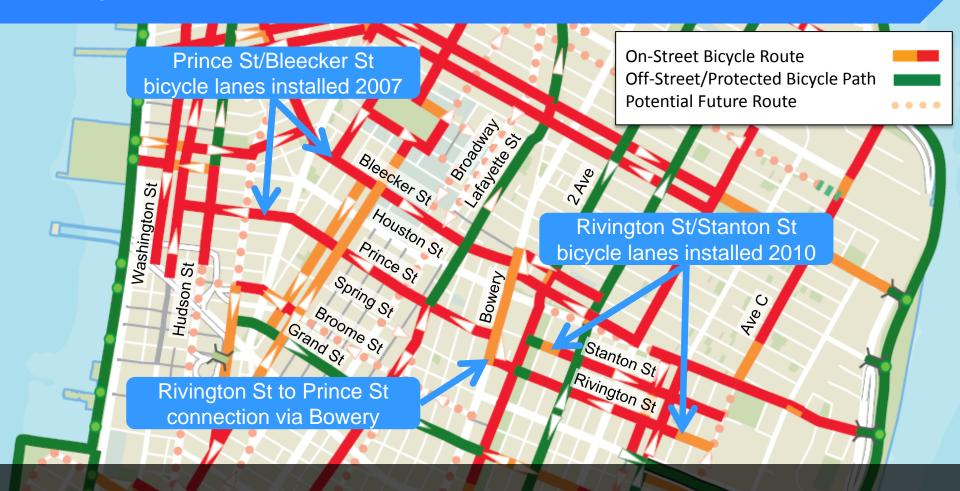
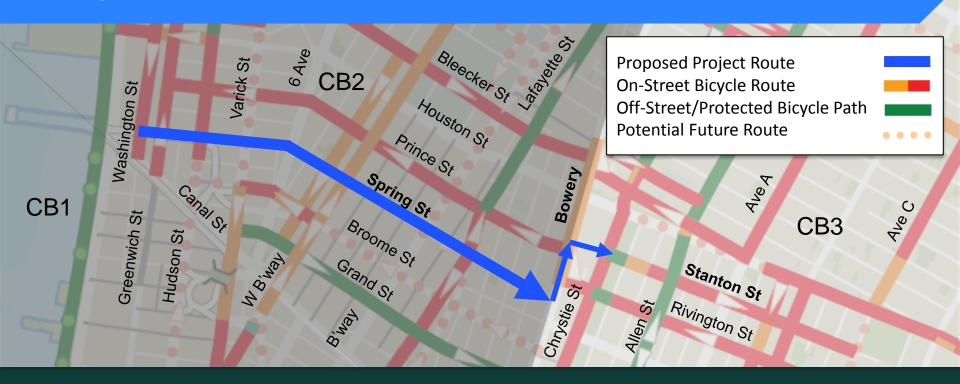


Background



- October 2013 Community Board 2 request for bicycle lane on Spring St between Washington St and Hudson St
- Spring St could provide an eastbound cycling connection through SoHo

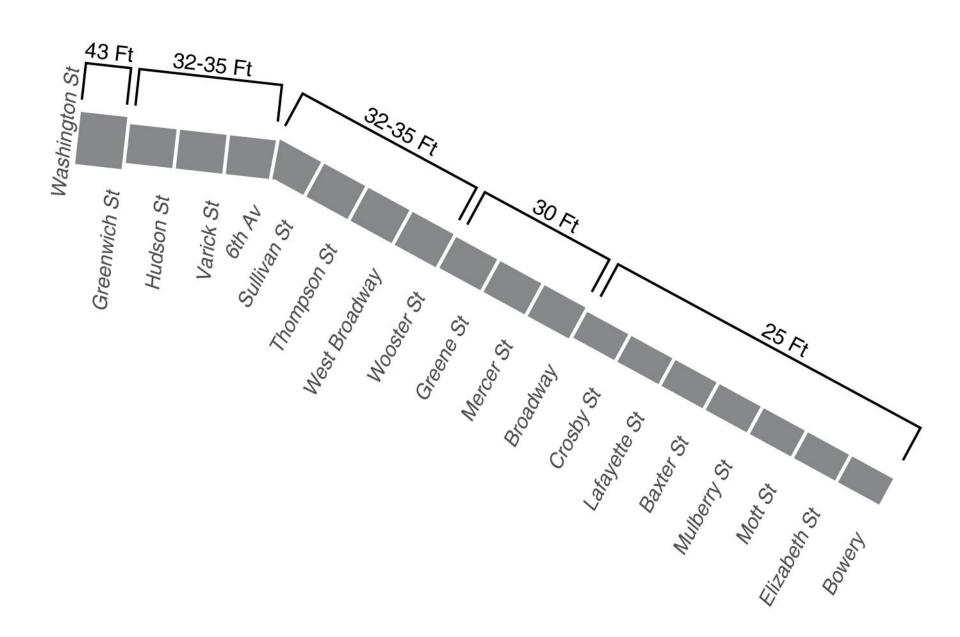
Background



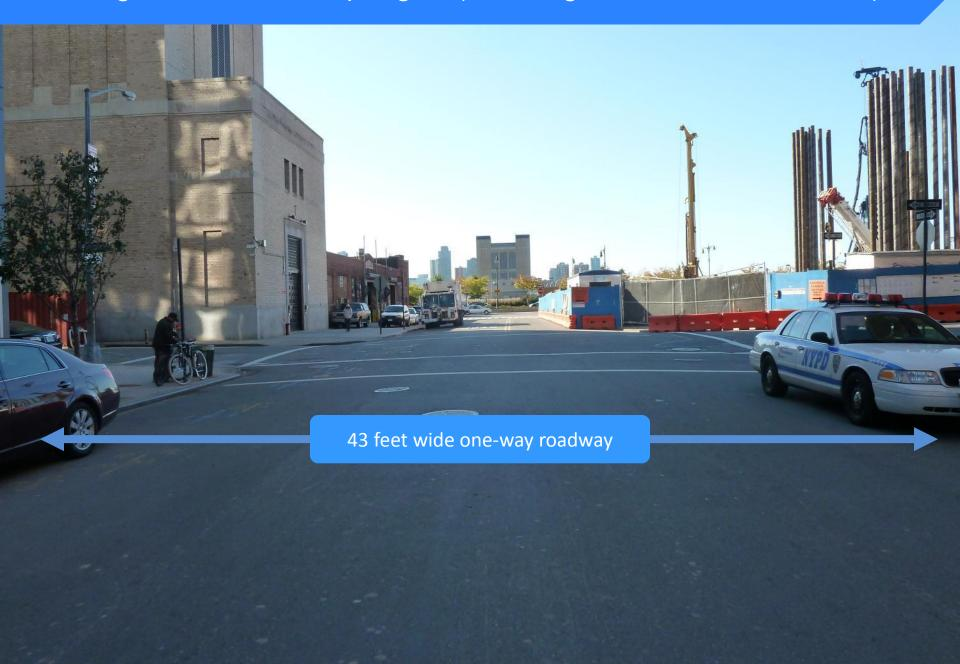
- 6 Citibike stations (190 docks) within 500 feet of Spring St
- High bicycle volume on Spring St:

block	weekday	weekend	month	time range
Washington St to Greenwich St	243	285	November 2013	7am-7pm
Sullivan St to Thompson St	465	432	November 2013	7am-7pm
Crosby St to Broadway	1,141	729	September 2014	1pm-11pm

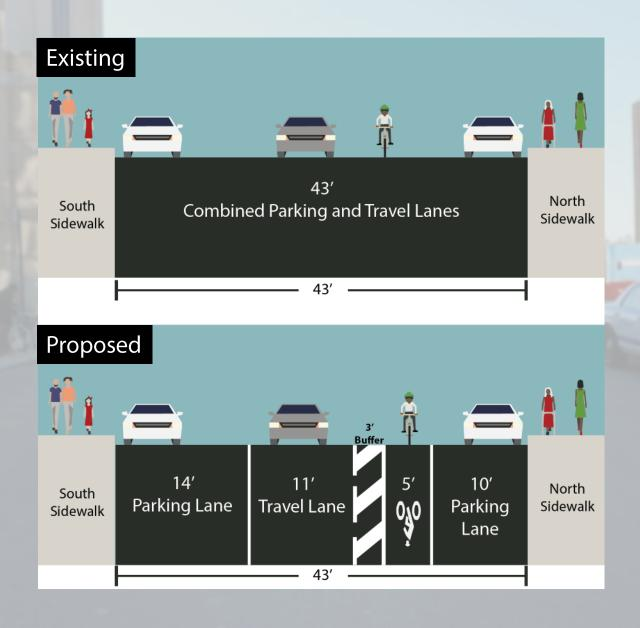
Existing Conditions on Spring St



Existing Conditions on Spring St (Washington St to Greenwich St)



Proposed Conditions on Spring St (Washington St to Greenwich St)

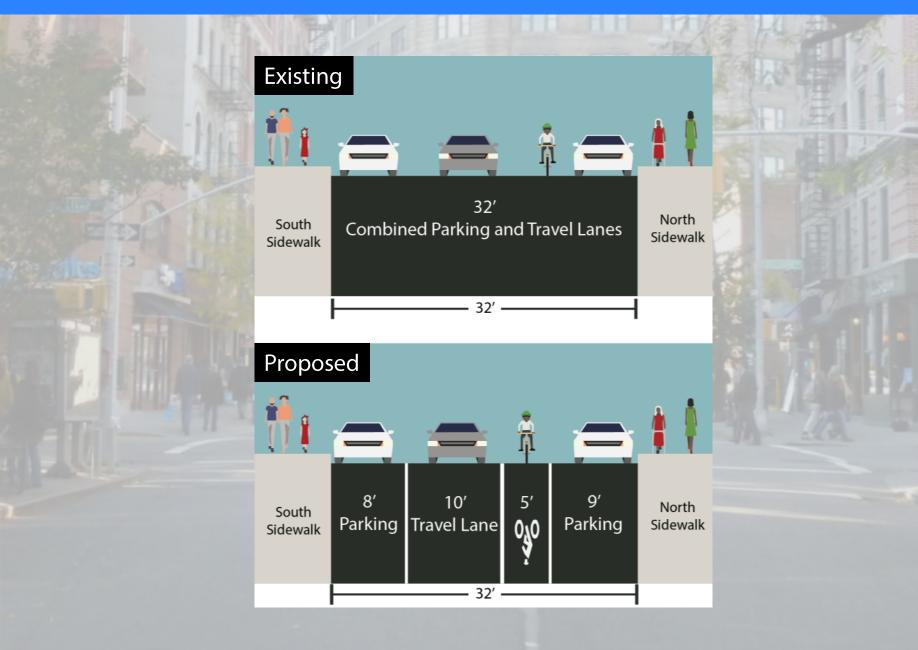


Example of Buffered Bicycle Lane



Existing Conditions on Spring St (Greenwich St to Wooster St) 32 to 35 feet wide one-way roadway

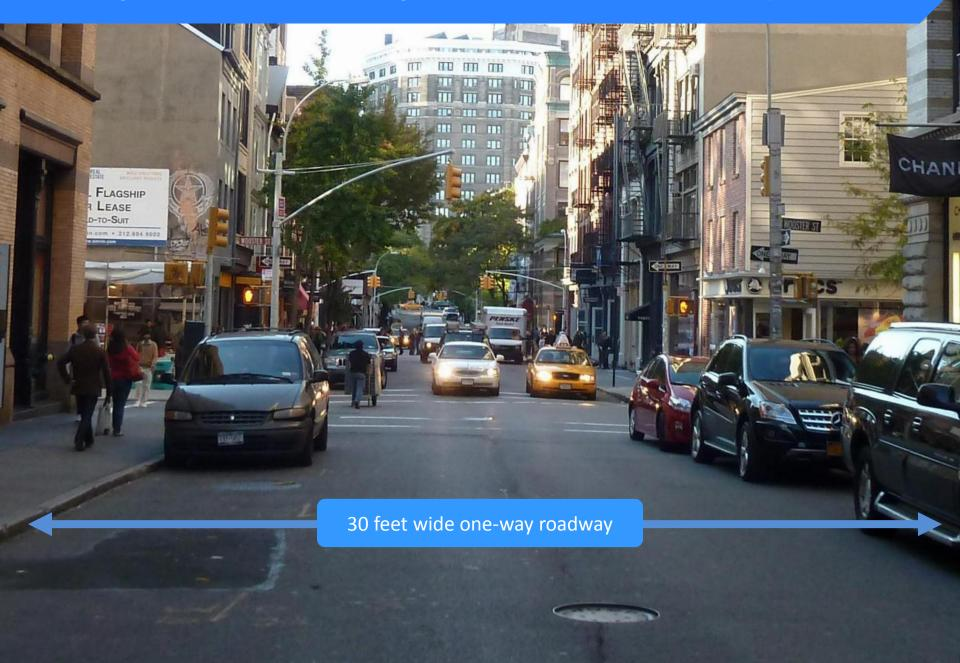
Proposed Conditions on Spring St (Greenwich St to Wooster St)



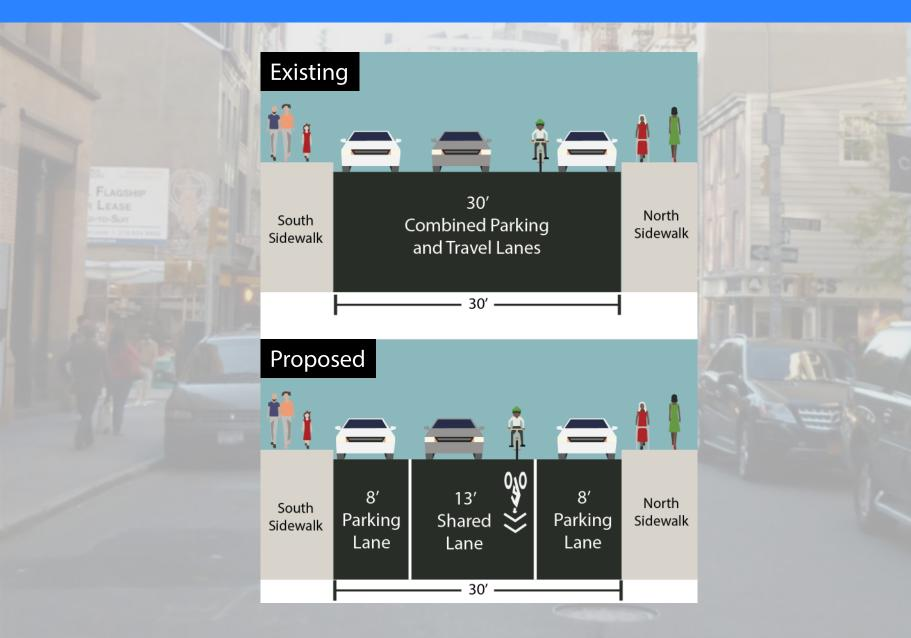
Example of Bicycle Lane



Existing Conditions on Spring St (Wooster St to Broadway)




Proposed Conditions on Spring St (Wooster St to Broadway)



Example of Shared Lane



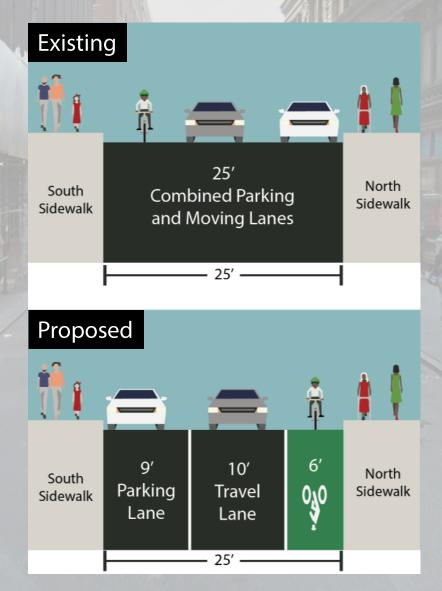
Existing Conditions on Spring St (Broadway to Lafayette St)



- Parking and truck loading on north side
- "No Standing Anytime" regulation on south side

Proposed Conditions on Spring St (Broadway to Lafayette St)

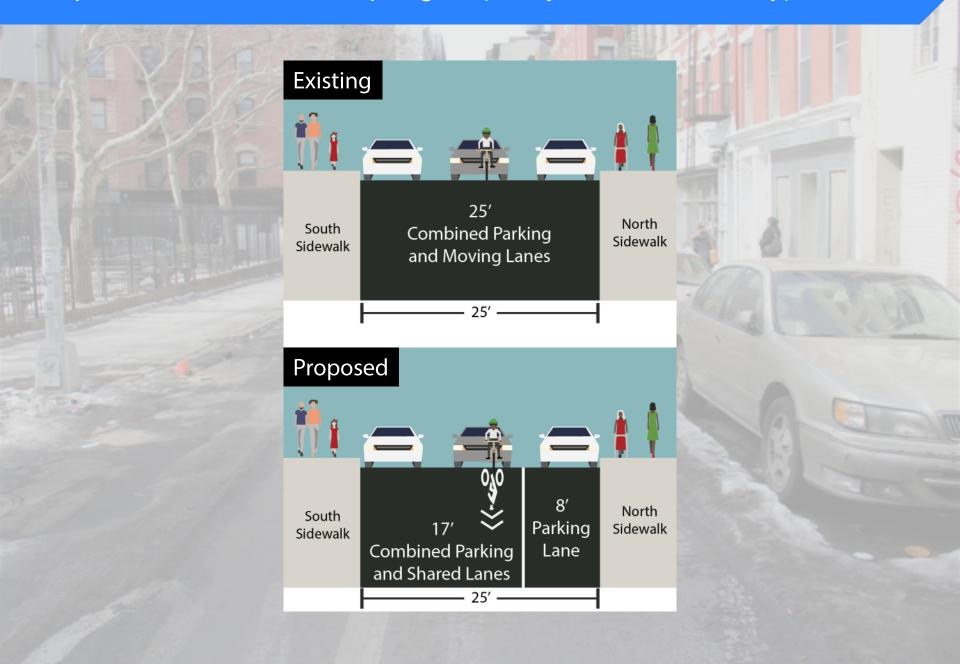
Move loading/parking from north side to south side



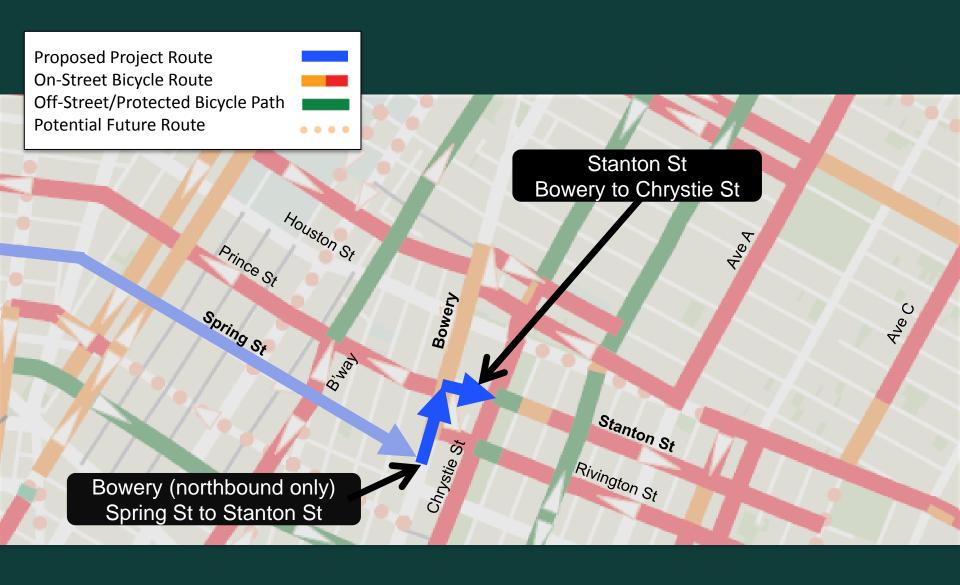
Example of Curbside Green Bicycle Lane 487-YNG Stanton St, Manhattan

Existing Conditions on Spring St (Lafayette St to Bowery) 25 feet wide one-way roadway

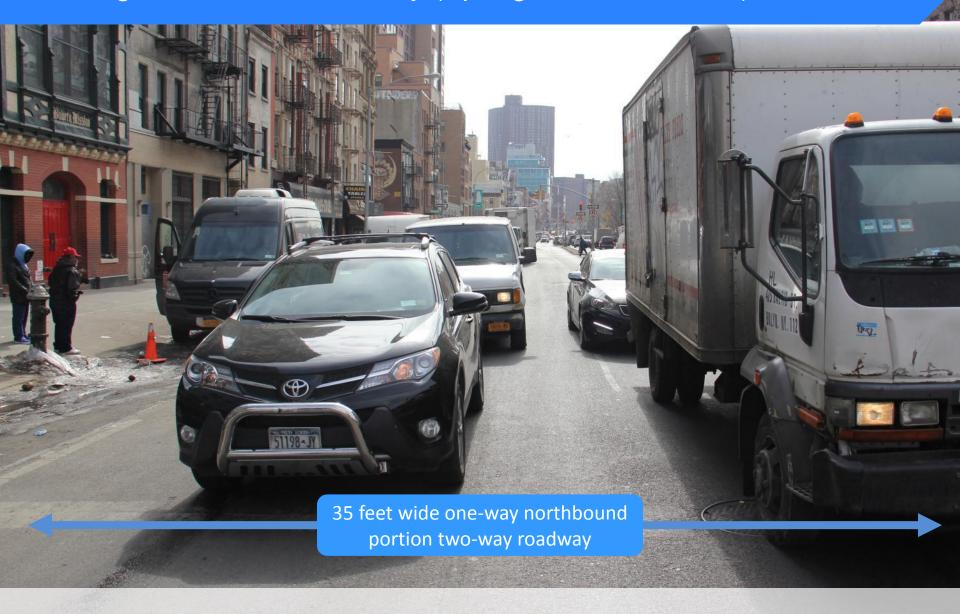
Proposed Conditions on Spring St (Lafayette St to Bowery)



Bicycle Route Connection to Stanton St

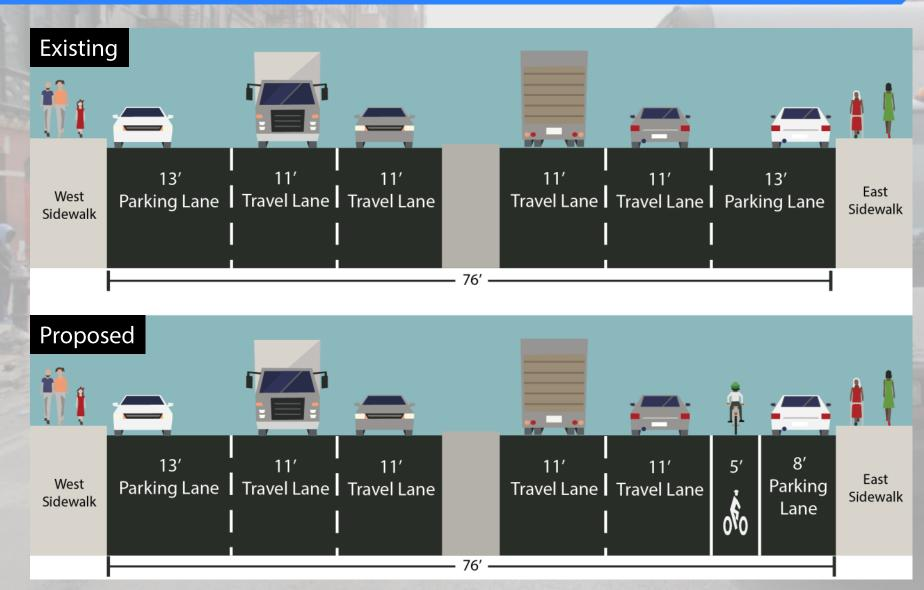


Existing Conditions on Bowery (Spring St to Stanton St)



Existing northbound shared lane between Rivington St and Prince St

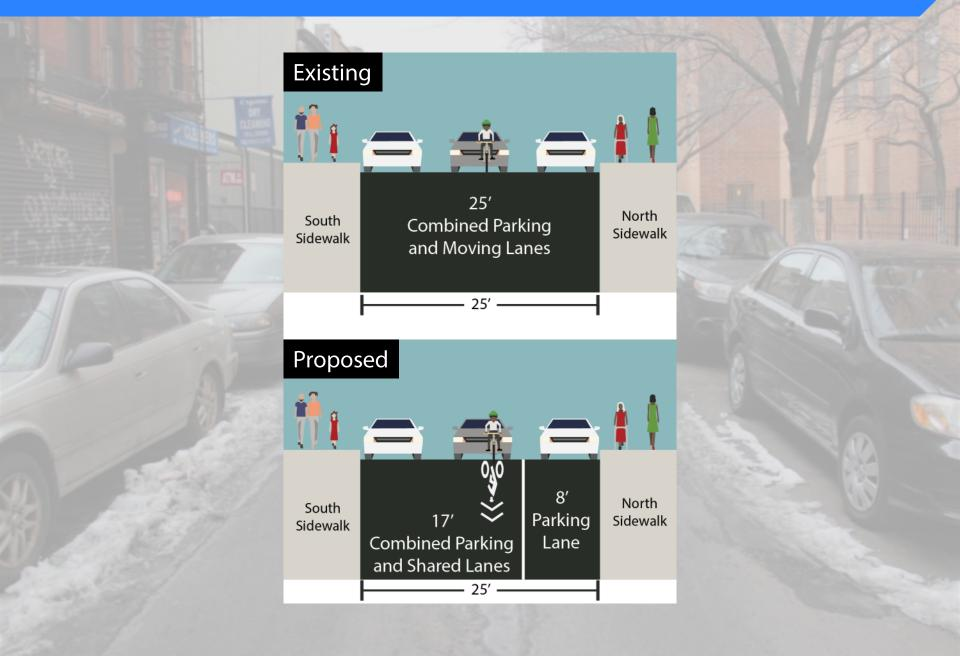
Proposed Conditions on Bowery (Spring St to Stanton St)



Facing North

Existing Conditions on Stanton St (Bowery to Chrystie St) 25 feet wide one-way roadway

Proposed Conditions on Stanton St (Bowery to Chrystie St)



Proposed Pedestrian Safety Enhancements at Spring St/Varick St

Parking regulations:

- Remove "No Standing 4pm-7pm" parking regulation from the east side of Varick St between Spring St and Vandam St
- Extend metered parking hours to 7pm
- Benefits: Discourages speeding and slows turning vehicles

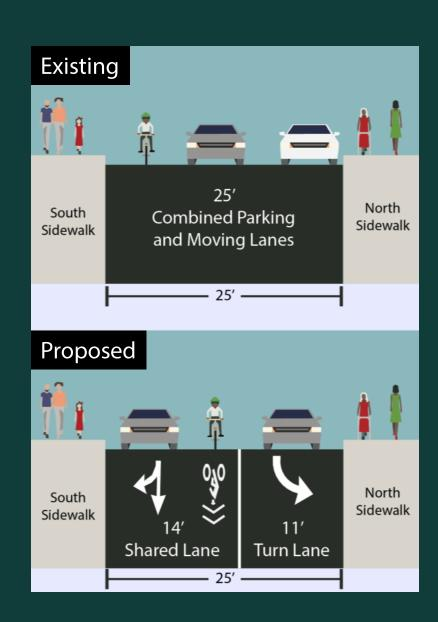
Signal changes:

- Add 7 second leading pedestrian interval (LPI) for eastern crosswalk
- Benefits: more pedestrian crossing time with additional protected crossing time



Proposed Enhancement: Turn Lane Approaching Lafayette St

- Spring St is often congested approaching Lafayette St
- Through traffic gets stuck behind turning vehicles
- FDNY has requested that a turn lane be added on Spring St approaching Lafayette St to help reduce congestion
- Benefit: improved vehicular flow
- Drawback: requires the removal of approx.
 6 loading spaces (100 feet)



Summary of Proposal

Spring Street:

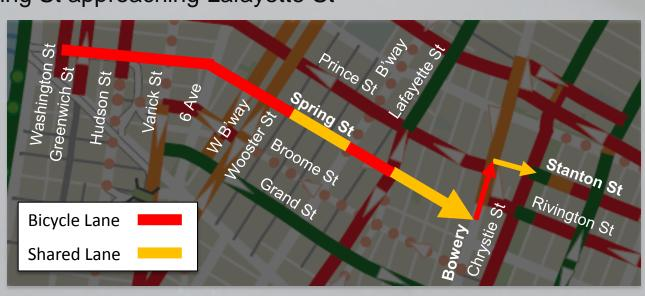
- Washington St to Greenwich St: buffered bicycle lane
- Greenwich St to Wooster St: bicycle lane
- Wooster St to Broadway: shared lane
- Broadway to Lafayette St: curbside green bicycle lane
- Lafayette St to Bowery: shared lane
- LPI on eastern crosswalk of Spring St/Varick St
- New turn lane on Spring St approaching Lafayette St

Bowery:

Spring St to Stanton
 St: bicycle lane

Stanton St:

Bowery to Chrystie
 St: shared lane



Questions?

