Broadway & Nagle Ave Pedestrian Safety Improvement Project

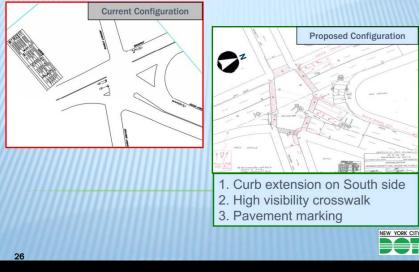
Commissioner Janette Sadik-Khan, New York City Department of Transportation Presented by the Pedestrian Projects Group, November 4, 2013 to Manhattan Community Board 12



Project Background

- The Sherman Creek/Inwood Traffic Study, presented on April 5th 2010, developed recommendations for pedestrian safety at 16 critical intersections, including Broadway/Nagle/Hillside
- DOT presented Sherman Creek Inwood Safety Improvements to CB 12 on May 2nd 2011; Broadway/Nagle/Hillside identified as future Department of Design and Construction (DDC) project
- DDC schedule: Final design to begin January 2014; Implementation Fall 2014

Accident Diagram and Proposed Improvement - Broadway & Nagle Ave & Hillside Ave -





Project Area

Fort Tryon Park & The Cloisters

M100 Bx7

1 Simond

€ Sherman Ave →

The Salome Urena de Henriquez School

+ Nagle Ave >

190th St Station (A)

N

PS 152

PS 178

3

ā

← Bennett Ave

81

Oady

100

4 Nagle Ave 7

om o

Hillside Ave >

Complicated multi-leg intersection with long crossings

102'

128

Existing island not ADA accessible

100'

E

← Bennett Ave

Slip lanes allowing high speed turns

TO EM IP

Hillside Ave -

0

6

100

4 Nagle Ave 7

0

100

7

+ Nagle Ave 7

TO EM IP

Hillside Ave -

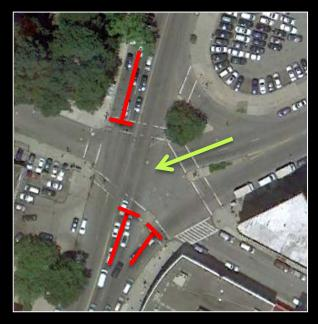
Conflicting turning movements

6

← Bennett Ave

81








Broadway Phase 33 secs Nagle Ave Phase 15 secs Pedestrian Phase 42 secs

Three phase signal creates long waiting period for all users





Sidewalk extensions with landscaping

BENNETT AVE.

BROADWA

 \mathcal{J}

BROADWAY

| {

Shorter crossings

Ŵ

NAGLE AVE.

5

1 I

HILLSIDE AVE.

Ŵ

Existing pedestrian paths

Ŵ

More direct pedestrian paths

BENNETT AVE.

BROADWAY

Ţ,

BROADWAY

hillillillini

1

F

HILLSIDE AVE.

NAGLE AVE.

5

Northbound on Broadway

144'

Ŕ

Ŵ

Northbound on Broadway

BENNETT AVE.

BROADWAY

Ŗ

BROADWAY

| {}

74'

-

NAGLE AVE.

5

f

2

HILLSIDE AVE.

144'

Close slip turning lanes

BROADWAY

AVE.

BROADWA

R.

ſ

HILLSIDE AVE.

Safer right-angle turns

Clarifies vehicle movements

Eight new parking spaces

NAGLE AVE.

Left-turn only lane added to west bound Nagle Ave

BENNETT AVE.

BROAI

 $\mathcal{J}_{\mathbf{I}}$

BROADWAY

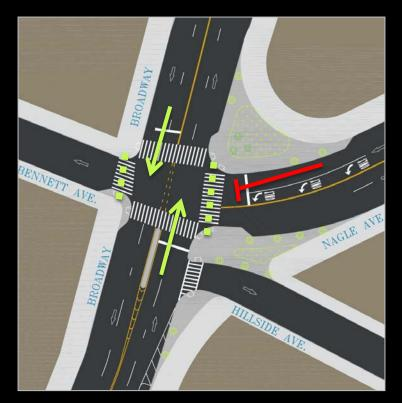
11

HILLSIDE AVE.

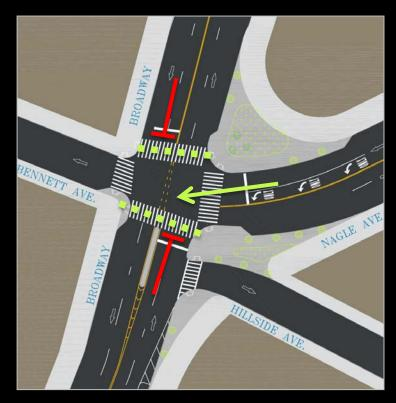
Left-turn to Hillside Ave from southbound Broadway and Nagle Ave banned

Simplified two-phase signal timing

NAGLE AVE.



Broadway Phase



Nagle Ave Phase

More time for all vehicular movements



Rendering looking east from Bennett Ave to Nagle and Hillside Aves

Summary

- Concrete sidewalk extensions with pedestrian ramps and landscaping
- 2. Install median on Broadway to ban leftturns from southbound Broadway and westbound Nagle Ave onto Hillside Ave
- Mark left-turn only lane on Nagle Ave to Broadway
- 4. Install high visibility crosswalk markings
- Simplified two-phase signal timing plan



