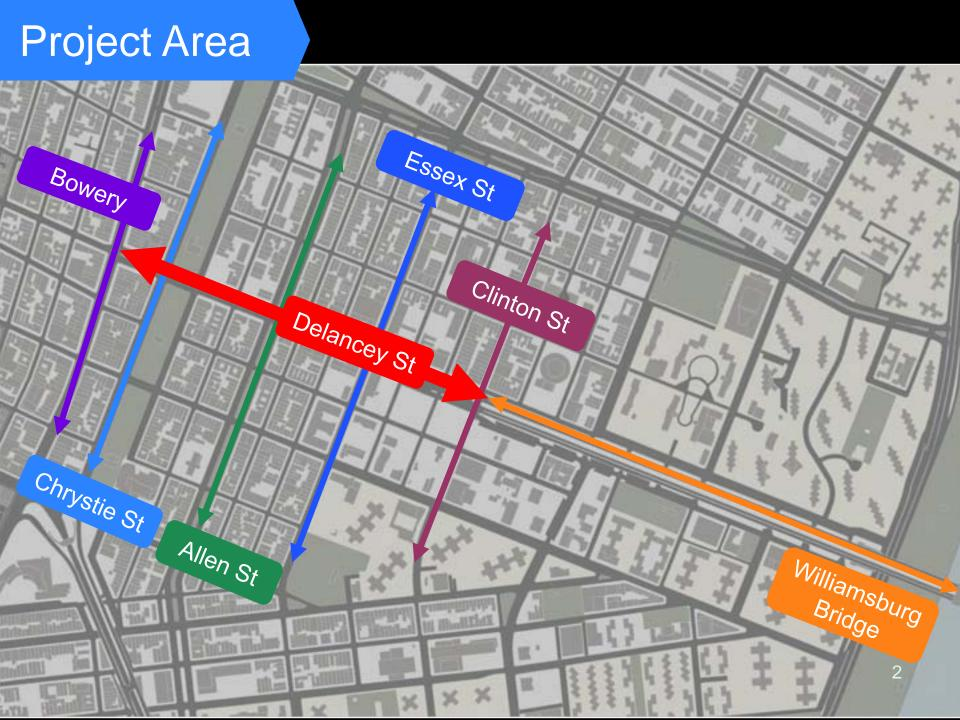


Commissioner Janette Sadik-Khan New York City Department of Transportation Presented on February 8, 2012 at Community Board 3





DOT's Recent Improvements

2008 Bowery safety island

Chrystie St safety islands

Forsyth St painted sidewalk

Clinton St bicycle facility

LPI added at Essex

2009 Allen St Mall expansions

Delancey St / W'burg Bridge connection

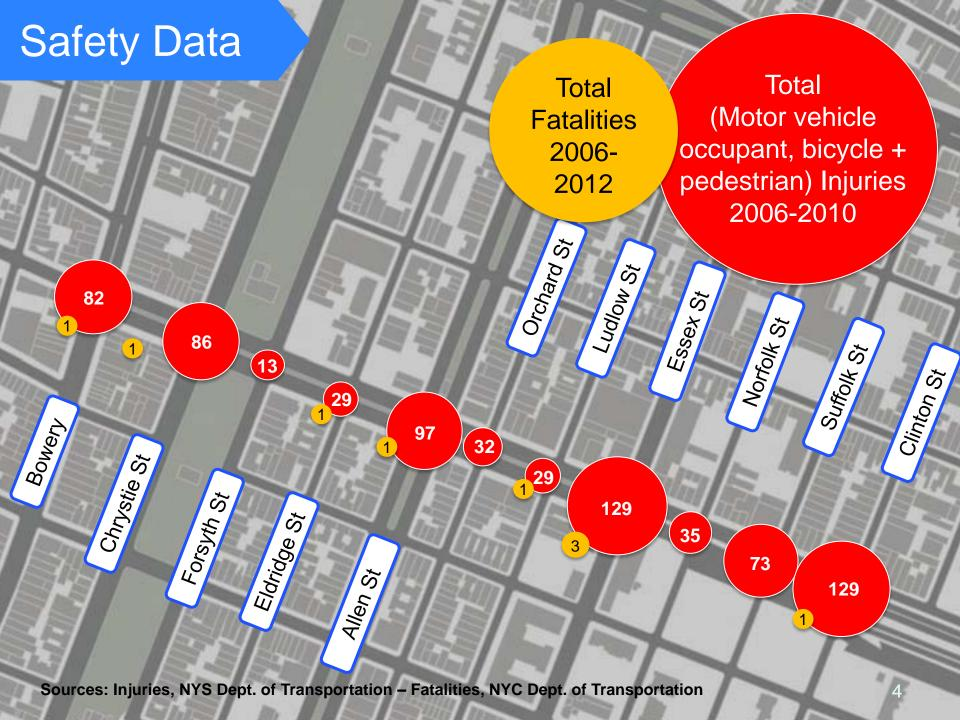
2010 W'burg Bridge multi-use path reconfig

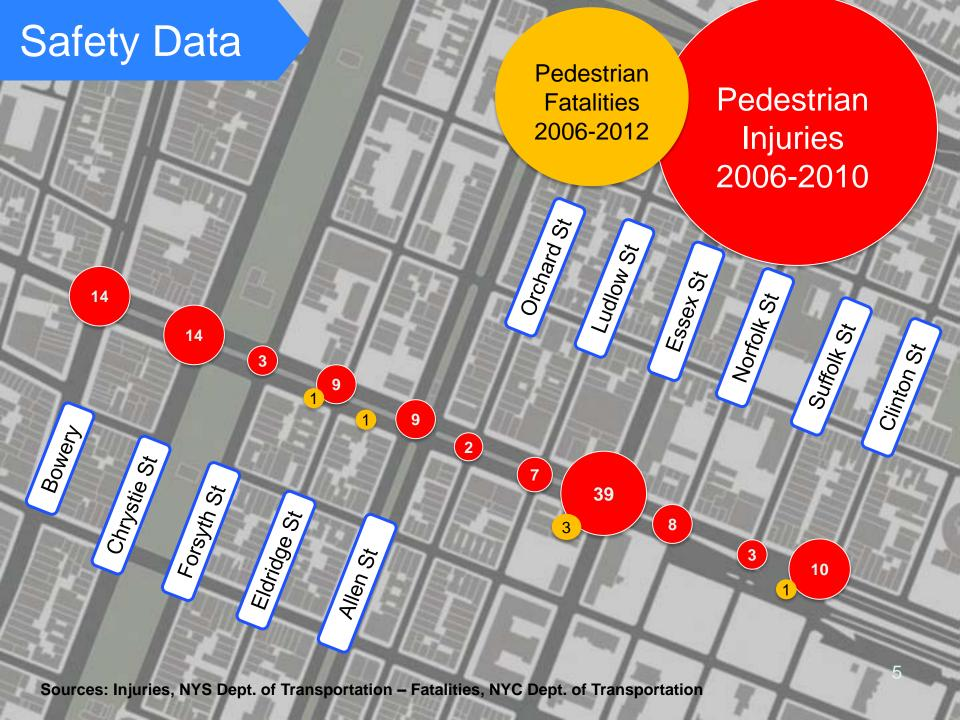
Rivington, Suffolk, Stanton bicycle lanes

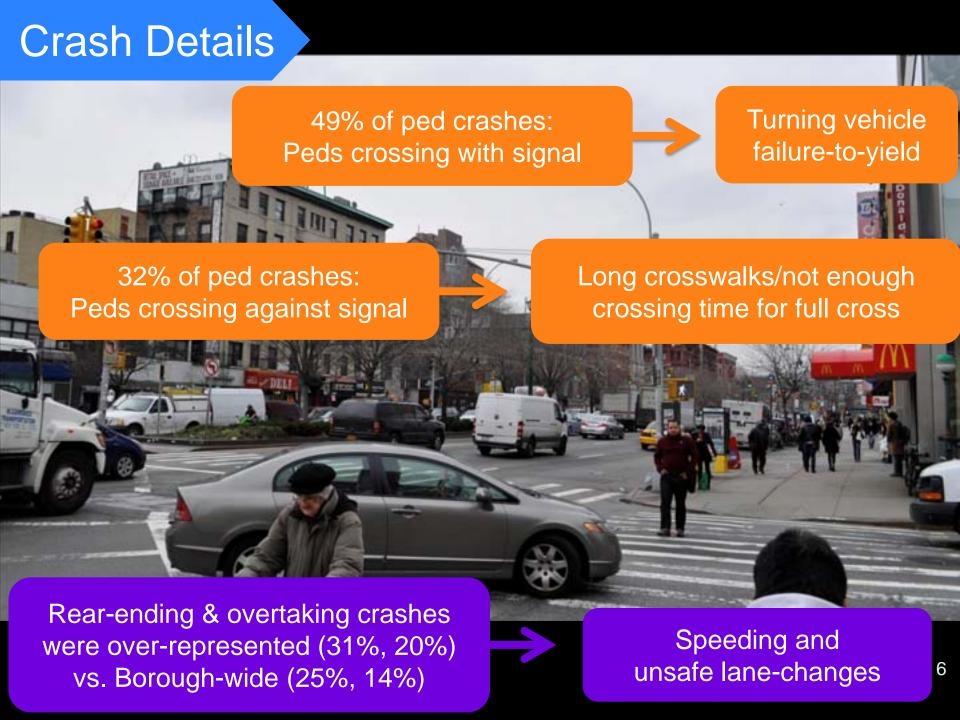
2011 Countdown signals added to all 19 Crosswalks

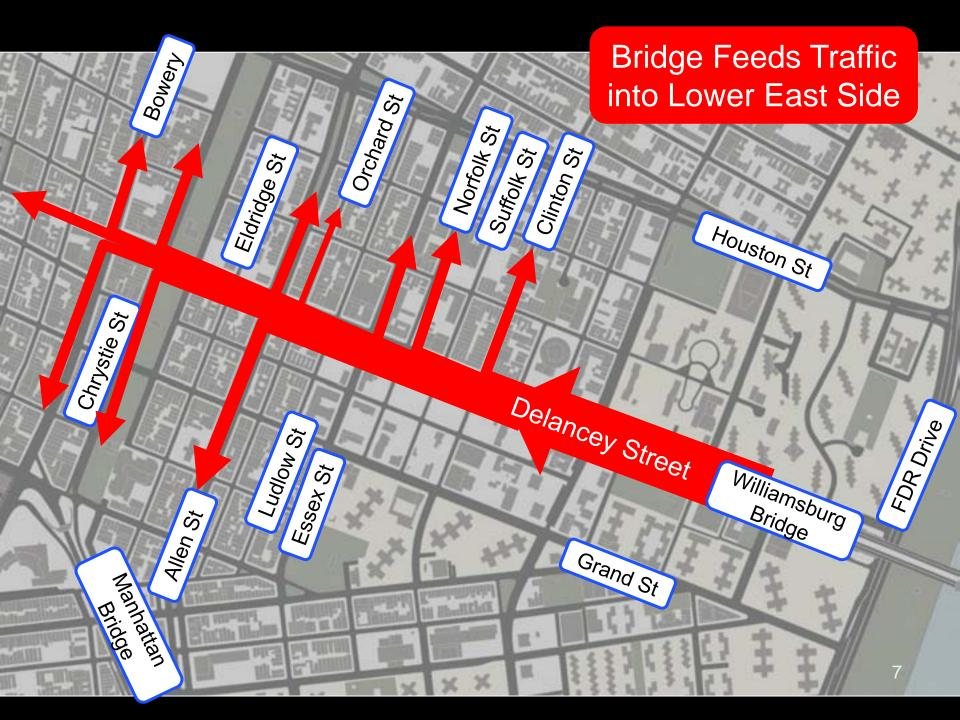
Additional ped crossing time given at Norfolk, Ludlow, Orchard and Forsyth

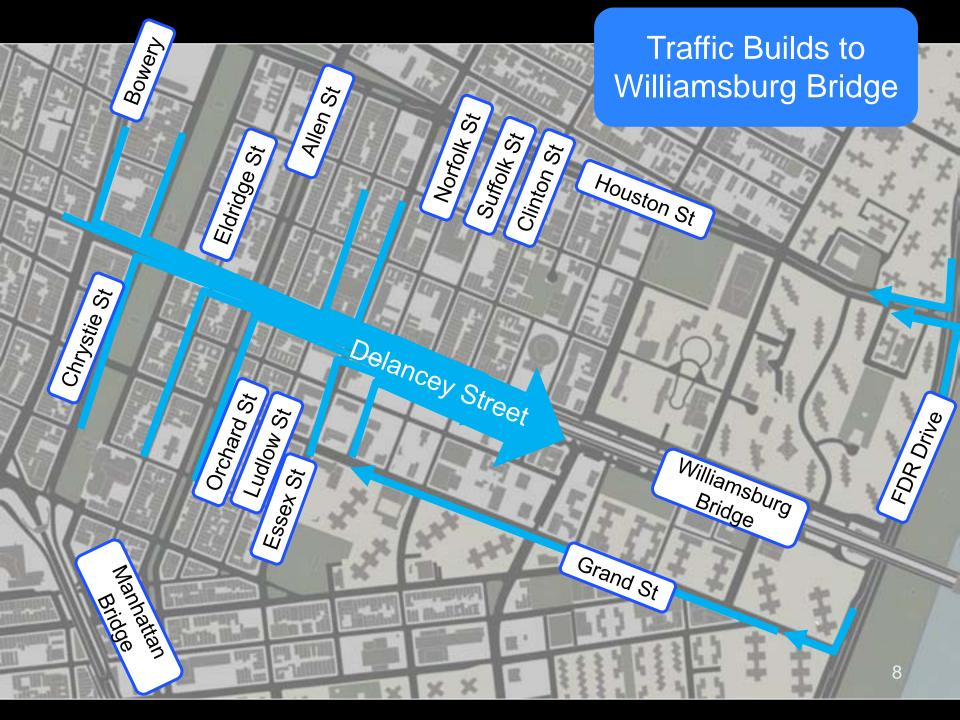














Rapid Response Toolkit

- Pavement markings
- Signal timing
- New signage
- Painted and/or textured surfaces
- Flexible delineators





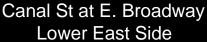




Rapid Response Toolkit

Painted Sidewalk
Extension Examples











Clinton St Crosswalk

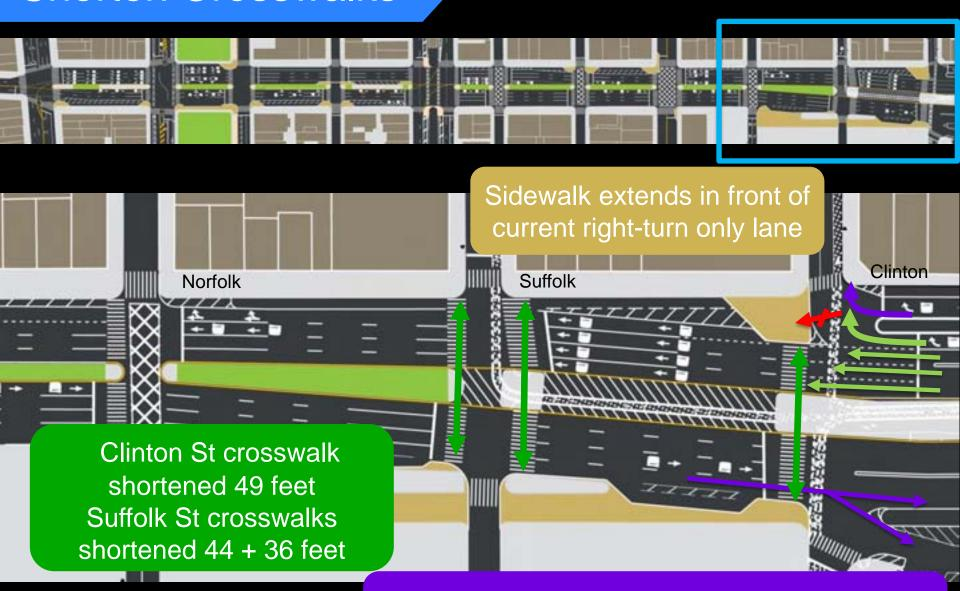


Clinton St Crosswalk



Planned

Shorten Crosswalks



North service road turns right on Clinton St South service road access shifted east

Essex St Crosswalk



Existing

Essex St Crosswalk



Shorten Crosswalks

Crosswalks shortened 🜟



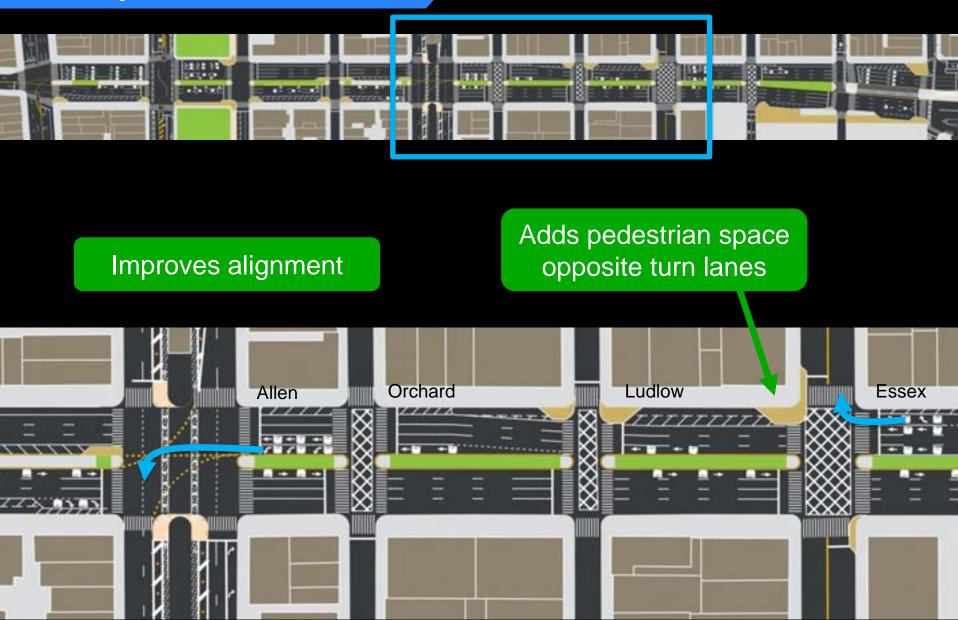


Shortens 14 of 19 crosswalks from 5' to 49' for a total of 286 linear feet, effectively provides more crossing time



Traffic Network Issues Wide outer lane, not wide enough for parking + adequate moving lane

Clarify Travel Lanes



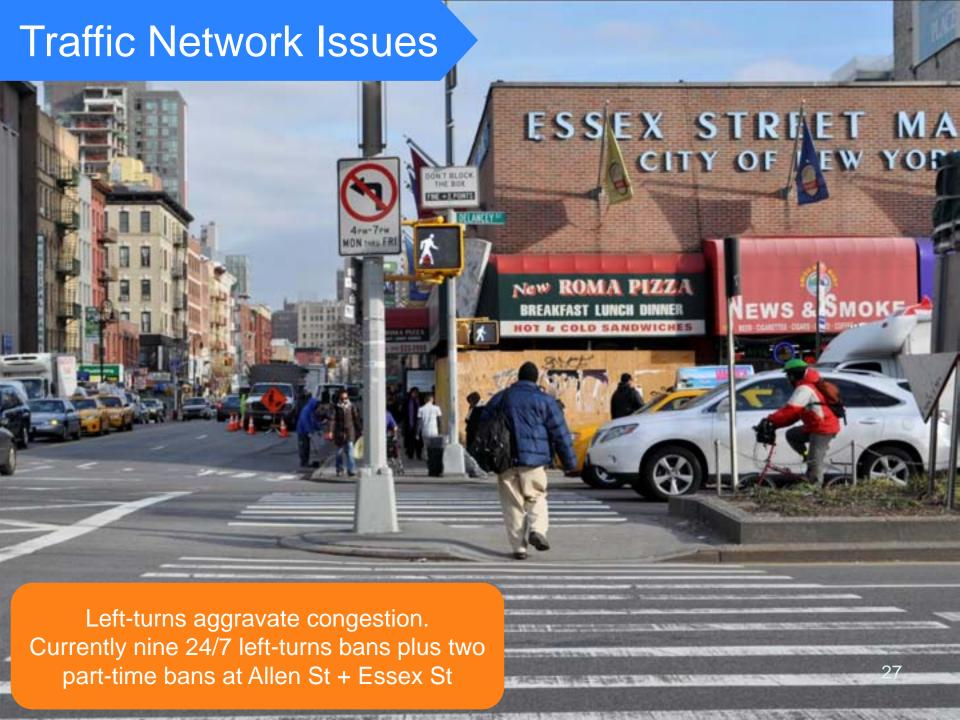


Shorten Crosswalks





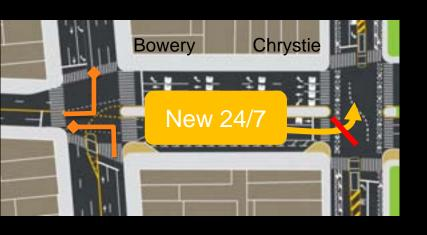
not necessary



Modify Network



Orchard



Current turn restrictions =

New restrictions =

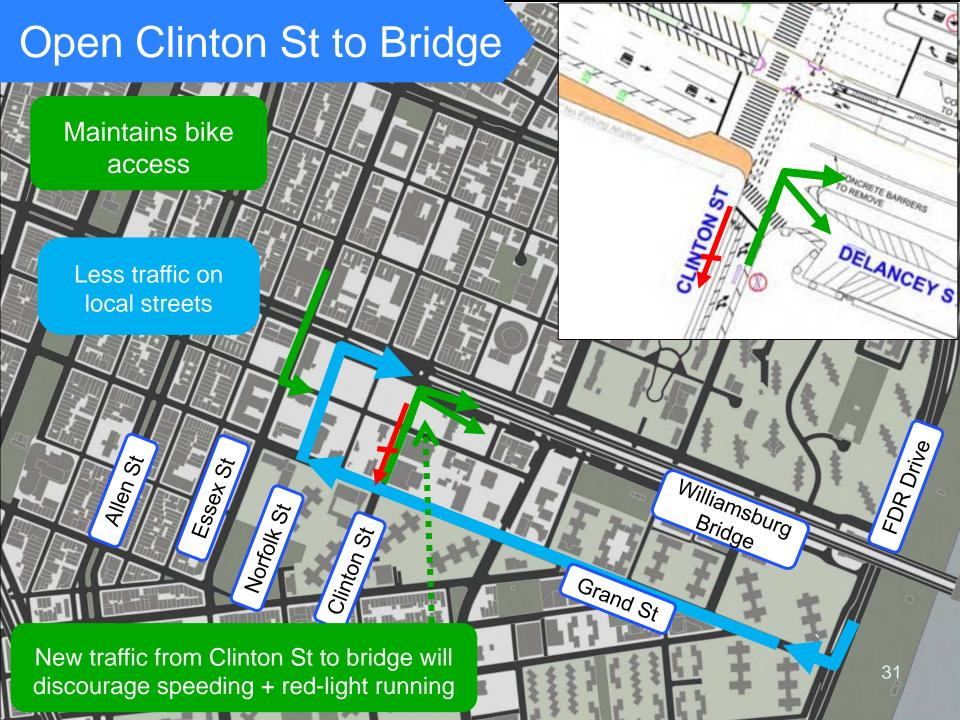
Extend 4 – 7 PM to 24/7

Ludlow Essex


Extend 7 AM – 7 PM to 24/7






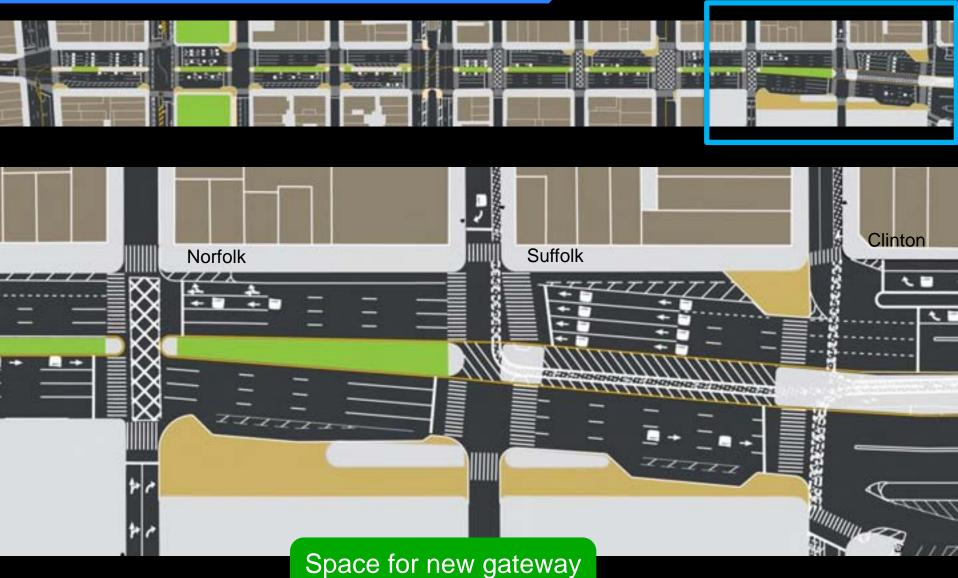


Enhance Bridge Approach





Enhance Bridge Approach



plaza of 14,160 sq. ft.

Enhance Bridge Approach



Proposal Summary



- Shorten crosswalks at 14 of 19 locations on Delancey corridor w/new neckdowns and median tip extensions
- 2. Convert Clinton St between Grand and Delancey to one-way NB, allowing easier and conflict-free access to the bridge from FDR
- 3. Improve corridor traffic flow with full time LT bans from SB Essex to Delancey, EB Delancey to Chrystie, and EB Delancey to Allen; force bridge service road right-only
- Investigate signal timing modifications to allow for longer crossing time
- Create new public space between Norfolk + Clinton

