

# 188<sup>TH</sup> STREET

Presentation to Community Board 8 January 28, 2021





Background



## BACKGROUND

### **188<sup>th</sup> St**, Horace Harding Exwy to 73<sup>rd</sup> Ave

- Multiple community requests for pedestrian safety improvements along 188th St between Horace Harding Expressway and 73<sup>rd</sup> Ave
- Assemblywoman Rozic supported the study of the area and installation of safety improvements
- In February 2016, Assemblywoman Rozic, Council Member Grodenchik, CB8, and NYC DOT conducted a community walkthrough along 188th St
- The 64th Ave circle is a busy commercial area with high pedestrian volumes



### **PROJECT UPDATE**

- April 2018- Signalization of traffic circle at 188<sup>th</sup> St and 64<sup>th</sup> Ave and improvements to the intersection of 188<sup>th</sup> St and 73<sup>rd</sup> Ave were presented to and approved by CB 8
- Fall 2018- Intersection improvements were implemented at 188<sup>th</sup> St and 73<sup>rd</sup> Ave
- Summer 2019- Parking spaces were added on 64<sup>th</sup> Ave east of 188<sup>th</sup> St
- 2019- Implementation of traffic signals at 188<sup>th</sup> St and 64<sup>th</sup> Ave was delayed to due to traffic modeling concerns that needed to be worked out internally at NYC DOT
- 2020- Implementation was further delayed due to COVID-19 restrictions and capacity issues



Safety Improvements installed at 188th St and 73rd Ave

**Existing Conditions** 



## **EXISTING CONDITIONS- 64<sup>TH</sup> AVE**

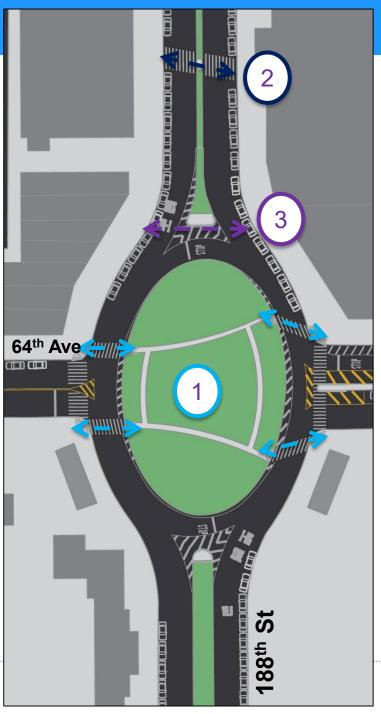
~100 pedestrians in the peak hour at uncontrolled crossings at the circle

2

Existing midblock uncontrolled crosswalk between 64<sup>th</sup> Ave and Horace Harding Expressway

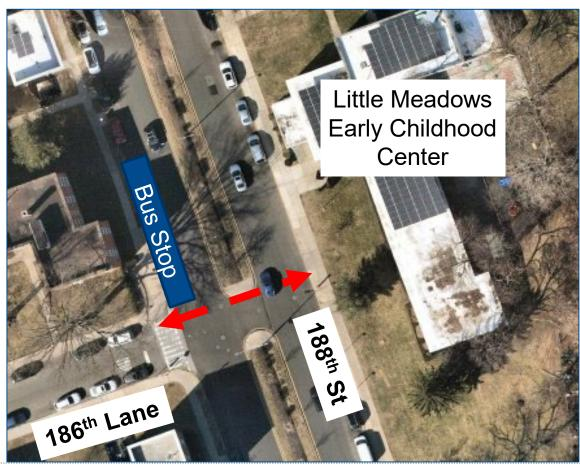


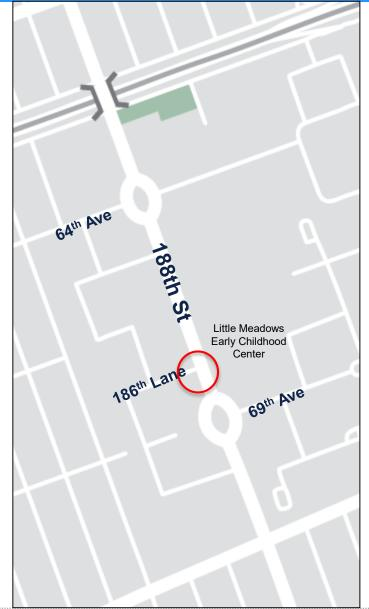
Missing crosswalk at pedestrian desire line



### **EXISTING CONDITIONS- 186TH LANE**

No crossing between Little Meadows Early Childhood Center on east side of 188th St and bus stop on west side





Proposal



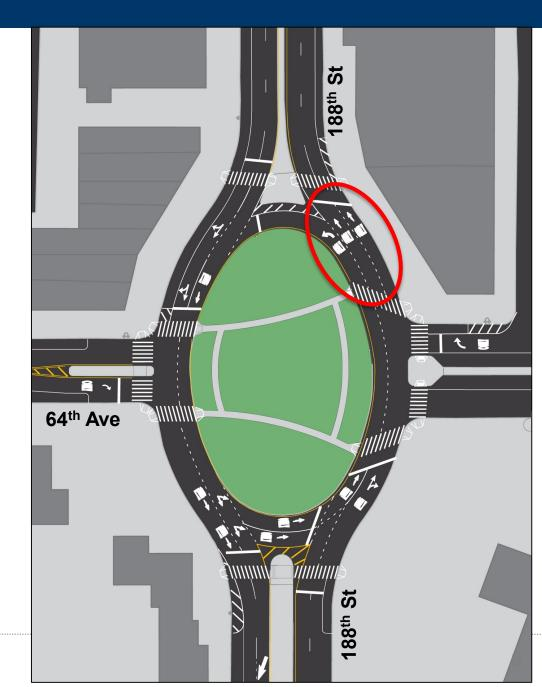
### **PROPOSAL** - 64<sup>TH</sup> AVE

#### **Proposed- presented April 2018**

- Signalize all legs of circle
- Relocate midblock uncontrolled crosswalk south to new signal
- Expand north, south, and east median tips in concrete and construct pedestrian island on the west leg
- Install two standard lanes inside the circle and two standard lanes on 188<sup>th</sup> St approaching the circle in both directions

#### **Proposal Update- for traffic operations**

 3 lanes will need to be installed on northeast section which will require the north curb of circle to be modified to fit

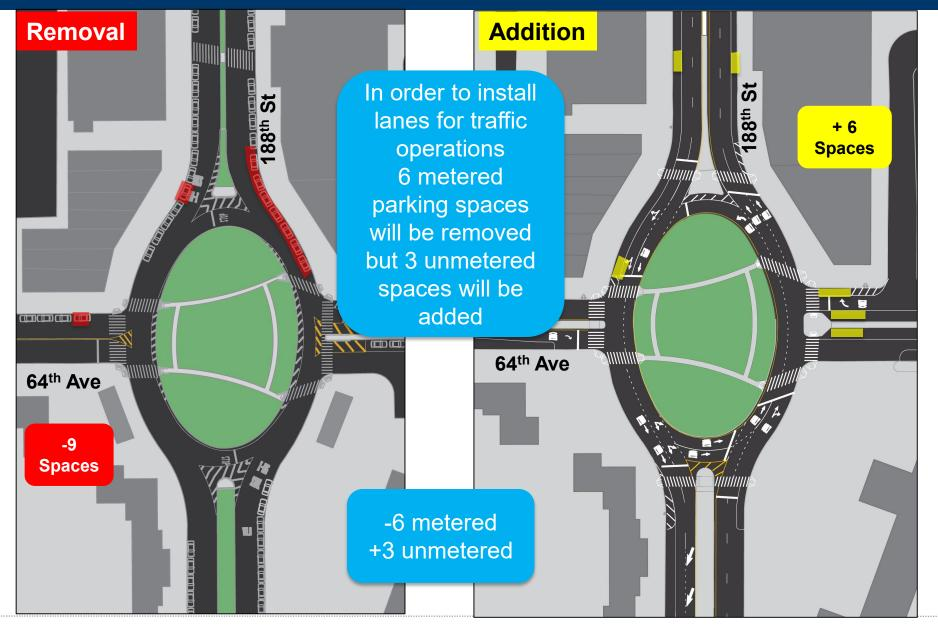


### **PROPOSAL** - 64<sup>TH</sup> AVE

- Traffic modeling of circle signalization determined that northern curb of the circle will need to be modified to fit 3 lanes
- Section of circle to be removed is mainly gravel edging, but one bush will need to be removed

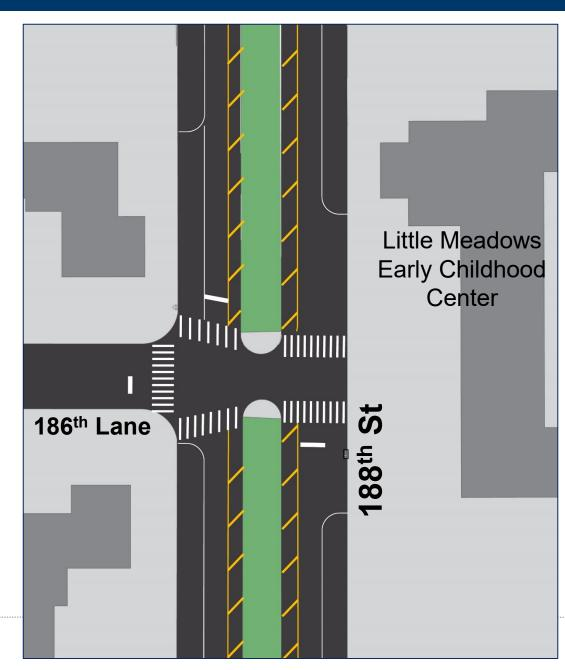


### 64<sup>TH</sup> AVE – PARKING



### **PROPOSAL-** 186<sup>TH</sup> LANE

Signalize intersection of 186<sup>th</sup> Lane and 188<sup>th</sup> St and install crosswalks at Little Meadows Early Childhood Center



nyc.gov/dot

### **THANK YOU!**

## Questions?









nyc.gov/dot