



### PROJECT LOCATION

- Part of safety improvements proposed on 116<sup>th</sup> St between Lenox Ave and Madison Ave
- Busy corridor with residential and commercial land uses and several schools, children's programs, and senior centers
- 2/3 train subway stop at Lenox Ave and nearby 6 subway stop at Lexington Ave
- Many buses use 116<sup>th</sup> St:
  - Local buses: M116, M7, M102, M1
  - Express buses: BxM6, BxM7, BxM8, BxM9, BxM10, BxM11



### **VISION ZERO PRIORITY**

### Manhattan Priority Geographies

#### **Vision Zero**

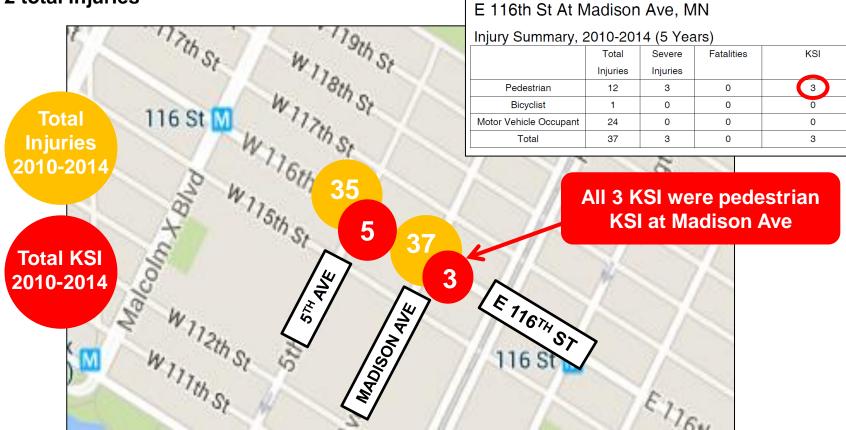
- Multi-agency effort to reduce traffic fatalities in NYC
- Borough Action Plans released in 2015
- Priority Intersections, Corridors, and Areas identified for each borough
- On 116<sup>th</sup> Street:
  - Intersections with Lenox Ave and Madison Ave identified as Priority Intersections



### SAFETY DATA: PROJECT NEED

116<sup>th</sup> St (5<sup>th</sup> Ave to Madison Ave):

- 8 KSI (persons killed or severely injured)
- 72 total injuries



E 116th St At 5th Ave, MN

Pedestrian

Bicyclist

Motor Vehicle Occupant

Total

Injury Summary, 2010-2014 (5 Years) Total

Injuries

5

26

**Fatalities** 

0

0

Severe

Injuries

KSI

0



Long crossing distances for pedestrians, especially for seniors and children

Pedestrians get a head start by standing next to parked cars when waiting to cross

Madison Ave is 55 feet wide

All pedestrian crashes on Madison occurred in north crosswalk

Madison Ave at E 116th St, looking north

E 116<sup>TH</sup> ST & MADISON AVE: EXISTING CONDITIONS

Unconflicted left turns off of Madison Ave onto E 116<sup>th</sup> St result in fast, shallow turns into the crosswalk



### E 116<sup>TH</sup> ST & MADISON AVE: PROPOSED CONCRETE & MARKINGS

Shortens crossing distances for pedestrians

Pedestrian island and plastic bollards create safer turns

Upgrade all crosswalks to highvisibility markings and install parking lane stripe

**E 116<sup>TH</sup> ST** 

AVE

MADISON

OID

Create left turn only lane on Madison Ave for turns onto E 116<sup>th</sup> St to better organize traffic

**Build pedestrian island** and painted curb extension on Madison Ave **Install plastic bollards** on double yellow line on E 116th St

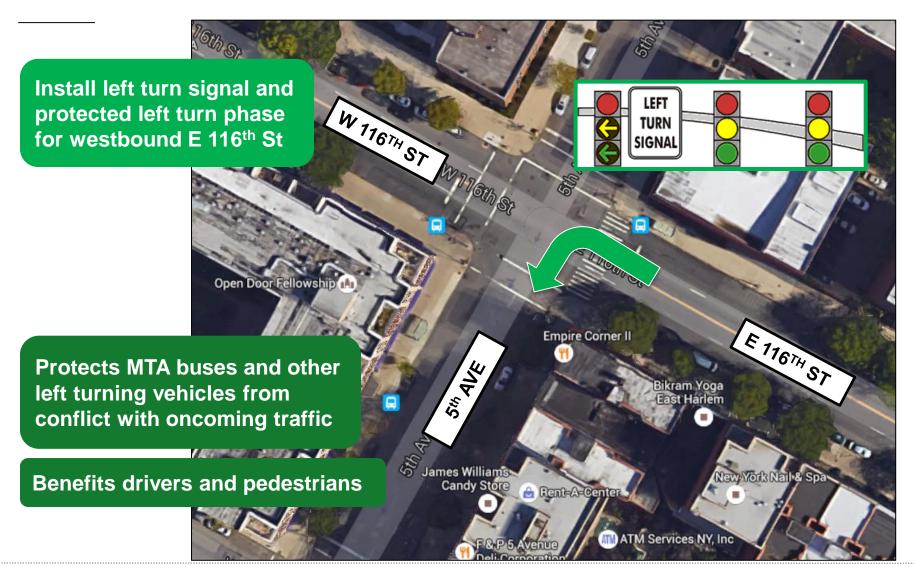
# EXAMPLE SAFETY BENEFIT: 7<sup>TH</sup> AVE & W 23<sup>RD</sup> ST



### E 116<sup>TH</sup> ST & 5<sup>TH</sup> AVE: EXISTING CONDITIONS



### E 116<sup>TH</sup> ST & 5<sup>TH</sup> AVE: PROPOSED LEFT TURN SIGNAL



### **SUMMARY AND BENEFITS**

#### Pedestrian island in curb extension on Madison Ave:

- Shortens crossing distances and provides safe refuge for pedestrians
- Create safer crossings for pedestrians by encouraging vehicles to make safer turns
- Replaces two parking spaces on Madison Ave

#### Plastic bollards on E 116th St:


 Create safer crossings for pedestrians by encouraging vehicles to make safer turns

#### Left turn signal at E 116th St & 5th Ave:

- Gives buses and other vehicles conflict free time to make left turn
- Helps process traffic on 116<sup>th</sup> St

#### Install parking lane stripe on 116<sup>th</sup> St:

- Creates standard width moving lane and discourages speeding
- No loss of parking or changes to parking regulations on 116<sup>th</sup> St





## **THANK YOU!** Questions?











NYC DOT NYC DOT

nyc\_dot NYC DOT

nyc.gov/dot 12