Appendix D

List of Stations with Priority Rating

Priority Rating used for the Bronx and Staten Island

# of Bicycles	Priority Level
1-4	1*
0	3*

Borough	Station Name	Subway Lines	# of Bicycles	Priority
Bronx	Van Cortlandt Park/242nd Street	1	1	1*
Bronx	Wakefield/241st Street	2	2	1*
Bronx	Pelham Bay Park	6	1	1*
Bronx	149th -Grand Concourse	2,4,5	3	1*
Bronx	Fordham	Metro North	3	1*
Bronx	Spuyten Duyvil	Metro North	3	1*
Bronx	East 180th Street	2, 5	1	1*
Bronx	Pelham Parkway	2, 5	2	1*
Bronx	Gun Hill Road	5	1	1*
Bronx	Bedford Park Blvd	D	1	1*
Bronx	Marble Hill/225th Street	1	0	3*
Bronx	Woodlawn	4	0	3*
Bronx	Burnside Avenue	4	0	3*
Bronx	Kingsbridge Road	4	3	1*
Bronx	Eastchester/Dyre Ave	5	1	1*
Bronx	Westchester Square / East Tremont Ave	6	O	3*
Bronx	Parkchester	6	1	1*
Bronx	Hunts Point Avenue	6	0	3*
Bronx	Castle Hill Avenue	6	0	3*

Bronx	Simpson Street	2, 5	0	3*
Bronx	Nereid Ave	2, 5	1	1*
Bronx	3rd Avenue/149th Street	2, 5	2	1*
Bronx	Tremont Avenue	D	0	3*
Bronx	Norwood/205th Street	D	0	3*
Bronx	Williams Bridge	Metro North	0	3*
Bronx	Botanical Garden	Metro North	0	3*
Bronx	Tremont	Metro North	0	3*
Bronx	Melrose	Metro North	0	3*
Bronx	Woodlawn	Metro North	0	3*
Bronx	Riverdale	Metro North	0	3*
Bronx	University Heights	Metro North	0	3*
Bronx	Morris Heights	Metro North	0	3*
Bronx	Pelham Parkway	5	0	3*
Bronx	Baychester Avenue	5	0	3*
Bronx	Morrison-Sound View Avenues	6	0	3*
Bronx	East 149th Street	6	0	3*
Bronx	Bedford Park Blvd-Lehman College	4	4	1*
Bronx	Fordham Road	D	0	3*
Bronx	Fordham Road	4	1	1*
Bronx	161st Street-Yankee Stadium	4, D	0	3*

Bronx	Morris Park	5	0	3*
Bronx	3 Avenue / 138th Street	6	3	1*
Bronx	Wakefield	Metro North	0	3*
Bronx	Marble Hill	Metro North	0	3*

# of Bicycles	Priority Level
>50	1+
11-49	1
6-10	2
0-5	3

Borough	Station Name	Subway Lines	# of Bicycles	Priority
Brooklyn	Hoyt Street	2, 3	2	3
Brooklyn	Crown Heights/Utica Ave	3, 4	1	3
Brooklyn	Franklin Ave	2, 3, 4, 5	2	3
Brooklyn	Euclid Avenue	A, C	1	3
Brooklyn	Brighton Beach	B, Q	4	3
Brooklyn	Newkirk Avenue	B, Q	10	2
Brooklyn	Prospect Park	B, Q, S	5	3
Brooklyn	Bay Parkway	D, M	6	2
Brooklyn	36th Street	D, M, N, R	14	1
Brooklyn	Atlantic Ave/Pacific Street	D, M, N, R, LIRR	3	3
Brooklyn	4th Ave-9th Street	F, M, R	2	3
Brooklyn	Fort Hamilton Pkwy	F	1	3
Brooklyn	Lorimer Street	J, M	4	3
Brooklyn	Hewes Street	J, M	2	3
Brooklyn	Flushing Avenue	J, M	6	2
Brooklyn	Marcy Avenue	J, M, Z	17	1
Brooklyn	Grand Street	<u>L</u>	5	3
Brooklyn	Halsey Street	L	1	3
Brooklyn	Montrose Avenue	Ĺ	3	3

Brooklyn	Myrtle Ave/Wyckoff Ave	L, M	4	3
Brooklyn	Court Street/Borough Hall	M, R, Z, 3, 4, 5	12	1
Brooklyn	Bay Ridge/95th Street	R	5	3
Brooklyn	86th Street	R	4	3
Brooklyn	New Lots Avenue	3	1	3
Brooklyn	Nostrand Avenue	3	0	3
Brooklyn	Eastern Parkway	2, 3	1	3
Brooklyn	Bergen Street	2, 3	11	1
Brooklyn	Clark Street	2, 3	6	2
Brooklyn	Nevins Street	2, 3, 4, 5	4	3
Brooklyn	Brooklyn College/Flatbush Ave	2, 5	0	3
Brooklyn	Grand Army Plaza	2,3	10	2
Brooklyn	Jay Street	A, C, F	0	3
Brooklyn	Hoyt Schermerhorn	A, C, G	2	3
Brooklyn	Broadway Junction	A, C, J, L, Z	0	3
Brooklyn	Church Ave	B, Q	0	3
Brooklyn	7th Ave	B, Q	44	1
Brooklyn	Kings Highway	B, Q	0	3
Brooklyn	Sheepshead Bay	B, Q	0	3
Brooklyn	Atlantic Ave	B, Q, 2, 3, 4, 5, LIRR	4	3
Brooklyn	Dekalb Ave*	B, Q, R, M	30	1

Brooklyn	Lafayette Ave	С	>16	1
Brooklyn	Coney Island/Stillwell Ave	D, F, N, Q	0	3
Brooklyn	62 Street	D, M	10 (delivery bikes)	2* (delivery)
Brooklyn	7th Ave	F	2	3
Brooklyn	15th Street/Prospect Park	F	1	3
Brooklyn	Church Ave	F	1	3
Brooklyn	Carroll Street	F, G	12	1
Brooklyn	Smith Street/9th Street	F, G	3	3
Brooklyn	Metropolitan Ave	G	16	1
Brooklyn	Nassau Ave	G	11	1
Brooklyn	Clinton/Washington Ave	G	2	3
Brooklyn	Fulton Street	G	9	2
Brooklyn	Kosciusko Street	J	1	3
Brooklyn	Myrtle Avenue	J, M, Z	2	3
Brooklyn	Graham Ave	L	>25	1
Brooklyn	Lorimer Street	<u>la</u> :	4(2 abandoned)	3
Brooklyn	Canarsie/Rockaway Pkwy	L	1	3
Brooklyn	Bedford Avenue *	L	>25	1
Brooklyn	Avenue H	Q	2	3
Brooklyn	Park Place	s	0	3

Priority Rating used for the Bronx and Staten Island

# of Bicycles	Priority Level
1-4	1*
0	3*

Borough	Station Name	Subway Lines	# of Bicycles	Priority
Staten Island	Grant City	SIR	4	1*
Staten Island	New Dorp	SIR	1	1*
Staten Island	Huguenot	SIR	T	1*
Staten Island	Annadale	SIR	1	1*
Staten Island	Great Kills	SIR	0	3*
Staten Island	Dongan Hills	SIR	0	3*
Staten Island	Clifton	SIR	1	1*
Staten Island	Oakwood Heights	SIR	0	3*
Staten Island	Prince's Bay	SIR	0	3*
Staten Island	Nassau	SIR	1	1*
Staten Island	Atlantic	SIR	0	3*
Staten Island	Tottenville	SIR	0	3*
Staten Island	St. George	SIR	8	1*
Staten Island	Eltingville	SIR	1	1*

# of Bicycles	Priority Level
>50	1+
11-49	1
6-10	2
0-5	3

Borough	Station Name	Subway Lines	# of Bicycles	Priority
Queens	Queensboro Plaza	N, W, 7	3	3
Queens	Astoria/Ditmars Blvd	N, W	35	1
Queens	Astoria Blvd	N, W	10	2
Queens	Middle Village/Metropolitan Ave	М	2	3
Queens	Flushing	LIRR	56	1+
Queens	Queens Village	LIRR	0	3
Queens	Hollis	LIRR	0	3
Queens	Woodside	LIRR	0	3
Queens	Little Neck	LIRR	4	3
Queens	Douglaston	LIRR	2	3
Queens	Bayside	LIRR	9	2
Queens	Auburndale	LIRR	3	3
Queens	Broadway	LIRR	1	3
Queens	Murry Hill	LIRR	2	3
Queens	St. Albans	LIRR	0	3
Queens	Rosedale	LIRR	0	3
Queens	Laurelton	LIRR	0	3
Queens	Locust Manor	LIRR	0	3
Queens	Forest Hills	LIRR	11	4

Queens	Jamaica LIRR N/A		N/A	
Queens	Kew Gardens	LIRR	2	3
Queens	Woodhaven Blvd	G, R, V	1	3
Queens	Elmhurst Avenue	G, R, V	0	3
Queens	Steinway Street	G, R, V	5	3
Queens	46th Street	G, R, V	2	3
Queens	67th Avenue	G, R, V	0	3
Queens	63rd Drive Rego Park	G, R, V	0	3
Queens	Grand Avenue/Newtown	G, R, V	0	3
Queens	Northern Blvd	G, R, V	1	3
Queens	LIC/Court Square	G	17	1
Queens	Jamaica/179th Street	F	4	3
Queens	169th Street	F	0	3
Queens	Sutphin Blvd/Archer Ave	E, J, Z, LIRR	6	2
Queens	Jamaica Center/Parsons Blvd/ Archer Ave	E, J, Z	1	3
Queens	Queens Plaza	E, G, R, V	0	3
Queens	Jackson Heights/Roosevelt Ave	E, F, G, R, V	17	1
Queens	Forest Hills/71st Ave	E, F, G, R, V	1	3
Queens	Kew Gardens/Union Turnpike	E, F	0	3
Queens	Briarwood/Van Wyck Blvd	E, F	2	3
Queens	Rockaway Park/Beach 116 Street	A, S	2	3

Queens			3 (delivery bikes)	3* (delivery)
Queens	Ozone Park/Lefferts Blvd	А	6 (delivery bikes)	2* (delivery)
Queens	Beach 67th Street	Α	1	3
Queens	Far Rockaway/Mott Avenue	А	0	3
Queens	Hunter Point Avenue	7, LIRR	0	3
Queens	74 Street-Broadway	7, E, F, V, R, G	51	1+
Queens	Vernon Blvd/Jackson Ave	7	48	1
Queens	111th Street	7	5	3
Queens	103 Street-Corona Plaza	7	30	1
Queens	Junction Blvd	7	20	1
Queens	90th Street-Elmhurst Ave	7	26	1
Queens	82nd Street-Jackson Heights	7	35	1
Queens	69th Street	7	5	3
Queens	Woodside-61st Street	7	19	1
Queens	52nd Street	7	2	3
Queens	46th Street	7	25	1
Queens	Flushing Main Street	7	76	1+
Queens	40th Street Lowery Street	7	N/A	N/A
Queens	45 Rd/Court House Square	7	7	2
Queens	Willets Point-Shea Stadium	7	0	3
Queens	33 Street	7	13 & (1 abandoned)	1

# of Bicycles	Priority Level	
>50	1+	
11-49	1	
6-10	2	
0-5	3	

Borough	Station Name	Subway Lines	# of Bicycles	Priority
Manhattan	191st Street	1	0	3
Manhattan	23rd Street	1	0	3
Manhattan	116th Street-Columbia University	1	12	1
Manhattan	Harlem/148th Street	3	0	3
Manhattan	145th Street	3	0	3
Manhattan	68th Street/Hunter College	6	4	3
Manhattan	96th Street	6	1	3
Manhattan	Astor Place*	6	31	1
Manhattan	28th Street	6	10	2
Manhattan	Spring Street	6	6	2
Manhattan	23rd Street	6	17	1
Manhattan	72nd Street	1, 2, 3	4	3
Manhattan	14th Street & 7th Ave	1, 2, 3	4	3
Manhattan	Fulton Street	2, 3	10	2
Manhattan	96th Street	1, 2, 3	9	2
Manhattan	Fulton Street	4, 5	1	3
Manhattan	135th Street	2, 3	1	3
Manhattan	Wall Street	2, 3	4	3
Manhattan	Wall Street	4, 5	18	ጘ

Manhattan	Bowling Green	3		
Manhattan	86th Street	4, 5, 6	7	2
Manhattan	125th Street	4, 5, 6	0	3
Manhattan	Brooklyn Bridge/City Hall	4, 5, 6	33	1
Manhattan	59th Street	4, 5, 6	3	3
Manhattan	Inwood 207th Street	А	3	3
Manhattan	145th Street	A, B, C, D	2	3
Manhattan	125th Street	A, B, C, D,	2	3
Manhattan	Columbus Circle	A, B, C, D, 1	15	1
Manhattan	West 4th Street/Washington Sq	A, B, C, D, E, F, V	10	2
Manhattan	168th Street	A, C, 1	3	3
Manhattan	14th Street & 8th Ave	A, C, E, L	18	1
Manhattan	34th Street/Penn Station	A, C, E, LIRR	19	1,
Manhattan	81st Street/Museum of Nat His.	B, C	7	2
Manhattan	116th Street	B, C	2	3
Manhattan	96th Street	B, C	0	3
Manhattan	42nd Street/Bryant Park	B, D, F, V	12	1
Manhattan	Broadway Lafayette, Bleecker St	B, D, F, V, 6	19	1
Manhattan	23rd Street	C, E	25	1,
Manhattan	World Trade Center/Path Station	E, Path Train	26	1
Manhattan	Roosevelt Island	F	0	3

# of Bicycles	Priority Level	
>50	1+	
11-49	1	
6-10	2	
0-5	3	

Manhattan	East Broadway	East Broadway F 7		2
Manhattan	Delancey Street-Essex Street	F, J, M, Z	16	1
Manhattan	23rd Street	F, V	27	1
Manhattan	2nd Ave/Lower East Side	F, V	35	1,
Manhattan	14th Street & 6th Avenue	F, V	27	1
Manhattan	Fulton Street	J, M, Z	>10 (delivery bikes)	2* (delivery)
Manhattan	1st Avenue	L	24	1
Manhattan	6th Avenue	L	30	\
Manhattan	34th Street-Penn Station*	1, 2, 3, LIRR	1	3
Manhattan	14th Street-Union Square* L, N, R 4, 5		59	1+
Manhattan	Times Square	4, 5, 6 N, Q, R, S, W, 1, 2, 3, 7	0	3
Manhattan	Prince Street	N, R, W	33	1
Manhattan	5th Ave/59th Street	N, R, W	1	3
Manhattan	8th Street	N, R, W	40	1,
Manhattan	Lexington Avenue/59th Street	N, R, W	6	2
Manhattan	Roosevelt Island Tramway	N/A	0	3
Manhattan	23rd Street	R, W	14	1
Manhattan	Grand Central Station*	S, 4, 5, 6, 7, Metro North	19	1
Manhattan	77th Street	6	9	2
Manhattan	Port Authority Bus Station*	A, C, E	12	1,

Appendix E

CityRacks Bicycle Rack Clearance Standards 12/1/99

CityRacks are sited to avoid interference with normal pedestrian flow and normal street activities. The bike-box is the footprint of the area within which a rack **with bicycles attached** can fit.

Bike Box Proximity to Adjacent Street Fixtures/Uses¹

There are 4 main levels of clearance restricting bike box proximity to other sidewalk structures and uses.

- A. Most Restrictive 15'
 - 1. fire hydrants
 - 2. curb regulated as a bust stop, taxi stand, or hotel loading zone
 - major structure: franchised structure (shelters, newsstands, toilets, sidewalk cafés), mouth of subway stairs & elevators
- B. Moderately Restrictive 10'
 - 1. corner quadrants (property lines across intersections)
 - 2. driveways
 - 3. building entrances (building line installations only)
- C. Mildly Restrictive 5'
 - 1. standpipes
 - 2. minor above ground structures (signs, meters, lights, mailboxes, planters, phones)
 - 3. building entrances (curb line installations only)
- D. Least Restrictive 3'
 - 1. surface hardware (grates, hatches, utility covers)
 - 2. tree pit edges (flush with sidewalk)

Bike Box Clearance From Sidewalk Edge

A bike box should not reduce pedestrian clear path to less than the greater of 8 feet or one half of the sidewalk width. Determination of a particular sidewalk's eligibility to meet this criterion is made by use of the following information:

Curb line installations: Bike box distance from curb -1.5'-2' Building line installations: Bike box distance from building - .5'

Bike Box		Curb		Minimum Sidewalk Width	
Sizes	Box Width	Clearance	Clear Path	Installation at Curb	Installation at Building ²
2 Parallel 3'x7'	3'	1.5'	8'	12.5'	11.5'
2 Perp. 5'x9'	5'	2'	8'	15'	13.5'
5 Perp. 6'x9'	6'	2'	9'	17'	14.5'

¹ Measurements are standards used for first field inspection. Sites rejected due to minor violations of standards will be revisited. Standards may be waived at the discretion of DOT depending on local conditions.

² Permitted if rack is in-line with other building line obstructions and 8'-9' clear path continues to 15' on either side of bike box to avoid "obstacle course" effect on pedestrians.

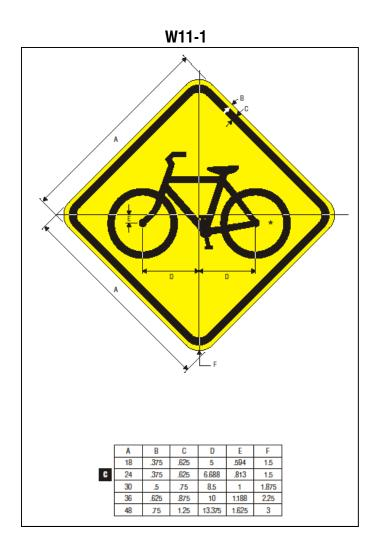
Appendix F

Manual on Uniform Traffic Control Devices (MUTCD) Signage



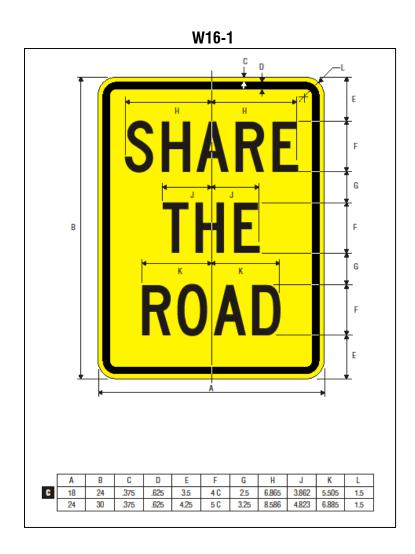
D4-3:

The Bicycle parking Area sign may be installed where it is desirable to show the direction to a designated bicycle parking area. The arrow my be reversed as appropriate.



W11-1:

Vehicular Traffic signs should be used only at locations where the road user's sight distance is restricted, or the condition, activity, or entering traffic would be unexpected



W16-1:


In situations where there is a need to warn drivers to watch for other slower forms of transportation traveling along the highway, such as bicycles, golf carts, horse-drawn vehicles, or farm machinery, a SHARE THE ROAD plaque may be used

NOTICE


THIS BICYCLE PARKING AREA IS MONITORED BY VIDEO SURVEILLANCE

PARK AT YOUR OWN RISK

NOT RESPONSIBLE
FOR DAMAGE TO OR
LOSS OF BICYCLES
OR PERSONAL
PROPERTY



How to properly lock your bicycle courtesy of missinglink.org



Credits

Department of City Planning

Amanda M. Burden, FAICP, Director Richard Barth, Executive Director Sandy Hornick, Deputy Executive Director

Transportation Division

Jack Schmidt, Director
Kevin Olinger, Deputy Director
Karen Johnson, Team Leader
Dekka A. Michael, Project Manager
Erica Alario, City Planner
Jetal Bhakta, City Planner
Seth Hostetter, former City Planner
Kenneth Laidlow, City Planner
Timothy Michalowski, former City Planner