
### JEROME AVENUE NEIGHBORHOOD PLAN



**Update Winter 2021-22** 

### Jerome Avenue Neighborhood Plan



### Jerome Avenue Neighborhood Plan



The Jerome Avenue Neighborhood Plan provides a blueprint for thoughtful growth in the southwest Bronx, pairing investments in housing with investments in neighborhoods and people.

### **Planning Process**

Throughout the planning process, the Department of City Planning – joined by its many partner agencies – **hosted more than 40 public events**, attracting hundreds of participants from across the southwest Bronx.



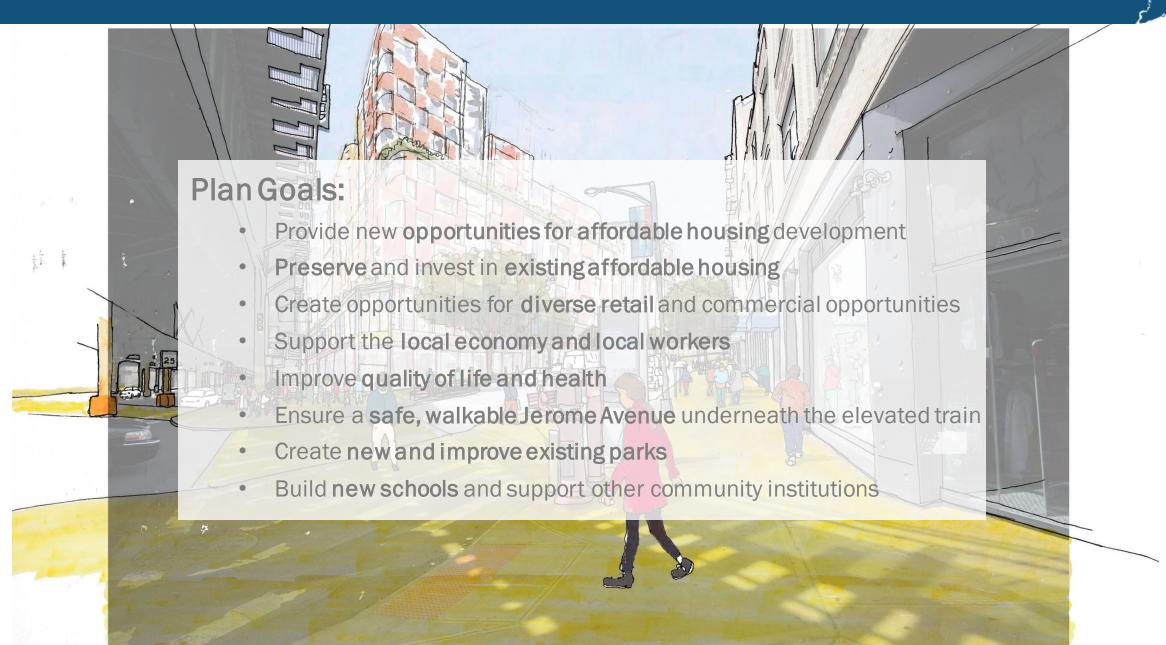








### Jerome Avenue Neighborhood Plan: Goals



### Jerome Avenue Neighborhood Plan



# Jerome Avenue Neighborhood Plan *ULURP Process*

CB-7 Vote: 10/26/17

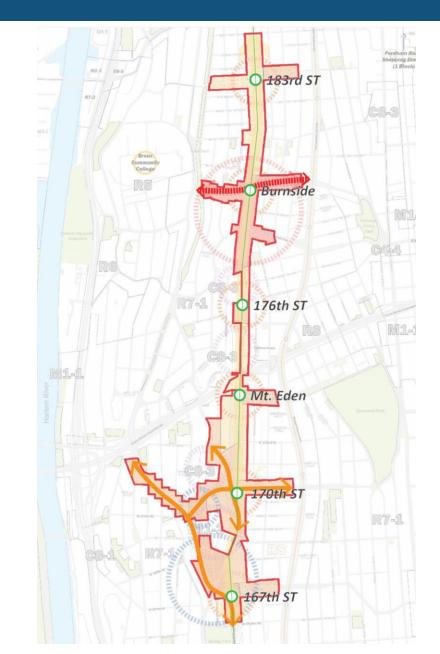


Full CC Vote: 03/22/18

### Jerome Avenue Neighborhood Plan: Zoning Framework

#### **Zoning Framework:**


- Promote development at stations
- Nodes of Density at convergence of wide streets
- Promote opportunities along Major Corridors
- Expand commercial uses at Burnside/Tremont Avenues
- Promote mid-density development and retail continuity along Jerome Avenue
- Maintain existing zoning at key locations
- Create special rules for lots along the elevated rail, irregular lots





#### **HOUSING: Preservation and New Construction**

- Since the rezoning was approved:
  - HPD has financed the construction of 1,024 new affordable homes within the rezoning area
    - More than half are serving low-income households earning less than \$53,000 for a family of three
    - These new affordable homes are a part of a larger commitment to the neighborhoods around the rezoning area
- HPD has financed the construction of 4,075 new affordable homes in Community Districts 4 and 5 since 2014
  - 2,339 of which have been completed since the rezoning was adopted



### **HOUSING: Major Initiatives**

- The development of neighborhood vacant public land is a major part of HPD's commitment to the Jerome Avenue area
- Some of our key projects include:
  - 97 West 169<sup>th</sup> Street
  - 1640-1642 Anthony Avenue
  - Morrisania and Morris Heights
  - The Morrisania Diagnostic and Treatment Center Surface Lot




# HOUSING Project Spotlight: 97 West 169<sup>th</sup> Street

- Site is adjacent to Corporal Fischer Park
- In 2018, HPD selected a development team led by West Side Federation for senior and supportive housing
- The Fischer Seniors development will be a 9-story building containing approximately 105 units of senior rental housing and community facility space for a federally qualified health center
- The project completed ULURP in May 2021



# HOUSING Project Spotlight: 1640-1642 Anthony Avenue

- Site includes a small vacant lot- a former play lot owned by the Administration for Children's Services (ACS)
- The site is adjacent to the Lower Bathgate Child Care
   Center and across an entrance to Claremont Park
- The Interboro Community Land Trust (CLT) in partnership with the development team will develop Claremont House as an 8-story building with 40 new homeownership opportunities





# HOUSING Project Spotlight: Morrisania and Morris Heights

- In February 2018, HPD selected a development team led by Neighborhood Infill Partners to develop 12 small and difficult-to-develop sites as part of the Morrisania and Morris Heights cluster
- The scattered site project includes:
  - Two small sites in CD 4 located at 294 East 164th Street and 1316 Findlay Avenue
  - Two small sites in CD 5 located at 30 West 182nd
     Street and 1647 Popham Avenue
  - Eight other City- and privately-owned sites scattered across CDs 2, 3, 7 and 12
- The two sites in CD 5 will be developed into approximately 28 affordable rental homes under the Neighborhood Construction Program
- The two sites in CD 4 will be developed into approximately four homeownership opportunities





# HOUSING Project Spotlight: Morrisania Diagnostic and Treatment Center

- The site is owned by NYC Health and Hospitals (H+H), behind the Morrisania Diagnostic and Treatment Center at 1225 Gerard Avenue
- The site is currently used for parking
- HPD expanded the affordability requirements on this 100 percent affordable development site
- Now 30% of all homes will go to formerly homeless households




# HOUSING Project Spotlight: 1769 Jerome Avenue

- Utilizes the new R8A zoning to create a mixed-use building with 175 affordable housing units
- 105 supportive housing units, 69 affordable housing
- Funded through HPD's Supportive Housing Loan Program
- Ground floor planned for supportive services for building residents, retail, and community services
- Special zoning rules to address elevated line and step streets



# HOUSING Project Spotlight: 1164-1184 Jerome Avenue



- Affordable housing proposal being developed by Maddd Equities across multiple sites on River Avenue, just south of the 167<sup>th</sup> Street 4 train station
- The project will contain 750 units of affordable + supportive housing, commercial and community space
- Groundbreaking was held November 2021

### **HOUSING: Tenant Protection and Outreach**

- The pilot Certification of No Harassment (CONH)
   program was implemented in FY19 to protect
   tenants from being harassed landlords looking to
   make building improvements
- HPD has received a CONH application related to 90 buildings and approved documents for 3 buildings
- HPD launched the Partners in Preservation pilot program in the Jerome Avenue area (Bronx CDs 4 and 5) in July 2019.
- HPD worked with NWBCCC and CASA to host 'Know Your Rights' workshops, and conduct leadership development with individual tenants



# SMALL BUSINESS, WORKFORCE AND ECONOMIC DEV: Continuing Work Along the Corridor

#### Neighborhood 360° Program

- Davidson Community Center grant extended for a total of five years and \$640,000
- Grant awarded to WHEDco concluded in June 2020
- The Bronx Chamber of Commerce and WHEDco have each been awarded \$20,000 to conduct merchant organizing and business support and retention over a six-month grant term in Morris Heights and Highbridge

#### SBS Jerome Avenue COVID-19 Activities:

- Small Business Emergency Grant Program
- SBS provided \$10,000 grants to 141 businesses citywide during June 2020, including to 31 businesses on Burnside Avenue
- Strategic Impact COVID-19 Commercial District Support Grant

#### Outreach:

- Coordinated w/ business and local CM
- Mobile outreach unit visited corridor monthly pre-covid





# SMALL BUSINESS, WORKFORCE AND ECONOMIC DEV: Project Spotlight: Operation Eco-Quality

#### **Operation Eco-Quality:**

- Regulatory/Environmental compliance identified as major need during process
- Program has a focus on education vs. enforcement make businesses better neighbors
- City partnered with NYS Department of Environmental Conservation and local partners
- Launched Operation Eco-Quality on Jerome in 2019
  - Engaged local partners to visit 85 sites
  - Focused on education and support
  - 75 sites had compliance deficiencies
  - 59 were able to be brought into compliance
  - 16 require additional follow up



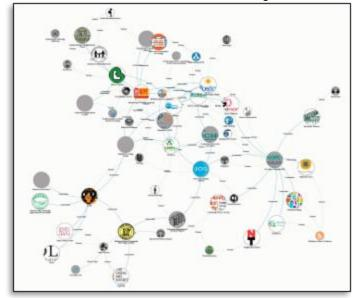


## SMALL BUSINESS, WORKFORCE AND ECONOMIC DEV Project Spotlight: Workforce Network

- Recommendation during planning process to explore building a workforce network - LESEN model referenced
- Convened 30 + CBO's, employers, and resource providers
- JobsFirst brought in as Technical Assistance provider and city role shifts as community takes over
- Continues to meet today as "Jerome Avenue Revitalization Collaborative" with the following goals:
  - 1) An Employer Facing Network
  - 2) A Local Business Hub for employers
  - 3) Create Access to Grants for low-income residents



Local community organizations discuss opportunities for collaboration at a Stakeholder Meeting on 4/26/17



Map of West Bronx CBO Network

#### TRANSPORTATION AND ACCESS: OVERVIEW



- MTA's 170<sup>th</sup> St ADA Accessibility Project is in progress; NYCDOT continues to coordinate with MTA on Jerome Ave Capital Project improvements at Keltch Park
- Jerome Ave Capital Project suite of improvement that includes work on Under The El and Commercial Corridors, is in design (Paused due to COVID-19)
- Step Streets: THE HIGH
  - Clifford reconstructed in 2019
  - Davidson in preliminary design
- Key streets along the Jerome Ave corridor were repaved in 2019
- Expansion of Citibike to area
- Bus Priority Improvements and Parking Protected Bike Lanes on Edward L Grant Highway

# OPEN SPACE Project Spotlight: Aqueduct Walk + Morton Playground


### Re-connect Aqueduct Walk between Burnside and Jerome

#### Aqueduct Walk:

- Design is underway
- First phase \$8-10 million

#### Morton Playground:

- Design and procurement are complete. Construction is underway.
- \$5.2 million investment.



# OPEN SPACE Project Spotlight: Grant Park

#### Design + Expand park

- Design is complete
- Procurement underway
- \$25.7 million investment





**Grant Park | Schematic Design** 



### **OPEN SPACE Project Spotlight: Davidson Park**

#### Design + Build new playground

- Design is complete
- Procurement underway
- Up to \$11.2 million investment

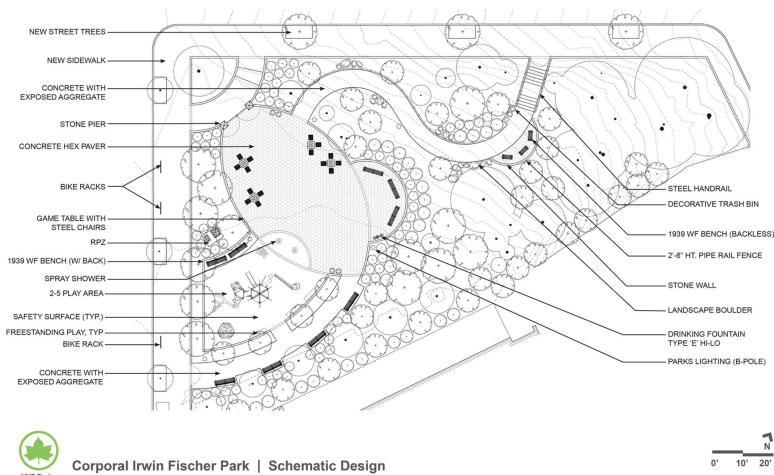




### **OPEN SPACE Project Spotlight: Corporal Fischer Playground**

#### Design + Build new playground

- Design is complete
- Community outreach held
- \$3-5 million investment



# OPEN SPACE Project Spotlight: Bridge Playground



#### **EDUCATION - PROGRESS SINCE PLAN ADOPTION**

#### Build a new Community School District (CSD) 10 Elementary school at 2355 Morris Avenue



Construction underway
Anticipated 2024 opening.

#### Complete PS 33 Annex



Project complete

## Build a new Community School District 9 Elementary school



A new elementary school has been sited at 1302 Edward L. Grant Highway. Construction Fall 2021 and anticipated 2024 opening

# **COMMUNITY RESOURCES**Project Spotlight: Davidson Community Center

## Invest in improvements and expansion of Davidson Community Center

- Davidson provides an array of services to the community and was a crucial partner during the pandemic
- The building today has limited space and accessibility
- DCP working closely with Davidson, DDC and DCAS to finalize cost and plans for a new elevator and legalization of cellar space





# HEALTH: Jerome Public Health Taskforce and Neighborhood Health Plan

- Jerome Avenue Public Health Taskforce launched in 2018
- The Jerome Avenue Neighborhood Health Plan was finalized in October 2020, with the endorsement of Councilmembers Vanessa Gibson and Fernando Cabrera.
- DOHMH is working with the Public Health Taskforce, including the local community boards, CBOs, residents, and others, to increase awareness of the plan including a roadshow to reach a broader group of stakeholders.
- Plan will inform annual District Statements of Needs and includes recommendations to address health inequities in following categories:
  - Education
  - Public outdoor spaces
  - Healthcare quality and access
  - Food environment
  - Housing
  - Local economic development



### JEROME AVENUE NEIGHBORHOOD PLAN

