Small Group Discussion

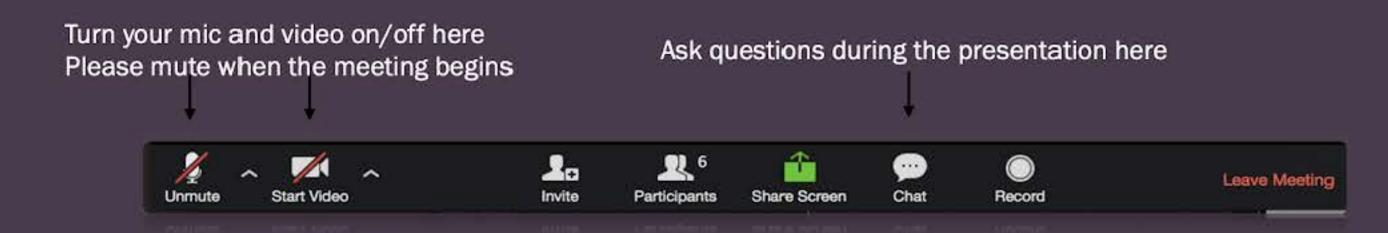
Welcome to our Small Group Discussion

Instructions for optimal attendee experience:

- Now is the time to turn on your video and mics if you're comfortable doing so
- Use the chat to ask questions/provide feedback
- Side by Side view

Online Conversation Etiquette:

- Mute yourself when you're not speaking to help prevent background noise.
- Listen to each other with respect.
- Each person gets a chance to talk.
- One person talks at a time: don't cut people off.
- Speak for yourself, and not as the representative of any group.
- If you are bothered by something that was said, say so and say why.



Parkchester -VanNest Remote Workshop Small Breakout Group - Room 1

Connected Communities

Connected communities relates to how people get around the neighborhood, the city and the region.

As part of our remote open house, we asked participants to order study objectives based on their importance to them. Below were the top items identified:

- 58% 1. Ensure that major corridors are safe, well-lit, and offer pleasant pedestrian experiences
- 27% 2.Strengthen bike and walking connections to the station, transit, retail, and area campuses
- 11% 3.Address traffic circulation around the new station as the area continues to grow
- 4% 4. Improve wayfinding to local retail corridors, neighborhoods, and amenities (zoo, libraries, etc.)

Parkchester/Van Nest Station Area Overview



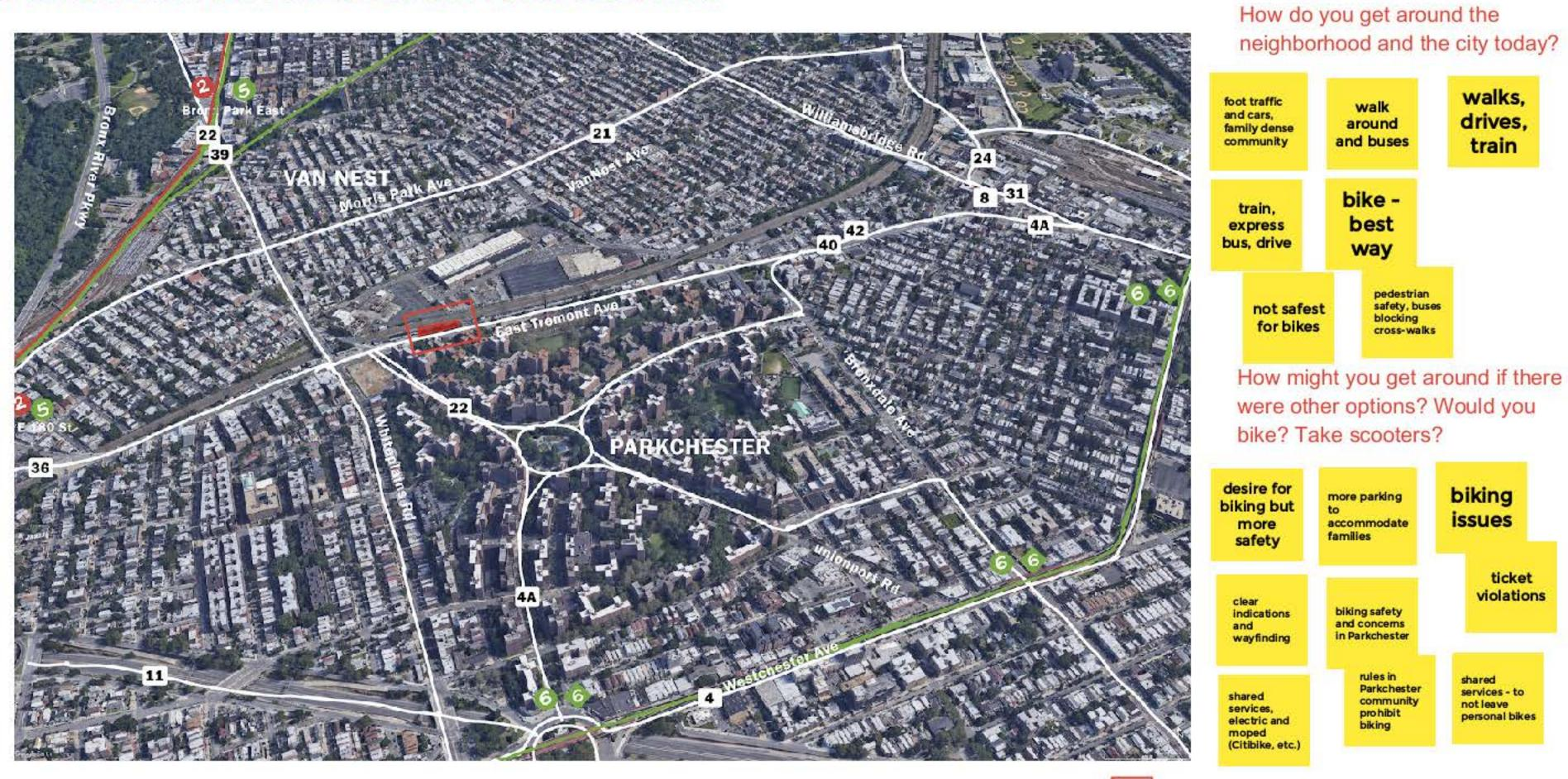
Quick Ice breaker

What is the most important thing about this new service and station coming to Parkchester/Van Nest?

One word answers!!:)



Parkchester/Van Nest Station Area Overview



Pedestrian and Bicycle Access

Pedestrian passageways



What are the biggest barriers to being able to walk around the neighborhood today?

Westchester ave - safety plans ? charter school, library to be represented on here, main artery to south of Parkchester

Parkchester to Morris park easier way to go through

pedestrian bridges

lack of connectivity, could be more Tremont Ave - stop lights, traffic lights, safe crossing to get across where stop will be

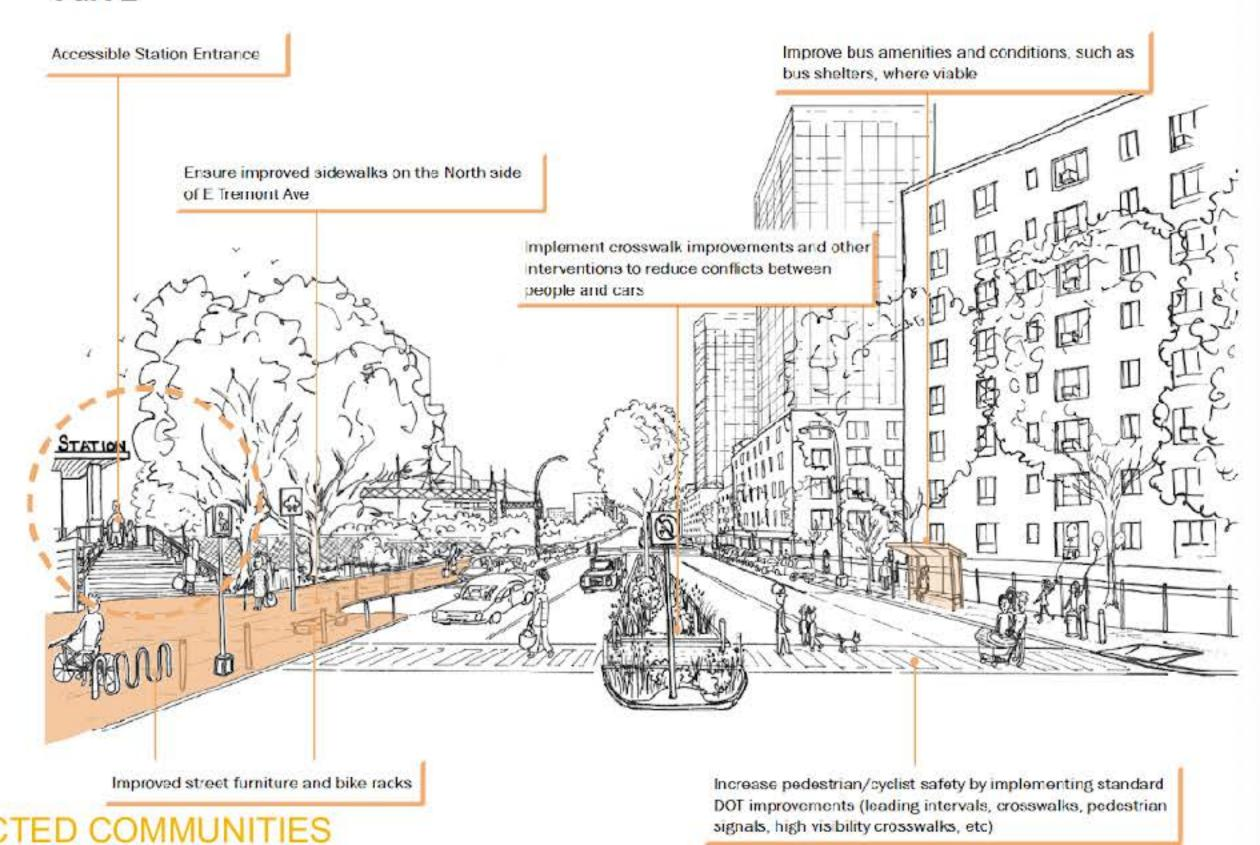
White Plains Rd. bus and 6 access, show and represent what will happen and be mentioned connection to all other connections near, within broad neighborhood

lighting/plaza

Pedestrian and Bicycle Access Transit connections

OBJECTIVE: Ensure that major corridors are safe, well-lit, and offer pleasant pedestrian experiences

Part 2




What other improvements might help to make E Tremont Ave a more inviting corridor in the future?

Add comments here

We have heard a lot about the pedestrian and bike safety and this intersection of Bronxdale Ave.

Here are some potential improvements. Are these the right improvements?

Where else in the neighborhood are these needed?



Comments

Comments

Comments

Comments

Parkchester -VanNest Remote Workshop Small Breakout Group - Room 2

Vibrant Communities

Vibrant communities relates to how we can plan for growth while celebrating who we are.

- Encourage the development of a mixed-use, pedestrian-friendly district around the future station
- 2. Encourage welcoming public connections throughout the neighborhood
- 3. Make new stations a part of the neighborhood
- 4. Create new open spaces and improve and better connect to existing ones
- Preserve existing housing and allow for new housing for a range of incomes and housing types
- 6. Promote fair transit-oriented development that benefits all residents
- 7. Support the area's diverse and growing immigrant communities
- 8. Make healthy food options available
- 9. Honor the area's history and promote public art
- 10. Plan for added demand for schools, police, fire service, and other basic services
- 11. Support aging in place

Vibrant Communities

As part of our remote open house, we asked participants to order study objectives based on their importance to them. Below were the top items identified:

Physical improvements

31% 1) Make it easier and more pleasant to walk and move throughout the neighborhood

25% 2) Create a walkable area with a mix of housing, retail and commercial uses around the station

15%3) Make new stations a part of the neighborhood

Policy improvements

45% 1) Preserve housing affordability for existing communities and grow new housing for all incomes and ages

19% 2) Ensure everyone can enjoy the benefits of new development around the station

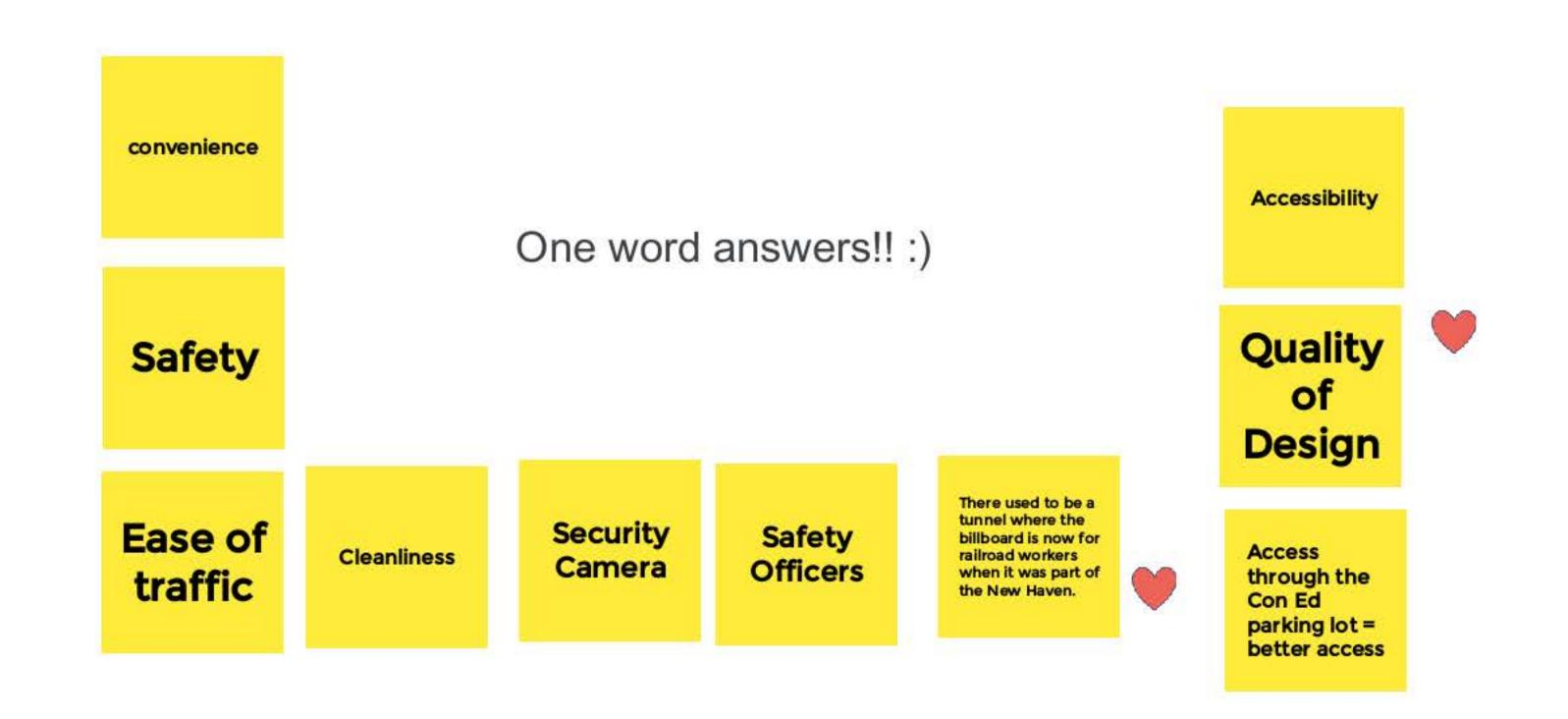
19%3) Make healthy food options available

Parkchester/Van Nest Station Area Overview

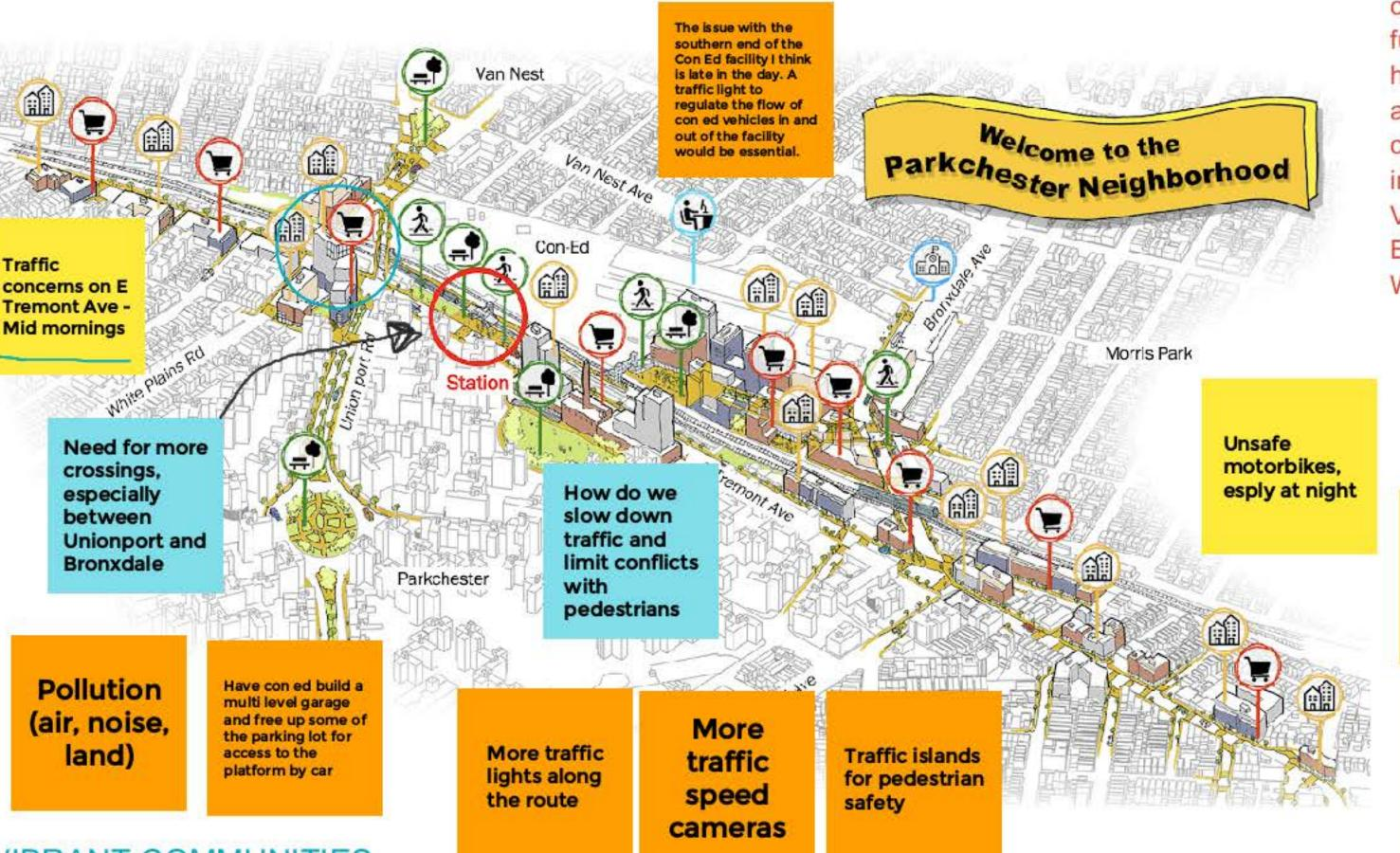


Quick Ice breaker

What is the most important thing about this new service and station coming to Parkchester/Van Nest?



Encourage the development of a mixed-use, pedestrian-friendly district around the future station



The image on the left shows a vision for how the E Tremont Ave corridor might change in the future, including a mix of retail, housing, parks improvements, and better pedestrian connections. How well does this image align with your vision for a Vibrant

E Tremont Ave in the future? What works? What's missing?

Pedestrian friendly streets - Retail stores Re Route BxM10 to stop there

Efficiency

Crowd Control

Local bus service time to arrival and departure of Metro-North service

Need to house ConEd vehicles or emergency vehicles to service customers

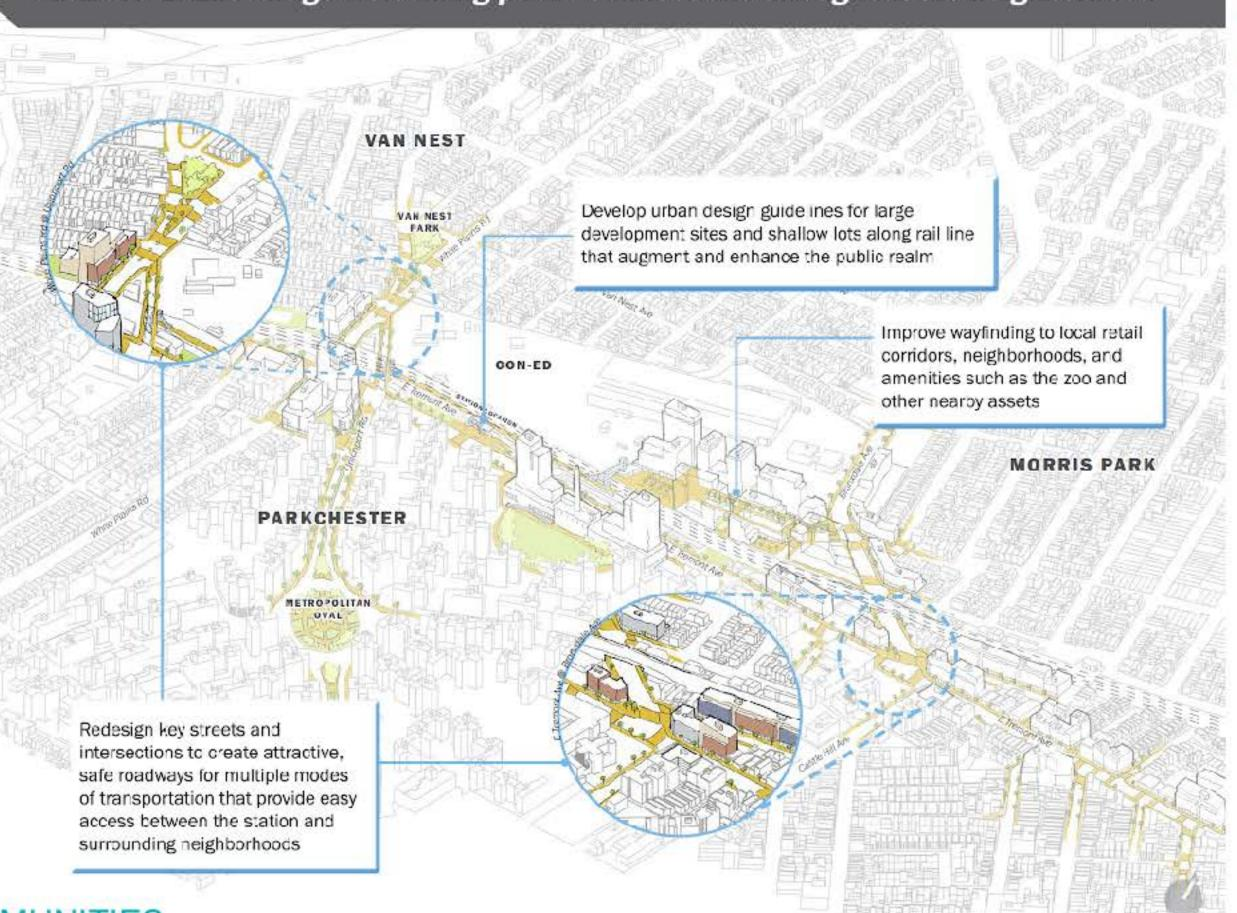
VIBRANT COMMUNITIES

Land Use and Placemaking

Public Realm

OBJECTIVE: Encourage welcoming public connections throughout the neighborhood

CHIEF THE THE PROPERTY AND THE PROPERTY



What are the most difficult parts of the neighborhood to navigate on foot or by bike today? What kinds of improvements might make it easier to move about?

N E-Tremont streets not preferred well

Parks and Open Space Open space and Connections

OBJECTIVE: Create new open spaces and improve and better connect to existing ones Identify opportunities to expand improve AN NEST upon existing open spaces Identify ways to improve links to existing public spaces, such as adecuate sidewalks VAN NEST and lighting, expansion of the bike network, and via signage and wayfinding Work with private owners of large sites to identify opportunities for new open space near the proposed station as sites redevelop DON-ED MORRIS PARK Identify opportunities for new sitting and resting areas in the community, such as via the city's City Bench program METROPOLITAN Work with Parkchester to identify PARKCHESTER opportunities to improve connections to parks and open spaces within the Parkchester development VIBRANT COMMUNITIES

What are parks and open spaces in your neighborhood in most need of?

How can parks and open spaces in your neighborhood better serve you and your neighbors?

Add comments here

How well does the image on the right align with your vision for a Vibrant E Tremont Ave in the future? What's good? What might you change?







Part of a successful station is making it feel like part of the neighborhood.

How well does this image correspond to your vision for E Tremont Ave in the future? What's good? What could be improved?



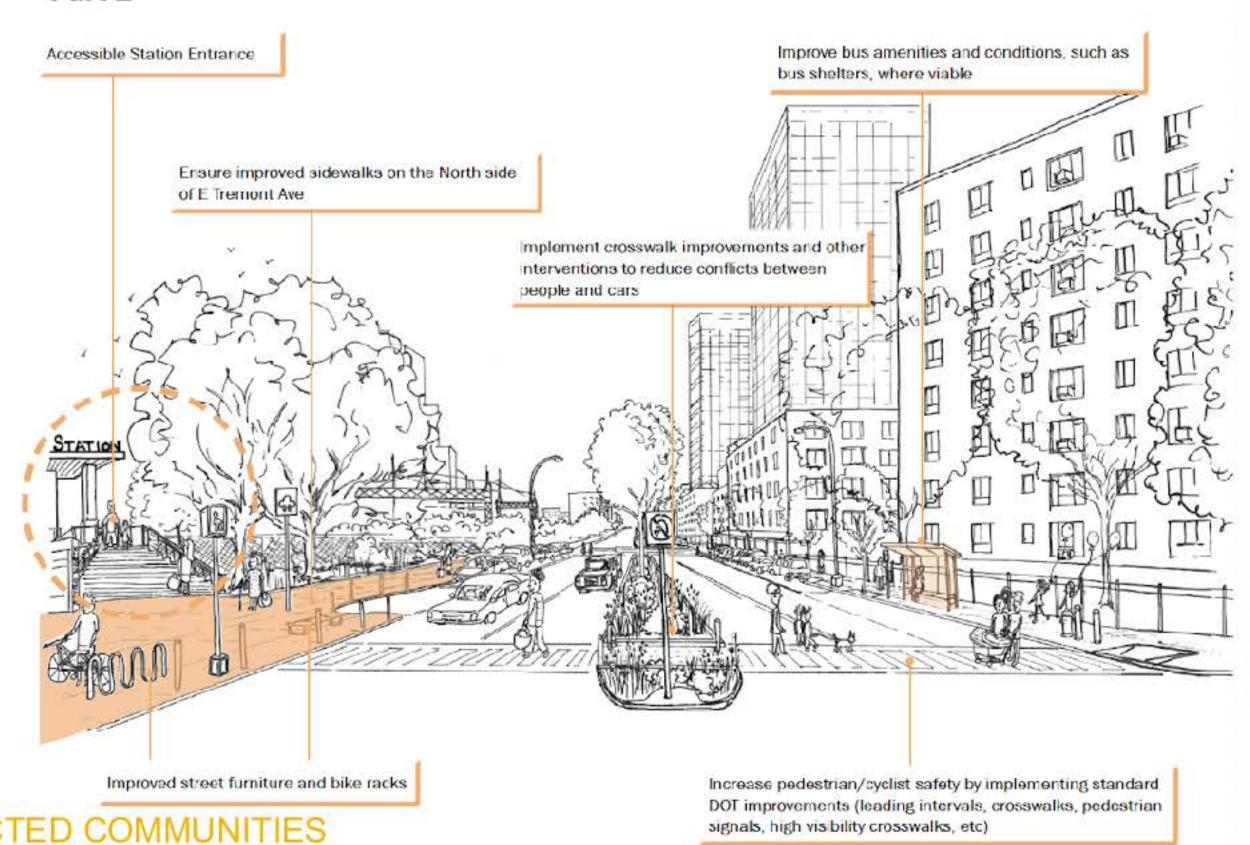


E Tremont Ave

Pedestrian and Bicycle Access Transit connections

OBJECTIVE: Ensure that major corridors are safe, well-lit, and offer pleasant pedestrian experiences

Part 2



What other improvements might help to make E Tremont Ave a more inviting corridor in the future?

Improve accessibility, with specific to wheelchairs

I would guess an elevator to get to the respective side of the platform if necessary.

Make all access ADA compliant

HIGHLIGHTS

Public Safety -Traffic conflicts

Accessibility

Connectivity

Pedestrian
Concerns wide sidewalk,
enhance
walkabality

Parking

Union Port Rd and E tremont Ave

Parkchester -VanNest Remote Workshop Small Breakout Group - Room 3

Working Communities

Working communities relates to focusing on growing jobs and connecting Bronxites to them.

44%

1.Connect Parkchester to major jobs hubs like Morris Park, Penn Station, and the region

34% 2.Ensure that Bronxites are aware of, qualified for, and connected to current and future job opportunities at area institutions and in the region

3.Understand the needs of existing small businesses and identify tools to support them

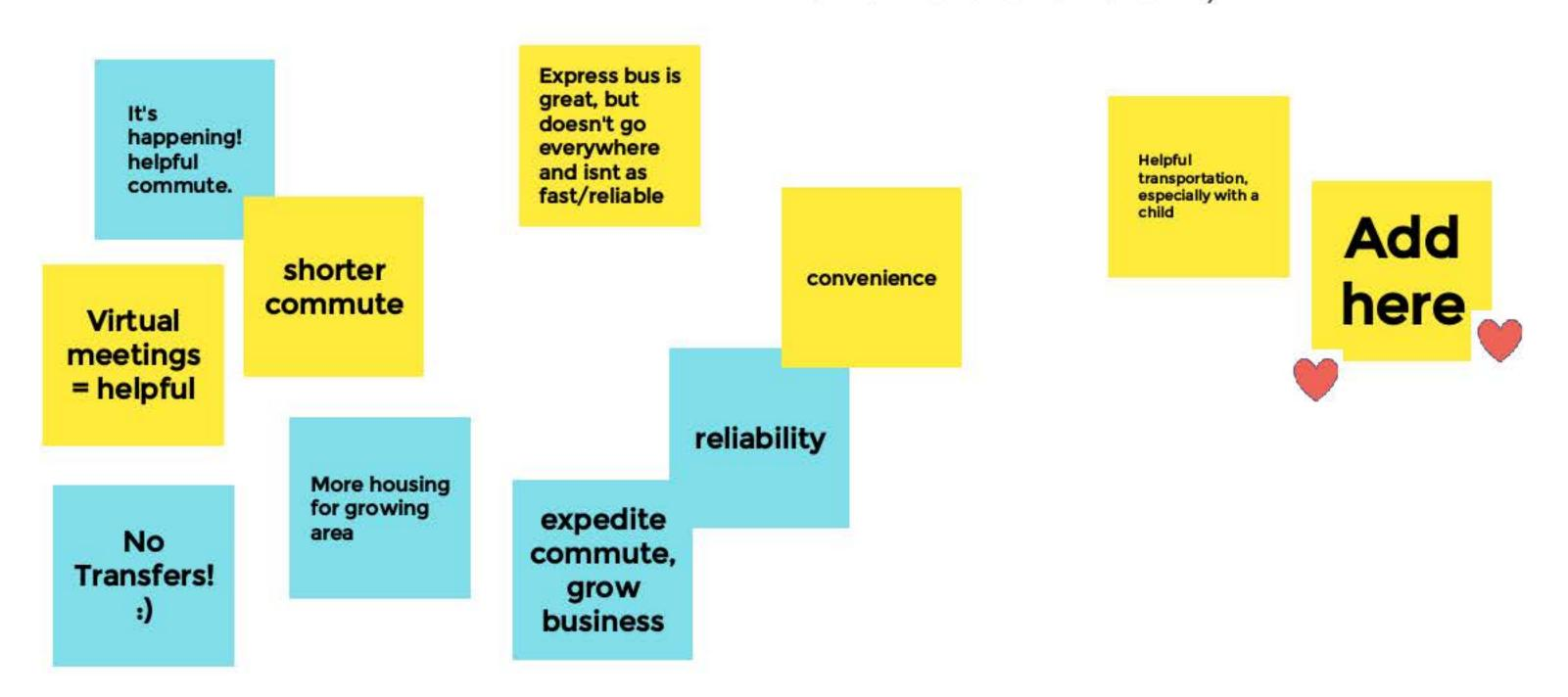
Parkchester/Van Nest Station Area Overview



Quick Ice breaker

What is the most important thing about this new service and station coming to Parkchester/Van Nest?

One word answers!!:)



Jobs and Workforce

Most residents work in either the Bronx or Manhattan, commuting up to 46 minutes to reach their place of work.

Most of the workers are coming from the Bronx followed by Westchester County and Queens. Fewer people live and work in the neighborhood

Residents and workers are primarily employed in either health care, retail trades, or educational services

The median earnings for the top three industries

Ų,	Health Care & Social Assistance	Retail Trade	Educational Services
RESIDENTS	\$40,000 Median earnings (22% of total employment)	\$19,000 Median earnings (12% of total employment)	\$41,000 Median earnings (11% of total employment)
WORKERS	\$50,000 Median earnings (55% of total employment)	\$36,000 Median earnings (5% of total employment)	\$47,000 Median earnings (13% of total employment)

Jobs for Future : Lifesciences P&D Employment Statistics Data and EMSI data

Entry level medical and biological jobs pay between \$40K and \$50K

Training and certification programs enable advancement to technologist or supervisor positions with higher salaries upwards of \$100K

How do you think the new service will affect your decision about where to work and where to live?

(2.5hr commute to BK) helpful for going to jobs up north. (Schools are overcrowded, especially middle school), access to higher service jobs

What are the barriers to getting these jobs?

Does anyone here work in the local jobs centers?

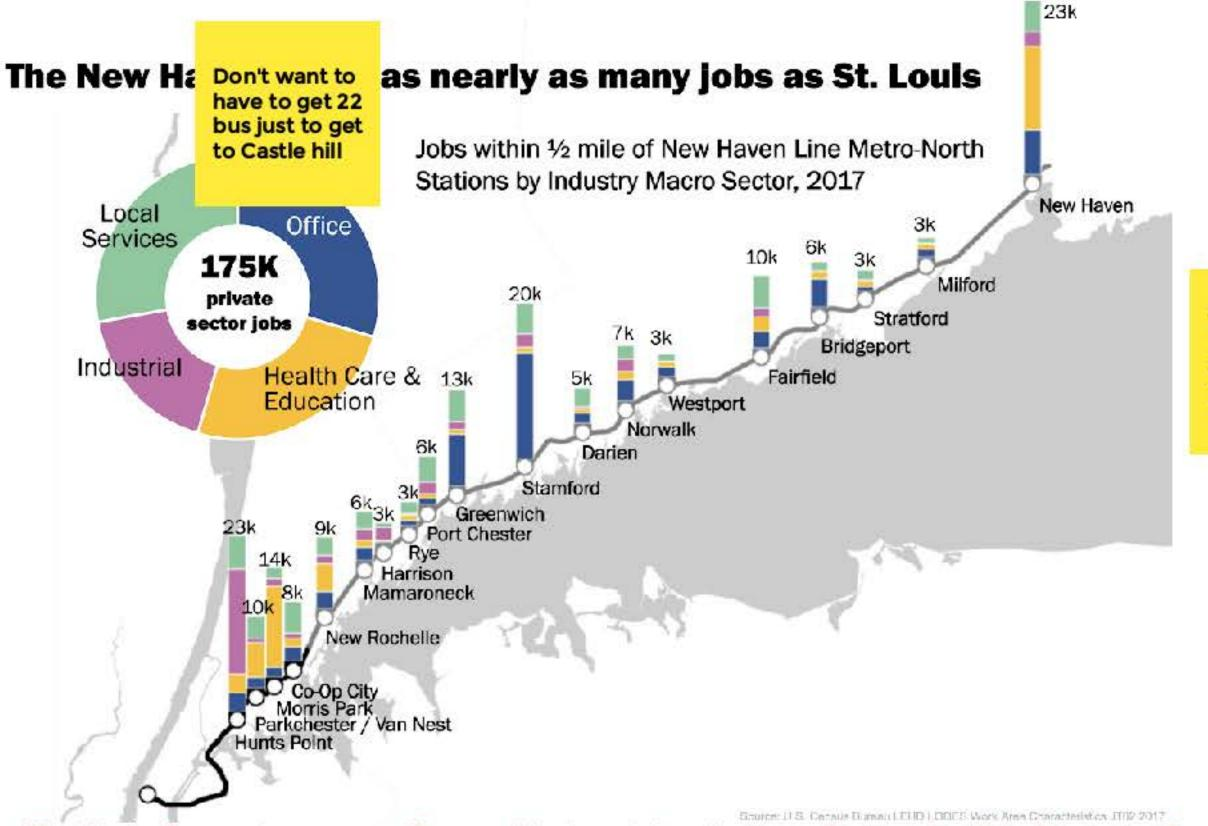
Local jobs can be limited, especially at local nonprofits

(training limited to retail and health care), need to help young population with more jobs

No parking!

Nonprofits mentioned in chat: Voices Unbroken https://www.voicesun broken.org/, PEP https://www.centerlig ht.org/pep

WORKING COMMUNITIES



What kinds of supports can ensure Bronx residents can take advantage of new regional jobs/job centers?

What other opportunities does new access open up for you and your family? My mom pre-retirement, used to work in the Connection to to relocate. **Blood Center at** Pelham Valhalla - took the more Parkway convenient to train up from move Fordham, then a shuttle bus Shorter to get to Valhalla, We used to have a Opportunities: then to get to Day trips for lot more transit Brooklyn! cycling and options for getting out of Westchester day trips, Putnam & the city Jersey/LI too here today commute to any of these jobs CCHICIO:

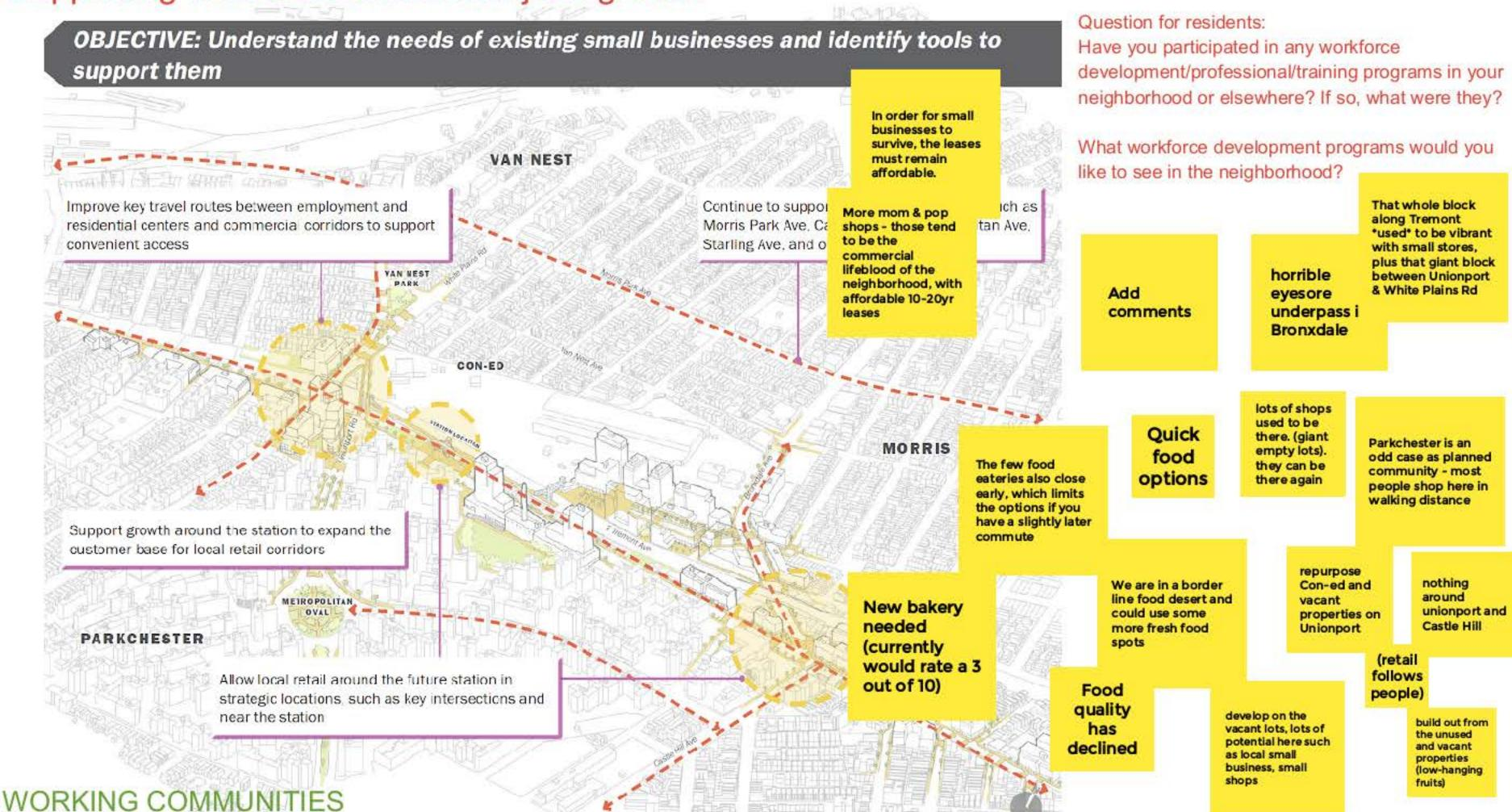
Does anyone here work at Hunts Point today? What might this mean for connections?

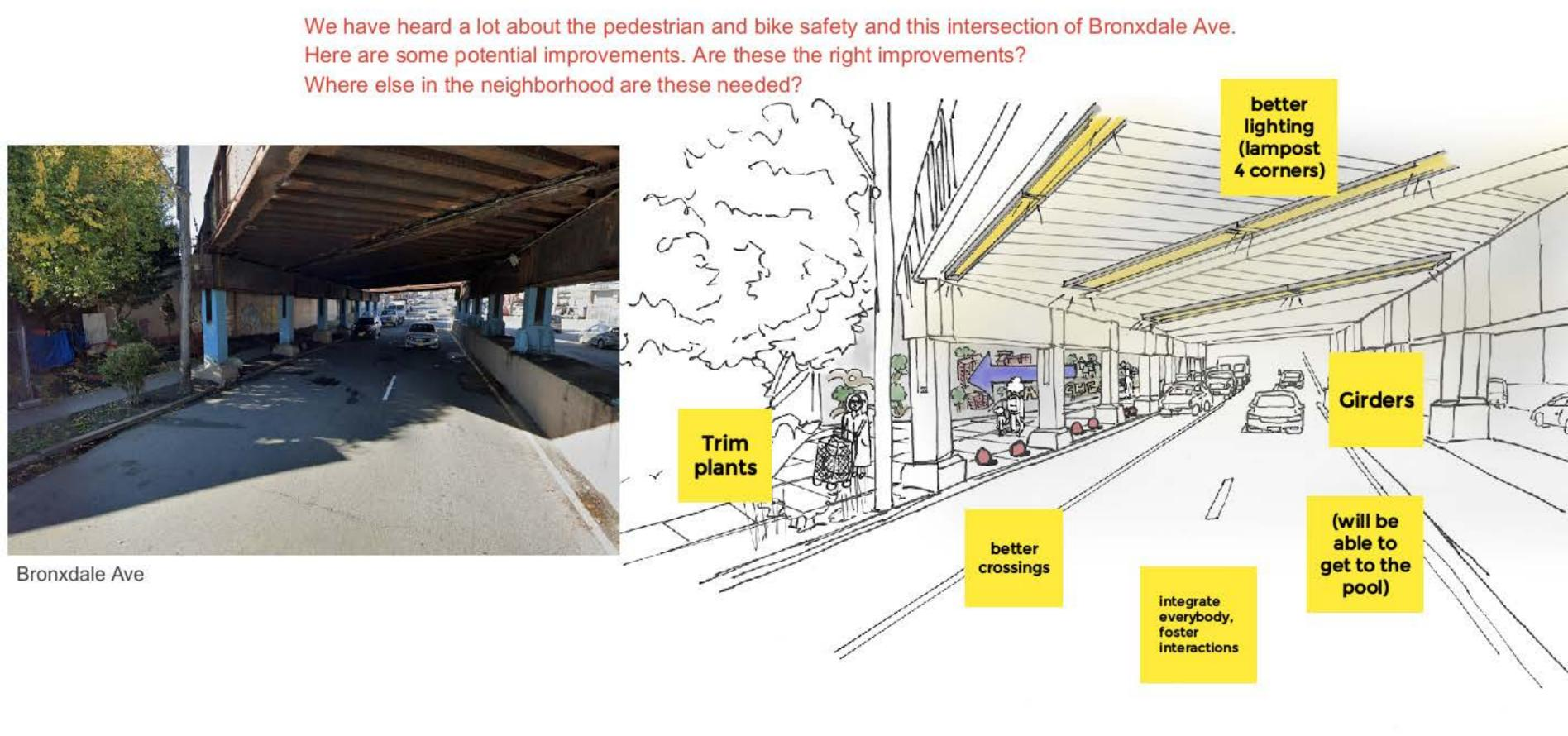


Add

Comments

Supporting local businesses and jobs growth





HIGHLIGHTS

