PARKCHESTER/VAN NEST STATION AREA CONNECTED COMMUNITIES



CONTENTS

1.VIBRANT COMMUNITIES

- A. LAND USE AND PLACEMAKING
- **B. STATION AREA AND ACCESS**
- C. PARKS AND OPEN SPACE
- D. HOUSING
- E. COMMUNITY RESOURCES

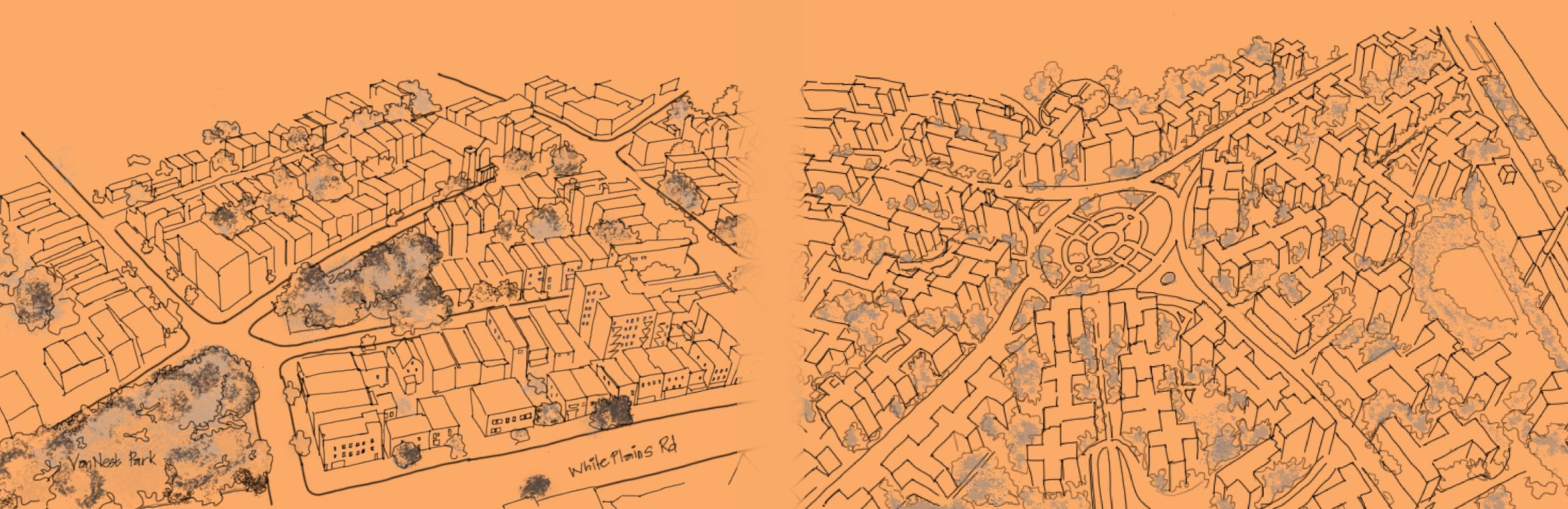
2.WORKING COMMUNITIES

- A. CONNECTING TO THE REGION
- **B. SUPPORTING LOCAL BUSINESSES AND JOBS GROWTH**
- C. JOB PREPAREDNESS

3.CONNECTED COMMUNITIES

- A. VEHICULAR ACCESS
- **B. PEDESTRIAN AND BICYCLE ACCESS**

Connected Communities, which relates to how people get around the neighborhood, the city and the region



PLANNING WORK IN PANDEMIC

COVID-19 has changed the world. The Bronx has been particularly affected, and our health and economy are suffering. As we continue to fight back COVID-19, we seek to make the City a hub for public health research, create high-quality jobs, and make New York the fairest city in America. New Metro North service in the Bronx can support economic recovery of the borough and the city in the wake of the pandemic, and station-area planning can bring much needed amenities and services to the neighborhoods of the East and South Bronx.

However, as the City and MTA face extreme financial challenges, stakeholders of all kinds -- elected officials, community residents, businesses, institutions - must continue to advocate for the regional rail stations and service to support New York City's recovery. The new stations can be critical to kickstarting the recovery of the borough and city's economy by thoughtfully and pro-actively planning for job growth, supporting existing commercial corridors, and working to get New Yorkers back to work in the Bronx, the city, or the wider region.

The draft recommendations shared in this remote open house are a first attempt at understanding how we move forward amidst the current health, social, and financial crises. Your guidance and feedback on the recommendations in the coming weeks will be fundamental to the plan's success as we seek to understand and respond to changing priorities during COVID.

Through the public planning process, you and your neighbors have already helped develop planning objectives that have only grown in importance as we confront COVID. These include:

- Create new or expanded open spaces where people can relax, play, and enjoy the outdoors. lacktriangle
- Help residents of the Bronx access opportunities for jobs in the borough, the city, and the region.
- Ensure affordable homes are available across the East and South Bronx.
- Help address longstanding health inequities, which have exacerbated the pandemic's impact on Bronxites, by working to reduce systemic barriers to good health. To address this we must plan for:
 - Access to transit that reduces reliance on automobile use and the pollution that comes with it.
 - Expanded healthy food options.
 - Convenient mixed-use neighborhoods that allow residents to accomplish their daily tasks within walking distance from home.

After you have viewed the recommendations, we encourage you to join the conversation, share your priorities, and provide your own guidance as a member of the community.



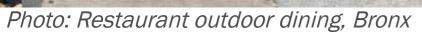




Photo: Food distribution center, Bronx

HOW TO READ THE RECOMMENDATION BOARDS?

1. NAVIGATION BAR:

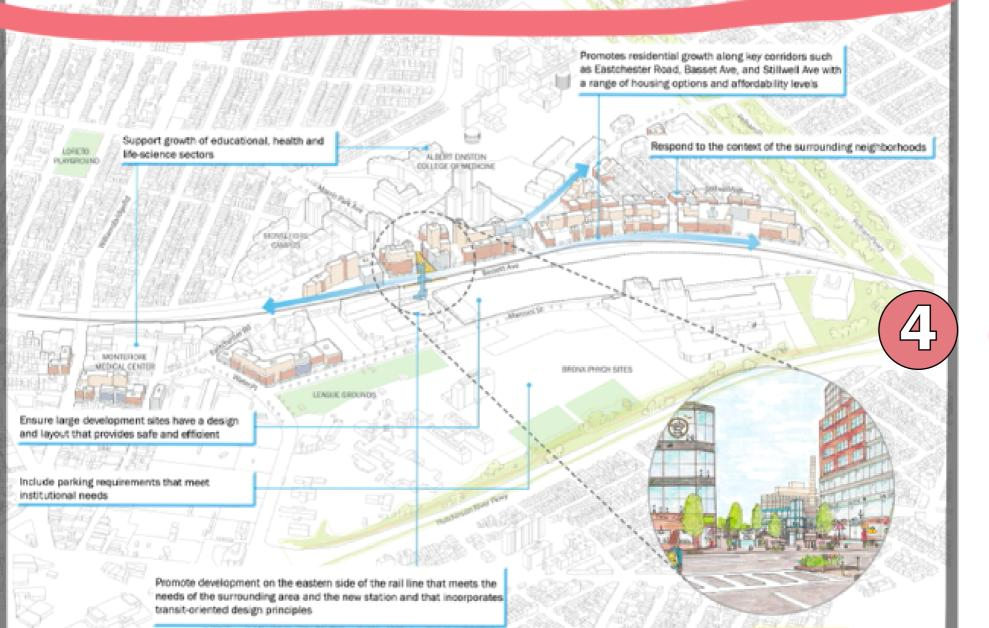
This text tells you where you are. For instance, this is the "Land Use and Placemaking: Neighborhood Center" category of the Vibrant Communities section.

3. OBJECTIVE:

The objectives state what we are trying to accomplish with each set of recommendations and are a response to the issue/ opportunity identified.

LAND USE AND PLACEMAKING | NEIGHBORHOOD CENTER

OBJECTIVE: Create a neighborhood center and sense of place around the new station that supports transit-oriented development as well as institutional and job growth Part 2



5. IMPLEMENTATION:

3

This section identifies how and by whom the above recommendations might be addressed

6. PROGRESS TO DATE:

2. ISSUE/OPPORTUNITY:

This text explains the issue or

opportunity to be addressed

by each set of objectives and

recommendations. These

came out of conversations

with the community.

4. RECOMMENDATIONS:

These are the

recommendations for how

to carry out the objective

identified above

This section identifies the progress to date the city has made, over the course of study, to advance certain recommendations.





7. SECTION TITLE:

This bar identifies which of the three major categories or recommendations (Vibrant Communities, Working Communities, or Connected Communities) you're in. Each of these categories is also associated with its own color (blue, purple, and orange, respectively)

ACRONYMS

HPD - Housing Preservation and Development DPR - Department of Parks and Recreation

DOT - Department of Transportation

MIH - Mandatory Inclusionary Housing **TOD - Transit Oriented Development**

BID - Business Improvement District

FDNY - Fire Department

NYPD - Police Department

DCLA - Department of Cultural Affairs

MTA - Metropolitan Transportation Authority

IMPLEMENTATION TOOLS

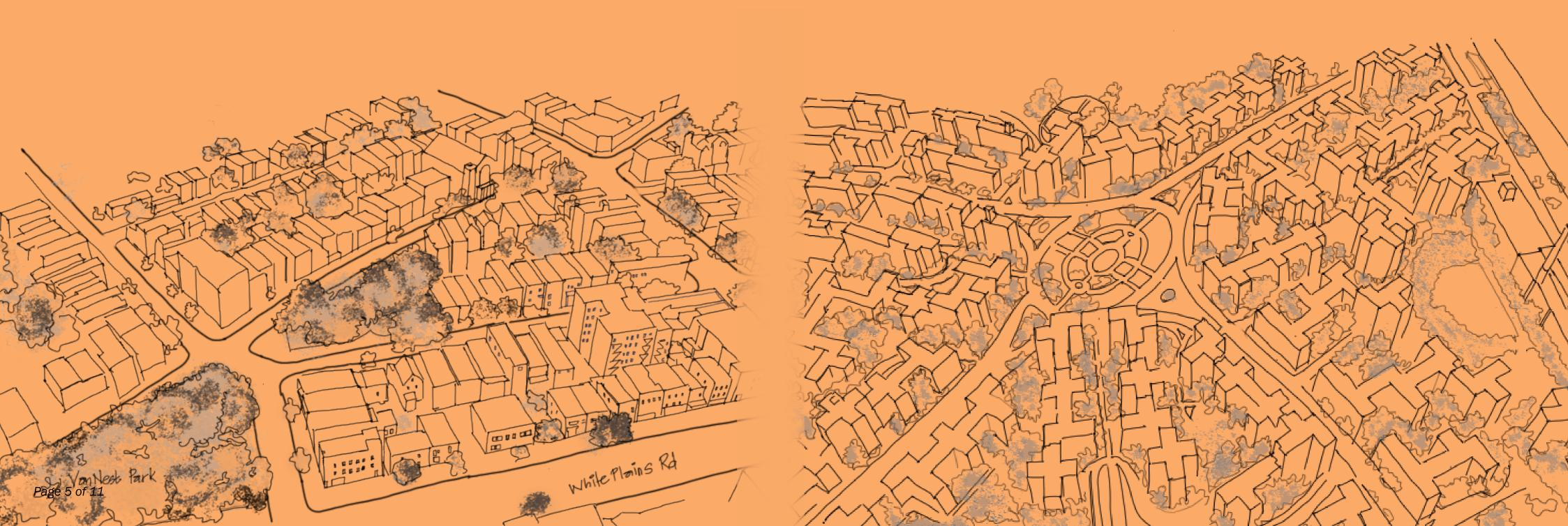
FEMA - Federal Emergency Management Agency

ZCFR - Zoning for Coastal Flood Resiliency

CONNECTED COMMUNITIES PARKCHESTER / VAN NEST

OBJECTIVES:

- 1. Address traffic circulation around the new station as the area continues to grow
- 2. Ensure that major corridors are safe, well-lit, and offer pleasant pedestrian experiences
- 3. Strengthen bike and walking connections to the station, transit, retail, and area campuses
- 4. Improve wayfinding to local retail corridors, neighborhoods, and amenities (zoo, libraries, etc.)



VEHICULAR ACCESS | E TREMONT AVE

Issue/Opportunity:

E Tremont Ave and other major corridors are busy and designed mainly for through car and truck traffic, but traffic circulation patterns will need to meet the needs of a growing transit corridor.

OBJECTIVE: Address traffic circulation around the new station as the area continues to grow Address current safety and circulation needs and adjust signal timing, including potential changes to both vehicular and pedestrian signal phases VAN NEST CON-ED **CON EDISON MORRIS PARK** PARKCHESTER Identify options for safe and efficient drop-off and pick-up within the station area and develop options for preferred vehicular circulation to and from the station based on station design and future growth Work with private developers along E Tremont Ave and Bronxdale Ave to design appropriate vehicular access that considers the station and circulation along E Tremont Ave

IMPLEMENTATION TOOLS

- Coordination of MTA station design and City station-area planning
- DOT interventions
- Vehicular signal timing adjustments
- Pedestrian signal adjustments
- City street mapping
- Rezoning to implement the goals of the Zoning Framework
- Conduct an environmental review of the growth expected from the rezoning actions per City Environmental Quality Review standards
- Increased enforcement of City traffic and parking laws

- Held series of interactive public meetings to seek input on circulation focused on East Tremont Avenue
- Drafted preferred circulation and pick-up and drop-off locations in coordination with MTA, DOT, and large property owners
- Identified potential improvements to East Tremont Avenue and created graphic renderings

VEHICULAR ACCESS | E TREMONT AVE

Issue/Opportunity:

E Tremont Ave and other major corridors are busy and designed mainly for through car and truck traffic, but traffic circulation patterns will need to meet the needs of a growing transit corridor.

OBJECTIVE: Address traffic circulation around the new station as the area continues to grow



Photo: Image from Van Nest Ave and Union Port road



Photo: Starling Ave

Considering current budget constraints, explore alternative funding options for the implementation of transportation improvements identified to support station development and station-area growth, such as through federal grants

Perform a parking analysis to understand existing parking, its usage, and any planned parking in order to inform future needs

Analyze current and projected future traffic and pedestrian patterns to identify improvements needed to prepare for station and growth

Support enforcement strategies related to illegal parking/traffic circulation with Community Boards and NYPD 43rd and 49th precincts

IMPLEMENTATION TOOLS

- Coordination of MTA station design and City station-area planning
- DOT interventions
- Vehicular signal timing adjustments
- Pedestrian signal adjustments
- City street mapping
- Rezoning to implement the goals of the Zoning Framework
- Conduct an environmental review of the growth expected from the rezoning actions per City Environmental Quality Review standards
- Increased enforcement of City traffic and parking laws

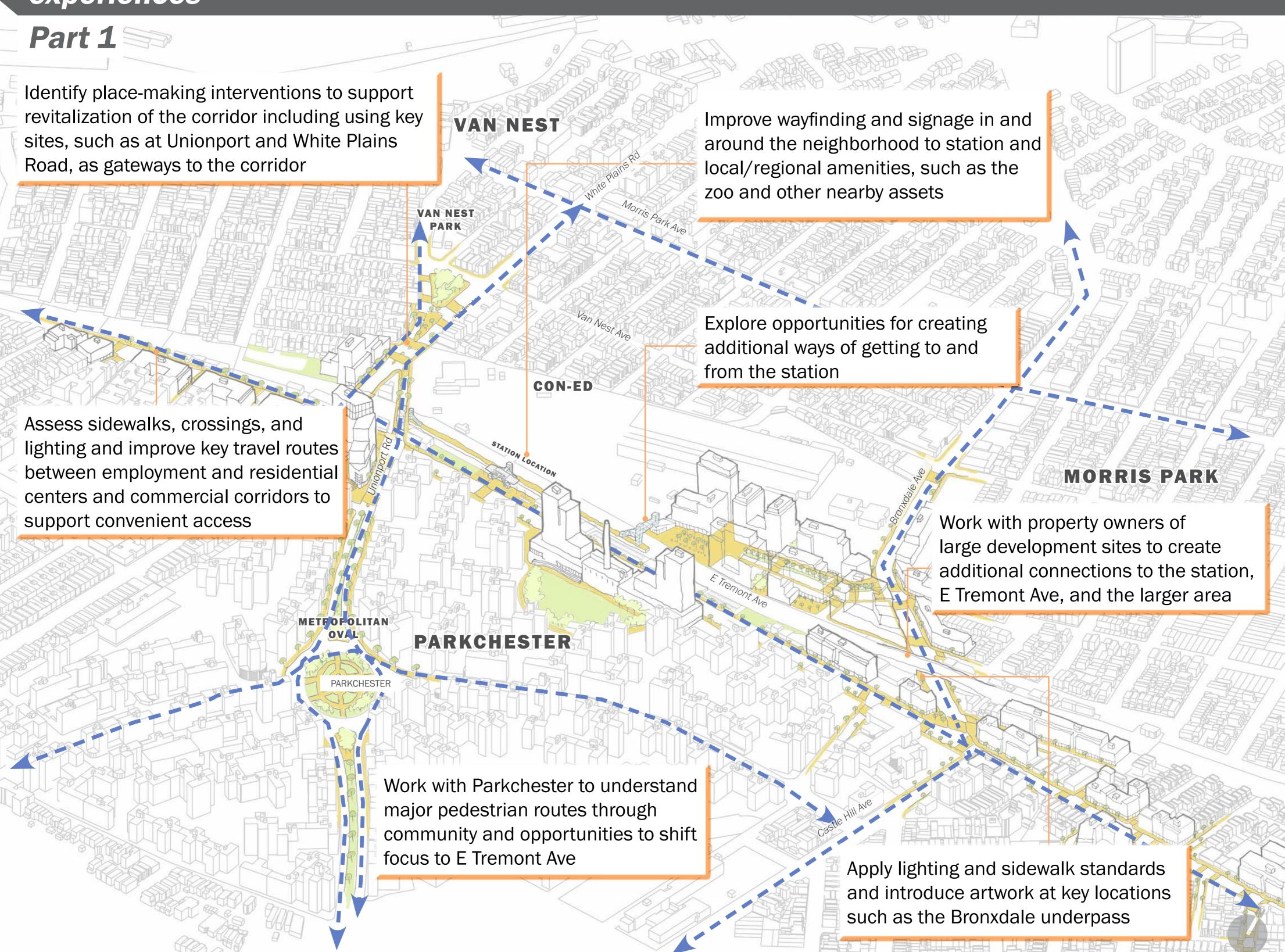
- Held series of interactive public meetings to seek input on circulation focused on East Tremont Avenue
- Drafted preferred circulation and pick-up and drop-off locations in coordination with MTA, DOT, and large property owners
- Identified potential improvements to East Tremont Avenue and created graphic renderings

PEDESTRIAN AND BICYCLE ACCESS | PEDESTRIAN PASSAGEWAYS

Issue/Opportunity:

E Tremont Ave is often uninviting for pedestrians. Bridge and underpass connections between Van Nest/Morris Park Avenue and East Tremont Avenue/Parkchester can also feel unwelcoming, which deters pedestrian use and activity. Addressing these issues will be the key to a successful station.

OBJECTIVE: Ensure that major corridors are safe, well-lit, and offer pleasant pedestrian experiences



IMPLEMENTATION TOOLS

- Coordinate MTA station design, City station-area planning and Amtrak
- DOT Street Design Manual
- WalkNYC
- City Bench
- DOT Art and Event Programming
- Pedestrian level lighting in new developments
- Work with potential large developments to identify opportunities for new connections that benefit the community

PLANNING TEAM PROGRESS TO DATE:

- Influenced preliminary station design by MTA that includes opportunities for additional station access points
- Held series of interactive public meetings to seek input on pedestrian access
- Developed renderings and preliminary design of key intersections with public and stakeholder input
- Engaged private property owners to create vision for large sites

CONNECTED COMMUNITIES

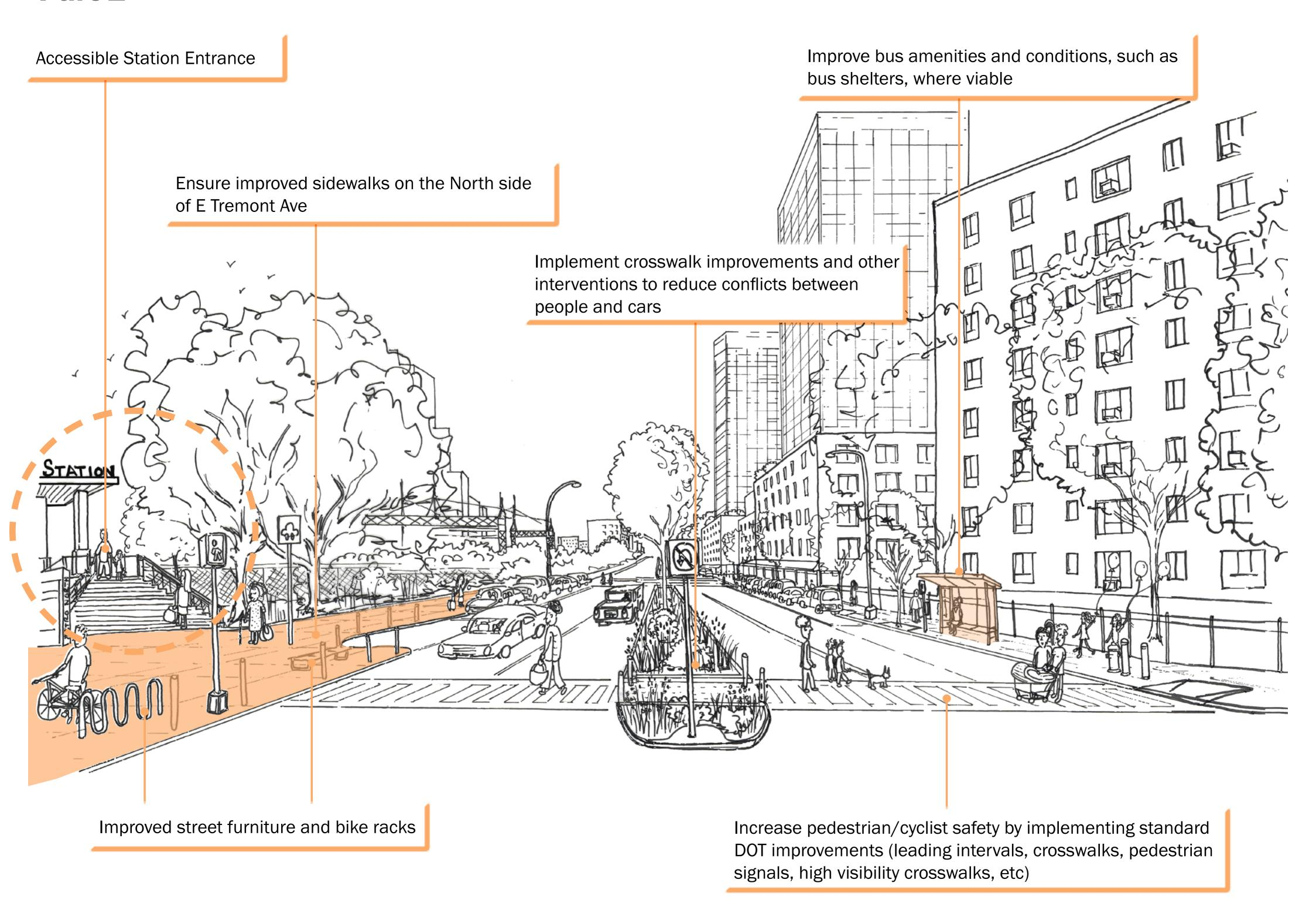
PEDESTRIAN AND BICYCLE ACCESS | TRANSIT CONNECTIONS

Issue/Opportunity:

E Tremont Ave is often uninviting for pedestrians. Bridge and underpass connections between Van Nest/Morris Park Avenue and East Tremont Avenue/Parkchester can also feel unwelcoming, which deters pedestrian use and activity. Addressing these issues will be the key to a successful station.

OBJECTIVE: Ensure that major corridors are safe, well-lit, and offer pleasant pedestrian experiences

Part 2



IMPLEMENTATION TOOLS

- Coordinate MTA station design, City station-area planning and Amtrak
- DOT Street Design Manual
- WalkNYC
- City Bench
- DOT Art and Event Programming
- Pedestrian level lighting in new developments
- Work with potential large developments to identify opportunities for new connections that benefit the community

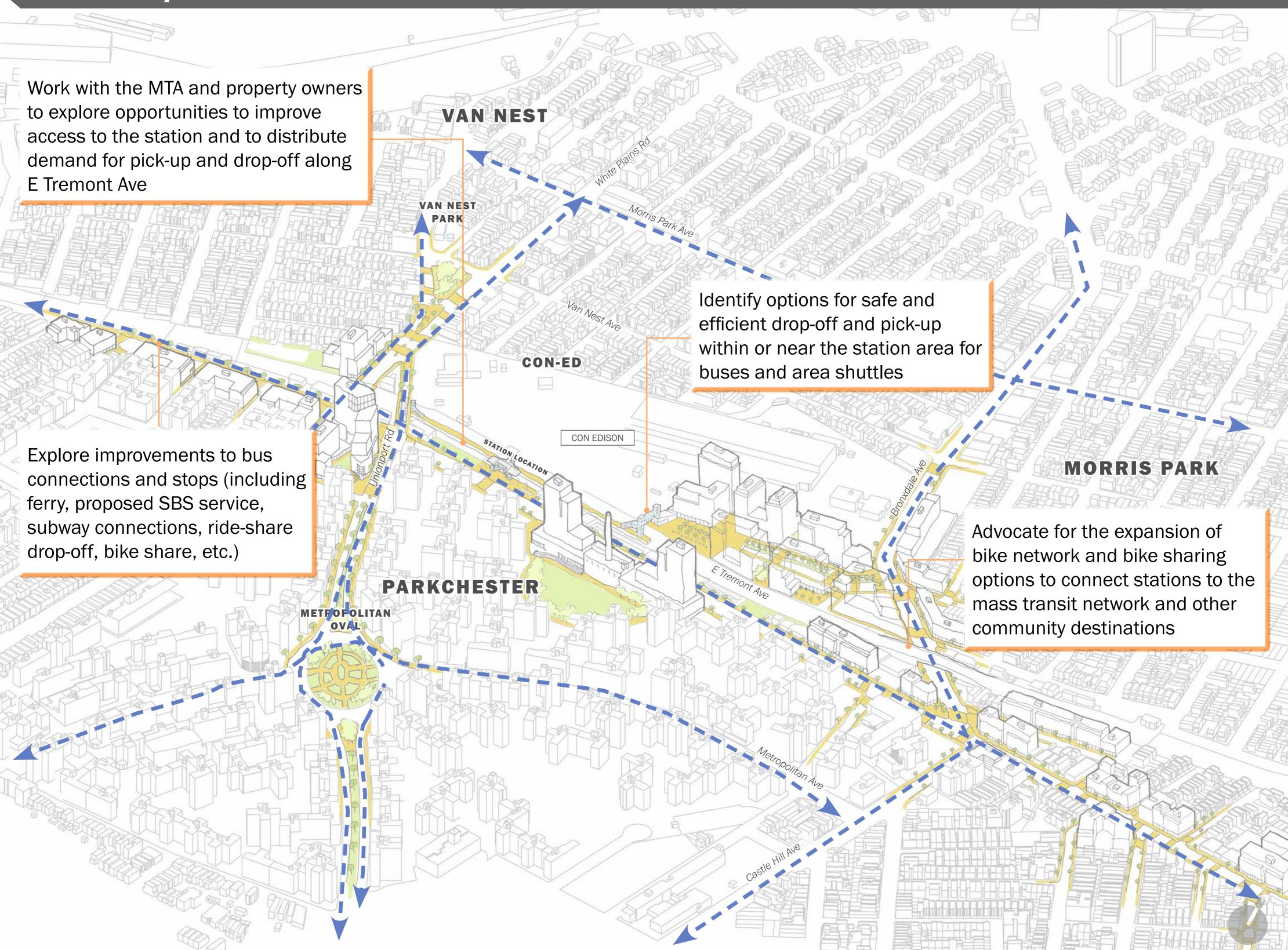
- Influenced preliminary station design by MTA that includes opportunities for additional station access points
- Held series of interactive public meetings to seek input on pedestrian access
- Developed renderings and preliminary design of key intersections with public and stakeholder input
- Engaged private property owners to create vision for large sites

PEDESTRIAN AND BICYCLE ACCESS | TRANSIT CONNECTIONS

Issue/Opportunity:

Barriers such as large industrial sites, the rail line itself, and limited crossings over the rail line limit access to the proposed station area from the Van Nest neighborhood. Additionally, Subways, buses, ferry and bike routes need strong coordination and connections to station area and local/regional amenities.

OBJECTIVE: Strengthen bike and walking connections to the station, transit, retail, and area campuses



IMPLEMENTATION TOOLS

- Coordinate MTA station design and City station-area planning
- MTA design work and guidelines
- DOT Street Design Manual and toolkit
- WalkNYC
- City street mapping
- Special zoning rules
- New York City Transit Bus Planning

- Held series of interactive public meetings to seek input on pedestrian access
- Coordinated with MTA, DOT, and large property owners to identify critical pedestrian improvements
- Influenced preliminary station design by MTA that includes opportunities for additional station access points

To voice your opinion on these recommendations, click here

To see how the study seeks to make Parkchester Van Nest a:

Working Community, <u>click here: [links to pdf]</u>
Vibrant Community, <u>click here: [links to pdf]</u>

To return to the Remote Open House, click here

