# CO-OP CITY STATION AREA



# PLANNING WORK IN PANDEMIC

COVID-19 has changed the world. The Bronx has been particularly affected, and our health and economy are suffering. As we continue to fight back COVID-19, we seek to make the City a hub for public health research, create high-quality jobs, and make New York the fairest city in America. New Metro North service in the Bronx can support economic recovery of the borough and the city in the wake of the pandemic, and station-area planning can bring much needed amenities and services to the neighborhoods of the East and South Bronx.

However, as the City and MTA face extreme financial challenges, stakeholders of all kinds -- elected officials, community residents, businesses, institutions - must continue to advocate for the regional rail stations and service to support New York City's recovery. The new stations can be critical to kickstarting the recovery of the borough and city's economy by thoughtfully and pro-actively planning for job growth, supporting existing commercial corridors, and working to get New Yorkers back to work in the Bronx, the city, or the wider region.

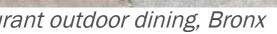
The draft recommendations shared in this remote open house are a first attempt at understanding how we move forward amidst the current health, social, and financial crises. Your guidance and feedback on the recommendations in the coming weeks will be fundamental to the plan's success as we seek to understand and respond to changing priorities during COVID.

Through the public planning process, you and your neighbors have already helped develop planning objectives that have only grown in importance as we confront COVID. These include:

- Create new or expanded open spaces where people can relax, play, and enjoy the outdoors. lacktriangle
- Help residents of the Bronx access opportunities for jobs in the borough, the city, and the region.
- Ensure affordable homes are available across the East and South Bronx.
- Help address longstanding health inequities, which have exacerbated the pandemic's impact on Bronxites, by working to reduce systemic barriers to good health. To address this we must plan for:
  - Access to transit that reduces reliance on automobile use and the pollution that comes with it.
  - Expanded healthy food options.
  - Convenient mixed-use neighborhoods that allow residents to accomplish their daily tasks within walking distance from home.

After you have viewed the recommendations, we encourage you to join the conversation, share your priorities, and provide your own guidance as a member of the community.








Photo: Food distribution center, Bronx



# HOW TO READ THE RECOMMENDATION BOARDS?

### 1. NAVIGATION BAR:

This text tells you where you are.
For instance, this is the "Land Use and Placemaking: Neighborhood Center" category of the Vibrant Communities section.

Promotes residential growth along key corridors such

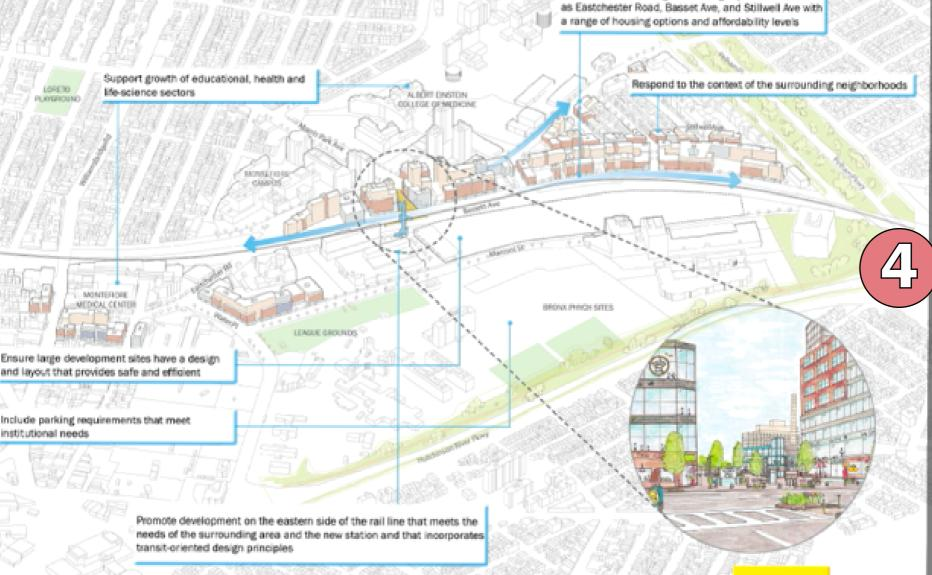
#### 3. OBJECTIVE:

The objectives state what we are trying to accomplish with each set of recommendations and are a response to the issue/opportunity identified.



OBJECTIVE: Create a neighborhood center and sense of place around the new station that supports transit-oriented development as well as institutional and job growth

Part 2



# 5. IMPLEMENTATION:

This section identifies how and by whom the above recommendations might be addressed

3

## 6. PROGRESS TO DATE:

2. ISSUE/OPPORTUNITY:

This text explains the issue or

opportunity to be addressed

by each set of objectives and

recommendations. These

came out of conversations

with the community.

4. RECOMMENDATIONS:

These are the

recommendations for how

to carry out the objective

identified above

This section identifies the progress to date the city has made, over the course of study, to advance certain recommendations.





### 7. SECTION TITLE:

This bar identifies which of the three major categories or recommendations (Vibrant Communities, Working Communities, or Connected Communities) you're in. Each of these categories is also associated with its own color (blue, purple, and orange, respectively)

### ACRONYMS

HPD - Housing Preservation and Development

DPR - Department of Parks and Recreation DOT - Department of Transportation

MIH - Mandatory Inclusionary Housing TOD - Transit Oriented Development

BID - Business Improvement District

FDNY - Fire Department

NYPD - Police Department

OCL A - Department of Cultural At

DCLA - Department of Cultural Affairs MTA - Metropolitan Transportation Authority

FEMA - Federal Emergency Management Agency

ZCFR - Zoning for Coastal Flood Resiliency

# CONTENTS

# 1.VIBRANT COMMUNITIES

- A. LAND USE AND PLACEMAKING
- **B. STATION AREA AND ACCESS**
- C. COMMUNITY RESOURCES

# 2.WORKING COMMUNITIES

- A. CONNECTING TO THE REGION
- **B. JOB PREPAREDNESS**

# 3.CONNECTED COMMUNITIES

- A. VEHICULAR ACCESS
- **B. PEDESTRIAN AND BICYCLE ACCESS**

Connected Communities, which relates to how people get around the neighborhood, the city and the region

# CONNECTED COMMUNITIES CO-OP CITY

## **OBJECTIVES:**

- 1. Address traffic circulation around the new station as Erskine Pl becomes an important drop-off/pick-up point
- 2. Strengthen bike and walking connections across Co-op City and the station, transit, retail, parks, and bike routes.
- 3.Improve wayfinding

# VEHICULAR ACCESS | ERKSINE AVE

## Issue/Opportunity:

Erskine PI today is not set up to handle large flows of vehicles

# OBJECTIVE: Address traffic circulation to and from the new station

Support enforcement strategies related to lillegal parking/traffic circulation



Analyze current and projected future traffic and pedestrian patterns to identify improvements needed to prepare for station

Evaluate opportunities for adjusting area bus routes to better connect to new station

Identify options for safe and efficient drop-off and pick-up within the station area and develop options for preferred vehicular circulation to and from the station based on station design

CO-OP CITY SECTION 5

Address safety and circulation needs, particularly at the intersection of Erskine PI and De Reimer Ave

### **IMPLEMENTATION TOOLS:**

- Coordination of MTA station design and City station-area planning
- DOT interventions
  - Vehicular signal timing adjustments
  - Pedestrian signal adjustments
  - City street mapping
- Increased enforcement of City traffic and parking laws

## PLANNING TEAM PROGRESS TO DATE:

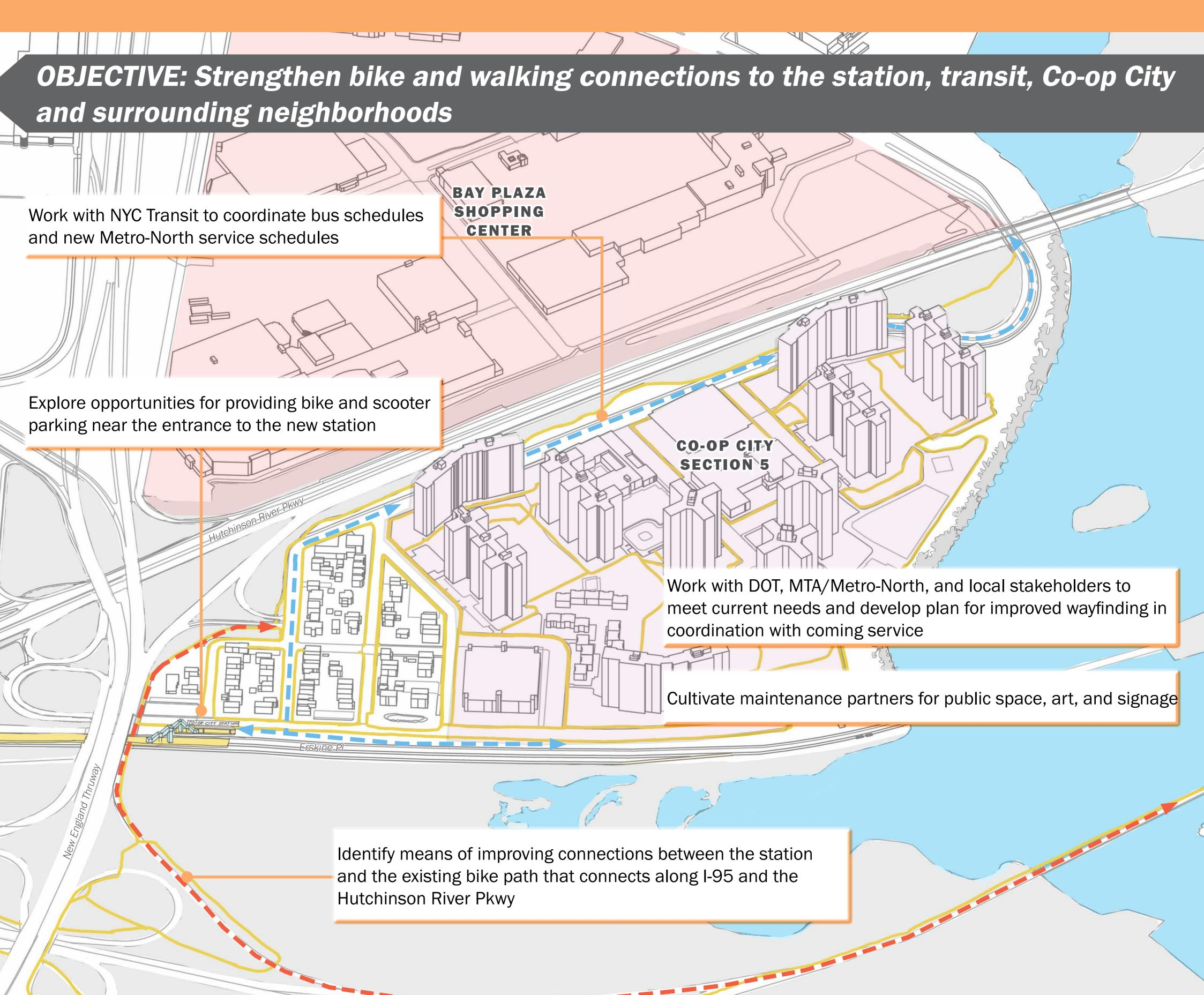
- Held series of interactive public meetings to seek input on circulation focused on East Tremont Avenue
- Drafted preferred circulation and pick-up and drop-off locations in coordination with MTA, DOT, and large property owners
- Identified potential improvements along Erskine Pl

DRAFT

# PEDESTRIAN AND BICYCLE ACCESS | TYING THE NETWORK TOGETHER

## Issue/Opportunity:

Bicycle connections to surrounding areas, such as City Island, should be adequately made to and from the new station



## **IMPLEMENTATION TOOLS:**

- Coordinate MTA station design and City station-area planning
- MTA design work and guidelines
- DOT Street Design Manual and toolkit
- WalkNYC
- City street mapping
- New York City Transit Bus Planning

## **PLANNING TEAM PROGRESS TO DATE:**

- Held series of interactive public meetings to seek input on pedestrian access, area amenities, and community assets
- Coordinated with MTA, DOT, and large property owners to identify critical pedestrian improvements
- Influenced preliminary station design by MTA that includes opportunities for additional station access points

**DRAFT** 

To voice your opinion on these recommendations, click here

To see how the study seeks to make Co-op City a:

Working Community, <u>click here: [links to pdf]</u>
Vibrant Community, <u>click here: [links to pdf]</u>

To return to the Remote Open House, click here

