


Atlantic Avenue Mixed Use Plan Working Groups Round Two Streets, Physical Infrastructure, and Open Space





May 22, 2023

AGENDA

1. Overview Meeting Objectives **2.** Table Introductions **3. Draft Community Priorities** Key Context 4. Survey **5. Table Discussion Community Priorities** Gallery Walk 6. Next Steps

Atlantic Avenue Mixed Use Plan

Council Member Crystal Hudson

DRADD CHEROKES



NYC DCP



MEETING **OBJECTIVES**

Today's Meeting Objectives

- **Share information** about the Atlantic Avenue Mixed Use Plan process, scope and timeline.
- Review, refine, and expand the draft **Community Priorities**

3





Council Member Crystal Hudson

NYC DCP



PRINCIPLES, GOALS AND EXPECTATIONS

Project Goals

Housing Affordability

Holistic Planning

Promoting Job Growth

Infrastructure and Capital Planning

Street Safety







Project Area: Neighborhood Context





What's in Our Community Plan **for Atlantic Avenue?**

Focus Area A

Streetscape, Physical Infrastructure, and **Open Space**

- Transportation + Street Safety
- Accessibility
- Green + Open Spaces
- Climate Change Mitigation + Resilience

Focus Area B

Economic Development, Human Capital, and Services

- Economic Development
- Job Creation + Training
- Schools and Childcare
- Libraries and Community Spaces
- City Services

Atlantic Avenue Mixed Use Plan Vision and Priorities


7



Focus Area C

Land Use, Density, and Housing

• Affordable Housing • Land Use + Zoning • Neighborhood Amenities

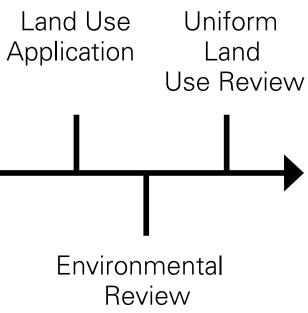




Planning Process

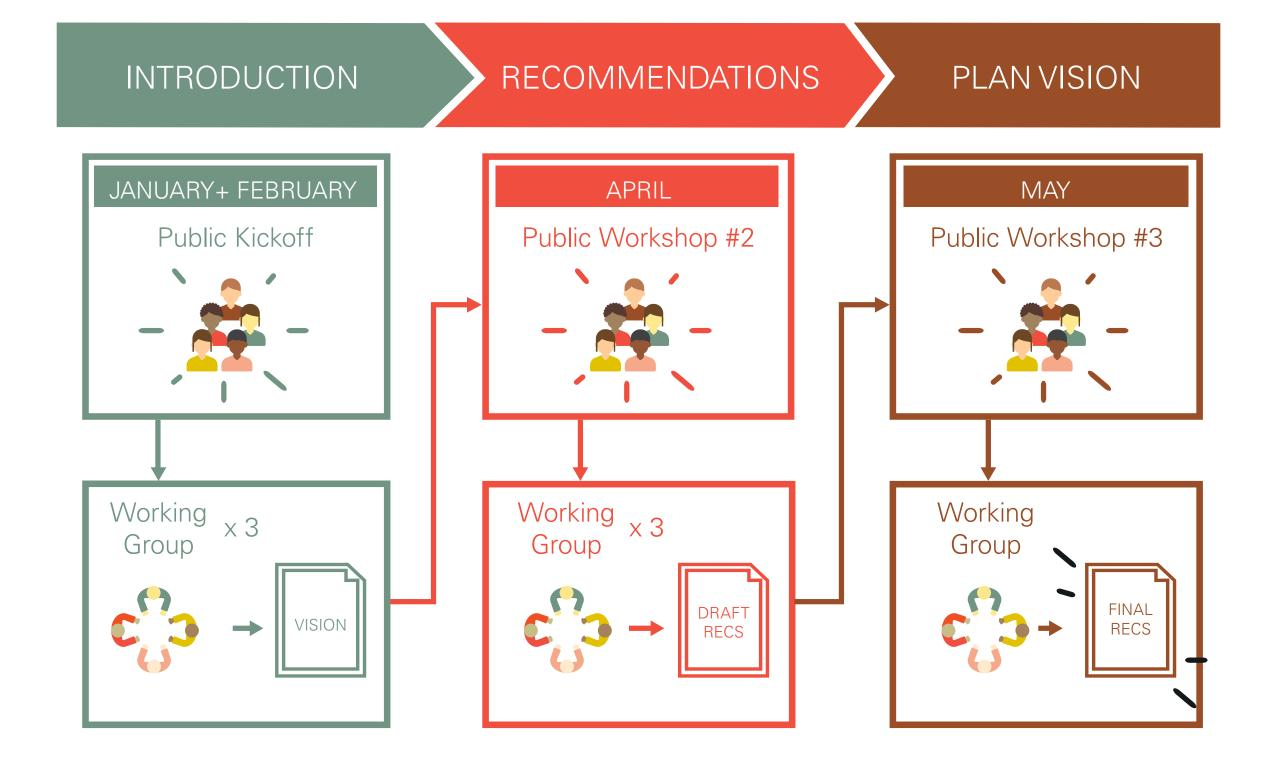






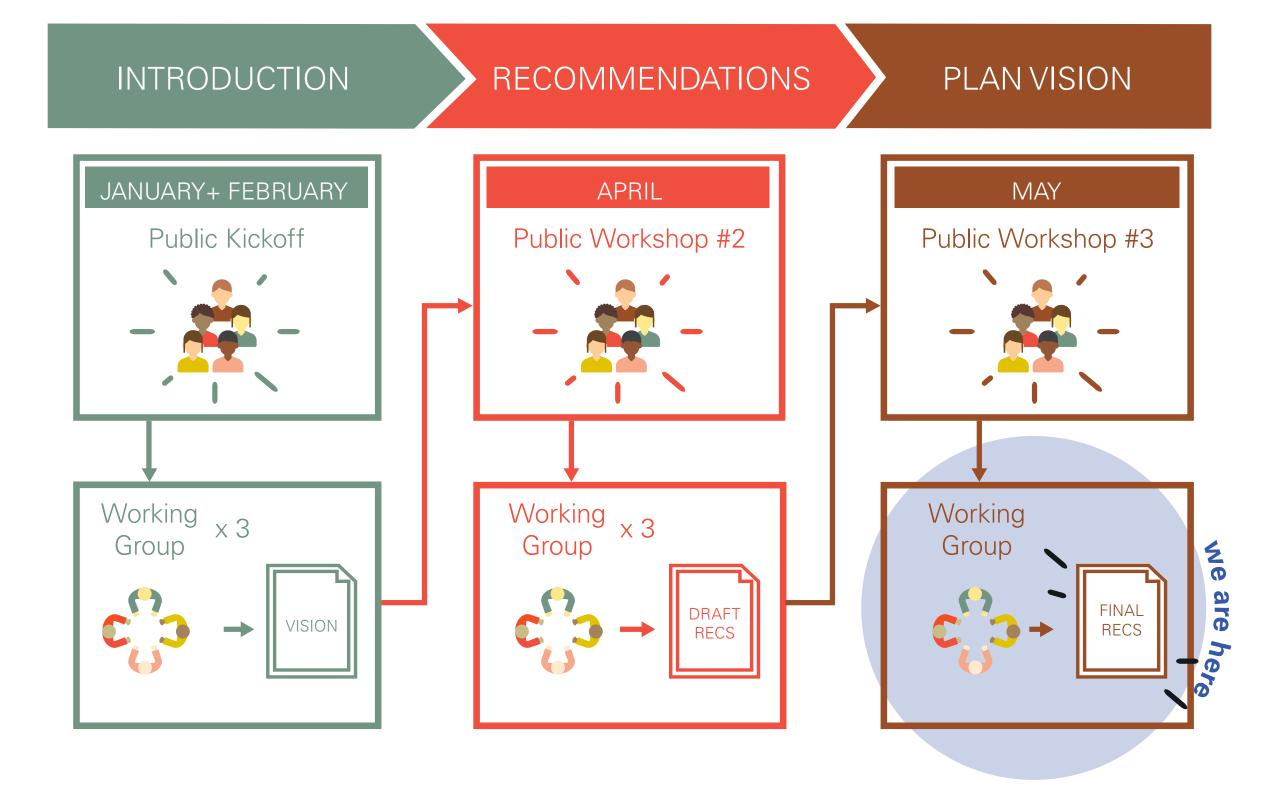


Process Timeline





Process Timeline





- AAMUP round two meetings took place in April
- 142 people joined us at three Working Group meetings and Open House Workshop
- The AAMUP's Community Priorities are based on the feedback collected there, are a first draft as we refine the plan's Community Recommendations

Round Two Working Groups and Open House Workshop











NYC DCP Council Member Crystal Hudson



Next Steps in the Process

JUNE:AAMUP Planning Process setsCommunity Recommendations

SUMMER -AUTUMN 2023

- Develop draft zoning framework
 - Hold scoping meetings to start environmental review
 - Advance community rec's
 - Start the land use application
- 2024: Land use application advances to Uniform Land Use Review Process (ULURP)

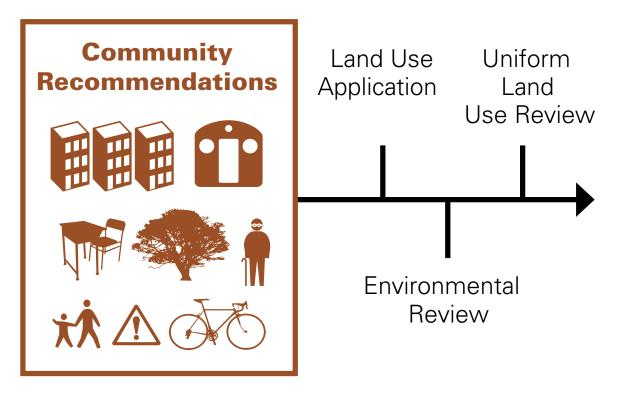




TABLE INTRODUCTIONS 2

13

Council Member Crystal Hudson

NYC DCP



TABLE DISCUSSIONS

Discussion Community Agreements

- Share the air time work together to make sure everyone gets a chance to speak
- Respect the diverse viewpoints and experiences **in the group** — together, we know a lot; alone, we won't know it all; Please keep an open mind
- Use "I" statements share from your own experience and avoid generalizations
- Check your negativity bias focus on constructive discussion instead of what you dislike




NYC DCP Council Member Crystal Hudson





lcebreaker

Describe a wide street in NYC that you think is well designed, and why





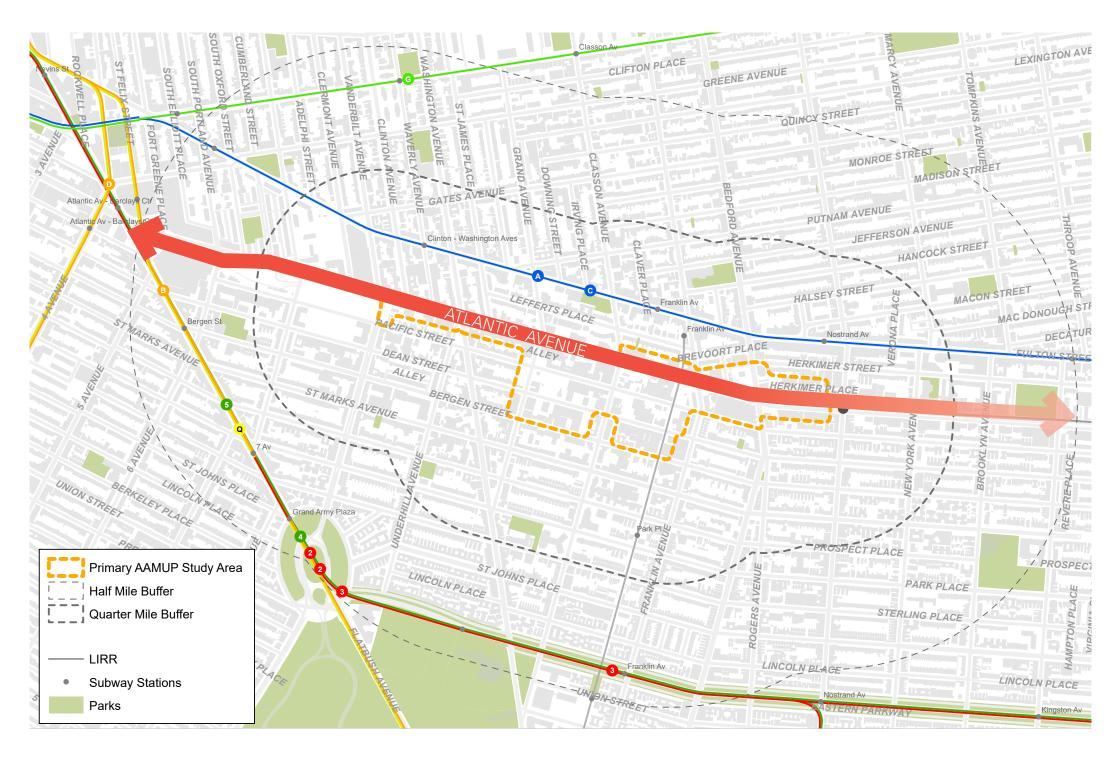


What are the current draft Community Priorities?



Community Priority 1: Redesign Atlantic Avenue

There is a community priority to comprehensively redesign Atlantic Avenue to improve safety and mitigate the effects of heavy vehicular and truck traffic



18

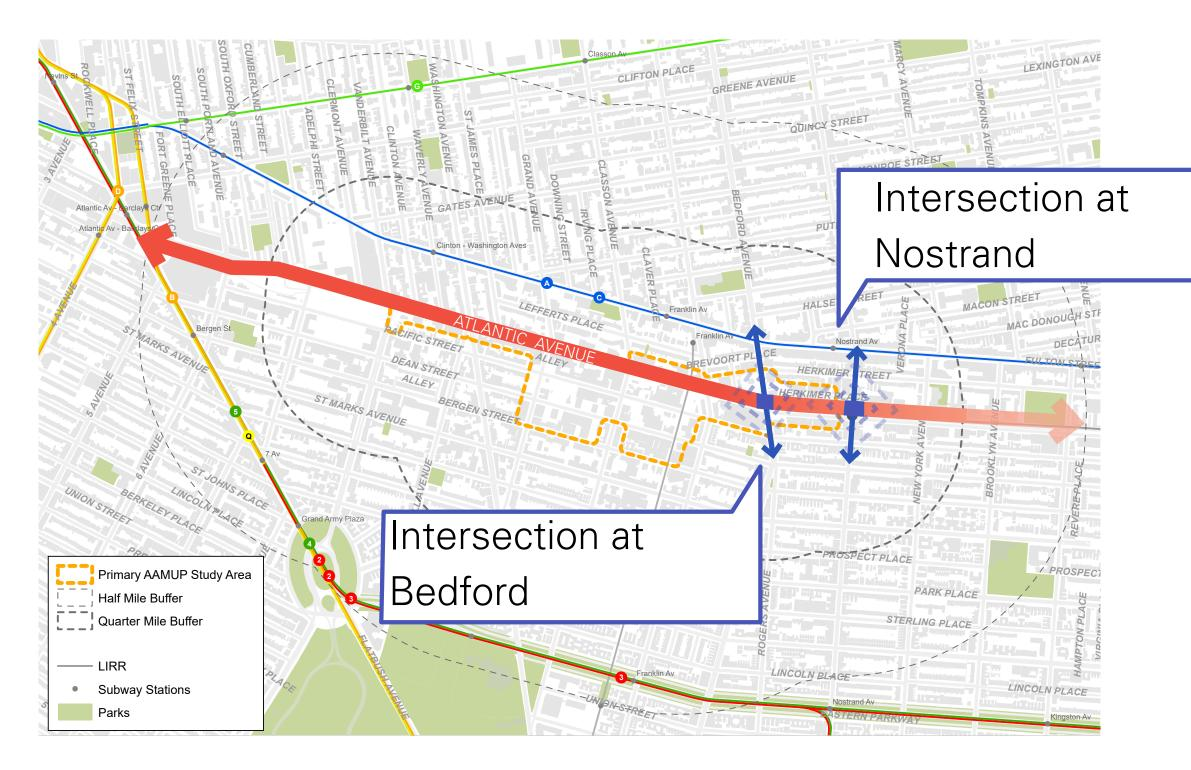
Council Member Crystal Hudson

NYC DCP



Community Priority 1C: Vision Zero Priority Intersections

There should be special attention and short-term safety interventions made to Vision Zero Priority Intersections at Bedford and Nostrand Avenues



19





Community Priority 1: Treatments to Redesign Atlantic Avenue



Crosswalk / Light Timing



Sidewalk Improvements



Daylighting



Priority Intersections



Road Diet



Safety Education



Lighting





Enforcement



Freight Solutions





Under LIRR



Community Priority 1: Atlantic Avenue in Section

- Atlantic Avenue has eight lanes for vehicles between Atlantic Avenue and Bedford Avenue
- 1 parking lane and 3 travel lanes in both directions
- There is a concrete central median

Image - between Grand and Classon



Typical Section near AAMUP Study Area



*measurements are approximate





Community Priority 1: Current Constraints

- Long Island Rail Road: train tracks beneath Atlantic Avenue prevent interventions like tree plantings in some locations
- **Truck Route:** Atlantic Avenue is an important through truck route and east-west vehicular connection



Vision Zero Priority Intersection: Nostrand Avenue at Atlantic Avenue

- Nostrand Avenue at Atlantic Avenue is a Vision Zero Priority Intersection
- From 2018-2022, there have been 55 vehicular crashes that resulted in injuries. They include injuries to 52 motorists, 22 pedestrians, and 7 cyclists
- One pedestrian, Dyral Brown, was killed in a crash with an SUV in October 2021





Vision Zero Priority Intersection: Bedford Avenue at Atlantic Avenue

- Bedford Avenue at Atlantic Avenue is a Vision Zero Priority Intersection
- From 2018-2022, there have been 60 vehicular crashes that resulted in injuries and death.
- Crashes caused injuries to 50 motorists, 10 pedestrians, and 15 cyclists.
- 1 pedestrian was killed during that time

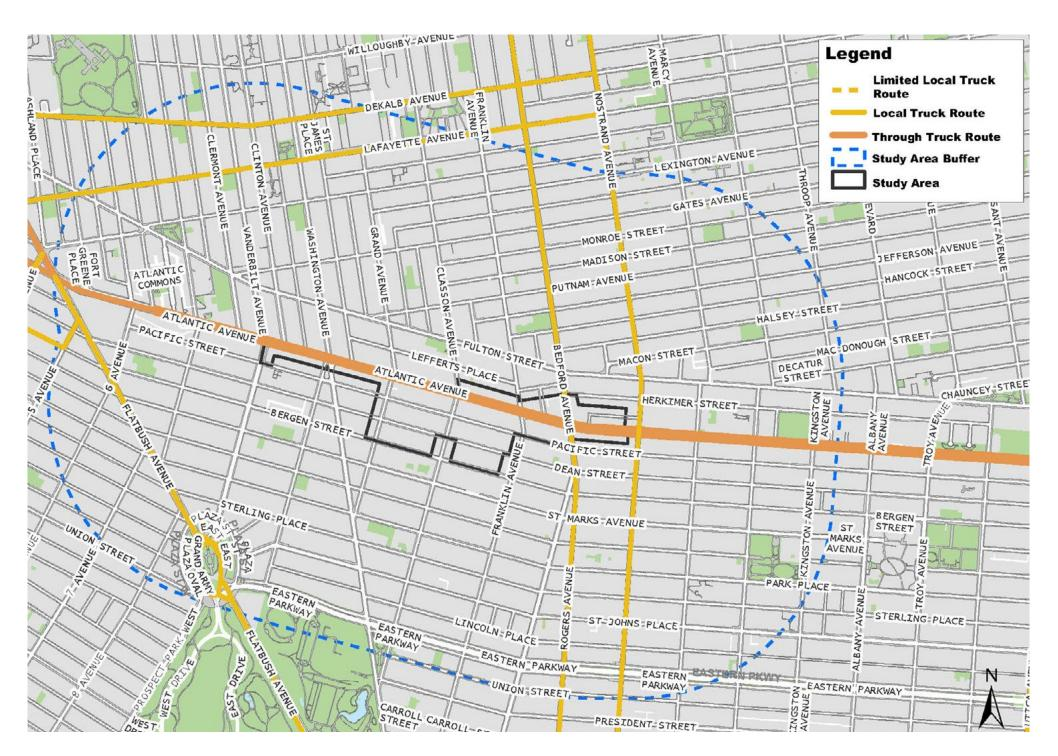






Atlantic Avenue Constraint: Local Truck Routes

- Atlantic Avenue is a critical east-west through truck route in Brooklyn
- 90% of freight in NYC is carried by truck

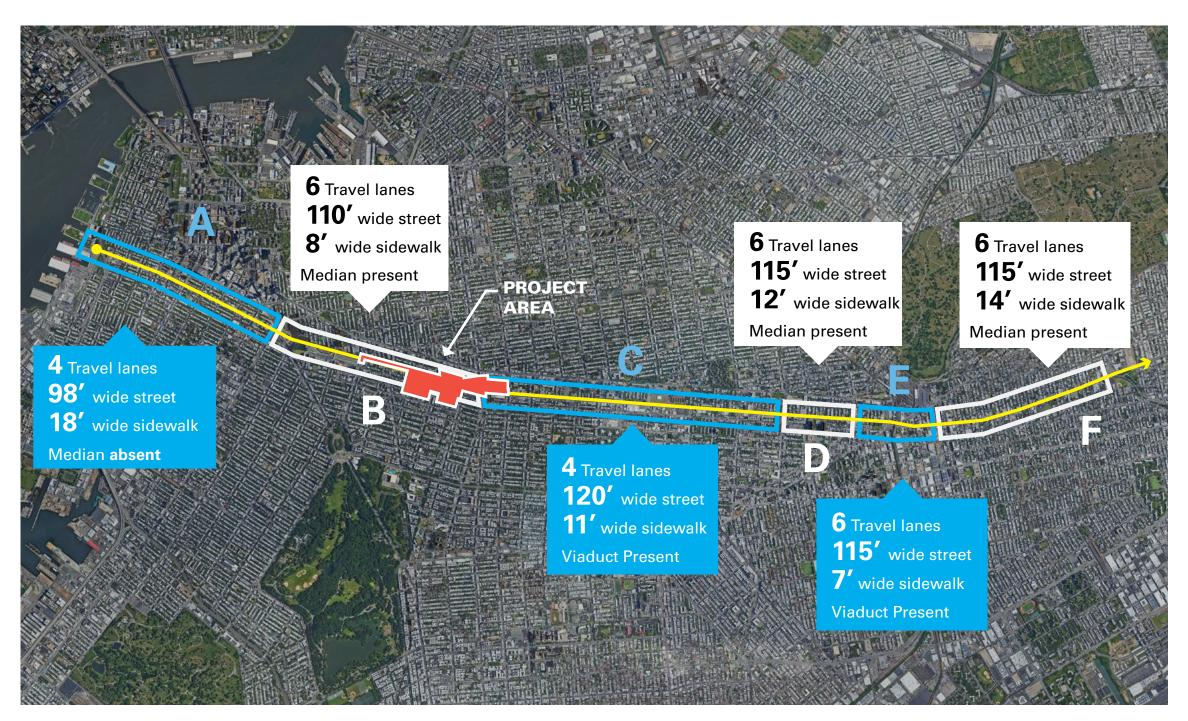






Studying a Road Diet on Altantic Avenue

The upcoming environmental review process will study the effects that changes to Atlantic Avenue would have on neighboring streets

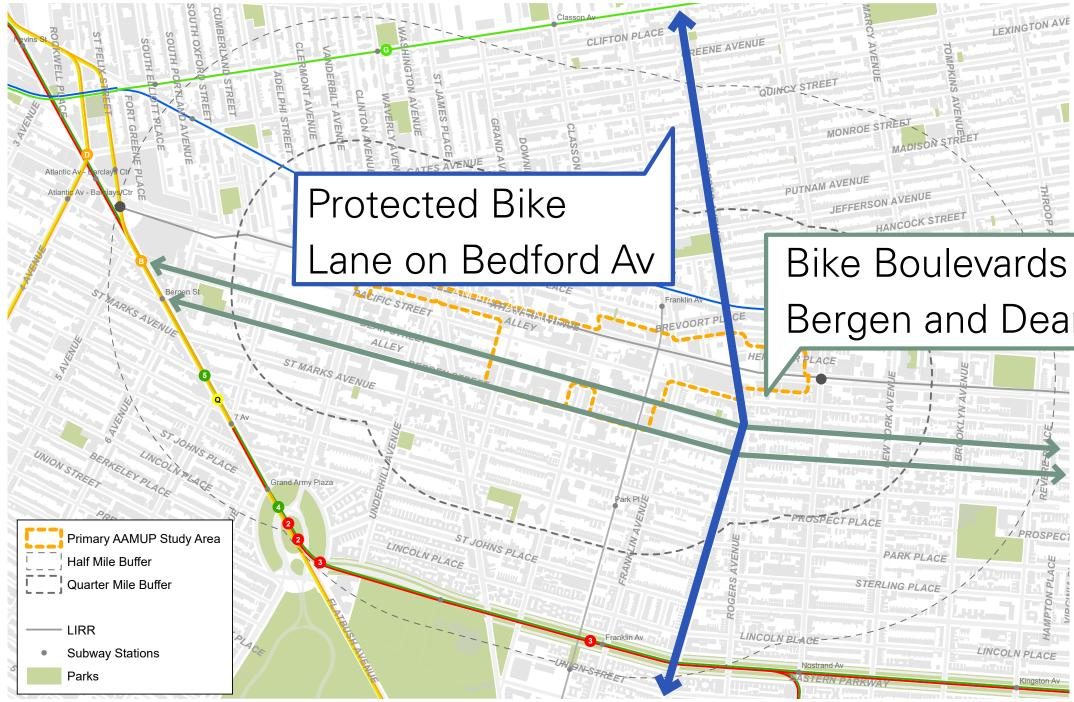


26



Community Priority 2: Improved Bicycle Travel

There is a community priority to improve bicycle travel in the area with safer bike routes and improved connectivity



Bike Boulevards on Bergen and Dean



Community Priority 2: Improved Bicycle Travel



Bike Boulevards on Bergen and Dean



Protected Bike Lane on Bedford Avenue



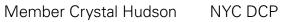
Community Priority 2: Dean Street in Section

Image - between Vanderbilt and Underhill



Typical Section near AAMUP Study Area

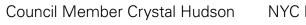






*measurements are approximate





Community Priority 2: Bergen Street in Section

Image - between Grand and Classon



Typical Section near AAMUP Study Area











Community Priority 2: Measures to Reducing and Calm Through Traffic

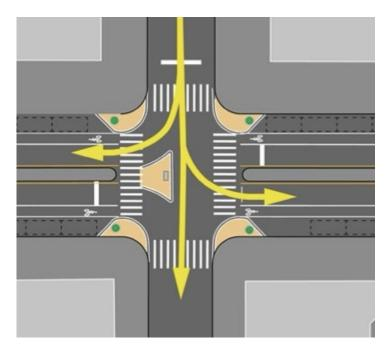


Diverters



Chicanes





Redirecting Traffic




Calm Corridor Design Elements

Calm Corridors are designed for travel by pedestrians and micro-mobility users.

- **Calms vehicular traffic** with design interventions
- Creates low-stress micro-mobility routes in a pedestrian-friendly environment
- Enhances conventional, shared and signed bicycle routes

Design elements include:

- **Route planning:** direct access to destinations
- Speed and traffic volume management: slow vehicle speeds and reduce vehicle volumes
- Signs, wayfinding, pavement markings easy to follow
- Street crossings: Safe and convenient crossings at major streets




32



NYC DCP Council Member Crystal Hudson



Traffic Calming Design Elements







Signal Timing




SIGNAL

Reducing Cut-Through Traffic



Diverting Traffic Off Residential Corridor









Mountable Diverter Island with Ped & Bike Crossings



Community Priority 2: Bedford Avenue Protected Bike Lane



3

Upgrade Bedford Ave conventional bike lane to a Protected Bike Lane between Dean St and Atlantic Ave

Upgrade Bedford Ave buffered conventional bike lane to a Protected Bike Lane between Atlantic Ave and Flushing Ave



- Jefferson Ave, Claver Pl to Broadway
- Hancock St, Broadway •

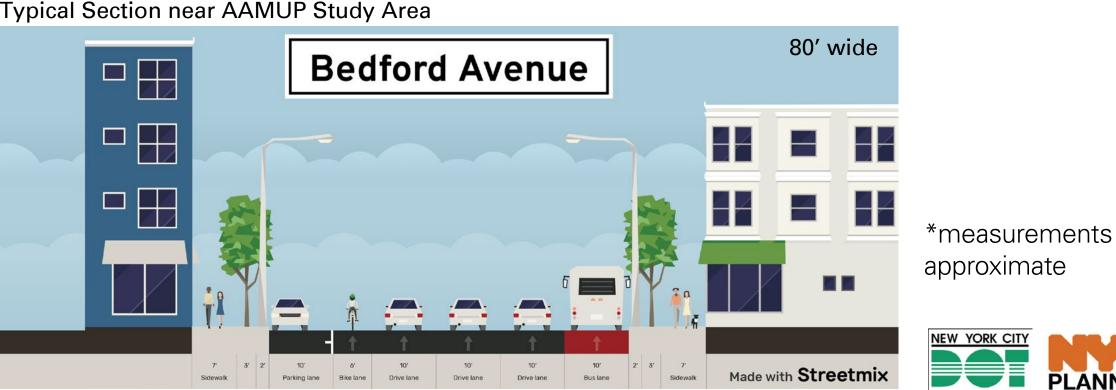


Community Priority 2: Bedford Avenue in Section

Image - between Dean and Pacific



Typical Section near AAMUP Study Area

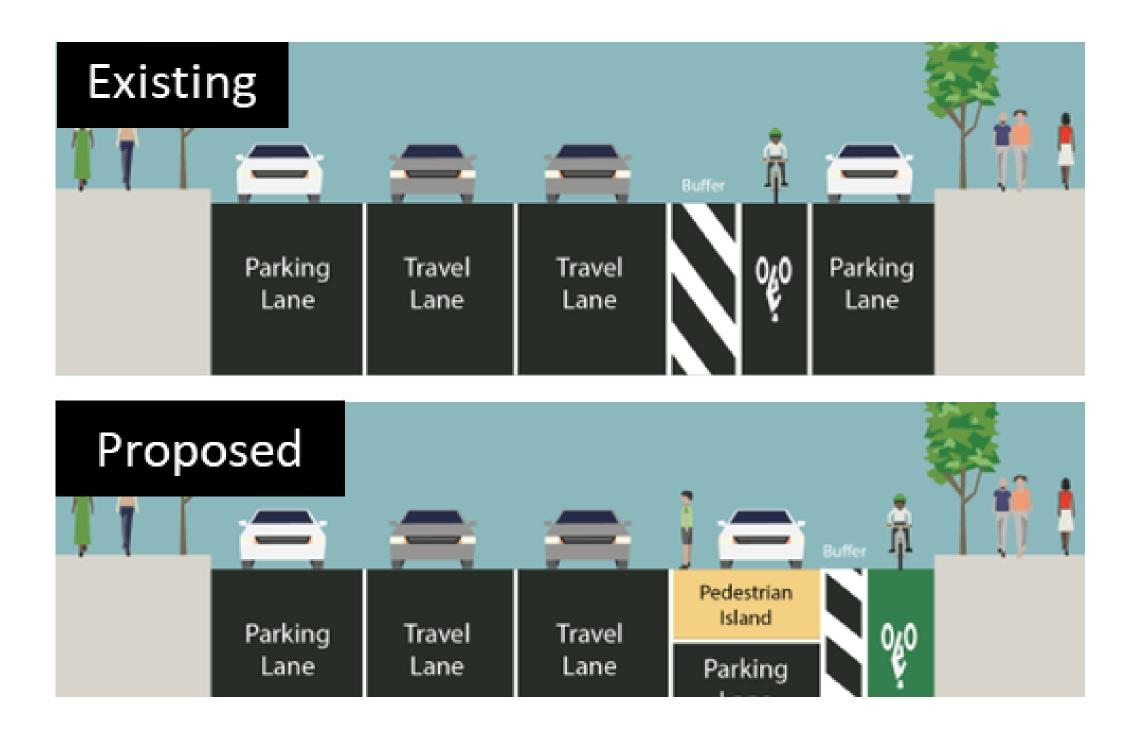




*measurements are

Community Priority 2: Bedford Avenue Protected Bike Lane

Bedford Avenue, Atlantic to Flushing Ave





Community Priority 3: Lowry Park Improvement and Expansion




Council Member Crystal Hudson

NYC DCP



Community Priority 3: Lowry Park Triangle





Community Priority 3: Lowry Park Improvement and Expansion



A Peaceful Park



Park Programming



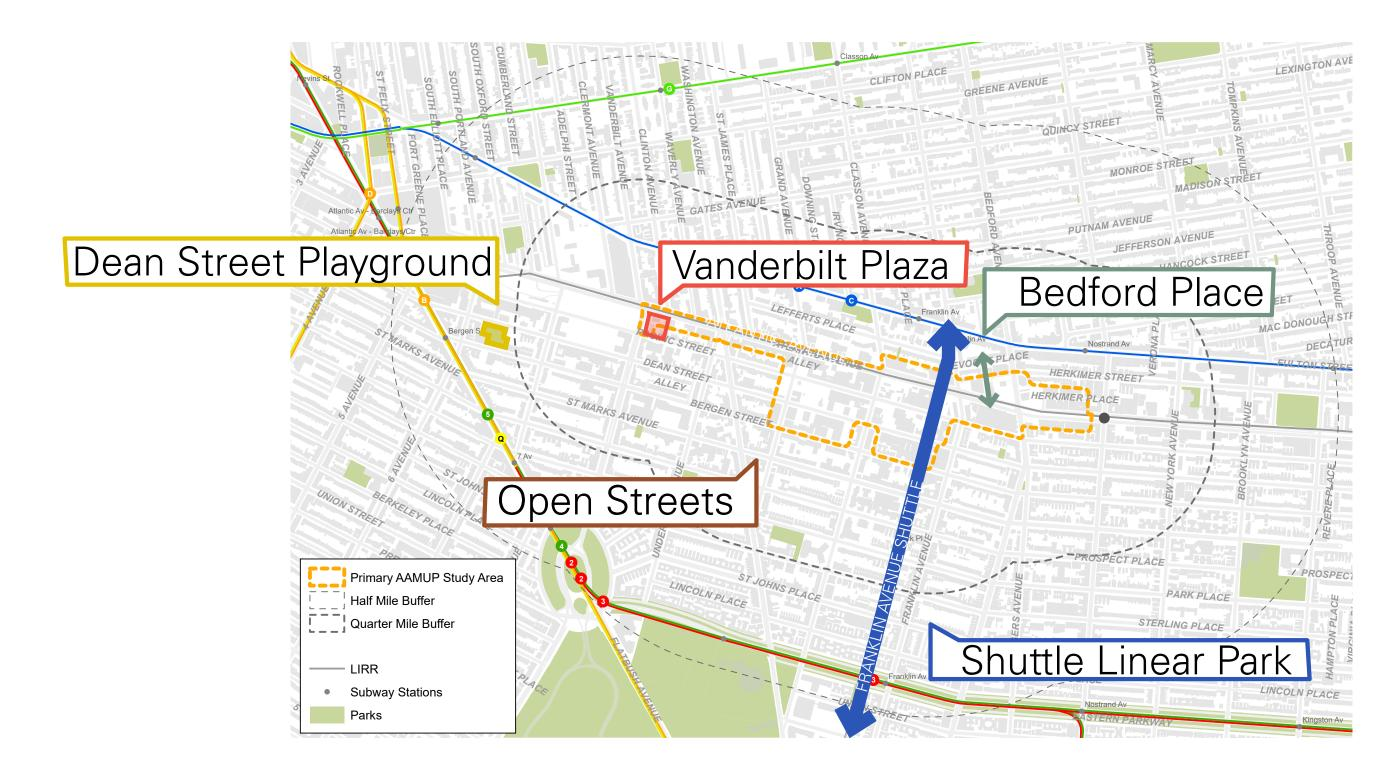
Support Local Artists



Unified Open Space



Community Priority 4: Park and Open Space Access





Council Member Crystal Hudson NYC DCP WXY

Community Priority 4: Park and Open Space Access



Dean Street Playground Improvements



Dog Run



Franklin Avenue Shuttle Linear Park



Open Street at **Bedford Place**



Open Streets on Bergen and Dean



Vanderbilt Plaza








New Parks



Community Priority 4: Bedford Place

There may be opportunity to create an Open Street or permanent open space at 1-block long Bedford Place between Atlantic Avenue and Brevoort Place





Community Priority 4: Franklin Avenue Shuttle Linear Park

There may be opportunity to create a linear green space alongside the Franklin Avenue Shuttle route that includes pedestrian and bicycle infrastructure








Community Priority 4: Vanderbilt Plaza


There may be opportunity to create a pedestrian plaza at Vanderbilt Avenue between Pacific Street and Atlantic Avenue





Community Priority 4: Dean Street Playground


The community would like to see City investment to improve Dean Playground





Other Local Parks

Which other parks in the surrounding area are in need of improvements?



Saint Andrews Playground



Potomac Playground



Hattie Carthan Playground



Crispus Attucks Playground

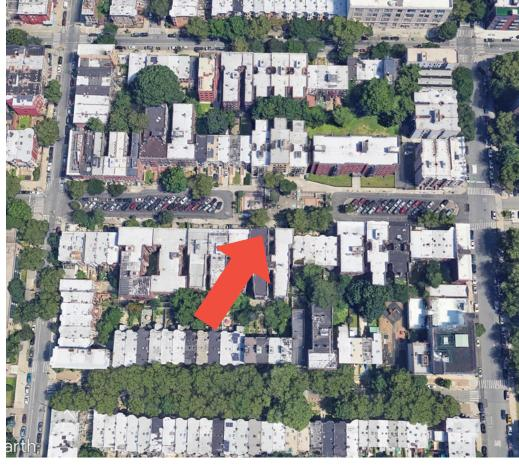


Community Priority 4: Public Park / Green Space Options

There may be opportunity to create a new park on vacant land or by reallocating street space within the project area



New Park



Mid-block Parks





Community Priority 5: Transit Improvements



Improved C-Train Service



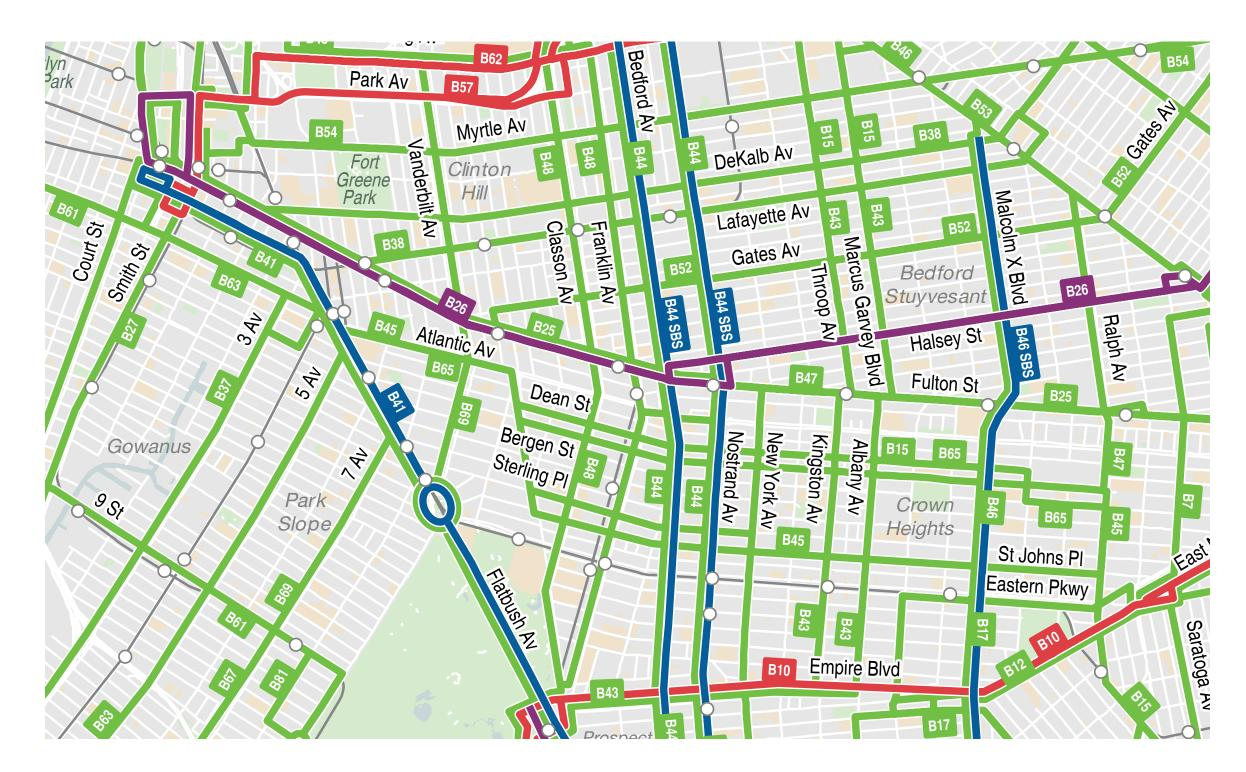
Bus Redesign Coordination



Protected Bus Lane (B44)



Community Priority 5: Brooklyn Bus Network Redesign



- Local
- Limited
- Rush
- Crosstown (SBS)





Community Priority 6: Clean Streets



Containerize Waste



Regular Street Cleaning



Community Priority 6: Dean Street (6th Ave / Carlton Ave)








Community Priority 7: Planning for Active Transportation



Cargo Bike Loading Zones Electrified Mobility





No Parking Minimums



Secure Bike Parking





Freight Loading Zone



Community Priority 8: Climate Action



Contiguous Tree Canopy



Green Development



Green Curb Extensions



Building Efficiency Requirements Local Law 97

- Local Law 97 sets efficiency requirements for all buildings over 25,000 gross sq ft by 2024 » 50,000 buildings and 60% of NYC's building area
- Requirements step up in 2030 and 2040
- Goals to reduce building energy use:
 - » 40% reduction by 2030
 - » 80% reduction by 2040
- NYC just released an updated *PlaNYC: Getting* Sustainability Done





City of Yes for Carbon Neutrality

ENERGY

Goal 1: **Decarbonize our** energy grid

by broadly allowing for distributed generation (wind + solar) as well as critically needed energy storage.

BUILDINGS

Goal 2: **Decarbonize** our **building stock**

by supporting the retrofitting of NYC's million-plus buildings to become energyefficient and electrified.

TRANSPORTATION

Goal 3: **Decarbonize our** vehicles

by supporting the growth of EV adoption, biking, and e-mobility, by removing limits on where infrastructure can be placed.



WASTE&WATER

Goal 4: **Decarbonize our** waste streams

by supporting other City efforts to grow composting and rainwater collection

Council Member Crystal Hudson NYC DCP WXY

City of Yes for Carbon Neutrality



- 1. Rooftop solar: removing zoning impediments.
- 2. Solar parking canopies: remove zoning impediments to allow.
- 3. Solar: ensure standalone generation is allowed
- 4. On-shore wind: add a new tool for the CPC to consider future applications
- 5. Energy storage (ESS): add new rules to allow gridsupporting ESS in a wide range of zoning districts



- 6. Electrification retrofits: expand rooftop and yard allowances to accommodate increased need for outdoor electrified equipment like heat pumps
- 7. Building exterior retrofits: fix rules to ensure that the widest range of exterior retrofits are allowed.
- 8. Fix Zone Green:

update and improve this floor area exemption to ensure it continues to promote betterthan-code performance.



- Vehicle charging: expand 9. allowance to all Commercial Districts
- 10. Charge-sharing: allow a % of residential spaces to be shared w/ the public
- 11. Parking flex: streamline car-sharing, car rental, and commercial parking rules
- 12. Automated parking: expand rules to encourage more automated facilities
- 13. Bike parking: add rules for storage and charging






- 14. Porous paving: clarify language to ensure permeable paving is allowed.
- 15. Street Trees: update rules to accommodate new raingarden prototypes
- 16. Organics: add new use regulations clarifying when composting and recycling are allowed.
- 17. Rooftop greenhouses: simplify the process to allow them as-of-right

LIVE SURVEY 4

> or visit: and enter:



menti.com

83 50 810



5 TABLE DISCUSSION

Council Member Crystal Hudson

NYC DCP



TABLE DISCUSSIONS

Breakout Discussion Format

- Each breakout table will have one facilitator, and one notetaker
- Facilitators will lead the discussion prompts
- Table materials (please mark them up!)
 - » Project area maps
 - » Street sections
 - » Draft community priorities





TABLE DISCUSSIONS

Breakout Discussion Format

As you consider the proposed community priorities...

- Does this recommendation meet your goals for the community?
- How would you build on or expand this recommendation?
- In what ways would you change this recommendation or make it more specific?
- Are there any recommendations you would remove or replace?
- What new recommendations would you add?



NYC DCP Council Member Crystal Hudson



6

POR REZONIFICACION EXTENDER EL VECINDARIO VIRRANTE Y DE USO MIXTO DE INWOOD EN DIRECCIÓN ES HACIA EL RÍO HARLEM

Y ZONIFICACIÓN

BRANTE Y DE USO MIXTO DE INWOOD EN DIR

al a fin de promover un desarrollo de alta calidad que provea una g as, un área costera revitalizada, nuevas opciones comerciales, así como a

el objetivo de transformar terrenos vacíos e infrautilizados al este de la

ción nueva desarrolle un porcentaje de vivienda economica au

alentar una combinación de usos que brinden oportunic vos que cumplan con las necesidades de los resident vos que cumplan con las necesidades de los nuevos d

icos, y animar un diseño urbaño udeer icos, y animar un diseño urbaño udeer iliarios institucionales, tales como Con Edison, egen operaciones e infraestructura esenciales.

USO DE TERREN

INDACIONES:

RIO HARLEM POR ME

cas en nuevos espacios cost ciel Parque Sherman Creek.

Plico continuo del área cost P, por sus siglas en inglés)

a posible, requerir que las nuev alidad.

nueva urbanización siga los últim costeras.

JEMPLAS DE LAS NUEVAS URBANIZACIONE





Battery Park, New York, NY

REAR CALLES SEGURAS Y ANIMAL AISAJES URBANOS ATRACTIVOS

ear la nueva urbanización para fomentar ur or las aceras por medio de tiendas y otr

> seguridad y reducir los conflictos entr tal a lo largo de 10a Avenida.

> > ana Avenida en una "Avenido

ve de este a oeste hacia

sde el Bronx por med

ohts y Broadway.

il Member Crystal Hudson 💦 🛚 🛚 🛚

NYC DCP



Planning Process Resources

- Visit the project website at https://nyc.gov/AtlanticAvenue for the latest updates
- Sign-up for email updates about the process and upcoming meetings on the website
- If you have questions or would like to submit written comments for consideration in the community planning process, please email AtlanticPlan@planning.nyc.gov





Community Resources

Council Member Hudson's Office can connect you with City and nonprofit resources if you are experiencing...

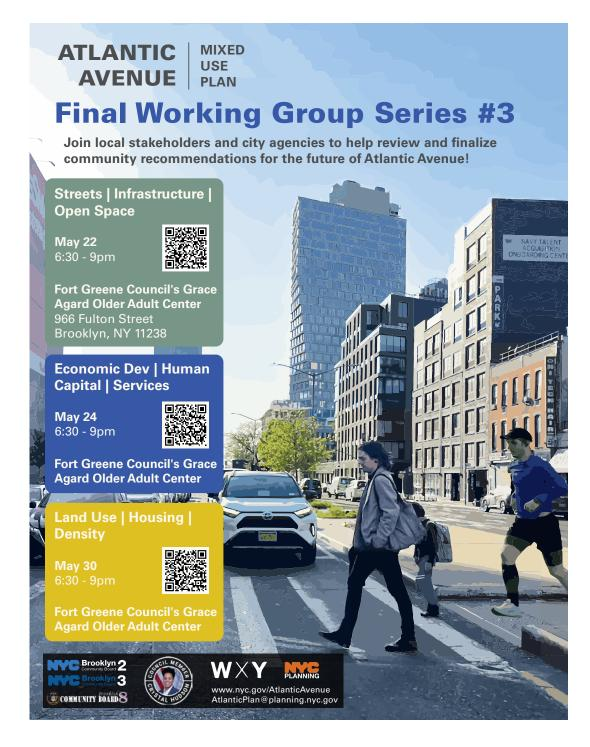
- Housing insecurity or tenant harassment
- Food insecurity
- Challenges accessing healthcare, mental health resources, or other City services

To be connected, please contact: District35@council.nyc.gov or 718-260-9191

NYC DCP Council Member Crystal Hudson



Upcoming Public Workshop



6:30 - 9:00pm 966 Fulton

WGC: Land Use, Housing **Tuesday, May 30th**

Check the project website for the latest information: https://nyc.gov/AtlanticAvenue

65



Working Group Meetings

WGB: Economic Development Wednesday, May 24th

Council Member Crystal Hudson NYC DCP WXY

THANKYOU.

1

A



Council Member Crystal Hudson

NYC DCP



APPENDIX

SUPERMARKET

Murray's

Council Member Crystal Hudson

NYC DCP

