


Atlantic Avenue Mixed Use Plan Working Groups Round Two

Streetscape, Physical Infrastructure, & Open Space



1. Overview Meeting Objectives

- 2. Table Introductions
 Opportunity Statement Review
- 3. Background + Context
 Key Questions
 Key Constraints
- 4. Survey
- 5. Table Discussion

Community Recommendations Gallery Walk

6. Next Steps

Today's Meeting Objectives

- **Share information** about the Atlantic Avenue Mixed Use Plan process, scope and timeline.
- Validate the plan's Opportunity Statements derived from community engagement at the Kickoff meeting and round one working group meetings.
- Begin to draft community recommendations

Atlantic Avenue Mixed Use Plan



Project Goals

Housing Affordability

Holistic Planning

Promoting Job Growth

Infrastructure and Capital Planning

Street Safety



Project Area: Neighborhood Context



Atlantic Avenue Mixed Use Plan 6 Council Member Crystal Hudson NYC DCP WXY

What's in Our Community Plan for Atlantic Avenue?

Focus Area A

Streetscape, Physical Infrastructure, and Open Space

- Transportation + Street Safety
- Accessibility
- Green + Open Spaces
- Climate Change
 Mitigation + Resilience

Focus Area B

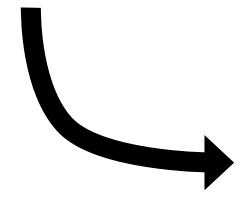
Economic Development, Human Capital, and Services

- Economic Development
- Job Creation + Training
- Schools and Childcare
- Libraries and Community Spaces
- City Services

Focus Area C


Land Use, Density, and Housing

- Affordable Housing
- Land Use + Zoning
- Neighborhood Amenities

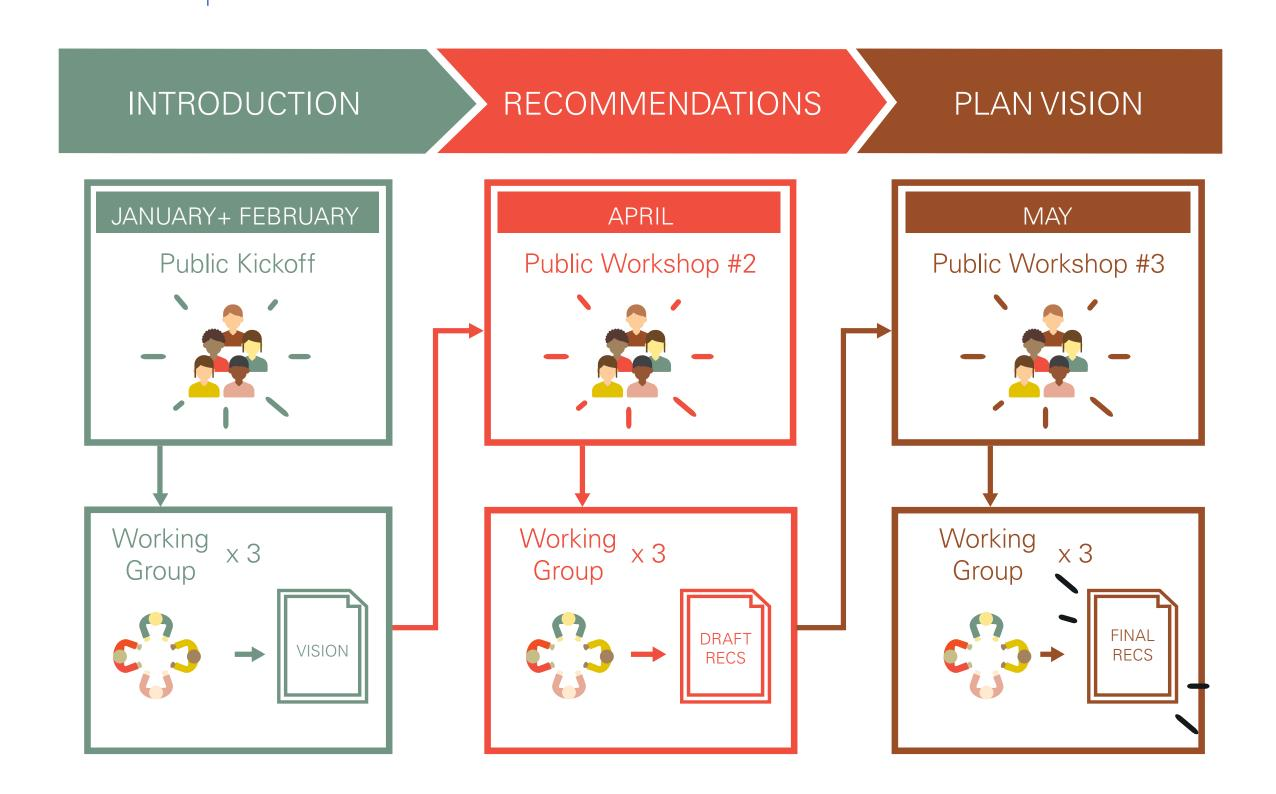




Atlantic Avenue
Mixed Use Plan
Vision and Priorities



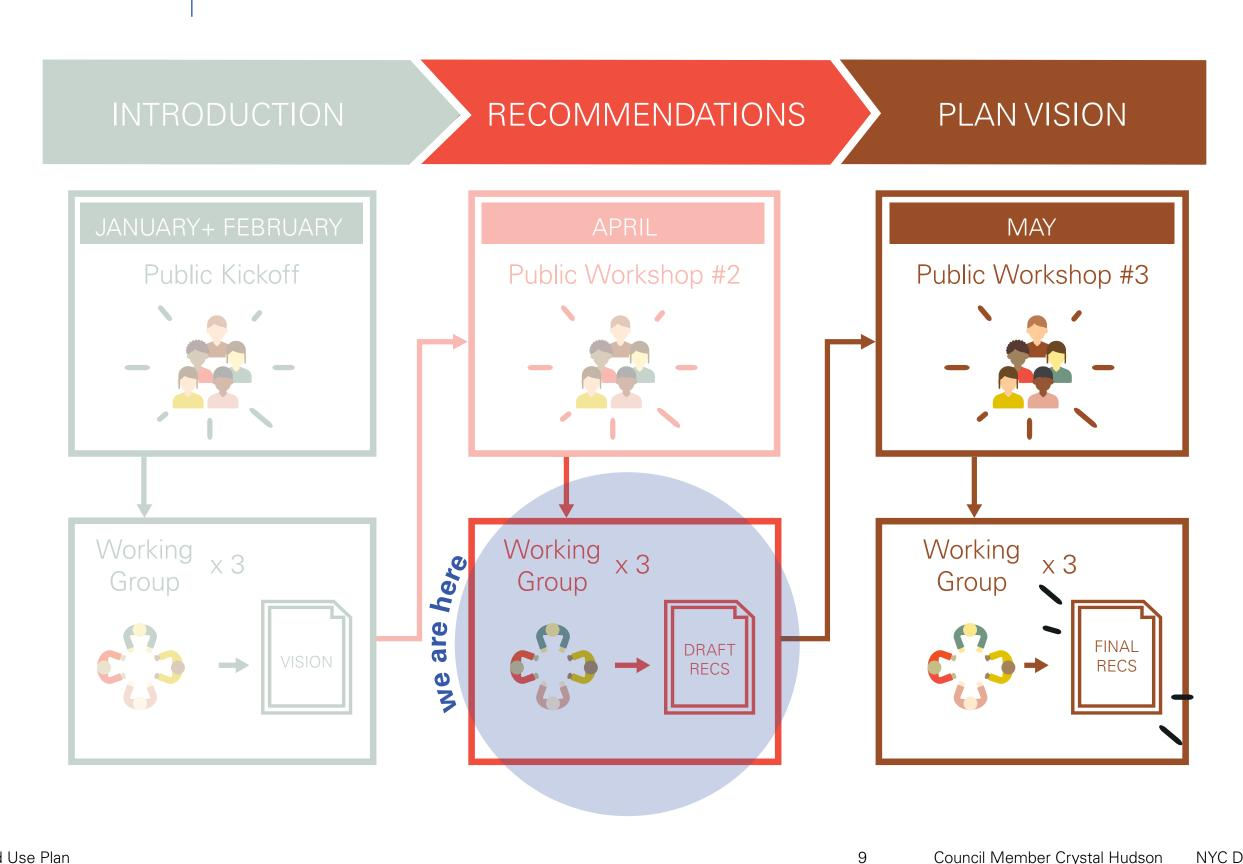
Process Timeline



8

 $\mathbf{W} \times \mathbf{Y}$

Process Timeline



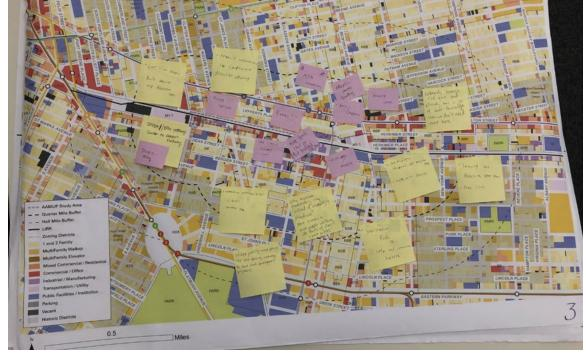
Working Groups Round One

- Working Group Round One meetings took place in February
- Each Working Group discussed one of the AAMUP's three focus areas
- Over 180 people joined the discussion on three different evenings
- The AAMUP's
 Opportunity Statements
 are based on the
 feedback collected
 there, and serve as
 our guide as we now
 turn to developing draft
 recommendations









Next Steps in the Process

JUNE:

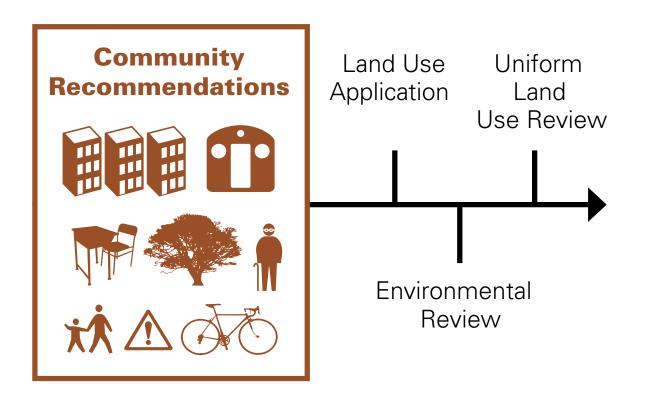
AAMUP Planning Process sets Community Recommendations

SUMMER -AUTUMN

- Develop draft zoning framework
- Hold scoping meetings to start environmental review
- Advance community rec's
- Start the land use application

2024:

Land use application advances to Uniform Land Use Review Process (ULURP)






Discussion Community Agreements

- Share the air time —work together to make sure everyone gets a chance to speak
- Respect the diverse viewpoints and experiences in the group — together, we know a lot; alone, we won't know it all; Please keep an open mind
- Use "I" statements share from your own experience and avoid generalizations
- Check your negativity bias focus on constructive discussion instead of what you dislike

Icebreaker

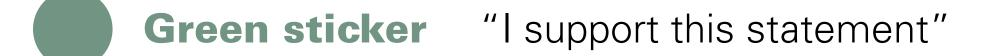


What's one of your favorite green or open spaces in the area?

Atlantic Avenue Mixed Use Plan 14 Council Member Crystal Hudson NYC DCP WXY

Opportunity Statements

The **Opportunity Statements** on the table reflect what we heard in round one meetings of the AAMUP process. They reflect the plan's goals.



Red sticker "I disagree with this statement"

As you review the Opportunity Statements, discuss: what types of recommendations support these goals?

Please mark the materials up with your own edits / ideas!



Multiple Agencies Govern the Public Realm

Department of Transportation

Street and Sidewalk construction, Street Furniture, Signage, Street Parking, ADA Ramps and curb cuts

Department of Parks and Recreation

Plazas, Open Space, Street Trees, Stormwater Management Practices

DSNY: Street Cleaning, snow removal, Litter removal

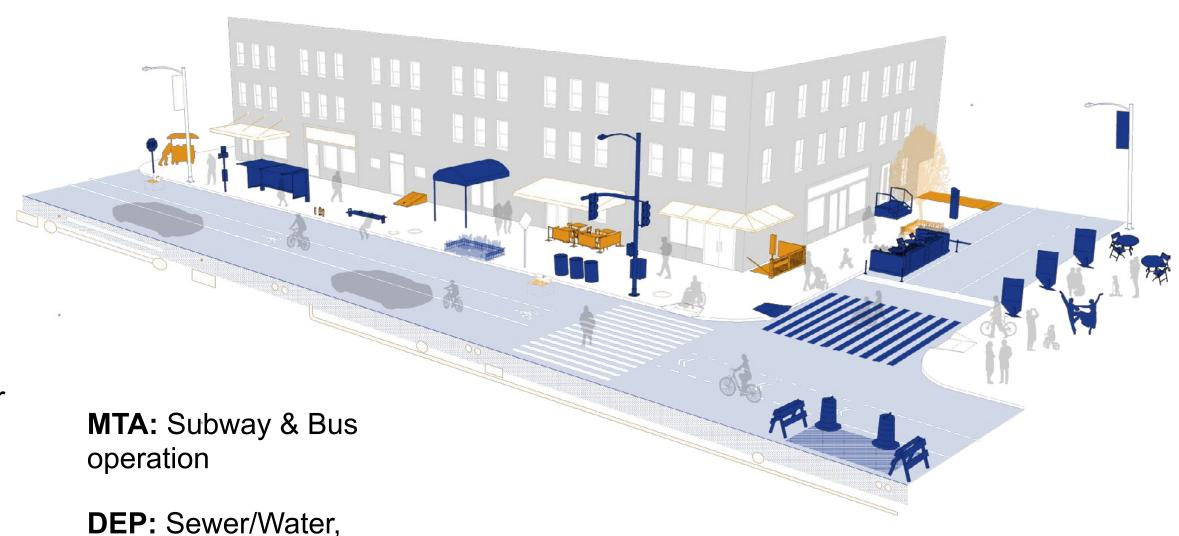


Image Source: NYC Department of Transportation

Atlantic Avenue Mixed Use Plan 17 Council Member Crystal Hudson NYC DCP WXY

Hydrant, Stormwater

management

Existing Parks and Green Spaces

- Most residents of the AAMUP study area are within walking distance of existing Parks
- Lowry Triangle and the adjacent Underhill Plaza is the only existing open space in the project area.



Ongoing Park Improvement Projects

The Parks Department is actively making improvements to green infrastructure.


Ongoing and planned capital investment projects include:

- Greene Playground
- Potomac Playground
- Cuyler Gore Park
- Dean Playground
- Grand Army Plaza
- Mount Prospect Park
- St. Andrews Playground



Lowry Triangle + Underhill Plaza

- What is the future of Underhill Plaza?
- The Plaza's in-house DOT improvement finished in 2022 and is currently in scoping for capital improvements
- How can these two open spaces combine to better serve the area?
- How would you like to see this space programmed?



Greenery and Street Trees

The project area has fewer street trees than streets in the surrounding residential areas



Community Plan Precedent: Grant Park Improvements

Where: Bronx

Grant Ave. between 169th St. and 170th St.

Agency: Parks

Status: In-Progress

- A result of the Jerome Avenue Neighborhood Plan
- Design and expansion of an existing park
- Doubled park space from 2 acres to 4.5 acres
- New Lawn space, basketball courts New Lawn space, basketball courts and new adult exercise area



22



Grant Park | Schematic Design



WXY

Key Questions: Parks and Open Spaces

Key Questions:

What improvements to existing green spaces should be part of this plan?

Where do you see opportunity to create new open spaces in the project area?

How and where do we integrate green infrastructure projects in the plan?

Atlantic Avenue Today

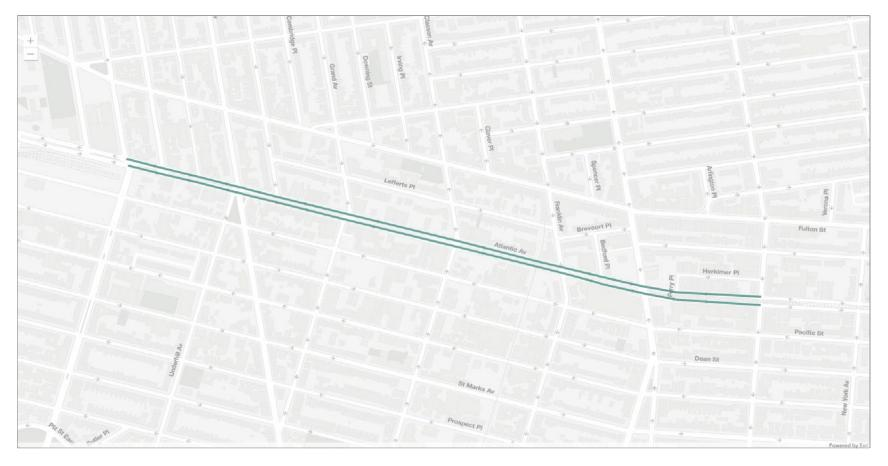
Today, Atlantic Avenue in the project area is designed to move cars and trucks, and has become unpleasant and dangerous to walk on and cross



Street Safety

- 569 injuries on Atlantic Avenue between Vanderbilt and Nostrand Avenues (2016-2020), 75 were pedestrian injuries and 47 bicyclist injuries
- Bedford Avenue at Atlantic Avenue is the most dangerous intersection, where 2 people have been killed since 2017
- Atlantic Avenue at Nostrand and at Bedford avenues are Vision Zero **Priority Intersections**
- Atlantic is in the most dangerous 10% of corridors in Brooklyn with 32 killed or seriously injured per mile

CORRIDOR TRAFFIC SAFETY REPORT



TYPE	CORRIDOR	

REPORT SUMMARY

INJURY DATE RANGE 2016-2020 (5 Years)

LENGTH 0.97 mile

KSI 32 per mile

RANK Top 10% in Brooklyn

FATALITIES 2

2016-02/08/2023 (8 YEARS)

DANGEROUS AVENUE/BEDFORD INT. AVENUE (Based on Max

BOROUGH BROOKLYN

Injury Summary, 2016-2020 (5 Years)

Mode	Total Injuries	Severe Injuries	Fatalities	KSI
Pedestrian	75	12	0	12
Bicyclist	47	8	0	8
Motor Vehicle Occupant	447	11	0	11
Other Motorized	0	0	0	0
Total	569	31	0	31

Source: Fatalities: NYCDOT, Injuries: NYSDOT KSI: Persons Killed or Severely Injured

Fatalities

Mode	Fatalities 2016-2020 (5 Years)	Fatalities 2016-02/08/2023 (8 YEARS)
Pedestrian	0	2
Bicyclist	0	0
Motor Vehicle Occupant	0	0
Other Motorized	0	0
Total	0	2

WXY

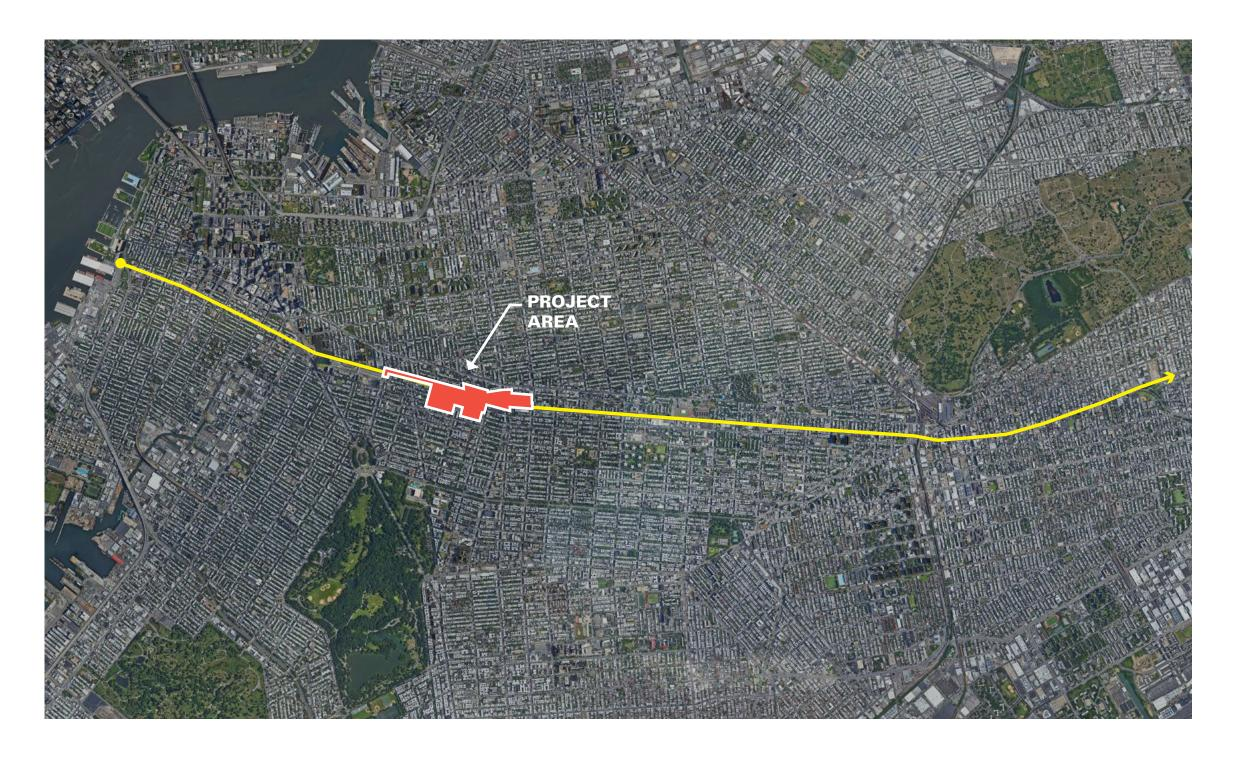
Ongoing Street Improvement Projects

- Underhill Plaza improvements
- At the intersection of Flatbush and Atlantic Avenues DOT is working on sidewalk extensions to start work 2026
- DOT is making inhouse improvements at Vanderbilt Avenue



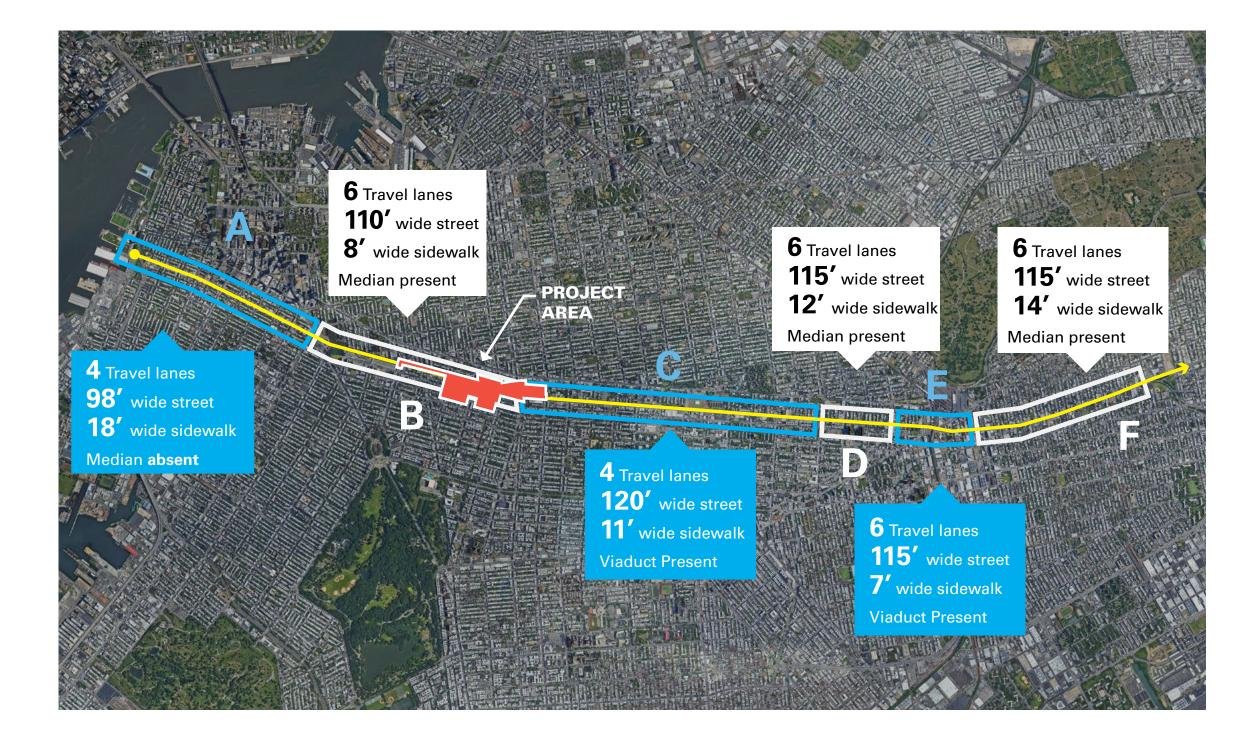
Atlantic Avenue Mixed Use Plan

Atlantic Avenue in Context



Atlantic Avenue Mixed Use Plan 27 Council Member Crystal Hudson NYC DCP WXY

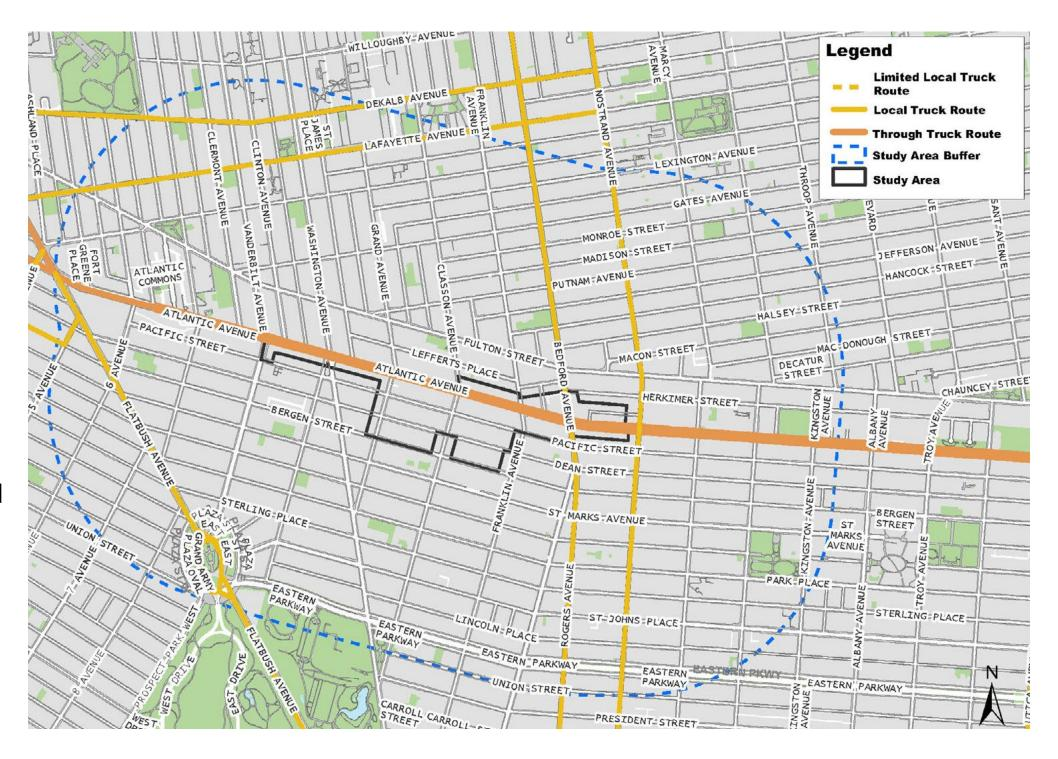
Variations Along Atlantic Avenue



Atlantic Avenue Mixed Use Plan 28 Council Member Crystal Hudson NYC DCP WXY

Project Area Truck Routes

- Atlantic Avenue is heavily used east-west through truck route
- Bedford and Nostrand Avenues are local truck routes
- A mixed use district must balance freight access with street safety
- Tools like commercial loading zones can help to rationalize deliveries and set aside designated areas



29

WXY

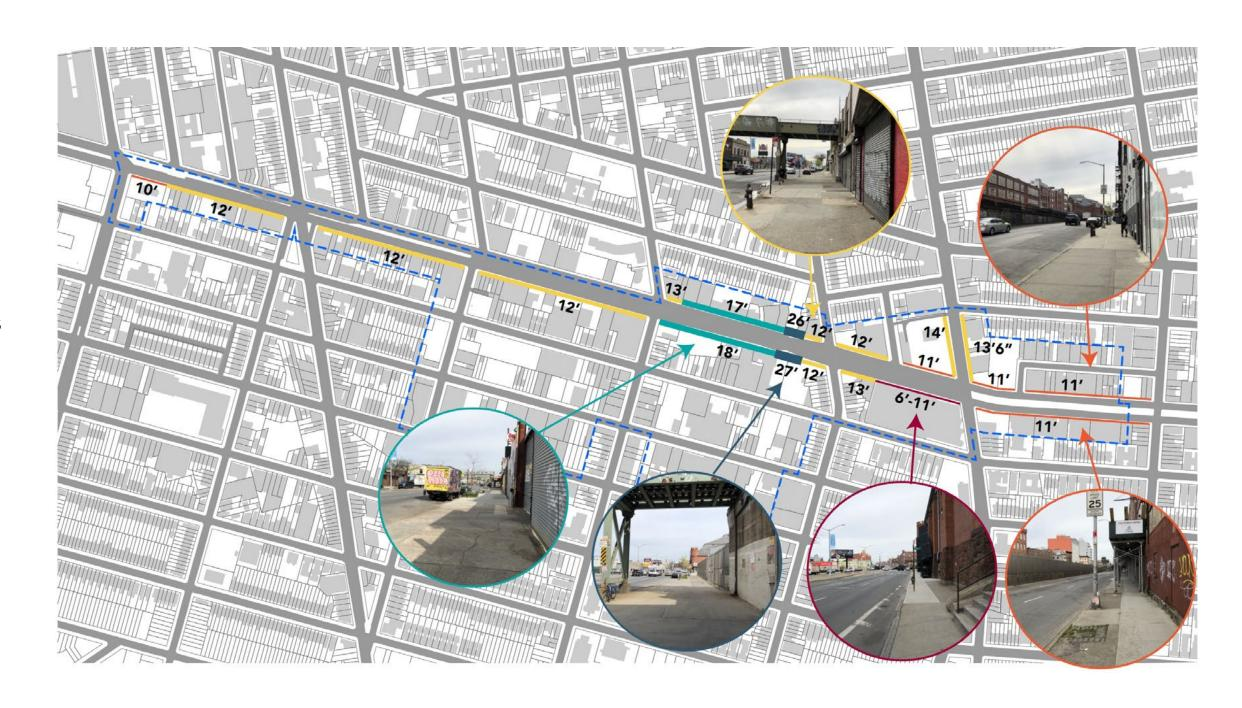
Project Area Transit and Bike Infrastructure

- There are limited places where the bike network's north-south routes cross Atlantic Avenue
- There are safety concerns introducing a protected bike lane on Atlantic Avenue which is a truck route
- How can east-west bike connectivity be improved, especially along Bergen and Dean Streets?



Atlantic Avenue Sidewalk Widths

- There are limited places where the bike network's north-south routes cross Atlantic Avenue
- There are safety concerns introducing a protected bike lane on Atlantic Avenue which is a truck route
- How can east-west bike connectivity be improved, especially along Bergen and Dean Streets?




Atlantic Avenue Today









Atlantic Avenue Mixed Use Plan 32 Council Member Crystal Hudson NYC DCP **W**X**Y**

Atlantic Avenue West of Flatbush

Design differences west of Flatbush avenue change the look and feel of Atlantic; those include:

- Wide sidewalks
- Active storefronts
- Frequent tree plantings
- Fewer driving lanes



Designing Wide Streets

Wide streets can be designed to support qualities we prize in our community, design components may include:

- Median design
- Plantings and trees
- Benches and street furniture
- Number of driving lanes
- Curbside uses
- Businesses
- Green infrastructure
- Bus stop design



Grand Concourse, Bronx



Broadway, Upper West Side, Manhattan



Allen Street, Chinatown, Manhattan



Eastern Parkway, Crown Heights, Brooklyn

Community Plan Precedent: Vision Zero on Atlantic Ave

Where: East New York

23 blocks between Logan St.

and Georgia Ave.

Agency: DOT, DDC

Status: Completed

- Expanded medians and extended curbs
- Sidewalks and high visibility crosswalks with new traffic markings
- Benches, wayfinding and new trees and landscaping



Looking east along Atlantic Avenue, at Cleveland Street



Looking west along Atlantic Avenue, at Elton Street

DOT Short-Term Toolkit

Raised Crosswalks



Street Furniture



Turn Calming



Signal Changes



Curb Regulations



Public Art



Long-Term Capital and Private Project Possibilities


Concrete Medians/Pedestrian



Accessibility Improvements



Widened Sidewalks



Landscape/Green Infrastructure



Protected Bike Infrastructure



Pedestrian Plazas



Atlantic Avenue Mixed Use Plan 37 Council Member Crystal Hudson NYC DCP WXY

Key Questions: Street Safety

Key Questions:


What street safety improvements would you like to see in the project area?


Where should we prioritize safe bike routes in the project area?

Atlantic Avenue Mixed Use Plan

LIVE SURVEY

4





or visit:

menti.com

and enter:



Discussion Community Agreements

- Share the air time —work together to make sure everyone gets a chance to speak
- Respect the diverse viewpoints and experiences in the group — together, we know a lot; alone, we won't know it all; Please keep an open mind
- Use "I" statements share from your own experience and avoid generalizations
- Check your negativity bias focus on constructive discussion instead of what you dislike

Atlantic Avenue Mixed Use Plan 41 Council Member Crystal Hudson NYC DCP **W**X**Y**

Breakout Discussion Format

- Each breakout table will have one facilitator, and one notetaker
- We will discuss your ideas for community recommendations
- Table Materials (please mark them up!)
 - » Project area map
 - » 2018 DCP M-CROWN Framework map
 - » Opportunity Statements
 - + Community Recommendations
 - » Example toolkits



Atlantic Avenue Mixed Use Plan

43 Council Member Crystal Hudson NYC DCP WXY

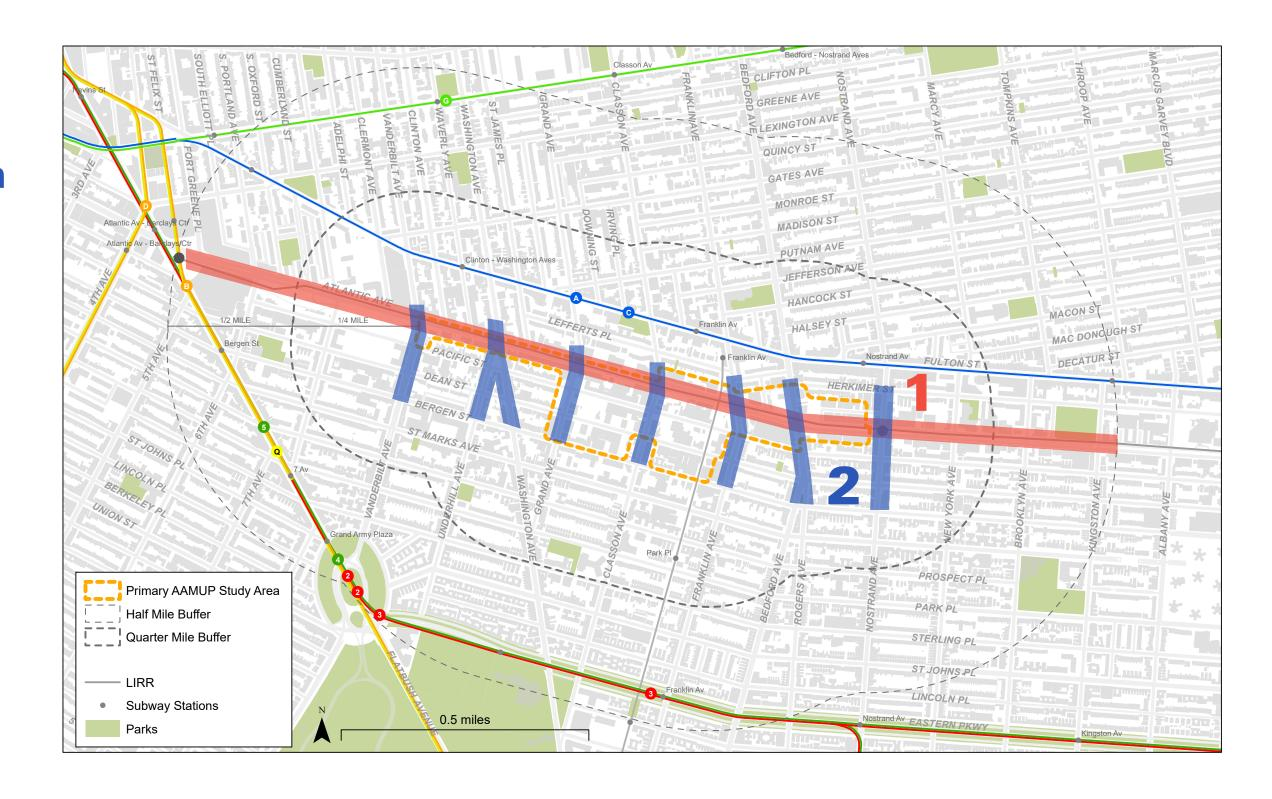
1 - Atlantic Ave



Atlantic Avenue Mixed Use Plan 44 Council Member Crystal Hudson NYC DCP **W**X**Y**

1 - Atlantic Ave

2 - North-South Avenues



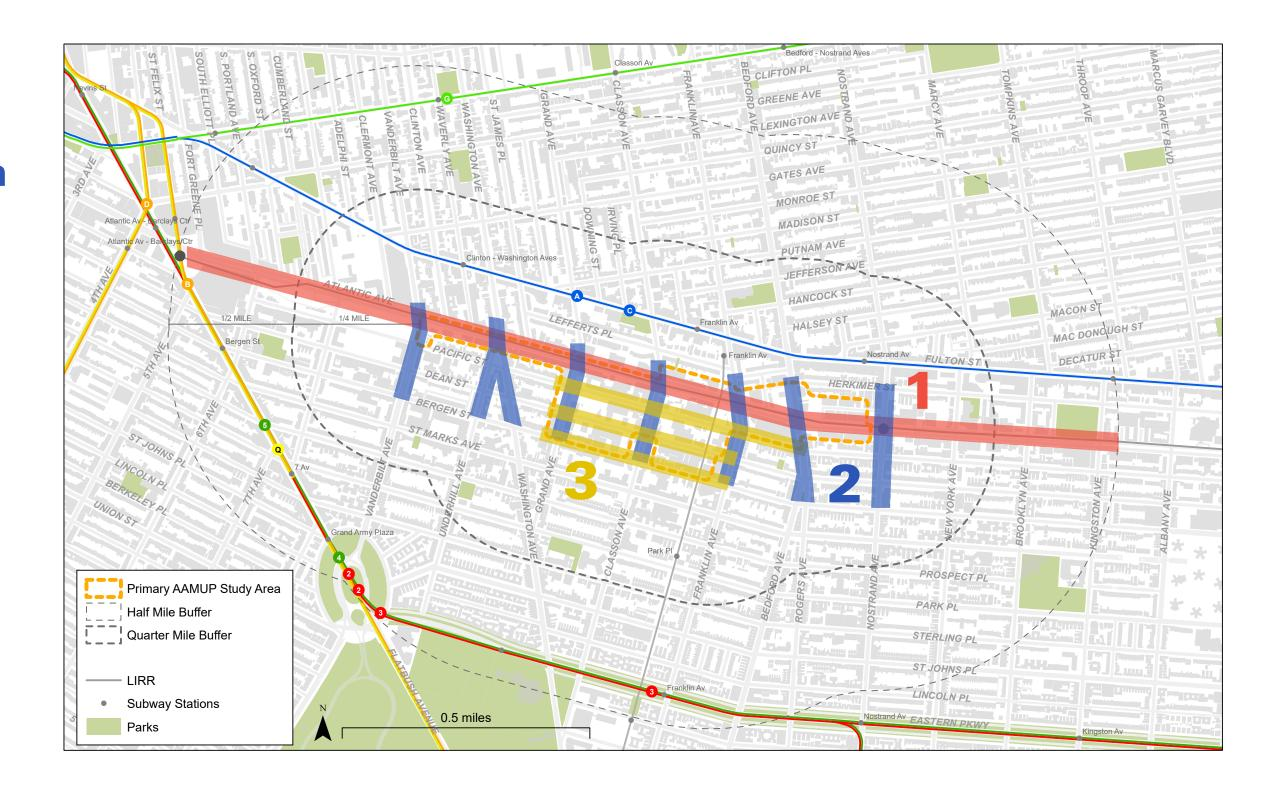
WXY

Atlantic Avenue Mixed Use Plan 45 Council Member Crystal Hudson NYC DCP

1 - Atlantic Ave

2 - North-South Avenues

3 - East-West smaller streets (Pacific, Dean, Bergen)



Discussion Prompts

Within each zone, please share:

- What improvements to the street design would make you feel safer?
- Where do you see opportunities for new or improved open or green space, and green infrastructure?
- What capital investments would improve the street's look and feel?
- How can we support commercial delivery and shipping access, while preserving street safety?

NEXT STEPS

Y ZONIFICACIÓN





Planning Process Resources

- Visit the project website at <u>https://nyc.gov/AtlanticAvenue</u>
 for the latest updates
- Sign-up for email updates about the process and upcoming meetings on the website
- If you have questions or would like to submit written comments for consideration in the community planning process, please email AtlanticPlan@planning.nyc.gov

Atlantic Avenue Mixed Use Plan 49 Council Member Crystal Hudson NYC DCP **W**X**Y**

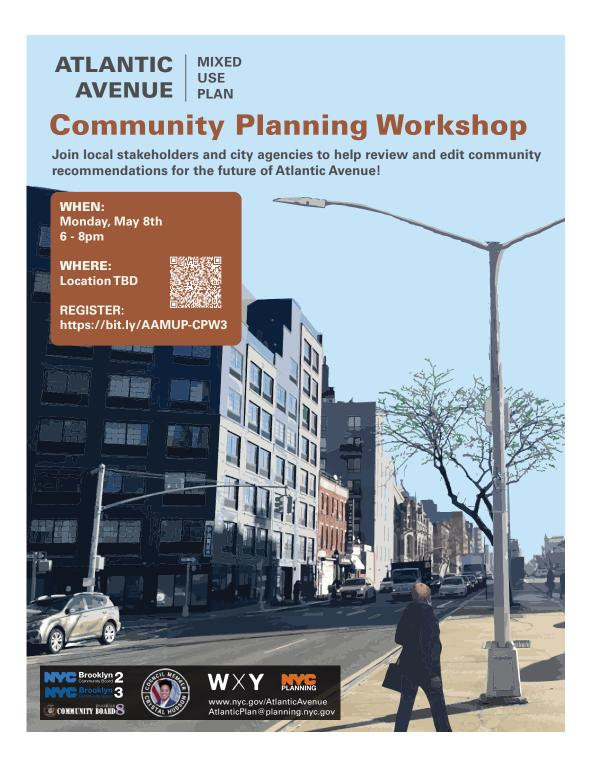
Community Resources

Council Member Hudson's Office can connect you with City and nonprofit resources if you are experiencing...

- Housing insecurity or tenant harassment
- Food insecurity
- Challenges accessing healthcare, mental health resources, or other City services

To be connected, please contact: <u>District35@council.nyc.gov</u> or 718-260-9191

Upcoming Public Workshop



The next AAMUP Public Workshop will be held:

Monday, May 8th TBC: 6pm - 8pm Location TBA

51

RSVP: bit.ly/AAMUP-CPW3

Check the project website for the latest information: https://nyc.gov/AtlanticAvenue

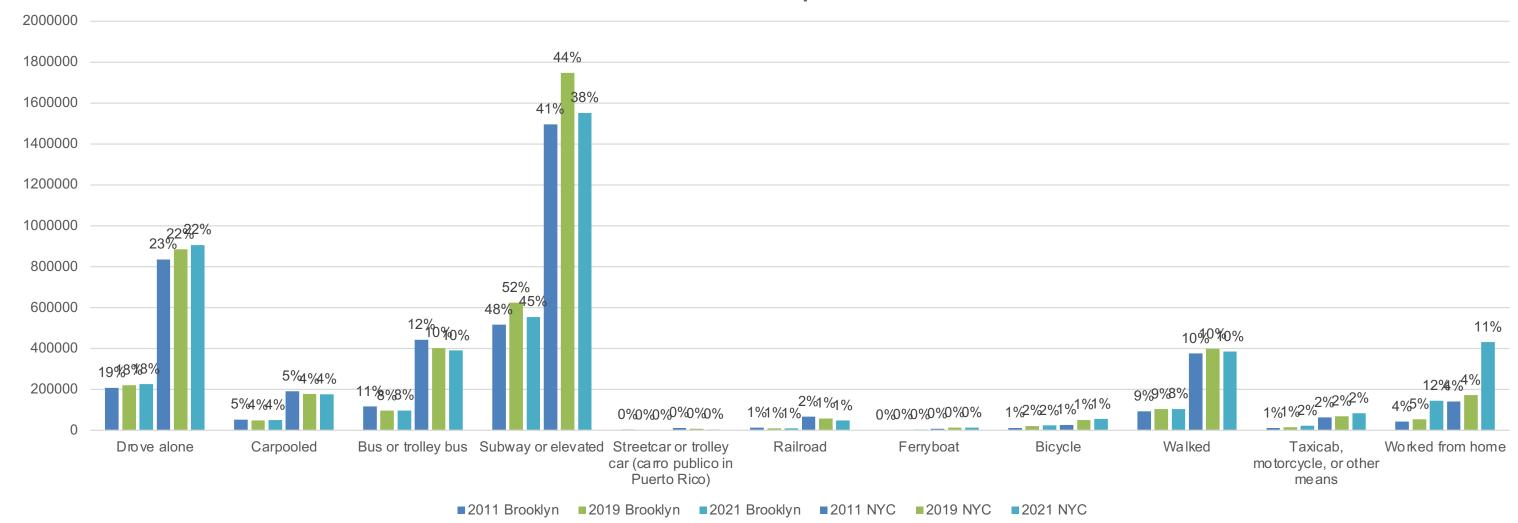




Means of Transportation to Work

Study area saw greater relative declines in subway use and greater relative increases in working from home over the pandemic.

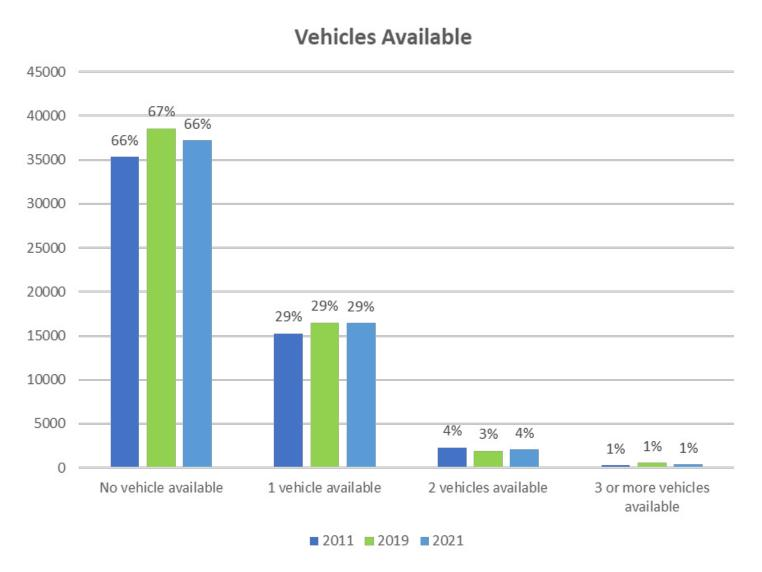
Means of Transportation



Data source: ACS 2007-2011 5-Year Estimates; ACS 2015-2019 5-Year Estimates ; ACS 2017-2021 5-Year Estimates.

Atlantic Avenue Mixed Use Plan 54 Council Member Crystal Hudson NYC DCP WXY

Household Car Availability



Vehicles and Households Vehicles Available Housing Units **2019 2021**

Data source: ACS 2007-2011 5-Year Estimates; ACS 2015-2019 5-Year Estimates ; ACS 2017-2021 5-Year Estimates.

2011 Car Availability Rate = 0.45 2019 Car Availability Rate = 0.45 2021 Car Availability Rate = 0.41

Atlantic Avenue Mixed Use Plan 55 Council Member Crystal Hudson NYC DCP WXY