Brooklyn Bridge-Montgomery Coastal Resilience Construction Update

CB3 Parks Committee Meeting BRC Senior Services Center 30 Delancey Street January 11, 2024













Highlights

- Project Status
- Greenway Detour
- Construction Photos
- Community Resources



BMCR | Project Status

ALL WORK IS SUBJECT TO CHANGE

Current Activities

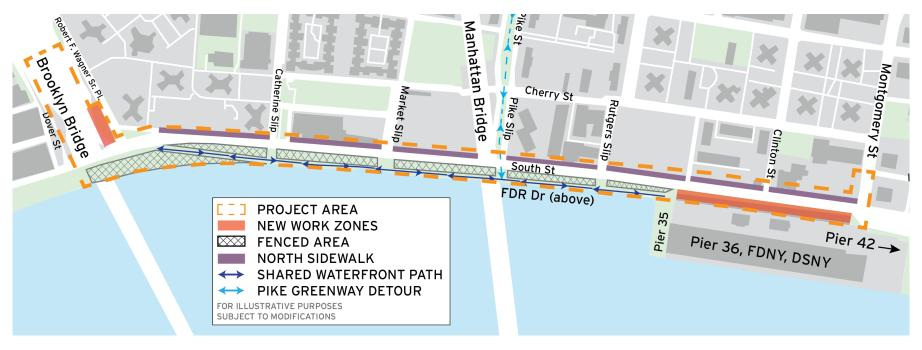
- Water Main upgrades
- Utility Relocation & Upgrades
- Floodwall construction
- Micropile installation
- Interceptor Gate Building Construction

Upcoming Activities

 Greenway Bike Detour between Old Slip and Montgomery Street

Coordination


- ESCR—PC and PA1 Construction, Utility Work Coordination
- Ongoing coordination with DOT to maintain safe, greenway access
- NYC EDC Brooklyn Bridge Esplanade Project, Dover St. to Catherine Slip





BMCR | Construction Photos

ALL WORK IS SUBJECT TO CHANGE






Floodwall Construction, Architectural Mockup – January 2024

BMCR | Construction Photos

ALL WORK IS SUBJECT TO CHANGE





Floodwall micropile load testing – January 2024

BMCR | Construction Photos

ALL WORK IS SUBJECT TO CHANGE





Excavation for Floodwall under Brooklyn Bridge – January 2024





BMCR | Resources

• Visit Us: https://www.nyc.gov/bmcr

Community Construction Liaison:

Marsha Guido 347-538-4266

Email: bmcr.ccl@gmail.com

- Tabling in the Community
- CB 3 Parks Meetings
- On-site signage
- Inquiry tool and email updates:

https://www.nyc.gov/site/Imcr/progress/contact.page



Tabling event - 2023



Advisories posted on-site



Brooklyn Bridge-Montgomery Coastal Resilience

Brooklyn Bridge-Montgomery Coastal Resilience

The Battery Coastal

Interim Flood Protection Measure (IFPM)

Battery Park City Resilience Projects

The Financial District and Seaport Climate Resilience Master Plan

Seaport Coastal

🧗 🗾 t 🖾 Share

Brooklyn Bridge - Montgomery **Coastal Resilience**

In the Two Bridges neighborhood, the Department of Design and Construction (DDC) will install a combination of flood walls and deployable flip-up barriers to protect the neighborhood from a 100-year storm surge in the 2060s, while also maintaining access and visibility to the waterfront. New York City Economic Development Corporation (NYCEDC) led the design for the project, which will extend along the waterfront from the Brooklyn Bridge to Montgomery Street. EDC completed design in fall of 2021 and DDC is now

managing the construction of BMCR.

This project will reduce flooding risk - from both sea level rise and storm surge - for thousands of residents, while continuing to preserve views and access to the waterfront. These deployable barriers will be permanent infrastructure, hidden until they are flipped up in the event of a storm. The location of the flood walls and posts has been designed to minimize conflict with subsurface infrastructure and to maximize integration of public space amenities such as open-air seating. fitness equipment, and athletic courts.

Explore the headings below for more information about BMCR and the status of construction:

Learn more about the NYCEDC design phase: NYCEDC LMCR





Learn More about BMCR

- Construction Notices
- Presentations Newsletters
- Gallery
- Community Engagement
- Contact
- FAQs



