





## A STRONGER, MORE RESILIENT NEW YORK

ESCR Community Workshop Project Area 2

May 19, 2015



## ESCR Community Workshop Project Area 2

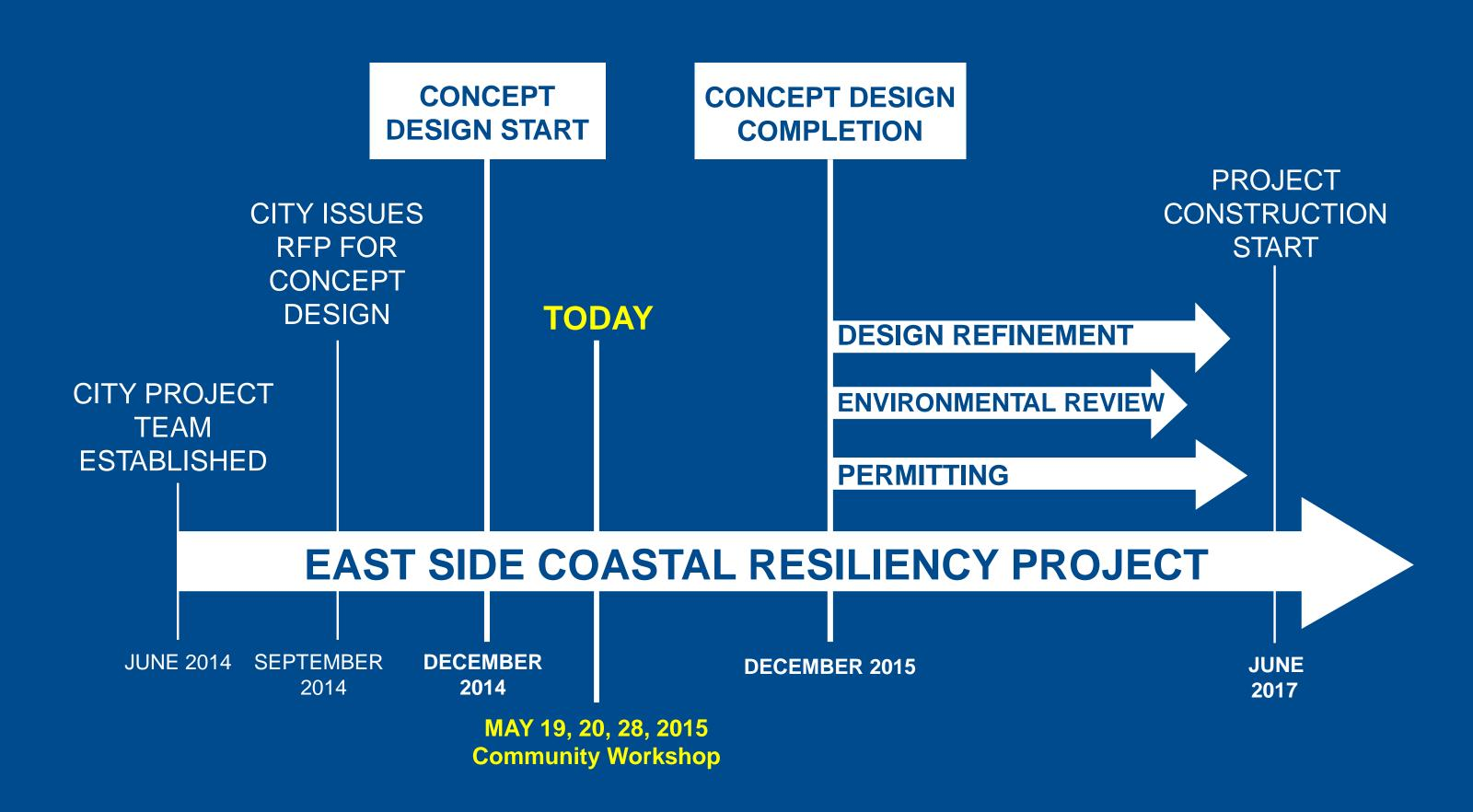
May 19, 2015

- 1. Project Schedule
- 2. Progress of Technical Studies
- 3. March Community Engagement Findings
- 4. ESCR Project Goals
- 5. Project Area 2 Design Analysis and Studies
- 6. Workshop

## PROJECT SCHEDULE

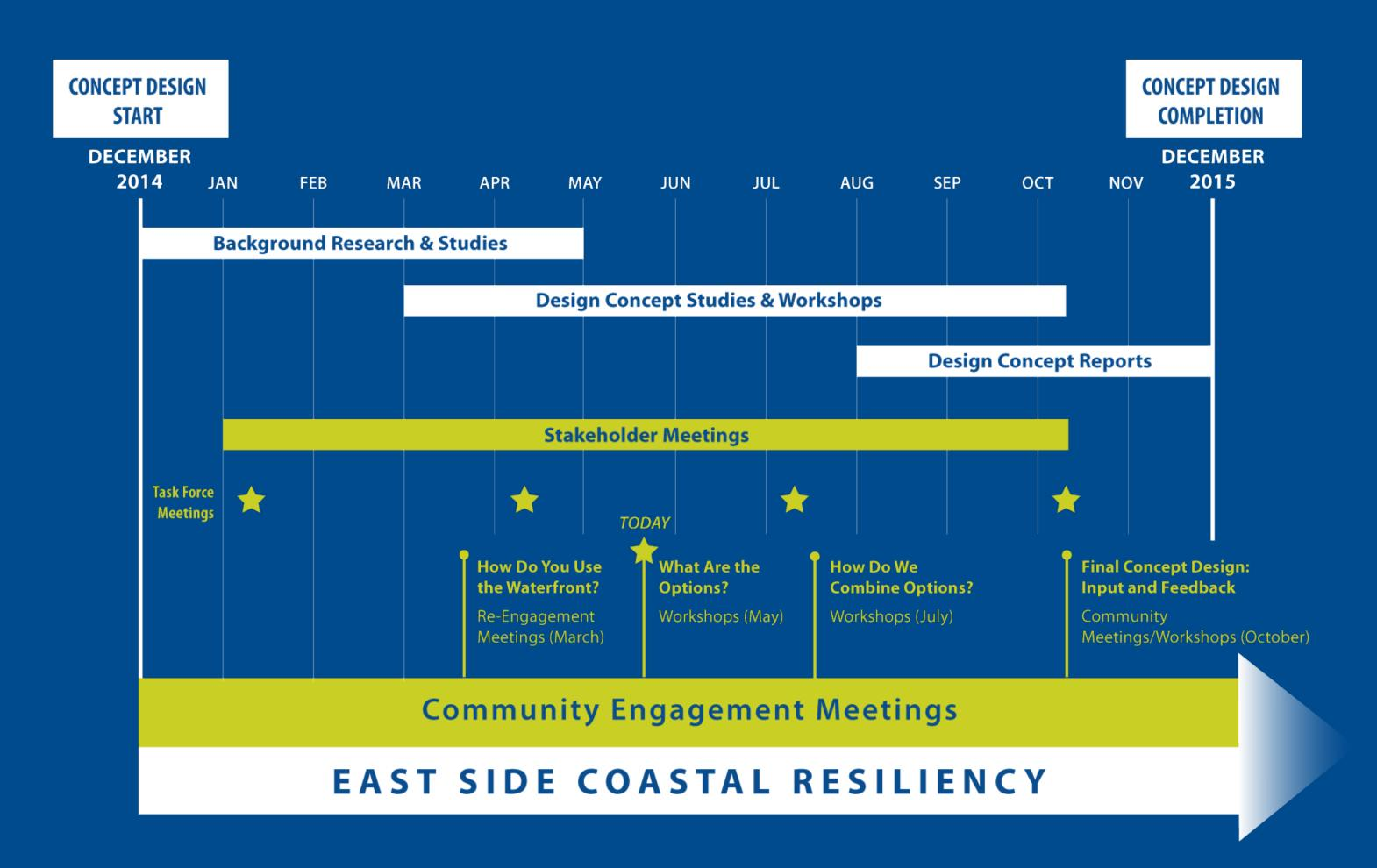
## PROJECT TIMELINE

The ESCR Project has an ambitious timeline, with construction commencement anticipated in mid-2017.



### **COMMUNITY ENGAGEMENT TIMELINE**

Where are we now?

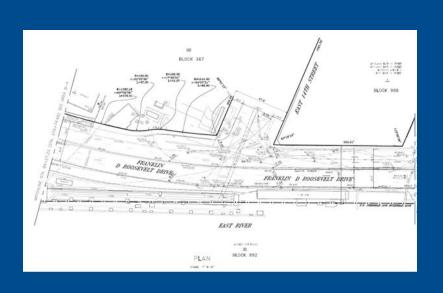


## PROGRESS OF TECHNICAL STUDIES

## **EXISTING CONDITIONS STUDIES - PROGRESS TO DATE**

**Surveying the Land** 

95%



**Inspecting Waterfront Structures** 

80%



**Inspecting Bridges** 

70%



## **EXISTING CONDITIONS STUDIES - PROGRESS TO DATE**

**Investigating Sewers** 

70%



**Examining Flood Risk and Water Flow** 

60%



**Testing the Soil** 

20%



## **EXISTING CONDITIONS STUDIES - PROGRESS TO DATE**

Studying Pedestrian and Bicycle Usage

10%




Making an Inventory of Existing Trees

O% (Late May)

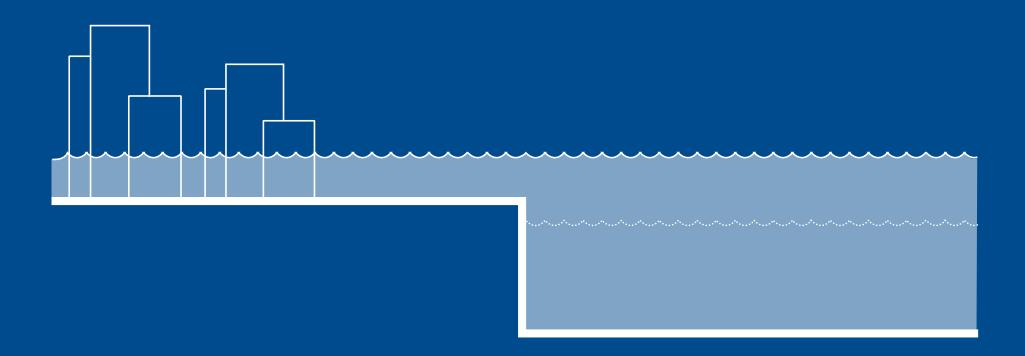


The ESCR Project is being designed to mitigate future climate change and flood risks on Manhattan's East Side.



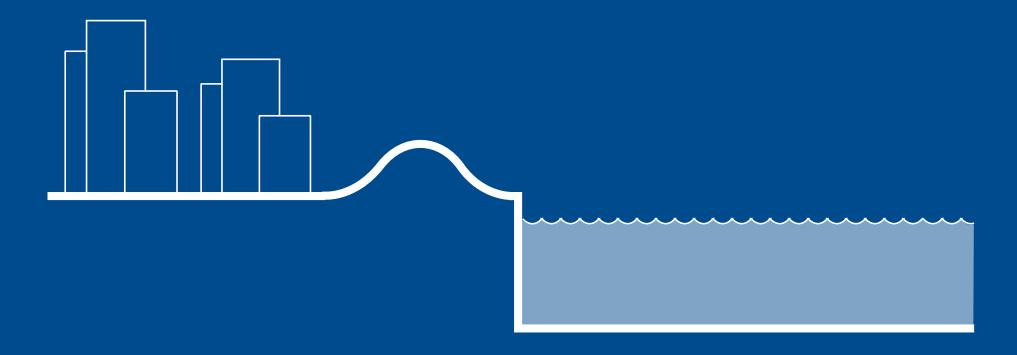
THE EAST SIDE

The ESCR Project is being designed to mitigate future climate change and flood risks on Manhattan's East Side.



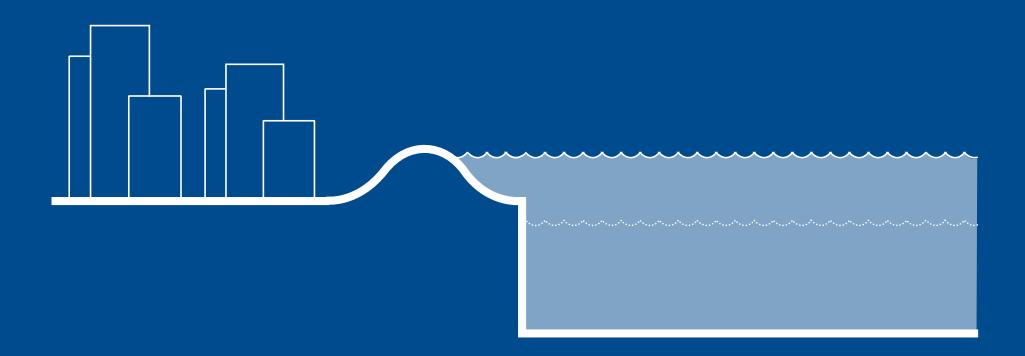
WHAT HAPPENED DURING SANDY?

The ESCR Project is being designed to mitigate future climate change and flood risks on Manhattan's East Side.



**BARRIER** 

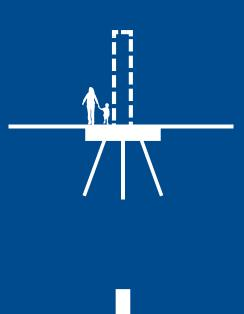
The ESCR Project is being designed to mitigate future climate change and flood risks on Manhattan's East Side.



**FLOOD MITIGATION** 

### **TYPES OF FLOOD MITIGATION**

Options for resiliency have varying forms and levels of reliability: from wide and passive earthen levees to narrow and even removable flood walls and deployable elements.



**DEPLOYABLE** 



**FLOOD WALL** 



**BERM / LEVEE** 

## **SOCIAL INFRASTRUCTURE**

How can resiliency infrastructure double as places and spaces for people?



## **SOCIAL INFRASTRUCTURE**

How can resiliency infrastructure double as places and spaces for people?



## **ESCR SCOPE AND PROJECT AREA 2**



#### **AREA GOALS AND CHALLENGES:**

- 1) PRESERVE SIGHTLINES AND **CONNECTIONS TO THE WATERFRONT**
- 2) ANTICIPATE FUTURE PROGRAMMING **AND USES IN STUYVESANT COVE**
- 3) STRENGTHEN NORTH-SOUTH ROUTES
- **4) ADDRESS SAFETY AND ACCESS CONCERNS**

# PROJECT AREA 2 DESIGN ANALYSIS AND STUDIES

## **PROJECT AREA 2**

#### FLOODPLAIN EXTENT AND "SEGMENT" BREAKDOWN




## **SEGMENT A - CON-ED NARROWS**



### **SEGMENT A - CON-ED NARROWS**

#### **EXISTING CONDITIONS**







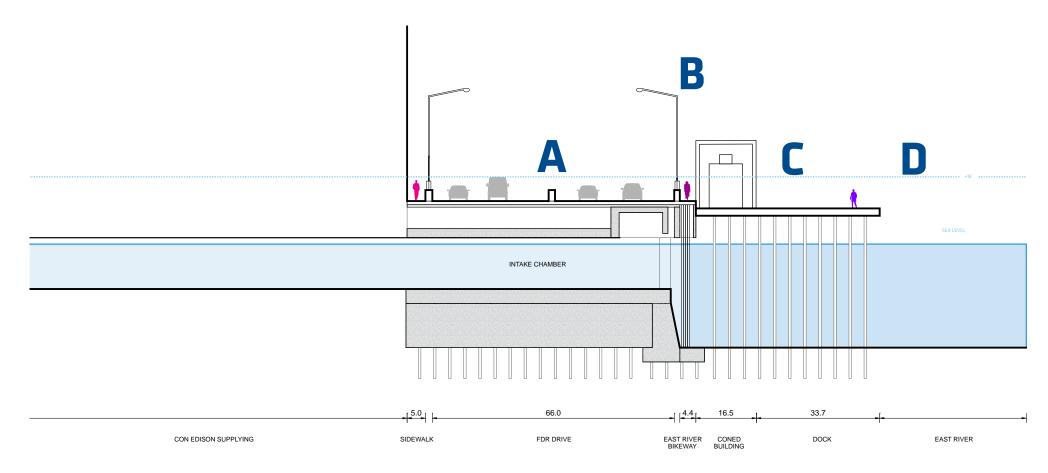


**FDR** 

30" NARROWS ALONG CON-ED HEAD HOUSE

**CON-ED RECEIVING PIER** 

**VIEWS ACROSS EAST RIVER** 



**Cross Section at Con-Ed Pier** 

## SEGMENT B - CAPT. PATRICK J. BROWN WALKWAY



## **SEGMENT B - CAPT. PATRICK J. BROWN WALKWAY**

#### **EXISTING CONDITIONS**







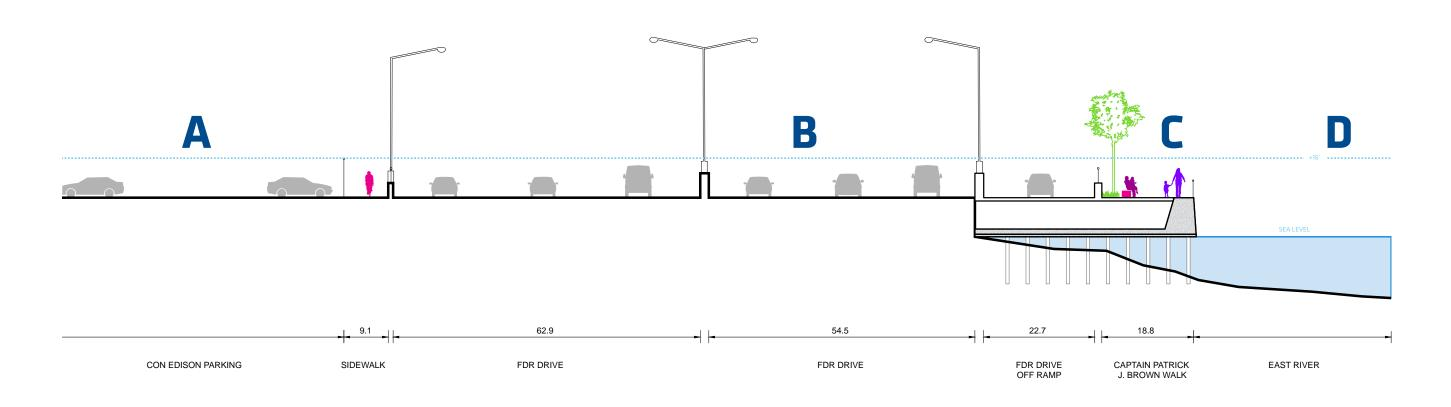


**CON-ED PARKING** LOT

**FDR DRIVE** 

**CAPT. PATRICK J BROWN WALK** 

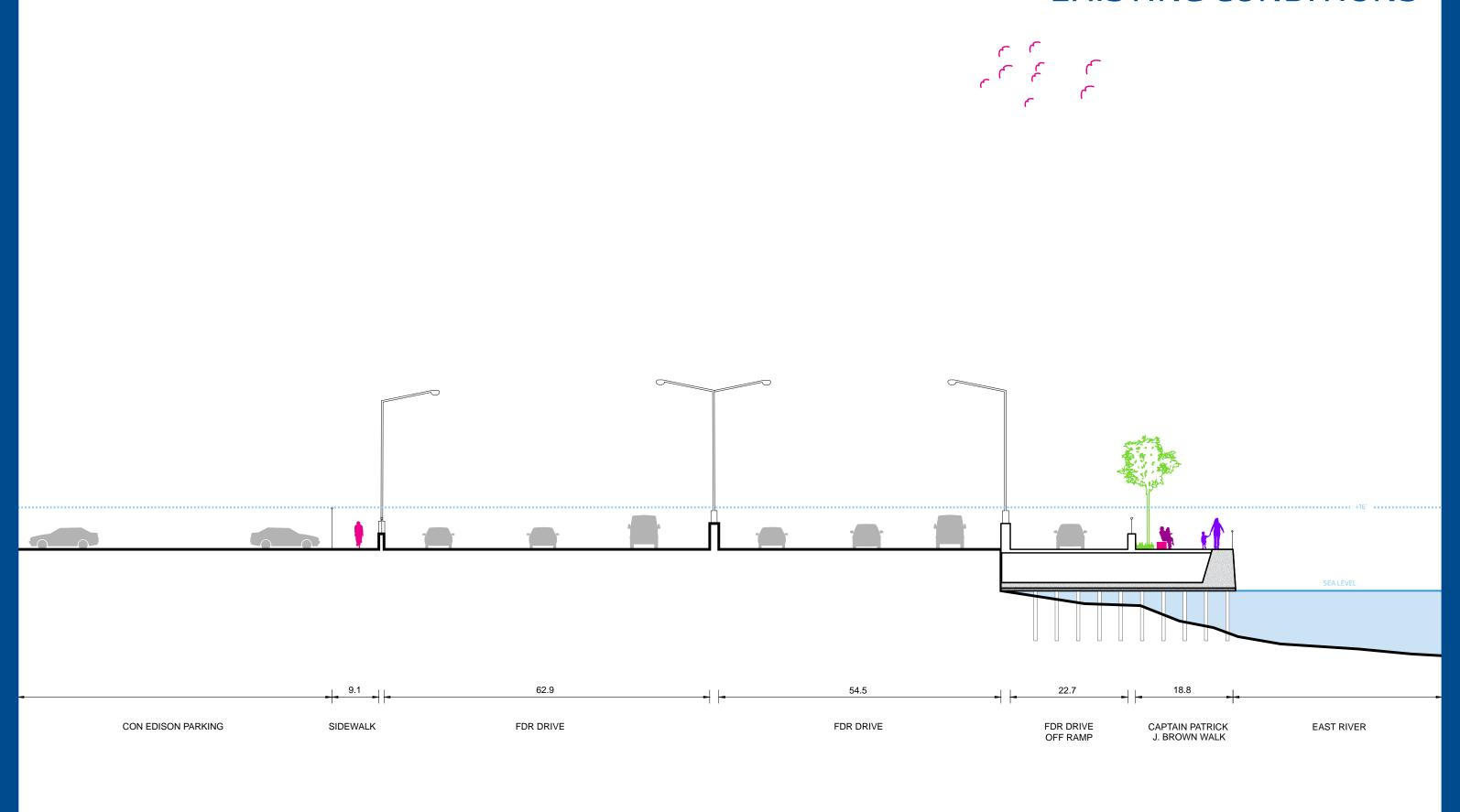
**DISTANT VIEWS TO U.N. AND EAST RIVER** 

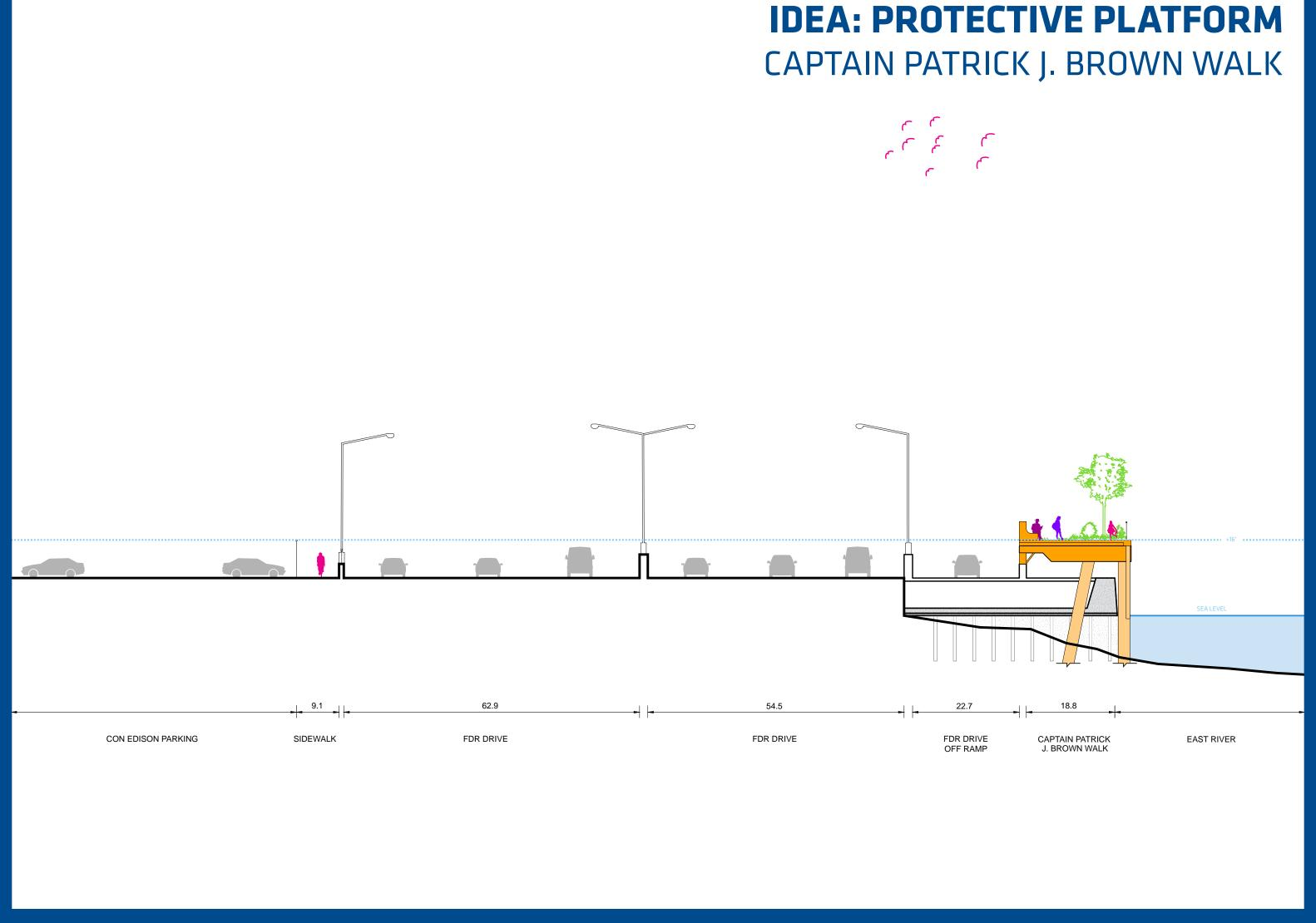


**Cross-Section at Stuyvesant Cove** 

## CAPT. PATRICK J. BROWN WALKWAY

**EXISTING CONDITIONS** 





## **SEGMENTS C+D - STUYVESANT COVE PARK AND FDR VIADUCT**



## **SEGMENTS C+D - STUYVESANT COVE PARK AND FDR VIADUCT**

#### **EXISTING CONDITIONS**

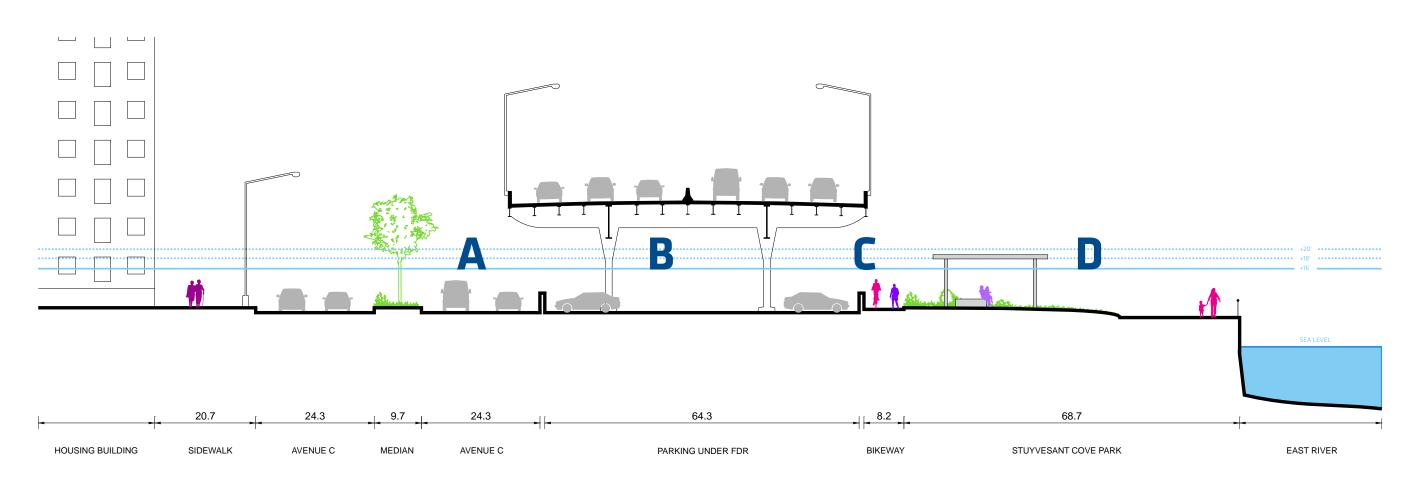






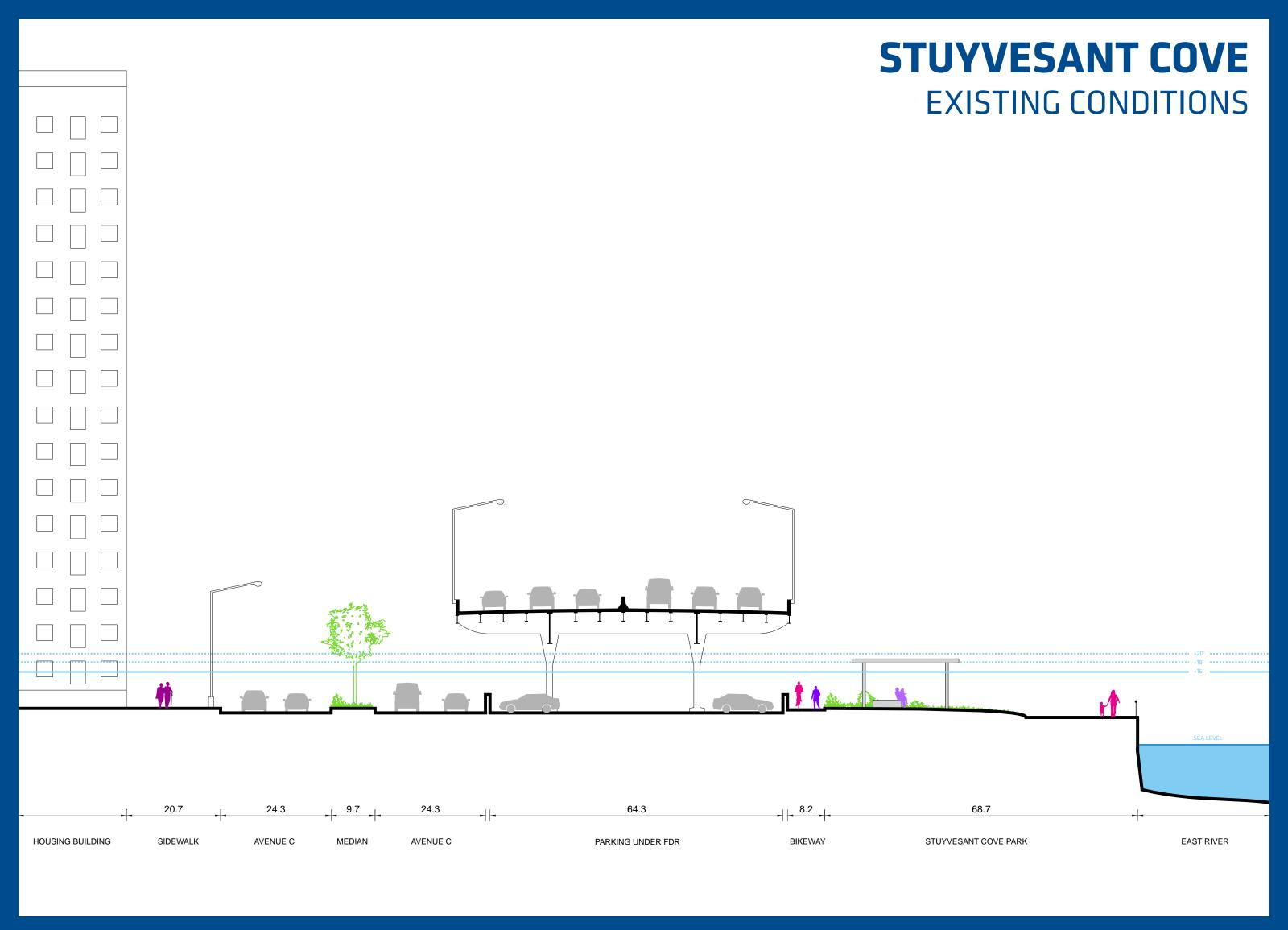


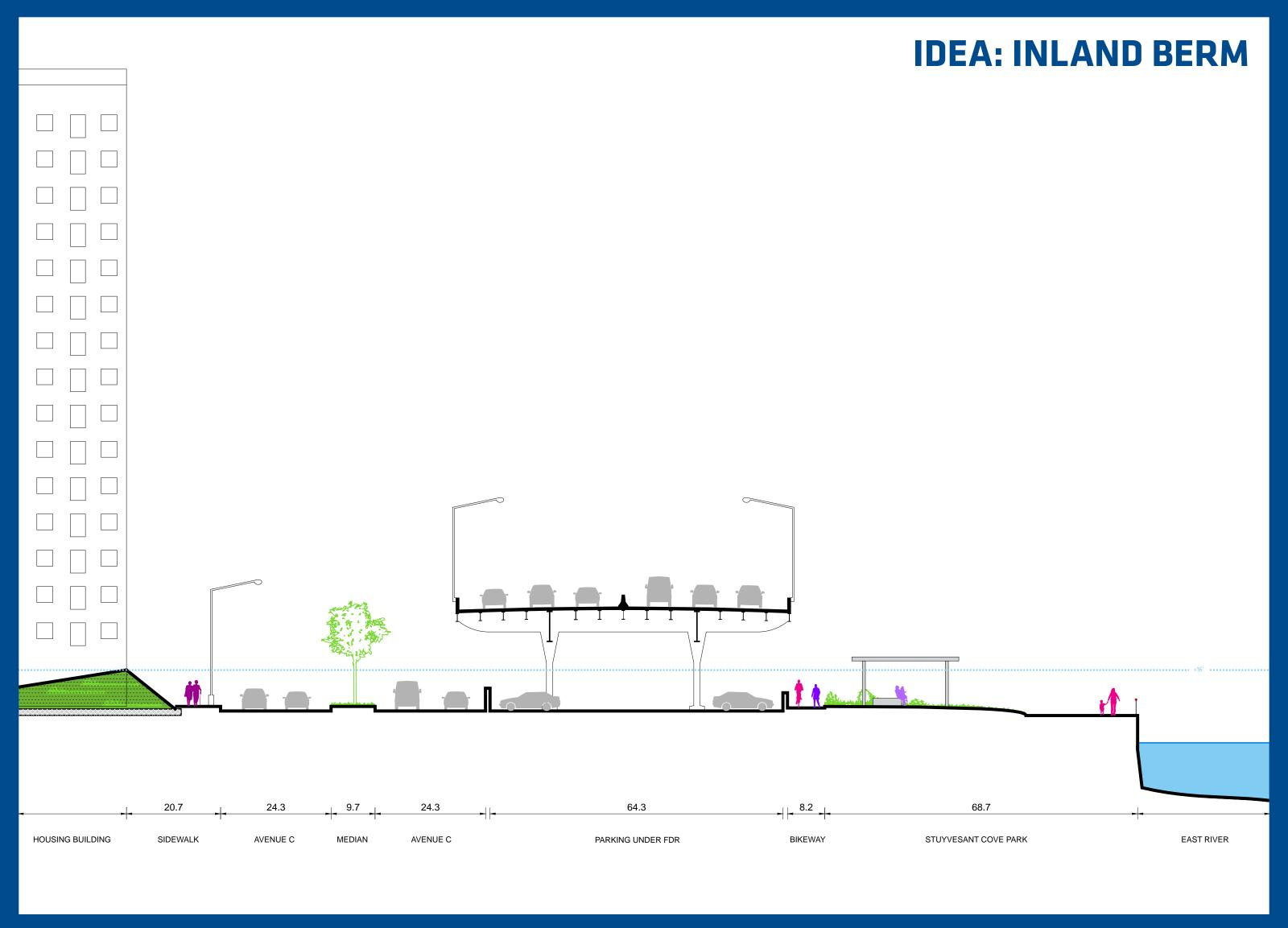
**STUYVESANT COVE PARK AVENUE C UNDER-FDR BIKE PATH** 

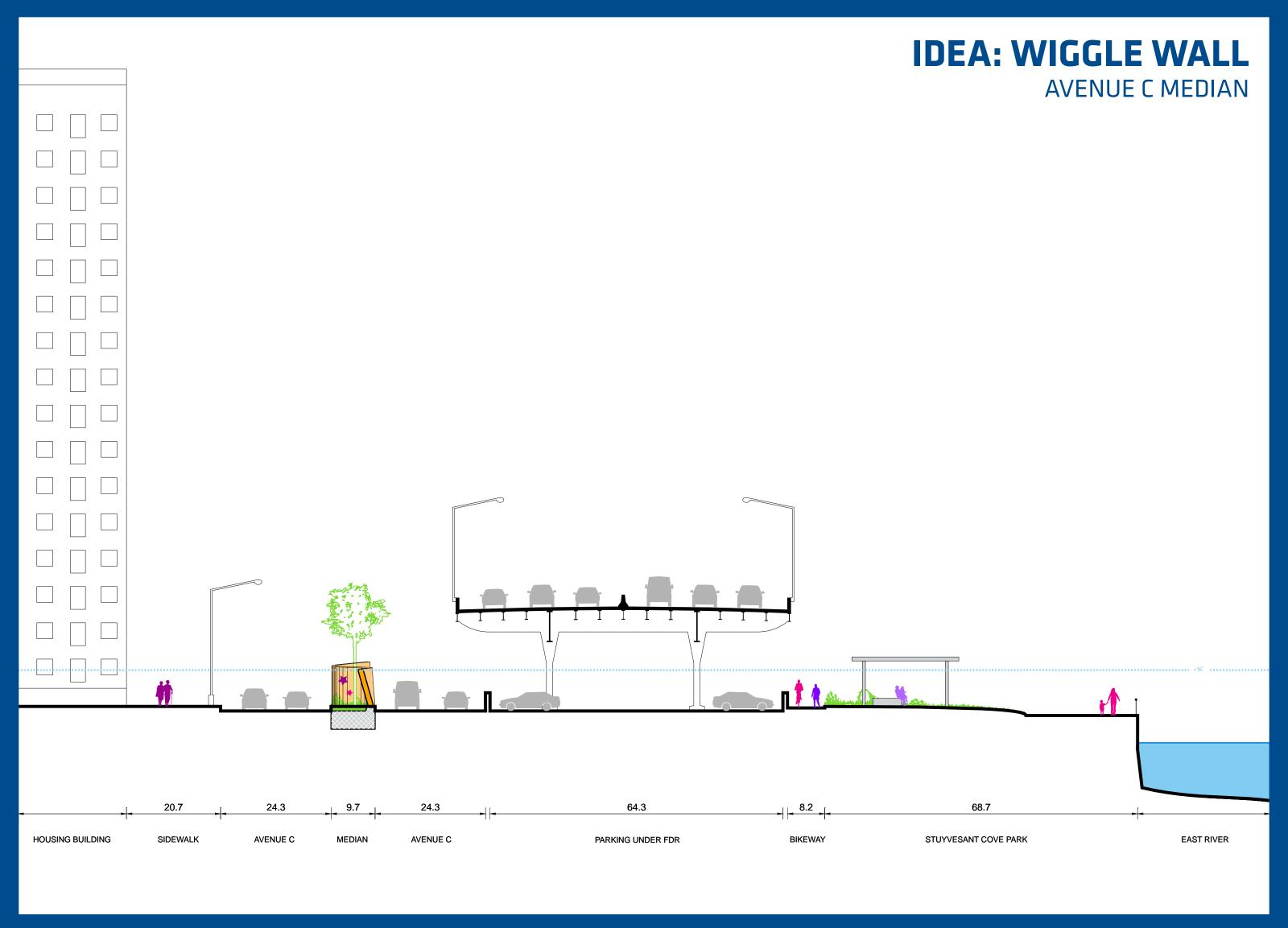


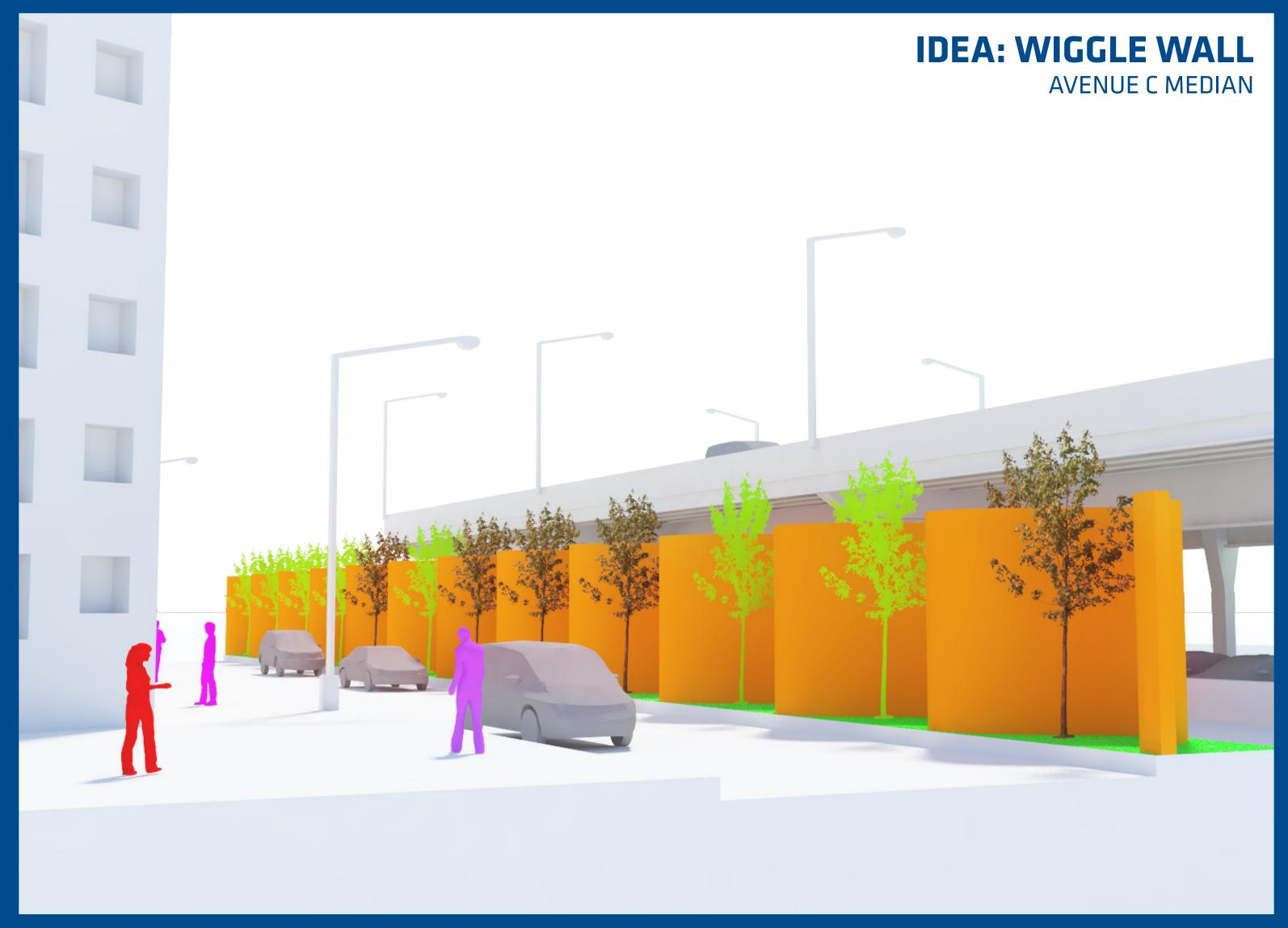
**Cross-Section at Stuyvesant Cove** 

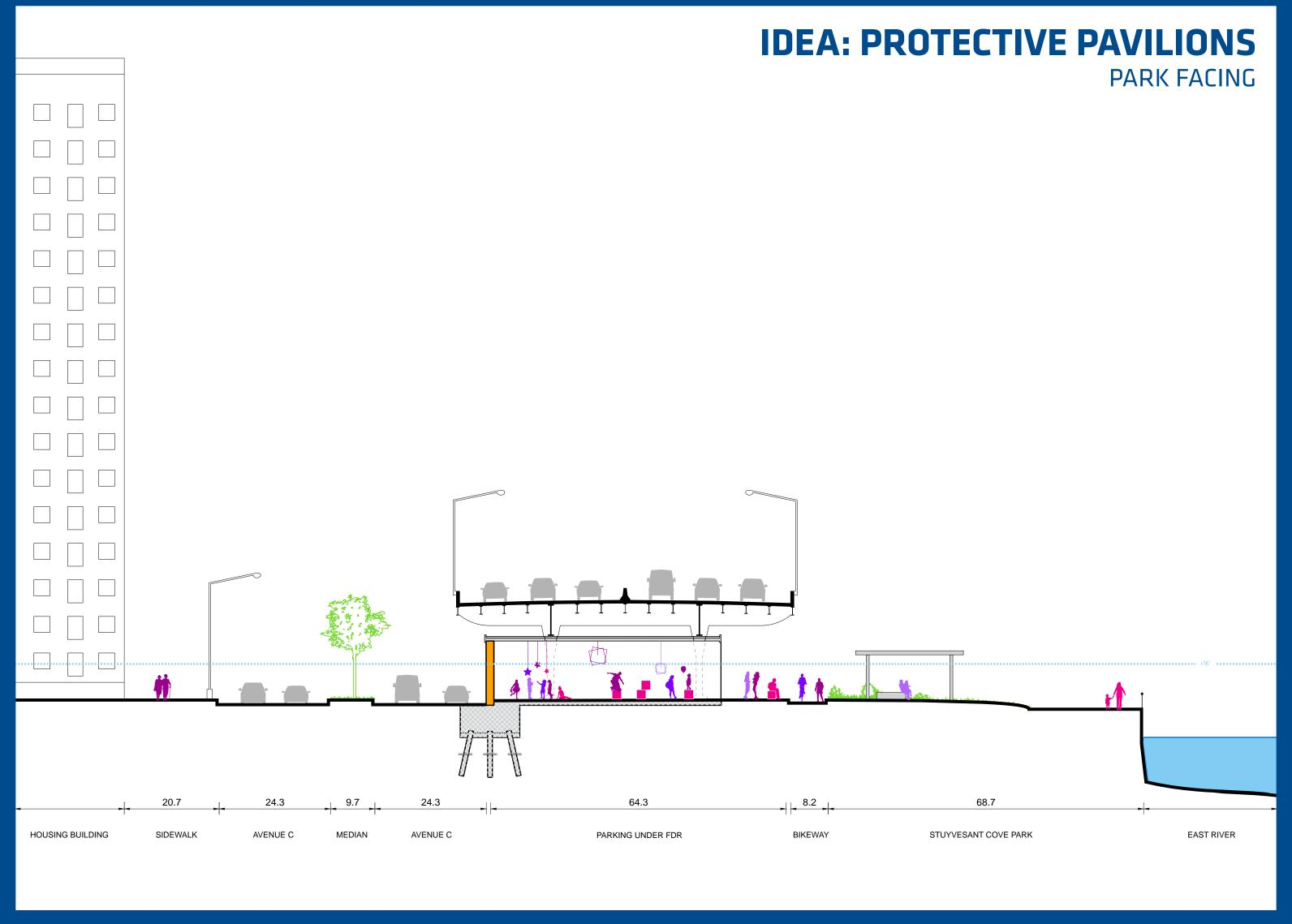
# ALIGNMENT STUDIES STUYVESANT COVE

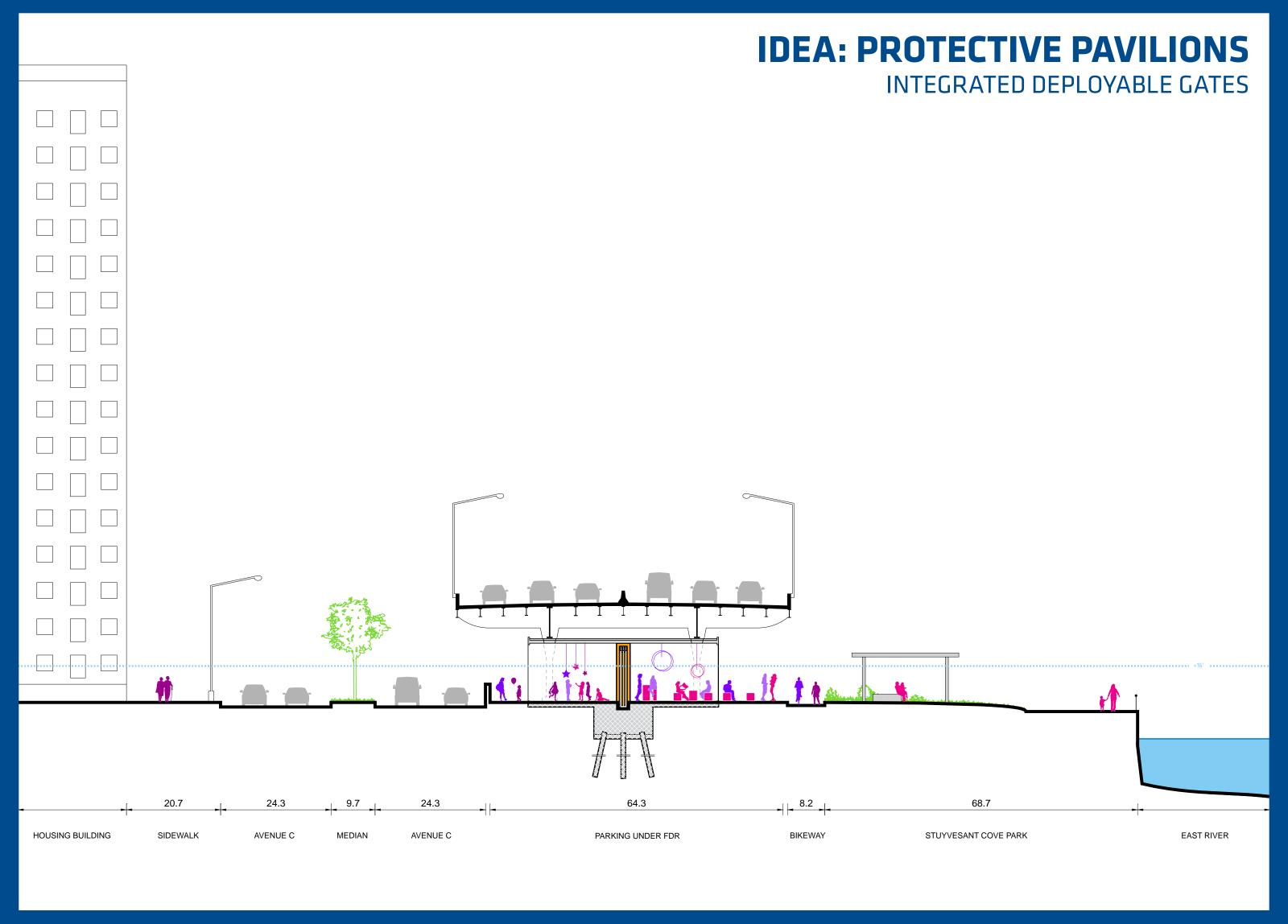


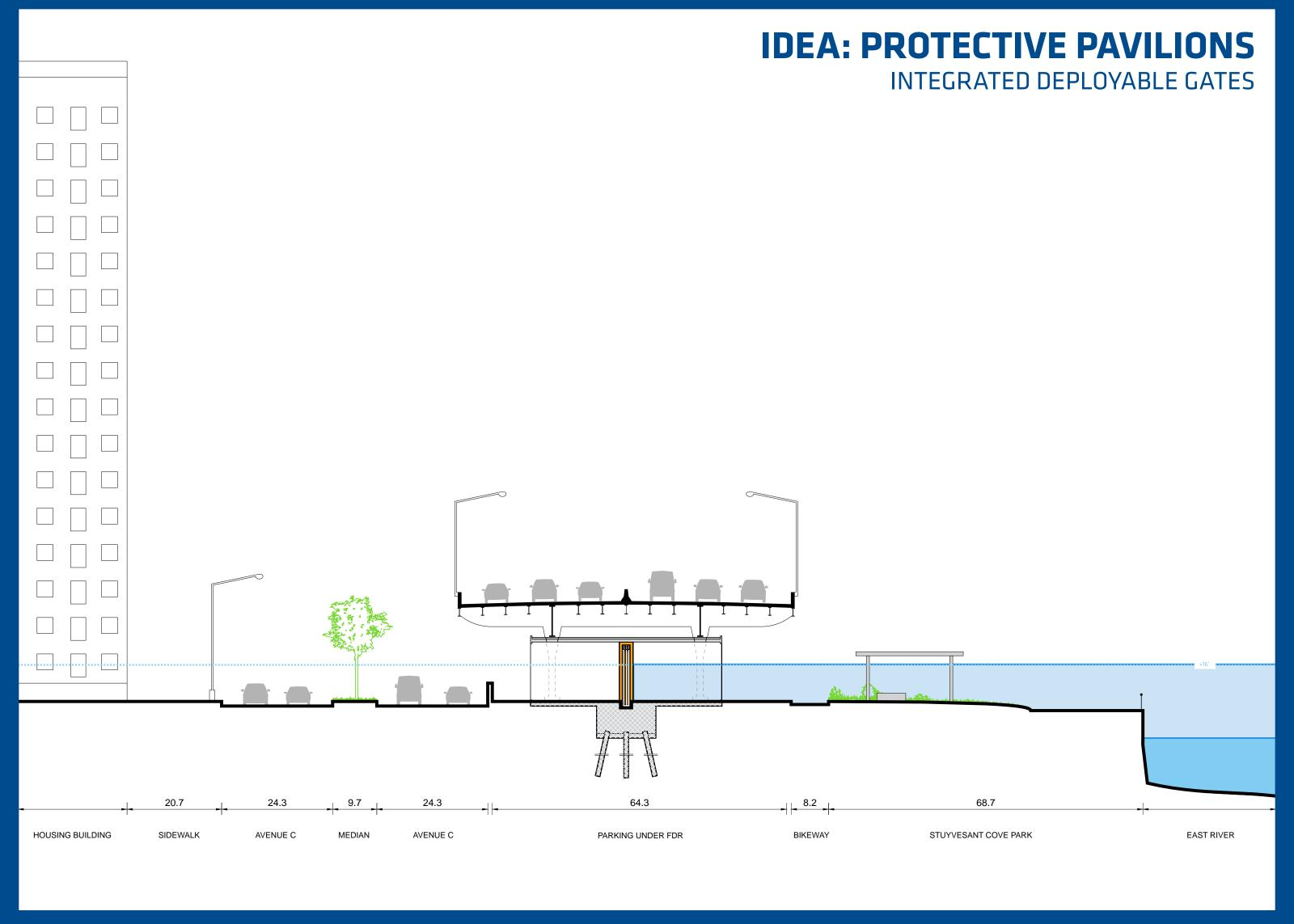







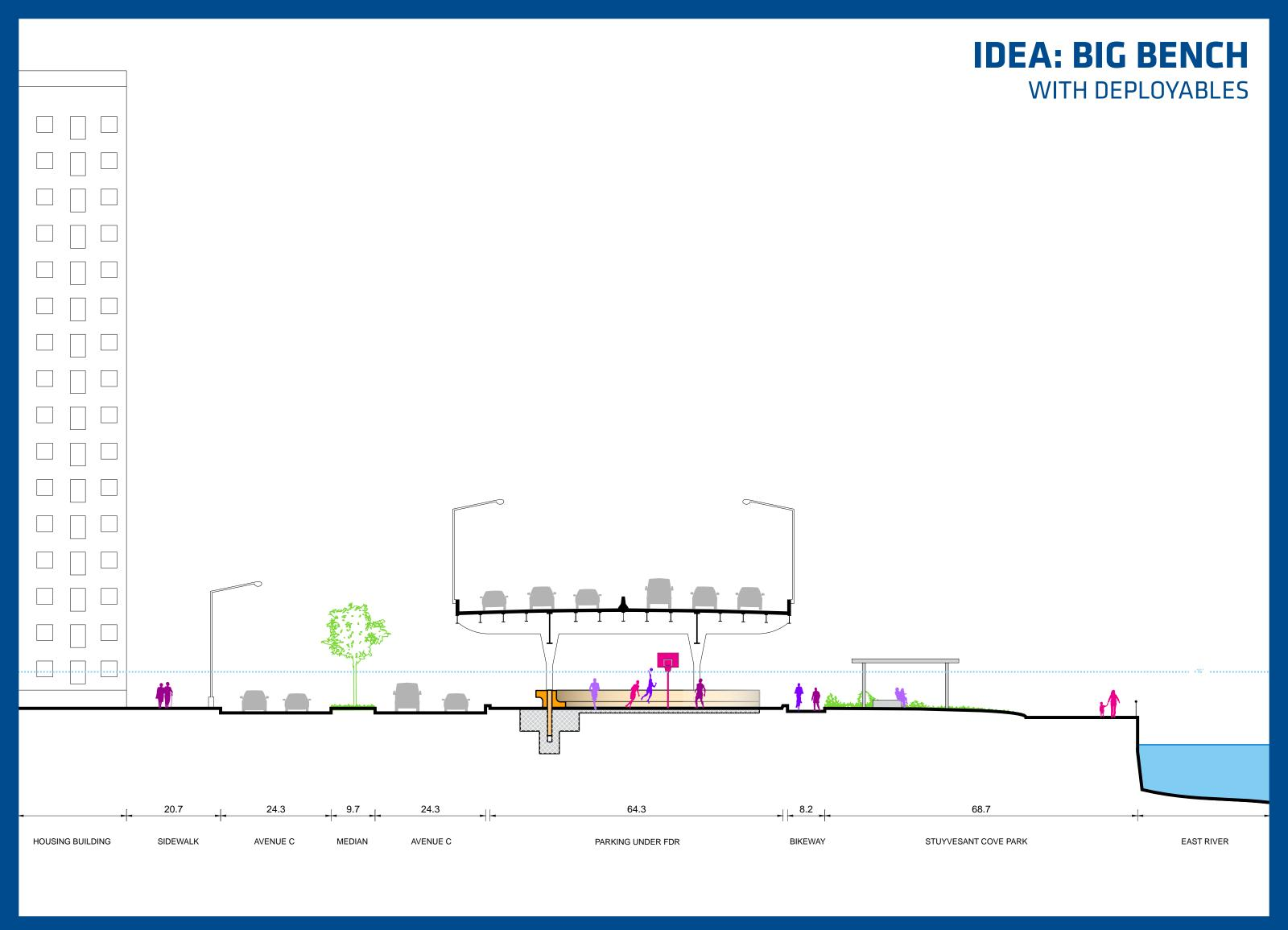


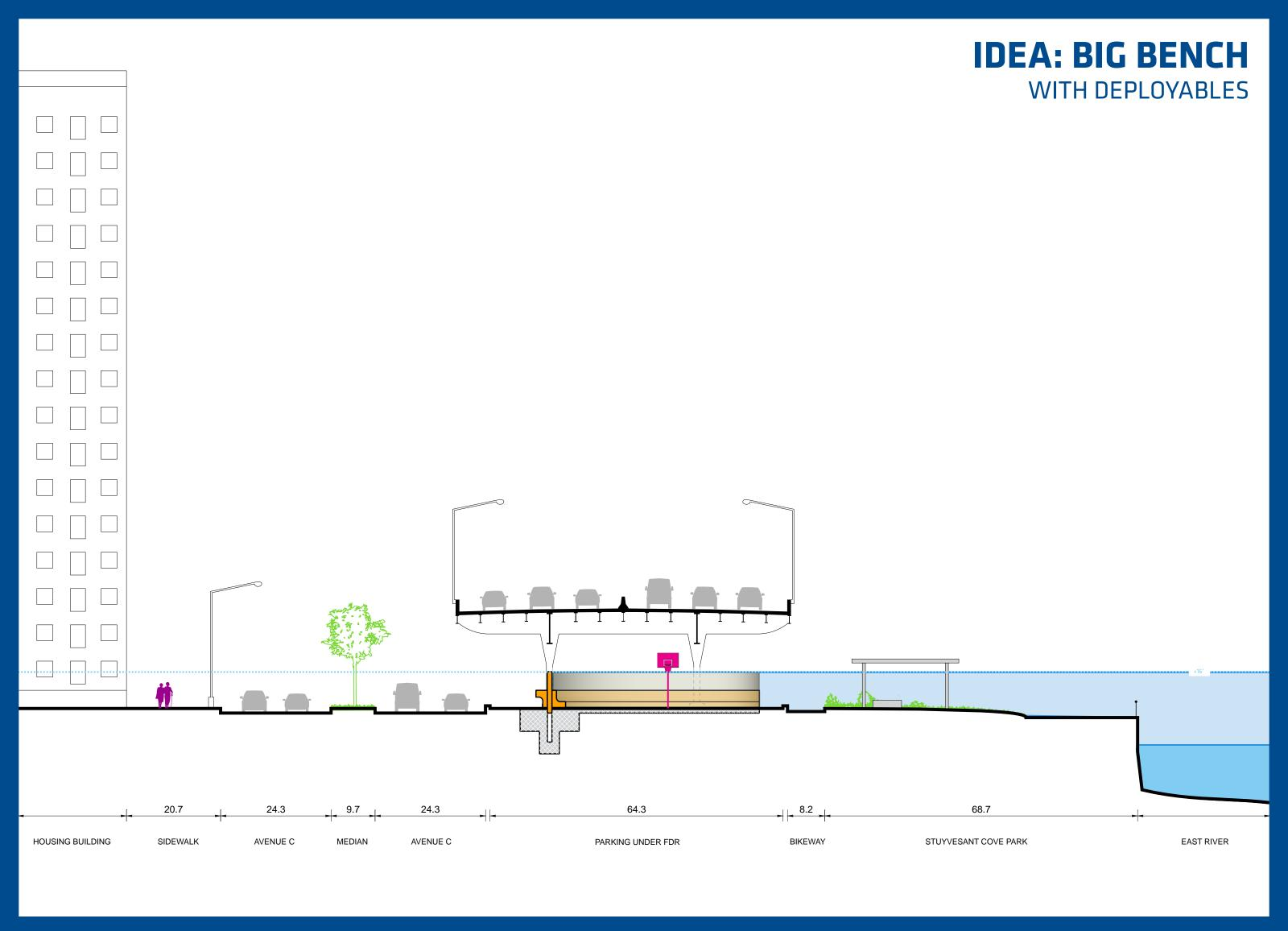


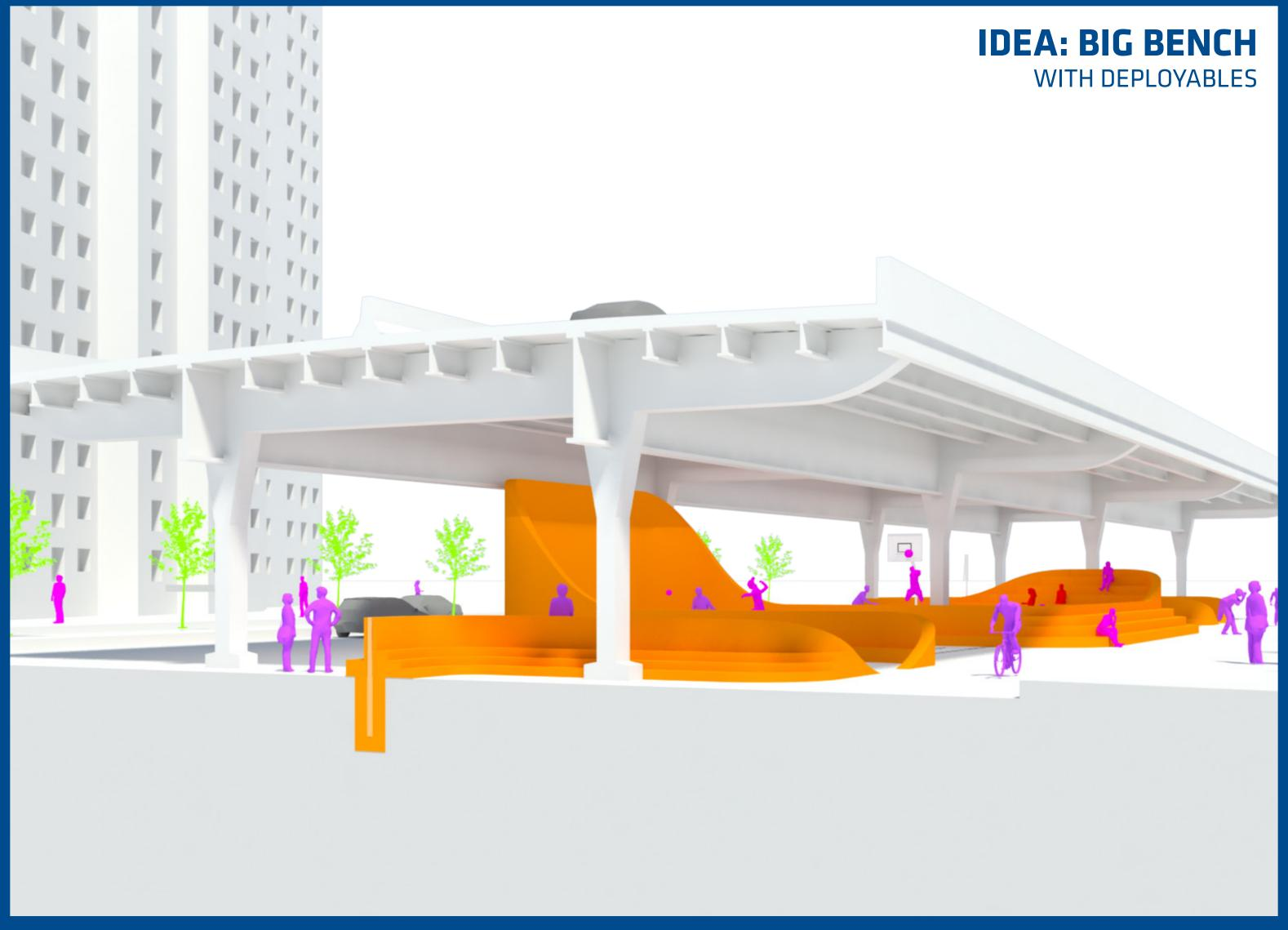











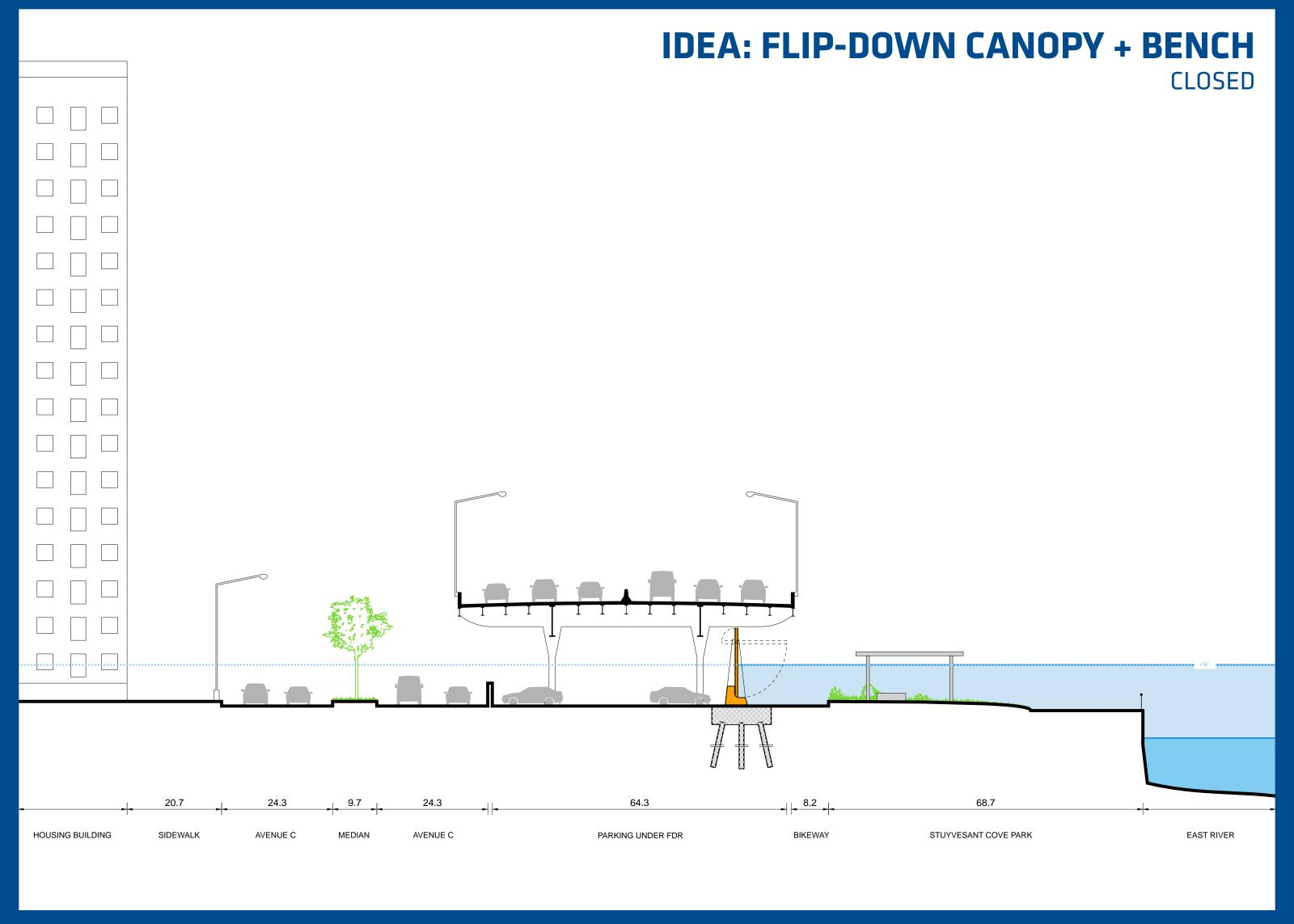







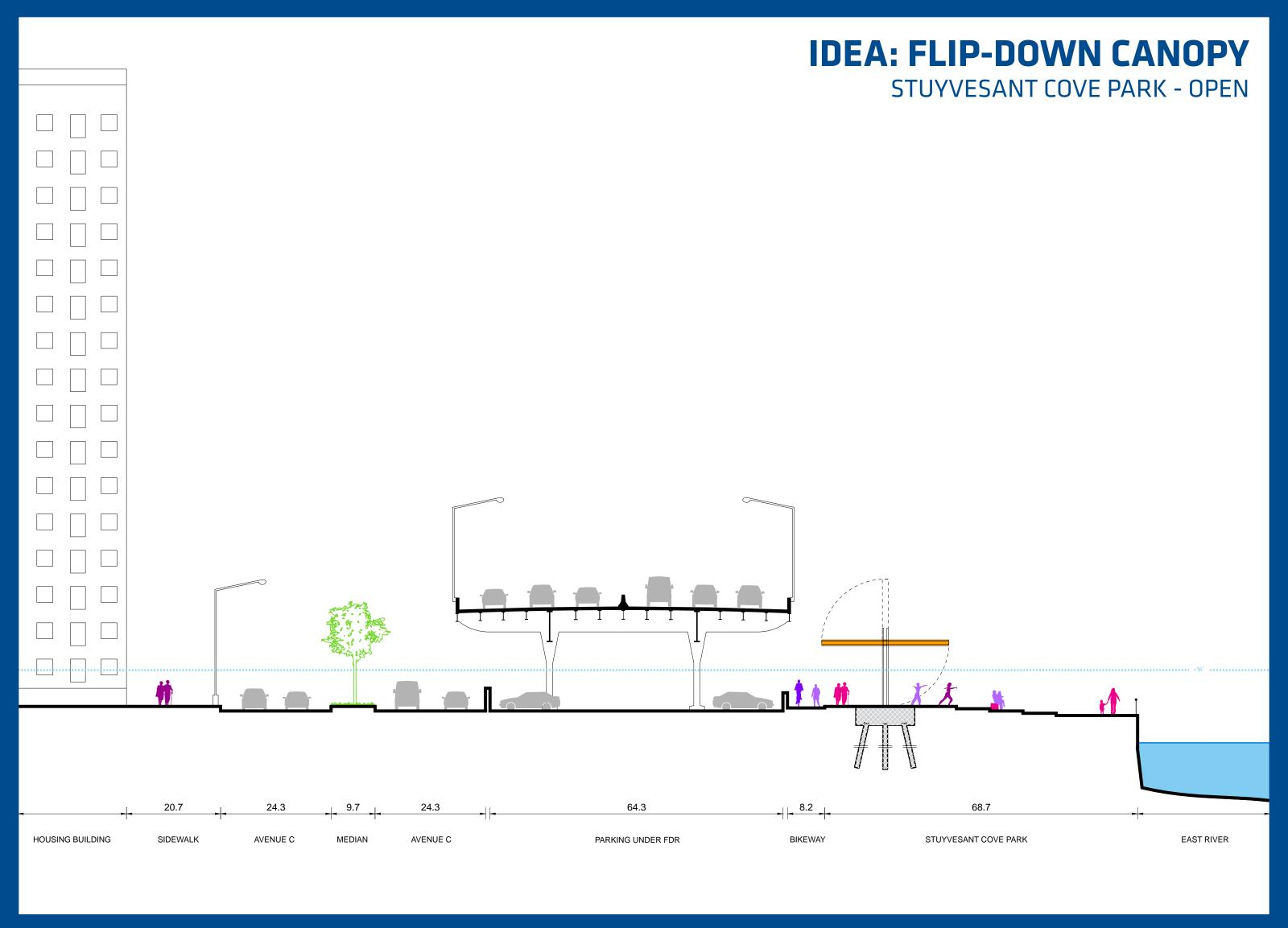


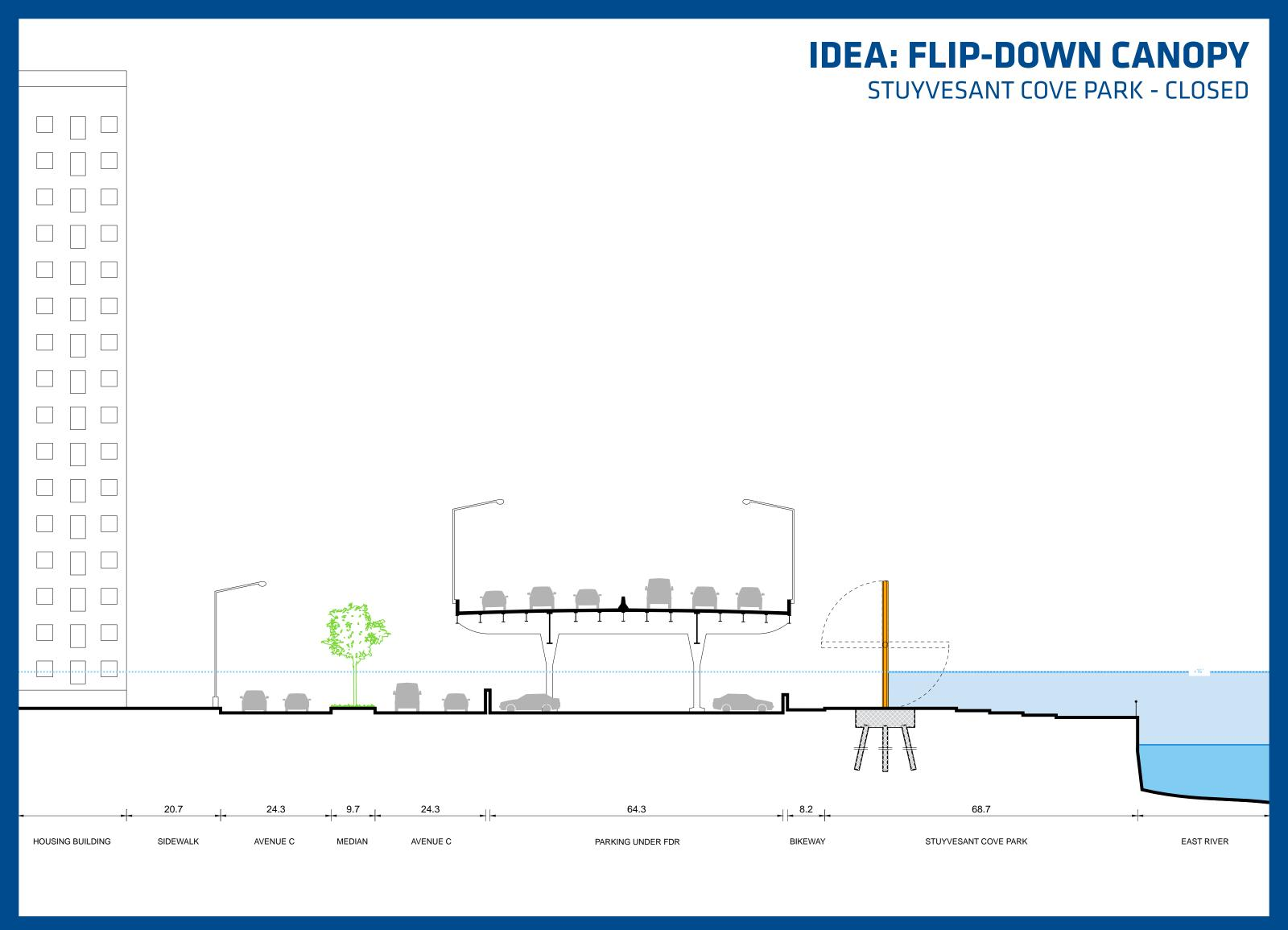


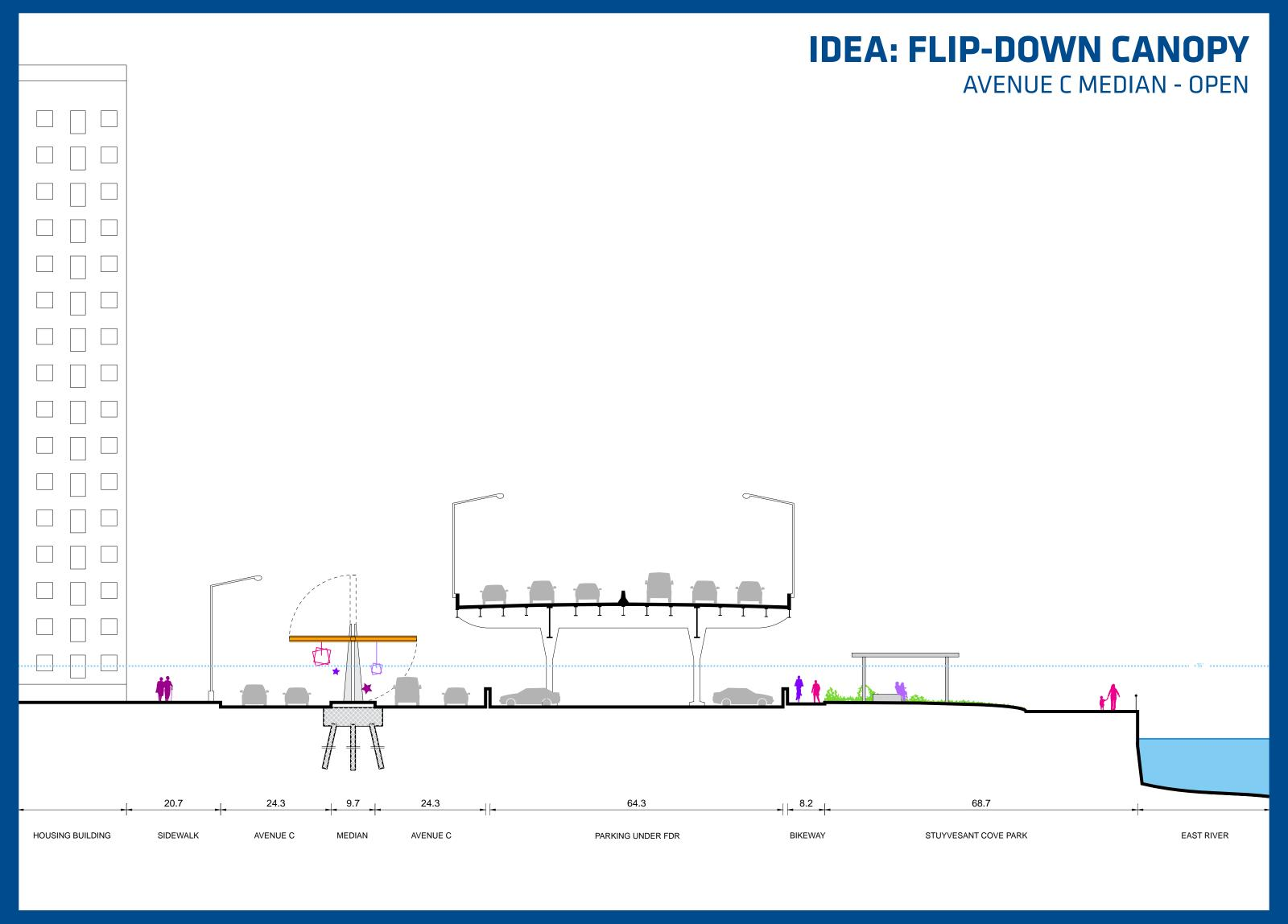


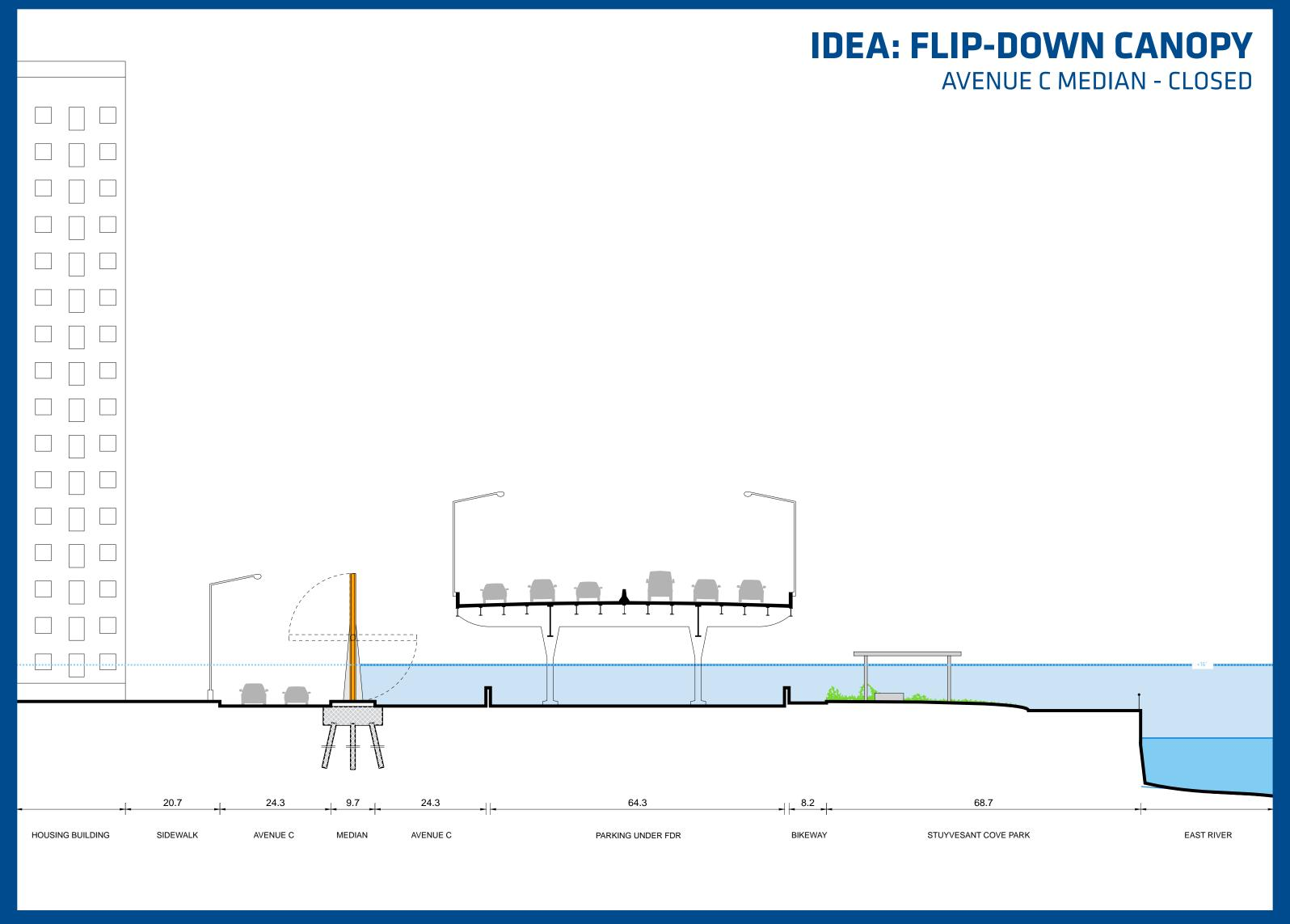








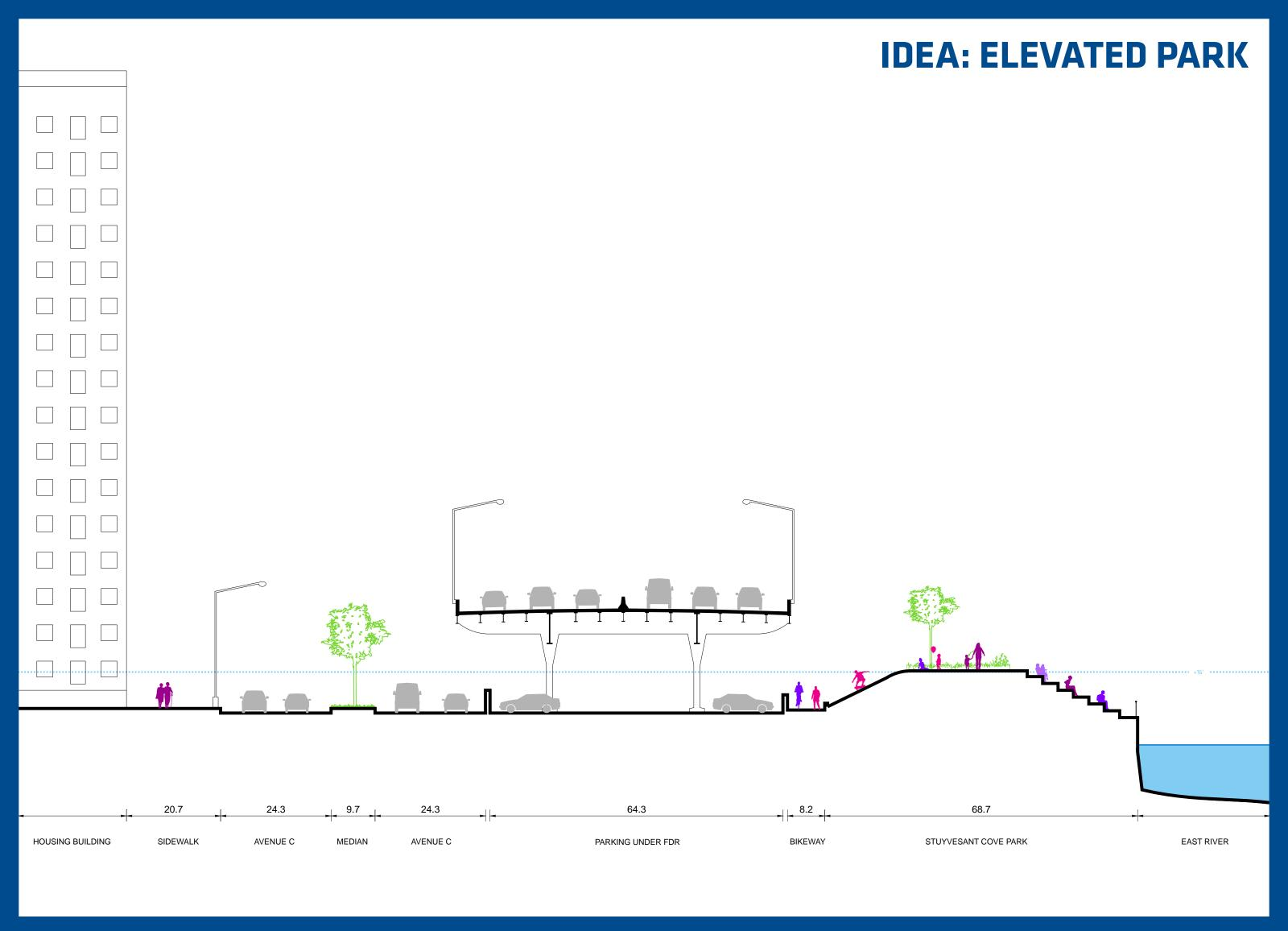

















## SEGMENTE - 23RD STREET TIE-BACK



#### **SEGMENT E - 23RD STREET TIE-BACK**

#### **EXISTING CONDITIONS**





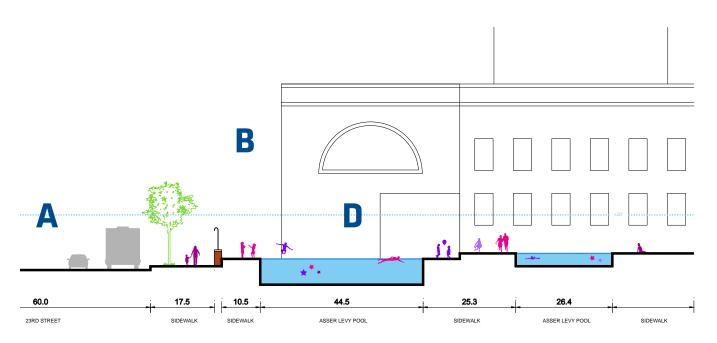


23RD STREET LOOK-**ING WEST** 

**HISTORIC ASSER-LEVY PUBLIC BATHHOUSE** 

**ASSER-LEVY PARK FROM ACROSS 23RD STREET** 

**ASSER LEVY POOL, SUMMER** 





**Section - Asser Levy Pool** 





**Section - Asser Levy Park** 





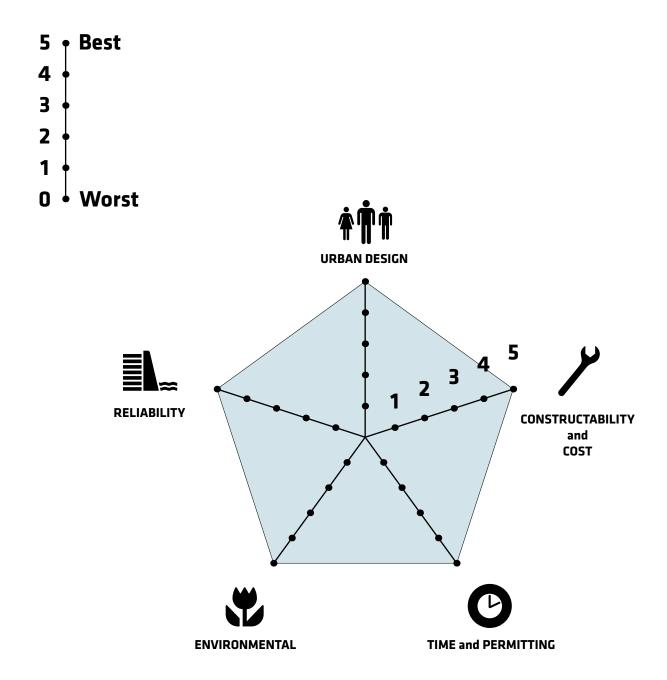


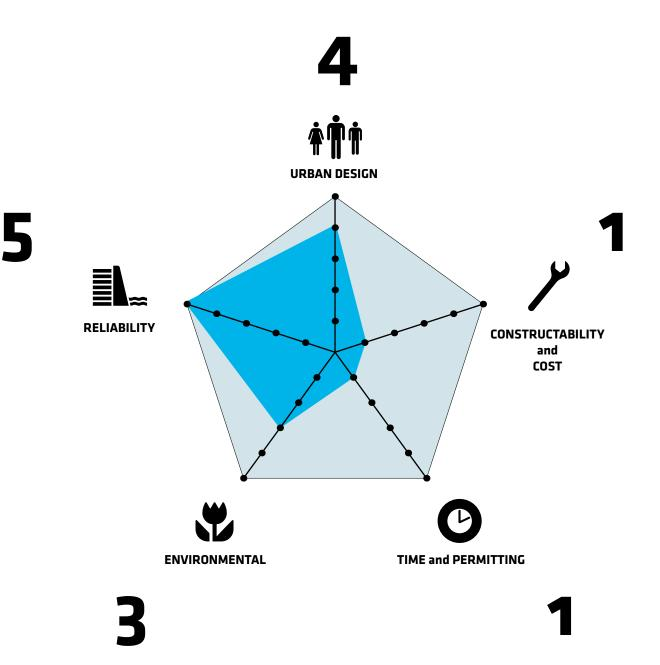




## **ALTERNATIVES EVALUATION**

#### RATING CRITERIA





**5 CRITERIA** 

**EXAMPLE RATING** 

Over 135 residents attended the first round of community engagement workshops for the East Side Coastal Resiliency Project on 03/19 and 03/23.

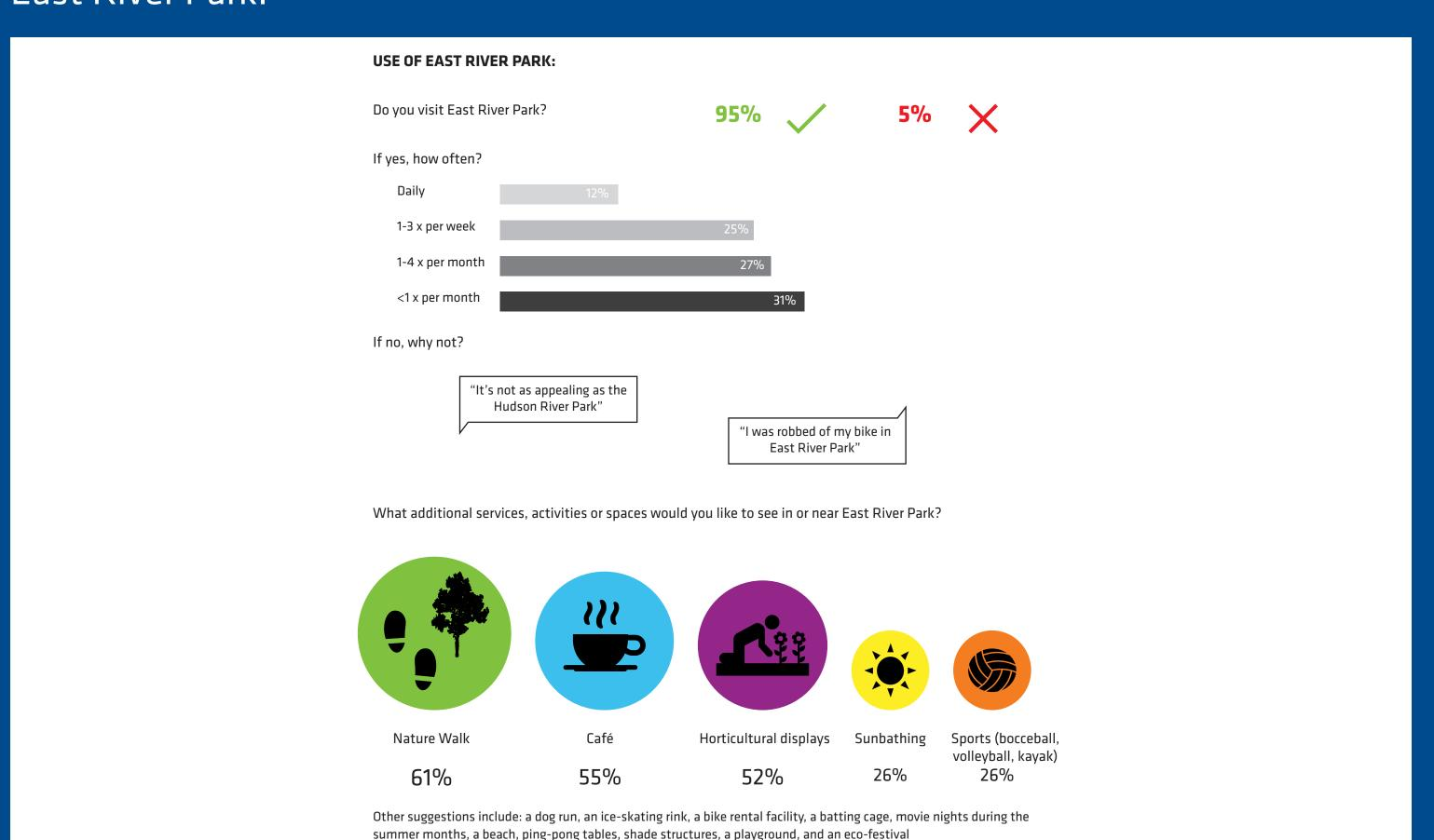


**SESSION 1: MARCH 19TH, BARD HIGH SCHOOL** 

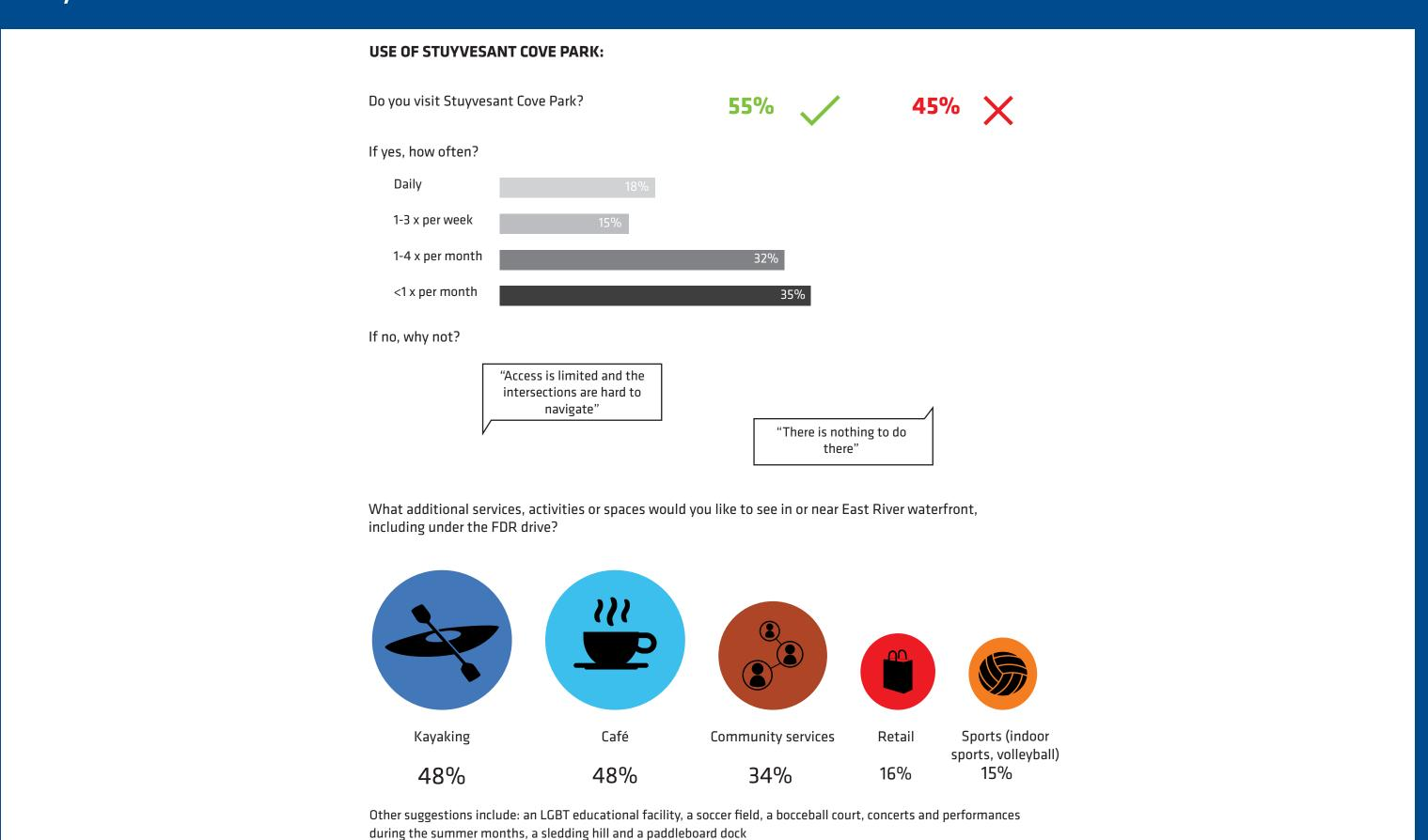


**SESSION 2: MARCH 23RD, WASHINGTON IRVING HIGH SCHOOL** 

A majority of participants would like to see a nature walk (61%) and a cafe (55%) in East River Park.



A majority of participants would like to see a kayak facility (48%) and a cafe (48%) in Stuyvesant Cove Park.



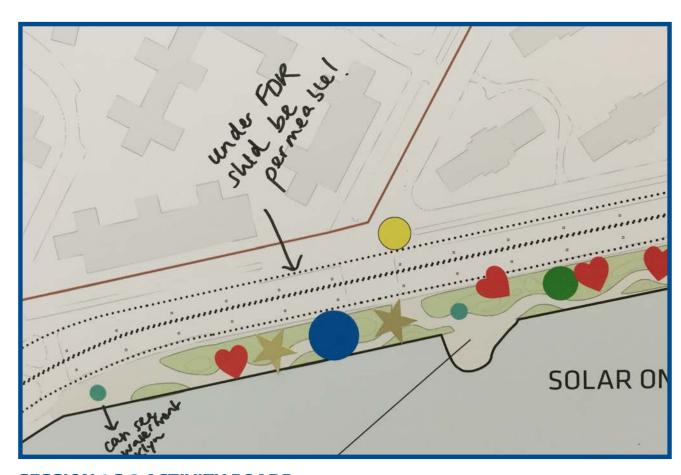
According to survey, 20th Street is the most frequently used access point to Stuyvesant Cove Park, while the Corlears Hook and Delancey Street bridges are the most frequently used connections to East River Park.



Participants voiced concerns about the quality and safety of the pedestrian connections to the waterfront throughout the ESCR Project area.

#### **ACCESS POINTS TO THE WATERFRONT:**

#### **20TH STREET CROSSING**



**SESSION 1 & 2 ACTIVITY BOARD** 



**20TH ST. ACCESS POINT** 

# SIGN IN AT THE FRONT DESK TO STAY IN TOUCH AND HEAR **ABOUT UPCOMING MEETINGS AND ANNOUNCEMENTS!**

FOR MORE INFORMATION ABOUT THE EAST SIDE COASTAL RESILIENCY PROJECT EMAIL US AT:

nycresiliency@cityhall.nyc.gov

#### **NEXT STEPS**

## THE NEXT TWO COMMUNITY MEETINGS **FOCUS ON THE WATERFRONT BETWEEN** MONTGOMERY AND EAST 13<sup>TH</sup> STREET:

MAY 20TH FROM 7:00-9:00PM HENRIETTA SZOLD SCHOOL 293 EAST BROADWAY

MAY 28TH FROM 6:30-8:30PM AT CHURCH OF ST. BRIGID 119 AVENUE B

**TELL YOUR FRIENDS!** 



### **NEXT STEPS**

### THE NEXT TASK FORCE MEETING WILL BE HELD:

JULY 9TH, TIME AND LOCATION COMING SOON

# JOIN A TABLE!

**DISCUSSION 1 (40 Minutes)**Flood Protection Types in Project Area 2

**DISCUSSION 2 (20 Minutes)**Neighborhood Connections in Project Area 2

**REPORT BACK! (15 Minutes)**