FHE CITY RECOR THE CITY RECORD U.S.P.S. 0114-660 Official Journal of The City of New York

VOLUME CXLVII NUMBER 176

THURSDAY, SEPTEMBER 10, 2020

Price: \$4.00

TABLE OF CONTENTS

PUBLIC HEARINGS AND MEETI	NGS
City Council	3533
City Planning Commission	3538
Board of Correction	3551
Design Commission	3552
Board of Education Retirement System .	3552
Emergency Management	3552
Employees' Retirement System	3552
New York City Fire Pension Fund	3553
Landmarks Preservation Commission	3553
Transportation	3554

PROPERTY DISPOSITION

PROCUREMENT	
Police	3557
Housing Preservation and Development .	3557
Office of Citywide Procurement	3557
$Citywide \ Administrative \ Services \ldots \ldots$	3557

Borough of Manhattan Community
College 3558
Citywide Administrative Services 3558
Administration 3558
Correction 3558
Central Office of Procurement 3558
Design and Construction 3558
Environmental Protection 3559
Water Supply 3559
Human Resources Administration 3559
<i>Contracts</i> 3559
Mayor's office of Criminal Justice 3560
<i>Contracts</i> 3560
Parks and Recreation 3560
Police Department
Contract Administration 3560

CONTRACT AWARD HEARINGS

Comptroller																							3561
-------------	--	--	--	--	--	--	--	--	--	--	--	--	--	--	--	--	--	--	--	--	--	--	------

SPECIAL MATERIALS

Empire State Development Corporation .	3561
$Mayor's \ office \ of \ Contract \ Services \ldots \ldots$	3564
Changes in Personnel	3564

LATE NOTICE

THE CITY RECORD

BILL DE BLASIO Mayor

LISETTE CAMILO

Commissioner, Department of Citywide Administrative Services

JANAE C. FERREIRA

Editor, The City Record

Published Monday through Friday except legal holidays by the New York City Department of Citywide Administrative Services under Authority of Section 1066 of the New York City Charter.

Subscription \$500 a year, \$4.00 daily (\$5.00 by mail). Periodicals Postage Paid at New York, NY POSTMASTER: Send address changes to THE CITY RECORD, 1 Centre Street, 17th Floor, New York, NY 10007-1602

Editorial Office/Subscription Changes: The City Record, 1 Centre Street, 17th Floor, New York, NY 10007-1602 (212) 386-0055

Visit The New City Record Online (CROL) at www.nyc.gov/cityrecord for a searchable database of all notices published in the City Record.

PUBLIC HEARINGS AND MEETINGS

See Also: Procurement; Agency Rules

CITY COUNCIL

PUBLIC HEARINGS

NOTICE OF PUBLIC HEARING

NOTICE IS HEREBY GIVEN that the Council has scheduled the following remote public hearing on the matter indicated below:

The Subcommittee on Landmarks, Public Sitings and Dispositions will hold a remote public hearing on the following

matters, commencing at 2:00 P.M. on September 10, 2020, at https://council.nyc.gov/livestream/. Please visit https://council. nyc.gov/testify/ in advance for information about how to testify and how to submit written testimony.

BETH HAMEDRASH HAGODOL SYNAGOGUE (ORIGINALLY NORFOLK STREET BAPTIST CHURCH) LANDMARK RESCISSION

MANHATTAN CB - 3

20215002 HIM (N 210020 HIM)

The Landmarks Preservation Commission's proposed Rescission of the Landmark Designation of Beth Hamedrash Hagodol Synagogue (originally the Norfolk Street Baptist Church), located at 60-64 Norfolk Street (Tax Map Block 346, Lot 37) (DL-518/LP-0637A, submitted, pursuant to Section 3020 of the New York City Charter and Section 25-303 of the Administrative Code of the City of New York.

KINGSLAND HOMESTEAD

20215003 HIQ (N 210018 HIQ)

The Landmarks Preservation Commission's proposed an Amendment of the Landmark Designation of Kingsland Homestead, located at 143-35 37th Avenue (Tax Map Block 5012, p/o Lot 60) (DL-518/LP-0005A), pursuant to Section 3020 of the New York City Charter.

ALEXANDER HAMILTON HOUSE (AKA HAMILTON GRANGE)

MANHATTAN CB - 10

QUEENS CB - 7

20215004 HIM (N 210019 HIM)

The Landmarks Preservation Commission's proposed an Amendment of the Landmark Designation of Alexander Hamilton House, (aka Hamilton Grange) located at 414 West 141st Street (Tax Map Block 1957, p/o Lot 140) (DL-518/LP-0317A), pursuant to Section 3020 of the New York City Charter.

WEEKSVILLE NCP AT PROSPECT PLACE

BROOKLYN CB - 8

C 200106 HAK

Application submitted by the New York City Department of Housing Preservation and Development (HPD):

BROOKLYN CB - 7

- 1) pursuant to Article 16 of the General Municipal Law of New York State for:
 - the designation of property, located at 1559-1563
 Prospect Place (Block 1363, Lots 90, 91 and 92) as an Urban Development Action Area; and
 - b) an Urban Development Action Area Project for such area; and
- 2) pursuant to Section 197-c of the New York City Charter for the disposition of such properties to a developer to be selected by HPD;

to facilitate the construction of one building containing a total of approximately 44 units of affordable housing, Borough of Brooklyn, Community District 8.

OLD STANLEY-641 CHAUNCEY

C 200188 HAK

Application submitted by the Department of Housing Preservation and Development (HPD):

- 1. pursuant to Article 16 of the General Municipal Law of New York State for:
 - a. the designation of property, located at 641 Chauncey Street (Block 3444, Lot 18) as an Urban Development Action Area; and
 - b. Urban Development Action Area Project for such area; and
- 2. pursuant to Section 197-c of the New York City Charter for the disposition of such property to a developer to be selected by HPD;

to facilitate the development of a four-story building containing approximately eight affordable using units.

OLD STANLEY 641 CHAUNCEY - ARTICLE XI

BROOKLYN CB-4

BROOKLYN CB - 4

20205415 HAK

Application submitted by the New York City Department of Housing Preservation and Development, pursuant to Section 577 of Article XI of the Private Housing Finance Law for approval of a real property tax exemption, for property, located at 641 Chauncey Street (Block 3444, Lot 18), Borough of Brooklyn, Council District 37, Community District 4.

OLD STANLEY II - UDAAP/ARTICLE XI

BROOKLYN CB-4

20205416 HAK

Application submitted by the New York City Department of Housing Preservation and Development, pursuant to Article 16 of the General Municipal Law and Section 577 of Article XI of the Private Housing Finance Law for approval of an urban development action area project, waiver of the area designation requirement, waiver of the requirements of Sections 197-c and 197-d of the New York City Charter, and approval of real property tax exemptions for property, located at 676 Central Avenue (Block 3440, Lot 35) and 1277 DeKalb Avenue (Block 3232, Lot 63), Council Districts 34 and 37.

OPEN DOOR BED STUY CENTRAL AND NORTH I – UDAAP/ARTICLE XI

BROOKLYN CBS - 3 AND 8

20205417 HAK

Application submitted by the New York City Department of Housing Preservation and Development, pursuant to Article 16 of the General Municipal Law and Section 577 of Article XI of the Private Housing Finance Law for approval of an urban development action area project, waiver of the area designation requirement, waiver of the requirements of Sections 197-c and 197-d of the New York City Charter, and approval of a real property tax exemption for property, located at 358 Malcolm X Boulevard (Block 1686, Lot 48), 1662 Bergen Street (Block 1356, Lot 6), 821 Willoughby Avenue (Block 1589, Lot 58), 697A Jefferson Avenue (Block 1651, Lot 52), 687A Hancock Street (Block 1657, Lot 59), 278 Bainbridge Street (Block 1687, Lot 47), 191 Chauncey Street (Block 1687, Lot 73), 191R Chauncey Street (Block 1687, Lot 173), 179 Chauncey Street (Block 1687, Lot 80), 13 Hunterfly Place (Block 1708, Lot 67), 50 Buffalo Avenue (Block 1710, Lot 49), 54 Buffalo Avenue (Block 1710, Lot 51), and 1835 Atlantic Avenue (Block 1710, Lot 52) Council District 36.

For questions about accessibility and requests for additional accommodations, please contact swerts@council.nyc.gov or nbenjamin@council.nyc.gov or (212) 788-6936, at least three (3) business days before the hearing.

Accessibility questions: Maria Sabalvaro, msabalvaro@council.nyc.gov, by: Tuesday, September 8, 2020, 3:00 P.M. Accessibility questions: Maria Sabalvaro, msabalvaro@council.nyc.gov,

Accessibility questions: Maria Sabalvaro, msabalvaro@council.nyc.gov, by: Tuesday, September 8, 2020 3:00 PM

s3-10

NOTICE IS HEREBY GIVEN that the Council has scheduled the following remote public hearing on the matter indicated below:

The Subcommittee on Zoning and Franchises will hold a remote public hearing on the following matters, commencing at 10:00 A.M. on September 15, 2020, at <u>https://council.nyc.gov/livestream/</u>. Please visit <u>https://council.nyc.gov/testify/</u> in advance for information about how to testify and how to submit written testimony.

INDUSTRY CITY

C 190296 ZMK

Application submitted by 1-10 Bush Terminal Owner L.P. and 19-20 Bush Terminal Owner L.P., pursuant to Sections 197-c and 201 of the New York City Charter for an amendment of the Zoning Map, Section No. 16b:

- 1. changing from an M3-1 District to an M2-4 District property bounded by:
 - a. 32nd Street and its northwesterly centerline prolongation, 3rd Avenue, 36th Street, a line 100 feet northwesterly of 3rd Avenue, 37th Street, and 2nd Avenue; and
 - b. 39th Street, 2nd Avenue, 41st Street and its northwesterly centerline prolongation, a line 245 feet northwesterly of 1st Avenue, the northwesterly centerline prolongation of former 40th Street*, and a line 560 feet northwesterly of 1st Avenue; and
- 2. establishing a Special Industry City District (IC) bounded by:
 - a. 32nd Street and its northwesterly centerline prolongation, 3rd Avenue, a line 45 feet northeasterly of 37th Street, a line 100 feet northwesterly of 3rd Avenue, 37th Street, and 2nd Avenue; and
 - b. 39th Street, 2nd Avenue, 41st Street and its northwesterly centerline prolongation, a line 245 feet northwesterly of 1st Avenue, the northwesterly centerline prolongation of former 40th Street*, and a line 560 feet northwesterly of 1st Avenue;

as shown on a diagram (for illustrative purposes only) dated October 28, 2019, and subject to the conditions of CEQR Declaration E-527.

*Note: 40th Street between 1st Avenue and 2nd Avenue is proposed to be demapped under a concurrent related application (C 160146 MMK) for a change in the City Map.

INDUSTRY CITY BROOKLYN CB - 7

C 190297 ZSK

Application submitted by 1-10 Bush Terminal Owner L.P. and 19-20 Bush Terminal Owner L.P., pursuant to Sections 197-c and 201 of the New York City Charter for the grant of a special permit, pursuant to Section 129-21* of the Zoning Resolution to modify:

- 1. the use regulations of Section 42-10 (Uses Permitted As-Of-Right); and
- the bulk regulations of Section 43-12 (Maximum Floor Area Ratio), Section 43-20 (Yard Regulations), and Section 43-43 (Maximum Height of Front Wall and Required Front Setbacks);

in connection with a proposed commercial use development involving one or more zoning lots, planned as a unit and comprise an area of at least 1.5 acres, on properties generally bounded by 2nd Avenue, the northwesterly centerline prolongation of 32nd Street, 3rd Avenue, and 37th Street (Block 679, Lot 1; Block 683, Lot 1; Block 687, Lot 1; Block 691, Lots 1 & 44; Block 695, Lots 1, 20, 37, 38, 39, 40, 41, 42 & 43), and 39th Street, 2nd Avenue, 41st Street and its northwesterly centerline prolongation, a line 245 feet northwesterly of 1st Avenue, the northwesterly centerline of former 40th Street***, and a line 560 feet northwesterly of 1st Avenue (Block 706, Lots 1, 20, 24 & 101; Block 710, Lot 1), in M1-2 and M2-4** Districts, within the Special Industry City District*.

*Note: a zoning text amendment is proposed to create a Special Industry City District (IC) and to create a new special permit within the special district under a concurrent related application (N 190298 ZRK).

**Note: the development sites are proposed to be rezoned by changing an M3-1 District to a M2- 4 Districts, and by establishing a Special Industry City District (IC), under a concurrent related application (C 190296 ZMK) for a Zoning map change.

*** Note: 40th Street between 1st Avenue and 2nd Avenue is proposed to be demapped under a concurrent related application (C 160146 MMK) for a change in the City Map.

INDUSTRY CITY BROOKLYN CB - 7

N 190298 ZRK

Application submitted by 1-10 Bush Terminal Owner L.P. and 19-10 Bush Terminal Owner L.P., pursuant to Section 201 of the New York City Charter, for an amendment of the Zoning Resolution of Matter underlined is new, to be added:

ARTICLE VI - SPECIAL REGULATIONS APPLICABLE TO CERTAIN AREAS

* *

Chapter 2 – Special Regulations Applying in the Waterfront Area

* * *

ARTICLE I - GENERAL PROVISIONS

Matter <u>struck out</u> is to be deleted; Matter within # # is defined in Section 12-10;

Chapter 1 - Title, Establishment of Controls and Interpretation of Regulations

* * * indicates where unchanged text appears in the Zoning Resolution.

the City of New York establishing the Special Industry City District

(ARTICLE XII, Chapter 9) and modifying related sections.

* *

11-12 Establishment of Districts

* * *

11-122 Districts established

Establishment of the Special Hunts Point District

In order to carry out the special purposes of this Resolution as set forth in Article X, Chapter 8, the #Special Hunts Point District# is hereby established.

Establishment of the Special Industry City District

In order to carry out the special purposes of this Resolution as set forth in Article XII, Chapter 9, the #Special Industry City District# is hereby established.

Establishment of the Special Inwood District

In order to carry out the special purposes of this Resolution as set forth in Article XIV, Chapter 2, the #Special Inwood District# is hereby established.

Chapter 2 - Construction of Language and Definitions 12-10 Definitions

* * *

Special Hunts Point District

The "Special Hunts Point District" is a Special Purpose District designated by the letters "HP" in which special regulations set forth in Article X, Chapter 8, apply.

Special Industry City District

The "Special Industry City District" is a Special Purpose District designated by the letters "IC" in which special regulations set forth in Article XII, Chapter 9, apply.

Special Inwood District

The "Special Inwood District" is a Special Purpose District designated by the letters "IN" in which special regulations set forth in Article XIV, Chapter 2, apply.

Chapter 4 – Sidewalk Cafe Regulations

14-44

Special Zoning Districts Where Certain Sidewalk Cafes Are Permitted

#Enclosed# or #unenclosed sidewalk cafes# shall be permitted, as indicated, in the following special zoning districts, where allowed by the underlying zoning, #Small sidewalk cafes#, however, may be located on #streets# or portions of #streets# within special zoning districts, pursuant to the provisions of Section 14-43 (Locations Where Only Small Sidewalk Cafes Are Permitted).

* * *

Brooklyn		#Unenclosed Sidewalk Cafe#
----------	--	-------------------------------

* * *

Enhanced Commercial District 4 (Broadway, Bedford-Stuyvesant)	No	Yes
Industry City District	No	Yes
Mixed Use District-8 (Greenpoint-Williamsburg)	Yes	Yes

62-13 Applicability of District Regulations

The regulations of all other Chapters of this Resolution are applicable, except as superseded, supplemented or modified by the provisions of this Chapter. In the event of a conflict between the provisions of this Chapter and other regulations of this Resolution, the provisions of this Chapter shall control. However, in the event of a conflict between the provisions of this Chapter and the provisions of Article VI, Chapter 4, the provisions of Article VI, Chapter 4, shall control.

* * *

* * *

* * *

The regulations of this Chapter shall apply in the following Special Purpose Districts, except as specifically modified within the Special Purpose District provisions:

<u>#Special Industry City District#</u>

#Special Inwood District# #Special St. George District#.

ARTICLE XII - SPECIAL PURPOSE DISTRICTS

<u>Chapter 9 - Special Industry City District</u> <u>129-00</u>

GENERAL PURPOSES

The "Special Industry City District" established in this Resolution_ is designed to promote and protect public health, safety and general welfare. These general goals include, among others, the following specific purposes:

- (a) to facilitate and guide compatible businesses and organizations to foster a sustainable business environment by allowing a range of industrial, commercial and community facility uses;
- (b) to create a local and regional employment, institutional and retail center within a well- considered site plan;
- (c) to strengthen connections to the upland neighborhood of Sunset Park;
- (d) to support a pedestrian-friendly environment through the creation of an active and inviting public realm, and the pedestrian orientation of ground floor use;
- (e) to preserve, protect and enhance the built form and character of the existing industrial and manufacturing district;
- (f) to promote the most desirable use of land within the district, thus conserving the value of land and buildings, and thereby protect the City's tax revenues.

129-01

General Provisions

In harmony with the general purpose and intent of this Resolution and the general purposes of the #Special Industry City District# and in accordance with the provisions of this Chapter, the regulations of the Special District shall apply.

Except as modified by the particular provisions of the Special District, the regulations of the underlying zoning districts shall remain in effect. In the event of a conflict between the provisions of this Chapter and other regulations of this Resolution, the provisions of this Chapter shall control. However, in #flood zones#, in the event of a conflict between the provisions of this Chapter and the provisions of Article VI, Chapter 4 (Special Regulations Applying in Flood Hazard Areas), the provisions of Article VI, Chapter 4, shall control.

<u>129-02</u>

Applicability of Article VI, Chapter 2

In the event that #zoning lots# within an application for a special permit, pursuant to Section 129- 21 (Special Permit for Use and Bulk Modifications) are partially located within #waterfront blocks# and partially within non-#waterfront blocks#, all #zoning lots# within the application are to be considered non-#waterfront blocks#, and the provisions of Article VI, Chapter 2 (Special Regulations Applying in the Waterfront Area) shall not apply.

<u>129-10</u>

SPECIAL REGULATIONS 129-11 Special Use Regulations The #use# regulations of the underlying districts are modified by the provisions of this Section.

For #developments#, #enlargements#, #conversions# or changes of #use# established after [date of adoption] that are subject to performance standards, the M1 District performance standards of Section 42-20 , inclusive, shall apply.

If any existing #use# or #building or other structure# is #extended#, #enlarged# or reconstructed after [date of adoption], the performance standards for an M1 District shall apply to such #extended#, <u>#enlarged# or reconstructed portion of such #use# or #building or other</u> structure#.

129-12

Special Off-Street Parking Regulations

For #developments#, #enlargements#, #conversions#, or changes of #use# in M1-2 Districts that are the subject of a special permit granted by the City Planning Commission, pursuant to Section 129-21 (Special Permit for Use and Bulk Modifications), the underlying off-street parking regulations of an M2-4 District shall apply.

<u>129-13</u> Other Regulations

Except where modified by special permit of the City Planning Commission, pursuant to Section 129-21, the remaining #use# and #parking# regulations of the underlying districts shall apply, in addition to all #bulk# regulations of the underlying districts.

129-20 **SPECIAL PERMITS**

129-21

Special Permit for Use and Bulk Modifications

For #developments#, #enlargements#, #conversions#, or changes of For #developments#, #enargements#, #conversions#, or changes of #use# involving one or more #zoning lots#, but planned as a unit, that comprise in total an area of at least 1.5 acres, where all zoning lots are located wholly within the #Special Industry City District#, the City Planning Commission may allow, by special permit, the modifications listed in paragraph (a) of this Section provided that the Commission determines that the findings in paragraph (b) are met. Application requirements are set forth in paragraph (c) and additional Application requirements are set forth in paragraph (c) and additional requirements are set forth in paragraph (d) that apply subsequent to the approval of an application.

Permitted modifications <u>(a)</u>

The Commission may permit the following modifications to the underlying #use# and #bulk# regulations, subject to any applicable conditions.

(1)Use modifications

The Commission may permit:

- (i) the following #uses# from Use Group 3A: #schools#, with no living or sleeping accommodations; colleges or universities, including professional schools, libraries, museums and non-commercial art galleries, in total, limited to an aggregate #floor area# of 625,000 square feet;
- (ii)<u>#transient hotels</u>#, as listed in Use Groups 5 and 7A;
- (iii)all #uses# listed in Use Groups 6A, 6C, 7B, 8B, 9A, 10A, 12B and 14A, regardless of whether permitted as-of-right in the underlying district, provided that:
 - all retail and service (a) establishment #uses# shall be <u>limited to an aggregate #floor</u> area# of 900,000 square feet;
 - <u>(b)</u> if the amount of aggregate #floor area# for such #uses# exceeds 120,000 square feet, all additional retail and service establishment #uses# shall provide parking at the rate of one space per 500 square feet of #development#, #enlargement# or change of #use#; and
 - <u>(c)</u> art, music, dancing or theatrical studios in Use Group 9A and depositories for storage of office records, microfilm or computer tapes, or for data processing, photographic or motion picture production studios and radio or television studios in Use Group

10A shall be exempt when calculating aggregate retail and service #floor area#;

- <u>#physical culture or health</u> establishments#, including gymnasiums. For the purposes of applying the underlying regulations, a #physical culture or health establishment# shall be considered a Use Group 9A #use#; and
- modifications to the performance <u>standards for distilleries, as listed in</u> <u>Use Group 18A as an alcoholic beverage</u> manufacturing establishment, as follows. In lieu of Sections 42-272 (Classifications) and 42-275 (Regulations applying to <u>Class III materials or products), all</u> distilleries established by this special permit, and the Class III materials they manufacture, store, handle and use, shall be subject to the design, installation, operation and maintenance requirements of the New York City Fire Code and rules, including occupancy group restrictions, floor restrictions, storage limitations, and facility and equipment requirements. An application demonstrating compliance with the New York City Fire Code and rules shall be made to the Fire Department for approval. No distilleries shall be permitted to open or receive a certificate of occupancy by the Department of Buildings and no existing distilleries shall be allowed to expand except with Fire Department approval.
- (2)Bulk Modifications

The Commission may permit modifications to all underlying #bulk# regulations other than the permitted #floor area ratio#.

(b) **Findings**

To grant a special permit, the Commission shall find that:

- any modifications will aid in achieving the general (1)purposes and intent of the Special District;
- (2)for #uses# modifications:
 - such proposed #uses# are compatible with (i) existing #uses# and are appropriate for the location:
 - such #uses# will be located so as to draw a minimum of vehicular traffic to and (ii)through local #streets#;
 - access to public #streets# from such #uses# is designed to maximize pedestrian safety and minimize vehicle (iii) and pedestrian conflicts;
 - (iv) such #uses# will not impair the essential character or future use or development of the surrounding area.
 - (v) For #uses# in Use Group 3A:

(b)

(c)

- an adequate separation from air, (a) noise, traffic and other adverse effects is achieved to minimize the potential conflicts from surrounding industrial uses. For #schools#, such separation shall be achieved through the use of sound-attenuating exterior wall and window construction or by the provision of adequate open areas along #lot lines# of the #zoning lot#; and
 - in selecting the site for such uses, due consideration has been given to the proximity and adequacy of mass transit facilities:
 - for #schools#, the movement of traffic through the #street# on which the #school# is located will be controlled so as to protect children going to and from the #school#. The

(iv)

(v)

(2)

<u>Commission shall refer the</u> <u>application to the Department</u> <u>of Transportation for its report</u> <u>with respect to vehicular</u> <u>hazards to the safety of</u> <u>children within the block and</u> <u>in the immediate vicinity of the</u> <u>proposed site; and</u>

- (v) for #transient hotels# in Use Group 5 or 7A:
 - (a) an adequate separation from air, noise, traffic and other adverse effects is achieved to minimize the potential conflicts from surrounding industrial #uses#; and
 - (b) such #use# is appropriate to the needs of business in the #Special Industry City District# and will not impair the essential character or future #use# or #development# of the surrounding area; and
- (3) for #bulk# modifications, the Commission shall find that:
 - (i) the proposed modifications facilitate a good site plan that enhances the streetscape and promotes a harmonious relationship in scale and design with existing #buildings# and the essential character within the #Special Industry City District#;
 - (ii) such proposed modifications will not unduly obstruct access to light and air of adjoining properties or public #streets#; and
 - (iii)the distribution of #floor area# and
location of #buildings# will not unduly
increase the #bulk# of #buildings# in any
one #block# or unduly obstruct access
of light and air to the detriment of the
occupants or users of #buildings# in the
#block# or nearby #blocks# or of people
using the public #streets#.
- (c) <u>Application requirements</u>

An application to the Commission for the grant of this special permit shall include a site plan showing the boundaries and the proposed location of all #buildings or other structures# on each #zoning lot#. Any #development#, #enlargement#, #conversion# or change of #use# shall be on a tract of land which is under the sole control of the applicant(s) as in single fee ownership or in alternate ownership arrangements according to the #zoning lot # definition in Section 12-10 (DEFINITIONS), or as holders of a written option to purchase at the time of application for this special permit. Such site plans shall provide zoning calculations and proposed #use#, bulk, parking, and loading for each #zoning lot# portion. Alternate site plans may be provided for approval by the Commission, which clearly identify all portions in common ownership (single fee ownership or alternate ownership arrangements according to the #zoning lot# definition in Section 12-10 (DEFINITIONS)) and all portions not in common ownership at the time of application for this special permit. Such plans may include #zoning lots# within the boundaries of the special district which are not under the sole control of the applicant(s) as fee owners or holders of a written option to purchase at the time of application for this special permit.

(d) Additional restrictions and requirements

Subsequent to the approval of an application for a special permit, pursuant to this Section, the following shall apply, where applicable:

(1) Prior to issuing a building permit facilitated by this special permit for a #development#, #enlargement#, #conversion# or change of #use# on a #zoning lot# or portion of a #zoning lot# that was not under the sole control of the applicant(s) at the time of application for this special permit, as represented in an alternate site plan, the Department of Buildings shall be furnished with a certification by the Chairperson of the City Planning Commission that confirms such #zoning lot# or portion thereof

is, at the time of application for such building permit, under the sole control of the applicant(s) as single fee owners or alternate ownership arrangements according to the #zoning lot # definition in Section 12-10 (DEFINITIONS), or as holders of a written option to purchase.

- Where a #building# contains a #use# permitted in Use Groups 3A, 5 or 7A through this special permit, such #uses# may locate in a #building#, or share a common wall with a #building#, containing #commercial uses#, or #manufacturing uses#, other than those listed in Use Group 18, upon certification by a licensed architect or engineer to the Department of Buildings that any such #use# listed in Use Group 16 or 17:
 - (i) does not have a New York City or New York State environmental rating of "A", "B" or "C" under Section 24-153 of the New York City Administrative Code for any process equipment requiring a New York City Department of Environmental Protection operating certificate or New York State Department of Environmental Conservation state facility permit; and
 - (ii) is not required, under the City Right-to-Know Law, to file a Risk Management Plan for Extremely Hazardous Substances.
- (3) The maximum number of permitted parking spaces in an #accessory group parking facility#, pursuant to Section 44-12 (Maximum Size of Accessory Group Parking Facilities) may be increased to 500 spaces if the Commissioner of Buildings determines that each such facility:
 - (i) <u>has separate vehicular entrances and</u> <u>exits, located not less than 25 feet apart;</u>
 - (ii) is located on a street not less than 60 feet wide and has adequate reservoir space at the vehicular entrance to accommodate either 10 automobiles or five percent of the total parking spaces provided by the use, whichever amount is greater.
- (4) #Accessory# off-street parking may be located on #zoning lots# other than the same #zoning lot# as the #use# to which they are #accessory#, provided that they are located within the boundary of the special permit application.
- (5) For the purposes of applying the provisions of Sections 11-42 (Lapse of Authorization or Special Permit Granted by the City Planning Commission Pursuant to the 1961 Zoning Resolution) and 11-43 (Renewal of Authorization or Special Permit) to any special permit granted under this Section including a future certification, pursuant to paragraph (d)(1) of this Section, substantial construction shall, in addition to having the meaning set forth in Section 11-42, also mean the issuance by the Department of Buildings of a temporary or permanent certificate of occupancy, or an equivalent, for any use not permitted by the underlying district regulations.

The Commission may prescribe additional conditions and safeguards to minimize adverse effects on the character of the surrounding area.

* * * INDUSTRY CITY

C 160146 MMK

Application submitted by 19-20 Bush Terminal Owner LP, pursuant to Sections 197-c and 199 of the New York City Charter for an amendment to the City Map involving:

BROOKLYN CB - 7

- the elimination, discontinuance and closing of 40th Street between First and Second Avenues;
- the adjustment of grades and block dimensions necessitated thereby;

including authorization for any acquisition or disposition of real property related thereto, in accordance with Map Nos. X-2750 and V-2751 dated November 26, 2018 and signed by the Borough President.

5914 BAY PARKWAY REZONING BROOKLYN CB - 12 C 190377 ZMK

Application submitted by SUW 4 LLC, pursuant to Sections 197-c and 201 of the New York City Charter for the amendment of the Zoning Map, Section No. 22d by:

- 1. changing from an R5 District to an R6 District property bounded by a line midway between 59th Street and 60th Street, Bay Parkway, 60th Street, and a line 100 feet northwesterly of Bay Parkway; and
- 2 establishing within the proposed R6 District a C2-4 District bounded by a line midway between 59th Street and 60th Street, Bay Parkway, 60th Street, and a line 100 feet northwesterly of Bay Parkway;

as shown on a diagram (for illustrative purposes only) dated November 12, 2019.

5914 BAY PARKWAY REZONING BROOKLYN CB - 12 N 190378 ZRK

Application submitted by SUW 4 LLC, pursuant to Section 201 of the New York City Charter, for an amendment of the Zoning Resolution of the City of New York, modifying APPENDIX F for the purpose of establishing a Mandatory Inclusionary Housing area.

Matter <u>underlined</u> is new, to be added;

Matter struck out is to be deleted; Matter within # # is defined in Section 12-10;

indicates where unchanged text appears in the Zoning Resolution * * *

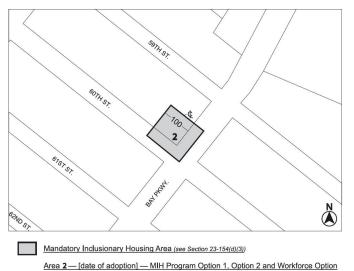
APPENDIX F

Inclusionary Housing Designated Areas and Mandatory **Inclusionary Housing Areas**

BROOKLYN

Brooklyn Community District 12

Map 2- [date of adoption]



Portion of Community District 12, Brooklyn

For questions about accessibility and requests for additional accommodations, please contact swerts@council.nyc.gov or nbenjamin@ council.nyc.gov or (212) 788-6936 at least three (3) business days before the hearing.

Accessibility questions: Kaitlin Greer, kgreer@council.nyc.gov, by: Thursday, September 10, 2020, 3:00 P.M. ┛ ? ?

s9-15

CD 7

CITY PLANNING COMMISSION

■ PUBLIC HEARINGS

In support of the City's efforts to contain the spread of COVID-19, the City Planning Commission will hold a remote public hearing, via the teleconferencing application Zoom, at 10:00 A.M. Eastern Daylight Time, on Wednesday, September 16, 2020, regarding the calendar items listed below.

The meeting will be live streamed through Department of City Panning's

(DCP's) website and accessible from the following webpage, which contains specific instructions on how to observe and participate, as well as materials relating to the meeting: <u>https://www1.nyc.gov/site/nycengage/events/city-planning-commission-public-meeting/286945/1</u>.

Members of the public should observe the meeting through DCP's website.

Testimony can be provided verbally by joining the meeting using either Zoom or by calling the following number and entering the information listed below:

877 853 5247 US Toll-free 888 788 0099 US Toll-free

Meeting ID: **618 237 7396** [Press # to skip the Participation ID] Password: 1

To provide verbal testimony via Zoom please follow the instructions available through the above webpage.

Written comments will also be accepted until 11:59 P.M., one week before the date of vote. Please use the CPC Comments form that is accessible through the above webpage.

Please inform the Department of City Planning if you need a reasonable accommodation, such as a sign language interpreter, in order to participate in the meeting. The submission of testimony, verbal or written, in a language other than English, will be accepted, and real time interpretation services will be provided based on available resources. Requests for a reasonable accommodation or foreign language assistance during the meeting should be emailed to [AccessibilityInfo@planning.nyc.gov] or made by calling [212-720-3508]. Requests must be submitted at least five business days before the meeting.

BOROUGH OF QUEENS Nos. 1 & 2 SPECIAL FLUSHING WATERFRONT DISTRICT No. 1

CD 7

C 200033 ZMQ

IN THE MATTER OF an application submitted by FWRA LLC pursuant to Sections 197-c and 201 of the New York City Charter for the amendment of the Zoning Map, Section Nos. 10a and 10b:

- changing from a C4-2 District to an M1-2/R7-1 District property 1. bounded by a line 425 feet southerly of Northern Boulevard, College Point Boulevard, a line perpendicular to the westerly street line of College Point Boulevard distant 845 feet southerly (as measured along the street line) from the point of intersection of the westerly street line of College Point Boulevard and the southerly street line of Northern Boulevard, a line passing through a point distant 200 feet westerly of College Point Boulevard on the last named course and proceeding northwesterly at an angle of 125 degrees to said named course, and the U.S. Pierhead and Bulkhead line;
- 2 changing from an M3-1 District to an M1-2/R7-1 District property bounded by the westerly prolongation of the northerly street line of $36^{\rm th}$ Avenue, College Point Boulevard, a line 425 feet southerly of Northern Boulevard, and the U.S. Pierhead and Bulkhead line; and
- establishing a Special Flushing Waterfront District (FW) bounded by the westerly prolongation of the northerly street line of 36th Avenue, College Point Boulevard, 39th Avenue, Janet 3. Place, Roosevelt Avenue, College Point Boulevard, the northerly street line of 40th Road and its northeasterly and south westerly prolongations, a line passing through a point distant 891.29 feet southwesterly of College Point Boulevard on the last named course and proceeding northwesterly at an angle of 127 degrees 12 minutes and 20 seconds to said named course, the easterly boundary line of a park, and the U.S. Pierhead and Bulkhead line;

as shown on a diagram (for illustrative purposes only) dated December 16, 2019, and subject to the conditions of CEQR Declaration E-557.

N 200034 ZRQ

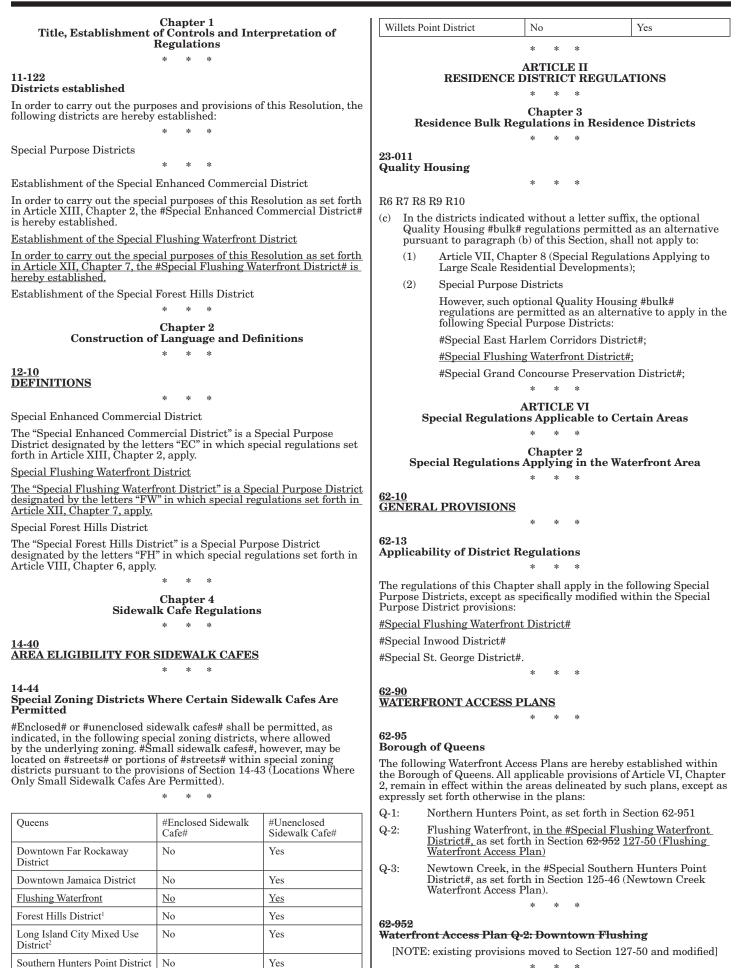
IN THE MATTER OF an application submitted by FWRA LLC, pursuant to Section 201 of the New York City Charter, for an pursuant to Section 201 of the New York City Charter, for an amendment of the Zoning Resolution of the City of New York, establishing the Special Flushing Waterfront District (creating Article XII, Chapter 7) and modifying related Sections, including APPENDIX F (Inclusionary Housing designated areas and Mandatory Inclusionary Housing areas).

Matter <u>underlined</u> is new, to be added;

Matter struck out is to be deleted; Matter within # # is defined in Section 12-10;

* indicates where unchanged text appears in the Zoning Resolution

> ARTICLE I GENERAL PROVISIONS



* * * ARTICLE XII SPECIAL PURPOSE DISTRICTS

<u>Chapter 7</u>

Special Flushing Waterfront District

[All text in this Chapter is new text]

127-00 GENERAL PURPOSES

The "Special Flushing Waterfront District" established in this Resolution is designed to promote and protect public health, safety and general welfare. These general goals include, among others, the following specific purposes:

- (a) to enhance neighborhood economic diversity by broadening the range of housing choices for residents of varied incomes;
- (b) to create a lively and attractive built environment that will provide amenities and services for the use and enjoyment of area residents, workers and visitors;
- (c) to encourage well-designed development that complements the pedestrian experience and enhances the built character of the neighborhood;
- (d) to establish and maintain physical and visual public access to and along Flushing Creek;
- (f) to make use of the waterfront by providing public access via private street network, direct connections to the water and to promote coordinated redevelopment of the area in a manner consistent with waterfront access and internal circulation within the Special District; and
- (g) to promote the most desirable use of land and building development in accordance with the District Plan for Downtown Flushing and thus conserve the value of land and buildings and thereby improve the City's tax revenues.

<u>127-01</u> Company Drawi

General Provisions

The provisions of this Chapter shall apply within the #Special Flushing Waterfront District#. The regulations of all other Chapters of this Resolution are applicable, except as superseded, supplemented or modified by the provisions of this Chapter. In the event of a conflict between the provisions of this Chapter and other regulations of this Resolution, the provisions of this Chapter shall control unless expressly stated otherwise.

127-02

District Plan and Maps

In order to carry out the purposes and provisions of this Chapter, district maps are located in the Appendix to this Chapter and are hereby incorporated and made an integral part of this Resolution. They are incorporated for the purpose of specifying locations where special regulations and requirements, as set forth in the text of this Chapter, apply.

- Map 1: Special Flushing Waterfront District and Subdistricts
- Map 2: Publicly Accessible Private Street Network
- Map 3: Requirements Along Street Frontages
- Map 4: Waterfront Access Plan: Parcel Designation
- Map 5: Waterfront Access Plan: Visual Corridors
- Map 6: Waterfront Access Plan: Public Access Areas
- Map 7: Waterfront Access Plan: Phase I Waterfront Public Access Improvements
- <u>Map 8:</u> <u>Waterfront Access Plan: Phase II Waterfront Public Access</u> <u>Improvements</u>

<u>127-03</u> Subdistricts

In order to carry out the provisions of this Chapter, three subdistricts, Subdistrict A, Subdistrict B and Subdistrict C, are established.

The location and boundaries of these subdistricts are shown on Map 1 (Special Flushing Waterfront District and Subdistricts) in the Appendix to this Chapter.

<u>127-04</u> Definitions

For purposes of this Chapter, matter in italics is defined in Section 12-10 and within this Section, except where explicitly stated otherwise in individual provisions in this Chapter.

Conceptual plan

<u>A "conceptual plan" is a plan that sets forth the proposed final</u>

design, in compliance with the requirements of Section 127-421 (Requirements for publicly accessible private streets), for the remaining portions of the #publicly accessible private street# or #upland connection# certified pursuant to paragraph (b)(1) (i) of Section 127-422 (Certification for publicly accessible private streets), or paragraph (a)(1)(i) of Section 127-542 (Supplemental provisions), respectively. The plan shall include the proposed location, dimensions and grading for such remaining portions on adjoining #zoning lots# and shall be considered by the Chairperson of the City Planning Commission in reviewing the proposed #final site plan# for such remaining portions, if and when they become the subject of a certification pursuant to paragraph (b)(2) of Section 127-422 or paragraph (a)(2) of Section 127-542.

Final site plan

A "final site plan" is a plan that specifies the final design for the location, dimensions, and grading of all or portions of the #publicly accessible private streets# or #upland connection# that are the subject of a certification pursuant to paragraphs (a) or (b) of Section 127-422 or paragraphs (a)(1) or (a)(2) of Section 127-542. Where applicable, the design of such plan shall be consistent with any #conceptual plan# for the same portion of the #publicly accessible private street# or #upland connection# and, once certified and implemented in accordance with paragraph (b) of Section 127-422 or paragraph (a) of Section 127-542, such plan shall supersede any #interim plan# for the same portion of a #publicly accessible private street# or #upland connection#.

Interim site plan

An "interim site plan" is a plan that specifies, for an interim period, the design for the location, dimensions, and grading of portions of the #publicly accessible private street# or #upland connection# that are the subject of a certification pursuant to paragraph (b)(1) of Section 127-422 or paragraph (a)(1) of Section 127-542 and located on the applicant's #zoning lot#. A design for an interim period is necessary where it is not feasible to implement the final design for such portions until build-out of the remaining portions of the #publicly accessible private street# or #upland connection# occurs. Such #interim site plan#, once certified, shall remain in effect until implementation of the #final site plan# in accordance with paragraph (b) of Section 127-422 or paragraph (a) of Section 127-542, at which time the certified #final site plan# shall supersede the #interim site plan#.

Publicly accessible private street

A "publicly accessible private street" is a way specified on Map 2 in the Appendix to this Chapter that functions as a #street# for the purposes of general public use, including vehicular and pedestrian traffic, and is open and unobstructed from its ground level to the sky, except by streetscape elements required or permitted by the provisions of this Chapter.

<u>127-05</u> Applicability of District Regulations

127-051

Applicability of the Quality Housing Program

Within Subdistrict A and Subdistrict B, any #building# containing_ #residences#, or any #building# containing #long-term care facilities# or philanthropic or non-profit institutions with sleeping_ accommodations, shall be #developed# or #enlarged# in accordance with the Quality Housing Program and the regulations of Article II, Chapter 8 (Quality Housing) shall apply. The #bulk# regulations of this Chapter shall be considered the applicable #bulk# regulations for #Quality Housing buildings#.

127-052

Applicability of the Inclusionary Housing Program

For the purposes of applying the Inclusionary Housing Program provisions set forth in Sections 23-154 and 23-90, #Mandatory Inclusionary Housing areas# within the #Special Flushing Waterfront District# are shown in APPENDIX F (Inclusionary Housing Designated Areas and Mandatory Inclusionary Housing Areas) of this Resolution. 127-053

Applicability of Article VI, Chapter 1

The provisions of Article VI, Chapter 1 (Special Regulations Applying Around Major Airports) shall apply, except as modified in accordance with the provisions of this Chapter.

127-054

Applicability of Article VI, Chapter 2

The provisions of Article VI, Chapter 2 (Special Regulations Applying in the Waterfront Area) shall apply in all #waterfront areas#, except as modified in accordance with the provisions of this Chapter.

<u>127-055</u>

Applicability of Article VI, Chapter 4

The provisions of Article VI, Chapter 4 (Special Regulations Applying in Flood Hazard Areas) shall apply. In the event of a conflict between the provisions of this Chapter and Article VI, Chapter 4, the provisions of Article VI, Chapter 4 shall control.

<u>127-056</u>

Applicability of Article XII, Chapter 3

In M1 Districts paired with a #Residence District#, the special #use#, #bulk# and parking and loading provisions of Article XII, Chapter 3 (Special Mixed Use District) shall apply, except as modified by the provisions of this Chapter, and shall supplement or supersede the provisions of the designated #Residence District# or M1 District, as applicable.

127-10 SPECIAL USE REGULATIONS

Within the #Special Flushing Waterfront District#, the #use# regulations of the underlying zoning districts and of Article VI, Chapter 2 (Special Regulations Applying in the Waterfront Area), and Article XII, Chapter 3 (Special Mixed Use District), shall apply, except as modified by the provisions of this Section, inclusive.

127 - 11

Location of Residential Use Within Buildings

The provisions of Section 32-422 (Location of floors occupied by commercial uses) shall be modified to permit #dwelling units# on the same #story# as a #commercial use# provided no access exists between such #uses# at any level containing #dwelling units# and provided no #commercial uses# are located directly over any #dwelling units# However, such #commercial uses# may be located over #dwelling units# by authorization of the City Planning Commission upon a finding that sufficient separation of #residential uses# from #commercial uses# exists within the #building#.

127-12

Physical Culture or Health Establishments

The provisions of Section 73-36 (Physical Culture or Health Establishments) shall not apply. In lieu thereof, #physical culture or health establishments# shall be permitted as-of-right. For the purposes of applying the underlying regulations to such Huse#, a #physical culture or health establishment# shall be considered a Use Group 9 #use# and shall be within parking requirement category B.

127 - 13

Sign Regulations

For M1 Districts paired with a #Residence District#, the provisions regulating #signs# in C4 Districts, as set forth in Section 32-60 (SIGN REGULATIONS), inclusive, shall apply for any #signs#.

127-20 **SPECIAL BULK REGULATIONS**

For the purpose of applying the #bulk# regulations of this Section, inclusive, Subdistricts A, B and C, as shown on Map 1 in the Appendix to this Chapter, shall be considered #waterfront blocks#

Within Subdistricts A and B, the applicable #bulk# regulations of the underlying districts and of Article VI, Chapter 2 (Special Regulations Applying in the Waterfront Area), and Article XII, Chapter 3 (Special Mixed Use District), shall apply, except as modified by the provisions of this Section, inclusive.

Within Subdistrict C, the applicable #bulk# regulations of the underlying districts and of Article VI, Chapter 2 shall apply.

All #upland connections#, #visual corridors#, #shore public walkways# and #publicly accessible private streets#, shall be considered #streets# and their boundaries shall be considered #street lines# for the purposes of applying all #bulk# regulations, except that such #streets# shall not subdivide a #zoning lot#. Furthermore, such #streets# shall be considered part of the #zoning lot# for the purpose of applying the #floor area# regulations of this Section, inclusive.

127-21

Special Floor Area Regulations

The #floor area# provisions of Section 62-32 (Maximum Floor Area Ratio and Lot Coverage on Waterfront Blocks) and applicable regulations shall apply except as modified in this Section, inclusive.

Floor space for accessory off-street parking (a)

> The #floor area# of a #building# shall not include floor space used for #accessory# off-street parking spaces provided in any #story# located not more than 33 feet above the height of the #base_ plane#

Special floor area regulations for mixed use districts (b)

For M1 Districts paired with a #Residence District#, located inside a #Mandatory Inclusionary Housing area#, the applicable maximum #floor area ratio# provisions of paragraph (d) of Section 23-154 (Inclusionary Housing) or Section 23-155 (Affordable independent residences for seniors) shall apply to all #residential uses#. In addition, the maximum #floor area ratio# shall be 4.8 for #community facility uses#, 3.0 for #commercial uses# and 3.0 for #manufacturing uses#.

<u>127-22</u> **Special Yard Regulations**

On #waterfront zoning lots#, the #waterfront yard# provisions of Section 62-33 (Special Yard Regulations on Waterfront Blocks) and grading requirements of paragraph (a) of Section 64-82 (Modification of Waterfront Regulations Relating to Level of Yards, Visual Corridors and the Ground Floor) shall apply, except as modified as follows:

- for all #waterfront zoning lots#, as defined in Section 62-(a) 11 (Definitions), whose #developments# are comprised #predominantly#, as defined in Section 62-11, of #uses# in Use Groups 16, 17 and 18, a #waterfront yard#, as also defined in Section 62-11, shall be provided in accordance with the provisions of Section 62-332 (Rear yards and waterfront yards); and
- the grading requirements of paragraph (a) of Section 64-82 may be modified pursuant to a certification by the Chairperson of the City Planning Commission as set forth in Section 127-61 (Certification (b) for Interim Grading Conditions).

On #zoning lots# that are not #waterfront zoning lots#, no #yard# regulations shall apply.

127 - 23

Special Height and Setback Regulations

The height and setback provisions of paragraphs (a)(4) of Section 62-341 (Developments on land and platforms) shall apply except as modified in Section 127-231 (Permitted obstructions). The remaining provisions of Section 62-341 shall be superseded by the provisions of this Section, inclusive.

The height of all #buildings or other structures# shall be measured from the #base plane#, except where modified by specific provisions of this Section, inclusive, or by the provisions of Article VI, Chapter 4.

Sidewalk widenings shall be provided along specified #street# frontages and at specified depths as set forth on Map 3 (Requirements Along Street Frontages) in the Appendix to this Chapter. Such sidewalk widening shall be improved to Department of Transportation standards for sidewalks, and be at the same level as the adjoining sidewalk.

127-231

Permitted obstructions

The permitted obstruction provisions of paragraph (a)(4) of Section 62-341 (Developments on land and platforms) shall be modified as follows:

- the dormer provisions of paragraph (a)(4)(i) of Section 62-341 (a) shall be modified pursuant to the provisions of paragraph (c)(1) of Section 127-233 (Base heights and setback regulations);
- the penthouse regulations of paragraph (a)(4)(ii) of Section 62-341 <u>(b)</u> shall not apply; and
- the maximum height of any permitted obstructions shall be <u>(c)</u> determined in accordance with the provisions of Article VI, Chapter 1 (Special Regulations Applying Around Major Airports), except where modified by certification of the Chairperson of the City Planning Commission pursuant to Section 127-236 (Certification to modify maximum height of building or other structure).

127-232

Street wall location regulations

<u>Along #street# frontages where a sidewalk widening is required</u> pursuant to Map 3 in the Appendix to this Chapter, the #street wall# location requirements of this Section shall apply from the interior boundary of such sidewalk widening.

Along primary #street# frontages (a)

> Along primary #street# frontages, as shown on Map 3, at least 60 percent of the #aggregate width of street walls# shall be located within eight feet of the #street line# and rise to at least the minimum base height as specified in Section 127-233 (Base heights and setback regulations), or the height of the building, whichever is lower. The remaining #aggregate width of street walls# may be located either within eight feet of the #street line# or beyond eight feet of the #street line#. The requirements of this paragraph shall not apply to the portion of a #building# adjacent to the major portion of a publicly accessible area, as specified in Section 127-43 (Publicly Accessible Area).

(b) Along secondary #street# frontages

> Along secondary #street# frontages, as shown on Map 3, #street walls# may be located at any distance from the #street line#.

Along all #street# frontages (c)

Along both primary and secondary #street# frontages, recesses shall be permitted at the ground floor level as follows:

recesses up to three feet in depth from the #street wall# (1)shall be permitted at any distance from the #street line# to provide access to the #building#; and

(2) recesses that exceed a depth of three feet from the #street wall# shall be permitted, provided that such recesses are not deeper than 10 feet and have a height of at least 15 feet, as measured from the adjacent sidewalk level to the ceiling of such ground floor recess.

<u>127-233</u>

Base heights and setback regulations

(a) Along primary #street# frontages

Along primary #street# frontages, as shown on Map 3_(Requirements Along Street Frontages) in the Appendix to this Chapter, the following shall apply:

- (1) The minimum base height shall be 25 feet, or two #stories#, whichever is lower, and the maximum base height shall be 105 feet along College Point Boulevard and 75 feet along all other primary #street# frontages.
- (2) Along Type 1 primary #street# frontages, at a height not lower than the minimum base height nor higher than the maximum base height, a setback with a minimum depth of 10 feet, as measured from the #street wall#, shall be provided, except that:
 - (i) the depth of such required setback may be reduced in accordance with the provisions of paragraph (c)
 (2) of Section 23-662 (Maximum height of buildings and setback regulations). However, where a sidewalk widening is required pursuant to this Section, as indicated on Map 4 (Waterfront Access Plan: Parcel Designation), the minimum depth of the required setback above the maximum base height may be reduced to five feet, as measured from the #street wall#; and
 - (ii) the depth of such setbacks may include the depth of recesses or #outer courts# in the #street wall# of the #building# base, provided that the aggregate width of any such recessed portion of a #street wall# with a setback of less than seven feet, as applicable, does not exceed 40 percent of the #aggregate width of street wall# at any level.
- (3) Along Type 2 primary #street# frontages, a #building# may rise without any setback above the maximum base height.
- (b) Along secondary #street# frontages

Along secondary #street# frontages, as shown on Map 3, the following shall apply:

- (1) Along the #shore public walkway#, the maximum base height shall be 75 feet, and any portion of a #building# that exceeds the maximum base height shall be set back at least 10 feet from the #street line#. Wherever a #supplemental public access area# is provided as a widened #shore public walkway#, such widened area shall be included in such setback distance.
- (2) Along other secondary #street# frontages, the minimum base height shall be 25 feet, or two #stories#, whichever is lower, and the maximum base height shall be 75 feet. However, along secondary #street# frontages facing an #upland connection# with a width of less than 30 feet pursuant to the applicable provisions of paragraph (a) of Section 127-532 (Upland connections), the minimum base height shall be 15 feet. At a height not lower than the minimum base height nor higher than the maximum base height, a setback with a minimum depth of 10 feet, as measured from the #street wall#, shall be provided, except that:
 - (i) the depth of such required setback may be reduced in accordance with the provisions of paragraph (c)(2) of Section 23-662. However, where a sidewalk widening is required pursuant to this Section, as specified on Map 3, the portion of a #building# located above the maximum base height need not set back more than 10 feet from the #street line#, provided such #building# portion meets the requirements of paragraph (d) of Section 127-234 (Tower regulations), as applicable; and
 - (ii) the depth of such required setback may include the depth of recesses or #outer courts# in the #street wall# of the #building# base, provided that the aggregate width of any such recessed portion of a #street wall# with a setback of less than 10 feet, or the reduced setback distance pursuant to the provisions of paragraph (b)(2)(i) of this Section, as applicable, does not exceed 40 percent of the #aggregate width of street wall# at any level; and

- (c) Additional allowances along all #street# frontages
 - (1) Within a required setback area, dormers and projections shall be considered permitted obstructions, and shall be permitted as follows:
 - (i) The aggregate #street wall# width of all dormers and projections combined shall not exceed 50 percent of the #aggregate width of street wall# of the #story# below the required setback. Any projection deeper than five feet shall be considered a dormer.
 - (ii) The aggregate #street wall# width of dormers shall not exceed 30 percent of the #aggregate width of street wall# of the #story# below the required setback. The height of such dormers shall not exceed 135 feet in Subdistrict A and 175 feet in Subdistrict B, as measured above the #base plane#. No dormers shall be permitted along #street walls# fronting on the #shore public walkway#.
 - (2) Notwithstanding the applicable setback regulations in paragraphs (a) and (b) of this Section, portions of #buildings or other structures# located:
 - (i) within 150 feet of a publicly accessible area, and either
 - (ii) adjacent to such publicly accessible area, or
 - (iii) along a #street# across from such publicly accessible area located on the same #zoning lot#,

may rise without a setback, provided that such publicly accessible area is in compliance with the provisions of Section 127-43 (Publicly Accessible Area). In addition, all #street walls# facing such publicly accessible area shall be subject to the articulation requirements of Section 127-235 (Supplemental articulation regulations).

<u>127-234</u> Tower regulations

For the purposes of applying the provisions of this Section, a "tower" shall be any portion of a #building or other structure# that is located above the maximum base height. Such portion of a #building or other structure# shall be subject to the following requirements:

(a) Maximum tower widths

Along the #shore public walkway#, the maximum width of a tower, or portion thereof, that is located within 110 feet of the pierhead line and facing the #shore public walkway#, shall not exceed 100 feet. Such width shall be determined by drawing perpendicular lines in plan view from the pierhead line to the outermost extents of the #street wall# of such tower, or portion thereof, within 110 feet of the pierhead line, exclusive of any permitted projections and dormers. However, in Subdistrict A, where the depth of a #zoning lot#, or portion thereof, is less than 220 feet, the maximum width of a tower within such shallow lot portion, shall not exceed 130 feet, provided that such depth was in existence both on [date of adoption] and on the date of application for a building permit.

Along all other #streets#, the #aggregate width of street wall# in a tower shall not exceed 250 feet.

(b) <u>Tower top regulations</u>

For all #zoning lots# in Subdistrict A, and for each portion of a #zoning lot# in Subdistrict B, bounded entirely by #streets, as such term is defined in Section 127-20, the following requirements shall apply:

- (1) Where two or more towers are provided and any portion of such towers exceeds 175 feet, the following shall apply:
 - the gross area of the highest two #stories# of at least one tower shall not exceed 80 percent of the gross area of the #story# immediately below such #stories#; or

- (ii) a height difference of at least 20 feet, or two #stories#, whichever is less, shall be provided between such towers.
- (2) Where only one tower is provided and the aggregate portions of such tower above 175 feet exceeds a gross area of 15,000 square feet, the gross area of the highest two #stories# shall not exceed 80 percent of the gross area of the #story# immediately below such #stories#.
- (c) Maximum tower height

The maximum height of a #building or other structure# shall be determined in accordance with the provisions of Article VI, Chapter 1 (Special Regulations Applying Around Major Airports), except where modified by certification of the Chairperson of the City Planning Commission pursuant to Section 127-236 (Certification to modify maximum height of building or other structure).

(d) Additional requirements within Subdistrict B

Along Janet Place, where a sidewalk widening is required pursuant to Map 3, the width of each individual tower portion located within 50 feet of the #street line# of Janet Place shall not exceed 70 feet, exclusive of any permitted projections and dormers. Such width shall be determined by drawing perpendicular lines in plan view from the #street line# to the outermost extents of the #street wall# of such tower, or portion thereof, within 50 feet of the #street line#, exclusive of any permitted projections and dormers. Such tower portion and any other such tower portion within the same or an #abutting building# shall be separated by at least 40 feet.

127-235

Supplemental articulation requirements

In addition to all other provisions of Section 127-23 (Special Height and Setback Regulations), inclusive, for #street wall# widths exceeding 150 feet, as measured parallel to the #street line#, articulation shall be provided in accordance with the provisions of this Section.

The depth of required recesses or projections of a #building# shall be measured from the #street wall#. For the purpose of applying the provisions of this Section, the base height of such #building# shall be either the maximum base height or the height of such #building# where a required setback pursuant to the provisions of Section 127-233 (Base heights and setback regulations) is provided, whichever is lower. However, if such #building# provides multiple setbacks, the highest of such multiple setbacks shall be considered the base height of such #building#.

The portion of a tower #street wall# subject to the tower top regulations of paragraph (b) of Section 127-234 (Tower regulations) shall not be included for the purposes of determining or satisfying the articulation requirements of this Section. In addition, setbacks provided in accordance with the provisions of Section 127-233 shall not constitute recesses.

(a) Along all #streets# other than #shore public walkways#

For #street walls# fronting #streets# other than the #shore public walkway#, a minimum of 15 percent of the entire surface area of each #street wall# shall either recess or project a minimum of two feet from the #street wall# with no individual recess or projection exceeding 50 percent of such surface area of the #street wall#.

Along each #street wall# frontage, at least one-third of such overall 15 percent requirement shall be provided in the form of articulation below the base height of such #building#, and at least one-third shall be provided above the base height, respectively. The remaining one-third of such 15 percent requirement may be located anywhere on the #street wall#. Where a #street wall# frontage does not exceed the maximum base height, the overall 15 percent requirement shall be provided in the #building# base.

Within the articulation provided in the #building# base, the aggregate width of articulation at each level where provided shall achieve a #street wall# width that is equivalent to at least 10 percent of the #aggregate width of street wall# at that level, and no individual recess or projection shall have a #street wall# width of less than 10 feet.

In no event shall the total amount of projections above the base height exceed the thresholds permitted pursuant paragraph (c)(1) of Section 127-233.

(b) Along the #shore public walkway#

For #street walls# fronting the #shore public walkway#, at least five percent of the entire surface area of the #street wall# below the base height shall either recess or project a minimum of two feet from the #street wall# with no individual recess or projection exceeding 50 percent of such surface area of the #street wall#.

Within the articulation provided in the #building# base, the aggregate width of articulation at each level where provided shall

achieve a #street wall# width that is equivalent to at least 10_ percent of the #aggregate width of street wall# at that level, and no individual recess or projection shall have a #street wall# width of less than 10 feet.

<u>127-236</u>

Certification to modify maximum height of building or other structure

The special permit provisions of Section 73-66 (Height Regulations Around Airports) shall not apply. In lieu thereof, the height restrictions of Sections 61-21 (Restriction on Highest Projection of Building or Structure) or 61-22 (Permitted Projection within any Flight. Obstruction Area), may be modified where the Chairperson of the City Planning Commission has certified to the Department of Buildings that the provisions of this Section have been met. An application for such certification shall include:

- (a) a site plan and elevations, showing the proposed #building or other structure# in relation to the underlying maximum height limits;
- (b) separate verification letters from the Federal Aviation Administration and the Port Authority of New York and New Jersey that such #building or other structure#, including the location of temporary structures such as construction cranes, will not constitute a danger to the safety of air passengers or disrupt established airways or runway operations, respectively; and
- (c) materials sufficient to demonstrate that the modified height of a #building or other structure# does not exceed 200 feet above mean sea level within Subdistrict A, and 245 feet above mean sea level within Subdistrict B.

<u>127-30</u> SPECIAL ACCESSORY OFF-STREET PARKING AND LOADING REGULATIONS

Within the #Special Flushing Waterfront District#, the applicable parking and loading regulations set forth in Article III, Chapter 6, Article IV, Chapter 4 (Accessory Off-street Parking and Loading Regulations), Article VI, Chapter 4 (Special Regulations Applicable to Certain Areas), and Article XII, Chapter 3 (Special Mixed Use District) shall apply, inclusive, except as modified in this Section. For the purpose of applying the provisions of this Section, all #upland connections#, #visual corridors#, #shore public walkways# and #publicly accessible private streets#, as specified in Section 127-42 (Publicly Accessible Private Streets), shall be considered #streets# and their boundaries shall be considered a #street line#.

<u>127-31</u>

Accessory Off-street Parking Regulations

The underlying parking regulations shall be modified as follows:

- (a) In M1 Districts paired with a #Residence District# in Subdistrict A, the following shall apply:
 - (1) #Commercial# and #manufacturing uses# shall provide either one parking space for every 1,000 square feet of #floor area#, or shall provide parking spaces at the rate required for M1-2 Districts pursuant to Section 44-21 (General Provisions), whichever requires a smaller number of spaces.

<u>In addition, the provisions of Section 44-23 (Waiver of</u> <u>Requirements for Spaces Below Minimum Number) and</u> <u>paragraph (a) and (b) of Section 44-231 (Exceptions to</u> <u>application of waiver provisions) shall not apply to</u> <u>#manufacturing uses#. In lieu thereof, #accessory# off-street</u> <u>parking spaces may be waived for #manufacturing# and</u> <u>#commercial uses# if the number of spaces for all applicable</u> <u>uses is at or below 40 spaces.</u>

- (2) #Residential# and #community facility uses# shall be subject to the parking requirements of R7-1 Districts, as set forth in Article II, Chapter 5 (Accessory Off-Street Parking and Loading Regulations).
- (b) In C4-2 Districts within Subdistricts B and C, the parking requirements applicable to C4-4 Districts, as set forth in Article III, Chapter 6 (Accessory Off-Street Parking and Loading Regulations), shall apply.

<u>127-32</u>

Loading Regulations

The provisions of the underlying loading regulations shall be modified as follows:

- (a) in C4-2 Districts, the loading requirements applicable to C4-4 Districts, as set forth in Article III, Chapter 6 (Accessory Off-Street Parking and Loading Regulations), shall apply.
- (b) the requirement of Sections 36-60 (OFF-STREET LOADING REGULATIONS), inclusive, and 44-50 (GENERAL PURPOSES), inclusive, shall not apply to changes of uses;
- (c) the provisions of Sections 36-63 (Special Provisions for a Single

Zoning Lot With Uses Subject to Different Loading Requirements), 36-64 (Wholesale, Manufacturing, or Storage Uses Combined With Other Uses), 44-53 (Special Provisions for a Single Zoning Lot With Uses Subject to Different Loading Requirements) and 44-54 (Wholesale, Manufacturing or Storage Uses Combined With Other Uses) shall not apply; and

(d) the minimum length requirements for loading berths #accessory# to #commercial uses#, other than funeral establishments, and wholesale, manufacturing or storage #uses#, as set forth in Sections 36-681 (Size of required berths), and 44-581 (Size of required loading berths), shall be 37 feet.

<u>127-40</u> DISTRICT PLAN ELEMENTS

Within Subdistrict A and Subdistrict B, the district plan element provisions of this Section shall apply. For the purpose of applying the provisions of this Section, inclusive, all #upland connections#, #visual corridors#, #shore public walkways# and #publicly accessible private streets# shall be considered #streets# and their boundaries shall be considered a #street line#.

127-41

Special Streetscape Regulations

For the purposes of applying the special streetscape provisions of Section 37-30 to this Chapter, any portion of a #ground floor level street# frontage along primary #street# frontages designated on Map 3 (Requirements Along Street Frontages) in the Appendix to this Chapter shall be considered #primary street frontages#, and a #ground floor level street# frontage along secondary #street# frontages on Map 3 shall be considered a #secondary street frontage#. In addition, defined terms shall include those in Sections 12-10 and 37-311.

127-411

Special provisions for frontages along streets and the shoreline

The provisions of this Section shall apply to #developments# or <u>#ground floor level enlargements#.</u>

At the intersection of #primary street frontages# (a)

For #ground floor level street walls# within 50 feet of the intersection of two #primary street frontages#, as shown on Map 3 in the Appendix to this Chapter:

- <u>#uses# on the #ground floor level#, to the minimum depth</u> (1)set forth in Section 37-32 (Ground Floor Depth Requirements for Certain Uses), shall be limited to non-#residential uses#, except for lobbies.
- #Group parking facilities# located on the #ground floor level# of a #building# shall be wrapped by #floor area# in (2)accordance with the provisions of paragraph (a) of Section 37-35 (Parking Wrap and Screening Requirements), and above the #ground floor level#, such parking facilities shall be wrapped by #floor area# or screened in accordance with the provisions of Section 37-35.
- (3)#Ground floor level street walls# shall be glazed in accordance with the provisions set forth in Section 37-34 (Minimum Transparency Requirements).
- Along other #street# frontages (b)

For portions of #buildings# along the remainder of #primary street For portions of #buildings# along the remainder of #primary street frontages#, and for #buildings# with #secondary street frontages#, as shown on Map 3, #group parking facilities# located on the #ground floor level# shall be wrapped by #floor area# or screened in accordance with the provisions of Section 37-35. However, for portions of #buildings# facing the #shoreline#, #group parking facilities# at all levels shall be wrapped by #floor area# or screened in accordance with the provisions of Section 37-35. screened in accordance with the provisions of Section 37-35.

127-412

Special provisions for blank walls

The blank wall provisions of paragraph (a)(7)(ii) of Section 62-655 (Planting and trees) shall not apply. In lieu thereof, the provisions of this Section, inclusive, shall apply.

Along all frontages, where no transparent materials or #building#_ entrances or exits are provided on the #ground floor level street wall# lower than a height of four feet above the level of the adjoining_____ sidewalk for a continuous width of at least 25 feet, at least 75 percent of the linear footage of any such portions of a #ground floor level street wall# shall be treated by one or more of the following visual mitigation elements which shall be provided on the #zoning lot#, except where such elements are permitted within the #street# under other applicable laws or regulations.

<u>(a)</u> Planting

Any combination of perennials, annuals, decorative grasses or shrubs shall be provided in planting beds, raised planting beds or planter boxes in front of the #street wall#. Each foot in width of a planting bed, raised planting bed or planter box, as measured

parallel to the #street wall#, shall satisfy one linear foot of frontage mitigation requirements. Such planted area shall extend to a depth of at least three feet, inclusive of any structure containing the planted material. Any individual planted area shall have a width of at least five feet, and the height of such planting, inclusive of any structure containing the planted materials, shall be at least three feet.

Where a blank wall exceeds a #street wall# width of 50 feet, at least 25 percent of such #street wall# width shall be planted in accordance with the provisions of this paragraph.

(b) Benches

Fixed benches with or without backs shall be provided in front of the #street wall#. Unobstructed access shall be provided between such benches and an adjoining sidewalk or required circulation paths. Each linear foot of bench, as measured parallel to the #street wall#, shall satisfy one linear foot of frontage mitigation requirement. Any individual bench shall have a width of at least five feet, and no more than 20 feet of benches may be used to fulfill such requirement per 50 feet of frontage.

Bicycle racks (c)

Bicycle racks, sufficient to accommodate at least two bicycles, shall be provided in front of the #street wall#, and oriented so that the bicycles are placed parallel to the #street wall#. Each bicycle rack so provided shall satisfy five linear feet of frontage mitigation requirement. No more than three bicycle racks may be used to fulfill such requirement per 50 feet of frontage.

Tables and chairs (d)

> Fixed tables and chairs shall be provided in front of the #street wall#. Each table shall have a minimum diameter of two feet, and have a minimum of two chairs associated with it. Each table and chair set so provided shall satisfy five linear feet of frontage mitigation requirement.

Wall treatment (e)

> Wall treatment, in the form of permitted #signs#, graphic or sculptural art, rustication, decorative screening or latticework, or living plant material, shall be provided along the #street wall#. Each linear foot of wall treatment shall constitute one linear foot of frontage mitigation requirement. Such wall treatment shall extend to a height of at least 10 feet, as measured from the level of the adjoining sidewalk or grade, and have a minimum width of 10 feet, as measured parallel to the #street wall#.

12<u>7-42</u>

Publicly Accessible Private Streets

The provisions of this Section, inclusive, shall apply to any #development#, as defined in Section 62-11 (Definitions), on a #zoning lot# that contains any portion of a required #publicly accessible private street#.

127-421

Requirements for publicly accessible private streets

#Publicly accessible private streets# shall be:

- accessible to the public at all times, except when required to be closed for repairs, and for no more than one day each year in order to preserve the private ownership of such area. Where an #upland (a) connection# is designated on a #publicly accessible private street# as specified on Map 6 (Waterfront Access Plan: Public Access Areas) in the Appendix to this Chapter, the provisions of this paragraph shall supersede the hours of access provisions applicable to an #upland connection#;
- constructed to the dimensions specified on Map 2 (Publicly (b) Accessibly Private Street Network) in the Appendix to this Chapter and be constructed to Department of Transportation standards for public #streets# including, but not limited to, sidewalks, curb design, lighting, traffic signage, pavement materials, drainage and crosswalks. In addition, where an #upland connection# is designated on a #publicly accessible private street# as specified on Maps 7 and 8 (Phase I and Phase II Waterfront Public Access Improvements, respectively) in the Appendix to this Chapter, the #upland connection# design requirements of Section 62-60 (DESIGN REQUIREMENTS FOR WATERFRONT PUBLIC ACCESS AREAS), inclusive, shall apply; and
- constructed with sidewalks that have a minimum clear path of <u>(c)</u> eight feet along their #street lines#, except where an #upland connection# is designated on a #publicly accessible private street#. Such sidewalks shall be provided with street trees in accordance with the provisions of Section 26-41 (Street Tree Planting), except that such street trees shall be planted within a street tree pit or a raised planting bed, with at least 180 cubic feet of soil for each tree, and with a minimum horizontal width of four feet and vertical depth of 3 feet 6 inches, and such planting pit or raised

planting bed shall be located adjacent to, and extend along the <u>curb.</u>

<u>127-422</u>

Certification for publicly accessible private streets

Where a #publicly accessible private street# is designated entirely within a #zoning lot#, the provisions of paragraph (a) of this Section shall apply. Where a #publicly accessible private street# is designated on two or more #zoning lots# and the design and construction of adjoining portions of the #publicly accessible private street# may not be finalized, the provisions of paragraph (b) of this Section shall apply. The provisions of paragraph (b) provide for certification of such portions of a #publicly accessible private street# in accordance with an #interim site plan# that satisfies the requirements of the New York City Fire Code; a #conceptual plan# for portions of the #publicly accessible private street# on other #zoning lots# that will be certified and constructed at a later time; and a #final site plan#, which will either supersede an #interim site plan# or be guided by a #conceptual plan#. The provisions of paragraph (c) shall apply to #development# on a #zoning lot# that contains any portion of a required #publicly accessible private street#.

No building permit shall be issued for a #development# on a #zoning lot#, containing any portion of a #publicly accessible private street#, until the Chairperson of the City Planning Commission certifies, in conjunction with a certification pursuant to Section 127-54 (Special Review Provisions) to the Department of Buildings that:

- (a) where the #publicly accessible private street# is designated on one #zoning lot#, or where the #publicly accessible private street# is designated on two or more #zoning lots# and such #publicly accessible private street# will be constructed in its entirety concurrently with the applicant's #development#, a #final site plan# has been submitted;
- (b) where the #publicly accessible private street# is designated on two or more #zoning lots# and the portion of such #publicly accessible private street# located outside of the applicant's property will not be or has not been constructed concurrently with the applicant's #development#:
 - (1) if no prior certification pursuant to this Section was issued for a portion of the #publicly accessible private street# on another #zoning lot#, the Chairperson shall certify that:
 - a #conceptual plan# has been submitted for the #publicly accessible private street#. In addition, certified mailing of notification that the applicant is seeking to commence construction of such #publicly accessible private street# shall be given to all other owners whose property contains any remaining portion of such #publicly accessible private street#, along with a copy of such #conceptual plan#;
 - (ii) a #final site plan# for the applicant's #zoning lot# has been submitted showing compliance with the design standards of Section 127-421 (Requirements for publicly accessible private streets). In addition, where compliance with the fire apparatus access road requirements, set forth in the New York City Fire Code, require modifications to the design standards of Section 127-421, an #interim site plan# has been submitted that deviates from such design standards to the minimum extent necessary; and
 - (iii) the grading proposed in the #final site plan#, #conceptual plan# and #interim site plan# have been certified pursuant to Section 127-61.

Property owners of #zoning lots# containing any remaining portion of the #publicly accessible private street# shall have up to 30 days from the date of the applicant's certified mailing of the notification required in paragraph (b)(1)(i) of this Section to respond to the applicant and to confirm for the Chairperson that the construction of the entire #publicly accessible private street# is not feasible concurrently with the applicant's #development#. In the event that such notified property owners do not respond to the applicant and the Chairperson within the 30-day period, the applicant may proceed with completing this certification. Where a notified property owner responds that it is feasible to complete the portion of the #publicly accessible private street# on such owner's #zoning lot# concurrently with the applicant's portion, such property owner shall commence certification pursuant to the applicable provisions of this Section within 45 days from the date of submitting such response. In the event such notified property owners do not commence such certification within the 45-day period, the applicant may proceed with completing this certification.

In addition, where construction of #publicly accessible private streets# will not occur concurrently on the adjoining #zoning lot#, property owners of #zoning lots# containing any remaining portion of the #publicly accessible private street# shall have up to 45 days from the date of submitting their response to comment on any anticipated practical difficulties associated with the proposed location, dimensions and grading specified in the #conceptual plan# that would preclude the reasonable development of such owner's property. Any submission of comments to the applicant and Chairperson shall include documentation from a licensed architect, landscape architect, or engineer, as applicable, that demonstrates the reason for such anticipated practical difficulties.

Copies of the approved #conceptual plan#, as well as the certified #interim site plan# and #final site plan# shall be forwarded to all property owners of a #zoning lot#_containing any remaining portion of the #publicly accessible private street#.

Any portion of the #publicly accessible private street# constructed in compliance with a certified #interim site plan# shall be converted to the final design in compliance with the certified #final site plan# for such portion upon receiving notice from an adjoining property owner as set forth in paragraph (b)(2) of this Section that the remaining portion of the #publicly accessible private street# has been substantially completed and opened to the public.

- (2) If a prior certification pursuant to paragraph (b)(1) of this Section was issued for a portion of a #publicly accessible private street# on another #zoning lot#, the Chairperson shall certify that:
 - (i) a #final site plan# for the applicant's #zoning lot# has been submitted that is consistent with the #conceptual plan# from the prior certification; and
 - (ii) the proposed amenities and design elements within the #final site plan# in the applicant's portion of a #publicly accessible private street# shall match or complement those that were previously constructed.

Upon substantial completion by applicant of its portion of the #publicly accessible private street# that has been constructed pursuant to a certified #interim site plan# and the opening of such portion to the public, notice shall be provided to any property owner of a #zoning lot# containing a portion of such #publicly accessible private street#. Such notice shall be provided to enable such other owner sufficient time, as shall be specified in the restrictive declaration required pursuant to paragraph (c) of this Section, to convert any constructed interim condition and complete the #publicly accessible private street# in compliance with the previously approved #final site plan#; and

(c) a restrictive declaration has been executed and recorded against the applicant's #zoning lot# in accordance with the provisions of Section 127-423 (Restrictive declaration). Required site plans, the #conceptual plan# and a maintenance and capital repair plan for the #publicly accessible private street# shall be included as exhibits to the restrictive declaration.

No temporary or final certificate of occupancy shall be issued until the Chairperson of the City Planning Commission notifies the Department of Buildings that the proposed #publicly accessible private street#, or portion thereof, has been substantially completed in compliance with the certified #interim site plan# or #final site plan#, and is open to the public. In addition, where a property owner seeks certification pursuant to paragraph (b)(2) of this Section, no temporary or final certificate of occupancy shall be issued until interim portions of the #publicly accessible private street# are completed in compliance with the previously approved #final site plan# for such portions.

127-423

Restrictive declaration

For any #publicly accessible private street# proposed for certification pursuant to Section 127-422 (Certification for a publicly accessible private street), a restrictive declaration shall be provided to ensure the proper construction, improvement, operation, maintenance and repair of the roadbed and any sidewalk adjacent to the roadbed. Adequate security shall be specified in such declaration to ensure that the #publicly accessible private street# is maintained in accordance with the declaration. The restrictive declaration shall further specify that the #publicly accessible private street# shall not be used for any other purposes than #street#-related purposes, including, but not limited to, pedestrian and vehicular circulation, and shall be publicly accessible at all times. To ensure proper #street# use and provide enforcement, in accordance with the parking provisions set forth in the restrictive declaration, executed contracts with a security monitoring and a towing company shall be required prior to the issuance of a temporary certificate of occupancy. In addition, a reserve account with sufficient funds for the maintenance and capital repair of the constructed #publicly accessible private street# shall be maintained at all times. Such reserves, contracts, and the required maintenance and repair shall be the responsibility of a Property Owner's Association that will oversee the management and maintenance of the #publicly accessible private streets#, upon the development on two or more #zoning lots#, and include as members all property owners of #zoning lots# bordering or containing the completed #publicly accessible private streets#. Filing and recording of the restrictive declaration shall be a precondition to

Such restrictive declaration shall be prepared in a form acceptable to the Department of City Planning, filed and duly recorded in the Borough Office of the Register of the City of New York, and indexed against the property. The restrictive declaration and any maintenance and operation agreement shall run with the land and be binding on the owners, successors and assigns.

the Chairperson's certification under Section 127-422

In addition, the portions of the #publicly accessible private streets# on a #developed zoning lot# shall be recorded on the certificate of occupancy for such #building# by the Department of Buildings. The recording information of the restrictive declaration shall be included on the certificate of occupancy for any #building#, or portion thereof, issued after the recording date.

<u>127-424</u>

Certification for zoning lot subdivision

In conjunction with a certification pursuant to Section 62-812 (Zoning lot subdivision), a #zoning lot# that existed before [date of adoption] containing any portion of #publicly accessible private street# may be subdivided into two or more #zoning lots# or reconfigured in a manner that would reduce its area or dimension, provided that the Chairperson of the City Planning Commission certifies that the provisions of paragraph (a), (b) or (c) of such Section are satisfied as to #waterfront public access area#, #visual corridors# and #publicly accessible private streets#, respectively. For the purposes of applying such provisions, the regulations pertaining to #waterfront public access areas# and #visual corridors# shall also be applied to #publicly accessible private streets#.

<u>127-43</u>

Publicly Accessible Area

Where a tower rises sheer in accordance with the provisions of paragraph (c)(2) of Section 127-233 (Base heights and setback regulations), no #building# permit shall be issued by the Department of Buildings until the Chairperson of the City Planning Commission certifies a site plan demonstrating that a publicly accessible area, in compliance with the following requirements, will be provided.

(a) Minimum size and location

A publicly accessible area shall contain a minimum area of at least 2,000 square feet. Such publicly accessible area shall be located at the intersection of two #streets#, and shall have a minimum width of 20 feet along each #street line#. A publicly accessible area shall in no event include area within a #publicly accessible private street#.

In addition, the major portion of a publicly accessible area shall occupy no less than 75 percent of the total publicly accessible area. The major portion is the largest area of the publicly accessible area and is the area of primary use. Major portions shall be generally regular in shape, easily and directly accessible from adjoining #buildings# and public spaces, and continuously visible from all portions of the publicly accessible area and from adjoining public spaces.

(b) Design requirements

All publicly accessible areas shall comply with the following provisions:

- (1) a minimum of 20 percent of the open area shall be planted with any combination of perennials, annuals, decorative grasses, shrubs or trees in planting beds, raised planting beds or planter boxes. Such planting bed shall extend to a depth of at least two feet, inclusive of any structure containing the planted material, and any individual planted area shall have a width of at least five feet;
- (2) one linear foot of seating shall be provided for each 60 square feet of publicly accessible area. For the purposes of such calculation, moveable seating or chairs may be credited as 24 inches of linear seating per chair;
- (3) permitted obstructions within such area shall be subject to the provisions of Section 37-726 (Permitted obstructions), and any kiosk or open air cafe provided shall meet the operational and service requirements listed in paragraphs (a) and (b) of Section 37-73 (Kiosks and Open Air Cafes);
- (4) the provisions of Section 37-722 (Level of plaza) and 37-728 (Standards of accessibility for persons with disabilities) shall apply to such area, and any steps provided shall be subject to the provisions of Section 37-725 (Steps);
- (5) entry plaques and information plaques shall be provided in accordance with the provisions of paragraphs (a) and (b) of

Section 37-751 (Public space signage systems); and

all ground floor level #building# walls located within a distance of 150 feet from and facing a publicly accessible area provided on the same #zoning lot# shall either comply with the provisions of paragraph (a) of Section 127-411
 (Special provisions for frontages along streets and the shoreline), or the provisions of paragraph (e) of Section 127-412 (Special provisions for blank walls).

(c) Design changes

Any modification to a publicly accessible area certified pursuant to the provisions that, in the aggregate, results in design changes impacting more than 20 percent of the area of such publicly accessible area as compared to the certified plans, shall require a new certification pursuant to the provisions of this Section. Where a design change does not exceed 20 percent, the modifications made to the publicly accessible area shall not reduce the amount of amenities provided or otherwise creates a non-compliance with the provisions of this Section.

(d) Hours of public access

Such publicly accessible area shall be accessible to the public between the hours of 6:00 A.M. and 10:00 P.M. seven days of the week.

No certificate of occupancy shall be issued until the Chairperson of the City Planning Commission determines that the publicly accessible area is substantially completed in compliance with the certified plan and that such space has been made available for use by the public in compliance with the requirements of this Section.

<u>127-50</u>

FLUSHING WATERFRONT ACCESS PLAN

[NOTE: existing provisions moved from Section 62-952 and modified]

The provisions of Article VI, Chapter 2 (Special Regulations Applying in the Waterfront Area), shall apply, except as superseded, supplemented or modified by the provisions of this Section, inclusive. Map 4 (Waterfront Access Plan: Parcel Designation), Map 5 (Waterfront Access Plan: Visual Corridors), and Map 6 (Waterfront Access Plan: Public Access Areas) in the Appendix to this Chapter show the boundaries of the area comprising the Flushing Waterfront Access Plan, boundaries of parcels within the Plan and the location of certain features mandated or permitted by the Plan.

The Plan has been divided into parcels consisting of tax blocks and lots and other lands as established on [date of adoption], as follows:

Subdistrict A

Parcel 1:	Block 4963, Lots 212 and 249
Parcel 2:	Block 4963, Lot 210
Parcel 3:	Block 4963, Lot 200

Subdistrict B

Parcel 4:	Block 4963, Lot 85
Parcel 5:	Block 4963, Lot 65
Parcel 6:	<u>Block 4963, Lot 75</u>
Parcel 7:	Block 4963, Lots 7, 8 and 9
Parcel 8:	<u>Block 4963, Lot 1</u>

Subdistrict C

Parcel 9: Block 5066, Lots 7503 and 7507

Any #development# on a #zoning lot# within the parcels listed above shall be subject to the requirements of Section 127-51 (Modified Applicability for Visual Corridors and Waterfront Public Access Areas), Section 127-52 (Special Requirements for Visual Corridors), Section 127-53 (Special Requirements for Waterfront Public Access Areas) and Section 127-54 (Special Review Provisions).

For the purposes of this Section, inclusive, defined terms shall include those listed in Sections 12-10 and 62-11, but #development# shall be as defined in Section 62-11.

<u>127-51</u>

Modified Applicability for Visual Corridors and Waterfront Public Access Areas

The applicability provisions for #visual corridors# pursuant to Section 62-51 (Applicability of Visual Corridor Requirements) and #waterfront public access areas# pursuant to Section 62-52 (Applicability of Waterfront Public Access Area Requirements) shall apply, except as modified as follows:

- (a) #developments# comprised predominantly of #uses# in Use Groups 16, 17 or 18, except for docking facilities serving passenger vessels or sightseeing, excursion or sport fishing vessels, are subject to the special requirements for #visual corridors# set forth in Section 127-52; and
- (b) #developments# comprised predominantly of #uses# in Use Groups 16, 17 or 18 shall provide a minimum amount of

#waterfront public access area# in accordance with the provisions of Section 62-58 (Requirements for Water-Dependent Uses and Other Developments). Within such #waterfront public access area#, a circulation path shall be provided with a minimum clear width of at least 10 feet and shall connect with either an adjoining #shore public walkway# or additional circulation paths on adjoining #zoning lots#.

<u>127-52</u>

Special Requirements for Visual Corridors

For #developments# within Parcels 3, 5 and 7, #visual corridors# shall be provided in the locations designated on Map 5 in the Appendix to this Chapter and pursuant to the requirements of Sections 62-51 (Applicability of Visual Corridor Requirements) and 62-65 (Public Access Design Reference Standards).

<u>127-53</u>

Special Requirements for Waterfront Public Access Areas

#Waterfront public access areas# shall be provided pursuant to Sections 62-52 (Applicability of Waterfront Public Access Area Requirements), 62-60 (DESIGN RÉQUIREMENTS FOR WATERFRONT PUBLIC ACCESS AREAS), and 62-70 (MAINTENANCE AND OPERATION REQUIREMENTS FOR WATERFRONT PUBLIC ACCESS AREAS), inclusive, except as modified in this Section, inclusive.

For all such #waterfront public access areas#, as designated on Map 6 (Waterfront Access Plan: Public Access Areas) in the Appendix to this Chapter, the minimum seat depth requirement of paragraph (b) of Section 62-652 (Seating) shall be modified to 16 inches.

127-531

Shore public walkways

For #zoning lots developed# within Parcels 1, 3, 4, 5, 7 and 8, a #shore public walkway# shall be provided in the location designated on Map 6 in the Appendix to this Chapter. The applicable provisions of Section 62-53 (Requirements for Shore Public Walkways) and Section 62-60 (DESIGN REQUIREMENTS FOR WATERFRONT PUBLIC ACCESS AREAS), inclusive, shall apply except as modified in this Section:

- (a) the circulation and access provisions of paragraph (a) of Section 62-62 (Design Requirements for Shore Public Walkways and Supplemental Public Access Areas) shall be modified as follows:
 - (i) the required circulation path within a #shore public walkway# shall be provided at a minimum elevation of 5 feet, 6 inches above the #shoreline#, except that such requirement need not include portions of a circulation path that slope downward to meet the elevation of an existing publicly accessible sidewalk;
 - (ii) where secondary circulation paths are provided, such paths may count as a part of the required circulation path for satisfying the locational requirement of being within 10 feet of the #shoreline# for at least 20 percent of the length of such #shoreline#. However, such secondary circulation paths may comply with the paving requirements of paragraph (a)(2) of Section 62-656; and
 - (iii) where a #shore public walkway# is on a #zoning lot# that is adjacent to a #waterfront zoning lot# without a #shore public walkway#, the portion of the circulation path that terminates at the common #zoning lot line# shall be located within 40 feet of the shoreline;
- (b) the minimum width of the screening buffer pursuant to paragraph (c)(2)(ii) of Section 62-62 (Design Requirements for Shore Public Walkways and Supplemental Public Access Areas) shall be four feet. No screening buffer shall be required where there is a pathway connecting a required circulation path towards a publicly accessible sidewalk or entry to a commercial or community facility use; and
- (c) the grade level of required planting areas pursuant to paragraph (d)(2) of Section 62-61 (General Provisions Applying to Waterfront Public Access Areas) shall be increased to no more than three feet higher or lower than the adjoining level of the pedestrian circulation path.

<u>127-532</u> Upland connections

For #developments# within Parcels 1, 2, 3, 4, 5 and 7, #upland connections# shall be provided as specified on Map 6 (Waterfront Access Plan: Public Access Areas) in the Appendix to this Chapter. The applicable provisions of Section 62-56 (Requirements for Upland Connections) and Section 62-60 (DESIGN REQUIREMENTS FOR WATERFRONT PUBLIC ACCESS AREAS), inclusive, shall apply except as modified in this Section.

(a) Flexible location zone

For # developments# on Parcels 1, 2 and 3, a single #upland connection# shall be provided pursuant to the following

provisions:

- (1) If Parcel 1 #develops# before Parcels 2 or 3, a Type 1 #upland connection# shall be provided with a minimum width of 20 feet. The requirements of paragraph (a)(2) of Section 62-561 (Types of upland connections) shall not apply and the minimum planting area requirements shall be reduced to 25 percent. Where such #upland connection# is provided without a 20-foot-wide open area, an average maintained level of illumination of not less than one and a half horizontal foot candles (lumens per foot) shall be provided throughout all walkable areas;
- (2) If Parcels 1 and 2 are #developed# jointly before Parcel 3, an #upland connection# shall be provided on Parcels 1 and 2, along their southerly boundary, pursuant to the requirements of Sections 62-561 and 62-64 (Design Requirements for Upland Connections). The 20-foot-wide open area required pursuant to paragraph (a)(2) of Section 62-561 shall be provided on Parcel 3, along its northerly boundary, at the time Parcel 3 #develops#. In any event, the required open area shall abut such required upland connection;
- (3) If Parcel 3 #develops# before Parcels 1 or 2:
 - (i) where a #development# is comprised predominantly of Use Groups 1 through 15 inclusive, an #upland connection# shall be provided on Parcel 3 pursuant to the requirements of Section 62-561 and Section 62-64. If such #upland connection# is provided along the northerly boundary of such Parcel, the required 20-foot-wide open area pursuant to paragraph (a)(2) of Section 62-561 shall be satisfied on Parcels 1 and 2, along the southerly boundary, at the time these parcels #develop#. However, in any event, the required open area shall abut such required upland connection;
 - (ii) where a #development# is comprised predominantly of #uses# in either Use Groups 16, 17 or 18, a Type 1 #upland connection# shall be provided with a minimum width of 20 feet. The requirements of paragraph (a)
 (2) of Section 62-561 shall not apply and the minimum planting area requirements shall be reduced to 25 percent; or
- (4) If Parcels 2 and 3 are #developed# jointly before Parcel 1, an #upland connection# shall be provided pursuant to the requirements of Sections 62-561 and 62-64.

For any other sequencing or combination of #developments#, a single #upland connection# shall be provided pursuant to the provisions of Sections 62-561 and 62-64 within the flexible location zone on Map 6.

(b) Minimum standards for interim condition

Where an #upland connection# is designated on two or more parcels and only a portion of such #upland connection# can be constructed pursuant to a specific certification, such portion of the #upland connection# may be provided independently to satisfy the requirements of Section 62-56. Where the New York City Fire Department determines that such requirements conflict with the provision of unobstructed width for fire apparatus access roads pursuant to the New York City Fire Code, the design requirements of Section 62-60 shall be modified to the minimum extent necessary to accommodate such fire apparatus access roads requirements. However, all interim conditions shall meet the following requirements:

- (1) provide public access from the first upland #street# to the #shore public walkway#; and
- (2) for every tree pit required pursuant to the provisions of paragraph (c)(1) of Section 62-64 (Planting) that is not provided, a moveable planter shall be provided.

Such interim condition shall be certified pursuant to paragraph (a)(1) of Section 127-542 (Supplemental provisions) and Section 127-61 (Certification for Interim Grading Conditions).

<u>127-533</u> Phased development of waterfront public access areas

When a parcel is undergoing partial #development# or the #zoning lot# corresponding to a parcel is subdivided or reconfigured pursuant to Section 62-812 (Zoning lot subdivision), the City Planning Commission may authorize a phasing plan to implement #waterfront public access area# improvements pursuant to paragraph (c) of Section 62-822 (Modification of waterfront public access area and visual corridor requirements).

However, in Subdistrict B, when partial #development# occurs on the upland portion of Parcels 4, 5 and 7 that is bounded by #publicly accessible private streets# or #streets#, a phasing plan to implement an interim and final design of the #waterfront public access areas# may be certified by the Chairperson of the City Planning Commission pursuant to Section 127-54 (Special Review Provisions), provided that

- the following requirements are met:
- (a) the #waterfront public access area# shall be provided according to the phasing specified in Map 7 (Waterfront Access Plan: Phase I Waterfront Public Access Area Improvements) and Map 8 (Waterfront Access Plan: Phase II Waterfront Public Access Area Improvements). The requirements of Phase I shall apply when #development# occurs on the upland portion of the parcel bounded by #publicly accessible private streets# and other #streets# as shown on Map 6 (Waterfront Access Plan: Public Access Areas). The requirements of Phase II shall apply when #development# occurs on the upland portion of the parcel bounded by #publicly accessible private streets# and other #streets# as shown on Map 6 (Waterfront Access Plan: Public Access Areas). The requirements of Phase II shall apply when #development# occurs on the seaward portion of the parcel bounded by both the #shoreline# and #publicly accessible private streets#; and
- (b) any #upland connection# provided pursuant to Phase I shall meet the design requirements of paragraph (b) of Section 127-532 (Upland connections). For portions of the #shore public walkway# that are provided in Phase I, the requirements of Sections 62-53 (Requirements for Shore Public Walkways) and 62-60 (DESIGN REQUIREMENTS FOR WATERFRONT PUBLIC ACCESS AREAS) may be modified to the minimum extent necessary to accommodate a temporary waterfront viewing area.

Such phasing plan shall also be certified pursuant to Section 127-61 (Certification for Interim Grading Conditions).

<u>127-54</u>

Special Review Provisions

<u>The applicable provisions of Section 62-80 (SPECIAL REVIEW</u> <u>PROVISIONS), inclusive, shall apply, except as specifically modified or</u> <u>supplemented by the provisions of this Section, inclusive.</u>

<u>127-541</u>

Applicability

The provisions of Section 62-81, inclusive, shall apply to #zoning lots# containing predominantly #uses# in Use Groups 16, 17, or 18, subject to the modified #waterfront public access area# provisions of Section 127-50 (FLUSHING WATERFRONT ACCESS PLAN), inclusive.

<u>127-542</u>

Supplemental provisions

In conjunction with a certification pursuant to Section 62-811 (Waterfront public access and visual corridors), the Chairperson of the City Planning Commission shall further certify that:

- (a) where an #upland connection# is designated on two or more parcels and the portion of such #upland connection# located outside of the applicant's parcel will not be constructed concurrently with the applicant's #development#:
 - (1) if no prior certification pursuant to this Section was issued for a portion of an #upland connection# on another parcel, the Chairperson shall certify that:
 - a #conceptual plan# has been submitted for the #publicly accessible private street#. In addition, notification that the applicant is seeking to commence construction of such #publicly accessible private street# shall be given to any other owner whose property contains any remaining portion of the #publicly accessible private street#, along with a copy of such #conceptual plan#;
 - a site plan has been submitted, specifying the location, dimensions and grading of the portion of the #upland connection# to be constructed on the applicant's #zoning lot#. Such site plan shall demonstrate compliance with the requirements of paragraph (b) of Section 127-532 (Upland connections); and
 - (iii) the grading proposed in the #conceptual plan# has been certified pursuant to Section 127-61.

Property owners of the parcel containing a remaining portion of the #upland connection# shall have up to 30 days from the applicant's certified mailing of the notification required in paragraph (a)(1)(i) of this Section to respond to the applicant and to confirm for the Chairperson that the construction of the entire #upland connection# is not feasible concurrently with the applicant's #development#. In the event such notified property owners do not respond to the applicant and the Chairperson within the 30-day period, the applicant may proceed with completing this certification. Where a notified property owner responds that it is feasible to complete the portion of the #upland connection# on their parcels concurrently with the applicant's #development#. such property owner shall commence certification pursuant to the applicable provisions of this Section within 45 days from the date of submitting such response. In the event such notified property owners do not commence such certification within the 45-day period, the applicant may proceed with completing this certification.

In addition, where construction of the #upland connection# will not occur concurrently, property owners of parcels containing a remaining portion of the #upland connection# shall have up to 45 days from the date of submitting their response to comment on any anticipated practical difficulties associated with the proposed location, dimensions and grading specified in the #conceptual plan# that would preclude the reasonable #development# of such owner's parcel. Any submission of comments to the applicant and Chairperson shall include documentation from a licensed architect, landscape architect, or engineer, as applicable, that demonstrates the reason for such anticipated practical difficulties.

Copies of the approved #conceptual plan#, as well as the certified #interim site plan# and #final site plan# shall be forwarded to any property owner of a parcel containing the remaining portion of the #upland connection#.

Any portion of the #upland connection# constructed in compliance with a certified #interim site plan# shall be converted to the final design in compliance with the certified #final site plan# for such portion upon receiving notice from an adjoining property owner as set forth in paragraph (a) (2) of this Section that the remaining portion of the #upland connection# has been substantially completed and is accessible to the public.

- (2) If a prior certification pursuant to paragraph (a)(1) of this Section was issued for a portion of the #upland connection# on another parcel, the Chairperson shall certify that:
 - (i) a #final site plan# for the applicant's parcel has been submitted that is consistent with the #conceptual plan# from the prior certification; and
 - (ii) the proposed amenities and design elements within the #final site plan# for the applicant's portion of the #upland connection# shall match or complement those that were previously constructed.

Notice shall be provided to any property owner of a parcel containing a portion of the #upland connection# that has been constructed pursuant to a certified #interim site plan# upon the applicant substantially completing its portion of the #upland connection# and making such portion accessible to the public. Such notice shall be provided to enable such other owner sufficient time, as shall be specified in the restrictive declaration required pursuant to this paragraph (a), to convert any constructed interim condition and complete the #upland connection# in compliance with the previously approved #final site plan#.

A restrictive declaration shall be executed and recorded against the corresponding #zoning lot# of the applicant's parcel, in accordance with the provisions of Section 62-74 (Requirements for Recordation). Required site plans, the #conceptual plan# and a maintenance and capital repair plan for the #upland connection# shall be included as exhibits to the restrictive declaration.

No temporary or final certificate of occupancy shall be issued until the Chairperson of the City Planning Commission notifies the Department of Buildings that the proposed #upland connection#, or portion thereof, has been substantially completed in compliance with the certified #interim site plan# or #final site plan#, and is open to the public. In addition, where a property owner sought certification pursuant to paragraph (a)(2) of this Section, no temporary or final certificate of occupancy shall be issued until interim portions of the #upland connection# are completed in compliance with the previously approved the #final site plan# for such portions.

(b) For phased implementation of #waterfront public access areas# pursuant to Section 127-533 (Phased development of waterfront public access areas), a plan has been submitted that complies with the required amount of #waterfront public access area# at each development phase pursuant to Section 127-533.

To ensure the provision of #waterfront public access areas# for phased #developments# occurring in Phase I, as specified on Map 7 (Waterfront Access Plan: Phase I Waterfront Public Access Improvements) in the Appendix to this Chapter, no temporary certificate of occupancy shall be issued for any #development# on the upland portion of each parcel that is bounded by #publicly accessible private streets# or #streets# until all required sections of #waterfront public access areas# designated on Map 7 have been substantially completed pursuant to the design requirements of Section 127-533.

For Phase II subsequent #development# occurring on the seaward portion of Parcels 4, 5 or 7, bounded by both the #shoreline# and

#publicly accessible private streets#, all #waterfront public access areas#, as specified on Map 8 (Waterfront Access Plan: Phase II Waterfront Public Access Improvements), shall be substantially completed pursuant to the final design requirements of Section 127-533, prior to the issuance of a temporary or final certificate of occupancy. However, 50 percent of the #floor area# of any subsequent #development# on Parcels 4 and 5 may receive a temporary certificate of occupancy upon the completion of the required #shore public walkway# as designated on such parcel. A temporary or final certificate of occupancy for the remaining 50 percent of the #floor area# on Parcels 4 and 5 shall not be issued until all required #waterfront public access areas# pursuant to Map 8 are substantially complete.

An alternate location for the required section of an #upland connection# on Parcel 4 may be provided in Phase I, as specified in Map 7, in the event that Parcel 5 has substantially completed all of the required #waterfront public access areas# prior to partial #development# on the upland portion of Parcel 4. Where such alternate location is provided in Phase I, any subsequent #development# on Parcel 4 may only receive a temporary or final certificate of occupancy upon substantial completion of all required #waterfront public access areas# designated on Map 8.

<u>A certification will be granted on condition that an acceptable</u> restrictive declaration is executed and filed pursuant to Section 62-74 (Requirements for Recordation).

127-60 ADDITIONAL REVIEW REQUIREMENTS 127-61

Certification for Interim Grading Conditions

For any #development# or #enlargement# seeking:

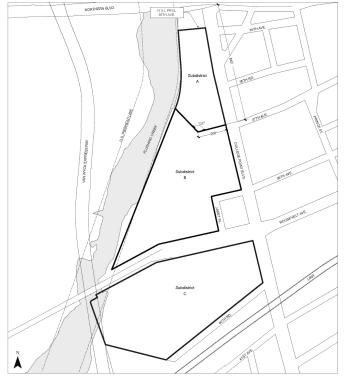
- (a) modification to the level of #waterfront yard# provisions of Section 127-22 (Special Yard Regulations);
- (b) <u>a certification pursuant to paragraph (b)(1) of Section 127-422</u> (Certification for a publicly accessible private street); or
- (c) <u>a certification pursuant to Section 127-542 (Supplemental</u> provisions),

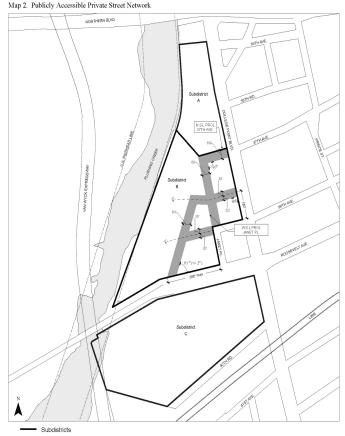
the Chairperson of the City Planning Commission shall certify that a site survey has been conducted and sufficient documentation has been submitted, demonstrating that the proposed grades of a #waterfront yard#, interim plan for a #publicly accessible private street# or #upland connection# would not preclude #developments# or #enlargements# on adjacent parcels from complying with the provisions of this Chapter as part of an integrated public realm.

<u>Appendix</u>

SPECIAL FLUSHING WATERFRONT DISTRICT PLAN

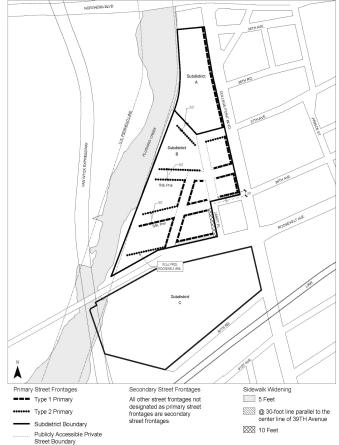
Map 1. Special Flushing Waterfront District and Subdistricts





Publicly Accessible Private Street







CD 3



No. 3 DEKALB COMMONS

C 200155 HAK

IN THE MATTER OF an application submitted by the Department of Housing Preservation and Development (HPD)

- 1) pursuant to Article 16 of the General Municipal Law of New York State for:
 - a. the designation of property located at 633-639 DeKalb Avenue (Block 1774, Lots 74, 75, 76 and 77), 648-654 DeKalb Avenue (Block 1779, Lots 22, 24 and 26), 1187 Fulton Street (Block 2000, Lot 43) as an Urban Development Action Area; and
 - b. Urban Development Action Area Project for such area; and
- 2) pursuant to Section 197-c of the New York City Charter for the disposition of such property to a developer to be selected by HPD;

to facilitate development of three buildings containing an approximate total of 84 affordable residential units and commercial space.

NOTICE

On Wednesday, September 16, 2020, at 10:00 A.M., via the NYC Engage Portal, a public hearing is being held by the City Planning Commission, in conjunction with the above ULURP hearing to receive comments related to a Draft Environmental Impact Statement (DEIS) concerning an application by the City of New York – Department of Housing Preservation and Development on behalf of Dekalb Commons NY Housing Development Fund Corporation (HDFC)(the "Project Sponsor").

The Proposed Actions consist of a series of land use actions including three discretionary actions affecting Block 1774, Lots 74, 75, 76 and 77; Block 1779, Lots 22, 24, and 26; Block 2000, Lot 43; all in the Borough of Brooklyn, Community District 3. The Proposed Actions consist of (i) the designation of an Urban Development Action Area ("UDAA"), (ii) the approval of an Urban Development Action Area Project ("UDAAP"), and (iii) the disposition of City-Owned property. The Proposed Actions would facilitate the construction of one four-story (45') building and two seven-story (69'6") buildings, containing approximately 84 dwelling units, plus one unit for the residential superintendent (for a total of approximately 85 dwelling units) and approximately 2,512 gsf of commercial space.

Written comments on the DEIS are requested and will be received and considered by the Lead Agency through Monday, September 28, 2020.

This hearing is being held, pursuant to the State Environmental Quality Review Act (SEQRA) and City Environmental Quality Review (CEQR), CEQR No. 18HPD078K.

YVETTE V. GRUEL, Calendar Officer City Planning Commission 120 Broadway, 31st Floor, New York, NY 10271 Telephone (212) 720-3370

s1-16

BOARD OF CORRECTION

MEETING

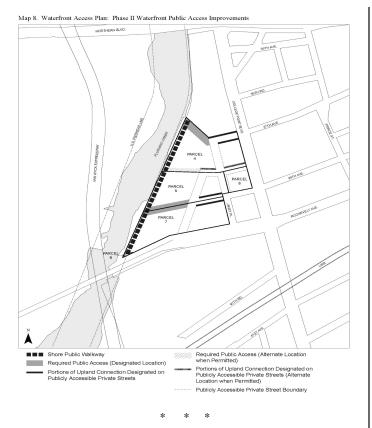
The New York City Board of Correction, will hold a public meeting on Tuesday, September 14, 2020, at 9:00 A.M. The Board will discuss issues impacting the New York City jail system.

The meeting will be held remotely via video conference. Please visit the below WebEx link to access the meeting. The public may also listen, to the meeting using the phone number below. A recording of the meeting will be available on the Board's website following the meeting. https://nycboc.webex.com/nycboc/onstage/g.php?MTID=ea2b5b3b615a7 a6a364dec1ec9be8ee3a (web conference link)

1-408-418-9388 with access code 173 904 0096

More information is available on the Board's website, at https://www1. nyc.gov/site/boc/meetings/sep-14-2020.page

nye.gov/site/boc/meetings/sep-14-2020.pag



APPENDIX F

Inclusionary Housing Designated Areas and Mandatory Inclusionary Housing Areas

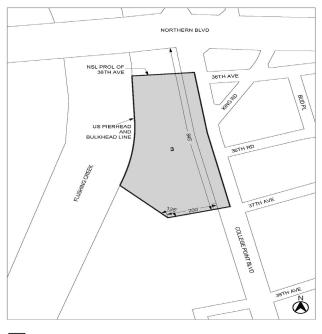
QUEENS

* *

Queens Community District 7

Map 3 [date of adoption]

[PROPOSED MAP]



Mandatory Inclusionary Housing Area see Section 23-154(d)(3) Area 3 — mm/dd/yy, MIH Program Option 1 and Option 2

Portion of Community District 7, Borough of Queens

*

* *

DESIGN COMMISSION

■ MEETING

Agenda

Monday, September 14, 2020

Meeting Location Notice: Due to emergency executive orders issued by Mayor de Blasio and Governor Cuomo in relation to COVID-19, this meeting will be held by teleconference.

Members of the public can view the meeting live on the Design Commission's YouTube channel at http://www.youtube.com/ nycdesigncommission.

Members of the public who wish to give testimony on public hearing items can sign-up in advance using this form: https://tinyurl.com/ PDCmeetingform and join the meeting via Zoom at, https://us02web. zoom.us/j/89021067910, or by calling 1(646) 558 8656 and using the meeting ID: 890 2106 7910.

Full instructions for participating in the hearing can be found on our website here: https://tinyurl.com/PDC-mtg.

Public Meeting

10:15 A.M. Consent Items

- 27571: Installation of louvers, Building 280, Ordinance Avenue, 5th Street, Morris Avenue, and 6th Street, Brooklyn Navy Yard Industrial Park, Brooklyn. (Preliminary and Final) (CC 33, CB 2) BNYDC
- 27572: Reconstruction of a substation, Building 62, Fifth Street between Morris Avenue and Market Street, Brooklyn Navy Yard Industrial Park, Brooklyn. (Final) (CC 33, CB 2) BNYDC
- 27573: Installation of vents, piping, and mechanical equipment at the Reptile House, Monkey House, and Cogen Plant, Bronx Zoo, 2300 Southern Boulevard, Bronx. (Preliminary and Final) (CC 15, CB 6) DCLA/DCAS/DPR
- 27574: Expansion of the western plaza, New York Aquarium, Coney Island Boardwalk, West 5th Street, Surf Avenue, and West 8th Street, Brooklyn. (Final) (CC 47, CB 13) DCLA/DPR/WCS
- 27575: Installation of a louver, Engine Company 64/Ladder 47, 1214-1220 Castle Hill Avenue, Bronx. (Preliminary and Final) (CC 18, CB 9) DDC
- 27576: Construction of a stormwater detention wetland, Staten Island Bluebelt, Todt Hill Road and Whitlock Avenue, New Creek Watershed, Staten Island. (Final) (CC 50, CB 2) DEP
- 27577: Construction of anaerobic digester tanks, a pumping station, and adjacent site work, Hunts Point Water Pollution Control Plant, Viele Avenue, Manida Street, Ryawa Avenue, and Barretto Street, Bronx. (Final) (CC 17, CB 2) DEP/DOT
- 27578: Installation of streetscape improvements, Mermaid Avenue from West 21st Street to West 37th Street, Coney Island, Brooklyn. (Preliminary and Final) (CC 47, CB 13) DOT
- 27579: Installation of sports lighting, Ferry Point Park Golf Course, Balcom Avenue, Miles Avenue, the Whitestone Bridge approach, and the East River, Bronx. (Preliminary and Final) (CC 13, CB 10) DPR
- 27580: Reconstruction of Ocean Hill Playground, adjacent to I.S. 55, Bergen Street, Rockaway Avenue, and Dean Street, Brooklyn. (Preliminary and Final) (CC 41, CB 16) DPR
- 27581: Construction of a floodwall and adjacent site work (South Shore Coastal Resiliency), Oakwood Beach Wastewater Resource Recovery Facility, Staten Island. (Preliminary) (CC 51, CB 2 & 3) DPR/DOT/DEP
- 27582: Construction of a levee and tide gate (South Shore Coastal Resiliency), Hylan Boulevard and Oakwood Beach Wastewater Resource Recovery Facility, Staten Island. (Preliminary) (CC 51, CB 2 & 3) DPR/DOT/DEP
- 27583: Construction of a public health laboratory, Harlem Hospital Center, Lenox Avenue, West 137th Street, Fifth Avenue, and West 136th Street, Manhattan. (Preliminary) (CC 9, CB 10) EDC

Public Hearing

10:20 A.M.

27584: Reconstruction of Playground 278, adjacent to P.S. 278, Marine Park, Stuart Street, Fillmore Avenue, and Madison Place, Brooklyn. (Preliminary) (CC 46, CB 18) DPR

View the presentation.

All times are approximate and subject to change without notice, and those who are testifying should follow along on the live-streamed meeting on the Design Commission's YouTube channel to know when to join the meeting.

Items on the consent agenda are not presented. If you wish to testify regarding a design- related issue of a project on the consent agenda, please notify staff as soon as possible.

If you would like to virtually attend this meeting by viewing it at the web address listed above and request free reasonable accommodations such as interpretation into a language other than English; American Sign Language Interpreting (ASL); Captioning in Real-Time (CART); or the meeting agenda in Braille, large print, or electronic format, please contact the Public Design Commission at least three business days before the meeting.

Public Design Commission City Hall, Third Floor Phone: (212) 788-3071 Fax: (212) 788-3086 www.nyc.gov/designcommission designcommission@cityhall.nyc.gov

69 Large 🔛 C-A-R-T

• s10

BOARD OF EDUCATION RETIREMENT SYSTEM

■ MEETING

The Board of Education Retirement System Board of Trustees Meeting, will be held, at 4:00 P.M., on Tuesday, September 22, 2020, via Webex. If you would like to attend this meeting, please contact BERS Executive Director, Sanford Rich, at Srich4@bers.nyc.gov.

a31-s22

EMERGENCY MANAGEMENT

MEETING

Annual Meeting of the Local Emergency Planning Committee (LEPC)

Tuesday September 22, 2020 11:00 A.M. to 1:00 P.M. New York City Emergency Management

To join this meeting please visit:

https://nycem.webex.com/nycem/j.php?MTID=mf29ae5274efcc0c 7ec8b23d758b35d92

If prompted, please enter the following information:

Meeting number (access code): 173 123 7387 Meeting password: B7aRqJV5MH8

To request an accommodation, please email: nycoemlegal@oem.nyc.gov

All accommodation requests should be submitted by September 16, 2020

Accessibility questions: nycoemlegal@oem.nyc.gov, by: Wednesday, September 16, 2020, 5:00 P.M.

6g

• s10-21

EMPLOYEES' RETIREMENT SYSTEM

■ MEETING

Please be advised, that the next Investment Meeting of the Board of Trustees of the New York City Employees' Retirement System has been scheduled for Wednesday, September 16, 2020, at 9:00 A.M. To be held at the NYC Comptroller's Office, 1 Centre Street, 10th Floor, (Room 1005) - Northside, New York, NY 10007.

NEW YORK CITY FIRE PENSION FUND

■ MEETING

ð

Please be advised, that the trustees of the New York City Fire Pension Fund will be holding a Board of Trustees Meeting, on September 16, 2020, at 9:00 A.M. To be held, at the Municipal Building, One Centre Street, New York, NY.

s8-16

LANDMARKS PRESERVATION COMMISSION

PUBLIC HEARINGS

NOTICE IS HEREBY GIVEN that, pursuant to the provisions of Title 25, Chapter 3 of the Administrative Code of the City of New York (Sections 25-303, 25-307, 25-308, 25-309, 25-313, 25-318, 25-320) on Tuesday, September 22, 2020, at 9:30 A.M., the Landmarks Preservation Commission (LPC or agency), will hold a public hearing by teleconference with respect to the properties listed below, and then followed by a public meeting. The final order and estimated times for each application will be ported on the Landmarks Preservation each application will be posted on the Landmarks Preservation Commission website, the Friday before the hearing. Please note that the order and estimated times are subject to change. The teleconference will be by the Zoom app and will be live streamed on the LPC's YouTube channel, www.youtube.com/nyclpc. Members of the public should observe the meeting on the YouTube channel and may testify on particular matters by joining the meeting using either the Zoom app or by calling in from any phone. Specific instructions on how to observe and testify, including the meeting ID and password, and the call-in number, will be posted on the agency's website, under the "Hearings" tab, https://www1.nyc.gov/site/lpc/hearings/hearings.page, on the Monday before the public hearing. Any person requiring language assistance services or other reasonable accommodation in order to participate in the hearing or attend the meeting should contact the LPC by contacting Rich Stein, Community and Intergovernmental Affairs Coordinator, at richstein@lpc.nyc.gov or (646) 248-0220 at least five (5) business days before the hearing or meeting. Please Note: Due to the City's response to COVID-19, this public hearing and meeting is subject to change and/or cancellation.

611 2nd Street - Park Slope Historic District LPC-20-09034 - Block 1077 - Lot 55 - Zoning: R7B CERTIFICATE OF APPROPRIATENESS

An Italianate style rowhouse, designed by Eisenla & Carlson and built in 1908. Application is to construct rooftop and rear yard additions.

135 Plymouth Street, aka 1-15 Adams Street and 2-10 John Street - DUMBO Historic District LPC-21-01765 - Block 18 - Lot 1 - Zoning: M1-4/R8A CERTIFICATE OF APPROPRIATENESS

A Romanesque Revival style factory building, designed by William B. Tubby and built in 1891, and a component of 135 Plymouth Street, a factory complex occupying the entire block, consisting of three attached buildings, built between 1879 and 1904. Application is to install signage.

85 Christopher Street - Greenwich Village Historic District LPC-19-39827 - Block 619 - Lot 81 - Zoning: R6, C1-6 CERTIFICATE OF APPROPRIATENESS An apartment building with stores, designed by W.J. Gessner and built in 1872. Application is to replace windows.

72 Grand Street - SoHo-Cast Iron Historic District LPC-20-05637 - Block 475 - Lot 61 - Zoning: M1-5B CERTIFICATE OF APPROPRIATENESS A vacant lot. Application is to construct a new building.

600 Broadway - SoHo-Cast Iron Historic District LPC-21-01324 - Block 511 - Lot 16 - Zoning: M1-5B CERTIFICATE OF APPROPRIATENESS

A store building, designed by Samuel A. Warner and built in 1883-84. Application is to modify storefront infill and install signage.

770 Broadway - NoHo Historic District LPC-21-01284 - Block 551 - Lot 1 - Zoning: C6-2 CERTIFICATE OF APPROPRIATENESS

A Renaissance Revival style department store building, designed by D.H. Burnham & Co. and built in 1903-07, with an addition built in 1924-25. Application is to establish a Master Plan governing the future installation of storefronts.

2 9th Avenue - Gansevoort Market Historic District LPC-21-01311 - Block 628 - Lot 1 - Zoning: M1-5 CERTIFICATE OF APPROPRIATENESS

An Arts & Crafts style warehouse building, designed by LaFarge,

Morris & Cullen, built in 1913 and altered in 1953. Application is to install signage.

29 East 11th Street - Greenwich Village Historic District LPC-20-09262 - Block 569 - Lot 29 - **Zoning: R7-2 CERTIFICATE OF APPROPRIATENESS** A Greek Revival style rowhouse, built between 1842 and 1845. Application is to construct rooftop and rear yard additions.

72-76 West 11th Street - Greenwich Village Historic District LPC-21-00029 - Block 574 - Lot 8 - Zoning: R6 C1-6 CERTIFICATE OF APPROPRIATENESS An early 19th century cemetery. Application is to reconstruct and alter the cemetery wall.

55 West 86th Street - Upper West Side/Central Park West Historic District

LPC-20-10940 - Block 1200 - Lot 4 - Zoning: R10A, C1-5 CERTIFICATE OF APPROPRIATENESS

A Queen Anne style townhouse, designed by John G. Prague and built in 1888-89. Application is to replace storefront infill and windows and alter the commercial facade.

262 Central Park West - Upper West Side/Central Park West Historic District

LPC-21-00790 - Block 1200 - Lot 31 - **Zoning:** R10A **CERTIFICATE OF APPROPRIATENESS** A Neo-Renaissance style apartment building, designed by Sugarman &

A Neo-Renaissance style apartment building, designed by Sugarman & Berger and built in 1927-28. Application is to establish a Master Plan governing the future installation of windows.

147 East 69th Street - Upper East Side Historic District LPC-20-10634 - Block 1404 - Lot 25 - Zoning: R8B CERTIFICATE OF APPROPRIATENESS A garage/residence, originally built as a carriage house in 1880, and

A garage/residence, orginally built as a carriage house in 1880, and altered in in the Neo-Georgian style by Barney & Colt in 1913. Application is to construct a rooftop addition and install a privacy wall at the rear terrace.

163 East 67th Street - Individual Landmark LPC-20-08115 - Block 1402 - Lot 30 - Zoning: R8B CERTIFICATE OF APPROPRIATENESS A Moorish Revival style synapogue designed by Schn

A Moorish Revival style synagogue, designed by Schneider and Herter and built in 1889-1890. Application is to install LED signage.

210 East 62nd Street - Treadwell Farm Historic District LPC-19-21568 - Block 1416 - Lot 43 - Zoning: R8B **CERTIFICATE OF APPROPRIATENESS**

A rowhouse, designed by F. S. Barns and built in 1870, and altered in the 20th century. Application is to modify the design of the rear addition and legalize the construction of a rooftop addition and alterations to the rear facade in non-compliance with Certificate of Appropriateness 19-06723.

2935 Broadway (aka 2931-2939 Broadway; 600 West 115th Street) - Morningside Heights Historic District LPC-20-10024 - Block 1896 - Lot 7501 - Zoning: R8 C1-4 CERTIFICATE OF APPROPRIATENESS A Renaissance Revival style apartment building, designed by Gaetan Ajello and built in 1910. Application is to install window film at a

storefront.

s9-22

NOTICE IS HEREBY GIVEN that, pursuant to the provisions of Title 25, Chapter 3 of the Administrative Code of the City of New York (Sections 25-303, 25-307, 25-308, 25-309, 25-313, 25-318, 25-320) on Tuesday, September 15, 2020, at 9:30 A.M., the Landmarks Preservation Commission (LPC or agency) will hold a public hearing by teleconference with respect to the properties list below, and then followed by a public meeting. The final order and estimated times for each application will be posted on the Landmarks Preservation Commission website, the Friday before the hearing. Please note that the order and estimated times are subject to change. The teleconference will be by the Zoom app and will be live streamed on the LPC's YouTube channel, www.youtube.com/nyclpc. Members of the public should observe the meeting on the YouTube channel and may testify on particular matters by joining the meeting using either the Zoom app or by calling in from any phone. Specific instructions on how to observe and testify, including the meeting ID and password, and the call-in number, will be posted on the agency's website, under the "Hearings" tab https://www1.nyc.gov/site/lpc/hearings/hearings.page, on the Monday before the public hearing. Any person requiring language assistance services or other reasonable accommodation in order to participate in the hearing or attend the meeting should contact the LPC by contacting Rich Stein, Community and Intergovernmental Affairs Coordinator, at richstein@lpc.nyc.gov, or (646) 248-0220, at least five (5) business days before the hearing or meeting. Please note: Due to the City's response to COVID-19, this public hearing and meeting is subject to change and/or cancellation.

295 Cumberland Street - Fort Greene Historic District

LPC-20-10188 - Block 2119 - Lot 14 - Zoning: R6B CERTIFICATE OF APPROPRIATENESS

A Greek Revival style rowhouse, built c. 1853. Application is to construct a rear yard addition.

631 Vanderbilt Avenue - Prospect Heights Historic District LPC-20-03284 - Block 1152 - Lot 9 - Zoning: R7A, C1-4 CERTIFICATE OF APPROPRIATENESS

A commercial building, built c. 1870, and later altered with the removal of the upper floors and a new façade c. 1963. Application is to enlarge the building and construct a new façade.

5 Hampton Place - Crown Heights North III Historic District LPC-20-04101 - Block 1244 - Lot 40 - Zoning: 17A CERTIFICATE OF APPROPRIATENESS

A Colonial Revival style rowhouse, designed by Irving B. Ells and built in 1899-1902. Application is to combine and enlarge masonry openings and install a deck at the rear facade.

35-57 77th Street - Jackson Heights Historic District LPC-21-00982 - Block 1277 - Lot 36 - Zoning: R7-1 **CERTIFICATE OF APPROPRIATENESS**

A Neo-Georgian style commercial building, designed by Lenz & Berger and built in 1937. Application is to replace storefront infill.

100 Prospect Avenue - Douglaston Hill Historic District LPC-20-10492 - Block 8095 - Lot 42 - Zoning: R1-2 CERTIFICATE OF APPROPRIATENESS

An Arts and Craft/Shingle style house, built in 1910. Application is to replace windows and construct a rear yard addition.

55 Laight Street, (aka 157 Hudson Street, 4-8 Hubert Street and 60 Collister Street) - Tribeca North Historic District LPC-20-09201 - Block 215 - Lot 7505 - Zoning: C6-2A CERTIFICATE OF APPROPRIATENESS

A Renaissance Revival style stable building, designed by Ritch & Griffiths, and built in 1866-67; altered and enlarged in 1898-99 by Edward Hale Kendall and in 1902 by Charles W. Romeyn. Application is to replace entrance infill

60 Collister Street (aka 157 Hudson Street, 4-8 Hubert Street and 49-55 Laight Street) - Tribeca North Historic District LPC-20-09206 - Block 215 - Lot 7505 - Zoning: C6-2A CERTIFICATE OF APPROPRIATENESS

A Renaissance Revival style stable building, designed by Ritch & Griffiths, and builtin 1866-67; altered and enlarged in 1898-99 by Edward Hale Kendall and in 1902by Charles W. Romeyn. Application is to replace entrance infill and install a canopy.

315 Broadway- Broadway Building - Individual Landmark LPC-20-11316 - Block 151 - Lot 29 - Zoning: C6-4A CERTIFICATE OF APPROPRIATENESS

An Italian Renaissance style store and loft building, built in 1861. Application is to demolish a portion of the building and construct a new building on a portion of the site.

65 Horatio Street - Greenwich Village Historic District LPC-20-09763 - Block 643 - Lot 62 - Zoning: R6 CERTIFICATE OF APPROPRIATENESS

A Greek Revival style rowhouse, built in 1845. Application is to construct rooftop and side yard additions.

462 Broadway - SoHo-Cast Iron Historic District LPC-20-08756 - Block 473 - Lot 1 - Zoning: M1-5B CERTIFICATE OF APPROPRIATENESS

John Correja and built in 1879-80. Application is to install canopies, lighting, and signage.

121 West 11th Street - Greenwich Village Historic District LPC-20-07755 - Block 607 - Lot 56 - Zoning: R6 CERTIFICATE OF APPROPRIATENESS

A Greek Revival style rowhouse, with later alterations, designed by William Hurry and built in 1841-42. Application is to construct rooftop and rear yard additions and replace windows.

247 West 10th Street - Greenwich Village Historic District LPC-20-06474 - Block 620 - Lot 1 - Zoning: C1-6 CERTIFICATE OF APPROPRIATENESS

An apartment building, designed by Samuel Roth and built in 1947. Application is to establish a master plan governing the future installation of windows

257 West 4th Street - Greenwich Village Historic District LPC-21-00233 - Block 612 - Lot 2 - Zoning: R6 CERTIFICATE OF APPROPRIATENESS

An Italianate style rowhouse, designed by Robert Mook and built in 1870-71. Application is to construct a rear yard addition and extend chimney flues.

201 Park Avenue South - Germania Life Insurance Building -Individual Landmark LPC-21-01179 - Block 873 - Lot 1 - Zoning: C6-4AR8B CERTIFICATE OF APPROPRIATENESS A Second Empire style commercial building, designed by D'Oench &

Yost and built 1910-11. Application is to install a rooftop addition, bulkheads and mechanical equipment.

130 West 42nd Street - Individual Landmark LPC-21-00050 - Block 994 - Lot 45 - Zoning: C6-7, C5-2.5 CERTIFICATE OF APPROPRIATENESS A Neo-Gothic style commercial building, designed by Helmle and Corbett and built in 1916-18. Application is to replace roofing.

320 Riverside Drive - Riverside - West End Historic District

Extension II LPC-20-10930 - Block 1891 - Lot 1 - Zoning: R8 R8B CERTIFICATE OF APPROPRIATENESS A Renaissance Revival style apartment building, designed by Leo F.

Knust and built in 1928. Application is to install a bay window at the penthouse s1-15

NOTICE IS HEREBY GIVEN that, pursuant to the provisions of Title 25, Chapter 3 of the Administrative Code of the City of New York (Sections 25-303, 25-307, 25-308, 25-309, 25-313, 25-318, 25-320) on Tuesday, **September 22**, 2020, at 9:30 A.M., the Landmarks Preservation Commission (LPC or agency), will hold a public hearing by teleconference with respect to the properties list below, and then followed by a public meeting. The final order and estimated times for each application will be presed on the Landmarks Preservation each application will be posted on the Landmarks Preservation Commission website, the Friday before the hearing. Please note that the order and estimated times are subject to change. The teleconference will be by the Zoom app and will be live streamed on the LPC's YouTube channel, www.youtube.com/nyclpc. Members of the public should observe the meeting on the YouTube channel and may testify on particular matters by joining the meeting using either the Zoom app or by calling in from any phone. Specific instructions on how to observe and testify, including the meeting ID and password, and the call-in number, will be posted on the agency's website, under the "Hearings" tab, https://www1.nyc.gov/site/lpc/hearings/hearings.page, on the Monday before the public hearing. Any person requiring language assistance services or other reasonable accommodation in order to participate in the hearing or attend the meeting should contact the LPC by contacting Rich Stein, Community and Intergovernmental Affairs Coordinator, at richstein@lpc.nyc.gov or (646) 248-0220 at least five (5) business days before the hearing o meeting. Please Note: Due to the City's response to COVID-19, this public hearing and meeting is subject to change and/or cancellation.

East 25th Street Historic District LP-2647 - Brooklyn ITEM PROPOSED FOR PUBLIC HEARING

ITEM PROPOSED FOR PUBLIC HEARING The proposed East 25th Street Historic District consists of the properties bounded by a line beginning on the eastern curbline of East 25th Street at a point on a line extending westerly from the northern property line of 315 East 25th Street, and extending easterly along said line and the northern property line of 315 East 25th Street, southerly along the eastern property lines of 315 to 377 East 25th Street, westerly along the southern property line of 377 East 25th Street, across East 25th Street and along the southern property line of 378 East 25th Street, northerly along the western property lines of 378 to 314 East 25th Street, and easterly along the northern property line of 314 East 25th Street and across East 25th Street to the point of beginning. beginning.

s9-22

TRANSPORTATION

PUBLIC HEARINGS

NOTICE IS HEREBY GIVEN, pursuant to law, that the following proposed revocable consents, have been scheduled for a public hearing by the New York City Department of Transportation. The hearing will be held remotely commencing on Wednesday, September 30, 2020, at 2:00 P.M., via the WebEx platform, on the following petitions for revocable consent. Information needed to join the meeting can be found below. Interested parties can obtain copies of proposed agreements or request sign-language interpreters (within at least seven days prior notice) by writing revocableconsents@dot.nyc.gov, or by calling (212) 839-6550.

WebEx:

Meeting Number (access code): 126 437 2197 Meeting Password: vPggUiBE295(87448423 from video systems) Access Code: 1266290551

#1 IN THE MATTER OF a proposed revocable consent authorizing 69 Greene ACK LLC, to construct, maintain and use a fenced-in area and stoop on the north sidewalk of Greene Avenue, between Adelphi Street and Clermont Avenue, in the Borough of Brooklyn. The proposed revocable consent is for a term of ten years from the Approval Date by

the Mayor and provides among other terms and conditions for compensation payable to the City according to the following schedule: ${\bf R.P.}~{\it #}~{\it 2518}$

From the Approval Date to June 30, 2030 -\$25/per annum

with the maintenance of a security deposit in the sum of \$28,000 and the insurance shall be in the amount of Two Million Dollars (\$2,000,000) per occurrence for bodily injury and property damage, One Million Dollars (\$1,000,000) for personal and advertising injury, Two Million Dollars (\$2,000,000) aggregate, and Two Million Dollars (\$2,000,000) products/completed operations.

#2 IN THE MATTER OF a proposed revocable consent authorizing Bayonne Energy Center LLC, to continue to maintain and use transmission cables under and along 25th Street Pier, in the Borough of Brooklyn. The proposed revocable consent is for a term of ten years from July 1, 2020 to June 30, 2030 and provides among other terms and conditions for compensation payable to the City according to the following schedule: **R.P. # 2118**

> For the period July 1, 2020 to June 30, 2021 - \$46,709For the period July 1, 2021 to June 30, 2022 - \$47,450For the period July 1, 2022 to June 30, 2023 - \$48,191For the period July 1, 2023 to June 30, 2024 - \$48,932For the period July 1, 2024 to June 30, 2025 - \$49,673For the period July 1, 2025 to June 30, 2026 - \$50,414For the period July 1, 2026 to June 30, 2027 - \$51,155For the period July 1, 2027 to June 30, 2028 - \$51,896For the period July 1, 2028 to June 30, 2029 - \$52,637For the period July 1, 2029 to June 30, 2030 - \$53,378

with the maintenance of a security deposit in the sum of \$53,500 the insurance shall be in the amount of Two Million Dollars (\$2,000,000) per occurrence for bodily injury and property damage, One Million Dollars (\$1,000,000) for personal and advertising injury, Two Million Dollars (\$2,000,000) aggregate, and Two Million Dollars (\$2,000,000) products/completed operations.

#3 IN THE MATTER OF a proposed revocable consent authorizing Chilmark Realty, Inc., continue to maintain and use benches on the south sidewalk of Spring Street, west of Crosby Street, in the Borough of Manhattan. The proposed revocable consent is for a term of ten years from July 1, 2020 to June 30, 2030 and provides among other terms and conditions for compensation payable to the City according to the following schedule: **R.P. # 1740**

For the period July 1, 2020 to June 30, 2030 -\$1,200/per annum

with the maintenance of a security deposit in the sum of \$1,200 and the insurance shall be in the amount of Two Million Dollars (\$2,000,000) per occurrence for bodily injury and property damage, One Million Dollars (\$1,000,000) for personal and advertising injury, Two Million Dollars (\$2,000,000) aggregate, and Two Million Dollars (\$2,000,000) products/completed operations.

#4 IN THE MATTER OF a proposed revocable consent authorizing Debra Rebecca Sapp and Michael Charles Sapp, to construct, maintain and use a fenced-in area, including a stoop, steps and a planted area on the north sidewalk of 3rd Street, east of Smith Street, in the Borough of Brooklyn. The proposed revocable consent is for a term of ten years from ten years from the Approval Date by the Mayor and provides among other terms and conditions for compensation payable to the City according to the following schedule: **R.P. # 2515**

From the Approval Date to June 30, 2031 -\$100/per annum

with the maintenance of a security deposit in the sum of \$7,500 and the insurance shall be in the amount of Two Million Dollars (\$2,000,000) per occurrence for bodily injury and property damage, One Million Dollars (\$1,000,000) for personal and advertising injury, Two Million Dollars (\$2,000,000) aggregate, and Two Million Dollars (\$2,000,000) products/completed operations.

#5 IN THE MATTER OF a proposed revocable consent authorizing Findlay Teller Housing Development Fund Corporation, to continue to maintain and use a bridge over and across Teller Avenue, north of East 167th Street, in the Borough of the Bronx. The proposed revocable consent is for a term of ten years from July 1, 2020 to June 30, 2030 and provides among other terms and conditions for compensation payable to the City according to the following schedule: **R.P. # 1038**

For the period July 1, 2020 to June 30, 2021 - \$1,006	5
For the period July 1, 2021 to June 30, 2022 - \$1,022	2
For the period July 1, 2022 to June 30, 2023 - \$1,038	3
For the period July 1, 2023 to June 30, 2024 - \$1,054	ŀ
For the period July 1, 2024 to June 30, 2025 - \$1,070)
For the period July 1, 2025 to June 30, 2026 - \$1,086	
For the period July 1, 2026 to June 30, 2027 - \$1,102	2
For the period July 1, 2027 to June 30, 2028 - \$1,118	
For the period July 1, 2028 to June 30, 2029 - \$1,134	Ŀ
For the period July 1, 2029 to June 30, 2030 - \$1,150)

with the maintenance of a security deposit in the sum of \$10,250 and the insurance shall be in the amount of Five Million Dollars

(\$5,000,000) per occurrence for bodily injury and property damage, One Million Dollars (\$1,000,000) for personal and advertising injury, Five Million Dollars (\$5,000,000) aggregate, and Two Million Dollars (\$2,000,000) products/completed operations.

#6 IN THE MATTER OF a proposed revocable consent authorizing Findlay Teller Housing Development Fund Corporation, to continue to maintain and use a bridge over and across Findlay Avenue, north of East 167th Street, in the Borough of the Bronx. The proposed revocable consent is for a term of ten years from July 1, 2020 to June 30, 2030 and provides among other terms and conditions for compensation payable to the City according to the following schedule: **R.P. # 948**

For the period July 1, 2020 to June 30, 2021 - \$1,106
For the period July 1, 2021 to June 30, 2022 - \$1,124
For the period July 1, 2022 to June 30, 2023 - \$1,142
For the period July 1, 2023 to June 30, 2024 - \$1,160
For the period July 1, 2024 to June 30, 2025 - \$1,178
For the period July 1, 2025 to June 30, 2026 - \$1,196
For the period July 1, 2026 to June 30, 2027 - \$1,214
For the period July 1, 2027 to June 30, 2028 - \$1,232
For the period July 1, 2028 to June 30, 2029 - \$1,250
For the period July 1, 2029 to June 30, 2030 - \$1,268

with the maintenance of a security deposit in the sum of \$11,000 and the insurance shall be in the amount of Five Million Dollars (\$5,000,000) per occurrence for bodily injury and property damage, One Million Dollars (\$1,000,000) for personal and advertising injury, Five Million Dollars (\$5,000,000) aggregate, and Two Million Dollars (\$2,000,000) products/completed operations.

#7 IN THE MATTER OF a proposed revocable consent authorizing Gerald Gehman, to continue to maintain and use a fenced-in area on the north sidewalk of East 93rd Street, west of Madison Avenue, in the Borough of Manhattan. The proposed revocable consent is for a term of ten years from July 1, 2020 to June 30, 2030 and provides among other terms and conditions for compensation payable to the City according to the following schedule: **R.P. # 1750**

For the period from July 1, 2020 to June 30, 2030 - \$25/annum

with the maintenance of a security deposit in the sum of \$3,000 and the insurance shall be in the amount of Two Million Dollars (\$2,000,000) per occurrence for bodily injury and property damage, One Million Dollars (\$1,000,000) for personal and advertising injury, Two Million Dollars (\$2,000,000) aggregate, and Two Million Dollars (\$2,000,000) products/completed operations.

#8 IN THE MATTER OF a proposed revocable consent authorizing 5 Harrison Associates, Ltd, to continue to maintain and use a vault under Staple Street, immediately south of Harrison Street, in the Borough of Manhattan. The proposed revocable consent is for a term of ten years from July 1, 2020 to June 30, 2030 and provides among other terms and conditions for compensation payable to the City according to the following schedule: **R.P. # 1757**

For the period July 1, 2020 to June 30, 2021 - \$8,196
For the period July 1, 2021 to June 30, 2022 - \$8,333
For the period July 1, 2022 to June 30, 2023 - \$8,470
For the period July 1, 2023 to June 30, 2024 - \$8,607
For the period July 1, 2024 to June 30, 2025 - \$8,744
For the period July 1, 2025 to June 30, 2026 - \$8,881
For the period July 1, 2026 to June 30, 2027 - \$9,018
For the period July 1, 2027 to June 30, 2028 - \$9,155
For the period July 1, 2028 to June 30, 2029 - \$9,292
For the period July 1, 2029 to June 30, 2030 - \$9,429

with the maintenance of a security deposit in the sum of \$9,500 and the insurance shall be in the amount of Two Million Dollars (\$2,000,000) per occurrence for bodily injury and property damage, One Million Dollars (\$1,000,000) for personal and advertising injury, Two Million Dollars (\$2,000,000) aggregate, and Two Million Dollars (\$2,000,000) products/completed operations.

#9 IN THE MATTER OF a proposed revocable consent authorizing 131 Perry Street Apartment Corp., to construct, maintain and use a ramp and steps on the north sidewalk of Perry Street, west of Greenwich Street, in the Borough of Manhattan. The proposed revocable consent is for a term of ten years from the Approval Date by the Mayor and provides among other terms and conditions for compensation payable to the City according to the following schedule: **R.P. # 2496**

From the Approval Date to June 30, 2031 - \$25/per annum

with the maintenance of a security deposit in the sum of \$10,000 and the insurance shall be in the amount of Two Million Dollars (\$2,000,000) per occurrence for bodily injury and property damage, One Million Dollars (\$1,000,000) for personal and advertising injury, Two Million Dollars (\$2,000,000) aggregate, and Two Million Dollars (\$2,000,000) products/completed operations.

#10 IN THE MATTER OF a proposed revocable consent authorizing 884 Westend LLC, to construct, maintain and use a ramp and steps on the east sidewalk of West End Avenue, north of West 103rd Street, in

F

the Borough of Manhattan. The proposed revocable consent is for a term of ten years from the Approval Date by the Mayor and provides among other terms and conditions for compensation payable to the City according to the following schedule: **R.P. # 2497**

From the Approval Date to June 30, 2031 - \$25/per annum

with the maintenance of a security deposit in the sum of \$10,000 and the insurance shall be in the amount of Two Million Dollars (\$2,000,000) per occurrence for bodily injury and property damage, One Million Dollars (\$1,000,000) for personal and advertising injury, Two Million Dollars (\$2,000,000) aggregate, and Two Million Dollars (\$2,000,000) products/completed operations.

#11 IN THE MATTER OF a proposed revocable consent authorizing Central Park Tower Condominium, to construct, maintain and use two snowmelt systems under the north sidewalk of West 57th Street and under the south sidewalk of West 58th Street, both between Broadway and 7th Avenue, in the Borough of Manhattan. The proposed revocable consent is for a term of ten years from the Approval Date by the Mayor and provides among other terms and conditions for compensation payable to the City according to the following schedule: **R.P. # 2490**

From the Approval Date to June 30, 2021 - \$5,982/per annum

For the period July 1, 2021 to June 30, 2022 - \$6,078	
For the period July 1, 2022 to June 30, 2023 - \$6,174	
For the period July 1, 2023 to June 30, 2024 - \$6,270	
For the period July 1, 2024 to June 30, 2025 - \$6,366	
For the period July 1, 2025 to June 30, 2026 - \$6,462	
For the period July 1, 2026 to June 30, 2027 - \$6,558	
For the period July 1, 2027 to June 30, 2028 - \$6,654	
For the period July 1, 2028 to June 30, 2029 - \$6,750	
For the period July 1, 2029 to June 30, 2030 - \$6,846	
For the period July 1, 2030 to June 30, 2031 - \$6,942	

with the maintenance of a security deposit in the sum of \$10,000 and the insurance shall be in the amount of Two Million Dollars (\$2,000,000) per occurrence for bodily injury and property damage, One Million Dollars (\$1,000,000) for personal and advertising injury, Two Million Dollars (\$2,000,000) aggregate, and Two Million Dollars (\$2,000,000) products/completed operations.

#12 IN THE MATTER OF a proposed revocable consent authorizing East 67th Acquisition LLC, to construct, maintain and use a stairs together with planters, a fenced-in area, together with steps, and a snowmelt system on and under the south sidewalk of East 67th Street, west of Madison Avenue, in the Borough of Manhattan. The proposed revocable consent is for a term of ten years from the Approval Date by the Mayor and provides among other terms and conditions for compensation payable to the City according to the following schedule: **R.P. # 2499**

From the Approval Date to June 30, 2030 - \$25/per annum

with the maintenance of a security deposit in the sum of \$5,000 and the insurance shall be in the amount of Two Million Dollars (\$2,000,000) per occurrence for bodily injury and property damage, One Million Dollars (\$1,000,000) for personal and advertising injury, Two Million Dollars (\$2,000,000) aggregate, and Two Million Dollars (\$2,000,000) products/completed operations.

#13 IN THE MATTER OF a proposed revocable consent authorizing New York Presbyterian Brooklyn Methodist, to construct, maintain and use a planted area on the west sidewalk of 8th Avenue, south of 5th Street, in the Borough of Brooklyn. The proposed revocable consent is for a term of ten years from the Approval Date by the Mayor and provides among other terms and conditions for compensation payable to the City according to the following schedule: **R.P. # 2499**

From the Approval Date to June 30, 2031 - \$969/per annum

with the maintenance of a security deposit in the sum of \$10,000 and the insurance shall be in the amount of Two Million Dollars (\$2,000,000) per occurrence for bodily injury and property damage, One Million Dollars (\$1,000,000) for personal and advertising injury, Two Million Dollars (\$2,000,000) aggregate, and Two Million Dollars (\$2,000,000) products/completed operations.

#14 IN THE MATTER OF a proposed revocable consent authorizing NOH Realty Corp., to construct, maintain and use a ramp and steps on the west sidewalk of Broadway, north of Spring Street, in the Borough of Manhattan. The proposed revocable consent is for a term of ten years from the Approval Date by the Mayor and provides among other terms and conditions for compensation payable to the City according to the following schedule: **R.P. # 2495**

From the Approval Date to June 30, 2031 - \$25/per annum

with the maintenance of a security deposit in the sum of \$10,000 and the insurance shall be in the amount of Two Million Dollars (\$2,000,000) per occurrence for bodily injury and property damage, One Million Dollars (\$1,000,000) for personal and advertising injury, Two Million Dollars (\$2,000,000) aggregate, and Two Million Dollars (\$2,000,000) products/completed operations.

#15 IN THE MATTER OF a proposed revocable consent authorizing Polhemus Residences Condominium, to construct, maintain and use a ramp and steps and 3 planters on the south sidewalk of Amity Street, west of Henry Street, in the Borough of Brooklyn. The proposed revocable consent is for a term of ten years from the Approval Date by the Mayor and provides among other terms and conditions for compensation payable to the City according to the following schedule: **R.P. # 2498**

From the Approval Date to June 30, 2031 - \$148/per annum

with the maintenance of a security deposit in the sum of \$8,000 and the insurance shall be in the amount of Two Million Dollars (\$2,000,000) per occurrence for bodily injury and property damage, One Million Dollars (\$1,000,000) for personal and advertising injury, Two Million Dollars (\$2,000,000) aggregate, and Two Million Dollars (\$2,000,000) products/completed operations.

#16 IN THE MATTER OF a proposed revocable consent authorizing Trustees of Columbia University in the City of New York, to construct, maintain and use a conduit under, along and across the south side of West 166th Street between St. Nicholas Avenue and Broadway; under, along and across the east sidewalk of Broadway between West 166th and West 165th Streets; and under along and across the north sidewalk of West 165th Street between Broadway and Fort Washington Avenue, all in the Borough of Manhattan. The proposed revocable consent is for a term of ten years from the Approval Date by the Mayor and provides among other terms and conditions for compensation payable to the City according to the following schedule: **R.P. # 2494**

From the Approval Date to June 30, 2021 - \$12,112/per annum
For the period July 1, 2021 to June 30, 2022 - \$12,307
For the period July 1, 2022 to June 30, 2023 - \$12,502
For the period July 1, 2023 to June 30, 2024 - \$12,697
For the period July 1, 2024 to June 30, 2025 - \$12,892
For the period July 1, 2025 to June 30, 2026 - \$13,087
For the period July 1, 2026 to June 30, 2027 - \$13,282
For the period July 1, 2027 to June 30, 2028 - \$13,477
For the period July 1, 2028 to June 30, 2029 - \$13,672
For the period July 1, 2029 to June 30, 2030 - \$13,867
For the period July 1, 2030 to June 30, 2031 - \$14,062

with the maintenance of a security deposit in the sum of \$20,000 and the insurance shall be in the amount of Two Million Dollars (\$2,000,000) per occurrence for bodily injury and property damage, One Million Dollars (\$1,000,000) for personal and advertising injury, Two Million Dollars (\$2,000,000) aggregate, and Two Million Dollars (\$2,000,000) products/completed operations.

#17 IN THE MATTER OF a proposed revocable consent authorizing Trustees of Columbia University in the City of New York, to construct, maintain and use a conduit under, along and across the north sidewalk of West 169th Street, east of Haven Avenue and under, along and across east side of Haven Avenue, between West 169th Street and West 171st Street, all in the Borough of Manhattan. The proposed revocable consent is for a term of ten years from the Approval Date by the Mayor and provides among other terms and conditions for compensation payable to the City according to the following schedule: **R.P. # 2493**

From the Approval Date to June 30, 2021 - \$11,508/per annum For the period July 1, 2021 to June 30, 2022 - \$11,694 For the period July 1, 2022 to June 30, 2023 - \$11,880 For the period July 1, 2023 to June 30, 2024 - \$12,066 For the period July 1, 2024 to June 30, 2025 - \$12,252 For the period July 1, 2025 to June 30, 2026 - \$12,438 For the period July 1, 2026 to June 30, 2027 - \$12,624 For the period July 1, 2027 to June 30, 2028 - \$12,810 For the period July 1, 2028 to June 30, 2029 - \$12,810 For the period July 1, 2028 to June 30, 2029 - \$12,996 For the period July 1, 2029 to June 30, 2030 - \$13,182 For the period July 1, 2030 to June 30, 2031 - \$13,368

with the maintenance of a security deposit in the sum of \$15,000 and the insurance shall be in the amount of Two Million Dollars (\$2,000,000) per occurrence for bodily injury and property damage, One Million Dollars (\$1,000,000) for personal and advertising injury, Two Million Dollars (\$2,000,000) aggregate, and Two Million Dollars (\$2,000,000) products/completed operations.

#18 IN THE MATTER OF a proposed revocable consent authorizing West 10th Townhouse LLC, to construct, maintain and use a snowmelt system on the north sidewalk of West 10th Street, between Avenue of the Americas and 5th Avenue, in the Borough of Manhattan. The proposed revocable consent is for a term of ten years from the Approval Date by the Mayor and provides among other terms and conditions for compensation payable to the City according to the following schedule: **R.P. # 2502**

From the Approval Date to June 30, 2031 - \$25/per annum

with the maintenance of a security deposit in the sum of \$8,500 and the insurance shall be in the amount of Two Million Dollars (\$2,000,000) per occurrence for bodily injury and property damage, One Million Dollars (\$1,000,000) for personal and advertising injury, Two

F

F

F

F

Million Dollars (\$2,000,000) aggregate, and Two Million Dollars (\$2,000,000) products/completed operations. • s10-30

PROPERTY DISPOSITION

CITYWIDE ADMINISTRATIVE SERVICES

SALE

The City of New York in partnership with PropertyRoom.com posts vehicle and heavy machinery auctions online every week at: https://www.propertyroom.com/s/nyc+fleet

All auctions are open to the public and registration is free.

Vehicles can be viewed in person at: Insurance Auto Auctions, North Yard 156 Peconic Avenue, Medford, NY 11763 Phone: (631) 294-2797

No previous arrangements or phone calls are needed to preview. Hours are Monday and Tuesday from 10:00 A.M. - 2:00 P.M. s4-f22

OFFICE OF CITYWIDE PROCUREMENT

SALE

The Department of Citywide Administrative Services, Office of Citywide Procurement is currently selling surplus assets on the Internet. Visit http://www.publicsurplus.com/sms/nycdcas.ny/browse/home

To begin bidding, simply click on 'Register' on the home page.

There are no fees to register. Offerings may include but are not limited to: office supplies/equipment, furniture, building supplies, machine tools, HVAC/plumbing/electrical equipment, lab equipment, marine equipment, and more.

Public access to computer workstations and assistance with placing bids is available at the following locations:

- DCAS Central Storehouse, 66-26 Metropolitan Avenue, Middle Village, NY 11379
- DCAS, Office of Citywide Procurement, 1 Centre Street, 18th Floor, New York, NY 10007

j2-d31

HOUSING PRESERVATION AND DEVELOPMENT

■ NOTICE

All Notices Regarding Housing Preservation and Development Dispositions of City-Owned Property appear in the Public Hearing Section.

j2-d31

POLICE

■ NOTICE

OWNERS ARE WANTED BY THE PROPERTY CLERK DIVISION OF THE NEW YORK CITY POLICE DEPARTMENT

The following list of properties is in the custody of the Property Clerk Division without claimants:

Motor vehicles, boats, bicycles, business machines, cameras, calculating machines, electrical and optical property, furniture, furs, handbags, hardware, jewelry, photographic equipment, radios, robes, sound systems, surgical and musical instruments, tools, wearing apparel, communications equipment, computers, and other miscellaneous articles

Items are recovered, lost, abandoned property obtained from prisoners, emotionally disturbed, intoxicated and deceased persons; and property obtained from persons incapable of caring for themselves.

INQUIRIES

Inquiries relating to such property should be made in the Borough concerned, at the following office of the Property Clerk.

- FOR MOTOR VEHICLES (All Boroughs): Springfield Gardens Auto Pound, 174-20 North Boundary Road, Queens, NY 11430, (718) 553-9555
 - Erie Basin Auto Pound, 700 Columbia Street, Brooklyn, NY 11231, (718) 246-2030

FOR ALL OTHER PROPERTY

- Manhattan 1 Police Plaza, New York, NY 10038, (646) 610-5906
- Brooklyn 84th Precinct, 301 Gold Street, Brooklyn, NY 11201, (718) 875-6675
- Bronx Property Clerk 215 East 161 Street, Bronx, NY 10451, (718) 590-2806
- Queens Property Clerk 47-07 Pearson Place, Long Island City, NY 11101, (718) 433-2678
- Staten Island Property Clerk 1 Edgewater Plaza, Staten Island, NY 10301, (718) 876-8484

j2-d31

PROCUREMENT

"Compote	To	11/1 20 22	Mono	Contracts!
Compete	10	VV LIL	MOLE	Contracts:

Thanks to a new City initiative - "Compete To Win" - the NYC Department of Small Business Services offers a new set of FREE services to help create more opportunities for minority and Women-Owned Businesses to compete, connect and grow their business with the City. With NYC Construction Loan, Technical Assistance, NYC Construction Mentorship, Bond Readiness, and NYC Teaming services, the City will be able to help even more small businesses than before.

• Win More Contracts, at nyc.gov/competetowin

"The City of New York is committed to achieving excellence in the design and construction of its capital program, and building on the tradition of innovation in architecture and engineering that has contributed to the City's prestige as a global destination. The contracting opportunities for construction/construction services and construction-related services that appear in the individual agency listings below reflect that commitment to excellence.³

HHS ACCELERATOR

To respond to human services Requests for Proposals (RFPs), in accordance with Section 3-16 of the Procurement Policy Board Rules of the City of New York ("PPB Rules"), vendors must first complete and submit an electronic prequalification application using the City's Health and Human Services (HHS) Accelerator System. The HHS Accelerator System is a web-based system maintained by the City of New York for use by its human services Agencies to manage procurement. The process removes redundancy by capturing information about boards, filings, policies, and general service experience centrally. As a result, specific proposals for funding are more focused on program design, scope, and budget.

Important information about the new method

- Prequalification applications are required every three years.
- Documents related to annual corporate filings must be • submitted on an annual basis to remain eligible to compete.
- Prequalification applications will be reviewed to validate compliance with corporate filings, organizational capacity, and relevant service experience.
- Approved organizations will be eligible to compete and would submit electronic proposals through the system.

The Client and Community Service Catalog, which lists all Prequalification service categories and the NYC Procurement Roadmap, which lists all RFPs to be managed by HHS Accelerator may be viewed, at http://www.nyc.gov/html/hhsaccelerator/html/

roadmap/roadmap.shtml. All current and prospective vendors should frequently review information listed on roadmap to take full advantage of upcoming opportunities for funding.

Participating NYC Agencies

HHS Accelerator, led by the Office of the Mayor, is governed by an Executive Steering Committee of Agency Heads who represent the following NYC Agencies:

Administration for Children's Services (ACS) Department for the Aging (DFTA) Department of Consumer Affairs (DCA) Department of Corrections (DOC) Department of Health and Mental Hygiene (DOHMH) Department of Homeless Services (DHS) Department of Probation (DOP) Department of Small Business Services (SBS) Department of Youth and Community Development (DYCD) Housing and Preservation Department (HPD) Human Resources Administration (HRA) Office of the Criminal Justice Coordinator (CJC)

To sign up for training on the new system, and for additional information about HHS Accelerator, including background materials, user guides and video tutorials, please visit www.nyc.gov/hhsaccelerator

CITY UNIVERSITY

BOROUGH OF MANHATTAN COMMUNITY COLLEGE

SOLICITATION

Construction / Construction Services

ESCALATOR HANDRAIL UPGRADE - LED UV-C HANDRAIL MODULES. - Sole Source - Available only from a single source -PIN#BMCC216602 - Due 9-21-20 at 3:00 P.M.

The Borough of Manhattan Community College ("BMCC"), intends to enter into a Sole Source negotiation with Schindler Elevator Corporation for escalator handrail upgrades. Contractor will furnish and install new escalator LED UV-C handrail modules. Contractor will provide all labor, materials, supplies, tools and equipment needed to provide upgrade for the escalators, located at 245 Greenwich Street, New York, NY 10007. The handrail replacement is a form of service that will provide UV cleaning and disinfecting necessary to help combat and control the spread of COVID-19 virus. Any interested contractor which believes it can also provide the required materials and service are invited to do so indicate by mail or email. Your correspondence must be received by 3:00 P.M., on September 21, 2020. Please address your correspondence to the attention of Melanie Green, Finance Purchasing Agent.

Any questions or comments regarding this notice of sole-source, single-source, should be directed to the contact person listed for the contracting agency or public authority.

Use the following address unless otherwise specified in notice, to secure, examine or submit bid/proposal documents, vendor prequalification and other forms; specifications/blueprints; other information; and for opening and reading of bids, at date and time specified above.

Ĉity University, 199 Chambers Street, New York, NY 10007. Melanie Green, (212) 220-8043, megreen@bmcc.cuny.edu

s8-14

CITYWIDE ADMINISTRATIVE SERVICES

ADMINISTRATION

■ INTENT TO AWARD

Services (other than human services)

12-MONTH NAE FOR CITYWIDE EQUIPMENT MAINTENANCE PROGRAM - Negotiated Acquisition - Other - PIN# 85716O0003001N002 - Due 9-23-20 at 10:30 A.M.

In accordance with Section 3-04(b)(2)(D) of the Procurement Policy Board Rules, the Department of Citywide Administrative Services (DCAS), is seeking to use the Negotiated Acquisition method to extend its current contract with The REMI Group LLC, whose primary office is located at, 6325 Ardrey Kell Road, Suite 200, Charlotte, NC 28277, to maintain uninterrupted Citywide equipment maintenance services for a period of one year. The contract term shall be from January 24, 2021 to January 23, 2022. Contract Amount: \$1,725,000.00. This advertisement is for informational purposes only.

There is a compelling need for services that cannot be timely met via competitive sealed bidding. The proposed term of the extension, is the

minimum time necessary to meet the need, until a new contract is available via the NYS Office of General Services.

Use the following address unless otherwise specified in notice, to secure, examine or submit bid/proposal documents, vendor prequalification and other forms; specifications/blueprints; other information; and for opening and reading of bids at date and time specified above.

Citywide Administrative Services, 1 Centre Street, 18th Floor, New York, NY 10007. Nazmije Toci (212) 386-0442; ntoci@dcas.nyc.gov; ezelenak@dcas.nyc.gov

• s10-16

CORRECTION

CENTRAL OFFICE OF PROCUREMENT

SOLICITATION

Construction / Construction Services

NORTH INFIRMARY COMMAND (NIC) STATE OF GOOD REPAIR - Competitive Sealed Bids - PIN# 072202010CPD -D = 10 10 20 4 11 00 A M

Due 10-13-20 at 11:00 A.M.

Contractors may download the Invitation for Bid (IFB) at no cost from the Department's website, at the following link: http://www1.nyc.gov/ site/doc/contracts/contracts.page. Please note that drawings are not available for download and must be obtained from the Department of Correction Headquarters "Bulova Corporate Center", 75-20 Astoria Boulevard, Suite 160. A hard copy of the (IFB) and or a set of drawings can also be obtained from Headquarters by "Appointment Only", and will be available Monday through Friday, from 9:00 A.M. - 12:00 P.M., at a cost of \$25.00 (Twenty-Five and 00/100 Dollars). The fee must be paid via check or money order; payable to the Commissioner of the Department of Finance. Cash will not be accepted. Pre-Bid Conference: Date-Time (Optional but highly recommended), Wednesday, September 23, 2020, at 10:00 A.M. - Conference Line will be available upon registration (Send an email to register) Site Visit: Date-Time-Location (Optional but highly recommended) Thursday, September 24, 2020, at 10:00 A.M. Contractors must meet at NIC. (All vendors who will be attending the Pre-Bid/site visit must submit a Security Clearance authorization form on or before Monday, September 21, 2020, NO LATER THAN 3:00 P.M., via email to "Shaena.Wilson@doc.nyc.gov") *The security clearance authorization form is provided with the Invitation for Bid (IFB) Bid Due Date/Time: (Bid Openings will be conducted virtually; access will be granted upon registration) Tuesday, October 13, 2020, NO LATER THAN 11:00 A.M. Should you have any questions regarding this solicitation, contact: "Shaena Wilson, Contract Manager, at (718) 546-0687, or via email Shaena.Wilson@doc.nyc.gov. In Ms. Wilson's absence, please contact Deputy Agency Chief Contracting Officer, Mr. Kareem Alibocas, at (718) 546-0689, or via email Kareem.Alibocas@doc.nyc.gov. NOTE: All Questions or request for clarifications must be submitted in writing by Friday, October 2, 2020, NO LATER THAN 3:00 P.M.

Use the following address unless otherwise specified in notice, to secure, examine or submit bid/proposal documents, vendor prequalification and other forms; specifications/blueprints; other information; and for opening and reading of bids at date and time specified above.

Correction, 75-20 Astoria Boulevard, Suite 160, East Elmhurst, NY 11370. Shaena Wilson (718) 546-0687; shaena.wilson@doc.nyc.gov

• s10

DESIGN AND CONSTRUCTION

AWARD

Construction / Construction Services

PV274CHLL-CHILLER REPLACEMENT AND BMS UPGRADE-BOROUGH OF QUEENS - Competitive Sealed Bids -PIN# 85020B0036 - AMT: \$2,608,754.00 - TO: CDE Air Conditioning Co., 321 39th Street, Brooklyn, NY 12232.

• s10

ENVIRONMENTAL PROTECTION

■ SOLICITATION

Construction Related Services

CSO-NC-4 CM: CONSTRUCTION MANAGEMENT SERVICES FOR BORDEN AVENUE PUMP STATION UPGRADE - Request for Proposals - PIN# 82621WP01550 - Due 10-13-20 at 4:00 P.M.

Minimum Qualification Requirements: 1) Proposers must be authorized to practice engineering in the State of New York. 2) Proposers must also submit proof of licensure to practicing engineering in the State of New York for key personnel. Pre-Proposal Conference: September 17, 2020, 12:00 P.M., Via conference call: 1-347-921-5612, Access ID: 875 421 432# Attendance at the Pre-Proposal Conference is not mandatory, but recommended.

Use the following address unless otherwise specified in notice, to secure, examine or submit bid/proposal documents, vendor prequalification and other forms; specifications/blueprints; other information; and for opening and reading of bids at date and time specified above.

Environmental Protection, Jeanne Schreiber (718) 595-3456; rfp@dep.nyc.gov

• s10

WATER SUPPLYSOLICITATION

Services (other than human services)

TOPOGRAPHICAL AND TREE SURVEY FOR GREEN INFRASTRUCTURE, CITYWIDE - Competitive Sealed Bids -PIN# 82620B0052 - Due 10-15-20 at 3:00 P.M.

Project Number: GI-STR-TOPO, Document Fee: \$80.00, Project Manager: Thewodros Geberemariam, Engineers Estimate: \$1,275,000.00 - \$1,725,000.00.

There will be a Pre-Bid on 9/25/2020, at 2:00 P.M., located at Microsoft Teams 1-347-921-5612, Conference ID: 107 806 772#. Last day for questions 10/2/2020, please email agency contact, Fheras@dep.nyc.gov, all questions. The procurement is subject to participation goals for MBEs and/or WBEs, as required by Local Law 1.

30% M/WBE Subcontracting goals.

Use the following address unless otherwise specified in notice, to secure, examine or submit bid/proposal documents, vendor prequalification and other forms; specifications/blueprints; other information; and for opening and reading of bids at date and time specified above.

Énvironmental Protection, 59-17 Junction Boulevard, 17th Floor Bid Room, Flushing, NY 11373. Fabian Heras (718) 595-3265; fheras@dep.nyc.gov

ð

• s10

FIELD GEOTECHNICAL SOIL TESTING AND LABORATORY ANALYSIS WORK, CITYWIDE - Competitive Sealed Bids -PIN# 82620B0062 - Due 10-15-20 at 3:00 P.M.

Project Number: GI-STR-GEOTECH, Document Fee: \$100.00, Project Manager: Thewodros K. Geberemaria, Engineers Estimate: \$3,213,000.00 - \$4,347,000.00.

There will be a Pre-Bid on 9/24/2020, at 2:00 P.M., located at Microsoft Teams 1-346-921-5612, Conference ID: 377 523 91#. Last day for questions 10/2/2020, please email agency contact, Fheras@dep.nyc.gov, all questions. The procurement is subject to participation goals for MBEs and/or WBEs, as required by Local Law 1.

20% M/WBE Subcontracting goals.

Use the following address unless otherwise specified in notice, to secure, examine or submit bid/proposal documents, vendor prequalification and other forms; specifications/blueprints; other information; and for opening and reading of bids at date and time specified above.

Énvironmental Protection, 59-17 Junction Boulevard, 17th Floor Bid Room, Flushing, NY 11373. Fabian Heras (718) 595-3265; fheras@dep.nyc.gov

ð

• s10

OIL SPILL RESPONSE OPERATION AND FLOATABLE PROGRAM SUPPORT AT THE VARIOUS LOCATIONS THROUGHOUT NEW YORK CITY HARBORS. - Competitive Sealed Bids - PIN# 82619B0085 - Due 10-1-20 at 3:00 P.M.

Project Number: 1488-MV(R), Document Fee: \$80.00, Project Manager:

Philippe Vielot, Engineers Estimate: \$1,560,681.60 - \$2,111,510.40.

There will be a Pre-Bid on 9/17/2020, at 10:00 A.M., located at Microsoft Teams 1-347-921-5612, Conference ID: 264 817 19#. Last day for questions 9/23/2020, please email agency contact, Fheras@dep.nyc. gov. The procurement is subject to participation goals for MBEs and/or WBEs, as required by Local Law 1.

1% M/WBE Subcontracting goals.

Use the following address unless otherwise specified in notice, to secure, examine or submit bid/proposal documents, vendor prequalification and other forms; specifications/blueprints; other information; and for opening and reading of bids at date and time specified above.

Environmental Protection, 59-17 Junction Boulevard, 17th Floor Bidroom, Flushing, NY 11373. Fabian Heras (718) 595-3265; fheras@dep.nyc.gov

ð

HUMAN RESOURCES ADMINISTRATION

■ INTENT TO AWARD

Services (other than human services)

IDEMIA IDENTITY AND SECURITY USA LLC SOLE SOURCE CONTRACT - Sole Source - Available only from a single source -PIN# 096 21 S0004 - Due 9-17-20 at 2:00 P.M.

IDEMIA Identity and Security provides Automated Biometric Identification System (ABIS) migration in the form of production and staging for IDNYC 2008 servers to 2016 servers.

EPIN# 096 21 S0004 Contract Term: 7/1/20 - 12/31/20 Contract Amount: \$99,500.00.

Use the following address unless otherwise specified in notice, to secure, examine or submit bid/proposal documents, vendor prequalification and other forms; specifications/blueprints; other information; and for opening and reading of bids at date and time specified above.

Human Resources Administration, 150 Greenwich Street, New York, NY 10007. Jacques Frazier frazierjac@dss.nyc.gov

• s10-16

CONTRACTS

■ INTENT TO AWARD

Human Services / Client Services

NON-EMERGENCY SCATTER SITE HOUSING AND SUPPORTIVE SERVICES FOR PLWAS - Negotiated Acquisition - Other - PIN# 09614X0056CNVN003 - Due 9-11-20 at 2:00 P.M.

HRA, intends to use NAE process, to extend the contracts of the eight (8) NNYYIII Scatter Site housing providers below for the period January 1, 2021 through June 30, 2021, until a RFP is released in November 2020. The proposed NAE will allow these contractors to continue to provide non-emergency housing and supportive services to People Living with HIV/AIDS (PLWHA) and their families. These contractors are: AIDS Center of Queens County, Inc. (ACQC), Bridging Access to Care, Inc. (BAC), Camba, Inc., Comunilife Inc., Harlem United Community AIDS Center Inc., Institute for Community Living, Inc. (ICL) (2), and University Consultation and Treatment Center for Mental Hygiene, Inc. (UCC).

EPIN: 09614X0056CNVN003 Contract Term: 1/1/2021 - 6/30/2021 Contract Amount: \$4,927,573.00

Use the following address unless otherwise specified in notice, to secure, examine or submit bid/proposal documents, vendor prequalification and other forms; specifications/blueprints; other information; and for opening and reading of bids at date and time specified above.

Human Resources Administration, 150 Greenwich Street, 37th Floor, New York, NY 10007. Jacques Frazier (929) 221-5554; frazierjac@dss.nyc.gov

MAYOR'S OFFICE OF CRIMINAL JUSTICE

CONTRACTS

SOLICITATION

Human Services / Client Services

CRIMINAL COURT ABUSIVE PARTNER INTERVENTION PROGRAM - STATEN ISLAND/RICHMOND COUNTY SERVICES - Demonstration Project - Other - PIN# 00220D0002 - Due 9-17-20 at 5:00 PM.

MOCJ is seeking vendors to provide services only in Staten Island/ Richmond County, for the Criminal Court Abusive Partner Intervention Program ("APIP"). Demonstration Project EPIN: 00220D0002. The following budget is for services only in Staten Island/Richmond County -\$163,850 for Fiscal Year 2021, Fiscal Year 2022 and \$95,850 for Fiscal Year 2023. Applicants are required to participate in APIP curricula trainings as directed by MOCJ, both during and after the solicitation process. Applicants must submit a signed Non-Disclosure Agreement (Attachment E), which can be found here prior to participation in trainings. Applications must be only for services in Staten Island/ Richmond County. The solicitation for the Demonstration Project is available here. Appendices 8-11 of the Solicitation, vendors are required to submit a Non-Disclosure Agreement (Attachment E), which can be found here. Please email the NDA, to MOCJProcurements@ cityhall.nyc.gov. Proposals are due September 17, 2020, to MOCJProcurements@cityhall.nyc.gov. For more information, please visit criminaljustice.cityofnewyork.us.

Use the following address unless otherwise specified in notice, to secure, examine or submit bid/proposal documents, vendor prequalification and other forms; specifications/blueprints; other information; and for opening and reading of bids at date and time specified above.

Mayor's office of Criminal Justice, 1 Centre Street, 10th Floor, Room 1012, New York, NY 10007. Alison MacLeod (212) 416-5252; amacleod@cityhall.nyc.gov

• s10-16

PARKS AND RECREATION

VENDOR LIST

Construction Related Services

PREQUALIFIED VENDOR LIST: GENERAL CONSTRUCTION, NON-COMPLEX GENERAL CONSTRUCTION SITE WORK ASSOCIATED WITH NEW YORK CITY DEPARTMENT OF PARKS AND RECREATION ("DPR" AND/OR "PARKS") PARKS AND PLAYGROUNDS CONSTRUCTION AND RECONSTRUCTION PROJECTS.

NYC DPR is seeking to evaluate and pre-qualify a list of general contractors (a "PQL") exclusively to conduct non-complex general construction site work involving the construction and reconstruction of NYC DPR parks and playgrounds projects not exceeding \$3 million per contract ("General Construction").

By establishing contractor's qualification and experience in advance, NYC DPR will have a pool of competent contractors from which it can draw to promptly and effectively reconstruct and construct its parks, playgrounds, beaches, gardens and green-streets. NYC DPR will select contractors from the General Construction PQL for non-complex general construction site work of up to \$3,000,000.00 per contract, through the use of a Competitive Sealed Bid solicited from the PQL generated from this RFQ.

The vendors selected for inclusion in the General Construction PQL, will be invited to participate in the NYC Construction Mentorship. NYC Construction Mentorship focuses on increasing the use of small NYC contracts, and winning larger contracts with larger values. Firms participating in NYC Construction Mentorship will have the opportunity to take management classes and receive on-the-job training provided by a construction management firm.

NYC DPR will only consider applications for this General Construction PQL from contractors who meet any one of the following criteria:

- 1) The submitting entity must be a Certified Minority/Woman Business enterprise (M/WBE)*;
- 2) The submitting entity must be a registered joint venture or have a valid legal agreement as a joint venture, with at least one of the entities in the joint venture being a certified M/WBE*;

3) The submitting entity must indicate a commitment to sub-contract no less than 50 percent of any awarded job to a certified M/WBE for every work order awarded.

* Firms that are in the process of becoming a New York City-Certified M/WBE, may submit a PQL application and submit a M/WBE Acknowledgement Letter, which states the Department of Small Business Services has begun the Certification process.

Application documents may also be obtained online at: http://a856-internet.nyc.gov/nycvendoronline/home.asap.; or http:www.nycgovparks.org/opportunities/business.

Use the following address unless otherwise specified in notice, to secure, examine or submit bid/proposal documents, vendor pre-qualification and other forms; specifications/blueprints; other information; and for opening and reading of bids at date and time specified above. Parks and Recreation, Olmsted Center Annex, Flushing Meadows – Corona Park, Flushing, NY 11368. Alicia H. Williams (718) 760-6925; Fax: (718) 760-6885; dmwbe.capital@parks.nyc.gov

j2-d31

POLICE DEPARTMENT

CONTRACT ADMINISTRATION

■ SOLICITATION

Goods

BELT KEEPERS - Competitive Sealed Bids - PIN# 05619ES000011 - Due 9-24-20 at 2:00 P.M.

The New York City Police Department Equipment Section, is seeking bids from manufacturers for NYPD Belt Keepers, four (4) per set, which all conform to NYPD Specifications. Bid opening will take place at the NYPD Contract Administration Procurement Division, 90 Church Street, Room 1206, 12th Floor, New York, NY 10007, on Thursday, September 24, 2020, at 2:00 P.M. All potential bidders who may wish to make a bid must include one (1) finished sample of the belt keeper, according to NYPD Specifications. Failure to submit sample will result in disqualification from the bidding process.

In light of current circumstances, NYPD will conduct a virtual public bid opening on Thursday, September 24, 2020, at 2:00 P.M. For vendors who would like to virtually attend the bid open RSVP with your company's name, participant(s) name and email address, no later than Tuesday, September 22, 2020, at 5:00 P.M., via contracts@nypd.org. A link to the virtual bid opening will be sent to the emails addresses. It is strongly encouraged that all vendors submit their bids electronically via contracts@nypd.org. The subject line must include the PIN and Description of the submission. For those vendors that are unable to submit their Bids electronically, there is a bid submission window, [Tuesday, September 22, 2020, from 9:00 A.M. to 5:00 P.M.] and [Thursday, September 24, 2020 from 9:00 A.M. to 2:00 P.M.] at 90 Church Street, Suite 1206, 12th Floor, New York, NY 10007. For vendors who are going to deliver their Bids in person, please first call Stephanie Gallop, at (646) 610-5225, in order to arrange a specific date/ time (within the date(s)/time(s) set forth) for the delivery of your Bid.

Use the following address unless otherwise specified in notice, to secure, examine or submit bid/proposal documents, vendor prequalification and other forms; specifications/blueprints; other information; and for opening and reading of bids at date and time specified above.

Police Department, 90 Church Street, Room 1206, 12th Floor, New York, NY 10007. Stephanie Gallop (646) 610-5225; stephanie.gallop@nypd.org

Accessibility questions: Stephanie Gallop (646) 610-5225, stephanie. gallop@nypd.org, by: Tuesday, September 22, 2020, 2:00 P.M.

ð

• s10

CONTRACT AWARD HEARINGS

NOTE: LOCATION(S) ARE ACCESSIBLE TO INDIVIDUALS USING WHEELCHAIRS OR OTHER MOBILITY DEVICES. FOR FURTHER INFORMATION ON ACCESSIBILITY OR TO MAKE A REQUEST FOR ACCOMMODATIONS, SUCH AS SIGN LANGUAGE INTERPRETATION SERVICES, PLEASE CONTACT THE MAYOR'S OFFICE OF CONTRACT SERVICES (MOCS) VIA E-MAIL AT DISABILITYAFFAIRS@MOCS.NYC.GOV OR VIA PHONE AT (212) 788-0010. ANY PERSON REQUIRING REASONABLE ACCOMMODATION FOR THE PUBLIC HEARING SHOULD CONTACT MOCS AT LEAST THREE (3) BUSINESS DAYS IN ADVANCE OF THE HEARING TO ENSURE AVAILABILITY.

ð

COMPTROLLER

PUBLIC HEARINGS

NOTICE IS HEREBY GIVEN that a Contract Public Hearing will be held on September 24, 2020 at 10:00 AM. The Public Hearing will be held via Conference Call. Call-in #: 1-646-876-9923, Meeting ID: 988 2463 3831, Access ID: 851401

IN THE MATTER OF a proposed contract between the New York City Office of the Comptroller and Dimensional Fund Advisors LP, located at 6300 Bee Cave Road, Building One Austin, TX 78746 for "Emerging Markets Equity Active Investment Management Services" The value of the contract shall be \$32,151,000.00. The term of the contract will commence on October 1, 2020 and will end on March 31, 2023 with the options to renew for up to an aggregate of six additional years. PIN: 015-188-217-10 IE.

The proposed contractor was selected pursuant to the Investment Managers Search Method in accordance with Section 3-15 of the Procurement Policy Board (PPB) Rules.

In order to access the Public Hearing and testify, please call **1**- 646 876 9923, **Meeting ID**: 988 2463 3831, **Access ID**: 851401 no later than 9:55 AM. If you need further accommodations, please let us know at least five business days in advance of the Public Hearing via e-mail to Gilbert Turenne at gturenn@comptroller.nyc.gov.

• s10



EMPIRE STATE DEVELOPMENT CORPORATION

■ NOTICE

NOTICE OF APPLICATION TO CONDEMN PURSUANT TO SECTION 402(B)(2) OF THE EMINENT DOMAIN PROCEDURE LAW

PLEASE TAKE NOTICE that an application will be made by the NEW YORK STATE URBAN DEVELOPMENT CORPORATION d/b/a EMPIRE STATE DEVELOPMENT ("ESD"), to the Supreme Court of the State of New York, County of New York, Room 130, 60 Centre Street, New York, New York, on September 29, 2020, at 9:30 A.M., for an order pursuant to Section 402(B)(2) of the Eminent Domain Procedure Law: (a) authorizing ESD to file an acquisition map in the Office of the Clerk of the County of New York or the Office of the City Register, Borough of Manhattan, in connection with Phase 1, Stage 2 of the Columbia University Educational Mixed-Use Development Land Use Improvement and Civic Project; (b) directing that, upon the filing of the order and of such map, the acquisition of the properties, property interests and subsurface easements sought to be acquired shall be complete and shall vest in ESD; (c) providing that the compensation which should justly be made be ascertained and determined by the aforesaid Supreme Court, without a jury and without referral to a referee or commissioner; and (d) granting ESD such other and further relief as the Court may deem just and proper.

PLEASE TAKE FURTHER NOTICE that the real property interests sought to be acquired by ESD are: (a) fee on condition interest, subject to a right of reacquisition by the City of New York, in volumes of space beneath the surface of the western portion of 131^{st} Street, between Broadway and Twelfth Avenue ("Damage Parcel 14"); (b) fee on condition interests, subject to a right of reacquisition by the City of New York, in a volume of space beneath the surface of the entire portion of West 132^{nd} Street, between Broadway and Twelfth Avenue, along with a permanent easement in a volume of space beneath the foregoing street volume ("Damage Parcel 15"); and (c) permanent easements in volumes of space beneath the surfaces of 12th Avenue ("Damage Parcel PE 22"), West 133rd Street ("Damage Parcel PE 23"), and Broadway ("Damage Parcel PE 24" and, together with Damage Parcel PE 22 and Damage Parcel PE 23, the "Subsurface Street Easements"), all of the foregoing to be acquired as part of the Columbia University Educational Mixed-Use Development Land Use Improvement and Civic Project.

PLEASE TAKE FURTHER NOTICE that the metes and bounds descriptions for Damage Parcel 14 is as follows:

PORTION OF WEST 131ST STREET

(Damage Parcel 14)

All that certain plot, piece or parcel of land, situate, lying and being in the bed of West 131st Street, as laid out on the Borough President of Manhattan Final Sectional Map No. 112 and No. 113, in the Borough of Manhattan, City, County, and State of New York and that portion of West 131st Street as shown on the tax map of the City of New York, Borough of Manhattan, as said tax map existed on December 9, 2019, being more particularly bounded and described as follows:

HORIZONTAL LIMITS

BEGINNING at the corner formed by the intersection of the northerly line of West 131st Street (60 feet wide) and the easterly line of 12th Avenue (100 feet wide);

1. Running thence easterly along the northerly line of West 131st Street, a distance of 375 feet and 0 inches (375.00 feet) to a point, said line forming an interior angle of 90 degrees 00 minutes 00 seconds with the easterly line of 12th Avenue;

2. Running thence southerly through the bed of West 131st Street, a distance of 60 feet and 0 inches (60.00 feet) to a point on the southerly line of West 131st Street, said line forming an interior angle of 90 degrees 00 minutes 00 seconds with the northerly line of West 131st Street;

3. Running thence westerly along the southerly line of West 131st Street, a distance of 375 feet and 0 inches (375.00 feet) to the corner formed by the intersection of the southerly line of West 131st Street and the easterly line of 12th Avenue, said line forming an interior angle of 90 degrees 00 minutes 00 seconds with the last mentioned course;

4. Running thence northerly along the easterly line of 12th Avenue, a distance of 60 feet and 0 inches (60.00 feet) to the place and point of Beginning, said easterly line of 12th Avenue forming an interior angle of 90 degrees 00 minutes 00 seconds with the southerly line of West 131st Street.

Containing 22,500 Square Feet or 0.517 Acres

VERTICAL LIMITS

UPPER LIMITS

The upper vertical limits of the parcel within the horizontal limits described above consist of two sloping and abutting planes, the westerly plane and the easterly plane, with the westerly plane having a westerly side being a horizontal line at elevation 2.30, parallel to, and along the easterly line of 12th Avenue, and the easterly side of the plane being a horizontal line at elevation 4.36, parallel to, and located a horizontal distance of 179.00 feet easterly of the easterly line of 12th Avenue; with the easterly plane having a westerly side being a horizontal line at elevation 4.36, parallel to, and located a horizontal line at elevation 4.36, parallel to, and located a horizontal distance of 179.00 feet easterly of the easterly line of 12th Avenue, and the easterly side of the plane being a horizontal line at elevation 10.20, parallel to, and located a horizontal distance of 375.00 feet easterly of, the easterly line of 12th Avenue.

LOWER LIMIT

The lower vertical limit of the parcel within the horizontal limits described above consists of one horizontal plane, having a westerly side being located along the easterly line of 12th Avenue, and the easterly side of the plane being a horizontal line parallel to, and located a horizontal distance of 375.00 feet easterly of the easterly line of 12th Avenue, being at elevation -78.35 (NAVD 88) and / or -80.00 (Manhattan Borough Datum).

Containing 69,787 Cubic Yards

Note: Elevations are referenced to the North American Vertical Datum of 1988 (NAVD88). The above descriptions are graphically shown on a drawing entitled "Damage and Acquisition Map, Damage Parcel 14, West 131st Street, Borough of Manhattan, City, County & State of New York", Sheet 2 of 6, dated December 20, 2019, last revised on June 26, 2020, prepared by Control Point Associates, Inc.

PLEASE TAKE FURTHER NOTICE that the metes and bounds descriptions for Damage Parcel 15 is as follows:

WEST 132ND STREET

(Damage Parcel 15)

All that certain plot, piece or parcel of land, situate, lying and being in the bed of West 132nd Street, as laid out on the Borough President of Manhattan Final Sectional Map No. 113, in the Borough of Manhattan, City, County, and State of New York and that portion of West 132nd Street as shown on the tax map of the City of New York, Borough of Manhattan, as said tax map existed on December 9, 2019, being more particularly bounded and described as follows:

HORIZONTAL LIMITS

BEGINNING at the corner formed by the intersection of the northerly line of West 132nd Street (60 feet wide) and the westerly line of Broadway (150 feet wide);

- 1. Running thence southerly along the westerly line of Broadway, a distance of 60 feet and 0 inches (60.00 feet) to the corner formed by the intersection of the southerly line of West 132nd Street and the westerly line of Broadway, said line forming an interior angle of 90 degrees 00 minutes 00 seconds with the northerly line of West 132nd Street;
- 2. Running thence westerly along the southerly line of West 132nd Street, a distance of 775 feet and 0 inches (775.00 feet) to the corner formed by the intersection of the easterly side of 12th Avenue (100 feet wide) and the southerly line of West 132nd Street, said line forming an interior angle of 90 degrees 00 minutes 00 seconds with the westerly line of Broadway;
- 3. Running thence northerly along the easterly line of 12th Avenue, a distance of 60 feet and 0 inches (60.00 feet) to the corner formed by the intersection of the northerly line of West 132nd Street and the easterly line of 12th Avenue, said line forming an interior angle of 90 degrees 00 minutes 00 seconds with the southerly line of West 132nd Street;
- 4. Running thence easterly along the northerly line of West 132nd Street, a distance of 775 feet and 0 inches (775.00 feet) to the place and point of Beginning, said northerly line of West 132nd Street forming an interior angle of 90 degrees 00 minutes 00 seconds with the last-mentioned course.

Containing 46,500 Square Feet or 1.067 Acres

VERTICAL LIMITS

UPPER LIMITS OF FEE PORTION OF DAMAGE PARCEL 15 The upper vertical limits of the fee portion of the damage parcel within the horizontal limits described above consist of three sloping and abutting planes, the westerly plane, the central plane and the easterly plane, with the westerly plane having a westerly side being a horizontal line at elevation 3.44, parallel to, and along the easterly line of 12th Avenue, and the easterly side of the plane being a horizontal line at elevation 16.46, parallel to, and located a horizontal distance of 262.00 feet easterly of, the easterly line of 12th Avenue; with the central plane having a westerly side being a horizontal line at elevation 16.46, parallel to, and located a horizontal distance of 262.00 feet easterly of, the easterly line of 12th Avenue, and the easterly side of the plane being a horizontal line at elevation 30.65, parallel to, and located a horizontal distance of 254.00 feet westerly of, the westerly line of Broadway; and with the easterly plane having a westerly side being a horizontal line at elevation 30.65, parallel to, and located 254.00 feet westerly of, the westerly line of Broadway, and the easterly side of the plane being a horizontal line at elevation 45.33, said easterly side being located along the westerly line of Broadway.

LOWER LIMIT OF FEE PORTION OF DAMAGE PARCEL 15 The lower vertical limit of the fee portion of the damage parcel within the horizontal limits described above consists of one horizontal plane, having a westerly side being located along the easterly line of 12th Avenue, and the easterly side of the plane being located along the westerly line of Broadway, being at elevation -68.35 (NAVD 88) and / or -70.00 (Manhattan Borough Datum).

Containing 158,508 Cubic Yards

UPPER LIMITS OF SUBSURFACE EASEMENT PORTION OF DAMAGE PARCEL 15

The upper vertical limit of the subsurface easement portion of the damage parcel within the horizontal limits described above is a horizontal plane at elevation -68.35 (NAVD 88) and / or -70.00 (Manhattan Borough Datum).

LOWER LIMIT OF SUBSURFACE EASEMENT PORTION OF DAMAGE PARCEL 15

The lower vertical limit of the subsurface easement portion of the damage parcel within the horizontal limits described above is a horizontal plane at elevation -298.35 (NAVD 88) and / or -300.00 (Manhattan Borough Datum).

Containing 396,111 Cubic Yards

The complete damage parcel comprising a volume of $554{,}619$ cubic yards, more or less.

PLEASE TAKE FURTHER NOTICE that the metes and bounds descriptions for the Subsurface Street Easements are as follows:

SUBSURFACE STREET EASEMENTS

(Damage Parcel PE 22)

All that certain plot, piece or parcel of land, situate, lying and being in the bed of 12th Avenue, as laid out on the Borough President of Manhattan Final Sectional Map No. 113, in the Borough of Manhattan, City, County, and State of New York and that portion of 12th Avenue as shown on the tax map of the City of New York, Borough of Manhattan, as said tax map existed on December 9, 2019, being more particularly bounded and described as follows:

HORIZONTAL LIMITS

BEGINNING at the corner formed by the intersection of the westerly line of 12th Avenue (100 feet wide) and the northerly line of West 133rd Street (60 feet wide);

1. Running thence easterly along the northerly line of West 133rd Street, a distance of 100 feet and 0 inches (100.00 feet) to the corner formed by the intersection of the easterly line of 12th Avenue and the northerly line of West 133rd Street, said line forming an interior angle of 90 degrees 00 minutes 00 seconds with the westerly line of 12th Avenue;

2. Running thence southerly along the easterly line of 12th Avenue, a distance of 494 feet and 8 inches (494.66 feet) to a point, said line forming an interior angle of 90 degrees 00 minutes 00 seconds with last mentioned course;

3. Running thence westerly through the bed of 12th Avenue, a distance of 100 feet and 0 inches (100.00 feet), to a point on the westerly line of 12th Avenue, said line forming an interior angle of 90 degrees 00 minutes 00 seconds with the easterly line of 12th Avenue;

4. Running thence northerly along the westerly line of 12th Avenue, a distance of 494.00 feet and 8 inches (494.66 feet) to the place and point of Beginning, said line forming an interior angle of 90 degrees 00 minutes 00 seconds with the last-mentioned course.

Containing 49,466 Square Feet or 1.136 Acres

VERTICAL LIMITS

UPPER LIMITS

The upper vertical limits of the parcel within the horizontal limits described above consist of two sloping and abutting planes, the southerly plane and the northerly plane, with the southerly plane having a southerly side being a horizontal line at elevation 1.11, parallel to, and located a horizontal distance of 25.00 feet northerly of the northerly line of West 131st Street, and the northerly side of the plane being a horizontal line at elevation 1.36, parallel to, and located a horizontal distance of 272.33 feet northerly of the northerly line of West 131st Street; and with the northerly plane having a southerly side being a horizontal line at elevation 1.36, parallel to, and located 247.33 feet southerly of the northerly line of West 133rd Street, and the northerly side of the plane being a horizontal line at elevation 2.29, said northerly side being located along the northerly line of West 133rd Street.

LOWER LIMIT

The lower vertical limit of the parcel within the horizontal limits described above consists of one horizontal plane, having a southerly side being located a horizontal distance of 25.00 feet northerly of the northerly line of West 131st Street, and the northerly side of the plane being located along the northerly line of West 133rd Street, being at elevation -298.35 (NAVD 88) and / or -300.00 (Manhattan Borough Datum).

Containing 549,402 Cubic Yards

(Damage Parcel PE 23)

All that certain plot, piece or parcel of land, situate, lying and being in the bed of West 133rd Street, as laid out on the Borough President of Manhattan Final Sectional Map No. 113, in the Borough of Manhattan, City, County, and State of New York and that portion of West 133rd Street as shown on the tax map of the City of New York, Borough of Manhattan, as said tax map existed on December 9, 2019, being more particularly bounded and described as follows:

HORIZONTAL LIMITS

BEGINNING at the corner formed by the intersection of the northerly line of West 133rd Street (60 feet wide) and the westerly line of Broadway (150 feet wide); 1. Running thence southerly along the westerly line of Broadway, a distance of 60 feet and 0 inches (60.00 feet) to the corner formed by the intersection of the southerly line of West 133rd Street and the westerly line of Broadway, said line forming an interior angle of 90 degrees 00 minutes 00 seconds with the northerly line of West 133rd Street;

2. Running thence westerly along the southerly line of West 133rd Street, a distance of 775 feet and 0 inches (775.00 feet) to the corner formed by the intersection of the easterly side of 12th Avenue (100 feet wide) and the southerly line of West 133rd Street, said line forming an interior angle of 90 degrees 00 minutes 00 seconds with the last mentioned course;

3. Running thence northerly along the easterly line of 12th Avenue, a distance of 60 feet and 0 inches (60.00 feet) to the corner formed by the intersection of the northerly line of West 133rd Street and the easterly line of 12th Avenue, said line forming an interior angle of 90 degrees 00 minutes 00 seconds with the southerly line of West 133rd Street;

4. Running thence easterly along the northerly line of West 133rd Street, a distance of 775 feet and 0 inches (775.00 feet) to the place and point of Beginning, said line forming an interior angle of 90 degrees 00 minutes 00 seconds with the last mentioned course.

Containing 46,500 Square Feet or 1.067 Acres

VERTICAL LIMITS

UPPER LIMITS

The upper vertical limits of the parcel within the horizontal limits described above consist of two sloping and abutting planes, the westerly plane and the easterly plane, with the westerly plane having a westerly side being a horizontal line at elevation 2.74, parallel to, and along the easterly line of 12th Avenue, and the easterly side of the plane being a horizontal line at elevation 28.53, parallel to, and located a horizontal distance of 387.50 feet easterly of, the easterly line of 12th Avenue; and with the easterly plane having a westerly side being a horizontal line at elevation 28.53, parallel to, and located 387.50 feet westerly of the westerly line of Broadway, and the easterly side of the plane being a horizontal line at elevation 55.18, said easterly side being located along the westerly line of Broadway.

LOWER LIMIT

The lower vertical limit of the parcel within the horizontal limits described above consists of one horizontal plane, having a westerly side being located along the easterly line of 12th Avenue, and the easterly side of the plane being located along the westerly line of Broadway, being at elevation -298.35 (NAVD 88) and / or - 300.00 (Manhattan Borough Datum).

Containing 563,330 Cubic Yards

(Damage Parcel PE 24)

All that certain plot, piece or parcel of land, situate, lying and being in the bed of Broadway, as laid out on the Borough President of Manhattan Final Sectional Map No. 113, in the Borough of Manhattan, City, County, and State of New York and that portion of Broadway as shown on the tax map of the City of New York, Borough of Manhattan, as said tax map existed on December 9, 2019, being more particularly bounded and described as follows:

HORIZONTAL LIMITS

BEGINNING at the corner formed by the intersection of the westerly line of Broadway (150 feet wide) and the northerly line of West 133rd Street (60 feet wide);

1. Running thence easterly through the bed of Broadway, a distance of 150 feet and 0 inches (150.00 feet) to the corner formed by the intersection of the easterly line of Broadway and the northerly line of West 133rd Street, said line forming an interior angle of 90 degrees 00 minutes 00 seconds with the westerly line of Broadway;

2. Running thence southerly along the easterly line of Broadway, a distance of 500.00 feet and 0.6 inches (500.05 feet) to a point, said line forming an interior angle of 90 degrees 00 minutes 00 seconds with the last mentioned course;

3. Running thence easterly through the bed of Broadway, a distance of 150 feet and 0 inches (150.00 feet), to a point on the westerly line of Broadway, said line forming an interior angle of 90 degrees 00 minutes 00 seconds with the easterly line of Broadway;

4. Running thence northerly along the westerly line of Broadway, a distance of 500.00 feet and 0.6 inches (500.05 feet) to the place and point of Beginning, said line forming an interior angle of 90 degrees 00 minutes 00 seconds with the last-mentioned course.

Containing 75,008 Square Feet or 1.722 Acres

VERTICAL LIMITS

UPPER LIMIT

The upper vertical limits of the parcel within the horizontal limits described above consist of two sloping and abutting planes, the southerly plane and the northerly plane, with the southerly plane having a southerly side being a horizontal line at elevation 35.96, parallel to and located a horizontal distance of 19.61 feet northerly of the northerly line of West 131st Street, and the northerly side of the plane being a horizontal line at elevation 45.89, parallel to, and located a horizontal distance of 269.64 feet northerly of the northerly line of West 131st Street; with the northerly plane having a southerly side being a horizontal line at elevation 45.89, parallel to, and located 250.025 feet southerly of the northerly line of West 133rd Street, and the northerly side of the plane being a horizontal line at elevation 56.10, said northerly side being located along the northerly line of West 133rd Street.

LOWER LIMIT

The lower vertical limit of the parcel within the horizontal limits described above consists of one horizontal plane, having a southerly side being parallel to and located a distance of 19.61 feet north of the northerly line West 131^{st} Street, and the northerly side of the plane being located along the northerly line of West 133^{rd} Street, being at elevation -298.35 (NAVD 88) and / or -300.00 (Manhattan Borough Datum).

Containing 956,512 Cubic Yards

Acquisition of Damage Parcels 14, 15, and the Subsurface Street Easements shall exclude the following interests:

(1) All right, title and interest of the Metropolitan Transportation Authority of the State of New York and its subsidiaries, including the New York City Transit Authority and the Manhattan and Bronx Surface Transit Operating Authority in and to the following property, if and to the extent located within the property being acquired: (a) routes, tracks, tunnels, switches, sidings, extensions, connections, platforms, structures or terminals; (b) wires, conduits, pipes, ducts, telephone, signal and other communication or service facilities; (c) columns, footings, bracings, foundations and other structural members; and (d) any other devices, equipment and facilities used in connection with the operation or maintenance of the subway system.

(2) The interests held by the Petitioner and by the City of New York pursuant to the provisions of that certain Declaration of Covenants and Restrictions by The Trustees of Columbia University in the City of New York, dated as of December 14, 2011, and recorded in the Office of the Register of the City of New York, New York County as CRFN2012000005762.

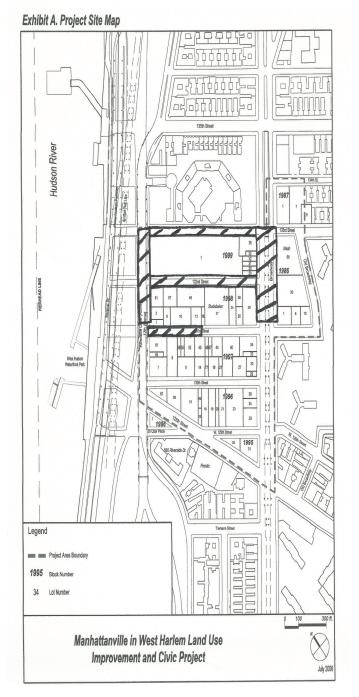
(3) The public and governmental utility facilities having a physical manifestation within the area being acquired; all recorded easements, licenses and other agreements, if any, for such public and governmental utility facilities and reasonable rights of access to such public and government utility facilities as necessary for the maintenance, operation, repair, replacement or use of the same whether or not embodied in recorded instruments.

(4) The rights and interests held by the City of New York and by the Trustees of Columbia University in the City of New York under the Streets Acquisition Agreement between the City of New York and the Trustees of Columbia University in the City of New York, dated as of April 3, 2008, as amended.

PLEASE TAKE FURTHER NOTICE that a diagram or representation of the acquisition map, which shows the perimeters of the property in which interests are to be acquired, is set forth below. Parcels to be acquired are outlined in black.

September 1, 2020.

NEW YORK STATE URBAN DEVELOPMENT CORPORATION, d/b/a EMPIRE STATE DEVELOPMENT 633 Third Avenue – Floor 37 New York, NY 10017



s1-15

MAYOR'S OFFICE OF CONTRACT SERVICES

■ NOTICE

Notice of Intent to Issue New Solicitation(s) Not Included in FY 2021 Annual Contracting Plan and Schedule

NOTICE IS HEREBY GIVEN that the Mayor will be issuing the following solicitation(s) not included in the FY 2021 Annual Contracting Plan and Schedule that is published, pursuant to New York City Charter § 312(a):

Agency: Department of Environmental Protection Description of services sought: CAPT-ROV: Catskill Aqueduct Pressure Tunnels Project/Remotely Operated Vehicle Inspections Start date of the proposed contract: 8/1/2021 End date of the proposed contract: 8/30/2024 Method of solicitation the agency intends to utilize: Competitive Sealed Bid

Personnel in substantially similar titles within agency: None Headcount of personnel in substantially similar titles within agency: 0 \checkmark s10

CHANGES IN PERSONNEL

DEPARTMENT OF EDUCATION ADMIN DER PERIOD ENDING 07/24/20 TITLE ACTION PROV EFF DATE AGENCY NAME NUM ACTION PROV EFF DATE ACENCY NUM SILARY ACTION PROV EFF DATE ACENCY NUM SILARY ACTION PROV EFF DATE ACENCY NUM SILARY SILARY SILARY ACENCY 740 KOCHACXY MERAGAN SIL21 \$\$\$\$\$\$ \$\$\$\$\$ \$\$\$\$\$\$ \$\$\$\$\$\$ KOCHACXY MARA \$\$\$\$\$\$\$\$\$\$\$ \$				גמשת	איזאידאיד איז איזער א	ATTON ADMIN			
TITLE NUM SALARY ACTION PROV EFF DATE AGENCY KLOCK CLARA L 50910 \$\$59.4300 APPOINTED VES 06/27/20 740 KNDRP LAUREN S 51221 \$\$64.9800 APPOINTED NO 06/27/20 740 KNIGHT HEATHER S1221 \$\$64.9800 APPOINTED NO 06/27/20 740 KNUTSEN TARA 51221 \$\$64.9800 APPOINTED NO 06/27/20 740 KO DERRICK 51221 \$\$64.6200 APPOINTED NO 06/27/20 740 KOCHHANCZYK MARTA W 51221 \$\$64.6200 APPOINTED NO 06/27/20 740 KOGUN JULIA 51221 \$\$64.6200 APPOINTED NO 06/27/20 740 KORN BELLA 50121 \$\$64.9800 APPOINTED NO 06/27/20 740 KOLDINE DANA S1221 \$\$64.9800 APPO									
NAME NUM SALARY ACTION PROV EFF DATE AGENCY KLOCK CLARA L 50910 \$\$5,4300 APPOINTED YES 66/27/20 740 KNAPP LAURENS 5 51221 \$\$64.6200 APPOINTED NO 06/27/20 740 KNUTSEN TARA 5 51221 \$\$64.6200 APPOINTED NO 06/27/20 740 KO DERRICK 51221 \$\$64.6200 APPOINTED NO 06/27/20 740 KOCHACZYK MARA % 51221 \$\$64.6200 APPOINTED NO 06/27/20 740 KOCHACYK MARA % 51221 \$\$64.6200 APPOINTED NO 06/27/20 740 KOGAN JULIS 51221 \$\$64.6200 APPOINTED NO 06/27/20 740 KOGAN JELA 51221 \$\$64.6200 APPOINTED NO 06/27/20 740 KOLDIN JESICA 512									
KLOCK CLARA L 50910 \$59.4300 APPOINTED YES 06/27/20 740 KNARP LAUREN S 51221 \$64.2500 APPOINTED NO 06/27/20 740 KNIGHT HERLHER 51221 \$64.9800 APPOINTED NO 06/27/20 740 KNO DERRICK 51221 \$64.6200 APPOINTED NO 06/27/20 740 KO DERRICK 51221 \$64.6200 APPOINTED NO 06/27/20 740 KOCHAKOVA OKSANA 51221 \$64.6200 APPOINTED NO 06/27/20 740 KOCHKOVA OKSANA 51221 \$64.6200 APPOINTED NO 06/27/20 740 KOGOS BELLA 50910 \$59.2200 APOINTED NO 06/27/20 740 KOLDIN RACHEL 51221 \$64.6200 APOINTED NO 06/27/20 740 KOLDIN JESSICA 51221 \$64.6200 AP	NAME				CALADY	ACTION	DROW	סתגם ססס	ACENCY
KNAPP LAUREN S 51221 \$64.2500 APPOINTED NO 06/27/20 740 KNUTSEN TAR 51221 \$64.9800 APPOINTED NO 06/27/20 740 KNUTSEN TAR 51221 \$64.6200 APPOINTED NO 06/27/20 740 KO DERRICK 51221 \$64.6200 APPOINTED NO 06/27/20 740 KOBIELSKI MEAGAN 51221 \$64.6200 APPOINTED NO 06/27/20 740 KOCHANCZYK MARTA W 51221 \$64.6200 APPOINTED NO 06/27/20 740 KOGAN JULIA 51221 \$64.6200 APPOINTED NO 06/27/20 740 KOGAS BELLA 50910 \$59.2200 APPOINTED NO 06/27/20 740 KOLDDIN JANA 51221 \$64.6200 APPOINTED NO 06/27/20 740 KOLDDIN JASICA B 51221 \$64.6200 AP		CTARA	т						
KNIGHT HEATHER 51221 \$64.9800 APPOINTED NO 06/27/20 740 KNUTSEN TARA 51221 \$58.7400 APPOINTED NO 06/27/20 740 KO DERKICK 51221 \$54.6200 APPOINTED NO 06/27/20 740 KOBLEJSKI MEAGAN 51221 \$64.6200 APPOINTED NO 06/27/20 740 KOCHARCZYK MARTA W 51221 \$64.6200 APPOINTED NO 06/27/20 740 KOCHANCZYK MARTA W 51221 \$64.6200 APPOINTED NO 06/27/20 740 KOGOS BELLA 50910 \$59.2200 APPOINTED NO 06/27/20 740 KOLES DANA M 51221 \$64.6200 APPOINTED NO 06/27/20 740 KOLDDIN JESSICA B 51221 \$64.9800 APPOINTED NO 06/27/20 740 KONTAROVICH MICHELE			_						
KNUTSEN TARA 51222 \$58.7400 APPOINTED NO 06/27/20 740 KO DERRICK 51221 \$64.6200 APPOINTED NO 06/27/20 740 KO STEVE 51221 \$63.5200 APPOINTED NO 06/27/20 740 KOCHANCZYK MARTA W 51221 \$64.5200 APPOINTED NO 06/27/20 740 KOCHANCZYK MARTA W 51221 \$64.6200 APPOINTED NO 06/27/20 740 KOCHUKOVA OKSANA 51221 \$64.6200 APPOINTED NO 06/27/20 740 KOINES DANA M 51221 \$64.6200 APPOINTED NO 06/27/20 740 KOLDDIN JESICA B 51221 \$64.6200 APPOINTED NO 06/27/20 740 KONTAROVICH MICHALE 51221 \$64.6200 APPOINTED NO 06/27/20 740 KOPCTEL LAURIE 512			ъ						
KO DERRICK 51221 \$64.6200 APPOINTED NO 06/27/20 740 KOBIELSKI MEAGAN 51221 \$64.9800 APPOINTED NO 06/27/20 740 KOBIELSKI MEAGAN 51221 \$64.2500 APPOINTED NO 06/27/20 740 KOCHANCZYK MARTA W 51221 \$64.6200 APPOINTED NO 06/27/20 740 KOCHUKOVA OKSANA 51221 \$64.6200 APPOINTED NO 06/27/20 740 KOGOS BELLA 50910 \$59.2200 APPOINTED NO 06/27/20 740 KOINS RACHEL 51221 \$64.9800 APPOINTED NO 06/27/20 740 KOLODIN JESICA B 51221 \$64.6200 APPOINTED NO 06/27/20 740 KOLODIN JESICA B 51221 \$64.6200 APPOINTED NO 06/27/20 740 KONTAROVICH MICHELE S1221									
KO STEVE 51222 \$64.9800 APPOINTED NO 06/27/20 740 KOBLEJSKI MEAGAN 51221 \$63.5200 APPOINTED NO 06/27/20 740 KOCHANCZYK MARTA W 51221 \$64.6200 APPOINTED NO 06/27/20 740 KOCHANCYA OKSANA 51221 \$64.6200 APPOINTED NO 06/27/20 740 KOGOS BELLA 50910 \$59.2200 APPOINTED NO 06/27/20 740 KOIN RACHEL 51221 \$64.9800 APPOINTED NO 06/27/20 740 KOLDENT BESICA B 51221 \$64.9800 APPOINTED NO 06/27/20 740 KOLDDIY KARINA 51221 \$64.9800 APPOINTED NO 06/27/20 740 KONSTALID MICHAEL W 51221 \$64.9800 APPOINTED NO 06/27/20 740 KONTAROVICH MCHELLE 51221 \$64.9800 </td <td></td> <td></td> <td></td> <td></td> <td></td> <td></td> <td></td> <td></td> <td></td>									
KOBIELSKI MEAGAN 51221 \$63.5200 APPOINTED NO 06/27/20 740 KOCHANCZYK MARTA W 51221 \$64.6200 APPOINTED NO 06/27/20 740 KOCHUKOVA OKSANA 51221 \$64.6200 APPOINTED NO 06/27/20 740 KOGOS BELLA 50910 \$55.2200 APPOINTED NO 06/27/20 740 KOINES DANA M 51221 \$64.6300 APPOINTED NO 06/27/20 740 KOLDDIN RACHEL 51221 \$64.6300 APPOINTED NO 06/27/20 740 KOLDDIN KARINA 51221 \$64.6300 APPOINTED NO 06/27/20 740 KONTAROVICH MICHAEL S1221 \$64.2500 APPOINTED NO 06/27/20 740 KOPTAN VILTORIY 51221 \$64.6200 APPOINTED NO 06/27/20 740 KORTAN JULTRIE 51221 \$64.6200									
KOCHANCZYK MARTA W 51221 \$64.2500 APPOINTED NO 06/27/20 740 KOGAN JULIA 51221 \$64.9800 APPOINTED NO 06/27/20 740 KOGAN JULIA 51221 \$64.9800 APPOINTED NO 06/27/20 740 KOGN BELLA 50910 \$59.2200 APPOINTED VES 06/27/20 740 KOIN RACHEL 51221 \$60.3300 APPOINTED NO 06/27/20 740 KOLDERZLINGER RACHEL 51221 \$64.3600 APPOINTED NO 06/27/20 740 KOLDDIN JESSICA B 51221 \$64.3200 APPOINTED NO 06/27/20 740 KONTAROVICH MICHELLE 51221 \$64.9800 APPOINTED NO 06/27/20 740 KORUHU SUNU J 51221 \$64.6200 APPOINTED NO 06/27/20 740 KORUHU SUNU J 51									
KOCHUKOVA OKSANA 51221 \$64.6200 APPOINTED NO 06/27/20 740 KOGAN JULIA 51221 \$64.9800 APPOINTED NO 06/27/20 740 KOGOS BELLA 50910 \$59.2200 APPOINTED NO 06/27/20 740 KOHN RACHEL L 51221 \$64.6200 APPOINTED NO 06/27/20 740 KOID JBSICA B 51221 \$64.9800 APPOINTED NO 06/27/20 740 KOLDDIY KARINA 51221 \$64.9800 APPOINTED NO 06/27/20 740 KONSTALID MICHAEL S1221 \$64.9800 APPOINTED NO 06/27/20 740 KONTAROVICH MICHELLE S1221 \$64.9800 APPOINTED NO 06/27/20 740 KORTANOVICH VIKTORIY S1221 \$64.9800 APPOINTED NO 06/27/20 740 KOSHA DONA S1221 \$64.9800									
KOGAN JULIA 51221 \$64.9800 APPOINTED NO 06/27/20 740 KOGOS BELLA 50910 \$59.2200 APPOINTED YES 06/27/20 740 KOIN RACHEL L 51221 \$64.6200 APPOINTED YES 06/27/20 740 KOLNES DANA M 51221 \$64.9800 APPOINTED YES 06/27/20 740 KOLDDIN JESSICA B 51221 \$64.9800 APPOINTED NO 06/27/20 740 KOLDDIY KARINA 51221 \$64.9800 APPOINTED NO 06/27/20 740 KONTAROVICH MICHELLE 51221 \$64.2500 APPOINTED NO 06/27/20 740 KORUHN VIKTORIY 51221 \$64.6200 APPOINTED NO 06/27/20 740 KOSHY MARIANNE 51221 \$64.9800 APPOINTED NO 06/27/20 740 KOSTAKOS MITA 51221 <			W						
KOGOS BELLA 50910 \$59.2200 APPOINTED YES 06/27/20 740 KORN RACHEL L 51221 \$64.6200 APPOINTED NO 06/27/20 740 KOINES DANA M 51221 \$60.3300 APPOINTED NO 06/27/20 740 KOL HERZLINGER RACHEL 51221 \$64.9800 APPOINTED NO 06/27/20 740 KOLDDIN JESSICA B 51221 \$64.6200 APPOINTED NO 06/27/20 740 KONSTALID MICHELLE 51221 \$64.9800 APPOINTED NO 06/27/20 740 KOPTAROVICH MICHELLE 51221 \$64.9800 APPOINTED NO 06/27/20 740 KORUTHU SUNU J 51221 \$64.9800 APPOINTED NO 06/27/20 740 KOSHY BETSY 51221 \$64.9800 APPOINTED NO 06/27/20 740 KOSHY MARIANE									
KOHN RACHEL L 51221 \$64.6200 APPOINTED NO 06/27/20 740 KOINES DANA M 51221 \$60.3300 APPOINTED NE 06/27/20 740 KOL HERZLINGER RACHEL 51221 \$64.9800 APPOINTED NO 06/27/20 740 KOLDDIY KARINA 51221 \$64.9800 APPOINTED NO 06/27/20 740 KONSTALID MICHAEL W 51222 \$64.9800 APPOINTED NO 06/27/20 740 KONTAROVICH MICHELLE 51221 \$64.9800 APPOINTED NO 06/27/20 740 KORTANOVICH JURTELLAUTELL S1221 \$64.9800 APPOINTED NO 06/27/20 740 KORTAN VIKTORIY 51221 \$64.9800 APPOINTED NO 06/27/20 740 KOSHY BETSY 51221 \$64.9800 APPOINTED NO 06/27/20 740 KOSKI MARIA 51									
KOINES DANA M 51221 \$60.3300 APPOINTED YES 06/27/20 740 KOL HERZLINGER RACHEL 51221 \$64.9800 APPOINTED NO 06/27/20 740 KOLDDIN JESICA B 51221 \$64.6200 APPOINTED NO 06/27/20 740 KOLDDIY KARINA 51221 \$64.6200 APPOINTED NO 06/27/20 740 KONTAROVICH MICHELLE 51221 \$64.9800 APPOINTED NO 06/27/20 740 KOPTANOVICH MICHELLE 51221 \$64.9800 APPOINTED NO 06/27/20 740 KORTANOVICH SUTTORIY 51221 \$64.9800 APPOINTED NO 06/27/20 740 KOSHY BETSY 51221 \$64.9800 APPOINTED NO 06/27/20 740 KOSHY MARIANIA 51221 \$64.9800 APPOINTED NO 06/27/20 740 KOSTAKOS MICAEL 51221			_						
KOL HERZLINGER RACHEL 51221 \$64.9800 APPOINTED NO 06/27/20 740 KOLODIN JESSICA B 51221 \$53.5200 APPOINTED NO 06/27/20 740 KOLODIY KARINA 51221 \$64.6200 APPOINTED NO 06/27/20 740 KONSTALID MICHAEL W 51221 \$64.6200 APPOINTED NO 06/27/20 740 KONSTALID MICHAEL W 51221 \$64.9800 APPOINTED NO 06/27/20 740 KOPANN VIKTORIY 51221 \$64.9800 APPOINTED NO 06/27/20 740 KOSHY BETSY 51221 \$64.9800 APPOINTED NO 06/27/20 740 KOSHY BETSY 51221 \$64.9800 APPOINTED NO 06/27/20 740 KOSHA DONNA 51221 \$64.9800 APPOINTED NO 06/27/20 740 KOSHA MARIA 51221 \$64.9800									
KOLODIN JESSICA B 51221 \$63.5200 APPOINTED NO 06/27/20 740 KOLODIY KARINA 51221 \$64.6200 APPOINTED NO 06/27/20 740 KONSTALID MICHAEL W 51222 \$64.9800 APPOINTED NO 06/27/20 740 KONTAROVICH MICHELLE 51221 \$64.9800 APPOINTED NO 06/27/20 740 KORUTAW SULUT \$1221 \$64.2500 APPOINTED NO 06/27/20 740 KORUTAW SULUT \$1221 \$64.9800 APPOINTED NO 06/27/20 740 KOSHY BETSY 51221 \$64.9800 APPOINTED NO 06/27/20 740 KOSKI MARIA 51221 \$64.9800 APPOINTED NO 06/27/20 740 KOSKI MARIA 51221 \$64.9800 APPOINTED NO 06/27/20 740 KOSTAKOS RITA 51221 \$64.9800 APPOINT			М						
KOLODIY KARINA 51221 \$64.6200 APPOINTED NO 06/27/20 740 KONSTALID MICHAEL ¥ 51221 \$64.9800 APPOINTED NO 06/27/20 740 KONSTANDUCH MICHELLE 51221 \$64.9800 APPOINTED NO 06/27/20 740 KOPCIEL LAURIE 51221 \$64.2500 APPOINTED NO 06/27/20 740 KORTANOVICH VIKTORIY 51221 \$64.9800 APPOINTED NO 06/27/20 740 KORTHU SUU J 51221 \$64.9800 APPOINTED NO 06/27/20 740 KOSHY BETSY 51221 \$64.9800 APPOINTED NO 06/27/20 740 KOSKI MARIA 51221 \$64.9800 APPOINTED NO 06/27/20 740 KOSTAKOS MICHAEL 51221 \$64.9800 APPOINTED NO 06/27/20 740 KOSTAKOS MICHAEL 51221 \$64.9800									
KONSTALID MICHAEL W 51222 \$64.9800 APPOINTED NO 06/27/20 740 KONTAROVICH MICHELLE 51221 \$64.9800 APPOINTED NO 06/27/20 740 KOPCIEL LAURIE 51221 \$64.9800 APPOINTED NO 06/27/20 740 KOPTAN VIKTORIY 51221 \$64.9800 APPOINTED NO 06/27/20 740 KORMAN VIKTORIY 51221 \$64.9800 APPOINTED NO 06/27/20 740 KOSHY MATIANNE 51221 \$64.9800 APPOINTED NO 06/27/20 740 KOSHY MARIANE 51221 \$64.9800 APPOINTED NO 06/27/20 740 KOSTAKOS MICHAEL 51221 \$64.9800 APPOINTED NO 06/27/20 740 KOSTAKOS RITA 51221 \$64.9800 APPOINTED NO 06/27/20 740 KOTAKOS RITA 51221 \$64.9800 <t< td=""><td></td><td></td><td>в</td><td></td><td></td><td></td><td></td><td></td><td></td></t<>			в						
KONTAROVICH MICHELLE 51221 \$64.2500 APPOINTED NO 06/27/20 740 KOPCIEL LAURIE 51221 \$64.3800 APPOINTED NO 06/27/20 740 KOPMAN VIKTORIY 51221 \$64.2500 APPOINTED NO 06/27/20 740 KORUTHU SUNU J 51222 \$64.9800 APPOINTED NO 06/27/20 740 KOSHY BETSY 51221 \$64.9800 APPOINTED NO 06/27/20 740 KOSHY MARIANNE 51221 \$64.9800 APPOINTED NO 06/27/20 740 KOSKI MARIA 51221 \$64.9800 APPOINTED NO 06/27/20 740 KOSTAKOS MICHAEL 51221 \$64.9800 APPOINTED NO 06/27/20 740 KOSTAKOS RITA 51221 \$64.9800 APPOINTED NO 06/27/20 740 KOYACS SUSAN 51221 \$64.9800 APPOINTED									
KOPCIEL LAURIE 51221 \$64.9800 APPOINTED NO 06/27/20 740 KOPMAN VIKTORIY 51221 \$64.2500 APPOINTED NO 06/27/20 740 KORNTHU SUUU J 51221 \$64.6200 APPOINTED NO 06/27/20 740 KOSHY BETSY 51221 \$64.9800 APPOINTED NO 06/27/20 740 KOSHY MARIANE 51221 \$64.9800 APPOINTED NO 06/27/20 740 KOSKI MARIA 51221 \$64.9800 APPOINTED NO 06/27/20 740 KOSKI MARIA 51221 \$64.9800 APPOINTED NO 06/27/20 740 KOSTAKOS MICHAEL 51221 \$64.9800 APPOINTED NO 06/27/20 740 KOSTAKOS MICHAEL 51221 \$64.9800 APPOINTED NO 06/27/20 740 KOVACS SUSAN 51221 \$64.9800 APPOINTED									
KOPMAN VIKTORIY 51221 \$64.2500 APPOINTED NO 66/27/20 740 KORUTHU SUNU J 51221 \$64.6200 APPOINTED NO 06/27/20 740 KOSHY BETSY 51221 \$64.9800 APPOINTED NO 06/27/20 740 KOSHY MARIANNE 51221 \$64.9800 APPOINTED NO 06/27/20 740 KOSINA DONNA 51221 \$64.6200 APPOINTED NO 06/27/20 740 KOSKI MARIA 51221 \$64.9800 APPOINTED NO 06/27/20 740 KOSTAKOS MICHAEL 51221 \$64.9800 APPOINTED NO 06/27/20 740 KOSTAKOS RITA 51221 \$64.9800 APPOINTED NO 06/27/20 740 KOVACS SUSAN 51221 \$64.9800 APPOINTED NO 06/27/20 740 KRAVEXY IRINA 51221 \$64.9800 APPOINTED									
KORUTHU SUNU J 51222 \$64.6200 APPOINTED NO 06/27/20 740 KOSHY BETSY 51221 \$64.9800 APPOINTED NO 06/27/20 740 KOSHY MARIANNE 51221 \$64.9800 APPOINTED NO 06/27/20 740 KOSHN DONNA 51221 \$64.9800 APPOINTED NO 06/27/20 740 KOSINA DONNA 51221 \$64.9800 APPOINTED NO 06/27/20 740 KOSTAKOS MICHAEL 51221 \$64.9800 APPOINTED NO 06/27/20 740 KOSTAKOS MICHAEL 51221 \$64.9800 APPOINTED NO 06/27/20 740 KOSTAKOS RITA 51221 \$64.9800 APPOINTED NO 06/27/20 740 KOVACS SUSAN 51221 \$64.9800 APPOINTED NO 06/27/20 740 KRAMER YEUDIS 51221 \$63.5200 APPOINTED									
KOSHY BETSY 51221 \$64.9800 APPOINTED NO 06/27/20 740 KOSHY MARIANNE 51221 \$64.9800 APPOINTED NO 06/27/20 740 KOSINA DONNA 51221 \$64.9800 APPOINTED NO 06/27/20 740 KOSINA DONNA 51221 \$64.9800 APPOINTED NO 06/27/20 740 KOSMAL GRAZYNA 51221 \$64.9800 APPOINTED NO 06/27/20 740 KOSTAKOS MICHAEL 51221 \$64.9800 APPOINTED NO 06/27/20 740 KOSTAKOS RITA 51221 \$64.9800 APPOINTED NO 06/27/20 740 KOTAKOS SUSAN 5 51221 \$64.9800 APPOINTED NO 06/27/20 740 KOVACS SUSAN 51221 \$64.9800 APPOINTED NO 06/27/20 740 KRAKEX NELISON 51221 \$64.9800 APPOINTED									
KOSHY MARIANNE 51221 \$64.9800 APPOINTED NO 06/27/20 740 KOSINA DONNA 51221 \$64.9800 APPOINTED NO 06/27/20 740 KOSINA DONNA 51221 \$64.9800 APPOINTED NO 06/27/20 740 KOSKI MARIA 51221 \$64.9800 APPOINTED NO 06/27/20 740 KOSTAKOS MICHAEL 51221 \$64.9800 APPOINTED NO 06/27/20 740 KOSTAKOS MICHAEL 51221 \$64.9800 APPOINTED NO 06/27/20 740 KOTHEKAR PADMATA S 51221 \$64.9800 APPOINTED NO 06/27/20 740 KOVACS SUSAN S1221 \$64.9800 APPOINTED NO 06/27/20 740 KRAKOVSKY IRINA S1221 \$64.9800 APPOINTED NO 06/27/20 740 KRAKOVSKY IRINA S1221 \$64.9800 APPOINTE	KORUTHU	SUNU	J			APPOINTED	NO		
KOSINA DONNA 51221 \$64.6200 APPOINTED NO 06/27/20 740 KOSKI MARIA 51221 \$64.9800 APPOINTED NO 06/27/20 740 KOSKI MARIA 51221 \$64.9800 APPOINTED NO 06/27/20 740 KOSMAL GRAZYNA 51222 \$64.9800 APPOINTED NO 06/27/20 740 KOSTAKOS MICHARL 51221 \$64.9800 APPOINTED NO 06/27/20 740 KOTAKOS RITA 51221 \$64.9800 APPOINTED NO 06/27/20 740 KOTHEKAR PADMAJA S 51221 \$64.9800 APPOINTED NO 06/27/20 740 KRAKOVSKY IRINA 51221 \$63.5200 APPOINTED NO 06/27/20 740 KRAMER YEUDIS S1221 \$64.9800 APPOINTED NO 06/27/20 740 KRASE KAREN S1221 \$64.9800 APPOINTED	KOSHY					APPOINTED			
KOSKI MARIA 51221 \$64.9800 APPOINTED NO 06/27/20 740 KOSMAL GRAZYNA 51221 \$64.9800 APPOINTED NO 06/27/20 740 KOSMAL GRAZYNA 51221 \$64.9800 APPOINTED NO 06/27/20 740 KOSTAKOS MICHAEL 51221 \$64.9800 APPOINTED NO 06/27/20 740 KOTHKOS RITA 51221 \$64.9800 APPOINTED NO 06/27/20 740 KOMALSKI ALISON 51221 \$64.9800 APPOINTED NO 06/27/20 740 KOWALSKI ALISON 51221 \$64.9800 APPOINTED NO 06/27/20 740 KRAKSKI HILON 51221 \$64.9800 APPOINTED NO 06/27/20 740 KRAMER YEHUDIS 51221 \$64.9800 APPOINTED NO 06/27/20 740 KRADES CARTE P 51221 \$60.3300 APPOINTED </td <td>KOSHY</td> <td>MARIANNE</td> <td></td> <td>51221</td> <td>\$64.9800</td> <td>APPOINTED</td> <td>NO</td> <td>06/27/20</td> <td>740</td>	KOSHY	MARIANNE		51221	\$64.9800	APPOINTED	NO	06/27/20	740
KOSMAL GRAZYNA 51222 \$64.9800 APPOINTED NO 06/27/20 740 KOSTAKOS MICHAEL 51221 \$64.9800 APPOINTED NO 06/27/20 740 KOSTAKOS MICHAEL 51221 \$64.9800 APPOINTED NO 06/27/20 740 KOSTAKOS RITA 51221 \$64.9800 APPOINTED NO 06/27/20 740 KOTHEKAR PADMAJA S1221 \$64.9800 APPOINTED NO 06/27/20 740 KOVACS SUSAN 51221 \$64.9800 APPOINTED NO 06/27/20 740 KOMALSKI ALISON 51221 \$64.9800 APPOINTED NO 06/27/20 740 KRAKOVSKY IRINA 51221 \$64.9800 APPOINTED NO 06/27/20 740 KRABER YEHUDIS 51221 \$64.9800 APPOINTED NO 06/27/20 740 KRAVETS VICTORIA 51221 \$64.9800 APPOINTED	KOSINA	DONNA		51221	\$64.6200	APPOINTED	NO	06/27/20	740
KOSTAKOS MICHAEL 51221 \$64.9800 APPOINTED NO 06/27/20 740 KOSTAKOS RITA 51221 \$64.9800 APPOINTED NO 06/27/20 740 KOSTAKOS RITA 51221 \$64.9800 APPOINTED NO 06/27/20 740 KOTHEKAR PADMAJA \$1221 \$64.9800 APPOINTED NO 06/27/20 740 KOVACS SUSAN 51221 \$64.9800 APPOINTED NO 06/27/20 740 KRAKOVSKY IRINA 51221 \$64.2500 APPOINTED NO 06/27/20 740 KRAKOVSKY IRINA 51221 \$64.9800 APPOINTED NO 06/27/20 740 KRAKOVSKY IRINA 51221 \$64.9800 APPOINTED NO 06/27/20 740 KRASE KAREN R 51221 \$64.9800 APPOINTED NO 06/27/20 740 KRAVETS VICTORIA 51221 \$64.9800 APPOI	KOSKI	MARIA		51221	\$64.9800	APPOINTED	NO	06/27/20	740
KOSTAKOS RITA 51221 \$64.9800 APPOINTED NO 06/27/20 740 KOTHEKAR PADMAJA S 51221 \$64.9800 APPOINTED NO 06/27/20 740 KOTHEKAR PADMAJA S 51221 \$64.9800 APPOINTED NO 06/27/20 740 KOWACS SUSAN S1221 \$64.9800 APPOINTED NO 06/27/20 740 KRAKOVSKY IRINA S1221 \$63.5200 APPOINTED NO 06/27/20 740 KRAKEN KILSON S1221 \$64.9800 APPOINTED NO 06/27/20 740 KRAKER KALSIN S1221 \$64.9800 APPOINTED NO 06/27/20 740 KRASE KAREN R 51221 \$60.3300 APPOINTED NO 06/27/20 740 KRAVETS VICTORIA S1221 \$64.9800 APPOINTED NO 06/27/20 740 KREBIS CARIE P 51221 \$64.9800	KOSMAL	GRAZYNA		51222	\$64.9800	APPOINTED	NO	06/27/20	740
KOTHEKAR PADMAJA S 51221 \$64.9800 APPOINTED NO 06/27/20 740 KOVACS SUSAN 51221 \$64.9800 APPOINTED NO 06/27/20 740 KOVACS SUSAN 51221 \$64.9800 APPOINTED NO 06/27/20 740 KOWALSKI ALISON 51221 \$63.5200 APPOINTED NO 06/27/20 740 KRAKOVSKY IRINA 51221 \$64.2500 APPOINTED NO 06/27/20 740 KRAMER YEHUDIS 51221 \$64.3800 APPOINTED NO 06/27/20 740 KRASE KAREN R 51221 \$64.9800 APPOINTED NO 06/27/20 740 KRAVETS VICTORIA 51221 \$64.9800 APPOINTED NO 06/27/20 740 KREBS CARRIE P 51221 \$64.9800 APPOINTED NO 06/27/20 740 KREMER LARISA 51221 <td< td=""><td>KOSTAKOS</td><td>MICHAEL</td><td></td><td>51221</td><td>\$64.9800</td><td>APPOINTED</td><td>NO</td><td>06/27/20</td><td>740</td></td<>	KOSTAKOS	MICHAEL		51221	\$64.9800	APPOINTED	NO	06/27/20	740
KOVACS SUSAN 51221 \$64.9800 APPOINTED NO 06/27/20 740 KOWALSKI ALISON 51221 \$63.5200 APPOINTED NO 06/27/20 740 KRAKOVSKY IRINA 51221 \$64.2500 APPOINTED NO 06/27/20 740 KRAKOVSKY IRINA 51221 \$64.2500 APPOINTED NO 06/27/20 740 KRAKER YEUDIS 51221 \$64.9800 APPOINTED NO 06/27/20 740 KRASE KAREN R 51221 \$64.9800 APPOINTED NO 06/27/20 740 KRAVETS VICTORIA 51221 \$64.9800 APPOINTED NO 06/27/20 740 KREBS CARRIE P 51221 \$64.9800 APPOINTED NO 06/27/20 740 KREBS CARRIE P 51221 \$64.9800 APPOINTED NO 06/27/20 740 KREMER LARISA 51221 \$	KOSTAKOS	RITA		51221	\$64.9800	APPOINTED	NO	06/27/20	740
KOWALSKI ALISON 51221 \$63.5200 APPOINTED NO 06/27/20 740 KRAKOVSKY IRINA 51221 \$64.2500 APPOINTED NO 06/27/20 740 KRAMER YEHUDIS 51221 \$64.2500 APPOINTED NO 06/27/20 740 KRASE KAREN S1221 \$64.9800 APPOINTED NO 06/27/20 740 KRASE KAREN R 51221 \$64.9800 APPOINTED NO 06/27/20 740 KRAVETS VICTORIA 51221 \$64.9800 APPOINTED NO 06/27/20 740 KRESE CARIE P 51221 \$64.9800 APPOINTED NO 06/27/20 740 KREBINDLER JASON 51221 \$64.9800 APPOINTED NO 06/27/20 740 KREMER LARISA 51221 \$64.9800 APPOINTED NO 06/27/20 740 KRESSEL CHRISTIN 51221 \$64.9800	KOTHEKAR	PADMAJA	S	51221	\$64.9800	APPOINTED	NO	06/27/20	740
KRAKOVSKY IRINA 51221 \$64.2500 APPOINTED NO 06/27/20 740 KRAMER YEHUDIS 51221 \$58.7400 APPOINTED NO 06/27/20 740 KRASE KARNE \$1221 \$58.7400 APPOINTED NO 06/27/20 740 KRASE KARNE \$1221 \$64.9800 APPOINTED NO 06/27/20 740 KRAUSZ FAYE 51221 \$60.3300 APPOINTED YES 06/27/20 740 KRAVETS VICTORIA 51221 \$64.9800 APPOINTED NO 06/27/20 740 KREBES CARIE P 51221 \$64.9800 APPOINTED NO 06/27/20 740 KREBIN JASON 51221 \$64.9800 APPOINTED NO 06/27/20 740 KREMER LARISA 51221 \$64.9800 APPOINTED NO 06/27/20 740 KRESSEL CHRISTIN 51221 \$64.6200 APPOINTED	KOVACS	SUSAN		51221	\$64.9800	APPOINTED	NO	06/27/20	740
KRAMER YEHUDIS 51221 \$58.7400 APPOINTED NO 06/27/20 740 KRASE KAREN R 51221 \$64.9800 APPOINTED NO 06/27/20 740 KRASE KAREN R 51221 \$64.9800 APPOINTED NO 06/27/20 740 KRAUSZ FAYE 51221 \$60.3300 APPOINTED NO 06/27/20 740 KRAVETS VICTORIA 51221 \$64.9800 APPOINTED NO 06/27/20 740 KREBS CARRIE P 51221 \$64.9800 APPOINTED NO 06/27/20 740 KREMER JASON 51221 \$64.9800 APPOINTED NO 06/27/20 740 KREMER LARISA 51221 \$64.9800 APPOINTED NO 06/27/20 740 KREMIN JAMIE 51221 \$64.9800 APPOINTED NO 06/27/20 740 KRESSEL CHRISTIN 51221 \$64.620	KOWALSKI	ALISON		51221	\$63.5200	APPOINTED	NO	06/27/20	740
KRASE KAREN R 51221 \$64.9800 APPOINTED NO 06/27/20 740 KRAUSZ FAYE 51221 \$60.3300 APPOINTED YE 06/27/20 740 KRAUSZ FAYE 51221 \$60.3300 APPOINTED YE 06/27/20 740 KRAVETS VICTORIA 51221 \$64.9800 APPOINTED NO 06/27/20 740 KREBS CARRIE P 51221 \$64.9800 APPOINTED NO 06/27/20 740 KREMER JASON 51221 \$63.5200 APPOINTED NO 06/27/20 740 KREMIN JAMIE 51221 \$64.9800 APPOINTED NO 06/27/20 740 KRESSEL CHRISTIN 51221 \$64.6200 APPOINTED NO 06/27/20 740 KRIMER ELIZABET 51221 \$64.9800 APPOINTED NO 06/27/20 740 KRIMER YAM 51221 \$64.9800 APPOINTED	KRAKOVSKY	IRINA		51221	\$64.2500	APPOINTED	NO	06/27/20	740
KRAUSZ FAYE 51221 \$60.3300 APPOINTED YES 06/27/20 740 KRAVETS VICTORIA 51221 \$64.9800 APPOINTED NO 06/27/20 740 KREBES CARRE P 51221 \$64.9800 APPOINTED NO 06/27/20 740 KREBES CARRE P 51221 \$64.9800 APPOINTED NO 06/27/20 740 KRENDLER JASON 51222 \$64.9800 APPOINTED NO 06/27/20 740 KREMER LARISA 51221 \$64.9800 APPOINTED NO 06/27/20 740 KREMIN JANIE 51221 \$64.9200 APPOINTED NO 06/27/20 740 KRESSEL CHRISTIN 51221 \$64.6200 APPOINTED NO 06/27/20 740 KRIMER ELIZABET 51221 \$64.9800 APPOINTED NO 06/27/20 740 KRIMER YANA 51221 \$64.6200	KRAMER	YEHUDIS		51221	\$58.7400	APPOINTED	NO	06/27/20	740
KRAVETS VICTORIA 51221 \$64.9800 APPOINTED NO 06/27/20 740 KREBS CARRIE P 51221 \$64.9800 APPOINTED NO 06/27/20 740 KREBS CARRIE P 51221 \$64.9800 APPOINTED NO 06/27/20 740 KREINDLER JASON 51222 \$64.9800 APPOINTED NO 06/27/20 740 KREMER LARISA 51221 \$64.9800 APPOINTED NO 06/27/20 740 KREMIN JAMIE 51221 \$64.9800 APPOINTED NO 06/27/20 740 KRESSEL CHRISTIN 51221 \$64.9800 APPOINTED NO 06/27/20 740 KRIKRIS ELIZABET 51221 \$64.9800 APPOINTED NO 06/27/20 740 KRIMER YAM 51221 \$64.9800 APPOINTED NO 06/27/20 740 KRIMER YAM 51221 \$64.9800	KRASE	KAREN	R	51221	\$64.9800	APPOINTED	NO	06/27/20	740
KREBS CARRIE P 51221 \$64.9800 APPOINTED NO 06/27/20 740 KREINDLER JASON 51221 \$64.9800 APPOINTED NO 06/27/20 740 KREMER LARISA 51221 \$63.5200 APPOINTED NO 06/27/20 740 KREMIN JAMIE 51221 \$63.5200 APPOINTED NO 06/27/20 740 KREMIN JAMIE 51221 \$64.9800 APPOINTED NO 06/27/20 740 KRESSEL CHRISTIN 51221 \$64.6200 APPOINTED NO 06/27/20 740 KRIKRIS ELIZABET 51221 \$64.6200 APPOINTED NO 06/27/20 740 KRIMER YAMA 51221 \$64.6200 APPOINTED NO 06/27/20 740 KRIMER YAMA 51221 \$64.6200 APPOINTED NO 06/27/20 740 KROHN ALIZA 51221 \$58.7400 APPOINTED	KRAUSZ	FAYE		51221	\$60.3300	APPOINTED	YES	06/27/20	740
KREBS CARRIE P 51221 \$64.9800 APPOINTED NO 06/27/20 740 KREINDLER JASON 51222 \$64.9800 APPOINTED NO 06/27/20 740 KREMER LARISA 51221 \$63.5200 APPOINTED NO 06/27/20 740 KREMIN JAMIE 51221 \$63.5200 APPOINTED NO 06/27/20 740 KREMIN JAMIE 51221 \$64.9800 APPOINTED NO 06/27/20 740 KRESSEL CHRISTIN 51221 \$64.6200 APPOINTED NO 06/27/20 740 KRIKRIS ELIZABET 51221 \$64.6200 APPOINTED NO 06/27/20 740 KRIMER YAMA 51221 \$64.9800 APPOINTED NO 06/27/20 740 KRIMER YAMA 51221 \$64.5200 APPOINTED NO 06/27/20 740 KROHN ALIZA 51221 \$58.7400 APPOINTED	KRAVETS	VICTORIA		51221	\$64.9800	APPOINTED	NO	06/27/20	740
KREINDLER JASON 51222 \$64.9800 APPOINTED NO 06/27/20 740 KREMER LARISA 51221 \$53.5200 APPOINTED NO 06/27/20 740 KREMIN JAMIE 51221 \$54.9800 APPOINTED NO 06/27/20 740 KREMIN JAMIE 51221 \$64.9800 APPOINTED NO 06/27/20 740 KRESSEL CHRISTIN 51221 \$64.9800 APPOINTED NO 06/27/20 740 KRIKRIS ELIZABET 51221 \$64.9800 APPOINTED NO 06/27/20 740 KRIMER YANA 51221 \$64.9800 APPOINTED NO 06/27/20 740 KRIMER YANA 51221 \$64.9800 APPOINTED NO 06/27/20 740 KRIMER YANA 51222 \$58.7400 APPOINTED NO 06/27/20 740	KREBS	CARRIE	Ρ	51221	\$64.9800	APPOINTED	NO		740
KREMER LARISA 51221 \$63.5200 APPOINTED NO 06/27/20 740 KREMIN JAMIE 51221 \$64.9800 APPOINTED NO 06/27/20 740 KRESMIN JAMIE 51221 \$64.9800 APPOINTED NO 06/27/20 740 KRESSEL CHRISTIN 51221 \$64.9800 APPOINTED NO 06/27/20 740 KRIKRIS ELIZABET 51221 \$64.9800 APPOINTED NO 06/27/20 740 KRIMER YANA 51221 \$64.6200 APPOINTED NO 06/27/20 740 KRIMER YANA 51221 \$64.6200 APPOINTED NO 06/27/20 740 KROHN ALIZA M 51222 \$58.7400 APPOINTED NO 06/27/20 740	KREINDLER	JASON		51222	\$64.9800	APPOINTED	NO		740
KREMIN JAMIE 51221 \$64.9800 APPOINTED NO 06/27/20 740 KRESSEL CHRISTIN 51221 \$64.9800 APPOINTED NO 06/27/20 740 KRESSEL CHRISTIN 51221 \$64.9800 APPOINTED NO 06/27/20 740 KRIKRIS ELIZABET 51221 \$64.9800 APPOINTED NO 06/27/20 740 KRIMER YAM 51221 \$64.5000 APPOINTED NO 06/27/20 740 KROHN ALIZA M 51222 \$58.7400 APPOINTED NO 06/27/20 740				51221		APPOINTED	NO		
KRESSEL CHRISTIN 51221 \$64.6200 APPOINTED NO 06/27/20 740 KRIKRIS ELIZABET 51221 \$64.9800 APPOINTED NO 06/27/20 740 KRIKRIS ELIZABET 51221 \$64.9800 APPOINTED NO 06/27/20 740 KRIMER YANA 51221 \$64.5200 APPOINTED NO 06/27/20 740 KROHN ALIZA M 51222 \$58.7400 APPOINTED VES 06/27/20 740									
KRIKRIS ELIZABET 51221 \$64.9800 APPOINTED NO 06/27/20 740 KRIMER YANA 51221 \$64.6200 APPOINTED NO 06/27/20 740 KROHN ALIZA M 51222 \$58.7400 APPOINTED VE 06/27/20 740							NO		
KRIMER YANA 51221 \$64.6200 APPOINTED NO 06/27/20 740 KROHN ALIZA M 51222 \$58.7400 APPOINTED YES 06/27/20 740									
KROHN ALIZA M 51222 \$58.7400 APPOINTED YES 06/27/20 740									
			м						
			Ũ		40110200			,, 20	

DEPARTMENT OF EDUCATION ADMIN FOR PERIOD ENDING 07/24/20

			TITLE					
NAME			NUM	SALARY	ACTION	PROV	EFF DATE	AGENCY
KRUP	JONATHAN		51222	\$64.9800	APPOINTED	NO	06/27/20	740
KRUP	RENEE	A	51221	\$64.9800	APPOINTED	NO	06/27/20	740
KUCHARSKY	DANA		51221	\$64.9800	APPOINTED	NO	06/27/20	740
KUDLACKOVA	JANA		50910	\$58.1500	APPOINTED	YES	06/27/20	740
KUDLIK	ANNA		51221	\$64.9800	APPOINTED	NO	06/27/20	740
KUHN	KIMBERLY	N	51221	\$64.6200	APPOINTED	NO	06/27/20	740
KUHN	LAURA	Е	51221	\$58.7400	APPOINTED	YES	06/27/20	740
KUIZON	KARLO		51221	\$64.9800	APPOINTED	NO	06/27/20	740

LATE NOTICE

COMMUNITY BOARDS

PUBLIC HEARINGS

Manhattan Community Board No. 6—Public Hearing on Capital and Expense Budget for FY 2022, will take place on Monday, September 14th, 2020, through Zoom. Please see the Board website for details on how to join the meeting through Zoom.