

THE CITY RECORD

Official Journal of The City of New York

THE CITY RECORD U.S.P.S.0114-660
Printed on paper containing 30% post-consumer material

Price: \$4.00

VOLUME CXLVII NUMBER 51

TABLE	\mathbf{OF}	CON	TE	NTS
-------	---------------	-----	----	-----

PUBLIC HEARINGS AND MEETINGS
Board Meetings
City Planning Commission
City University
Citywide Administrative Services 1479
Civic Engagement Commission 1480
Community Boards
Board of Education Retirement System 1480
Employees' Retirement System 1480
New York City Fire Pension Fund 1483
Housing Authority
Independent Budget Office
Office of Labor Relations
Landmarks Preservation Commission 1483
Board of Standards and Appeals 1483
Transportation
COURT NOTICES
Lower Manhattan Development Corporation 1485
Lower Manhattan Development Corporation 1486 PROPERTY DISPOSITION
Lower Manhattan Development Corporation 1486 PROPERTY DISPOSITION Citywide Administrative Services
Lower Manhattan Development Corporation . 1488 PROPERTY DISPOSITION Citywide Administrative Services
Lower Manhattan Development Corporation 1486 PROPERTY DISPOSITION Citywide Administrative Services
Lower Manhattan Development Corporation . 1488 PROPERTY DISPOSITION Citywide Administrative Services
Lower Manhattan Development Corporation . 1488 PROPERTY DISPOSITION Citywide Administrative Services
Lower Manhattan Development Corporation . 1486 PROPERTY DISPOSITION Citywide Administrative Services 1486 Office of Citywide Procurement 1486 Housing Preservation and Development 1486 PROCUREMENT Administration for Children's Services
Lower Manhattan Development Corporation . 1486 PROPERTY DISPOSITION Citywide Administrative Services
Lower Manhattan Development Corporation . 1486 PROPERTY DISPOSITION Citywide Administrative Services
Lower Manhattan Development Corporation . 1486 PROPERTY DISPOSITION Citywide Administrative Services
Lower Manhattan Development Corporation . 1486 PROPERTY DISPOSITION Citywide Administrative Services
Lower Manhattan Development Corporation . 1486 PROPERTY DISPOSITION Citywide Administrative Services

Agency Chief Contracting Office	1488
Professional Contracts	1489
Environmental Protection	1489
Purchasing Management	1489
Finance	1489
Housing Authority	1489
Procurement	1489
Mayor's Fund to Advance New York City	1490
Programs and Policy	1490
Parks and Recreation	1490
Revenue	1490
Transportation	1490
Cityscape and Franchises	1490
Traffic	149
Trust for Governors Island	149
Real Estate	149
CONTRACT AWARD HEARINGS	
Environmental Protection	
Mayor's Office of Criminal justice	149
	110.
AGENCY RULES	1.400
Fire Department	1492
Transportation	1494
SPECIAL MATERIALS	
Comptroller	1494
Housing Preservation and Development	1498
Landmarks Preservation Commission	1496
Changes in Personnel	150
LATE NOTICE	
Citywide Administrative Services	1503
Office of Citywide Procurement	1503
Correction	1503
Small Business Services	1504
Votorona' Sarrigos	

THE CITY RECORD

BILL DE BLASIO

Mayor

LISETTE CAMILO

Commissioner, Department of Citywide Administrative Services

JANAE C. FERREIRA

Assistant Editor, The City Record

Published Monday through Friday except legal holidays by the New York City Department of Citywide Administrative Services under Authority of Section 1066 of the New York City Charter.

Subscription \$500 a year, \$4.00 daily (\$5.00 by mail). Periodicals Postage Paid at New York, NY POSTMASTER: Send address changes to THE CITY RECORD, 1 Centre Street, 17th Floor, New York, NY 10007-1602

Editorial Office/Subscription Changes: The City Record, 1 Centre Street, 17th Floor, New York, NY 10007-1602 (212) 386-0055

Visit The New City Record Online (CROL) at www.nyc.gov/cityrecord for a searchable database of all notices published in the City Record.

PUBLIC HEARINGS AND MEETINGS

See Also: Procurement; Agency Rules

BOARD MEETINGS

■ MEETING

City Planning Commission

Meets in Spector Hall, 22 Reade Street, New York, NY 10007, twice monthly on Wednesday, at 10:00~A.M., unless otherwise ordered by the Commission.

City Council

Meets by Charter twice a month in Councilman's Chamber, City Hall, Manhattan, NY 10007, at 1:30 P.M.

Contract Áwards Públic Hearing

Meets in Spector Hall, 22 Reade Street, Main Floor, Manhattan, weekly, on Thursday, commencing 10:00 A.M., and other days, times and location as warranted.

Civilian Complaint Review Board

Generally meets at 10:00 A.M. on the second Wednesday of each month at 40 Rector Street, 2nd Floor, New York, NY 10006. Visit http://www.nyc.gov/html/ccrb/html/meeting.html for additional information and scheduling changes.

Design Commission

Meets at City Hall, Third Floor, New York, NY 10007. For meeting schedule, please visit nyc.gov/designcommission or call (212) 788-3071.

Department of Education

Meets in the Hall of the Board for a monthly business meeting on the Third Wednesday, of each month at 6:00 P.M. The Annual Meeting is held on the first Tuesday of July at 10:00 A.M.

Board of Elections

32 Broadway, 7th Floor, New York, NY 10004, on Tuesday, at 1:30 P.M. and at the call of the Commissioner.

Environmental Control Board

Meets at 100 Church Street, 12th Floor, Training Room #143, New York, NY 10007 at 9:15 A.M. once a month at the call of the Chairman.

Board of Health

Meets at Gotham Center, 42-09 28th Street, Long Island City, NY 11101, at 10:00 A.M., quarterly or at the call of the Chairman.

Health Insurance Board

Meets in Room 530, Municipal Building, Manhattan, NY 10007, at the call of the Chairman.

Board of Higher Education

Meets at 535 East 80th Street, Manhattan, NY 10021, at 5:30 P.M., on fourth Monday in January, February, March, April, June, September, October, November and December. Annual meeting held on fourth Monday in May.

Citywide Administrative Services

Division of Citywide Personnel Services will hold hearings as needed in Room 2203, 2 Washington Street, New York, NY 10004.

Commission on Human Rights

Meets on 10th Floor in the Commission's Central Office, 40 Rector Street, New York, NY 10006, on the fourth Wednesday of each month, at 8:00 A.M.

In Rem Foreclosure Release Board

Meets in Spector Hall, 22 Reade Street, Main Floor, Manhattan, Monthly on Tuesdays, commencing 10:00 A.M., and other days, times and location as warranted.

Franchise and Concession Review Committee

Meets in Spector Hall, 22 Reade Street, Main Floor, and other days, times and location as warranted.

Real Property Acquisition and Disposition

Meets in Spector Hall, 22 Reade Street, Main Floor, Manhattan, bi-weekly, on Wednesdays, commencing 10:00 A.M., and other days, times and location as warranted.

Landmarks Preservation Commission

Meets in the Hearing Room, Municipal Building, 9th Floor North, 1 Centre Street in Manhattan on approximately three Tuesday's each month, commencing at 9:30 A.M. unless otherwise noticed by the Commission. For current meeting dates, times and agendas, please visit our website at www.nyc.gov/landmarks.

Employees' Retirement System

Meets in the Boardroom, 22nd Floor, 335 Adams Street, Brooklyn, NY 11201, at 9:30 A.M., on the third Thursday of each month, at the call of the Chairman.

Housing Authority

Board Meetings of the New York City Housing Authority are scheduled for the last Wednesday of each month (except August) at 10:00 A.M. in the Board Room on the 12th Floor of 250 Broadway, New York, NY 10007 (unless otherwise noted). Any changes to the schedule will be posted here and on NYCHA's website at http://www.nyc.gov/html/nycha/html/about/boardmeeting_schedule.shtml to the extent practicable at a reasonable time before the meeting. For additional information, please visit NYCHA's website or contact (212) 306-6088.

Parole Commission

Meets at its office, 100 Centre Street, Manhattan, NY 10013, on Thursday, at 10:30 A.M.

Board of Revision of Awards

Meets in Room 603, Municipal Building, Manhattan, NY 10007, at the call of the Chairman.

Board of Standards and Appeals

Meets at 40 Rector Street, 6th Floor, Hearing Room "E" on Tuesdays at 10:00 A.M. Review Sessions begin at 9:30 A.M. and are customarily held on Mondays preceding a Tuesday public hearing in the BSA conference room on the 9th Floor of 40 Rector Street. For changes in the schedule, or additional information, please call the Application Desk at (212) 513-4670 or consult the bulletin board at the Board's Offices, at 40 Rector Street, 9th Floor.

Tax Commission

Meets in Room 936, Municipal Building, Manhattan, NY 10007, each month at the call of the President. Manhattan, monthly on Wednesdays, commencing 2:30 P.M.

CITY PLANNING COMMISSION

■ PUBLIC HEARINGS

NOTICE IS HEREBY GIVEN that resolutions have been adopted by the City Planning Commission, scheduling a public hearing on the following matters, to be held, at NYC City Planning Commission, Hearing Room, Lower Concourse, 120 Broadway, New York, NY, on Wednesday, March 18, 2020, at 10:00 A.M.

CITYWIDE

No. 1

$\begin{array}{ccc} RIKERS \ ISLAND \ PUBLIC \ PLACE \ MAPPING \\ \text{CITYWIDE} & \text{C 200143 MMY} \end{array}$

IN THE MATTER OF an application submitted by the New York City Department of Correction, The Mayor's Office of Criminal Justice and New York City Council Speaker Corey Johnson, pursuant to Sections 197-c and 199 of the New York City Charter, for an amendment to the City Map involving:

• the establishment of Public Place on Rikers Island within the area bounded by the U.S. Pierhead and Bulkhead line;

in accordance with Map No. C.P.C. 200143 MMY, dated November 27, 2019 and signed by the Director of the Department of City Planning.

BOROUGH OF QUEENS Nos. 2 & 3 SPECIAL FLUSHING WATERFRONT DISTRICT No. 2

CD 7 C 200033 ZMQ

IN THE MATTER OF an application submitted by FWRA LLC, pursuant to Sections 197-c and 201 of the New York City Charter, for the amendment of the Zoning Map, Section Nos. 10a and 10b:

- 1. changing from a C4-2 District to an M1-2/R7-1 District, property bounded by a line 425 feet southerly of Northern Boulevard, College Point Boulevard, a line perpendicular to the westerly street line of College Point Boulevard distant 845 feet southerly (as measured along the street line) from the point of intersection of the westerly street line of College Point Boulevard and the southerly street line of Northern Boulevard, a line passing through a point distant 200 feet westerly of College Point Boulevard on the last named course and proceeding northwesterly at an angle of 125 degrees to said named course, and the U.S. Pierhead and Bulkhead line;
- changing from an M3-1 District to an M1-2/R7-1 District, property bounded by the westerly prolongation of the northerly street line of 36th Avenue, College Point Boulevard, a line 425 feet southerly of Northern Boulevard, and the U.S. Pierhead and Bulkhead line; and
- 3. establishing a Special Flushing Waterfront District (FW), bounded by the westerly prolongation of the northerly street line of 36th Avenue, College Point Boulevard, 39th Avenue, Janet Place, Roosevelt Avenue, College Point Boulevard, the northerly street line of 40th Road and its northeasterly and south westerly prolongations, a line passing through a point distant 891.29 feet southwesterly of College Point Boulevard on the last named course and proceeding northwesterly at an angle of 127 degrees 12 minutes and 20 seconds to said named course, the easterly boundary line of a park, and the U.S. Pierhead and Bulkhead line;

as shown on a diagram (for illustrative purposes only), dated December 16, 2019, and subject to the conditions of CEQR Declaration E-557.

No. 3

CD 7 N 200034 ZRQ

IN THE MATTER OF an application submitted by FWRA LLC, pursuant to Section 201 of the New York City Charter, for an amendment of the Zoning Resolution of the City of New York, establishing the Special Flushing Waterfront District (creating Article XII, Chapter 7) and modifying related Sections, including APPENDIX F (Inclusionary Housing designated areas and Mandatory Inclusionary Housing areas).

Matter <u>underlined</u> is new, to be added;

Matter struck out is to be deleted;

Matter within # # is defined in Section 12-10;

* * indicates where unchanged text appears in the Zoning Resolution

ARTICLE I GENERAL PROVISIONS

Chapter 1 Title, Establishment of Controls and Interpretation of Regulations * * * *

11-122 Districts established

In order to carry out the purposes and provisions of this Resolution, the following districts are hereby established:

Special Purpose Districts

* *

Establishment of the Special Enhanced Commercial District

In order to carry out the special purposes of this Resolution as set forth in Article XIII, Chapter 2, the #Special Enhanced Commercial District# is hereby established.

Establishment of the Special Flushing Waterfront District

In order to carry out the special purposes of this Resolution as set forth in Article XII, Chapter 7, the #Special Flushing Waterfront District# is hereby established.

Establishment of the Special Forest Hills District

* * *

Chapter 2 Construction of Language and Definitions

* * *

12-10 DEFINITIONS

Special Enhanced Commercial District

The "Special Enhanced Commercial District" is a Special Purpose District designated by the letters "EC" in which special regulations set forth in Article XIII, Chapter 2, apply.

Special Flushing Waterfront District

The "Special Flushing Waterfront District" is a Special Purpose District designated by the letters "FW" in which special regulations set forth in Article XII, Chapter 7, apply.

Special Forest Hills District

The "Special Forest Hills District" is a Special Purpose District designated by the letters "FH" in which special regulations set forth in Article VIII, Chapter 6, apply.

Chapter 4 Sidewalk Cafe Regulations

14-40 AREA ELIGIBILITY FOR SIDEWALK CAFES

14-44 Special Zoning Districts Where Certain Sidewalk Cafes Are Permitted

#Enclosed# or #unenclosed sidewalk cafes# shall be permitted, as indicated, in the following special zoning districts, where allowed by the underlying zoning. #Small sidewalk cafes#, however, may be located on #streets# or portions of #streets# within special zoning districts, pursuant to the provisions of Section 14-43 (Locations Where Only Small Sidewalk Cafes Are Permitted).

#Unenclosed Queens #Enclosed Sidewalk Cafe# Sidewalk Cafe# Downtown Far Rockaway District No Yes Yes No Downtown Jamaica District Flushing Waterfront District No Yes Forest Hills District¹ No Yes Yes Long Island City Mixed Use No Southern Hunters Point District No Yes

ARTICLE II RESIDENCE DISTRICT REGULATIONS

No

* *

Yes

Chapter 3 Residence Bulk Regulations in Residence Districts

23-011 Quality Housing

Willets Point District

R6 R7 R8 R9 R10

- (c) In the districts indicated without a letter suffix, the optional Quality Housing #bulk# regulations permitted as an alternative, pursuant to paragraph (b) of this Section, shall not apply to:
 - (1) Article VII, Chapter 8 (Special Regulations Applying to Large Scale Residential Developments);
 - (2) Special Purpose Districts

However, such optional Quality Housing #bulk# regulations are permitted as an alternative to apply in the following Special Purpose Districts:

#Special East Harlem Corridors District#;

#Special Flushing Waterfront District#;

#Special Grand Concourse Preservation District#;

ARTICLE VI Special Regulations Applicable to Certain Areas

Chapter 2 Special Regulations Applying in the Waterfront Area

10

WATERFRONT ACCESS PLANS

* * :

62-95 Borough of Queens

The following Waterfront Access Plans are hereby established within the Borough of Queens. All applicable provisions of Article VI, Chapter 2, remain in effect within the areas delineated by such plans, except as expressly set forth otherwise in the plans:

- Q-1: Northern Hunters Point, as set forth in Section 62-951
- Q-2: Flushing Waterfront, in the #Special Flushing Waterfront

 District, as set forth in Section 62-952 127-50 (Flushing

 Waterfront Access Plan)
- Q-3: Newtown Creek, in the #Special Southern Hunters Point District#, as set forth in Section 125-46 (Newtown Creek Waterfront Access Plan).

62 - 952

Waterfront Access Plan Q-2: Downtown Flushing

[NOTE: existing provisions moved to Section 127-50]

* * *

ARTICLE XII

SPECIAL PURPOSE DISTRICTS

Chapter 7

Special Flushing Waterfront District

[All text in this Chapter is new text]

127-00 GENERAL PURPOSES

The "Special Flushing Waterfront District" established in this Resolution is designed to promote and protect public health, safety and general welfare. These general goals include, among others, the following specific purposes:

- (a) to enhance neighborhood economic diversity by broadening the range of housing choices for residents of varied incomes;
- (b) to create a lively and attractive built environment that will provide amenities and services for the use and enjoyment of area residents, workers and visitors;
- (c) to encourage well-designed development that complements the pedestrian experience and enhances the built character of the neighborhood:
- (d) to establish and maintain physical and visual public access to and along Flushing Creek;
- (f) to make use of the waterfront by providing public access via private street network, direct connections to the water and to promote coordinated redevelopment of the area in a manner consistent with waterfront access and internal circulation within the Special District; and
- (g) to promote the most desirable use of land and building development in accordance with the District Plan for Downtown Flushing and thus conserve the value of land and buildings and thereby improve the City's tax revenues.

127-01 General Provisions

The provisions of this Chapter shall apply within the #Special Flushing Waterfront District#. The regulations of all other Chapters of this Resolution are applicable, except as superseded, supplemented or modified by the provisions of this Chapter. In the event of a conflict between the provisions of this Chapter and other regulations of this Resolution, the provisions of this Chapter shall control unless expressly stated otherwise.

<u>127-02</u> District Plan and Maps

In order to carry out the purposes and provisions of this Chapter, district maps are located in the Appendix to this Chapter and are hereby incorporated and made an integral part of this Resolution. They are incorporated for the purpose of specifying locations where special regulations and requirements, as set forth in the text of this Chapter, apply.

Map 1: Special Flushing Waterfront District and Subdistricts

Map 2: Publicly Accessible Private Street Network

Map 3: Requirements Along Street Frontages

Map 4: Waterfront Access Plan: Parcel Designation

Map 5: Waterfront Access Plan: Visual Corridors

Map 6: Waterfront Access Plan: Public Access Areas

Map 7: Waterfront Access Plan: Phase I Waterfront Public Access

Improvements

Map 8: Waterfront Access Plan: Phase II Waterfront Public Access

Improvements

127-03 Subdistricts

In order to carry out the provisions of this Chapter, three subdistricts, Subdistrict A, Subdistrict B and Subdistrict C, are established.

The location and boundaries of these subdistricts are shown on Map 1 (Special Flushing Waterfront District and Subdistricts) in the Appendix to this Chapter.

127-04 Definitions

For purposes of this Chapter, matter in italics is defined in Section 12-10 and within this Section, except where explicitly stated otherwise in individual provisions in this Chapter.

Conceptual plan

A "conceptual plan" is a plan that sets forth the proposed final design, in compliance with the requirements of Section 127-421 (Requirements for publicly accessible private streets), for the remaining portions of the "publicly accessible private street" or "upland connection" certified pursuant to paragraph (b)(1)(i) of Section 127-422 (Certification for publicly accessible private streets), or paragraph (a)(1)(i) of Section 127-542 (Supplemental provisions), respectively. The plan shall include the proposed location, dimensions and grading for such remaining portions on adjoining "zoning lots" and shall be considered by the Chairperson of the City Planning Commission in reviewing the proposed "final site plan" for such remaining portions, if and when they become the subject of a certification pursuant to paragraph (b)(2) of Section 127-422 or paragraph (a)(2) of Section 127-542.

Final site plan

A "final site plan" is a plan that specifies the final design for the location, dimensions, and grading of all or portions of the #publicly accessible private streets# or #upland connection# that are the subject of a certification pursuant to paragraphs (a) or (b) of Section 127-422 or paragraphs (a)(1) or (a)(2) of Section 127-542. Where applicable, the design of such plan shall be consistent with any #conceptual plan# for the same portion of the #publicly accessible private street# or #upland connection# and, once certified and implemented in accordance with paragraph (b) of Section 127-422 or paragraph (a) of Section 127-542, such plan shall supersede any #interim plan# for the same portion of a #publicly accessible private street# or #upland connection#.

Interim site plan

An "interim site plan" is a plan that specifies, for an interim period, the design for the location, dimensions, and grading of portions of the "publicly accessible private street" or "upland connection" that are the subject of a certification pursuant to paragraph (b)(1) of Section 127-422 or paragraph (a)(1) of Section 127-542 and located on the applicant's #zoning lot." A design for an interim period is necessary where it is not feasible to implement the final design for such portions until build-out of the remaining portions of the #publicly accessible private street or "upland connection" occurs. Such "interim site plan", once certified, shall remain in effect until implementation of the "final site plan" in accordance with paragraph (b) of Section 127-422 or paragraph (a) of Section 127-542, at which time the certified "final site plan" shall supersede the "interim site plan".

Publicly accessible private street

A "publicly accessible private street" is a way specified on Map 2 in the Appendix to this Chapter that functions as a #street# for the purposes of general public use, including vehicular and pedestrian traffic, and is open and unobstructed from its ground level to the sky, except by streetscape elements required or permitted by the provisions of this Chapter.

127-05 Applicability of District Regulations

127-051

Applicability of the Quality Housing Program

Within Subdistrict A and Subdistrict B, any #building# containing #residences#, or any #building# containing #long-term care facilities# or philanthropic or non-profit institutions with sleeping accommodations, shall be #developed# or #enlarged# in accordance with the Quality Housing Program and the regulations of Article II. Chapter 8 (Quality Housing) shall apply. The #bulk# regulations of this Chapter shall be considered the applicable #bulk# regulations for #Quality Housing buildings#.

127-052

Applicability of the Inclusionary Housing Program

For the purposes of applying the Inclusionary Housing Program provisions set forth in Sections 23-154 and 23-90, #Mandatory Inclusionary Housing areas# within the #Special Flushing Waterfront District# are shown in APPENDIX F (Inclusionary Housing Designated Areas and Mandatory Inclusionary Housing Areas) of this Resolution.

127-053

Applicability of Article VI, Chapter 1

The provisions of Article VI, Chapter I (Special Regulations Applying Around Major Airports) shall apply, except as modified in accordance with the provisions of this Chapter.

127-054

Applicability of Article VI, Chapter 2

The provisions of Article VI, Chapter 2 (Special Regulations Applying in the Waterfront Area) shall apply in all #waterfront areas#, except as modified in accordance with the provisions of this Chapter.

127-055

Applicability of Article VI, Chapter 4

The provisions of Article VI, Chapter 4 (Special Regulations Applying in Flood Hazard Areas) shall apply. In the event of a conflict between the provisions of this Chapter and Article VI, Chapter 4, the provisions of Article VI, Chapter 4 shall control.

127-056

Applicability of Article XII, Chapter 3

In M1 Districts paired with a #Residence District#, the special #use#, #bulk# and parking and loading provisions of Article XII, Chapter 3 (Special Mixed Use District) shall apply, except as modified by the provisions of this Chapter, and shall supplement or supersede the provisions of the designated #Residence District# or M1 District, as applicable.

<u>127-10</u>

SPECIAL USE REGULATIONS

Within the #Special Flushing Waterfront District#, the #use# regulations of the underlying zoning districts and of Article VI, Chapter 2 (Special Regulations Applying in the Waterfront Area), and Article XII, Chapter 3 (Special Mixed Use District), shall apply, except as modified by the provisions of this Section, inclusive.

127-11

Location of Residential Use Within Buildings

The provisions of Section 32-422 (Location of floors occupied by commercial uses) shall be modified to permit #dwelling units# on the same #story# as a #commercial use# provided no access exists between such #uses# at any level containing #dwelling units# and provided no #commercial uses# are located directly over any #dwelling units#. However, such #commercial uses# may be located over #dwelling units# by authorization of the City Planning Commission upon a finding that sufficient separation of #residential uses# from #commercial uses# exists within the #building#.

127-12

Physical Culture or Health Establishments

The provisions of Section 73-36 (Physical Culture or Health Establishments) shall not apply. In lieu thereof, #physical culture or health establishments# shall be permitted as-of-right. For the purposes of applying the underlying regulations to such #use#, a #physical culture or health establishment# shall be considered a Use Group 9 #use# and shall be within parking requirement category B.

127-13

Sign Regulations

For M1 Districts paired with a #Residence District#, the provisions regulating #signs# in C4 Districts, as set forth in Section 32-60 (SIGN REGULATIONS), inclusive, shall apply for any #signs#.

127-20 SPECIAL BULK REGULATIONS

For the purpose of applying the #bulk# regulations of this Section, inclusive, Subdistricts A, B and C, as shown on Map 1 in the Appendix to this Chapter, shall be considered #waterfront blocks#.

Within Subdistricts A and B, the applicable #bulk# regulations of the underlying districts and of Article VI, Chapter 2 (Special Regulations Applying in the Waterfront Area), and Article XII, Chapter 3 (Special Mixed Use District), shall apply, except as modified by the provisions of this Section, inclusive.

Within Subdistrict C, the applicable #bulk# regulations of the underlying districts and of Article VI, Chapter 2 shall apply.

All #upland connections#, #visual corridors#, #shore public walkways# and #publicly accessible private streets#, shall be considered #streets# and their boundaries shall be considered #street lines# for the purposes of applying all #bulk# regulations, except that such #streets# shall not subdivide a #zoning lot#. Furthermore, such #streets# shall be considered part of the #zoning lot# for the purpose of applying the #floor area# regulations of this Section, inclusive.

<u>127-21</u> <u>Special Floor Area Regulations</u>

The #floor area# provisions of Section 62-32 (Maximum Floor Area Ratio and Lot Coverage on Waterfront Blocks) and applicable regulations shall apply except as modified in this Section, inclusive.

- (a) Floor space for accessory off-street parking
 The #floor area# of a #building# shall not include floor space used
 - for #accessory# off-street parking spaces provided in any #story# located not more than 33 feet above the height of the #base plane#.
- (b) Special floor area regulations for mixed use districts

For M1 Districts paired with a #Residence District#, located inside a #Mandatory Inclusionary Housing area#, the applicable maximum #floor area ratio# provisions of paragraph (d) of Section 23-154 (Inclusionary Housing) or Section 23-155 (Affordable independent residences for seniors) shall apply to all #residential uses#. In addition, the maximum #floor area ratio# shall be 4.8 for #community facility uses#, 3.0 for #commercial uses# and 3.0 for #manufacturing uses#.

127-22 Special Yard Regulations

On #waterfront zoning lots#, the #waterfront yard# provisions of Section 62-33 (Special Yard Regulations on Waterfront Blocks) and grading requirements of paragraph (a) of Section 64-82 (Modification of Waterfront Regulations Relating to Level of Yards, Visual Corridors and the Ground Floor) shall apply, except as modified as follows:

- (a) for all #waterfront zoning lots#, as defined in Section
 62-11 (Definitions), whose #developments# are comprised
 #predominantly#, as defined in Section 62-11, of #uses# in Use
 Groups 16, 17 and 18, a #waterfront yard#, as also defined in
 Section 62-11, shall be provided in accordance with the provisions
 of Section 62-332 (Rear yards and waterfront yards); and
- (b) the grading requirements of paragraph (a) of Section 64-82 may be modified pursuant to a certification by the Chairperson of the City Planning Commission as set forth in Section 127-61 (Certification for Interim Grading Conditions).

On #zoning lots# that are not #waterfront zoning lots#, no #yard# regulations shall apply.

<u>127-23</u>

Special Height and Setback Regulations

The height and setback provisions of paragraphs (a)(4) of Section 62-341 (Developments on land and platforms) shall apply except as modified in Section 127-231 (Permitted obstructions). The remaining provisions of Section 62-341 shall be superseded by the provisions of this Section, inclusive.

The height of all #buildings or other structures# shall be measured from the #base plane#, except where modified by specific provisions of this Section, inclusive, or by the provisions of Article VI, Chapter 4.

Sidewalk widenings shall be provided along specified #street# frontages and at specified depths as set forth on Map 3 (Requirements Along Street Frontages) in the Appendix to this Chapter. Such sidewalk widening shall be improved to Department of Transportation standards for sidewalks, and be at the same level as the adjoining sidewalk.

127-231 Permitted obstructions

The permitted obstruction provisions of paragraph (a)(4) of Section 62-341 (Developments on land and platforms) shall be modified as follows:

- (a) the dormer provisions of paragraph (a)(4)(i) of Section 62-341 shall be modified pursuant to the provisions of paragraph (c)(1) of Section 127-233 (Base heights and setback regulations);
- (b) the penthouse regulations of paragraph (a)(4)(ii) of Section 62-341 shall not apply; and
- (c) the maximum height of any permitted obstructions shall be determined in accordance with the provisions of Article VI, Chapter 1 (Special Regulations Applying Around Major Airports), except where modified by certification of the Chairperson of the City Planning Commission pursuant to Section 127-236 (Certification to modify maximum height of building or other structure).

127-232 Street wall location regulations

Along #street# frontages where a sidewalk widening is required pursuant to Map 3 in the Appendix to this Chapter, the #street wall# location requirements of this Section shall apply from the interior boundary of such sidewalk widening.

(a) Along primary #street# frontages

Along primary #street# frontages, as shown on Map 3, at least 60 percent of the #aggregate width of street walls# shall be located within eight feet of the #street line# and rise to at least the minimum base height as specified in Section 127-233 (Base heights and setback regulations), or the height of the building, whichever is lower. The remaining #aggregate width of street walls# may be located either within eight feet of the #street line# or beyond eight feet of the #street line#. The requirements of this paragraph shall not apply to the portion of a #building# adjacent to the major portion of a publicly accessible area, as specified in Section 127-43 (Publicly Accessible Area).

(b) Along secondary #street# frontages

Along secondary #street# frontages, as shown on Map 3, #street walls# may be located at any distance from the #street line#.

(c) Along all #street# frontages

Along both primary and secondary #street# frontages, recesses shall be permitted at the ground floor level as follows:

- (1) recesses up to three feet in depth from the #street wall# shall be permitted at any distance from the #street line# to provide access to the #building#; and
- (2) recesses that exceed a depth of three feet from the #street wall# shall be permitted, provided that such recesses are not deeper than 10 feet and have a height of at least 15 feet, as measured from the adjacent sidewalk level to the ceiling of such ground floor recess.

127-233 Base heights and setback regulations

(a) Along primary #street# frontages

Along primary #street# frontages, as shown on Map 3 (Requirements Along Street Frontages) in the Appendix to this Chapter, the following shall apply:

- (1) The minimum base height shall be 25 feet, or two #stories#, whichever is lower, and the maximum base height shall be 105 feet along College Point Boulevard and 75 feet along all other primary #street# frontages.
- (2) Along Type 1 primary #street# frontages, at a height not lower than the minimum base height nor higher than the maximum base height, a setback with a minimum depth of 10 feet, as measured from the #street wall#, shall be provided, except that:
 - (i) the depth of such required setback may be reduced in accordance with the provisions of paragraph (c)(2) of Section 23-662 (Maximum height of buildings and setback regulations). However, where a sidewalk widening is required pursuant to this Section, as indicated on Map 4 (Waterfront Access Plan: Parcel Designation), the minimum depth of the required setback above the maximum base height may be reduced to five feet, as measured from the #street wall#; and
 - (ii) the depth of such setbacks may include the depth of recesses or #outer courts# in the #street wall# of the #building# base, provided that the aggregate width of any such recessed portion of a #street wall# with a setback of less than seven feet, as applicable, does not exceed 40 percent of the #aggregate width of street wall# at any level.
- (3) Along Type 2 primary #street# frontages, a #building# may rise without any setback above the maximum base height.
- (b) Along secondary #street# frontages

Along secondary #street# frontages, as shown on Map 3, the following shall apply:

- (1) Along the #shore public walkway#, the maximum base height shall be 75 feet, and any portion of a #building# that exceeds the maximum base height shall be set back at least 10 feet from the #street line#. Wherever a #supplemental public access area# is provided as a widened #shore public walkway#, such widened area shall be included in such setback distance.
- (2) Along other secondary #street# frontages, the minimum base height shall be 25 feet, or two #stories#, whichever is lower, and the maximum base height shall be 75 feet. However, along secondary #street# frontages facing an #upland connection# with a width of less than 30 feet pursuant to the applicable provisions of paragraph (a) of Section 127-532 (Upland connections), the minimum base height shall be 15 feet. At a height not lower than the minimum base height nor higher than the maximum base height, a setback with a minimum depth of 10 feet, as measured from the #street wall#, shall be provided, except that:
 - (i) the depth of such required setback may be reduced in accordance with the provisions of paragraph (c)(2) of Section 23-662. However, where a sidewalk widening is required pursuant to this Section, as specified on Map 3, the portion of a #building# located above the maximum base height need not set back more than 10 feet from the #street line#, provided such #building# portion meets the requirements of paragraph (d) of Section 127-234 (Tower regulations), as applicable; and
 - (ii) the depth of such required setback may include the depth of recesses or #outer courts# in the #street wall# of the #building# base, provided that the aggregate width of any such recessed portion of a #street wall# with a setback of less than 10 feet, or the reduced setback distance pursuant to the provisions of paragraph (b)(2)(i) of this Section, as applicable, does not exceed 40 percent of the #aggregate width of street wall# at any level; and
- (c) Additional allowances along all #street# frontages
 - (1) Within a required setback area, dormers and projections shall be considered permitted obstructions, and shall be permitted as follows:
 - (i) The aggregate #street wall# width of all dormers and projections combined shall not exceed 50 percent of the #aggregate width of street wall# of the #story# below the required setback. Any projection deeper than five feet shall be considered a dormer.
 - (ii) The aggregate #street wall# width of dormers shall not exceed 30 percent of the #aggregate width of street wall# of the #story# below the required setback. The height of such dormers shall not exceed 135 feet in Subdistrict A and 175 feet in Subdistrict B, as measured above the #base plane#. No dormers shall be permitted along #street walls# fronting on the #shore public walkway#.
 - (2) Notwithstanding the applicable setback regulations in paragraphs (a) and (b) of this Section, portions of #buildings or other structures# located:
 - (i) within 150 feet of a publicly accessible area, and either
 - (ii) adjacent to such publicly accessible area, or
 - (iii) along a #street# across from such publicly accessible area located on the same #zoning lot#,

may rise without a setback, provided that such publicly accessible area is in compliance with the provisions of Section 127-43 (Publicly Accessible Area). In addition, all **street walls** facing such publicly accessible area shall be subject to the articulation requirements of Section 127-235 (Supplemental articulation regulations).

127-234 Tower regulations

For the purposes of applying the provisions of this Section, a "tower" shall be any portion of a #building or other structure# that is located above the maximum base height. Such portion of a #building or other structure# shall be subject to the following requirements:

(a) Maximum tower widths

Along the #shore public walkway#, the maximum width of a tower, or portion thereof, that is located within 110 feet of the pierhead line and facing the #shore public walkway#, shall not exceed 100 feet. Such width shall be deter.3mined by drawing perpendicular lines in plan view from the pierhead line to the outermost extents of the #street wall# of such tower, or portion thereof, within 110 feet of the pierhead line, exclusive of any permitted projections and dormers. However, in Subdistrict A, where the depth of

a #zoning lot#, or portion thereof, is less than 220 feet, the maximum width of a tower within such shallow lot portion, shall not exceed 130 feet, provided that such depth was in existence both on [date of adoption] and on the date of application for a building permit.

Along all other #streets#, the #aggregate width of street wall# in a tower shall not exceed 250 feet.

(b) Tower top regulations

For all #zoning lots# in Subdistrict A, and for each portion of a #zoning lot# in Subdistrict B, bounded entirely by #streets, as such term is defined in Section 127-20, the following requirements shall apply:

- (1) Where two or more towers are provided and any portion of such towers exceeds 175 feet, the following shall apply:
 - (i) the gross area of the highest two #stories# of at least one tower shall not exceed 80 percent of the gross area of the #story# immediately below such #stories#; or
 - (ii) a height difference of at least 20 feet, or two #stories#, whichever is less, shall be provided between such towers.
- (2) Where only one tower is provided and the aggregate portions of such tower above 175 feet exceeds a gross area of 15,000 square feet, the gross area of the highest two #stories# shall not exceed 80 percent of the gross area of the #story# immediately below such #stories#.

(c) Maximum tower height

The maximum height of a #building or other structure# shall be determined in accordance with the provisions of Article VI, Chapter 1 (Special Regulations Applying Around Major Airports), except where modified by certification of the Chairperson of the City Planning Commission pursuant to Section 127-236 (Certification to modify maximum height of building or other structure).

(d) Additional requirements within Subdistrict B

Along Janet Place, where a sidewalk widening is required pursuant to Map 3, the width of each individual tower portion located within 50 feet of the #street line# of Janet Place shall not exceed 70 feet, exclusive of any permitted projections and dormers. Such width shall be determined by drawing perpendicular lines in plan view from the #street line# to the outermost extents of the #street wall# of such tower, or portion thereof, within 50 feet of the #street line#, exclusive of any permitted projections and dormers. Such tower portion and any other such tower portion within the same or an #abutting building# shall be separated by at least 40 feet.

<u>127-235</u> Supplemental articulation requirements

In addition to all other provisions of Section 127-23 (Special Height and Setback Regulations), inclusive, for #street wall# widths exceeding 150 feet, as measured parallel to the #street line#, articulation shall be provided in accordance with the provisions of this Section.

The depth of required recesses or projections of a #building# shall be measured from the #street wall#. For the purpose of applying the provisions of this Section, the base height of such #building# shall be either the maximum base height or the height of such #building# where a required setback pursuant to the provisions of Section 127-233 (Base heights and setback regulations) is provided, whichever is lower. However, if such #building# provides multiple setbacks, the highest of such multiple setbacks shall be considered the base height of such #building#.

The portion of a tower #street wall# subject to the tower top regulations of paragraph (b) of Section 127-234 (Tower regulations) shall not be included for the purposes of determining or satisfying the articulation requirements of this Section. In addition, setbacks provided in accordance with the provisions of Section 127-233 shall not constitute recesses.

(a) Along all #streets# other than #shore public walkways#

For #street walls# fronting #streets# other than the #shore public walkway#, a minimum of 15 percent of the entire surface area of each #street wall# shall either recess or project a minimum of two feet from the #street wall# with no individual recess or projection exceeding 50 percent of such surface area of the #street wall#.

Along each #street wall# frontage, at least one-third of such overall 15 percent requirement shall be provided in the form of articulation below the base height of such #building#, and at least one-third shall be provided above the base height, respectively. The remaining one-third of such 15 percent requirement may be located anywhere on the #street wall#. Where a #street wall# frontage does not exceed the maximum base height, the overall 15 percent requirement shall be provided in the #building# base.

Within the articulation provided in the #building# base, the aggregate width of articulation at each level where provided shall achieve a #street wall# width that is equivalent to at least 10 percent of the #aggregate width of street wall# at that level, and no individual recess or projection shall have a #street wall# width of less than 10 feet.

In no event shall the total amount of projections above the base height exceed the thresholds permitted pursuant paragraph (c)(1) of Section 127-233.

(b) Along the #shore public walkway#

For #street walls# fronting the #shore public walkway#, at least five percent of the entire surface area of the #street wall# below the base height shall either recess or project a minimum of two feet from the #street wall# with no individual recess or projection exceeding 50 percent of such surface area of the #street wall#.

Within the articulation provided in the #building# base, the aggregate width of articulation at each level where provided shall achieve a #street wall# width that is equivalent to at least 10 percent of the #aggregate width of street wall# at that level, and no individual recess or projection shall have a #street wall# width of less than 10 feet.

127-236

Certification to modify maximum height of building or other structure

The special permit provisions of Section 73-66 (Height Regulations Around Airports) shall not apply. In lieu thereof, the height restrictions of Sections 61-21 (Restriction on Highest Projection of Building or Structure) or 61-22 (Permitted Projection within any Flight Obstruction Area), may be modified where the Chairperson of the City Planning Commission has certified to the Department of Buildings that the provisions of this Section have been met. An application for such certification shall include:

- (a) a site plan and elevations, showing the proposed #building or other structure# in relation to the underlying maximum height limits;
- (b) separate verification letters from the Federal Aviation
 Administration and the Port Authority of New York and New
 Jersey that such #building or other structure#, including the
 location of temporary structures such as construction cranes, will
 not constitute a danger to the safety of air passengers or disrupt
 established airways or runway operations, respectively; and
- (c) materials sufficient to demonstrate that the modified height of a #building or other structure# does not exceed 200 feet above mean sea level within Subdistrict A, and 245 feet above mean sea level within Subdistrict B.

127-30 SPECIAL ACCESSORY OFF-STREET PARKING AND LOADING REGULATIONS

Within the #Special Flushing Waterfront District#, the applicable parking and loading regulations set forth in Article III, Chapter 6, Article IV, Chapter 4 (Accessory Off-street Parking and Loading Regulations), Article VI, Chapter 4 (Special Regulations Applicable to Certain Areas), and Article XII, Chapter 3 (Special Mixed Use District) shall apply, inclusive, except as modified in this Section. For the purpose of applying the provisions of this Section, all #upland connections#, #visual corridors#, #shore public walkways# and #publicly accessible private streets#, as specified in Section 127-42 (Publicly Accessible Private Streets), shall be considered #streets# and their boundaries shall be considered a #street line#.

127-31

Accessory Off-street Parking Regulations

The underlying parking regulations shall be modified as follows:

- (a) In M1 Districts paired with a #Residence District# in Subdistrict A, the following shall apply:
 - (1) #Commercial# and #manufacturing uses# shall provide either one parking space for every 1,000 square feet of #floor area#, or shall provide parking spaces at the rate required for M1-2 Districts pursuant to Section 44-21 (General Provisions), whichever requires a smaller number of spaces.
 - In addition, the provisions of Section 44-23 (Waiver of Requirements for Spaces Below Minimum Number) and paragraph (a) and (b) of Section 44-231 (Exceptions to application of waiver provisions) shall not apply to #manufacturing uses#. In lieu thereof, #accessory# off-street parking spaces may be waived for #manufacturing# and #commercial uses# if the number of spaces for all applicable uses is at or below 40 spaces.
 - (2) #Residential# and #community facility uses# shall be subject to the parking requirements of R7-1 Districts, as set forth in

- Article II, Chapter 5 (Accessory Off-Street Parking and Loading Regulations).
- (b) In C4-2 Districts within Subdistricts B and C, the parking requirements applicable to C4-4 Districts, as set forth in Article III, Chapter 6 (Accessory Off-Street Parking and Loading Regulations), shall apply.

127-32 Loading Regulations

The provisions of the underlying loading regulations shall be modified as follows:

- (a) in C4-2 Districts, the loading requirements applicable to C4-4
 Districts, as set forth in Article III, Chapter 6 (Accessory Off-Street
 Parking and Loading Regulations), shall apply.
- (b) the requirement of Sections 36-60 (OFF-STREET LOADING REGULATIONS), inclusive, and 44-50 (GENERAL PURPOSES), inclusive, shall not apply to changes of uses;
- (c) the provisions of Sections 36-63 (Special Provisions for a Single Zoning Lot With Uses Subject to Different Loading Requirements), 36-64 (Wholesale, Manufacturing, or Storage Uses Combined With Other Uses), 44-53 (Special Provisions for a Single Zoning Lot With Uses Subject to Different Loading Requirements) and 44-54 (Wholesale, Manufacturing or Storage Uses Combined With Other Uses) shall not apply; and
- (d) the minimum length requirements for loading berths #accessory# to #commercial uses#, other than funeral establishments, and wholesale, manufacturing or storage #uses#, as set forth in Sections 36-681 (Size of required berths), and 44-581 (Size of required loading berths), shall be 37 feet.

127-40 DISTRICT PLAN ELEMENTS

Within Subdistrict A and Subdistrict B, the district plan element provisions of this Section shall apply. For the purpose of applying the provisions of this Section, inclusive, all #upland connections#, #visual corridors#, #shore public walkways# and #publicly accessible private streets# shall be considered #streets# and their boundaries shall be considered a #street line#.

127-41 Special Streetscape Regulations

For the purposes of applying the special streetscape provisions of Section 37-30 to this Chapter, any portion of a #ground floor level street# frontage along primary #street# frontages designated on Map 3 (Requirements Along Street Frontages) in the Appendix to this Chapter shall be considered #primary street frontages#, and a #ground floor level street# frontage along secondary #street# frontages on Map 3 shall be considered a #secondary street frontage#. In addition, defined terms shall include those in Sections 12-10 and 37-311.

127-411 Second

Special provisions for frontages along streets and the shoreline

The provisions of this Section shall apply to #developments# or #ground floor level enlargements#.

- (a) At the intersection of #primary street frontages#
 - For #ground floor level street walls# within 50 feet of the intersection of two #primary street frontages#, as shown on Map 3 in the Appendix to this Chapter:
 - (1) #uses# on the #ground floor level#, to the minimum depth set forth in Section 37-32 (Ground Floor Depth Requirements for Certain Uses), shall be limited to non-#residential uses#, except for lobbies.
 - (2) #Group parking facilities# located on the #ground floor level# of a #building# shall be wrapped by #floor area# in accordance with the provisions of paragraph (a) of Section 37-35 (Parking Wrap and Screening Requirements), and above the #ground floor level#, such parking facilities shall be wrapped by #floor area# or screened in accordance with the provisions of Section 37-35.
 - (3) #Ground floor level street walls# shall be glazed in accordance with the provisions set forth in Section 37-34 (Minimum Transparency Requirements).
- (b) Along other #street# frontages

For portions of #buildings# along the remainder of #primary street frontages#, and for #buildings# with #secondary street frontages#, as shown on Map 3, #group parking facilities# located on the #ground floor level# shall be wrapped by #floor area# or screened in accordance with the provisions of Section 37-35. However, for portions of #buildings# facing the #shoreline#, #group parking facilities# at all levels shall be wrapped by #floor area# or screened in accordance with the provisions of Section 37-35.

127-412 Special provisions for blank walls

The blank wall provisions of paragraph (a)(7)(ii) of Section 62-655 (Planting and trees) shall not apply. In lieu thereof, the provisions of this Section, inclusive, shall apply.

Along all frontages, where no transparent materials or #building# entrances or exits are provided on the #ground floor level street wall# lower than a height of four feet above the level of the adjoining sidewalk for a continuous width of at least 25 feet, at least 75 percent of the linear footage of any such portions of a #ground floor level street wall# shall be treated by one or more of the following visual mitigation elements which shall be provided on the #zoning lot#, except where such elements are permitted within the #street# under other applicable laws or regulations.

(a) Planting

Any combination of perennials, annuals, decorative grasses or shrubs shall be provided in planting beds, raised planting beds or planter boxes in front of the #street wall#. Each foot in width of a planting bed, raised planting bed or planter box, as measured parallel to the #street wall#, shall satisfy one linear foot of frontage mitigation requirements. Such planted area shall extend to a depth of at least three feet, inclusive of any structure containing the planted material. Any individual planted area shall have a width of at least five feet, and the height of such planting, inclusive of any structure containing the planted materials, shall be at least three feet.

Where a blank wall exceeds a #street wall# width of 50 feet, at least 25 percent of such #street wall# width shall be planted in accordance with the provisions of this paragraph.

(b) Benches

Fixed benches with or without backs shall be provided in front of the #street wall#. Unobstructed access shall be provided between such benches and an adjoining sidewalk or required circulation paths. Each linear foot of bench, as measured parallel to the #street wall#, shall satisfy one linear foot of frontage mitigation requirement. Any individual bench shall have a width of at least five feet, and no more than 20 feet of benches may be used to fulfill such requirement per 50 feet of frontage.

(c) Bicycle racks

Bicycle racks, sufficient to accommodate at least two bicycles, shall be provided in front of the #street wall#, and oriented so that the bicycles are placed parallel to the #street wall#. Each bicycle rack so provided shall satisfy five linear feet of frontage mitigation requirement. No more than three bicycle racks may be used to fulfill such requirement per 50 feet of frontage.

(d) Tables and chairs

Fixed tables and chairs shall be provided in front of the #street wall#. Each table shall have a minimum diameter of two feet, and have a minimum of two chairs associated with it. Each table and chair set so provided shall satisfy five linear feet of frontage mitigation requirement.

(e) Wall treatment

Wall treatment, in the form of permitted #signs#, graphic or sculptural art, rustication, decorative screening or latticework, or living plant material, shall be provided along the #street wall#. Each linear foot of wall treatment shall constitute one linear foot of frontage mitigation requirement. Such wall treatment shall extend to a height of at least 10 feet, as measured from the level of the adjoining sidewalk or grade, and have a minimum width of 10 feet, as measured parallel to the #street wall#.

127-42 Publicly Accessible Private Streets

The provisions of this Section, inclusive, shall apply to any #development#, as defined in Section 62-11 (Definitions), on a #zoning lot# that contains any portion of a required #publicly accessible private street#.

127 - 421

Requirements for publicly accessible private streets

#Publicly accessible private streets# shall be:

- (a) accessible to the public at all times, except when required to be closed for repairs, and for no more than one day each year in order to preserve the private ownership of such area. Where an #upland connection# is designated on a #publicly accessible private street# as specified on Map 6 (Waterfront Access Plan: Public Access Areas) in the Appendix to this Chapter, the provisions of this paragraph shall supersede the hours of access provisions applicable to an #upland connection#;
- (b) constructed to the dimensions specified on Map 2 (Publicly Accessibly Private Street Network) in the Appendix to this

Chapter and be constructed to Department of Transportation standards for public #streets# including, but not limited to, sidewalks, curb design, lighting, traffic signage, pavement materials, drainage and crosswalks. In addition, where an #upland connection# is designated on a #publicly accessible private street# as specified on Maps 7 and 8 (Phase I and Phase II Waterfront Public Access Improvements, respectively) in the Appendix to this Chapter, the #upland connection# design requirements of Section 62-60 (DESIGN REQUIREMENTS FOR WATERFRONT PUBLIC ACCESS AREAS), inclusive, shall apply; and

(c) constructed with sidewalks that have a minimum clear path of eight feet along their #street lines#, except where an #upland connection# is designated on a #publicly accessible private street#. Such sidewalks shall be provided with street trees in accordance with the provisions of Section 26-41 (Street Tree Planting), except that such street trees shall be planted within a street tree pit or a raised planting bed, with at least 180 cubic feet of soil for each tree, and with a minimum horizontal width of four feet and vertical depth of 3 feet 6 inches, and such planting pit or raised planting bed shall be located adjacent to, and extend along the curb.

127-422 Certification for publicly accessible private streets

Where a #publicly accessible private street# is designated entirely within a #zoning lot#, the provisions of paragraph (a) of this Section shall apply. Where a #publicly accessible private street# is designated on two or more #zoning lots# and the design and construction of adjoining portions of the #publicly accessible private street# may not be finalized, the provisions of paragraph (b) of this Section shall apply. The provisions of paragraph (b) provide for certification of such portions of a #publicly accessible private street# in accordance with an #interim site plan# that satisfies the requirements of the New York City Fire Code; a #conceptual plan# for portions of the #publicly accessible private street# on other #zoning lots# that will be certified and constructed at a later time; and a #final site plan#, which will either supersede an #interim site plan# or be guided by a #conceptual plan#. The provisions of paragraph (c) shall apply to #development# on a #zoning lot# that contains any portion of a required #publicly accessible private street#.

No building permit shall be issued for a #development# on a #zoning lot#, containing any portion of a #publicly accessible private street#, until the Chairperson of the City Planning Commission certifies, in conjunction with a certification pursuant to Section 127-54 (Special Review Provisions) to the Department of Buildings that:

- (a) where the #publicly accessible private street# is designated on one #zoning lot#, or where the #publicly accessible private street# is designated on two or more #zoning lots# and such #publicly accessible private street# will be constructed in its entirety concurrently with the applicant's #development#, a #final site plan# has been submitted;
- (b) where the #publicly accessible private street# is designated on two or more #zoning lots# and the portion of such #publicly accessible private street# located outside of the applicant's property will not be or has not been constructed concurrently with the applicant's #development#:
 - (1) if no prior certification pursuant to this Section was issued for a portion of the #publicly accessible private street# on another #zoning lot#, the Chairperson shall certify that:
 - (i) a #conceptual plan# has been submitted for the #publicly accessible private street#. In addition, certified mailing of notification that the applicant is seeking to commence construction of such #publicly accessible private street# shall be given to all other owners whose property contains any remaining portion of such #publicly accessible private street#, along with a copy of such #conceptual plan#;
 - (ii) a #final site plan# for the applicant's #zoning lot# has been submitted showing compliance with the design standards of Section 127-421 (Requirements for publicly accessible private streets). In addition, where compliance with the fire apparatus access road requirements, set forth in the New York City Fire Code, require modifications to the design standards of Section 127-421, an #interim site plan# has been submitted that deviates from such design standards to the minimum extent necessary; and
 - (iii) the grading proposed in the #final site plan#, #conceptual plan# and #interim site plan# have been certified pursuant to Section 127-61.

Property owners of #zoning lots# containing any remaining portion of the #publicly accessible private street# shall have up to 30 days from the date of the applicant's certified mailing of the notification required in paragraph (b)(1)(i) of this Section to respond to the applicant and to confirm for

the Chairperson that the construction of the entire #publicly accessible private street# is not feasible concurrently with the applicant's #development#. In the event that such notified property owners do not respond to the applicant and the Chairperson within the 30-day period, the applicant may proceed with completing this certification. Where a notified property owner responds that it is feasible to complete the portion of the #publicly accessible private street# on such owner's #zoning lot# concurrently with the applicant's portion, such property owner shall commence certification pursuant to the applicable provisions of this Section within 45 days from the date of submitting such response. In the event such notified property owners do not commence such certification within the 45-day period, the applicant may proceed with completing this certification.

In addition, where construction of #publicly accessible private streets# will not occur concurrently on the adjoining #zoning lot#, property owners of #zoning lots# containing any remaining portion of the #publicly accessible private street# shall have up to 45 days from the date of submitting their response to comment on any anticipated practical difficulties associated with the proposed location, dimensions and grading specified in the #conceptual plan# that would preclude the reasonable development of such owner's property. Any submission of comments to the applicant and Chairperson shall include documentation from a licensed architect, landscape architect, or engineer, as applicable, that demonstrates the reason for such anticipated practical difficulties.

Copies of the approved #conceptual plan#, as well as the certified #interim site plan# and #final site plan# shall be forwarded to all property owners of a #zoning lot# containing any remaining portion of the #publicly accessible private street#.

Any portion of the #publicly accessible private street# constructed in compliance with a certified #interim site plan# shall be converted to the final design in compliance with the certified #final site plan# for such portion upon receiving notice from an adjoining property owner as set forth in paragraph (b)(2) of this Section that the remaining portion of the #publicly accessible private street# has been substantially completed and opened to the public.

- (2) If a prior certification pursuant to paragraph (b)(1) of this Section was issued for a portion of a #publicly accessible private street# on another #zoning lot#, the Chairperson shall certify that:
 - (i) a #final site plan# for the applicant's #zoning lot# has been submitted that is consistent with the #conceptual plan# from the prior certification; and
 - (ii) the proposed amenities and design elements within the #final site plan# in the applicant's portion of a #publicly accessible private street# shall match or complement those that were previously constructed.

Upon substantial completion by applicant of its portion of the #publicly accessible private street# that has been constructed pursuant to a certified #interim site plan# and the opening of such portion to the public, notice shall be provided to any property owner of a #zoning lot# containing a portion of such #publicly accessible private street#. Such notice shall be provided to enable such other owner sufficient time, as shall be specified in the restrictive declaration required pursuant to paragraph (c) of this Section, to convert any constructed interim condition and complete the #publicly accessible private street# in compliance with the previously approved #final site plan#; and

(c) a restrictive declaration has been executed and recorded against the applicant's #zoning lot# in accordance with the provisions of Section 127-423 (Restrictive declaration). Required site plans, the #conceptual plan# and a maintenance and capital repair plan for the #publicly accessible private street# shall be included as exhibits to the restrictive declaration.

No temporary or final certificate of occupancy shall be issued until the Chairperson of the City Planning Commission notifies the Department of Buildings that the proposed #publicly accessible private street#, or portion thereof, has been substantially completed in compliance with the certified #interim site plan# or #final site plan#, and is open to the public. In addition, where a property owner seeks certification pursuant to paragraph (b)(2) of this Section, no temporary or final certificate of occupancy shall be issued until interim portions of the #publicly accessible private street# are completed in compliance with the previously approved #final site plan# for such portions.

<u>127-423</u> Restrictive declaration

For any #publicly accessible private street# proposed for certification pursuant to Section 127-422 (Certification for a publicly accessible private street), a restrictive declaration shall be provided to ensure the proper construction, improvement, operation, maintenance and repair of the roadbed and any sidewalk adjacent to the roadbed. Adequate security shall be specified in such declaration to ensure that the #publicly accessible private street# is maintained in accordance with the declaration. The restrictive declaration shall further specify that the #publicly accessible private street# shall not be used for any other purposes than #street#-related purposes, including, but not limited to, pedestrian and vehicular circulation, and shall be publicly accessible at all times. To ensure proper #street# use and provide enforcement, in accordance with the parking provisions set forth in the restrictive declaration, executed contracts with a security monitoring and a towing company shall be required prior to the issuance of a temporary certificate of occupancy. In addition, a reserve account with sufficient funds for the maintenance and capital repair of the constructed #publicly accessible private street# shall be maintained at all times.

Such reserves, contracts, and the required maintenance and repair. shall be the responsibility of a Property Owner's Association that will oversee the management and maintenance of the #publicly accessible private streets#, upon the development on two or more #zoning lots#, and include as members all property owners of #zoning lots# bordering or containing the completed #publicly accessible private streets#. Filing and recording of the restrictive declaration shall be a precondition to the Chairperson's certification under Section 127-422

Such restrictive declaration shall be prepared in a form acceptable to the Department of City Planning, filed and duly recorded in the Borough Office of the Register of the City of New York, and indexed against the property. The restrictive declaration and any maintenance and operation agreement shall run with the land and be binding on the owners, successors and assigns.

In addition, the portions of the #publicly accessible private streets# on a #developed zoning lot# shall be recorded on the certificate of occupancy for such #building# by the Department of Buildings. The recording information of the restrictive declaration shall be included on the certificate of occupancy for any #building#, or portion thereof, issued after the recording date.

127-424 Certification for zoning lot subdivision

In conjunction with a certification pursuant to Section 62-812 (Zoning lot subdivision), a #zoning lot# that existed before [date of adoption] containing any portion of #publicly accessible private street# may be subdivided into two or more #zoning lots# or reconfigured in a manner that would reduce its area or dimension, provided that the Chairperson of the City Planning Commission certifies that the provisions of paragraph (a), (b) or (c) of such Section are satisfied as to #waterfront public access area#, #visual corridors# and #publicly accessible private streets#, respectively. For the purposes of applying such provisions, the regulations pertaining to #waterfront public access areas# and #visual corridors# shall also be applied to #publicly accessible private streets#.

127-43 Publicly Accessible Area

Where a tower rises sheer in accordance with the provisions of paragraph (c)(2) of Section 127-233 (Base heights and setback regulations), no #building# permit shall be issued by the Department of Buildings until the Chairperson of the City Planning Commission certifies a site plan demonstrating that a publicly accessible area, in compliance with the following requirements, will be provided.

(a) Minimum size and location

A publicly accessible area shall contain a minimum area of at least 2,000 square feet. Such publicly accessible area shall be located at the intersection of two #streets#, and shall have a minimum width of 20 feet along each #street line#. A publicly accessible area shall in no event include area within a #publicly accessible private street#.

In addition, the major portion of a publicly accessible area shall occupy no less than 75 percent of the total publicly accessible area. The major portion is the largest area of the publicly accessible area and is the area of primary use. Major portions shall be generally regular in shape, easily and directly accessible from adjoining #buildings# and public spaces, and continuously visible from all portions of the publicly accessible area and from adjoining public spaces.

b) Design requirements

All publicly accessible areas shall comply with the following provisions:

(1) a minimum of 20 percent of the open area shall be planted with any combination of perennials, annuals, decorative grasses, shrubs or trees in planting beds, raised planting beds or planter boxes. Such planting bed shall extend to a

- depth of at least two feet, inclusive of any structure containing the planted material, and any individual planted area shall have a width of at least five feet;
- (2) one linear foot of seating shall be provided for each 60 square feet of publicly accessible area. For the purposes of such calculation, moveable seating or chairs may be credited as 24 inches of linear seating per chair;
- (3) permitted obstructions within such area shall be subject to the provisions of Section 37-726 (Permitted obstructions), and any kiosk or open air cafe provided shall meet the operational and service requirements listed in paragraphs (a) and (b) of Section 37-73 (Kiosks and Open Air Cafes);
- (4) the provisions of Section 37-722 (Level of plaza) and 37-728 (Standards of accessibility for persons with disabilities) shall apply to such area, and any steps provided shall be subject to the provisions of Section 37-725 (Steps);
- (5) entry plaques and information plaques shall be provided in accordance with the provisions of paragraphs (a) and (b) of Section 37-751 (Public space signage systems); and
- (6) all ground floor level #building# walls located within a distance of 150 feet from and facing a publicly accessible area provided on the same #zoning lot# shall either comply with the provisions of paragraph (a) of Section 127-411 (Special provisions for frontages along streets and the shoreline), or the provisions of paragraph (e) of Section 127-412 (Special provisions for blank walls).

(c) Design changes

Any modification to a publicly accessible area certified pursuant to the provisions that, in the aggregate, results in design changes impacting more than 20 percent of the area of such publicly accessible area as compared to the certified plans, shall require a new certification pursuant to the provisions of this Section. Where a design change does not exceed 20 percent, the modifications made to the publicly accessible area shall not reduce the amount of amenities provided or otherwise creates a non-compliance with the provisions of this Section.

(d) Hours of public access

<u>Such publicly accessible area shall be accessible to the public between the hours of 6:00 A.M. and 10:00 P.M. seven days of the week.</u>

No certificate of occupancy shall be issued until the Chairperson of the City Planning Commission determines that the publicly accessible area is substantially completed in compliance with the certified plan and that such space has been made available for use by the public in compliance with the requirements of this Section.

127-50 FLUSHING WATERFRONT ACCESS PLAN

[NOTE: existing provisions moved from Section 62-952 and modified]

The provisions of Article VI, Chapter 2 (Special Regulations Applying in the Waterfront Area), shall apply, except as superseded, supplemented or modified by the provisions of this Section, inclusive. Map 4 (Waterfront Access Plan: Parcel Designation), Map 5 (Waterfront Access Plan: Visual Corridors), and Map 6 (Waterfront Access Plan: Public Access Areas) in the Appendix to this Chapter show the boundaries of the area comprising the Flushing Waterfront Access Plan, boundaries of parcels within the Plan and the location of certain features mandated or permitted by the Plan.

The Plan has been divided into parcels consisting of tax blocks and lots and other lands as established on [date of adoption], as follows:

Subdistrict A

 Parcel 1:
 Block 4963, Lots 212 and 249

 Parcel 2:
 Block 4963, Lot 210

 Parcel 3:
 Block 4963, Lot 200

Subdistrict B

 Parcel 4:
 Block 4963, Lot 85

 Parcel 5:
 Block 4963, Lot 65

 Parcel 6:
 Block 4963, Lot 75

 Parcel 7:
 Block 4963, Lots 7, 8 and 9

 Parcel 8:
 Block 4963, Lot 1

Subdistrict C

Parcel 9: Block 5066, Lots 7503 and 7507

Any #development# on a #zoning lot# within the parcels listed above shall be subject to the requirements of Section 127-51 (Modified Applicability for Visual Corridors and Waterfront Public Access Areas), Section 127-52 (Special Requirements for Visual Corridors), Section 127-53 (Special Requirements for Waterfront Public Access Areas) and Section 127-54 (Special Review Provisions).

For the purposes of this Section, inclusive, defined terms shall include those listed in Sections 12-10 and 62-11, but #development# shall be as defined in Section 62-11.

127-51 Modified Applicability for Visual Corridors and Waterfront Public Access Areas

The applicability provisions for #visual corridors# pursuant to Section 62-51 (Applicability of Visual Corridor Requirements) and #waterfront public access areas# pursuant to Section 62-52 (Applicability of Waterfront Public Access Area Requirements) shall apply, except as modified as follows:

- (a) #developments# comprised predominantly of #uses# in Use
 Groups 16, 17 or 18, except for docking facilities serving passenger
 vessels or sightseeing, excursion or sport fishing vessels, are
 subject to the special requirements for #visual corridors# set forth
 in Section 127-52; and
- (b) #developments# comprised predominantly of #uses# in Use Groups 16, 17 or 18 shall provide a minimum amount of #waterfront public access area# in accordance with the provisions of Section 62-58 (Requirements for Water-Dependent Uses and Other Developments). Within such #waterfront public access area#, a circulation path shall be provided with a minimum clear width of at least 10 feet and shall connect with either an adjoining #shore public walkway# or additional circulation paths on adjoining #zoning lots#.

127-52 Special Requirements for Visual Corridors

For #developments# within Parcels 3, 5 and 7, #visual corridors# shall be provided in the locations designated on Map 5 in the Appendix to this Chapter and pursuant to the requirements of Sections 62-51 (Applicability of Visual Corridor Requirements) and 62-65 (Public Access Design Reference Standards).

<u>127-53</u> Special Requirements for Waterfront Public Access Areas

#Waterfront public access areas# shall be provided pursuant to Sections 62-52 (Applicability of Waterfront Public Access Area Requirements), 62-60 (DESIGN REQUIREMENTS FOR WATERFRONT PUBLIC ACCESS AREAS), and 62-70 (MAINTENANCE AND OPERATION REQUIREMENTS FOR WATERFRONT PUBLIC ACCESS AREAS), inclusive, except as modified in this Section, inclusive.

For all such #waterfront public access areas#, as designated on Map 6 (Waterfront Access Plan: Public Access Areas) in the Appendix to this Chapter, the minimum seat depth requirement of paragraph (b) of Section 62-652 (Seating) shall be modified to 16 inches.

127-531 Shore public walkways

For #zoning lots developed# within Parcels 1, 3, 4, 5, 7 and 8, a #shore public walkway# shall be provided in the location designated on Map 6 in the Appendix to this Chapter. The applicable provisions of Section 62-53 (Requirements for Shore Public Walkways) and Section 62-60 (DESIGN REQUIREMENTS FOR WATERFRONT PUBLIC ACCESS AREAS), inclusive, shall apply except as modified in this Section:

- (a) the circulation and access provisions of paragraph (a) of Section 62-62 (Design Requirements for Shore Public Walkways and Supplemental Public Access Areas) shall be modified as follows:
 - (i) the required circulation path within a #shore public walkway# shall be provided at a minimum elevation of 5 feet, 6 inches above the #shoreline#, except that such requirement need not include portions of a circulation path that slope downward to meet the elevation of an existing publicly accessible sidewalk;
 - (ii) where secondary circulation paths are provided, such paths may count as a part of the required circulation path for satisfying the locational requirement of being within 10 feet of the #shoreline# for at least 20 percent of the length of such #shoreline#. However, such secondary circulation paths may comply with the paving requirements of paragraph (a)(2) of Section 62-656; and
 - (iii) where a #shore public walkway# is on a #zoning lot# that is adjacent to a #waterfront zoning lot# without a #shore public walkway#, the portion of the circulation path that terminates at the common #zoning lot line# shall be located within 40 feet of the shoreline;
- (b) the minimum width of the screening buffer pursuant to paragraph (c)(2)(ii) of Section 62-62 (Design Requirements for Shore Public Walkways and Supplemental Public Access Areas) shall be four feet. No screening buffer shall be required where there is a pathway connecting a required circulation path towards a publicly accessible sidewalk or entry to a commercial or community facility use; and
- $\begin{array}{c} (c) & the\ grade\ level\ of\ required\ planting\ areas\ pursuant\ to\ paragraph \\ (d)(2)\ of\ Section\ 62-61\ (General\ Provisions\ Applying\ to\ Waterfront \\ \end{array}$

Public Access Areas) shall be increased to no more than three feet higher or lower than the adjoining level of the pedestrian circulation path.

127-532

Upland connections

For #developments# within Parcels 1, 2, 3, 4, 5 and 7, #upland connections# shall be provided as specified on Map 6 (Waterfront Access Plan: Public Access Areas) in the Appendix to this Chapter. The applicable provisions of Section 62-56 (Requirements for Upland Connections) and Section 62-60 (DESIGN REQUIREMENTS FOR WATERFRONT PUBLIC ACCESS AREAS), inclusive, shall apply except as modified in this Section.

(a) Flexible location zone

For # developments# on Parcels 1, 2 and 3, a single #upland connection# shall be provided pursuant to the following provisions:

- (1) If Parcel 1 #develops# before Parcels 2 or 3, a Type 1 #upland connection# shall be provided with a minimum width of 20 feet. The requirements of paragraph (a)(2) of Section 62-561 (Types of upland connections) shall not apply and the minimum planting area requirements shall be reduced to 25 percent. Where such #upland connection# is provided without a 20-foot-wide open area, an average maintained level of illumination of not less than one and a half horizontal foot candles (lumens per foot) shall be provided throughout all walkable areas;
- (2) If Parcels 1 and 2 are #developed# jointly before Parcel 3, an #upland connection# shall be provided on Parcels 1 and 2, along their southerly boundary, pursuant to the requirements of Sections 62-561 and 62-64 (Design Requirements for Upland Connections). The 20-foot-wide open area required pursuant to paragraph (a)(2) of Section 62-561 shall be provided on Parcel 3, along its northerly boundary, at the time Parcel 3 #develops#. In any event, the required open area shall abut such required upland connection;
- (3) If Parcel 3 #develops# before Parcels 1 or 2:
 - (i) where a #development# is comprised predominantly of Use Groups 1 through 15 inclusive, an #upland connection# shall be provided on Parcel 3 pursuant to the requirements of Section 62-561 and Section 62-64. If such #upland connection# is provided along the northerly boundary of such Parcel, the required 20-footwide open area pursuant to paragraph (a)(2) of Section 62-561 shall be satisfied on Parcels 1 and 2, along the southerly boundary, at the time these parcels #develop#. However, in any event, the required open area shall abut such required upland connection;
 - (ii) where a #development# is comprised predominantly of #uses# in either Use Groups 16, 17 or 18, a Type 1 #upland connection# shall be provided with a minimum width of 20 feet. The requirements of paragraph (a)(2) of Section 62-561 shall not apply and the minimum planting area requirements shall be reduced to 25 percent; or
- (4) If Parcels 2 and 3 are #developed# jointly before Parcel 1, an #upland connection# shall be provided pursuant to the requirements of Sections 62-561 and 62-64.

For any other sequencing or combination of #developments#, a single #upland connection# shall be provided pursuant to the provisions of Sections 62-561 and 62-64 within the flexible location zone on Map 6.

(b) Minimum standards for interim condition

Where an #upland connection# is designated on two or more parcels and only a portion of such #upland connection# can be constructed pursuant to a specific certification, such portion of the #upland connection# may be provided independently to satisfy the requirements of Section 62-56. Where the New York City Fire Department determines that such requirements conflict with the provision of unobstructed width for fire apparatus access roads pursuant to the New York City Fire Code, the design requirements of Section 62-60 shall be modified to the minimum extent necessary to accommodate such fire apparatus access roads

- requirements. However, all interim conditions shall meet the following requirements:
- (1) provide public access from the first upland #street# to the #shore public walkway#; and
- (2) for every tree pit required pursuant to the provisions of paragraph (c)(1) of Section 62-64 (Planting) that is not provided, a moveable planter shall be provided.

Such interim condition shall be certified pursuant to paragraph (a)(1) of Section 127-542 (Supplemental provisions) and Section 127-61 (Certification for Interim Grading Conditions).

127-533

Phased development of waterfront public access areas

When a parcel is undergoing partial #development# or the #zoning lot# corresponding to a parcel is subdivided or reconfigured pursuant to Section 62-812 (Zoning lot subdivision), the City Planning Commission may authorize a phasing plan to implement #waterfront public access area# improvements pursuant to paragraph (c) of Section 62-822 (Modification of waterfront public access area and visual corridor requirements).

However, in Subdistrict B, when partial #development# occurs on the upland portion of Parcels 4, 5 and 7 that is bounded by #publicly accessible private streets# or #streets#, a phasing plan to implement #waterfront public access areas# may be certified pursuant to Section 127-54 (Special Review Provisions), provided that the following requirements are met:

- (a) the #waterfront public access area# shall be provided according to the phasing specified in Map 7 (Waterfront Access Plan: Phase I Waterfront Public Access Area Improvements) and Map 8 (Waterfront Access Plan: Phase II Waterfront Public Access Area Improvements). The requirements of Phase I shall apply when #development# occurs on the upland portion of the parcel bounded by #publicly accessible private streets# and other #streets# as shown on Map 6 (Waterfront Access Plan: Public Access Areas). The requirements of Phase II shall apply when #development# occurs on the seaward portion of the parcel bounded by both the #shoreline# and #publicly accessible private streets#; and
- (b) any #upland connection# provided pursuant to Phase I shall meet the design requirements of paragraph (b) of Section 127-532 (Upland connections). For portions of the #shore public walkway# that are provided in Phase I, the requirements of Sections 62-53 (Requirements for Shore Public Walkways) and 62-60 (DESIGN REQUIREMENTS FOR WATERFRONT PUBLIC ACCESS AREAS) may be modified to the minimum extent necessary to accommodate a temporary waterfront viewing area.

Such phasing plan shall also be certified pursuant to Section 127-61 (Certification for Interim Grading Conditions).

127-54

Special Review Provisions

The applicable provisions of Section 62-80 (SPECIAL REVIEW PROVISIONS), inclusive, shall apply, except as specifically modified or supplemented by the provisions of this Section, inclusive.

127-541 Applicability

The provisions of Section 62-81, inclusive, shall apply to #zoning lots# containing predominantly #uses# in Use Groups 16, 17, or 18, subject to the modified #waterfront public access area# provisions of Section 127-50 (FLUSHING WATERFRONT ACCESS PLAN), inclusive.

127-542

Supplemental provisions

In conjunction with a certification pursuant to Section 62-811 (Waterfront public access and visual corridors), the Chairperson of the City Planning Commission shall further certify that:

- (a) where an #upland connection# is designated on two or more parcels and the portion of such #upland connection# located outside of the applicant's parcel will not be constructed concurrently with the applicant's #development#:
 - (1) if no prior certification pursuant to this Section was issued for a portion of an #upland connection# on another parcel, the Chairperson shall certify that:

- i) a #conceptual plan# has been submitted for the #publicly accessible private street#. In addition, notification that the applicant is seeking to commence construction of such #publicly accessible private street# shall be given to any other owner whose property contains any remaining portion of the #publicly accessible private street#, along with a copy of such #conceptual plan#;
- (ii) a site plan has been submitted, specifying the location, dimensions and grading of the portion of the #upland connection# to be constructed on the applicant's #zoning lot#. Such site plan shall demonstrate compliance with the requirements of paragraph (b) of Section 127-532 (Upland connections); and
- (iii) the grading proposed in the #conceptual plan# has been certified pursuant to Section 127-61.

Property owners of the parcel containing a remaining portion of the #upland connection# shall have up to 30 days from the applicant's certified mailing of the notification required in paragraph (a)(1)(i) of this Section to respond to the applicant and to confirm for the Chairperson that the construction of the entire #upland connection# is not feasible concurrently with the applicant's #development#. In the event such notified property owners do not respond to the applicant and the Chairperson within the 30-day period, the applicant may proceed with completing this certification. Where a notified property owner responds that it is feasible to complete the portion of the #upland connection# on their parcels concurrently with the applicant's #development#, such property owner shall commence certification pursuant to the applicable provisions of this Section within 45 days from the date of submitting such response. In the event such notified property owners do not commence such certification within the 45-day period, the applicant may proceed with completing this certification.

In addition, where construction of the #upland connection# will not occur concurrently, property owners of parcels containing a remaining portion of the #upland connection# shall have up to 45 days from the date of submitting their response to comment on any anticipated practical difficulties associated with the proposed location, dimensions and grading specified in the #conceptual plan# that would preclude the reasonable #development# of such owner's parcel. Any submission of comments to the applicant and Chairperson shall include documentation from a licensed architect, landscape architect, or engineer, as applicable, that demonstrates the reason for such anticipated practical difficulties.

Copies of the approved #conceptual plan#, as well as the certified #interim site plan# and #final site plan# shall be forwarded to any property owner of a parcel containing the remaining portion of the #upland connection#.

Any portion of the #upland connection# constructed in compliance with a certified #interim site plan# shall be converted to the final design in compliance with the certified #final site plan# for such portion upon receiving notice from an adjoining property owner as set forth in paragraph (a)(2) of this Section that the remaining portion of the #upland connection# has been substantially completed and is accessible to the public.

- (2) If a prior certification pursuant to paragraph (a)(1) of this Section was issued for a portion of the #upland connection# on another parcel, the Chairperson shall certify that:
 - a #final site plan# for the applicant's parcel has been submitted that is consistent with the #conceptual plan# from the prior certification; and
 - (ii) the proposed amenities and design elements within the #final site plan# for the applicant's portion of the #upland connection# shall match or complement those that were previously constructed.

Notice shall be provided to any property owner of a parcel containing a portion of the #upland connection# that has been constructed pursuant to a certified #interim site plan# upon the applicant substantially completing its portion of the #upland connection# and making such portion accessible to the public. Such notice shall be provided to enable such other owner sufficient time, as shall be specified in the restrictive declaration required pursuant to this paragraph (a), to convert any constructed interim condition and complete the #upland connection# in compliance with the previously approved #final site plan#.

A restrictive declaration shall be executed and recorded against the corresponding #zoning lot# of the applicant's parcel, in accordance with the provisions of Section 62-74 (Requirements for Recordation). Required site plans, the #conceptual plan# and a maintenance and capital repair plan for the #upland connection# shall be included as exhibits to the restrictive declaration.

No temporary or final certificate of occupancy shall be issued until the Chairperson of the City Planning Commission notifies the Department of Buildings that the proposed #upland connection#, or portion thereof, has been substantially completed in compliance with the certified #interim site plan# or #final site plan#, and is open to the public. In addition, where a property owner sought certification pursuant to paragraph (a)(2) of this Section, no temporary or final certificate of occupancy shall be issued until interim portions of the #upland connection# are completed in compliance with the previously approved the #final site plan# for such portions.

(b) For phased implementation of #waterfront public access areas# pursuant to Section 127-533 (Phased development of waterfront public access areas), a plan has been submitted that complies with the required amount of #waterfront public access area# at each development phase pursuant to Section 127-533.

To ensure the provision of #waterfront public access areas# for phased #developments# occurring in Phase I, as specified on Map 7 (Waterfront Access Plan: Phase I Waterfront Public Access Improvements) in the Appendix to this Chapter, no temporary certificate of occupancy shall be issued for any #development# on the upland portion of each parcel that is bounded by #publicly accessible private streets# or #streets# until all required sections of #waterfront public access areas# designated on Map 7 have been substantially completed pursuant to the design requirements of Section 127-533.

For Phase II subsequent #development# occurring on the seaward portion of Parcels 4, 5 or 7, bounded by both the #shoreline# and #publicly accessible private streets#, all remaining #waterfront public access areas#, as specified on Map 8 (Waterfront Access Plan: Phase II Waterfront Public Access Improvements), shall be substantially completed pursuant to the design requirements of Section 127-533, prior to the issuance of a temporary or final certificate of occupancy. However, 50 percent of the #floor area# of any subsequent #development# on Parcels 4 and 5 may receive a temporary certificate of occupancy upon the completion of the required #shore public walkway# as designated on such parcel. A temporary or final certificate of occupancy for the remaining 50 percent of the #floor area# on Parcels 4 and 5 shall not be issued until all required #waterfront public access areas# pursuant to Map 8 are substantially complete.

An alternate location for the required section of an #upland connection# on Parcel 4 may be provided in Phase I, as specified in Map 7, in the event that Parcel 5 has substantially completed all of the required #waterfront public access areas# prior to partial #development# on the upland portion of Parcel 4. Where such alternate location is provided in Phase I, any subsequent #development# on Parcel 4 may only receive a temporary or final certificate of occupancy upon substantial completion of all required #waterfront public access areas# designated on Map 8.

A certification will be granted on condition that an acceptable restrictive declaration is executed and filed pursuant to Section 62-74 (Requirements for Recordation).

127-60

ADDITIONAL REVIEW REQUIREMENTS

127-61

Certification for Interim Grading Conditions

For any #development# or #enlargement# seeking:

- (a) modification to the level of #waterfront yard# provisions of Section 127-22 (Special Yard Regulations);
- (b) a certification pursuant to paragraph (b)(1) of Section 127-422 (Certification for a publicly accessible private street); or
- (c) a certification pursuant to Section 127-542 (Supplemental provisions),

the Chairperson of the City Planning Commission shall certify that a site survey has been conducted and sufficient documentation has been submitted, demonstrating that the proposed grades of a "waterfront yard", interim plan for a "publicly accessible private street" or "upland connection" would not preclude "developments" or "enlargements" on adjacent parcels from complying with the provisions of this Chapter as part of an integrated public realm.

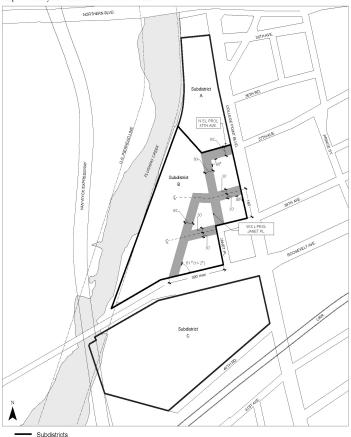
APPENDIX – SPECIAL FLUSHING WATERFRONT DISTRICT PLAN

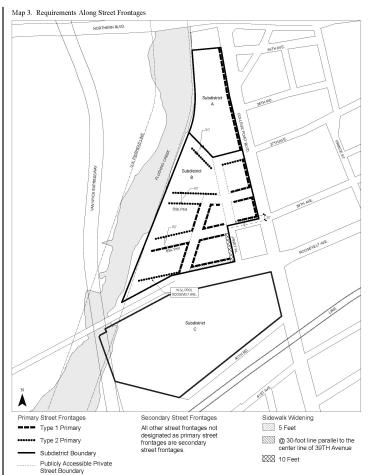
Map 1. Special Flushing Waterfront District and Subdistricts



Map 2. Publicly Accessible Private Street Network

Publicly Accessible Private Street

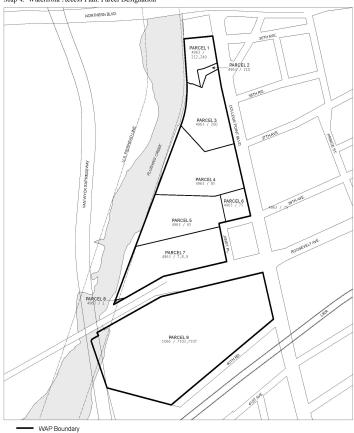




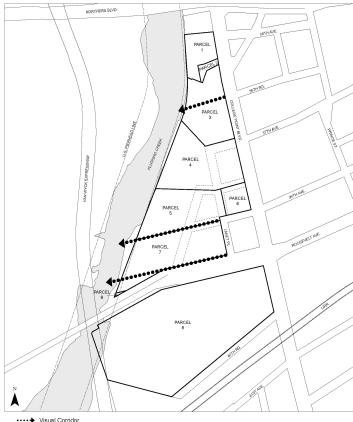
Map 4. Waterfront Access Plan: Parcel Designation

Parcel Line

4983/7,8,9 Tax Block / Lot numbers

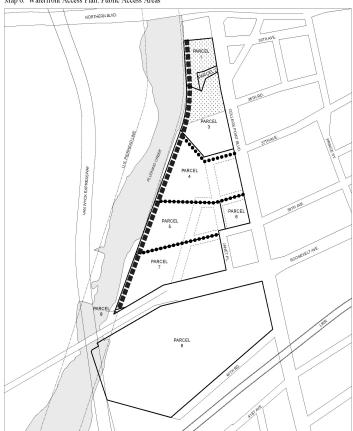


Map 5. Waterfront Access Plan: Visual Corridors



Publicly Accessible Private Street Boundary

Map 6. Waterfront Access Plan: Public Access Areas



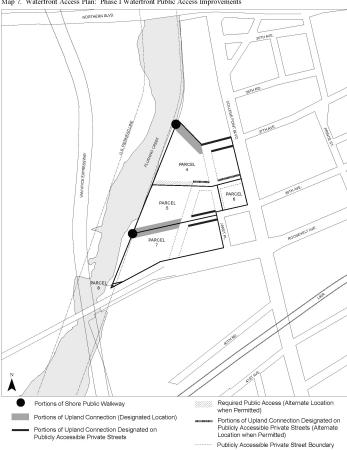
•••• Upland Connection (Designated Location)

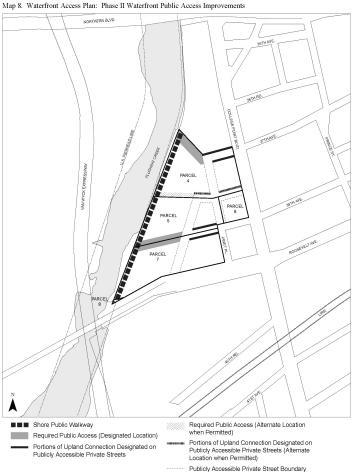
Upland Connection (Flexible Location)

■■■ Shore Public Walkway

Publicly Accessible Private Street Boundary

Map 7. Waterfront Access Plan: Phase I Waterfront Public Access Improvements





APPENDIX F

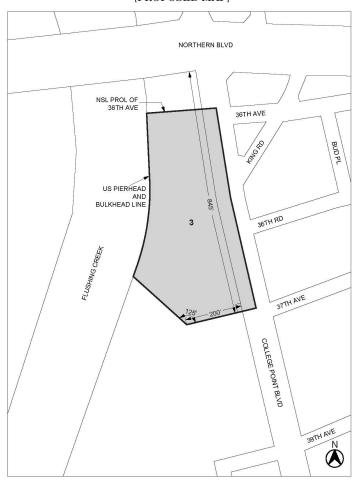
Inclusionary Housing Designated Areas and Mandatory Inclusionary Housing Areas

QUEENS

Queens Community District 7

Map 3 – [date of adoption]

[PROPOSED MAP]



Mandatory Inclusionary Housing Area see Section 23-154(d)(3)

Area 3 — mm/dd/yy, MIH Program Option 1 and Option 2

Portion of Community District 7, Borough of Queens

* *

YVETTE V. GRUEL, Calendar Officer City Planning Commission 120 Broadway, $31^{\rm st}$ Floor, New York, NY 10271 Telephone (212) 720-3370



m4-18

CITY UNIVERSITY

■ PUBLIC HEARINGS

The Annual Brooklyn Borough Hearing, will take place, on Monday, March 23, 2020, at 4:30 P.M., New York City College of Technology, New Academic Complex, 285 Jay Street, Brooklyn, NY 11201.

The Annual Board of Trustees Staten Island Borough Hearing, will take place, on Monday, April 6, 2020, at 4:30 P.M., at the College of Staten Island, Center for the Arts – Williamson Theatre (1P-111), 2800 Victory Boulevard, Staten Island, NY 10314.

ず m16

CITYWIDE ADMINISTRATIVE SERVICES

■ PUBLIC HEARINGS

DIVISION OF CITYWIDE PERSONNEL SERVICES PROPOSED AMENDMENT TO CLASSIFICATION

PUBLIC NOTICE IS HEREBY GIVEN of a public hearing, to amend the Classification of the Classified Service of the City of New York.

A public hearing will be held by the Commissioner of Citywide Administrative Services in accordance with Rule 2.6 of the Personnel Rules and Regulations of the City of New York, at 22 Reade Street, Spector Hall, 1st Floor, New York, NY 10007, on March 25, 2020, at 10:00 A.M.

For more information, go to the DCAS website, at https://www1.nyc.gov/site/dcas/about/public-hearings.page.

RESOLVED, That the classification of the Classified Service of The City of New York is hereby amended, under the heading **NEW YORK CITY HOUSING AUTHORITY [996**], as follows:

I. By establishing the following managerial titles in the Exempt Class, subject to Rule X with the number of positions authorized as indicated:

Title Code	CI (ID)	Number of Positions
Number	<u>Class of Positions</u>	<u>Authorized</u>
13399	Executive Program Specialist (HA)	4#

II. By establishing the following managerial titles in the Non-Competitive Class, subject to Rule X, Part I with number of positions authorized as indicated:

<u>Title</u> <u>Code</u> <u>Number</u>	Class of Positions	Salary Range	Number of Positions Authorized
10154	Deputy Executive Director (HA)	##	12#
			$\# Add\ 12, Delete\ 1$
10174	Assistant Executive	##	23#
	Director (HA)		#Add 23, Delete 4

These are Management Classes of positions paid in accordance with the Pay Plan for Management Employees. Salaries for these positions are set at a rate in accordance with duties and responsibilities. Part I positions are designated as confidential or policy influencing under Rule 3.2.3 (b) of the Personnel Rules and Regulations of the City of New York and therefore, are not covered by Section 75 of the Civil Service Law.

DEPARTMENT OF CITYWIDE ADMINISTRATIVE SERVICES Lisette Camilo Commissioner

Accessibility questions: accessibility@dcas.nyc.gov, (212) 386-0256, by: Wednesday, March 18, 2020, 5:00 P.M.



☞ m16-18

#Add 4, Delete 2

DIVISION OF CITYWIDE PERSONNEL SERVICES PROPOSED AMENDMENT TO CLASSIFICATION

PUBLIC NOTICE IS HEREBY GIVEN of a public hearing, to amend the Classification of the Classified Service of the City of New York.

A public hearing will be held by the Commissioner of Citywide Administrative Services in accordance with Rule 2.6 of the Personnel Rules and Regulations of the City of New York, at 22 Reade Street, Spector Hall, 1st Floor, New York, NY 10007, on March 25, 2020, at 10:00 A M.

For more information go to the DCAS website, at: https://www1.nyc.gov/site/dcas/about/public-hearings.page

RESOLVED, that the classification of the Classified Service of the City of New York is hereby amended, under the heading **THE OFFICE OF THE BROOKLYN BOROUGH PRESIDENT [012]** as follows:

I. By including the following non-managerial titles and positions in the Exempt class, subject to Rule X, as indicated:

<u>Title Code</u>	Class of Positions	$\frac{\text{No. of Positions}}{\text{Authorized}}$
13210	Assistant to the President	20
XXXXX	Special Assistant to the President (BPK)	2
XXXXX	Research and Liaison Coordinator (BPK)	4
XXXXX	Chauffeur-Attendant (BPK)	3

Accessibility questions: accessibility@dcas.nyc.gov, (212) 386-0256, by: Wednesday, March 18, 2020, 5:00 P.M.

ði

ず m16-18

DIVISION OF CITYWIDE PERSONNEL SERVICES PROPOSED AMENDMENT TO CLASSIFICATION

PUBLIC NOTICE IS HEREBY GIVEN of a public hearing, to amend the Classification of the Classified Service of the City of New York.

A public hearing will be held by the Commissioner of Citywide Administrative Services in accordance with Rule 2.6 of the Personnel Rules and Regulations of the City of New York, at 22 Reade Street, Spector Hall, 1st Floor, New York, NY 10007, on March 25, 2020, at 10:00 A.M.

For more information go to the DCAS website, at: http://www.nyc.gov/html/dcas/html/work/Public_Hearing.shtml.

RESOLVED, that the Classification of the Classified Service of the City of New York is hereby amended, under the heading of **NEW YORK CITY TRANSIT AUTHORITY [998]** as follows:

I. To classify the following title in the Exempt Class, subject to Rule X with number of positions authorized as indicated:

Title Code Number	Class of Positions	Annual Sala Effective		Number of Authorized
		Incumbent Minimum	Maximum	Positions
12814	Confidential Secretary # delete 7, add 50	\$54,027	\$91,310	50#

Accessibility questions: accessibility@dcas.nyc.gov, (212) 386-0256, by: Wednesday, March 18, 2020, 5:00 P.M.



☞ m16-18

CIVIC ENGAGEMENT COMMISSION

■ MEETING

The Civic Engagement Commission will hold a public meeting, at 4:00 P.M., on Wednesday, March 25th, 2020, at 1 Centre Street in the Public Hearing Room, 9th Floor, (North Entrance), Borough of Manhattan, New York, NY 10007. The Commission will discuss the final revision made, to the proposed methodology for the Poll Site Language Assistance Program, based on the public comments submitted. The Poll Site Language Assistance Program provides interpreters, at New York City poll sites to assist limited English Proficient (LEP) voters with casting a ballot.

In November 2018, New York City voters approved Charter revisions that established the New York City Civic Engagement Commission, which can be found in Chapter 76 of the New York City Charter. The Commission's purpose is to enhance civic participation through a variety of initiatives, including participatory budgeting, expanded poll site interpretation and assistance to community boards.

For more information about the Commission, please visit the Commission's website.

The meeting is open, to the public CEC will provide a period, at the end of its meeting for public comment related, to the mission and activities of the Commission. Please note that public comment is limited to three minutes. This time is intended for comment and is not designated for questions and answers. To allow for comment in an orderly fashion, please sign up by emailing your name and affiliation to info@ civicengagement.nyc.gov, by 5:00 P.M., Monday, March 23rd, 2020.

What if I need assistance to participate in the meeting? The meeting location is accessible to individuals using wheelchairs or other mobility devices. Free induction loop systems and ASL interpreters will be available upon request. Free interpretation services will be available in Spanish. Other languages also will be available upon request. Please make any such requests or other accessibility requests, no later than 5:00 P.M., Thursday, March 19th, 2020, by emailing info@ civicengagement.nyc.gov, or calling (646) 769-6026.

The public can view a live stream of this meeting along with past Commission meetings and hearings on the Commission's website, in the Meetings section.

Accessibility questions: Francis Urroz (646) 769-6026, info@civicengagement.nyc.gov, by: Thursday, March 19, 2020, 6:00 P.M.



m11-20

COMMUNITY BOARDS

■ PUBLIC HEARINGS

CORRECTED NOTICE

NOTICE IS HEREBY GIVEN that the following matters have been scheduled for public hearing by Community Board:

BOROUGH OF THE BRONX

COMMUNITY BOARD NO. 10 - Thursday, March 19, 2020, 7:00 P.M., Villa Barone Manor, 737 Throggs Neck Expressway, Bronx, NY 10465.

2019-171-BZ

An application, to the New York City Board of Standards and Appeals on seeking a Special Permit, pursuant to Zoning Resolution 73-211. The application seeks a Special Permit, to permit the operation of an Automotive Service Station (UG16B), with an accessory convenience store contrary to Zoning Resolution 32-10, C2-2/R6 and M1-1 zoning districts, at 1610 Eastchester Road aka 1490 Williamsbridge Road, Block 4081, Lot 4, Borough of the Bronx.

Accessibility questions: Bronx Community Board #10: (718) 892-1161 bx10@cb.nyc.gov, by: Monday, March 16, 2020, 5:00 P.M.



m11-19

NOTICE IS HEREBY GIVEN that the following matter has been scheduled for public hearing by Community Board:

BOROUGH OF THE BRONX

COMMUNITY BOARD NO. 10 - Thursday, March 19, 2020, 7:00 P.M., Villa Barone Manor, 737 Throggs Neck Expressway, Bronx, NY 10465.

ULURP-N200216 ECX, DCA #13417-2019-ASWC IN THE MATTER OF an application submitted by the NYC Department of City Planning and the NYC Department of Consumer Affairs, for the renewal of an enclosed sidewalk cafe for George's Restaurant, 3000 Buhre Avenue, Bronx, NY 10461, for 11 tables and 44 chairs.

Accessibility questions: Bronx CB #10, (718) 892-1161, by: Monday, March 16, 2020, 4:00 P.M.



m13-19

BOARD OF EDUCATION RETIREMENT SYSTEM

■ MEETING

The Board of Trustees of the Board of Education Retirement System, will be meeting, at 5:00 P.M., on Wednesday, March 18, 2020, at The High School of Fashion Industries, at 225 West 24th Street, Room 821, New York, NY 10011.

m4-18

EMPLOYEES' RETIREMENT SYSTEM

■ MEETING

Please be advised, that the next Investment Meeting of the Board of Trustees of the New York City Employees' Retirement System, has been scheduled for Wednesday, March 18, 2020, at 9:00 A.M. To be held, at the NYC Comptroller's Office, 1 Centre Street, 10th Floor, Room 1005 Northside, New York, NY 10007.

m11-17

NEW YORK CITY FIRE PENSION FUND

■ MEETING

Please be advised, that the trustees of the New York City Fire Pension Fund, will be holding a Board of Trustees Meeting, on March 18, 2020, at 9:00 A.M. To be held, at the Municipal Building, One Centre Street, New York, NY.



m12-18

HOUSING AUTHORITY

■ MEETING

The next Board Meeting of the New York City Housing Authority, is scheduled, for Wednesday, March 25, 2020, at 10:00 A.M., in the Board Room, on the 12th Floor, of 250 Broadway, New York, NY (unless otherwise noted). Copies of the Calendar, will be available, on NYCHA's website, or may be picked up, at the Office of the Corporate Secretary, at 250 Broadway, 12th Floor, New York, NY, no earlier than 24 hours before the upcoming Board Meeting. Copies of the Minutes, will also be available, on NYCHA's website, or may be picked up, at the Office of the Corporate Secretary, no earlier than 3:00 P.M., on the Thursday following the Board Meeting.

Any changes to the schedule, will be posted here, and on NYCHA's website, at http://www1.nyc.gov/site/nycha/about/board-calendar.page, to the extent practicable, at a reasonable time, before the meeting.

The meeting, is open to the public. Pre-Registration, at least 45 minutes before the scheduled Board Meeting, is required by all speakers. Comments are limited to the items on the Calendar. Speaking time will be limited to three minutes. The public comment period will conclude upon all speakers being heard or, at the expiration of 30 minutes allotted by law, for public comment, whichever occurs first.

The meeting, will be streamed live, on NYCHA's website, at http://nyc.gov/nycha, and http://on.nyc.gov/boardmeetings.

For additional information, please visit NYCHA's website, or contact (212) 306-6088.

Accessibility questions: Office of the Corporate Secretary by phone at (212) 306-6088, or by email, at corporate.secretary@nycha.nyc.gov, by: Wednesday, March 11, 2020, 5:00 P.M.



m4-25

INDEPENDENT BUDGET OFFICE

■ PUBLIC HEARINGS

The New York City Independent Budget Office Advisory Board, will hold a meeting on Tuesday, March 24, beginning at 8:30 A.M., at the offices of the NYC Independent Budget Office, 110 William Street, 14th Floor. There will be an opportunity for the public to address the advisory board during the public portion of the meeting.

Accessibility questions: Doug Turetsky (212) 442-0629, dougt@ibo.nyc. ny.us, by: Monday, March 23, 2020, 5:00 P.M.



m9-24

OFFICE OF LABOR RELATIONS

■ MEETING

The New York City Deferred Compensation Plan Board, will hold its next Deferred Compensation Plan Hardship Board meeting, on Thursday, March 19, 2020, at 3:00 P.M. The meeting will be held, at 22 Cortlandt Street, 28th Floor, Conference Room A, New York, NY 10007.

LANDMARKS PRESERVATION COMMISSION

■ PUBLIC HEARINGS

NOTICE IS HEREBY GIVEN that, pursuant to the provisions of Title 25, Chapter 3 of the Administrative Code of the City of New York (Sections 25-303, 25-307, 25-308, 25-309, 25-313, 25-318, 25-320) on Tuesday, March 24, 2020, a public hearing will be held, at 1 Centre Street, 9th Floor, Borough of Manhattan with respect, to the following properties and then followed by a public meeting. The final order and estimated times for each application will be posted on the Landmarks Preservation Commission website, the Friday before the hearing. Any person requiring reasonable accommodation in order to participate in the hearing or attend the meeting should contact the Landmarks Commission, no later than five (5) business days before the hearing or meeting.

295 Clermont Avenue - Fort Greene Historic District LPC-20-02842 - Block 2105 - Lot 15 - Zoning: R6B CERTIFICATE OF APPROPRIATENESS

A Second Empire style rowhouse, built in 1867. Application is to construct a side yard addition.

5 Hampton Place - Crown Heights North III Historic District LPC-20-04101 - Block 1244 - Lot 40 - Zoning: 17A CERTIFICATE OF APPROPRIATENESS

A Colonial Revival style rowhouse, designed by Irving B. Ells and built in 1899-1902. Application is to alter the rear façade.

112-07 178th Street - Addisleigh Park Historic District LPC-20-07066 - Block - Lot 27 - Zoning: R-2 CERTIFICATE OF APPROPRIATENESS

A free-standing house and garage, designed by H.T. Aspinwall and built in 1930-1932. Application is to replace roofing.

15 Center Drive - Douglaston Historic District LPC-19-37705 - Block 8064 - Lot 87 - Zoning: R1-2 CERTIFICATE OF APPROPRIATENESS

A Tudor Cottage style house, built c. 1920. Application is to replace windows and construct a rear yard addition.

657 Greenwich Street, aka 653-677 Greenwich Street, 132-144 Christopher Street - Greenwich Village Historic District

LPC-20-07474 - Block 605 - Lot 31, 7501 - Zoning: R6 CERTIFICATE OF APPROPRIATENESS

A Federal style church building, built in 1821-1822; a Federal style rowhouse built in 1825-1826; and a school building, designed by Thomas M. Bell and built in 1955. Application is to alter a fence.

446 Broadway - SoHo-Cast Iron Historic District LPC-20-05818 - Block 232 - Lot 6 - Zoning: M1-5B CERTIFICATE OF APPROPRIATENESS

A store building, designed by J.B. Snook and built in 1876-1877. Application is to install storefront and entrance infill and alter vault light covers.

68 West 10th Street - Greenwich Village Historic District LPC-20-03340 - Block 575 - Lot 8 - Zoning: C4-5R6 CERTIFICATE OF APPROPRIATENESS

A Romanesque Revival style apartment house, designed by George Keister and built 1892. Application is to alter masonry openings and the areaway.

66 & 68 West 10th Street - Greenwich Village Historic District LPC-20-03341 - Block 573 - Lot 9 - Zoning: R6 & C4-5R6 MODIFICATION OF USE AND BULK

A Romanesque Revival style apartment house, designed by George Keister and built 1892. Application is to request that the Landmarks Preservation Commission, issue a report to the City Planning Commission, relating to an application for a Modification of Use, pursuant to Section 74-711 of the Zoning Resolution.

242 West 10th Street - Greenwich Village Historic District LPC-20-07360 - Block 619 - Lot 14 - Zoning: R6 CERTIFICATE OF APPROPRIATENESS

A late Italianate style apartment house, built in 1860. Application is to install through-the-wall HVAC units.

240 West 10th Street - Greenwich Village Historic District LPC-20-07361 - Block 619 - Lot 15 - Zoning: R6 CERTIFICATE OF APPROPRIATENESS

A late Italianate style apartment house, built in 1860. Application is to install through-the-wall HVAC units.

610 Fifth Avenue, 620 Fifth Avenue, 626 Fifth Avenue, 630 Fifth Avenue, 636 Fifth Avenue, 1 Rockefeller Plaza and 30 Rockefeller Plaza -

LPC-20-07949 - Block Mult - Lot Mult - Zoning: C5-2.5, C5-3 CERTIFICATE OF APPROPRIATENESS

Seven office buildings, including The British Building; La Maison

Francaise; Palazzo d'Italia; International Building; International Building North; 1 Rockefeller Plaza Building; and RCA Building, designed by a consortium of architects known as the Associated Architects, with portions, designed by a group of fine artists, built in 1932-34 and 1936-38 as parts of an Art Deco style office, commercial and entertainment complex. Application is to establish a Master Plan, governing the future installation of storefronts and signage.

630 Fifth Avenue aka 45 Rockefeller Plaza - Individual Landmark

LPC-20-07947 - Block 1266 - Lot 1 in part - Zoning: C5-2.5, C5-3 CERTIFICATE OF APPROPRIATENESS

An office tower with lower eastern wings (626 and 636 Fifth Avenue), designed by a consortium of architects, known as the Associated Architects, with portions designed by a group of fine artists, built in 1933-34 as part of an Art Deco style office, commercial and entertainment complex. Application is to install signage.

630 Fifth Avenue aka 45 Rockefeller Plaza, 1 Rockefeller Plaza and 50 Rockefeller Plaza - Individual Landmark LPC-20-07948 - Block Mult - Lot Mult - Zoning: C5-2.5, C5-3 CERTIFICATE OF APPROPRIATENESS

Three office buildings, designed by a consortium of architects known as the Associated Architects, with portions, designed by a group of fine artists, built in 1933-34 and 1936-1938 as parts of an Art Deco style office, commercial and entertainment complex. Application is to modify openings and replace storefront and entry infill.

34 East 70th Street - Upper East Side Historic District LPC-20-08145 - Block 1384 - Lot 46 - Zoning: R8B CERTIFICATE OF APPROPRIATENESS

A Neo-Medieval style residence, originally built as two rowhouses in 1884-85, altered and combined by William Lawrence Bottomley in 1924. Application is to alter the façade, construct rooftop and rear yard additions, excavate the areaway and modify masonry openings.

420 Riverside Drive - Morningside Heights Historic District LPC-19-40117 - Block 1896 - Lot 1 - Zoning: R8 CERTIFICATE OF APPROPRIATENESS

An Renaissance Revival style apartment building, designed by Gaetan Ajello and built in 1911-12. Application is to establish a Master Plan, governing the future installation of windows.

NOTICE IS HEREBY GIVEN that, pursuant to the provisions of Title 25, Chapter 3 of the Administrative Code of the City of New York (Sections 25-303, 25-307, 25-308, 25-309, 25-313, 25-318, 25-320), on Tuesday, March 17, 2020, a public hearing will be held, at 1 Centre Street, 9th Floor, Borough of Manhattan, with respect to the following properties and then followed by a public meeting. The final order and estimated times, for each application, will be posted on the Landmarks Preservation Commission website, the Friday before the hearing. Any person requiring reasonable accommodation in order to participate in the hearing or attend the meeting, should contact the Landmarks Commission, no later than five (5) business days, before the hearing or

134 Greenpoint Avenue - Greenpoint Historic District LPC-20-01260 - Block 2563 - Lot 32 - Zoning: R6A CERTIFICATE OF APPROPRIATENESS

An altered flathouse, designed by Claus Dunkhase and built in 1890. Application is to alter the façade.

136 Fort Greene Place - Brooklyn Academy of Music Historic District

LPC-20-07252 - Block 2112 - Lot 54 - Zoning: R6B CERTIFICATE OF APPROPRIATENESS

An Italianate style rowhouse, designed by Effingham H. Nichols and built in 1859. Application is to replace windows.

120 Broadway - Individual Landmark LPC-20-04905 - Block 47 - Lot 7501 - Zoning: C5-5 CERTIFICATE OF APPROPRIATENESS

A Beaux-Arts style office building, designed by E. R. Graham and built in 1913-15. Application is to modify a window opening and install a barrier-free access ramp and entrance infill.

61-63 Crosby Street - SoHo-Cast Iron Historic District Extension

LPC-20-04189 - Block 482 - Lot 13 - Zoning: M1-5B MODIFICATION OF USE AND BULK

An Italianate style store and loft building, with Neo-Grec style features, designed by W. Joralemon and built in 1873-1874, and altered by Theodore A. Tribit in 1875. Application is to request that the Landmarks Preservation Commission issue a report to the City Planning Commission, relating to an application for a Modification of Use and Bulk, pursuant to Section 74-711 of the Zoning Resolution.

71 Jane Street - Greenwich Village Historic District LPC-20-06985 - Block 642 - Lot 63 - Zoning: R6 CERTIFICATE OF APPROPRIATENESS

A Greek Revival style rowhouse, built in 1846-47. Application is to construct a rear yard addition, excavate the rear yard, and modify

16 Leroy Street - Greenwich Village Historic District Extension II LPC-20-03507 - Block 586 - Lot 15 - Zoning: R6 CERTIFICATE OF APPROPRIATENESS

A Greek Revival style rowhouse, built c. 1835. Application is to construct a rear yard addition, and install solar panels and a skylight.

196 6th Avenue - Sullivan-Thompson Historic District LPC-20-06205 - Block 504 - Lot 14 - Zoning: R7-2 CERTIFICATE OF APPROPRIATENESS

A Postmodern style apartment building, originally built as a police station by Nathaniel Bush in 1893, and redesigned by Terrance R. Williams in 1987. Application is to replace a solarium and construct a

1158 Broadway - Madison Square North Historic District LPC-20-05685 - Block 829 - Lot 30 - Zoning: M1-6 CERTIFICATE OF APPROPRIATENESS

A building, originally built in 1880-81 and converted to an office building, with a new façade in 1959. Application is to alter a storefront and install signage and an awning.

1501 Broadway, aka 1493-1505 Broadway, 201-215 West 43rd Street, and 200-214 West 44th Street - Individual Landmark LPC-20-06239 - Block 1015 - Lot 29 - Zoning: C6-7T MISCELLANEOUS - AMENDMENT

A French Beaux-Arts style setback skyscraper, designed by Cornelius Ward Rapp and George Leslie Rapp and built in 1926-1927. Application is to amend Certificate of Appropriateness 19-21562, establishing a master plan for the future installation of storefronts and signage, and to instaÎl a marquee.

610 Fifth Avenue, 620 Fifth Avenue, 626 Fifth Avenue, 630 Fifth Avenue, 636 Fifth Avenue, 1 Rockefeller Plaza, 30 Rockefeller

LPC-20-07949 - Block Mult - Lot Mult - Zoning: C5-2.5, C5-3 CERTIFICATE OF APPROPRIATENESS

Seven office buildings, including The British Building; La Maison Francaise; Palazzo d'Italia; International Building; International Building North; 1 Rockefeller Plaza Building; and RCA Building, designed by a consortium of architects, known as the Associated Architects, with portions designed by a group of fine artists, built in 1932-34 and 1936-38 as parts of an Art Deco style office, commercial and entertainment complex. Application is to establish a Master Plan governing the future installation of storefronts and signage

630 Fifth Avenue aka 45 Rockefeller Plaza - Individual Landmark LPC-20-07947 - Block 1266 - Lot 1 in part - Zoning: C5-2.5, C5-3 CERTIFICATE OF APPROPRIATENESS

An office tower with lower eastern wings (626 and 636 Fifth Avenue), designed by a consortium of architects known as the Associated Architects, with portions designed by a group of fine artists, built in 1933-34 as part of an Art Deco style office, commercial and entertainment complex. Application is to install signage

630 Fifth Avenue aka 45 Rockefeller Plaza, 1 Rockefeller Plaza, 50 Rockefeller Plaza - Individual Landmark LPC-20-07948 - Block Mult - Lot Mult - Zoning: C5-2.5, C5-3 CERTIFICATE OF APPROPRIATENESS

Three office buildings, designed by a consortium of architects known as the Associated Architects, with portions designed by a group of fine artists, built in 1933-34 and 1936-1938, as parts of an Art Deco style office, commercial and entertainment complex. Application is to modify openings and replace storefront and entry infill.

120 West 74th Street - Upper West Side/Central Park West Historic District

LPC-20-05622 - Block 1145 - Lot 41 - Zoning: R8B CERTIFICATE OF APPROPRIATENESS

A Queen Anne/Romanesque Revival style rowhouse, designed by Thom & Wilson and built in 1886-1887. Application is to alter the areaway and construct a ramp and garbage enclosure.

2 West 67th Street - Upper West Side/Central Park West Historic

District LPC-19-41013 - Block 1119 - Lot 36 - Zoning: R10A - C4-7 CERTIFICATE OF APPROPRIATENESS

A Neo-Renaissance style studio building, designed by Rich & Mathesius and built in 1919. Application is to replace windows.

244 Riverside Drive - Riverside - West End Historic District **Extension II**

LPC-20-05813 - Block 1887 - Lot 36 - Zoning: R10A
CERTIFICATE OF APPROPRIATENESS
A Renaissance Revival style tenement building, designed by Robert T.
Lyons and built in 1907. Application is to install barrier-free access

1295 Madison Avenue (aka 43 East 92nd Street) - Expanded Carnegie Hill Historic District LPC-20-06688 - Block 1504 - Lot 20 - Zoning: R10 C1-5

CERTIFICATE OF APPROPRIATENESS

A Neo-Renaissance style hotel building, designed by Louis Korn and built in 1899-1900. Application is to alter facades, fill in light courts and construct a rooftop addition.

404 Richmond Terrace - St. George/New Brighton Historic District LPC-20-04704 - Block 3 - Lot 40 - Zoning: R3AR5 CERTIFICATE OF APPROPRIATENESS

A Greek Revival style freestanding house, built c. 1835 and altered in 1924-25 by Sibley & Fetherston. Application is to legalize site work completed in non-compliance with Certificate of Appropriateness 16-8956 and Miscellaneous/Amendment 18-6025.

NOTICE IS HEREBY GIVEN that, pursuant to the provisions of Title 25, Chapter 3 of the Administrative Code of the City of New York (Sections 25-303, 25-307, 25-308, 25-309, 25-313, 25-318, 25-320) on Tuesday, March 24, 2020, a public hearing will be held, at 1 Centre Street, 9th Floor, Borough of Manhattan, with respect to the following properties and then followed by a public meeting. The final order and estimated times for each application will be posted on the Landmarks Preservation Commission website, the Friday before the hearing. Any person requiring reasonable accommodation in order to participate in the hearing or attend the meeting should contact the Landmarks Commission, no later than five (5) business days before the hearing or

Manida Street Historic District LP-2644 - Block - Lot - Zoning: ITEM PROPOSED FOR PUBLIC HEARING

The proposed Manida Street Historic District consists of the properties, bounded by a line beginning on the eastern curbline of Manida Street at a point on a line extending westerly from the northern property line of 870 Manida Street, and extending easterly along said line and along the northern property line of 870 Manida Street, southerly along the eastern property lines of 870, to 814 Manida Street, westerly along the southern property line of 814 Manida Street, to the eastern curbline of Manida Street, northerly along said curbline, to a point on a line extending easterly from the southern property line of 819 Manida Street, westerly along said line across Manida Street and along the southern property line of 819 Manida Street, northerly along the western property lines of 819, to 861 Manida Street, easterly along the northern property line of 861 Manida Street and across Manida Street, to its eastern curbline, and northerly along said curbline, to the point of beginning.

m11-24

BOARD OF STANDARDS AND APPEALS

■ PUBLIC HEARINGS

April 7, 2020, 10:00 A.M.

NOTICE IS HEREBY GIVEN of a public hearing, Tuesday morning, April 7, 2020, 10:00 A.M., in Spector Hall, 22 Reade Street, New York, NY 10007, on the following matters:

SPECIAL ORDER CALENDAR

551-37-BZ

APPLICANT – Eric Palatnik, P.C., for 91-23 LLC, owner. SUBJECT – Application March 11, 2016 – Amendment (§11-413) to permit a change in use, from an Automotive Repair Facility (UG 16B) to Automobile Sales (UG 16B). R1-2 zoning district.

PREMISES AFFECTED – 233-02 Northern Boulevard, Block 8166, Lot 20, Borough of Queens. **COMMUNITY BOARD #11Q**

334-78-BZ

APPLICANT – Eric Palatnik, P.C., for 9123 LLC, owner. SUBJECT – Application August 23, 2019 – Extension of Term of a previously approved Variance (§72-21) which permitted the operation of an Automotive Repair Facility (UG 16B), which expired on July 24, 2019. R1-2 zoning district.

PREMISES AFFECTED – 233-20 Northern Boulevard, Block 8166, Lot

25, Borough of Queens. COMMUNITY BOARD #11Q

APPLICANT – Capell Barrnett Matalon & Schoenfeld LLC, for 152-65 Realty Company LLC, owner. SUBJECT - Application October 1, 2019 - Extension of Term of a previously approved Variance (§72-21) which permitted a warehouse (UG 16) and trucking terminal (UG 17) with accessory offices, loading and unloading contrary to use regulations, which expired on July 11, 2016; Amendment to permit a change in the hours of operation and a request to eliminate the term. C2-2/R3-1 zoning district.

PREMISES AFFECTED - 152-65 Rockaway Boulevard, Block 12278, Lot 60, Borough of Queens.

COMMUNITY BOARD #12Q

72-04-BZ

APPLICANT - Eric Palatnik, P.C, for BWAY-129th Street, Gasoline Corp., owner.

SUBJECT - Application October 18, 2019 - Extension of Term (§11-411) of a previously approved variance which permitted the operation of an Automotive Service Station (UG 16B) (Getty), which expires on June 3, 2020. C1-2/R6 & R6 zoning district.

PREMISES AFFECTED – 141-54 Northern Boulevard, Block 5012, Lot Borough of Queens.

CÓMMUNITY BOARD #7Q

APPEALS CALENDAR

2018-35-A

APPLICANT - Rothkrug Rothkrug & Spector LLP, for Richmond County Construction and Development Corp., owner. SUBJECT - Application March 5, 2018 - Variance of the 2014 Building Code to permit the change in use and corresponding alteration of an existing building, contrary to §28-101.4.1 to §28-101.4.4 of the building

code. M-1 zoning district. PREMISES AFFECTED – 22 Van Street, Block 187, Lot 152, Borough of Staten Island.

COMMUNITY BOARD #1SI

2019-90-A

APPLICANT – Riverside Tenants Association c/o Stephen Dobkin, for Joralemon Realty NY LLC c/o Pinnacle Managing Co. LLC, owner. SUBJECT – Application May 10, 2019 – Appeal of a New York City Department of Buildings challenging the validity of a building permit dated April 10, 2019. R2 Brooklyn Heights Historic District PREMISES AFFECTED – 24, 32 Joralemon Streets, 10, 20, 30 Columbia Place, Block 258, Lot 17, Borough of Brooklyn. COMMUNITY BOARD #2BK

April 7, 2020, 1:00 P.M.

NOTICE IS HEREBY GIVEN of a public hearing, Tuesday afternoon, March 24, 2020, at 1:00 P.M., in Spector Hall, 22 Reade Street, New York, NY 10007, on the following matters:

ZONING CALENDAR

2018-142-BZ

APPLICANT – Dennis P. George, owner.
SUBJECT – Application August 29, 2018 – Variance (§72-21) to permit the development of a two-story plus attic & cellar Use Group ("UG") 2 residential building, contrary to ZR §§22-00 (Zero Lot line building) & § 32-461a (Side Yard less than minimum required). R3-1 zoning district. PREMISES AFFECTED – 204-23 46th Road, Block 7304, Lot 53, Borough of Queens

COMMUNITY BOARD #19Q

2019-187-BZ

APPLICANT – Rothkrug Rothkrug & Spector LLP, for Bricktown Pass LLC, owner; Furie Spa Inc., lessee.

SUBJECT – Application July 3, 2019 – Special Permit (§73-36) to permit the operation of a physical cultural establishment (Hand and Stone Massage and Facial Spa), contrary to ZR 32-10. C4-1 Special South Richmond zoning district. PREMISES AFFECTED – 205 Bricktown Way, Block 7452, Lot 100,

Borough of Staten Island.

COMMUNITY BOARD #3SI

2019-205-BZ

APPLICANT – Goldman Harris LLC, for Jean's Place Housing Development Fund Corporation, owner.

SUBJECT – Application August 16, 2019 – Variance (§72-21) to permit the development of a 9-story residential building with 129 units of affordable independent residences for seniors, contrary to ZR §42-10. M1-1 zoning district

PREMISES AFFECTED - 485 Van Sinderen Avenue, Block 3799, Lot 1, Borough of Brooklyn

COMMUNITY BOARD #1BK

2020-2-BZ

APPLICANT - Law Office of Emily Simons PLLC, for LDR Realty Corp., owner.

SUBJECT – Application January 8, 2020 – Special Permit (§73-53) to allow the enlargement of an existing non-conforming manufacturing building, contrary to use regulations (\$22-00). R6B zoning district. PREMISES AFFECTED – 318-320 54th Street (aka 5401 3rd Avenue) Block 822, Lot 11, Borough of Brooklyn.

COMMUNITY BOARD #7BK

Margery Perlmutter, Chair/Commissioner

Accessibility questions: mmilfort@bsa.nyc.gov, (212) 386-0078, by: Friday, April 3, 2020, 4:00 P.M.



TRANSPORTATION

■ PUBLIC HEARINGS

NOTICE IS HEREBY GIVEN, pursuant to law, that the following proposed revocable consents, have been scheduled for a public hearing by the New York City Department of Transportation. The hearing will be held at 55 Water Street, 9th Floor, Room 945, commencing at 2:00 P.M. on Wednesday, March 25, 2020. Interested parties can obtain copies of proposed agreements or request sign-language interpreters (with at least seven days prior notice) at 55 Water Street, 9th Floor SW, New York, NY 10041, or by calling (212) 839-6550.

#1 IN THE MATTER OF a proposed revocable consent authorizing 777 Washington LLC, to continue to maintain and use a snowmelt system, in the south sidewalk of Jane Street, east of Washington Street, and in the east sidewalk of Washington Street, south of Jane Street, in the Borough of Manhattan. The proposed revocable consent is for a term of ten years from July 1, 2019 to June 30, 2029 and provides among other terms and conditions for compensation payable to the City according to the following schedule: R.P. #1333

```
For the period July 1, 2019 to June 30, 2020 - $3,432 For the period July 1, 2020 to June 30, 2021 - $3,484 For the period July 1, 2021 to June 30, 2022 - $3,536 For the period July 1, 2022 to June 30, 2023 - $3,588 For the period July 1, 2023 to June 30, 2024 - $3,640 For the period July 1, 2024 to June 30, 2025 - $3,692 For the period July 1, 2025 to June 30, 2026 - $3,744 For the period July 1, 2026 to June 30, 2027 - $3,796 For the period July 1, 2027 to June 30, 2028 - $3,848 For the period July 1, 2028 to June 30, 2029 - $3,900
```

the maintenance of a security deposit in the sum of \$4,000 and the insurance shall be in the amount of Two Million Dollars (\$2,000,000) per occurrence for bodily injury and property damage, One Million Dollars (\$1,000,000) for personal and advertising injury, Two Million Dollars (\$2,000,000) aggregate, and Two Million Dollars (\$2,000,000) products/completed operations.

#2 IN THE MATTER OF a proposed revocable consent authorizing 980 Madison Owner LLC, to continue to maintain and use a sculptural group, on the face of building, on the west sidewalk of Madison Avenue, between East 76th and East 77th Streets, in the Borough of Manhattan. The proposed revocable consent is for a term of ten years from July 1, 2019 to June 30, 2029, and provides among other terms and conditions for compensation payable to the City according to the following schedule: R.P. #96

```
For the period July 1, 2019 to June 30, 2020 - $4,536 For the period July 1, 2020 to June 30, 2021 - $4,605 For the period July 1, 2021 to June 30, 2022 - $4,674 For the period July 1, 2022 to June 30, 2023 - $4,743 For the period July 1, 2023 to June 30, 2024 - $4,812 For the period July 1, 2024 to June 30, 2025 - $4,881 For the period July 1, 2025 to June 30, 2026 - $4,950 For the period July 1, 2025 to June 30, 2026 - $5,019 For the period July 1, 2027 to June 30, 2028 - $5,088 For the period July 1, 2028 to June 30, 2029 - $5,157
```

the maintenance of a security deposit in the sum of \$5,200 and the insurance shall be in the amount of Two Million Dollars (\$2,000,000) per occurrence for bodily injury and property damage, One Million Dollars (\$1,000,000) for personal and advertising injury, Two Million Dollars (\$2,000,000) aggregate, and Two Million Dollars (\$2,000,000) products/completed operations.

#3 IN THE MATTER OF a proposed revocable consent authorizing Beth Israel Medical Center, to continue to maintain and use the vaults, under the south sidewalk of East 17th Street east of Nathan D. Perlman Place, and under the east sidewalk of Nathan D. Perlman Place south of East 17th Street, in the Borough of Manhattan. The proposed revocable consent is for a term of ten years from July 1, 2019 to June 30, 2029, and provides among other terms and schedule: R.P. #1712

```
For the period July 1, 2019 to June 30, 2020 - $28,470 For the period July 1, 2020 to June 30, 2021 - $28,904 For the period July 1, 2021 to June 30, 2022 - $29,338 For the period July 1, 2022 to June 30, 2023 - $29,772 For the period July 1, 2023 to June 30, 2024 - $30,206 For the period July 1, 2024 to June 30, 2025 - $30,640 For the period July 1, 2025 to June 30, 2026 - $31,074 For the period July 1, 2026 to June 30, 2027 - $31,508 For the period July 1, 2027 to June 30, 2028 - $31,942 For the period July 1, 2028 to June 30, 2029 - $32,376
```

the maintenance of a security deposit in the sum of \$32,400 and the insurance shall be in the amount of Two Million Dollars (\$2,000,000) per occurrence for bodily injury and property damage, One Million Dollars (\$1,000,000) for personal and advertising injury, Two Million

Dollars (\$2,000,000) aggregate, and Two Million Dollars (\$2,000,000) products/completed operations.

#4 IN THE MATTER OF a proposed revocable consent authorizing BOP NW Loft LLC, to construct, maintain and use 27 security bollards along the south sidewalk of West 33rd Street, between Ninth Avenue and Tenth Avenue, in the Borough of Manhattan. The proposed revocable consent is for a term of ten years from the Approval Date by the Mayor and provides among other terms and conditions for compensation payable to the City according to the following schedule: **R.P. #2478**

There shall be no compensation required for this Consent in accordance with Title 34 Section 7-04(a)(33) of the Rules of the City of New York.

the maintenance of a security deposit in the sum of \$25,000 and the insurance shall be in the amount of Two Million Dollars (\$2,000,000) per occurrence for bodily injury and property damage, One Million Dollars (\$1,000,000) for personal and advertising injury, Two Million Dollars (\$2,000,000) aggregate, and Two Million Dollars (\$2,000,000) products/completed operations.

#5 IN THE MATTER OF a proposed revocable consent authorizing Consolidated Edison Company of New York, Inc., to construct, maintain and use a gas main, 10-inch outside diameter with plastic casing and 16-inch outside diameter with steel casing, under the City Island Bridge, between City Island Avenue and Pelham Bay Park, in the Borough of the Bronx. The proposed revocable consent is for a term of ten years from the approval Date by the Mayor and provides among other terms and conditions for compensation payable to the City according to the following schedule: **R.P. #2506**

```
From the Approval Date to June 30, 2020 - $6,154/per annum For the period July 1, 2020 to June 30, 2021 - $6,235 For the period July 1, 2021 to June 30, 2022 - $6,316 For the period July 1, 2022 to June 30, 2023 - $6,397 For the period July 1, 2023 to June 30, 2023 - $6,397 For the period July 1, 2023 to June 30, 2024 - $6,478 For the period July 1, 2024 to June 30, 2025 - $6,559 For the period July 1, 2025 to June 30, 2026 - $6,640 For the period July 1, 2026 to June 30, 2027 - $6,721 For the period July 1, 2027 to June 30, 2028 - $6,802 For the period July 1, 2028 to June 30, 2029 - $6,883 For the period July 1, 2029 to June 30, 2030 - $6,964
```

the maintenance of a security deposit in the sum of \$150,000 and the insurance shall be in the amount of Thirty Five Million Dollars (\$35,000,000) per occurrence for bodily injury and property damage, Five Million Dollars (\$5,000,000) for personal and advertising injury, Thirty Five Million Dollars (\$35,000,000) aggregate, and Five Million Dollars (\$5,000,000) products/completed operations.

#6 IN THE MATTER OF a proposed revocable consent authorizing Grand Millennium Condominium, to continue to maintain and use an electrical conduit under and along the west sidewalk of Broadway, south of West 67th Street, under and along the south sidewalk of West 67th Street, west of Broadway, in the Borough of Manhattan. The proposed revocable consent is for a term of ten years from July 1, 2018 to June 30, 2028 and provides among other terms and conditions for compensation payable to the City according to the following schedule: R.P. #1669

```
For the period July 1, 2018 to June 30, 2019 - $3,481 For the period July 1, 2019 to June 30, 2020 - $3,537 For the period July 1, 2020 to June 30, 2021 - $3,593 For the period July 1, 2021 to June 30, 2022 - $3,649 For the period July 1, 2022 to June 30, 2023 - $3,705 For the period July 1, 2022 to June 30, 2024 - $3,761 For the period July 1, 2024 to June 30, 2024 - $3,873 For the period July 1, 2025 to June 30, 2026 - $3,873 For the period July 1, 2026 to June 30, 2027 - $3,929 For the period July 1, 2027 to June 30, 2028 - $3,985
```

the maintenance of a security deposit in the sum of \$4,000 and the insurance shall be in the amount of Two Million Dollars (\$2,000,000) per occurrence for bodily injury and property damage, One Million Dollars (\$1,000,000) for personal and advertising injury, Two Million Dollars (\$2,000,000) aggregate, and Two Million Dollars (\$2,000,000) products/completed operations.

#7 IN THE MATTER OF a proposed revocable consent authorizing New York and Presbyterian Hospital, to continue to maintain and use nine pedestrian information sign posts and two campus directory maps along the sidewalks of 165th Street, between Riverside Drive and Broadway, in the Borough of Manhattan. The proposed revocable consent is for a term of ten years from July 1, 2019 to June 30, 2029 and provides among other terms and conditions for compensation payable to the City according to the following schedule: R.P. #2106

```
For the period July 1, 2019 to June 30, 2020 - $5,149 For the period July 1, 2020 to June 30, 2021 - $5,227 For the period July 1, 2021 to June 30, 2022 - $5,305 For the period July 1, 2022 to June 30, 2023 - $5,383 For the period July 1, 2023 to June 30, 2024 - $5,461
```

```
For the period July 1, 2024 to June 30, 2025 - $5,539 For the period July 1, 2025 to June 30, 2026 - $5,617 For the period July 1, 2026 to June 30, 2027 - $5,695 For the period July 1, 2027 to June 30, 2028 - $5,773 For the period July 1, 2028 to June 30, 2029 - $5,851 \cdot
```

the maintenance of a security deposit in the sum of \$6,000 and the insurance shall be in the amount of Two Million Dollars (\$2,000,000) per occurrence for bodily injury and property damage, One Million Dollars (\$1,000,000) for personal and advertising injury, Two Million Dollars (\$2,000,000) aggregate, and Two Million Dollars (\$2,000,000) products/completed operations.

#8 IN THE MATTER OF a proposed revocable consent authorizing New York-Presbyterian Brooklyn Methodist, to continue to maintain and use a tunnel under and across Sixth Street, east of Seventh Avenue, in the Borough of Brooklyn. The proposed revocable consent is for a term of ten years from July 1, 2016 to June 30, 2026 and provides among other terms and conditions for compensation payable to the City according to the following schedule: **R.P. #912**

```
For the period July 1, 2016 to June 30, 2017 - $6,421 For the period July 1, 2017 to June 30, 2018 - $6,565 For the period July 1, 2018 to June 30, 2019 - $6,709 For the period July 1, 2019 to June 30, 2020 - $6,853 For the period July 1, 2020 to June 30, 2021 - $6,997 For the period July 1, 2021 to June 30, 2022 - $7,141 For the period July 1, 2022 to June 30, 2023 - $7,285 For the period July 1, 2023 to June 30, 2024 - $7,429 For the period July 1, 2024 to June 30, 2025 - $7,573 For the period July 1, 2025 to June 30, 2026 - $7,717
```

the maintenance of a security deposit in the sum of \$7,700 and the insurance shall be in the amount of Five Million Dollars (\$5,000,000) per occurrence for bodily injury and property damage, One Million Dollars (\$1,000,000) for personal and advertising injury, Five Million Dollars (\$5,000,000) aggregate, and Two Million Dollars (\$2,000,000) products/completed operations.

#9 IN THE MATTER OF a proposed revocable consent authorizing New York University, to continue to maintain and use conduits under Mercer Street, south of Bleecker Street, East 4th Street corner of Lafayette Street, Cooper Square north of East 4th Street and cables in the existing facilities of the Empire City Subway Company (Limited), in the Borough of Manhattan. The proposed revocable consent is for a term of ten years from July 16, 2016 to June 30, 2026 and provides among other terms and conditions for compensation payable to the City according to the following schedule: R.P. #1960

```
For the period July 1, 2016 to June 30, 2017 - $20,464 For the period July 1, 2017 to June 30, 2018 - $20,922 For the period July 1, 2018 to June 30, 2019 - $21,380 For the period July 1, 2019 to June 30, 2020 - $21,838 For the period July 1, 2020 to June 30, 2021 - $22,296 For the period July 1, 2021 to June 30, 2022 - $22,754 For the period July 1, 2022 to June 30, 2023 - $23,212 For the period July 1, 2023 to June 30, 2024 - $23,670 For the period July 1, 2024 to June 30, 2025 - $24,128 For the period July 1, 2025 to June 30, 2026 - $24,586
```

the maintenance of a security deposit in the sum of \$24,600 and the insurance shall be in the amount of Two Million Dollars (\$2,000,000) per occurrence for bodily injury and property damage, One Million Dollars (\$1,000,000) for personal and advertising injury, Two Million Dollars (\$2,000,000) aggregate, and Two Million Dollars (\$2,000,000) products/completed operations.

#10 IN THE MATTER OF a proposed revocable consent authorizing The Trustees of Columbia University, in the City of New York, to maintain and use four pedestrian information sign posts along the west sidewalk of Fort Washington Avenue, between Haven Avenue and 169th Street, and a campus directory map on the southeast corner of intersection of St. Nicholas Avenue and West 168th Street, all in the Borough of Manhattan. The proposed revocable consent is for a term of ten years from July 1, 2019 to June 30, 2029 and provides among other terms and conditions for compensation payable to the City according to the following schedule: R.P. #2097

```
For the period July 1, 2019 to June 30, 2020 - $2,468 For the period July 1, 2020 to June 30, 2021 - $2,506 For the period July 1, 2021 to June 30, 2022 - $2,544 For the period July 1, 2022 to June 30, 2023 - $2,582 For the period July 1, 2023 to June 30, 2024 - $2,620 For the period July 1, 2024 to June 30, 2025 - $2,658 For the period July 1, 2024 to June 30, 2026 - $2,696 For the period July 1, 2026 to June 30, 2027 - $2,734 For the period July 1, 2027 to June 30, 2028 - $2,772 For the period July 1, 2028 to June 30, 2029 - $2,810
```

the maintenance of a security deposit in the sum of \$3,000 and the insurance shall be in the amount of Two Million Dollars (\$2,000,000) per occurrence for bodily injury and property damage, One Million Dollars (\$1,000,000) for personal and advertising injury, Two Million

Dollars (\$2,000,000) aggregate, and Two Million Dollars (\$2,000,000) products/completed operations.

#11 IN THE MATTER OF a proposed revocable consent authorizing Consolidated Edison Company of New York, Inc., to continue to maintain and use five sections of guardrail on the north sidewalk of Plymouth Street, between Gold and Bridge Streets, in the Borough of Brooklyn. The proposed revocable consent is for a term of ten years from July 1, 2019 to June 30, 2029 and provides among other terms and conditions for compensation payable to the City according to the following schedule: R.P. #1302

```
For the period July 1, 2019 to June 30, 2020 - $7,141 For the period July 1, 2020 to June 30, 2021 - $7,234 For the period July 1, 2021 to June 30, 2022 - $7,327 For the period July 1, 2022 to June 30, 2023 - $7,420 For the period July 1, 2023 to June 30, 2024 - $7,513 For the period July 1, 2024 to June 30, 2025 - $7,606 For the period July 1, 2025 to June 30, 2026 - $7,699 For the period July 1, 2026 to June 30, 2027 - $7,792 For the period July 1, 2027 to June 30, 2028 - $7,885 For the period July 1, 2028 to June 30, 2029 - $7,978
```

the maintenance of a security deposit in the sum of \$10,000 and the insurance shall be in the amount of Two Million Dollars (\$2,000,000) per occurrence for bodily injury and property damage, One Million Dollars (\$1,000,000) for personal and advertising injury, Two Million Dollars (\$2,000,000) aggregate, and Two Million Dollars (\$2,000,000) products/completed operations.

m5-25

COURT NOTICES

LOWER MANHATTAN DEVELOPMENT CORPORATION

■ NOTICE

SUPREME COURT OF THE STATE OF NEW YORK COUNTY OF NEW YORK

In the Matter of the Application of

LOWER MANHATTAN DEVELOPMENT CORPORATION,

Petitioner,

Index No. 452525/2019

To Acquire By Exercise of its Powers of Eminent Domain Title to Certain Real Property Interests for a Civic and Land Use Improvement Project Herein Known as

THE WORLD TRADE CENTER MEMORIAL AND CULTURAL PROGRAM (PHASE 2 STREET TRANSACTIONS).

NOTICE OF ACQUISITION

PLEASE TAKE NOTICE, that by Order of the Supreme Court of the State of New York, County of New York, IAS Part 55 (Hon. James d'Auguste), duly entered in the office of the Clerk of the County of New York on February 14, 2020, the application of the Lower Manhattan Development Corporation ("LMDC") to acquire (a) fee title to certain parcels of land in Liberty and Washington Streets with no upper or lower limiting planes, (b) certain subsurface rights in fee to certain parcels of land within the beds of Liberty and Cedar Streets, and (c) permanent, perpetual easements in volumes of spaces above portions of Fulton and Greenwich Streets, as part of the World Trade Center Memorial and Cultural Program, was granted and LMDC was thereby authorized to file an acquisition map with the Office of the Clerk of the County of New York and the Office of the City Register, Borough of Manhattan. The acquisition map, showing the property interests acquired by LMDC, was filed with the Office of the Clerk of the County of New York and with the Office of the City Register, Borough of Manhattan, on March 2, 2020. The property interests vested in LMDC on March 2, 2020.

The surface and subsurface fee interests and the permanent, perpetual easements acquired by LMDC in this acquisition are

generally located within the area bounded by the northerly side of Vesey Street, the northerly side of Albany Street, the westerly right of way line of West Street, and the easterly side of Church Street, sometimes known as the World Trade Center Site (the "WTC Site") and the areas directly adjacent thereto, all in the Borough of Manhattan, City, County and State of New York.

The surface and subsurface rights acquired by LMDC in fee were acquired for the purpose of conforming ownership of the property at the WTC Site to the configuration of development sites and streets within The World Trade Center Memorial and Cultural Program General Project Plan, dated June 2, 2004, as amended through February 14, 2007 (the "Plan"). The permanent, perpetual easements were taken for the purpose of accommodating the location of portions of the PATH Oculus (i.e., the "wings") above Fulton and Greenwich Streets, and to accommodate the encroachment of a small portion of the performing arts center ("PAC") building onto Fulton Street between Washington Place and Greenwich Street.

PLEASE TAKE FURTHER NOTICE that if you intend to file a written claim, demand, or notice of appearance pursuant to § 503 of the New York State Eminent Domain Procedure Law, such claim must be filed with the Clerk of the Supreme Court of the State of New York, County of New York, with copies served upon Petitioner's counsel, Carter Ledyard & Milburn LLP, Attn: Lee A. Ohliger, Esq., 2 Wall Street, New York, New York 10005, on or before April 14, 2020.

Dated: New Y

New York, New York March 2, 2020 CARTER LEDYARD & MILBURN LLP

> By: <u>/s/ Michael H. Bauscher</u> Michael H. Bauscher

2 Wall Street New York, New York 10005 (212) 732-3200 Attorneys for Petitioner, Lower Manhattan Development Corporation

m6-19

PROPERTY DISPOSITION

CITYWIDE ADMINISTRATIVE SERVICES

■ SALE

The City of New York in partnership with PropertyRoom.com posts vehicle and heavy machinery auctions online every week at: https://www.propertyroom.com/s/nyc+fleet

All auctions are open to the public and registration is free.

Vehicles can be viewed in person at: Insurance Auto Auctions, North Yard 156 Peconic Avenue, Medford, NY 11763

Phone: (631) 294-2797

No previous arrangements or phone calls are needed to preview. Hours are Monday and Tuesday from 10:00 A.M. $-\ 2:00$ P.M.

s4-f22

OFFICE OF CITYWIDE PROCUREMENT

■ NOTICE

The Department of Citywide Administrative Services, Office of Citywide Procurement is currently selling surplus assets on the Internet. Visit http://www.publicsurplus.com/sms/nycdcas.ny/browse/home

To begin bidding, simply click on 'Register' on the home page.

There are no fees to register. Offerings may include but are not limited to: office supplies/equipment, furniture, building supplies, machine tools, HVAC/plumbing/electrical equipment, lab equipment, marine equipment, and more.

Public access to computer workstations and assistance with placing bids is available at the following locations:

 DCAS Central Storehouse, 66-26 Metropolitan Avenue, Middle Village, NY 11379 DCAS, Office of Citywide Procurement, 1 Centre Street, 18th Floor, New York, NY 10007

j2-d31

HOUSING PRESERVATION AND DEVELOPMENT

■ PUBLIC HEARINGS

All Notices Regarding Housing Preservation and Development Dispositions of City-Owned Property appear in the Public Hearing Section

j2-d31

POLICE

■ NOTICE

OWNERS ARE WANTED BY THE PROPERTY CLERK DIVISION OF THE NEW YORK CITY POLICE DEPARTMENT

The following list of properties is in the custody of the Property Clerk Division without claimants:

Motor vehicles, boats, bicycles, business machines, cameras, calculating machines, electrical and optical property, furniture, furs, handbags, hardware, jewelry, photographic equipment, radios, robes, sound systems, surgical and musical instruments, tools, wearing apparel, communications equipment, computers, and other miscellaneous articles

Items are recovered, lost, abandoned property obtained from prisoners, emotionally disturbed, intoxicated and deceased persons; and property obtained from persons incapable of caring for themselves.

INQUIRIES

Inquiries relating to such property should be made in the Borough concerned, at the following office of the Property Clerk.

FOR MOTOR VEHICLES (All Boroughs):

- Springfield Gardens Auto Pound, 174-20 North Boundary Road, Queens, NY 11430, (718) 553-9555
- Erie Basin Auto Pound, 700 Columbia Street, Brooklyn, NY 11231, (718) 246-2030

FOR ALL OTHER PROPERTY

- Manhattan 1 Police Plaza, New York, NY 10038, (646) 610-5906
- Brooklyn 84th Precinct, 301 Gold Street, Brooklyn, NY 11201, (718) 875-6675
- Bronx Property Clerk 215 East 161 Street, Bronx, NY 10451, (718) 590-2806
- Queens Property Clerk 47-07 Pearson Place, Long Island City, NY 11101, (718) 433-2678
- Staten Island Property Clerk 1 Edgewater Plaza, Staten Island, NY 10301, (718) 876-8484

j2-d31

PROCUREMENT

"Compete To Win" More Contracts!

Thanks to a new City initiative - "Compete To Win" - the NYC Department of Small Business Services offers a new set of FREE services to help create more opportunities for minority and Women-Owned Businesses to compete, connect and grow their business with the City. With NYC Construction Loan, Technical Assistance, NYC Construction Mentorship, Bond Readiness, and NYC Teaming services, the City will be able to help even more small businesses than before.

• Win More Contracts, at nyc.gov/competetowin

"The City of New York is committed to achieving excellence in the design and construction of its capital program, and building on the tradition of innovation in architecture and

engineering that has contributed to the City's prestige as a global destination. The contracting opportunities for construction/construction services and construction-related services that appear in the individual agency listings below reflect that commitment to excellence.'

HHS ACCELERATOR

To respond to human services Requests for Proposals (RFPs), in accordance with Section 3-16 of the Procurement Policy Board Rules of the City of New York ("PPB Rules"), vendors must first complete and submit an electronic prequalification application using the City's Health and Human Services (HHS) Accelerator System. The HHS Accelerator System is a web-based system maintained by the City of New York for use by its human services. Agencies to manage procurement. The process removes redundancy by capturing information about boards, filings, policies, and general service experience centrally. As a result, specific proposals for funding are more focused on program design, scope, and budget.

Important information about the new method

- Pregualification applications are required every three years.
- Documents related to annual corporate filings must be submitted on an annual basis to remain eligible to compete.
- Prequalification applications will be reviewed to validate compliance with corporate filings, organizational capacity, and relevant service experience.
- Approved organizations will be eligible to compete and would submit electronic proposals through the system.

The Client and Community Service Catalog, which lists all Prequalification service categories and the NYC Procurement Roadmap, which lists all RFPs to be managed by HHS Accelerator may be viewed, at http://www.nyc.gov/html/hhsaccelerator/html/roadmap/roadmap.shtml. All current and prospective vendors should frequently review information listed on roadmap to take full advantage of upcoming opportunities for funding.

Participating NYC Agencies

HHS Accelerator, led by the Office of the Mayor, is governed by an Executive Steering Committee of Agency Heads who represent the following NYC Agencies:

Administration for Children's Services (ACS) Department for the Aging (DFTA) Department of Consumer Affairs (DCA)

Department of Corrections (DOC)
Department of Corrections (DOC)
Department of Health and Mental Hygiene (DOHMH)
Department of Homeless Services (DHS)
Department of Probation (DOP)
Department of Small Business Services (SBS)

Department of Small Business Services (SBS)
Department of Youth and Community Development (DYCD)
Housing and Preservation Department (HPD)
Human Resources Administration (HRA)
Office of the Criminal Justice Coordinator (CJC)

To sign up for training on the new system, and for additional information about HHS Accelerator, including background materials, user guides and video tutorials, please visit www.nyc.gov/hhsaccelerator

ADMINISTRATION FOR CHILDREN'S SERVICES

■ AWARD

Services (other than human services)

DIRAD ANNUAL MAINTENANCE AND SUPPORT

 $Intergovernmental\ Purchase - Judgment\ required\ in\ evaluating\ proposals - PIN\#06820O0013001 - AMT: \$166,066.24 - TO:\ Insight$ Public Sector, Inc., 6820 S. Harl Avenue, Tempe, AZ 85283.

ず m16

IBM SPSS SOFTWARE - Intergovernmental Purchase - Judgment required in evaluating proposals - PIN#06820O0014001 - AMT: \$111,771.76 - TO: GlassHouse Systems, Inc., 801 Warrenville Road, Lisle, IL 60532.

☞ m16

■ INTENT TO AWARD

Services (other than human services)

EVIDENCE BASED MODEL DEVELOPER - Sole Source -Available only from a single source - Due 3-27-20 at 10:00 A.M.

PIN# 06820S0002 - Mobility Mentoring PIN# 06820S0003 - Brief Strategic Family Therapy (BSFT)

PIN# 06820S0004 - Family Connections

PIN# 06820S0004 - Talmy Confections PIN# 06820S0005 - Solutions Based Casework PIN# 06820S0006 - Trauma Systems Therapy (TST) PIN# 06820S0007 - Child-Parent Psychotherapy

PIN# 06820S0008 - Multisystemic Therapy (MST) and all MST adaptations.

In accordance with Section 3-05 of the Procurement Policy Board Rules, ACS intends to enter into negotiations for a sole source procurement, with the following vendors for evidence base model

- 1 Brief Strategic Family Therapy (BSFT) University of Miami, Miller School of Medicine
- 2 Mobility Mentoring Economic Mobility Pathways (EMPath) 3 Family Connections ACTION for Child Protection

4 Solutions Based Casework Social Services Associates, LLC

- Trauma Systems Therapy (TST) Trauma Systems Therapy Training Center, NY University
- 6 Child-Parent Psychotherapy University of California, San Francisco 7 Multisystemic Therapy (MST) and all MST adaptations. MST
- Services, LLC

Any vendor who reasonably believes that they can provide these services, should submit an expression of interest via email prior to the Due Date stated in this advertisement.

Use the following address unless otherwise specified in notice, to secure, examine or submit bid/proposal documents, vendor prequalification and other forms; specifications/blueprints; other information; and for opening and reading of bids at date and time specified above.

Administration for Children's Services, 150 William Street, 9th Floor, New York, NY 10038. Michael Walker (212) 341-3617; michael.walker2@acs.nyc.gov

m11-17

OFFICE OF PROCUREMENT

■ SOLICITATION

Services (other than human services)

FFT AND FFT ADAPTATIONS FOR CHILD WELFARE POPULATION - Negotiated Acquisition - Available only from a single source - PIN#06820N0003000 - Due 3-26-20 at 10:00 A.M.

Pursuant to Section 3-04(b)(2)(ii) the Procurement Policy Board Rules (PPB), the Administration for Children's Services (ACS), plans to enter into negotiated acquisition contracts, with two entities: Functional Family Therapy LLC and Functional Family Therapy Associates, to provide training, consultation, fidelity monitoring, and data tracking to ACS and ACS-contracted providers of Functional Family Therapy (FFT) and adaptations of Functional Family Therapy, for a child welfare population. These are the only vendors known to ACS, capable of providing these services. However, any vendor who reasonably believes that they can provide these services, should submit an expression of interest, via email, prior to the Due Date stated in this advertisement.

Use the following address unless otherwise specified in notice, to secure, examine or submit bid/proposal documents, vendor prequalification and other forms; specifications/blueprints; other information; and for opening and reading of bids at date and time specified above.

Administration for Children's Services, 150 William Street, 9th Floor, New York, NY 10038. Michael Walker (212) 341-3617;

Fax: (917) 551-7329; michael.walker2@acs.nyc.gov

≠ m16-20

BROOKLYN NAVY YARD DEVELOPMENT CORP.

■ SOLICITATION

Construction/Construction Services

BUILDING #5 PARKING LOT MODIFICATION - Competitive Sealed Bids - PIN#000186 - Due 4-24-20 at 11:00 A.M.

Bid documents will be available as of March 9, 2020. Email: Christopher Mason, at cmason@bnydc.org, to obtain the documents.

A mandatory Pre-Proposal Conference Meeting, will be held, at BNYDC, 141 Flushing Avenue, Building #77, Suite 801, on March 24, 2020, at 11:00 A.M. Failure to attend, will result in disqualification.

Use the following address unless otherwise specified in notice, to secure, examine or submit bid/proposal documents, vendor prequalification and other forms; specifications/blueprints; other information; and for opening and reading of bids at date and time specified above.

Brooklyn Navy Yard Development Corporation, 141 Flushing Avenue, Building #77, Suite 801, Brooklyn, NY 11205. Christopher Mason

(929) 337-9930; Fax: (718) 643-9296; cmason@bnydc.org

≠ m16-20

CITYWIDE ADMINISTRATIVE SERVICES

OFFICE OF CITYWIDE PROCUREMENT

■ SOLICITATION

Goods

TRUCK, 10 CY REAR LOADING COLLECTION ALLEY - DSNY - Competitive Sealed Bids - PIN#857PS2000202 - Due 4-27-20 at 9:30 A M

A Pre-Solicitation Conference, for the above mentioned commodity, is scheduled, for April 27, 2020, at 9:30 A.M., at 1 Centre Street, 18th Floor, New York, NY 10007.

The purpose of this conference, is to review proposed specifications, for the commodity listed above, to ensure a good product and maximum competition. Please make every effort to attend this conference, your participation will assist us in revising the attached specifications, so they can be issued as a part of final bid package.

A copy of the Pre-Solicitation Package can be downloaded from the City Record Online site, at www.nyc.gov/cityrecord. Enrollment is free. Please review the documents before you attend the conference.

Use the following address unless otherwise specified in notice, to secure, examine or submit bid/proposal documents, vendor prequalification and other forms; specifications/blueprints; other information; and for opening and reading of bids at date and time specified above.

Čitywide Administrative Services, 1 Centre Street, 18th Floor, New York, NY 10007. Joseph Vacirca (212) 386-8616; Fax: (212) 313-3295; jvacirca@dcas.nyc.gov

Accessibility questions: DCAS Diversity and EEO Office (212) 386-0297, by: Monday, April 20, 2020, 5:30 P.M.

ði

≠ m16

CORRECTION

CENTRAL OFFICE OF PROCUREMENT

■ INTENT TO AWARD

Human Services/Client Services

PROVIDING RE-ENTRY SERVICES TO HIGH RISK INMATES (MANHATTAN) - Negotiated Acquisition - Other - PIN#07212P0005002N002 - Due 3-25-20 at 3:00 P.M.

The Department of Correction (DOC), intends to engage The Fortune Society, Inc., to provide discharge preparation skill building activities and community stabilization services, to eligible pretrial and sentenced male and female inmates, during incarceration in the City jail, and after release into community-based settings, in the Borough of Manhattan.

Any firm that believes it can provide the required services in the future, is invited to express interest, via email, to Keshia.Wyllie@doc.nyc.gov, by March 25, 2020. The services cannot be procured in a timely manner by competitive sealed bidding or competitive sealed proposal, therefore, the Department is utilizing the Negotiated Acquisition Extension process in order to provide a continuation of service with The Fortune Society, Inc.

Use the following address unless otherwise specified in notice, to secure, examine or submit bid/proposal documents, vendor prequalification and other forms; specifications/blueprints; other information; and for opening and reading of bids at date and time specified above.

Correction, 75-20 Astoria Boulevard, East Elmhurst, NY 11370. Keshia Wyllie (718) 546-0791; keshia.wyllie@doc.nyc.gov

≠ m16-20

PROVIDING RE-ENTRY SERVICES TO HIGH RISK INMATES (QUEENS) - Negotiated Acquisition - Other - PIN#07212P0005001N002 - Due 3-25-20 at 3:00 P.M.

The Department of Correction (DOC), intends to engage The Fortune Society, Inc., to provide discharge preparation skill building activities and community stabilization services, to eligible pretrial and sentenced male and female inmates, during incarceration in the City jail, and after release into community-based settings, in the Borough of Queens.

Any firm that believes it can provide the required services in the future, is invited to express interest, via email, to Keshia.Wyllie@doc.nyc.gov, by March 25, 2020. The services cannot be procured in a timely manner by competitive sealed bidding or competitive sealed proposal, therefore, the Department is utilizing the Negotiated Acquisition Extension process, in order to provide a continuation of service with The Fortune Society, Inc.

Use the following address unless otherwise specified in notice, to secure, examine or submit bid/proposal documents, vendor prequalification and other forms; specifications/blueprints; other information; and for opening and reading of bids at date and time specified above.

Correction, 75-20 Astoria Boulevard, East Elmhurst, NY 11370. Keshia Wyllie (718) 546-0791; keshia.wyllie@doc.nyc.gov

≠ m16-20

Services (other than human services)

LEAD CLEAN-UP AT RODMAN'S NECK GUN RANGE -

Negotiated Acquisition - Judgment required in evaluating proposals - PIN#07220N0001 - Due 3-26-20 at 3:00 P.M.

The New York City Department of Correction (DOC), intends to engage B and N and K Restoration Co., Inc., to provide professional services for lead clean-up services, at Rodman's Neck Gun Range, that is utilized as an outdoor firing range, training facility and bomb denotation area. The term for the subject procurement is one (1) month. Any firm which believes it can provide the required services in the future, is invited to express interest via email.

Use the following address unless otherwise specified in notice, to secure, examine or submit bid/proposal documents, vendor prequalification and other forms; specifications/blueprints; other information; and for opening and reading of bids, at date and time specified above.

Correction, 75-20 Astoria Boulevard, East Elmhurst, NY 11370. Keshia Wyllie (718) 546-0791; keshia.wyllie@doc.nyc.gov

m13-19

DESIGN AND CONSTRUCTION

AGENCY CHIEF CONTRACTING OFFICE

■ SOLICITATION

Construction/Construction Services

DESIGN-BUILD PROGRAM FOR THE NYC BOROUGH BASED JAIL SYSTEM, QUEENS SITE DISMANTLE AND SWING

 ${\bf SPACE}$ - Request for Qualifications - PIN#8502020CR0046P-48P - Due 5-20-20 at 12:00 P.M.

The City of New York by and through its Department of Design and Construction, invites interested vendors, to respond to the Request for Qualification ("RFQ") Design-Build Program, for NYC Borough Based Jail System, Queens Site Dismantle and Swing Space.

Pre-Submission Conference, to be held, on April 2, 2020.

Please download the RFQ, from DDCs website, for further details: https://designbuild.ddcanywhere.nyc/.

Procurement and Sourcing Solutions Portal (PASSPort) Disclosure Filing (formerly known as Vendor Information Exchange System (VENDEX) Forms or Certificate of No Change:

All organizations intending to do business with the City of New York, must complete a disclosure process in order to be considered for a contract. This disclosure process was formerly completed using Vendor Information Exchange System (VENDEX) paper-based forms. Beginning in summer 2017, the City of New York moved collection of vendor disclosure information online. In anticipation of awards, proposers must create online accounts in the Procurement and Sourcing Solutions Portal (PASSPort) and file all disclosure information. Paper submissions, including certifications of no changes to existing VENDEX packages will not be accepted in lieu of complete online filings. Disclosure filing completion is required.

For more information about PASSPort, please visit nyc.gov/passport.

Use the following address unless otherwise specified in notice, to secure, examine or submit bid/proposal documents, vendor prequalification and other forms; specifications/blueprints; other information; and for opening and reading of bids at date and time specified above.

Design and Construction, 30-30 Thomson Avenue, 4th Floor, Long Island City, NY 11101. Lisa Rigatti (718) 391-2520; Fax: (718) 371-1886; rigattilii@ddc.nyc.gov

Accessibility questions: DDC's Disability Services Facilitator (718) 391-2815, accessibility@ddc.nyc.gov, by: Thursday, March 26, 2020, 4:00 P.M.



ず m16

■ AWARD

Construction/Construction Services

PO002-116 (REBID) - Competitive Sealed Bids - PIN#85020B0004 - AMT: \$77,971,962.00 - TO: Citnalta Construction Corp, 1601 Locust Avenue, Bohemia, NY 11716.

Project PO002-116

☞ m16

PROFESSIONAL CONTRACTS

■ AWARD

Construction/Construction Services

REQUIREMENTS CONTRACT FOR APPRAISAL SERVICE FOR VARIOUS PROJECTS, BOROUGH OF STATEN ISLAND

- Competitive Sealed Proposals - Judgment required in evaluating proposals - PIN#8502019VP0003P - AMT: \$7,000,000.00 - TO: Goodman-Marks Associates, Inc., 170 Old Country Road, Suite 501, Mineola, NY 11501.

☞ m16

ENVIRONMENTAL PROTECTION

PURCHASING MANAGEMENT

■ INTENT TO AWARD

Goods and Services

TURBIDITY EQUIPMENT AND SERVICES - Sole Source - Available only from a single source - PIN# 2X018071 - Due 3-23-20 at 11:00 A.M.

NYC Environmental Protection, intends to enter into a sole source negotiation, with FTS Forest Technology Systems Ltd, for the purchase of Turbidity Equipment and Services. Any firm which believes they can also provide these goods and services are invited to indicate, by letter or email, to Ira M. Elmore, Deputy Agency Chief Contracting Officer.

Use the following address unless otherwise specified in notice, to secure, examine or submit bid/proposal documents, vendor prequalification and other forms; specifications/blueprints; other information; and for opening and reading of bids at date and time specified above.

Environmental Protection, 59-17 Junction Boulevard, 17th Floor, Flushing, NY 11373. Ira Elmore (718) 595-3259; ielmore@dep.nyc.gov

m10-16

FINANCE

■ INTENT TO AWARD

Services (other than human services)

PAYMENT PROCESSING-MERCHANT SERVICES - Negotiated Acquisition - Available only from a single source- PIN#83619N0005 - Due 3-24-20 at 5:00 P.M.

This is a notice of intent, to enter into negotiations for a two-year contract, First Data Merchant Services for the Department of Finance, Treasury Division.

Use the following address unless otherwise specified in notice, to secure, examine or submit bid/proposal documents, vendor prequalification and other forms; specifications/blueprints; other information; and for opening and reading of bids, at date and time specified above.

Finance, 59 Maiden Lane, New York, NY 10038. Tia Clarke (212) 291-4435; clarket@finance.nyc.gov.

HOUSING AUTHORITY

PROCUREMENT

■ SOLICITATION

Goods and Services

CLIMATE ADAPTATION TECHNICAL ASSISTANCE IDIQ

- Request for Proposals - PIN#82802 - Due 4-17-20 at 2:00 P.M.

NYCHA, is developing a strategic plan that sets long- and short-term priorities, for how the Authority will address the hazards resulting from changing climate conditions (the "Climate Adaptation Plan" or the "Plan").

NYCHA, by issuing this RFP, seeks proposals ("Proposals"), from qualified firms (the "Proposers"), to provide NYCHA with stakeholder engagement and technical assistance services related to climate adaptation, as detailed more fully within Section II of this RFP (collectively, the "Services"). Proposers can submit proposals for one or more of the Task Categories specified in Section II.

A non-mandatory Proposers' Conference ("Proposers' Conference"), will be held on March 27, at 2:00 P.M, at 250 Broadway, 12th Floor, Board Room, New York, NY 10007. Although attendance is not mandatory at the Proposers' Conference, it is strongly recommended that all interested Proposers attend. Proposers are strongly encouraged to provide two business days or prior notification of intent, to attend the Proposers Conference, to RFP.Procurement@nycha.nyc.gov. NYCHA, additionally recommends that Proposers submit, via email, written questions to NYCHA's Coordinator, by no later than, 2:00 P.M., on April 3, 2020. Questions submitted in writing must include the firm name and the name, title, address, telephone number and email address of the individual to whom responses to the Proposer's questions should be given. Proposers will be permitted to ask additional questions at the Proposers' Conference. All questions and answers will be provided to all firms that received a copy of this RFP.

Interested firms are invited to obtain a copy of the full RFP NYCHA's website. To conduct a search for the RFP number; vendors are instructed to open the link:

 ${\tt https://www1.nyc.gov/site/nycha/business/isupplier-vendor-registration.} \\ {\tt page}.$

Once on that page, please make a selection from the first three links highlighted in red: New suppliers for those who have never registered with iSupplier, current NYCHA suppliers and vendors for those who have supplied goods or services to NYCHA in the past but never requested a login ID for iSupplier, and Login for registered suppliers if you already have an iSupplier ID and password. Once you are logged into iSupplier, select "Sourcing Supplier," then "Sourcing" followed by "Sourcing Homepage" and then reference the applicable RFP/ Solicitation number.

Proposer shall electronically upload a single .pdf containing its Proposal, which may not exceed 4G, into iSupplier. Instructions for registering for iSupplier can be found at https://www1.nyc.gov/site/nycha/business/isupplier-vendor-registration.page. After Proposer registers for iSupplier, it typically takes 24 to 72 hours for Proposer's iSupplier profile to be approved. It is Proposer's sole responsibility to leave ample time to complete iSupplier registration and submit its Proposal through iSupplier before the Proposal Submission Deadline. NYCHA is not responsible for delays caused by technical difficulty or caused by any other occurrence. NYCHA will not accept Proposals via e-mail or facsimile. The submission of attachments containing embedded documents or proprietary file extensions is prohibited.

In addition to submitting the Proposal through iSupplier as described above, Proposer shall submit: (i) one (1) signed original hardcopy of its Proposal package labeled as "Original" and signed by a principal or officer of the Proposer who is duly authorized to commit the Proposer to fulfilling the Proposal, and (ii) four (4) hardcopies of its Proposal package and (iii) one (1) complete and an exact electronic copy of the Proposal, including the Cost Proposal in Excel format, on a flash drive, i.e., CD-ROMs and/or Flash drives. If there are any differences between the signed original hardcopy and any of the other hardcopies (or the electronic copy of the Proposal), the material in the signed original hardcopy will prevail.

Use the following address unless otherwise specified in notice, to secure, examine or submit bid/proposal documents, vendor prequalification and other forms; specifications/blueprints; other information; and for opening and reading of bids at date and time specified above.

Housing Authority, 90 Church Street, 6th Floor, New York, NY 10007. Yesenia Rosario (212) 306-4536; Fax: (212) 306-5109; rfp.procurement@nycha.nyc.gov

MAYOR'S FUND TO ADVANCE NEW YORK CITY

PROGRAMS AND POLICY

■ SOLICITATION

Goods and Services

COMMUNICATIONS CONSULTANT - Request for Proposals -PIN#MF20202 - Due 4-15-20 at 5:00 P.M.

The Mayor's Fund to Advance New York City (hereafter "Mayor's Fund), for the benefit of the Cities for Action program (hereafter "C4A"), seeks a communications consultant, to support C4A's Multi-City Campaign, in Support of Deferred Action for Childhood Arrivals (DACA) recipients. The communications consultant, will support the campaign's design, film, and public relations needs.

Use the following address unless otherwise specified in notice, to secure, examine or submit bid/proposal documents, vendor prequalification and other forms; specifications/blueprints; other information; and for opening and reading of bids at date and time specified above.

Mayor's Fund to Advance New York City, 4455 Broadway, New York, NY 10040. Cesaryna Pena (212) 788-6316; p.cesaryna@yahoo.com

ず m16

PARKS AND RECREATION

■ VENDOR LIST

Construction Related Services

PREQUALIFIED VENDOR LIST: GENERAL CONSTRUCTION, NON-COMPLEX GENERAL CONSTRUCTION SITE WORK ASSOCIATED WITH NEW YORK CITY DEPARTMENT OF PARKS AND RECREATION ("DPR" AND/OR "PARKS") PARKS AND PLAYGROUNDS CONSTRUCTION AND RECONSTRUCTION PROJECTS.

NYC DPR is seeking to evaluate and pre-qualify a list of general contractors (a "PQL") exclusively to conduct non-complex general construction site work involving the construction and reconstruction of NYC DPR parks and playgrounds projects not exceeding \$3 million per contract ("General Construction").

By establishing contractor's qualification and experience in advance, NYC DPR will have a pool of competent contractors from which it can draw to promptly and effectively reconstruct and construct its parks, playgrounds, beaches, gardens and green-streets. NYC DPR will select playgrounds, beaches, gardens and green-streets. NTC DTR will selectors from the General Construction PQL for non-complex general construction site work of up to \$3,000,000.00 per contract, through the use of a Competitive Sealed Bid solicited from the PQL generated from this RFQ.

The vendors selected for inclusion in the General Construction PQL, will be invited to participate in the NYC Construction Mentorship. NYC Construction Mentorship focuses on increasing the use of small NYC contracts, and winning larger contracts with larger values. Firms participating in NYC Construction Mentorship will have the opportunity to take management classes and receive on-the-job training provided by a construction management firm.

NYC DPR will only consider applications for this General Construction PQL from contractors who meet any one of the following criteria:

- 1) The submitting entity must be a Certified Minority/Woman Business enterprise (M/WBE)*;
- 2) The submitting entity must be a registered joint venture or have a valid legal agreement as a joint venture, with at least one of the entities in the joint venture being a certified M/WBE*;
- 3) The submitting entity must indicate a commitment to sub-contract no less than 50 percent of any awarded job to a certified M/WBE for every work order awarded.
- * Firms that are in the process of becoming a New York City-Certified M/WBE, may submit a PQL application and submit a M/WBE Acknowledgement Letter, which states the Department of Small Business Services has begun the Certification process.

Application documents may also be obtained online at: http://a856-internet.nyc.gov/nycvendoronline/home.asap.; or http:www.nycgovparks.org/opportunities/business.

Use the following address unless otherwise specified in notice, to secure, examine or submit bid/proposal documents, vendor pre-qualification and other forms; specifications/blueprints; other information; and for opening and reading of bids at date and time specified above.

Parks and Recreation, Olmsted Center Annex, Flushing Meadows – Corona Park, Flushing, NY 11368. Alicia H. Williams (718) 760-6925; Fax: (718) 760-6885; dmwbe.capital@parks.nyc.gov

i2-d31

REVENUE

■ SOLICITATION

Services (other than human services)

REQUEST FOR PROPOSALS FOR THE RENOVATION, OPERATION, AND MAINTENANCE OF THE PARKING LOTS AT RANDALL'S ISLAND PARK, MANHATTAN - Competitive Sealed Proposals - Judgment required in evaluating proposals -PIN#M104-PL-2019 - Due 4-20-20 at 3:00 P.M.

In accordance with Section 1-13 of the Concession Rules of the City of New York, the New York City Department of Parks and Recreation ("Parks") is issuing, as of the date of this notice, a Request for Proposals (RFP), for the renovation, operation, and maintenance of the parking lots at Randall's Island Park, Manhattan.

There will be a recommended proposer meeting and site tour on Monday, March 23, 2020, at 11 A.M. We will be meeting at Ichan Stadium, by the proposed concession site (Block #1819 and Lot #203), which is located at 20 Randall's Island, New York, NY 10035. If you are considering responding to this RFP, please make every effort to attend this recommended meeting and site tour.

Hard copies of the RFP can be obtained, at no cost, commencing on Monday, March 9, 2020 through Monday, April 20, 2020, between the hours of 9:00 A.M. and 5:00 P.M., excluding weekends and holidays, at the Revenue Division of the New York City Department of Parks and Recreation, which is located at 830 Fifth Avenue, Room 407, New York, NY 10065.

The RFP is also available for download, commencing on March 9, 2020 through Monday, April 20, 2020, on Parks' website. To download the RFP, visit http://www.nyc.gov/parks/businessopportunities and click on the "Concessions Opportunities at Parks" link. Once you have logged in, click on the "download" link that appears adjacent to the RFP's

For more information or to request to receive a copy of the RFP by mail, prospective proposers may contact the Revenue Division's Senior Project Manager, Andrew Coppola.

TELECOMMUNICATION DEVICE FOR THE DEAF (TDD) 212-504-4115

Use the following address unless otherwise specified in notice, to secure, examine or submit bid/proposal documents, vendor prequalification and other forms; specifications/blueprints; other information; and for opening and reading of bids, at date and time specified above.

Parks and Recreation, The Arsenal, Central Park, 830 Fifth Avenue, Room 407, New York, NY 10065. Andrew Coppola (212) 360-3454; Fax: (212) 360-3434; and rew.coppola@parks.nyc.gov

m9-20

TRANSPORTATION

CITYSCAPE AND FRANCHISES

■ SOLICITATION

Services (other than human services)

REQUEST FOR PROPOSALS - FORDHAM PLAZA KIOSK 3 - Competitive Sealed Proposals - Judgment required in evaluating proposals - PIN# 84120BXAD398 - Due 4-17-20 at 2:00 P.M.

In accordance with Section 1-13 of the Concession Rules of the City of New York, the New York City Department of Transportation ("DOT"), is issuing, as of the date of this notice, a Request for Proposals (RFP), for the development, operation, and maintenance of a food, beverage and/or merchandise concession, at Kiosk 3 at Fordham Plaza, located at Fordham Road, Third Avenue and East 189th Street in the Borough of the Bronx.

Use the following address unless otherwise specified in notice, to secure, examine or submit bid/proposal documents, vendor prequalification and other forms; specifications/blueprints; other information; and for opening and reading of bids at date and time specified above.

Transportation, 55 Water Street, 9th Floor, New York, NY 10041. Brandon Budelman (212) 839-6500; Fax: (212) 839-9895; concessions@dot.nyc.gov

MARKET MANAGER SUBCONCESSION OPPORTUNITY - TIMES SQUARE PLAZA - Request for Proposals - PIN#TSQ2020 - Due 4-1-20 at 5:00 P.M.

The Times Square Alliance, is currently seeking proposals (Proposals) from qualified subconcessionaires (Proposers), to manage and operate outdoor food, beverage, and merchandise market subconcessions at the Plaza

Use the following address unless otherwise specified in notice, to secure, examine or submit bid/proposal documents, vendor prequalification and other forms; specifications/blueprints; other information; and for opening and reading of bids, at date and time specified above.

York, NY 10036. Ellen Goldstein (212) 452-5208; Fax: (212) 839-9895; egoldstein@timessquarenyc.org

m11-24

TRAFFIC

■ SOLICITATION

Services (other than human services)

MANAGEMENT AND OPERATION OF THE BAY RIDGE MUNICIPAL PARKING GARAGE - Competitive Sealed Bids - PIN#84120BKTR382 - Due 4-14-20 at 11:00 A.M.

The M/WBE goal for this contract is 30 percent. A printed copy of the bid can also be purchased. A deposit of \$50.00 is required for the specification book in the form of a certified check or money order payable to: New York City Department of Transportation. NO CASH ACCEPTED. Company address, telephone and fax numbers are required when picking up contract documents. (Entrance is located on the South Side of the Building facing the Vietnam Veterans Memorial). Proper government issued identification is required for entry to the building (driver's license, passport, etc.). New York City Department of Transportation Office of the ACCO/CMU, 55 Water Street, Ground Floor, New York, NY 10041. A Pre-Bid Meeting (Optional) will be held on March 20, 2020, at 10:00 A.M., at 55 Water Street, Ground Floor Conference Room, New York, NY 10041. For additional information, please contact Shaneza Shinath, at (212) 839-9294.

Use the following address unless otherwise specified in notice, to secure, examine or submit bid/proposal documents, vendor prequalification and other forms; specifications/blueprints; other information; and for opening and reading of bids at date and time specified above.

specified above. Transportation, Contract Management Unit, 55 Water Street, Ground Floor, New York, NY 10041. Bid Window (212) 839-9435.

☞ m16

TRUST FOR GOVERNORS ISLAND

REAL ESTATE

■ SOLICITATION

Goods and Services

YEAR-ROUND ARTS, EDUCATIONAL AND CULTURAL TENANTS IN NOLAN PARK BUILDINGS 9 AND 20 - Request for Proposals - PIN# NOLAN20 - Due 5-29-20 at 3:00 P.M.

The Trust for Governors Island ("TGI"), is seeking proposals from qualified artistic, cultural, environmental, and educational organizations, to lease space within all or portions of Building 9 and Building 20, within Governors Island's Nolan Park cultural campus.

This RFP, is the first offering of these spaces for year-round, multi-year leases. The spaces provide unique opportunities for public engagement and programming as well as potential for offices, conference rooms, artists' studios, classrooms, and/or artists' residencies.

TGI plans to select a proposer on the basis of factors stated in the RFP, which include, but are not limited to, the Site Use and Program, the Organizational Mission and Experience, the Rent Proposal, and the Financial Capacity.

Detailed submission guidelines and requirements are outlined in the RFP, which may be downloaded, at https://govisland.com/about/rfps, and is available for in-person pick-up between 9:30 A.M. and 4:30 P.M., Monday through Friday, from the Battery Maritime Building, 10 South Street, Slip 7, New York, NY 10004. RESPONSES ARE DUE NO LATER THAN 3:00 P.M. on Friday, May 29, 2020. Please submit five (5) sets of your proposal to: Director of Real Estate, The Trust for Governors Island, 10 South Street, Slip 7, New York, NY 10004.

Use the following address unless otherwise specified in notice, to secure, examine or submit bid/proposal documents, vendor prequalification and other forms; specifications/blueprints; other

information; and for opening and reading of bids at date and time specified above.

Trust for Governors Island, 10 South Street, Slip 7, New York, NY 10004. Alex Brady (212) 440-2202; abrady@govisland.org

☞ m16-18

CONTRACT AWARD HEARINGS

NOTE: LOCATION(S) ARE ACCESSIBLE TO INDIVIDUALS USING WHEELCHAIRS OR OTHER MOBILITY DEVICES. FOR FURTHER INFORMATION ON ACCESSIBILITY OR TO MAKE A REQUEST FOR ACCOMMODATIONS, SUCH AS SIGN LANGUAGE INTERPRETATION SERVICES, PLEASE CONTACT THE MAYOR'S OFFICE OF CONTRACT SERVICES (MOCS) VIA E-MAIL AT DISABILITYAFFAIRS@MOCS.NYC.GOV OR VIA PHONE AT (212) 788-0010. ANY PERSON REQUIRING REASONABLE ACCOMMODATION FOR THE PUBLIC HEARING SHOULD CONTACT MOCS AT LEAST THREE (3) BUSINESS DAYS IN ADVANCE OF THE HEARING TO ENSURE AVAILABILITY.



ENVIRONMENTAL PROTECTION

■ PUBLIC HEARINGS

NOTICE IS HEREBY GIVEN that a Public Hearing will be held at the Department of Environmental Protection Offices at 59-17 Junction Boulevard, 17th Floor Conference Room, Flushing, New York, on March 30, 2020 commencing at 11:00 A.M. on the following:

IN THE MATTER OF a proposed Purchase Order/Contract between the Department of Environmental Protection and Water Research Foundation located at 6666 West Quincy Avenue Denver, CO 80235 for the purchase of Annual membership. The Contract term shall be for one calendar year. The Contract amount shall be \$706,747.00—Location: Citywide: Pin # 2X010022.

Contract was selected by MWBE Noncompetitive Small Purchase pursuant to Section 3-08(c)(1)(iv) of the PPB Rules.

Draft copy of PO/contract may be inspected at the Department of Environmental Protection, 59-17 Junction Boulevard, Flushing, New York, 11373, on the $17^{\rm th}$ Floor Bid Room, on business days from March 3, 2020 to March 27, 2020 between the hours of 9:30 A.M. – 12:00 P.M. and from 1:00 P.M. - 4:00 P.M.

Pursuant to Section 2-11(c)(3) of the Procurement Policy Board Rules, if DEP does not receive, by March 20, 2020 from any individual a written request to speak at this hearing, then DEP need not conduct this hearing. Written notice should be sent to Mrs. Jessica Reyes, NYCDEP, 59-17 Junction Blvd., 17th Floor, Flushing, NY 11373 or via email to jreyes@dep.nyc.gov.

Note: Individuals requesting Sign Language Interpreters should contact Mrs. Jessica Reyes, Office of the ACCO, 59-17 Junction Boulevard, $17^{\rm th}$ Floor, Flushing, New York 11373, (718) 595-3292, no later than FIVE (5) BUSINESS DAYS PRIOR TO THE PUBLIC HEARING.

Accessibility questions: Jessica Reyes, jreyes@dep.nyc.gov, by: Friday, March 20, 2020, 11:00 A.M.



☞ m16

MAYOR'S OFFICE OF CRIMINAL JUSTICE

■ PUBLIC HEARINGS

NOTICE IS HEREBY GIVEN that a Contract Public Hearing will be held on Thursday, March 26, 2020, at 1 Centre Street, Mezzanine, Borough of Manhattan, commencing at 10:00 AM on the following:

IN THE MATTER of a proposed contract between the Mayor's Office of Criminal Justice and Urban Youth Alliance International, Inc. (AKA Bronx Connect), located at 432 East 149th Street, 2nd Floor, Bronx, NY 10455, to support a pilot program that aims to provide New York City students with a formalized safe passage route to and from their schools. The contract term shall be from February 10, 2020 to June 30,

2020 with no option to renew. The contract shall be in an amount not to exceed \$250,000.00. E-PIN #: 00220D0001001.

The proposed contractor was selected by the Demonstration Project Process, pursuant to Section 3-11 of the Procurement Policy Board Rules.

A draft copy of the proposed contract shall be available for inspection by members of the public between March 16, 2020 and March 26, 2020, excluding Saturdays, Sundays and Holidays, during the hours of 9:00 AM and 12:00 PM and 2:00 PM and 4:00 PM, at 1 Centre Street, Room 1012N, New York, NY 10007.



≠ m16

AGENCY RULES

FIRE DEPARTMENT

■ NOTICE

Notice of Public Hearing and Opportunity to Comment on Proposed Rule

What are we proposing? The Fire Department is proposing to amend Section 401-06 of Chapter 4 of Title 3 of the Rules of the City of New York (RCNY) to implement Local Law No. 103 of 2019 to require posting of "hurricane evacuation" signs in the lobby of apartment buildings. The Fire Department also proposes to require apartment building owners to periodically inspect the fire safety notices on dwelling unit doors to ensure their maintenance, and if necessary, replacement.

When and where is the hearing? The Fire Department will hold a public hearing on the proposed rule. The public hearing will take place at 10:00 a.m. on Thursday, April 16, 2020. The hearing will be in the Fire Department Auditorium at 9 MetroTech Center, Brooklyn, NY 11201

How do I comment on the proposed rule? Anyone can comment on the proposed rules by:

- Website You can submit comments to the Fire Department through the NYC rules website at http://rules.cityofnewyork.us, or on the "FDNY Rules" page of the Fire Department's website, http://www1.nyc.gov/site/fdny/codes/fire-department-rules/fire-dept-rules.page.
- Mail You can mail written comments to Code Development Unit, Bureau of Fire Prevention, New York City Fire Department, 9 MetroTech Center, Room 3N2, Brooklyn, NY 11201.
- Speaking at the hearing Anyone who wants to comment on the proposed rule at the public hearing must sign up to speak at the hearing. The time that you can speak may be limited.

Is there a deadline to submit written comments? Yes, written comments must be submitted by April 16, 2020.

What if I need assistance to participate in the hearing? You must notify the Bureau of Fire Prevention if you need a sign language interpreter or other reasonable accommodation for a disability at the hearing. Write to us at the address above or telephone us at (718) 999-2042. Advance notice is requested to allow sufficient time to arrange the accommodation. Please notify us by April 3, 2020.

The Fire Department Auditorium is wheelchair accessible (use the MetroTech Commons entrance).

Can I review the comments made on the proposed rule? You can review the comments made online on the proposed rules by going to the website at http://rules.cityofnewyork.us. A few days after the hearing, a record of the hearing and copies of the written comments will be available to the public at the Bureau of Fire Prevention.

What authorizes the Fire Department to make this rule? Section 1043(a) of the New York City Charter, and Sections FC102.6.3 and FC406.2.3 of the New York City Fire Code (Title 29 of Administrative Code of the City of New York) authorize the Fire Department to propose this rule.

Where can I find the Fire Department rules? The Fire Department rules are codified in Title 3 of the Rules of the City of New York and can be viewed on the Fire Department's website, http://www.nyc.gov/fdny, or at http://rules.cityofnewyork.us.

What laws govern the rulemaking process? The Fire Department must meet the requirements of Section 1043 of the New York City Charter when creating or changing rules. This notice is made according to the requirements of Section 1043(b) of the New York City Charter.

Statement of Basis and Purpose of Proposed Rule

The Fire Department proposes this rule to implement the provisions of Local Law No. 103 of 2019 regarding hurricane evacuation notices and to require apartment building owners to periodically inspect the fire safety notices on dwelling unit doors.

Hurricane Evacuation Notices

Local Law 103 requires apartment building owners (Group R-2 buildings and occupancies) within a hurricane evacuation zone, as designated by Commissioner of the Office of Emergency Management (now New York City Emergency Management or NYCEM) to post a hurricane evacuation notice in a common area of the building. The notice is intended to inform building occupants of the current hurricane evacuation zone designation for the building and the means by which building residents can determine the closest hurricane evacuation centers, namely by calling 311 or viewing the online Hurricane Evacuation Zone finder operated by NYCEM. The law provides that "[s]uch notice shall be in such form as prescribed by the commissioner by rule and shall be posted within a common area of the building and such other locations as set forth in the rules."

Fire Department rule 3 RCNY \$401-06 sets forth emergency preparedness requirements for apartment buildings. The proposed rule would amend Section 401-06 to require the posting of the hurricane evacuation notice in a conspicuous location in the building lobby at street level, either near the main building entrance, in the mailbox area or by the elevators or main stairwell.

The proposed rule prescribes that the notice take the form of the hurricane evacuation notice posted on NYCEM's website and that it be affixed to the wall by adhesive or in a frame, displayed in an enclosed, locked bulletin board, or otherwise durably and securely posted.

Fire Safety Notices

Fire and emergency preparedness notices (entitled "Fire Safety Notices") are required to be posted on the interior side of dwelling unit doors. The posting of this notice has been required for almost 20 years.

The Fire Department does not ordinarily inspect dwelling units and therefore does not have a means to enforce replacement of missing or damaged notices. When it has found missing or damaged notices, owners have maintained that the rule does not clearly require prompt replacement of the notices.

To address these issues, the Fire Department proposes to amend Section 401-06 to require building owners to inspect each dwelling unit at least once every two years to confirm the presence of the notice, and to replace missing or damaged notices whenever the owner or the owner's managing agent or building staff become aware of a missing or damaged notice. In apartment buildings with a cooperative or condominium form of ownership, the cooperative or condominium association board of directors shall cause such inspections to be conducted, and, if the notice is missing or damaged, require the apartment owner to post the replacement notice provided by such beared.

This proposed rule was not included in the Fire Department's FY2020 regulatory agenda because the need for it was not anticipated.

New text is <u>underlined</u>. Text proposed to be deleted is [bracketed].

"Shall" and "must" denote mandatory requirements and may be used interchangeably in the rules of this department, unless otherwise specified or unless the context clearly indicates otherwise.

Section 1. Section 401-06 of Chapter 4 of Title 3 of the Rules of the City of New York is proposed to be amended to add a new subdivision (h), and to amend subdivisions (a) and (b) and paragraph 6 of subdivision (e), to read as follows:

§ 401-06 Fire and Emergency Preparedness Guide, Checklist and Notices

- (a) Scope. This section sets forth standards, requirements and procedures for the preparation, posting and distribution of apartment building fire and emergency preparedness guides and notices pursuant to FC401.6; the emergency preparedness and evacuation planning checklist pursuant to Administrative Code §15-134; [and] the "close the door" notices required by Administrative Code §15-135; and the hurricane evacuation notices pursuant to FC406.2.3.
- (b) General Provisions

- (1) Applicability. This section applies to all buildings and occupancies classified in Occupancy *Group R-2*, except:
 - (A) any building or occupancy that is occupied as a homeless shelter and that has a fire alarm system with voice communication capability; and
 - (B) school dormitories, college and university dormitories, and student apartments (as that term is defined in New York City Housing Maintenance Code 27-2004(g) and Building Code Section 907.2.9.1).
- (2) Fire and emergency preparedness guide. The owner of a building or occupancy subject to this section shall prepare and distribute to building residents and building staff a fire and emergency preparedness guide, including a building information section completed by the owner, in compliance with the requirements of FC401.6 and R401-06(c).
- (3) Annual fire and emergency preparedness bulletin. The owner of a building or occupancy subject to this section shall reproduce and distribute to building residents and building staff an annual fire and emergency preparedness bulletin in compliance with the requirements of R401-06(d).
- (4) Fire and emergency preparedness notices. The *owner* of a building or occupancy subject to this section shall prepare, post and maintain fire and emergency preparedness notices in compliance with the requirements of R401-06(e).
- (5) Emergency preparedness/evacuation planning checklist. The owner of a building or occupancy subject to this section shall prepare and distribute to building residents and building staff an emergency preparedness/evacuation planning checklist, in compliance with the requirements of R401-06(f).
- (6) Close the door notices. The owner of a building or occupancy subject to this section shall prepare, post and maintain close the door notices in compliance with the requirements of R401-06(g).
- (7) Hurricane evacuation notices. The *owner* of a building or occupancy subject to this section shall prepare, post and maintain a hurricane evacuation notice in compliance with the requirements of R401-06(h).
- (8) Access to dwelling units. Tenants and other occupants of dwelling units in buildings and occupancies subject to this section shall allow the *owner* of such *premises* access to such dwelling unit, upon reasonable notice, for purposes of compliance with this section.

* * *

(e) Fire and Emergency Preparedness Notice Requirements

* * *

- 6) Maintenance and replacement. The owner shall maintain the fire and emergency preparedness notice and the building information section (Part I of the fire and emergency preparedness guide) in the common area and maintain the fire and emergency preparedness notice on dwelling unit doors. The owner shall prepare, distribute and post any amended building information section within sixty days of any material change in building conditions requiring such amendment. The owner shall replace any missing or damaged notice on [the] a dwelling unit door in all of the following circumstances, and may charge the building resident the reasonable cost of its replacement:
 - (A) whenever the owner or the owner's managing agent or building staff become aware of a missing or damaged notice. The owner shall conduct an inspection of each dwelling unit at least once every two years to ascertain the presence and condition of the notice. In apartment buildings with a cooperative or condominium form of ownership, the cooperative or condominium association board of directors shall cause such inspections to be conducted, and, if the notice is missing or damaged, require the apartment owner to post the replacement notice provided by such board;
 - (B) prior to any lawful change in occupancy of the dwelling unit[. The owner shall replace any missing or damaged notice]; and
 - (C) at any other time upon written request of the building resident. [The building resident may be charged the reasonable cost of replacement.]

(h) Hurricane Evacuation Notice

(1) Purpose. In buildings and occupancies within a New York City Department of Emergency Management (NYCEM) designated hurricane evacuation zone, the hurricane evacuation notice shall inform building

- occupants of their building or occupancy's current hurricane evacuation zone designation and how to locate the closest hurricane evacuation center. Buildings and occupancies outside of designated hurricane evacuation zones are not required to post a hurricane evacuation notice.
- (2) Content. The hurricane evacuation notice shall identify the hurricane evacuation zone in which the building or occupancy is located (by specifying the numerical zone designation). The notice shall also indicate that the closest hurricane evacuation center can be located either by calling 311 or visiting the website operated by NYCEM and specifying the webpage URL.
- (3) Form. The hurricane evacuation notice shall be in the form prescribed by the New York City Department of Emergency Management and posted on that agency's website, at www1.nyc.gov/site/em/resources/zoneposters. page. The notice shall be printed in the English language and may be posted in such other additional languages (including symbols) as the NYCEM posts on its website or the owner concludes would benefit the building occupants.
- (4) Posting. The hurricane evacuation notice shall be posted in a conspicuous location in the building lobby at or near the main building entrance, common mailbox area customarily used by building occupants, street level elevators or a main stairwell. The notice shall be affixed to the wall by adhesive or in a frame, displayed in an enclosed, locked bulletin board, or otherwise durably and securely posted.
- (5) Maintenance and replacement. Missing or damaged notices shall be replaced promptly.

NEW YORK CITY LAW DEPARTMENT DIVISION OF LEGAL COUNSEL 100 CHURCH STREET NEW YORK, NY 10007 212-356-4028

CERTIFICATION PURSUANT TO CHARTER §1043(d)

RULE TITLE: Emergency Evacuation Notices for Buildings Located in Coastal Flood Plain

REFERENCE NUMBER: 20 RG 106

RULEMAKING AGENCY: Fire Department

I certify that this office has reviewed the above-referenced proposed rule as required by section 1043(d) of the New York City Charter, and that the above-referenced proposed rule:

- is drafted so as to accomplish the purpose of the authorizing provisions of law;
- (ii) is not in conflict with other applicable rules;
- (iii) to the extent practicable and appropriate, is narrowly drawn to achieve its stated purpose; and
- (iv) to the extent practicable and appropriate, contains a statement of basis and purpose that provides a clear explanation of the rule and the requirements imposed by the rule.

Date: March 6, 2020

/s/ STEVEN GOULDEN Acting Corporation Counsel

NEW YORK CITY MAYOR'S OFFICE OF OPERATIONS 253 BROADWAY, 10th FLOOR NEW YORK, NY 10007 212-788-1400

CERTIFICATION/ANALYSIS PURSUANT TO CHARTER SECTION 1043(d)

RULE TITLE: Emergency Evacuation Notices for Buildings Located in Coastal Flood Plain.

REFERENCE NUMBER: FDNY-24

RULEMAKING AGENCY: Fire Department

I certify that this office has analyzed the proposed rule referenced above as required by Section 1043(d) of the New York City Charter, and that the proposed rule referenced above:

 Is understandable and written in plain language for the discrete regulated community or communities;

- (ii) Minimizes compliance costs for the discrete regulated community or communities consistent with achieving the stated purpose of the rule; and
- (iii) Does not provide a cure period because enforcement action for noncompliance with Fire Department rules typically provides for an opportunity to cure the violation. This is set forth in the Department's Administrative Code chapter and is not included in the rules.

Andrea Hernandez Mayor's Office of Operations March 10, 202 Date

ず m16

TRANSPORTATION

■ NOTICE

Notice of Adoption

NOTICE OF ADOPTION relating to the establishment of a pilot program at five pedestrian plazas allowing for up to 20% of all seating in those pedestrian plazas where there is a concession, to be for the exclusive use of patrons, subject to the agency's review and approval.

NOTICE IS HEREBY GIVEN PURSUANT TO THE AUTHORITY **VESTED IN** the Commissioner of the New York City Department of Transportation (DOT) by Sections 1043 and 2903 of the New York City Charter and in accordance with the requirements of Section 1043 of the New York City Charter, that DOT hereby amends Section 4-16 of Chapter 4 of Title 34 of the Rules of the City of New York.

This rule was first published on January 14, 2020 and a public hearing was held on February 13, 2020. DOT received written and oral comments from two members of the public.

Statement of Basis and Purpose of Final Rule

The Commissioner of the New York City Department of Transportation (DOT) is authorized to promulgate rules regarding parking and traffic operations in the City by Section 2903(a) of the City Charter. The rules that DOT amends are contained within Chapter 4 of Title 34 of the Rules of the City of New York, relating to the "Traffic Rules and Regulations.

DOT is establishing a pilot program in five specifically-identified pedestrian plazas, in order to bolster the viability of pedestrian plaza concessions where there are limited concession opportunities, limited partner capacity, and where activation is greatly needed for the overall management of the space.

This rule establishes a pilot program at (1) Fordham Pedestrian Plaza, (2) Myrtle-Cooper Pedestrian Plaza, (3) Myrtle-Wyckoff Pedestrian Plaza, (4) Diversity Pedestrian Plaza, and (5) Corona Pedestrian Plaza. The program will allow for no more than 20% of all seating in the pedestrian plaza where there is a concession to be reserved for patrons, subject to DOT review and approval. Additionally, the rule makes clear that this exclusive seating concept would not be considered a sidewalk café and would not require a sidewalk café license and revocable

Specifically, the amendments to the DOT Rules being proposed are as follows:

Section 4-16(b) would be amended by adding a new paragraph establishing a pilot program allowing for exclusive seating at up to 20% of all seating at five specificallyidentified pedestrian plazas.

New material is underlined. [Deleted material is in brackets.]

Section 1. Subdivision (b) of Section 4-16 of Chapter 4 of Title 34 of the Rules of the City of New York is amended by adding a new paragraph (9) to read as follows:

(9) Subject to the Department's prior written approval, the Pedestrian Plaza Partner at Fordham Pedestrian Plaza, Myrtle-Cooper Pedestrian Plaza, Myrtle-Wyckoff Pedestrian Plaza, Diversity Pedestrian Plaza, and Corona Pedestrian Plaza may permit its subconcessionaire(s) to designate a portion of the available seating within such Pedestrian Plaza for exclusive use by the subconcessionaire(s)' customers or patrons, provided that the total sum of such exclusive seating does not patrons, provided that the total sum of such exclusive seating does not exceed 20% of the total available seating within such Pedestrian Plaza. In the absence of a Pedestrian Plaza Partner, this paragraph does not preclude the Department from designating such exclusive seating at any of these five Pedestrian Plazas. Such exclusive seating does not require a sidewalk café license and revocable consent pursuant to subchapter 6 of Title 20 of the New York City Administrative Code nor is it considered a "sidewalk café" as defined in subchapter 6 of Title 20 of the New York City Administrative Code.

- (i) For purposes of this paragraph, the term "Fordham Pedestriana", means the area located at Fordham Road, Third Avenue and East 189th Street in the Bronx that is designated by the Department <u>for pedestrian circulation, use and enjoyment.</u>
- (ii) For purposes of this paragraph, the term "Myrtle-Cooper Pedestrian Plaza" means the area located at 70th Street between Myrtle and Cooper Avenues in Queens that is designated by the Department for pedestrian circulation, use and enjoyment.
- (iii) For purposes of this paragraph, the term "Myrtle-Wyckoff Pedestrian Plaza" means the area located at Wyckoff Ave between Myrtle and Gates Avenues in Queens that is designated by the Department for pedestrian circulation, use and enjoyment.
- (iv) For purposes of this paragraph, the term "Diversity Pedestrian Plaza" means the area located at 37th Road and 73rd Street between 74th Street and Roosevelt Avenue in Queens that is designated by the Department for pedestrian circulation, use and enjoyment.
- (v) For purposes of this paragraph, the term "Corona Pedestrian Plaza" means the area located at Roosevelt Ave between National and 104th Streets in Queens that is designated by the Department for pedestrian circulation, use and enjoyment.
- (vi) For purposes of this paragraph, the term "subconcessionaire(s)" means an entity who has entered into an agreement with a Pedestrian Plaza Partner that is authorized by the Department and subject to Title 12 of the Rules of the City of New York.

ず m16

SPECIAL MATERIALS

COMPTROLLER

■ NOTICE

NOTICE OF ADVANCE PAYMENT OF AWARDS, PURSUANT TO THE STATUTES IN SUCH cases made and provided, notice is hereby given that the Comptroller of the City of New York, will be ready to pay, at 1 Centre Street, Room 629, New York, NY 10007, on 3/18/2020, to the person or persons legally entitled an amount as certified to the Comptroller by the Corporation Counsel on damage parcels, as follows:

Parcel No.	$\underline{\text{Block}}$	Lot
1	8008	PART OF 48
2	8008	PART OF 45
3	8008	PART OF 42
4	8008	PART OF 28
7	7797	PART OF 1
16	8007	PART OF 59

Acquired in the proceeding entitled: <u>AMBOY ROAD NORTHEAST AND SOUTHWEST OF PAGE AVENUE</u> subject to any liens and encumbrances of record on such property. The amount advanced shall cease to bear interest on the specified date above.

> Scott M. Stringer Comptroller

> > m4-17

NOTICE OF ADVANCE PAYMENT OF AWARDS, PURSUANT TO THE STATUTES IN SUCH cases made and provided, notice is hereby given that the Comptroller of the City of New York, will be ready to pay, at 1 Centre Street, Room 629, New York, NY 10007, on 3/16/2020, to the person or persons legally entitled, an amount as certified to the Comptroller, by the Corporation Counsel on damage parcels, as follows:

Damage Parcel No.

1A, 2A, 3A, 4A

Block 5190

Unlotted Street Beds Adjacent to Lots 60, 61, 62 & 66 Acquired in the proceeding entitled: <u>WATERSEDGE AT GREAT KILLS HOMEOWNERS ASSOC</u>, INC., subject to any liens and encumbrances of record on such property. The amount advanced shall cease to bear interest on the specified date above.

Scott M. Stringer Comptroller

m3-16

HOUSING PRESERVATION AND DEVELOPMENT

■ NOTICE

REQUEST FOR COMMENT REGARDING AN APPLICATION FOR A CERTIFICATION OF NO HARASSMENT

Notice Date: March 16, 2020

To: Occupants, Former Occupants, and Other Interested Parties

Property: <u>Address</u>	Application #	Inquiry Period
442 West 22 nd Street, Manhattan	17/2020	February 7, 2017 to Present
228 East 5 th Street, Manhattan	27/2020	February 25, 2017 to Present
351 Hancock Street, Brooklyn	15/2020	February 5, 2017 to Present
70A Linden Street, Brooklyn	16/2020	February 7, 2017 to Present
169 Washington Park, Brooklyn	26/2020	February 13, 2017 to Present

Authority: SRO, Administrative Code §27-2093

Before the Department of Buildings can issue a permit for the alteration or demolition of a single room occupancy multiple dwelling, the owner must obtain a "Certification of No Harassment" from the Department of Housing Preservation and Development ("HPD"), stating that there has not been harassment of the building's lawful occupants during a specified time period. Harassment is conduct by an owner that is intended to cause, or does cause, residents to leave or otherwise surrender any of their legal occupancy rights. It can include, but is not limited to, failure to provide essential services (such as heat, water, gas, or electricity), illegally locking out building residents, starting frivolous lawsuits, and using threats or physical force.

The owner of the building identified above has applied for a Certification of No Harassment. If you have any comments or evidence of harassment at this building, please notify HPD, at CONH Unit, 100 Gold Street, 6th Floor, New York, NY 10038, by letter postmarked not later than 30 days from the date of this notice, or by an in-person statement made within the same period. To schedule an appointment for an in-person statement, please call (212) 863-5277 or (212) 863-8211.

For the decision on the Certification of No Harassment Final Determination, please visit our website, at www.hpd.nyc.gov, or call (212) 863-8266.

PETICIÓN DE COMENTARIO SOBRE UNA SOLICITUD PARA UN CERTIFICACIÓN DE NO ACOSO

Fecha de notificacion: March 16, 2020

Para: Inquilinos, Inquilinos Anteriores, y Otras Personas Interesadas

Propiedad: Dirección:	Solicitud #:	<u>Período de</u> <u>consulta:</u>
442 West 22 nd Street, Manhattan	17/2020	February 7, 2017 to Present
228 East 5 th Street, Manhattan	27/2020	February 25, 2017 to Present
351 Hancock Street, Brooklyn	15/2020	February 5, 2017 to Present
70A Linden Street, Brooklyn	16/2020	February 7, 2017 to Present
169 Washington Park, Brooklyn	26/2020	February 13, 2017 to Present

Autoridad: SRO, Código Administrativo §27-2093

Antes de que el Departamento de Edificios pueda conceder un permiso para la alteración o demolición de una vivienda múltiple de ocupación de cuartos individuales, el propietario debe obtener una "Certificación de No Acoso" del Departamento de Preservación y Desarrollo de la Vivienda ("HPD") que indique que tiene no haber sido hostigado a los ocupantes legales del edificio durante un período de tiempo especificado. El acoso es una conducta por parte de un dueño de edificio que pretende causar, o causa, que los residentes se vayan o renuncien a cualquiera de sus derechos legales de ocupación. Puede incluir, entre otros, no proporcionar servicios esenciales (como calefacción, agua, gas o electricidad), bloquear ilegalmente a los residentes del edificio, iniciar demandas frívolas y utilizar amenazas o fuerza física.

El dueño del edificio identificado anteriormente ha solicitado una Certificación de No Acoso. Si tiene algún comentario o evidencia de acoso en este edificio, notifique a HPD al CONH Unit, 100 Gold Street, 6th Floor, New York, NY 10038 por carta con matasellos no mas tarde que 30 días después de la fecha de este aviso o por una declaración en persona realizada dentro del mismo período. Para hacer una cita para una declaración en persona, llame al (212) 863-5277 o (212) 863-8211.

Para conocer la decisión final sobre la Certificación de No Acoso, visite nuestra pagina web en www.hpd.nyc.gov o llame al (212) 863-8266.

≠ m16-24

REQUEST FOR COMMENT REGARDING AN APPLICATION FOR A CERTIFICATION OF NO HARASSMENT PILOT PROGRAM

Notice Date: March 16, 2020

To: Occupants, Former Occupants, and Other Interested Parties

Property: Address	Application #	Inquiry Period
244 Troutman Street, Brooklyn	24/2020	February 11, 2015 to Present
148 Grove Street, Brooklyn	28/2020	February 27, 2015 to Present

Authority: Pilot Program Administrative Code §27-2093.1, §28-505.3

Before the Department of Buildings can issue a permit for the alteration or demolition of a multiple dwelling on the Certification of No Harassment Pilot Program building list, the owner must obtain a "Certification of No Harassment" from the Department of Housing Preservation and Development ("HPD") stating that there has not been harassment of the building's lawful occupants during a specified time period. Harassment is conduct by an owner that is intended to cause, or does cause, residents to leave or otherwise surrender any of their legal occupancy rights. It can include, but is not limited to, failure to provide essential services (such as heat, water, gas, or electricity), illegally locking out building residents, starting frivolous lawsuits, and using threats or physical force.

The owner of the building identified above has applied for a Certification of No Harassment. If you have any comments or evidence of harassment at this building, please notify HPD, at CONH Unit, 100 Gold Street, 6th Floor, New York, NY 10038, by letter postmarked not later than 30 days from the date of this notice, or by an in-person statement made within the same period. To schedule an appointment for an in-person statement, please call (212) 863-5277 or (212) 863-8211.

For the decision on the Certification of No Harassment Final Determination, please visit our website, at www.hpd.nyc.gov, or call (212) 863-8266.

PETICIÓN DE COMENTARIO SOBRE UNA SOLICITUD PARA UN CERTIFICACIÓN DE NO ACOSO PROGRAMA PILOTO

Fecha de notificacion: March 16, 2020

Para: Inquilinos, Inquilinos Anteriores, y Otras Personas Interesadas

Propiedad: Dirección:	Solicitud #:	Período de consulta:
244 Troutman Street, Brooklyn	24/2020	February 11, 2015 to Present
148 Grove Street, Brooklyn	28/2020	February 27, 2015 to Present

Autoridad: PILOT, Código Administrativo §27-2093.1, §28-505.3

Antes de que el Departamento de Edificios pueda conceder un permiso para la alteración o demolición de una vivienda múltiple de ocupación de cuartos individuales, el propietario debe obtener una "Certificación de No Acoso" del Departamento de Preservación y Desarrollo de la Vivienda ("HPD") que indique que tiene no haber sido hostigado a los ocupantes legales del edificio durante un período de tiempo especificado. El acoso es una conducta por parte de un dueño de edificio que pretende causar, o causa, que los residentes se vayan o renuncien a cualquiera de sus derechos legales de ocupación. Puede incluir, entre otros, no proporcionar servicios esenciales (como calefacción, agua, gas o electricidad), bloquear ilegalmente a los residentes del edificio, iniciar demandas frívolas y utilizar amenazas o fuerza física.

El dueño del edificio identificado anteriormente ha solicitado una Certificación de No Acoso. Si tiene algún comentario o evidencia de acoso en este edificio, notifique a HPD al CONH Unit, 100 Gold Street, 6th Floor, New York, NY 10038 por carta con matasellos no mas tarde que 45 días después de la fecha de este aviso o por una declaración en persona realizada dentro del mismo período. Para hacer una cita para una declaración en persona, llame al (212) 863-5277 o (212) 863-8211.

Para conocer la decisión final sobre la Certificación de No Acoso, visite nuestra pagina web en www.hpd.nyc.gov o llame al (212) 863-8266.

≠ m16-24

LANDMARKS PRESERVATION COMMISSION

■ NOTICE

ADVISORY REPORTS

ISSUE DATE: 02/13/20	EXPIRATION DATE: 2/13/2026	DOCKET #: LPC-20-07324	SF	SRA RA-20-07324			
ADDRESS:		BOROUGH:		BLOCK/LOT:			
Ocea	Ocean Parkway		Brooklyn 0				
Ocean Parkway							
	Ocean Parkway Scenic Landmark						

To the Mayor, the Council, and the Commissioner of the Department of Transportation,

This report is issued, pursuant to Section 25-318 of the Administrative Code of the City of New York, which requires a report from the Landmarks Preservation Commission for plans for the construction, reconstruction, alteration, or demolition of any improvement or proposed improvement which is owned by the City or is to be constructed upon property owned by the City and is or is to be located on a landmark site or in a historic district or which contains an interior landmark

The Landmarks Preservation Commission has reviewed a proposal for the modification of medians at the northern and southern sides of the intersection at Ocean Parkway and Elmwood Avenue, including replacing the end sections (tips) of the medians, featuring untinted concrete paving and steel-faced curbing in-kind, except that the slopes of the new pedestrian ramps will be slightly regraded and feature red detectable warning mats; and installing raised sections of asphalt paving ("raised crosswalk") and associated markings at pedestrian crossing areas, thermoplastic markings ("bike stamps") along bike paths, and associated metal signs on existing sign posts at the north and south end of the existing medians, as described and shown in existing condition color photographs, and on 11 drawings, dated November 12, 2019, and prepared by Department of Transportation, all submitted as components of this application.

In reviewing this proposal, the Commission notes that the Ocean Parkway Designation Report describes Ocean Parkway as a parkway, designed by Frederick Law Olmsted and Calvert Vaux and built in 1874-76; and that the parkway was substantially reconstructed circa 1980, with new paving and furnishings.

With regards to the proposal, the Commission finds that the work will not alter, eliminate or conceal any of the significant historic or scenic characteristics of the parkway; that the proposed work will help address safety hazards and be minor variations from the existing conditions; that the paving, curbing, and pedestrian ramps will be in keeping with the paving, curbing and ramps along this scenic landmark in terms of materials, finishes and basic design; that the warning mats will be consistent with standard safetyinstallations of this type within this scenic landmark in terms of its placement, material, design and finish; that the raised crosswalk will be simply designed and typical of paving at the road bed of the parkway in terms of material and finish, thereby helping it remain a harmonious

secondary presence at the parkway; that the signs at existing posts will be consistent with other signs along the parkway in terms of placement, material, size and design; and that this work will not diminish the significant scenic and historic character of this scenic landmark

This report is issued on the basis of the building and site conditions described in the application and disclosed during the review process. By accepting this permit, the applicant agrees to notify the Commission if the actual building or site conditions vary or if original or historic building fabric is discovered. The Commission reserves the right to amend or revoke this permit, upon written notice to the applicant, in the event that the actual building or site conditions are materially different from those described in the application or disclosed during the review process.

All approved drawings are marked approved by the Commission with a perforated seal indicating the date of approval. The work is limited to what is contained in the perforated documents. Other work or amendments to this filing must be reviewed and approved separately. This report constitutes the permit; a copy must be prominently displayed at the site while work is in progress. Please direct inquiries to Misha'el Shabrami.

Sarah Carroll Chair

cc: Bernadette Artus, Deputy Director; Nicholas Pettinati, NYCDOT

ISSUE DATE: 02/10/20	EXPIRATION DATE: 2/10/2026	DOCKET #: LPC-20-07564	SR	SRA A-20-07564
ADDRESS: 1000 FIFTH AVENUE		BOROUG MANHATT		BLOCK/LOT: 1111/1

Metropolitan Museum of Art, Interior Landmark

Central Park, Scenic Landmark

Metropolitan Museum of Art, Individual Landmark

To the Mayor, the Council, and the Acting Commissioner of New York City Department of Cultural Affairs,

This report is issued, pursuant to Section 25-318 of the Administrative Code of the City of New York, which requires a report from the Landmarks Preservation Commission for plans for the construction, reconstruction, alteration, or demolition of any improvement or proposed improvement which is owned by the City or is to be constructed upon property owned by the City and is or is to be located on a landmark site or in a historic district or which contains an interior landmark.

The Landmarks Preservation Commission reviewed a proposal for the temporary installation of ten (10) 10' tall freestanding flagpoles with 30" red-finished nylon banners, featuring white logos and lettering, placed at various locations throughout the plaza, adjacent to Fifth Avenue, which will be installed on April 13, 2020, and will be removed by July 31, 2020, as described and shown in a letter, dated February 4, 2020, and prepared by Rebekah Seely, of Metropolitan Museum of Art; renderings, dated December 18, 2019; and drawing 49414, dated January 2, 2020, and prepared by Pole Tech Co., Inc., all submitted as components of the application.

In reviewing this proposal, the Commission notes that the Metropolitan Museum of Art Designation Report describes 1000 Fifth Avenue as a Beaux-Arts and Roman style museum, built in 1864-1965 and designed by Vaux and Mould; R.M. Hunt; McKim, Mead, and White; and others; and that the plaza, adjoining the front facade of the building, is within the boundaries of the Central Park Scenic Landmark; that that the Central Park Designation Report describes the park as an English Romantic style public park, designed by Olmsted and Vaux in 1856.

With regard to this proposal, the Commission finds that the work is in accordance with the provisions set forth in Title 63 of the Rules of the City of New York, Section 2-05 for Temporary Installations. Based on these findings, the work is approved.

Please see Title 63 of the Rules of the City of New York for complete text of any Rule section(s) cited in this permit: http://www1.nyc.gov/site/lpc/applications/rules-guides.page

This report is issued on the basis of the building and site conditions described in the application and disclosed during the review process. By accepting this permit, the applicant agrees to notify the Commission if the actual building or site conditions vary or if original or historic building fabric is discovered. The Commission reserves the right to amend or revoke this permit, upon written notice to the applicant, in the event that the actual building or site conditions are

materially different from those described in the application or disclosed during the review process.

All approved drawings are marked approved by the Commission with a perforated seal indicating the date of approval. The work is limited to what is contained in the perforated documents. Other work or amendments to this filing must be reviewed and approved separately. This report constitutes the permit; a copy must be prominently displayed at the site while work is in progress. Please direct inquiries to Michelle Craren.

Sarah Carroll Chair

cc: Emma Waterloo, Deputy Director; Rebekah Seely, Metropolitan Museum of Art

ISSUE DATE: 02/10/20	EXPIRATION DATE: 2/10/2026	_	DOCKET #: LPC-20-07750		SRA RA-20-07750	
280	ADDRESS: 280 BROADWAY Apt/Floor: 6th Floor			H: 'AN	BLOCK/LOT: 153/1	
Sun Building, Individual Landmark						

To the Mayor, the Council, and the Chief Engineer, Department of Citywide Administrative Services,

This report is issued, pursuant to Section 25-318 of the Administrative Code of the City of New York, which requires a report from the Landmarks Preservation Commission for plans for the construction, reconstruction, alteration, or demolition of any improvement or proposed improvement which is owned by the City or is to be constructed upon property owned by the City and is or is to be located on a landmark site or in a historic district or which contains an interior landmark.

The Landmarks Preservation Commission has reviewed a proposal for interior alterations only at the sixth floor, including the demolition and construction of nonbearing partitions and finishes, as well as electrical work, as shown in drawings A-600.00, DM-600.00, A-601.00, A-602.00, A-603.00, and A-604.00, dated January 17, 2020, and prepared by Sol Niego, R.A., all submitted as components of the application.

The Commission has reviewed these drawings and finds that the work will have no effect on the significant protected features of the building.

This report is issued on the basis of the building and site conditions described in the application and disclosed during the review process. By accepting this permit, the applicant agrees to notify the Commission if the actual building or site conditions vary or if original or historic building fabric is discovered. The Commission reserves the right to amend or revoke this permit, upon written notice to the applicant, in the event that the actual building or site conditions are materially different from those described in the application or disclosed during the review process.

All approved drawings are marked approved by the Commission with a perforated seal indicating the date of approval. The work is limited to what is contained in the perforated documents. Other work or amendments to this filing must be reviewed and approved separately. This report constitutes the permit; a copy must be prominently displayed at the site while work is in progress. Please direct inquiries to Timothy Shaw.

Sarah Carroll Chair

cc: William Neeley, Deputy Director; Itzhak Hashinovsky, I & L Consulting LLC

ISSUE DATE: 02/13/20	EXPIRATION DATE: 2/13/2026	DOCKET #: LPC-20-07861		SF	SRA RA-20-07861	
	ADDRESS: 280 BROADWAY Apt/Floor: 7th Floor			J GH: TTAN	BLOCK/LOT: 153/1	
African Burial Ground & The Commons Historic District						

African Burial Ground & The Commons Historic District Sun Building, Individual Landmark

To the Mayor, the Council, and the Chief Engineer, Department of Citywide Administrative Services,

This report is issued, pursuant to Section 25-318 of the Administrative Code of the City of New York, which requires a report from the Landmarks Preservation Commission for plans for the construction, reconstruction, alteration, or demolition of any improvement or proposed improvement which is owned by the City or is to be constructed upon property owned by the City and is or is to be located on a landmark site or in a historic district or which contains an interior landmark.

The Landmarks Preservation Commission has reviewed a proposal for interior alterations only at the seventh floor, as shown on drawings G-001.00, A-700.00, and A-701.00, dated February 6, 2020, and prepared by Sol Niego, R.A., all submitted as components of the application.

The Commission has reviewed these drawings and finds that the work will have no effect on the significant protected features of the building.

This report is issued on the basis of the building and site conditions described in the application and disclosed during the review process. By accepting this permit, the applicant agrees to notify the Commission if the actual building or site conditions vary or if original or historic building fabric is discovered. The Commission reserves the right to amend or revoke this permit, upon written notice to the applicant, in the event that the actual building or site conditions are materially different from those described in the application or disclosed during the review process.

All approved drawings are marked approved by the Commission with a perforated seal indicating the date of approval. The work is limited to what is contained in the perforated documents. Other work or amendments to this filing must be reviewed and approved separately. This report constitutes the permit; a copy must be prominently displayed at the site while work is in progress. Please direct inquiries to Winnie Chau.

Sarah Carroll Chair

ce: Emma Waterloo, Deputy Director; Itzhak Hashinovsky, I & L Consulting LLC

ISSUE DATE: 02/19/20	EXPIRATION DATE: 2/19/2026		DOCKET #: LPC-20-08071		SRA SRA-20-08071	
2 EAS Apt	BOROUG BROOKLY		BLOCK/LOT: 1183/2			
Brooklyn Public Library, Central Building, Individual Landmark						

To the Mayor, the Council, and the Director of Capital Planning, Brooklyn Public Library:

This report is issued, pursuant to Section 25-318 of the Administrative Code of the City of New York, which requires a report from the Landmarks Preservation Commission for plans for the construction, reconstruction, alteration, or demolition of any improvement or proposed improvement which is owned by the City or is to be constructed upon property owned by the City and is or is to be located on a landmark site or in a historic district or which contains an interior landmark

The Landmarks Preservation Commission received a proposal for interior alterations only at the second floor, including the demolition and construction of nonbearing partitions and finishes as shown on drawings labeled A-001.00, D-101.00, A-101.00, A-102.00, A-103.00, A-104.00, A-301.00, and EN-102.00 dated (as issued on) February 11, 2020 and prepared by Constance M. Gangemi Slampiak, R.A, and drawings labeled M-101.00, M-102.00, M-201.00, and EN-101.00 dated (as issued on) February 11, 2020 and prepared by Ciro Joseph Capano, P.E., all submitted as components of the application by George Berger & Associates.

The Commission has reviewed the application and these drawings and finds that the work will have no effect on significant protected features of the Individual Landmark.

This report is issued on the basis of the building and site conditions described in the application and disclosed during the review process. By accepting this permit, the applicant agrees to notify the Commission if the actual building or site conditions vary or if original or historic building fabric is discovered. The Commission reserves the right to amend or revoke this permit, upon written notice to the applicant, in the event that the actual building or site conditions are materially different from those described in the application or disclosed during the review process.

All approved drawings are marked approved by the Commission with a perforated seal indicating the date of approval. The work is limited to what is contained in the perforated documents. Other work or amendments to this filing must be reviewed and approved separately.

This report constitutes the permit; a copy must be prominently displayed at the site while work is in progress. Please direct inquiries to James Russiello.

Sarah Carroll Chair

cc: Caroline Kane Levy, Deputy Director; Lori Armstrong, Filing Representative, George Berger & Associates

ず m16

BINDING REPORTS

ISSUE DATE: 02/13/20	EXPIRATION DATE: 2/13/2026	DOCKET #: LPC-20-06324		Sl	SRB RB-20-06324
ADDRESS:			BOROUG	GH:	BLOCK/LOT:
Tudor City Place			Manhatt	an	1335/12
Marro O'Connormand The Jan Connormal a					

Mary O'Connor and Tudor Grove Playgrounds
Tudor City Historic District

To the Mayor, the Council, and the Commissioner of the New York City Department of Parks & Recreation,

This report is issued, pursuant to Sections 3020 and 854 (h) of the New York City Charter and Section 25-318 of the Administrative Code of the City of New York, which require a report from the Landmarks Preservation Commission for certain plans for the construction, reconstruction, alteration, or demolition of any improvement or proposed improvement which is owned by the City or is to be constructed upon property owned by the City and is or is to be located on a landmark site or in a historic district or which contains an interior landmark.

The Landmarks Preservation Commission reviewed a proposal for work throughout the Mary O'Connor and Tudor Grove playgrounds, located along East 42nd Street, between Tudor City Place and 2nd Avenue, including removing modern bluestone paving, modern rubber safety surfaces, modern play equipment and modern wood and metal benches; repainting a metal swing set frame black; the installation of new rubber safety surfaces play equipment, 4' wide benches ("World's Fair"), two new trash receptacles, a limited area of concrete paving, and new drinking fountains, as shown and described in a written scope of work titled "Scope of Work for Mary 'O Connor & Tudor Grove Playgrounds in Manhattan, NY," and sheets 1 through 20, dated December 9, 2019 and prepared by the New York City Department of Parks and Recreation, all submitted as components of the application.

In reviewing this proposal, the Commission notes that these two public playgrounds, described in the Tudor City Historic District Designation Report as "north public park" (Mary O'Connor Playground) and "south public park" (Tudor Grove Playground), are extensions of Tudor City's original open space created when East 42nd Street was widened by the city after World War II.

With regard to this proposal, the Commission finds that the work will not alter any significant architectural features; that the work will be within existing playgrounds; that the work will not result in an increase in the amount of paving; and that the cumulative effect of the work will enhance safety and barrier free access, without detracting from any significant architectural or historic features of the parks or historic district; and that the placement, size, materials and finishes of the proposed play equipment, safety surface mats, and site furnishings will be typical of playgrounds and not draw undue attention to the installations. The work, therefore, is approved.

PLEASE NOTE: The removal of an existing tree, and planting of a new tree is shown on the drawings, but not regulated by the Landmarks preservation Commission.

This report is issued on the basis of the building and site conditions described in the application and disclosed during the review process. By accepting this permit, the applicant agrees to notify the Commission if the actual building or site conditions vary or if original or historic building fabric is discovered. The Commission reserves the right to amend or revoke this permit, upon written notice to the applicant, in the event that the actual building or site conditions are materially different from those described in the application or disclosed during the review process.

All approved drawings are marked approved by the Commission with a perforated seal indicating the date of approval. The work is limited to what is contained in the perforated documents. Other work or amendments to this filing must be reviewed and approved separately. This report constitutes the permit; a copy must be prominently displayed at the site while work is in progress. Please direct inquiries to Misha'el Shabrami.

Sarah Carroll Chair

cc: Bernadette Artus, Deputy Director; Sara Reinstein, New York City Department of Parks & Recreation

ISSUE DATE: 02/24/20	EXPIRATION DATE: 2/24/2026	DOCKET #: LPC-20-07572		SRB SRB-20-07572		
Al	ADDRESS:		BOROUGH:		BLOCK/LOT:	
1000 FIFTH AVENUE		MANHATTAN 1111		1111/1		
Metropolitan Museum of Art, Interior Landmark						

Metropolitan Museum of Art, Interior Landmark Metropolitan Museum of Art, Individual Landmark

To the Mayor, the Council, and the Acting Commissioner of the New York City Department of Cultural Affairs,

This report is issued, pursuant to Sections 3020 and 854 (h) of the New York City Charter and Section 25-318 of the Administrative Code of the City of New York, which require a report from the Landmarks Preservation Commission for certain plans for the construction, reconstruction, alteration, or demolition of any improvement or proposed improvement which is owned by the City or is to be constructed upon property owned by the City and is or is to be located on a landmark site or in a historic district or which contains an interior landmark.

The Landmarks Preservation Commission has reviewed a proposal for temporary interior alterations at the transverse passageways at the north and south ends of the Great Hall, which are within the portion of the building designated as an Interior Landmark, including removing modern sign panels from the south wall of the transverse passageway at the south end of the Great Hall, and from the north wall of the transverse passageway at the north end of the Great Hall, in conjunction with sealing the holes left by their removal with new plaster; and installing twelve (12) digital display signs at the transverse passageways, which will be installed on April 3, 2020, and removed by September 30, 2020, including installing six (6) signs at the south wall of the transverse passageway at the south end of the Great Hall, and installing $\sin{(6)}$ signs at the north wall of the transverse passageway, utilizing six (6) 3/8" fasteners per display (72 total); and sealing the holes left after the removal of the digital displays with new plaster, as described and shown in letters, dated February 4, 2020, and prepared by Rebekah Seely, Assistant Manager February 4, 2020, and prepared by Ivelevan Seety, Assistant Manager for Financial & Administrative Services, Capital Projects; and February 17, 2020 and February 20, 2020, and prepared by Justin Mayer, Project Manager, Construction & Facilities, of the Metropolitan Museum of Art; written specifications, dated (received) February 18, 2020, and submitted by Henry Miller, of Beyer Blinder Belle Architects & Planners LLP; and drawings A101.00, dated January 31, 2020; and G-100.00, A-100.00 through A-102.0, IT-001.00 through IT-003.00, IT-100.00, IT-103.00, IT-300.00, IT-601.00, and IT-700.00 through IT-702.00, dated (issued) February 3, 2020, and prepared by Beyer Blinder Belle Architects & Planners LLP, all submitted as components of the application.

In reviewing this proposal, the Commission notes that the Metropolitan Museum of Art Designation Report describes 1000 Fifth Avenue as a Beaux-Arts and Roman style museum, built in 1864-1965, and designed by Vaux and Mould, R.M. Hunt, McKim Mead and White, and others; and that the Metropolitan Museum of Art Interiors Designation Report describes the interior designated space as an entrance vestibule, the Great Hall, a passageway, corridors, the Grand Staircase, halls, balconies, and all vaults and domes above these halls and balconies, designed by Richard Morris Hunt and Richard Howland Hunt, with consulting architect George B. Post, and built in 1895-1902.

With regard to the proposal, the Commission finds that certain aspects of the work are in accordance with the provisions set forth in Title 63 of the Rules of the City of New York, Section 2-05 for Temporary Installations. Furthermore, with regard to these or other aspects of the work, the Commission finds that the work will not damage, eliminate, or conceal any significant architectural features; that the modern sign panels to be removed are not significant features of the designated Interior Landmark; and that the repair plaster will match the existing plaster in terms of materials, details, profiles, and finish, and will be finished to blend seamlessly with the surrounding plaster. Based on these findings, the Commission determined that the work is appropriate to the building and to the building. The work, therefore, is approved.

Please see Title 63 of the Rules of the City of New York for complete text of any Rule section(s) cited in this permit: http://www1.nyc.gov/site/lpc/applications/rules-guides.page.

SAMPLES REQUIRED: pursuant to Title 63 of the Rules of the City of New York, Section 2-11(b)(5) and 2-11(b)(7) for Repair, Restoration, Replacement and Re-creation of Building Façades and Related Exterior

Elements, this permit is being issued contingent upon the Commission's review and approval of installed sample mockups of repair plaster at locations requiring repair, prior to the commencement of work. Review instructions in the subsection cited above before preparing samples. Submit clear, color digital photographs of all samples to MCraren@lpc.nyc.gov, for review, or contact staff to schedule a site visit.

This report is issued on the basis of the building and site conditions described in the application and disclosed during the review process. By accepting this permit, the applicant agrees to notify the Commission if the actual building or site conditions vary or if original or historic building fabric is discovered. The Commission reserves the right to amend or revoke this permit, upon written notice to the applicant, in the event that the actual building or site conditions are materially different from those described in the application or disclosed during the review process.

All approved drawings are marked approved by the Commission with a perforated seal indicating the date of approval. The work is limited to what is contained in the perforated documents. Other work or amendments to this filing must be reviewed and approved separately. This report constitutes the permit; a copy must be prominently displayed at the site while work is in progress. Please direct inquiries to Michelle Craren.

Sarah Carroll Chair

cc: Emma Waterloo, Deputy Director; Rebekah Seely, Metropolitan Museum of Art

NYC Streetlight Poles
Historic Street Lampposts, Individual Landmark
Fieldston Historic District
Grand Concourse Historic District

To the Mayor, the Council, and the Director, Mobile Telecom Franchises & Special Projects,

This report is issued, pursuant to Sections 3020 and 854 (h) of the New York City Charter and Section 25-318 of the Administrative Code of the City of New York, which require a report from the Landmarks Preservation Commission for certain plans for the construction, reconstruction, alteration, or demolition of any improvement or proposed improvement which is owned by the City or is to be constructed upon property owned by the City and is or is to be located on a landmark site or in a historic district or which contains an interior landmark.

The Landmarks Preservation Commission has reviewed a proposal for installing telecommunications poletop antennas and associated transmitter boxes mounted on existing utility and light poles, the design and attachment of which are in accordance with the guidelines established by the Public Design Commission. The work will occur at utility and light poles located within the Fieldston and Grand Concourse Historic Districts. The work consists of installing three (3) telecommunications poletop antennas and transmitter boxes at two (2) existing utility poles and at an existing light pole, as well as installing conduit mounted to the metal shaft of the poles, all finished brown or gray to match the existing utility and light poles; excavating concrete pavers where the concrete will be replaced to match the pre- existing tint and scoring; and excavating and backfilling soil, as described and shown in existing conditions photographs, a locator map, poletop manager print out, manhole cover diagram, and a letter, dated February 4, 2020, prepared by Judith Garcia of NYC DoITT, and submitted as components of the application.

In reviewing this proposal, the Commission notes that multiple telecommunications poletop antenna and transmitter box are proposed to be mounted on light poles throughout New York City's historic districts; that the Department of Information Technology and Telecommunications applications for such work have been divided into multiple phases, of which the current proposal consists of three (3) of such installations. The Commission also notes that the current application excludes any proposal for work with the African Burial Ground and The Commons Historic District, which must be reviewed and approved separately by the Landmarks Preservation Commission's Director of Archaeology. The Commission further notes that the Art Commission issued Certificate of Final Approval 22232 on September 14, 2005, approving the design of telecommunications poletop antennas

and transmitter boxes, with associated conditions. The Approved poletop identification numbers within the Fieldston and Grand Concourse Historic Districts is: 22800, 23001, and 20518.

With regard to this proposal, the Commission finds that the small size, neutral finish, simple design, and mounting height of the proposed poletop antennas and transmitter boxes will help them to be discreet installations at the upper portions of the utility and light poles; that the installations will not call attention to themselves and will not detract from the streetscape; that the conduit run will be the thinnest possible diameter and will be finished to blend with the utility and light pole shaft, so as not to call undue attention to itself; and that any concrete sidewalks to be excavated will be replaced with new concrete to match the tint and scoring of the adjacent concrete paving; and that the removed soil will be reused to refill the excavated areas. Based on these findings, the proposed work is determined to be appropriate to these scenic landmark and historic districts. Therefore, the work is approved.

Please provide one or more 8 by 10 inch black and white photographs of the completed work to the Public Design Commission of the City of New York, for its records.

This report is issued on the basis of the building and site conditions described in the application and disclosed during the review process. By accepting this permit, the applicant agrees to notify the Commission if the actual building or site conditions vary or if original or historic building fabric is discovered. The Commission reserves the right to amend or revoke this permit, upon written notice to the applicant, in the event that the actual building or site conditions are materially different from those described in the application or disclosed during the review process.

All approved drawings are marked approved by the Commission with a perforated seal indicating the date of approval. The work is limited to what is contained in the perforated documents. Other work or amendments to this filing must be reviewed and approved separately. This report constitutes the permit; a copy must be prominently displayed at the site while work is in progress. Please direct inquiries to Winnie Chau.

Sarah Carroll Chair

cc: Emma Waterloo, Deputy Director; Judith Garcia, NYC DoITT

ISSUE DATE: 02/11/20	EXPIRATION DATE: 2/11/2026	DOCKET #: LPC-20-07667				
A	DDRESS:	BOROU(Brookly		BLOCK/LOT:		
NYC Streetlight Poles						

Historic Street Lampposts, Individual Landmark Vinegar Hill Historic District

To the Mayor, the Council, and the Director, Mobile Telecom Franchises & Special Projects,

This report is issued, pursuant to Sections 3020 and 854 (h) of the New York City Charter and Section 25-318 of the Administrative Code of the City of New York, which require a report from the Landmarks Preservation Commission for certain plans for the construction, reconstruction, alteration, or demolition of any improvement or proposed improvement which is owned by the City or is to be constructed upon property owned by the City and is or is to be located on a landmark site or in a historic district or which contains an interior landmark.

The Landmarks Preservation Commission has reviewed a proposal for installing a telecommunications poletop antenna and an associated transmitter box mounted on an existing utility pole, the design and attachment of which are in accordance with the guidelines established by the Public Design Commission. The work will occur at an existing utility pole located within the Vinegar Hill Historic District. The work consists of installing one (1) telecommunications poletop antenna and transmitter box at an existing utility pole, as well as installing conduit mounted to the shaft of the utility pole, all finished brown to match the existing utility pole; and excavating concrete pavers where the concrete will be replaced to match the pre- existing tint and scoring, as described and shown in existing conditions photographs, a locator map, poletop manager print out, manhole cover diagram, and a letter, dated February 5, 2020, prepared by Judith Garcia of NYC DoITT, and submitted as components of the application.

In reviewing this proposal, the Commission notes that multiple telecommunications poletop antennas and transmitter boxes are proposed to be mounted on light poles throughout New York City's

historic districts; that the Department of Information Technology and Telecommunications applications for such work have been divided into multiple phases, of which the current proposal consists of one (1) of such installations.

The Commission also notes that the current application excludes any proposal for work with the African Burial Ground and The Commons Historic District, which must be reviewed and approved separately by the Landmarks Preservation Commission's Director of Archaeology. The Commission further notes that the Art Commission issued Certificate of Final Approval 22232 on September 14, 2005, approving the design of telecommunications poletop antennas and transmitter boxes, with associated conditions. The Approved poletop identification number within the Vinegar Hill Historic District is: 18153.

With regard to this proposal, the Commission finds that the small size, neutral finish, simple design, and mounting height of the proposed poletop antenna and transmitter box will help them to be discreet installations at the upper portion of the utility pole; that the installations will not call attention to themselves and will not detract from the streetscape; that the conduit run will be the thinnest possible diameter and will be finished to blend with the utility pole shaft, so as not to call undue attention to itself; and that any concrete sidewalks to be excavated will be replaced with new concrete to match the tint and scoring of the adjacent concrete paving. Based on these findings, the proposed work is determined to be appropriate to this historic district. Therefore, the work is approved.

Please provide one or more 8 by 10 inch black and white photographs of the completed work to the Public Design Commission of the City of New York, for its records.

This report is issued on the basis of the building and site conditions described in the application and disclosed during the review process. By accepting this permit, the applicant agrees to notify the Commission if the actual building or site conditions vary or if original or historic building fabric is discovered. The Commission reserves the right to amend or revoke this permit, upon written notice to the applicant, in the event that the actual building or site conditions are materially different from those described in the application or disclosed during the review process.

All approved drawings are marked approved by the Commission with a perforated seal indicating the date of approval. The work is limited to what is contained in the perforated documents. Other work or amendments to this filing must be reviewed and approved separately. This report constitutes the permit; a copy must be prominently displayed at the site while work is in progress. Please direct inquiries to Winnie Chau.

Sarah Carroll Chair

cc: Emma Waterloo, Deputy Director; Judith Garcia, NYC DoITT

ISSUE DATE: 02/13/20	EXPIRATION DATE: 2/13/2026	DOCKET #: LPC-20-07806		SRI	SRB 3-20-07806	
ADDRESS:			BORG	OUGH:	BLOCK/LOT:	
453~12TH STREET			BROC	KLYN	1096/7502	
Telecom Sidewalk Pedestal						

Telecom Sidewalk Pedestal
Park Slope Historic District Extension

To the Mayor, the Council, and the Assistant Commissioner, NYC DoITT,

This report is issued, pursuant to Sections 3020 and 854 (h) of the New York City Charter and Section 25-318 of the Administrative Code of the City of New York, which require a report from the Landmarks Preservation Commission for certain plans for the construction, reconstruction, alteration, or demolition of any improvement or proposed improvement which is owned by the City or is to be constructed upon property owned by the City and is or is to be located on a landmark site or in a historic district or which contains an interior landmark.

The Landmarks Preservation Commission has reviewed a proposal for the installation of a 40 inch tall, beige-finished telecommunications pedestal and a grey-finished metal vault cover; and for replacing the adjacent section of untinted concrete sidewalk paving in-kind, as described and shown in written specifications, dated January 24, 2019, and prepared by Andrew M. Manshel, Assistance Commissioner, Franchise Administration, NYC DoITT; annotated photographs, dated January 24, 2019; and a drawing, dated September 26, 2019, and prepared by Alfred Tse, all submitted by Paul J. Scotto, of Verizon of New York, Inc., as components of the application.

In reviewing this proposal, the Commission finds that the proposed installation is located adjacent to 453 12th Street, described in the

Park Slope Historic District Extension Designation Report as an apartment building, designed by Bernie Ocasio, and built c. 2003-2009. The Commission further notes that a Master Plan was approved for the citywide installation of telecommunications pedestals at concrete or unpaved portions of the sidewalk, pursuant to Advisory Staff Report 18-3366 issued on March 16, 2016 (LPC 17-6300).

With regard to this proposal, the Commission has reviewed these materials and finds that the proposedwork is in accordance with the previously approved Master Plan. Therefore, you are authorized to proceed with the work at this time as described above.

This report is issued on the basis of the building and site conditions described in the application and disclosed during the review process. By accepting this permit, the applicant agrees to notify the Commission if the actual building or site conditions vary or if original or historic building fabric is discovered. The Commission reserves the right to amend or revoke this permit, upon written notice to the applicant, in the event that the actual building or site conditions are materially different from those described in the application or disclosed during the review process.

All approved drawings are marked approved by the Commission with a perforated seal indicating the date of approval. The work is limited to what is contained in the perforated documents. Other work or amendments to this filing must be reviewed and approved separately. This report constitutes the permit; a copy must be prominently displayed at the site while work is in progress. Please direct inquiries to Winnie Chau.

Sarah Carroll Chair

cc: Emma Waterloo, Deputy Director; Paul Scotto, Verizon of New York Inc.

ISSUE DATE: 02/14/20	EXPIRATION DATE: 2/14/2026	DOCKET #: LPC-20-07928		SRB SRB-20-07928	
	ADDRESS:		BORO	UGH:	BLOCK/LOT:
		Quee	ens	/	

NYC Streetlight Poles Historic Street Lampposts, Individual Landmark Fort Totten Historic District

To the Mayor, the Council, and the Director, Mobile Telecom Franchises & Special Projects,

This report is issued, pursuant to Sections 3020 and 854 (h) of the New York City Charter and Section 25-318 of the Administrative Code of the City of New York, which require a report from the Landmarks Preservation Commission for certain plans for the construction, reconstruction, alteration, or demolition of any improvement or proposed improvement which is owned by the City or is to be constructed upon property owned by the City and is or is to be located on a landmark site or in a historic district or which contains an interior landmark.

The Landmarks Preservation Commission has reviewed a proposal for installing a telecommunications poletop antenna and an associated transmitter box mounted on an existing utility pole, the design and attachment of which are in accordance with the guidelines established by the Public Design Commission. The work will occur at an utility pole located within the Fort Totten Historic District. The work consists of installing one (1) telecommunications poletop antenna and transmitter box at an existing utility pole, as well as installing conduit mounted to the shaft of the utility pole, all finished brown to match the existing utility pole; and excavating and resetting soil, as described and shown in existing conditions photographs, a locator map, poletop manager print out, manhole cover diagram, and a letter, dated February 7, 2020, prepared by Judith Garcia of NYC DoITT, and submitted as components of the application.

In reviewing this proposal, the Commission notes that multiple telecommunications poletop antenna and transmitter box are proposed to be mounted on light poles throughout New York City's historic districts; that the Department of Information Technology and Telecommunications applications for such work have been divided into multiple phases, of which the current proposal consists of one (1) of such installations. The Commission also notes that the current application excludes any proposal for work with the African Burial Ground and The Commons Historic District, which must be reviewed and approved separately by the Landmarks Preservation Commission's Director of Archaeology. The Commission further notes that the Art Commission issued Certificate of Final Approval 22232 on September 14, 2005, approving the design of telecommunications poletop antennas and transmitter boxes, with associated conditions. The Approved

poletop identification number within the Fort Totten Historic District is: 22031.

With regard to this proposal, the Commission finds that the small size, neutral finish, simple design, and mounting height of the proposed poletop antenna and transmitter box will help them to be discreet installations at the upper portions of the utility pole; that the installations will not call attention to themselves and will not detract from the streetscape; that the conduit run will be the thinnest possible diameter and will be finished to blend with the utility pole shaft, so as not to call undue attention to itself; and that the removed soil will be reused to refill the excavated areas in the street. Based on these findings, the proposed work is determined to be appropriate to this Historic District. Therefore, the work is approved.

Please provide one or more 8 by 10 inch black and white photographs of the completed work to the Public Design Commission of the City of New York, for its records.

This report is issued on the basis of the building and site conditions described in the application and disclosed during the review process. By accepting this permit, the applicant agrees to notify the Commission if the actual building or site conditions vary or if original or historic building fabric is discovered. The Commission reserves the right to amend or revoke this permit, upon written notice to the applicant, in the event that the actual building or site conditions are materially different from those described in the application or disclosed during the review process.

All approved drawings are marked approved by the Commission with a perforated seal indicating the date of approval. The work is limited to what is contained in the perforated documents. Other work or amendments to this filing must be reviewed and approved separately. This report constitutes the permit; a copy must be prominently displayed at the site while work is in progress. Please direct inquiries to Winnie Chau.

Sarah Carroll Chair

cc: Emma Waterloo, Deputy Director; Judith Garcia, NYC DoITT

≠ m16

CHANGES IN PERSONNEL

DEPT OF PARKS & RECREATION FOR PERIOD ENDING 02/07/20

			FOR PERIOD ENDING 02/07/20								
			TITLE								
NAME			NUM	SALARY	ACTION	PROV	EFF DATE	AGENCY			
ALMONTE	SAGRARIO		81111	\$82503.0000	INCREASE	NO	01/19/20	846			
ALSTON	ANNMARIE		60440	\$59269.0000	INCREASE	NO	01/26/20	846			
ANTHONY	DANIELLE	Α	80633	\$15.4500	RESIGNED	YES	11/25/19	846			
AYALA JR	HUGO		60440	\$59269.0000	INCREASE	NO	01/26/20	846			
BARRETT	LEASHA	L	80633	\$15.4500	RESIGNED	YES	01/16/20	846			
BENNETT	JOANNA		80633	\$15.4500	RESIGNED	YES	12/13/19	846			
BETSALEL	SIMON	M	56058	\$34.0500	RESIGNED	YES	12/04/19	846			
BISHOP	LYNASIA	E	80633	\$15.4500	RESIGNED	YES	01/03/20	846			
BLOUNT	SHAKEEMA	M	80633	\$15.4500	RESIGNED	YES	01/09/20	846			
BROWARNY	MICHAEL	E	21315	\$92640.0000	INCREASE	YES	01/19/20	846			
BROWN	ARTAVIA	R	80633	\$15.4500	RESIGNED	YES	01/27/20	846			
BROWN	DORETTA		80633	\$15.4500	RESIGNED	YES	01/18/20	846			
BURGESS	SHANEL	R	60440	\$59269.0000	INCREASE	NO	01/26/20	846			
BURNETTE	CHRISTOP	J	80633	\$15.4500	RESIGNED	YES	01/01/20	846			
BYNUM	CLAUDIA	L	80633	\$15.4500	RESIGNED	YES	11/25/19	846			
BYRON	DIHEAM	E	90641	\$34716.0000	TERMINATED	YES	12/03/19	846			
CALDWELL	MARISSA		80633	\$15.4500	RESIGNED	YES	01/15/20	846			
CALVERT	DOMINIQU	N	80633	\$15.4500	RESIGNED	YES	01/16/20	846			
CAMPBELL	BENJAMIN	E	60440	\$59269.0000	INCREASE	NO	01/26/20	846			
CAMPBELL	MARK		80633	\$15.4500	RESIGNED	YES	01/26/20	846			
CARTER	AIYERA		80633	\$15.4500	RESIGNED	YES	01/07/20	846			
CHAVEZ	YENSY	M	80633	\$15.4500	RESIGNED	YES	12/08/19	846			
COLONNA	DANIEL		60440	\$59269.0000	INCREASE	NO	01/26/20	846			
COPP	BRETT		60440	\$59269.0000	INCREASE	NO	01/26/20	846			
COTTO	REGINA	C	80633	\$15.4500	RESIGNED	YES	12/08/19	846			
CRUMP	PEGGY	J	80633	\$15.4500	RESIGNED	YES	01/26/20	846			
DALTON	RICHARD	D	80633	\$15.4500	RESIGNED	YES	01/09/20	846			
DAVIS	SHAQUAN	M	80633	\$15.4500	RESIGNED	YES	11/22/19	846			
DAVIS	THILIA	Т	80633	\$15.4500	RESIGNED	YES	01/15/20	846			
DEJESUS	ERIC	M	80633	\$15.4500	RESIGNED	YES	11/27/19	846			
DEMONTE	LOUISE	Q	80633	\$15.4500	RESIGNED	YES	11/22/19	846			

DEPT OF PARKS & RECREATION

\$15.4500 RESIGNED

YES 11/22/19 846

			FOR	PERIOD ENDIN	IG 02/07/20			
			TITLE					
NAME			NUM	SALARY	ACTION	PROV	EFF DATE	AGENCY
DENNIS	JASMINE	D	80633	\$15.4500	RESIGNED	YES	12/07/19	846
DEWITT	CASSANDR	М	56058	\$70040.0000	RESIGNED	YES	01/17/20	846
DIAZ	FELIX		90641	\$39923.0000	RESIGNED	YES	01/24/20	846
DIRIENZO	BRITTANY		81361	\$51737.0000	RESIGNED	YES	01/31/20	846
DORE	AYANNA	S	80633	\$15.4500	RESIGNED	YES	10/27/19	846
DUCKETT	MICHAEL		91406	\$34716.0000	INCREASE	YES	01/26/20	846
EDWARDS	MIKECE	F	80633	\$15.4500	RESIGNED	YES	01/01/20	846
EDWARDS-PATILLO	SASHA		60440	\$59269.0000	INCREASE	NO	01/26/20	846

SHA-KERA S 80633

EVANS	ERIC		80633	\$15.4500	RESIGNED	YES	01/10/20	846
FAROUHARSON	RICHARD	H	80633	\$15.4500	RESIGNED	YES	12/04/19	846
FIGUEROA JR	VICTOR	L	80633	\$15.4500	RESIGNED	YES	12/13/19	846
FLEMING	VERNON		90641	\$39982.0000	DECEASED	YES	01/13/20	846
FOFANA	SHEILA		60421	\$50635.0000	APPOINTED	YES	01/19/20	846
FOREMAN	KEVIN	T	80633	\$15.4500	RESIGNED	YES	11/27/19	846
FRIEDMAN	DANIEL	Α	56058	\$29.6100	RESIGNED	YES	02/01/20	846
GAILLARD	MELISSA	F	80633	\$15.4500	RESIGNED	YES	01/11/20	846
GAINES	MARGARET	R	80633	\$15.4500	RESIGNED	YES	11/09/19	846
GINES RABASSA	PROVIDEN	В	80633	\$15.4500	RESIGNED	YES	12/01/19	846
GIST	JAMEL	M	60440	\$59269.0000	INCREASE	NO	01/26/20	846
GONZALEZ	COURTNEY	A	80633	\$15.4500	RESIGNED	YES	11/22/19	846
GONZALEZ KSENZO	DIANA		80633	\$15.4500	RESIGNED	YES	11/02/19	846
GORE	DENEJAH	M	80633	\$15.4500	RESIGNED	YES	12/05/19	846
HAMILTON	JEREMIAH	M	80633	\$15.4500	RESIGNED	YES	11/22/19	846
HAMMOND	BIANCA	M	80633	\$15.4500	RESIGNED	YES	11/08/19	846
HAYNES	ANISSA	S	80633	\$15.4500	RESIGNED	YES	01/17/20	846
HELLBERG	KURT		92340	\$392.7000	APPOINTED	NO	01/05/20	846
HENDRIX	EDWARD	E	80633	\$15.4500	RESIGNED	YES	01/26/20	846
HERNANDEZ	ANGEL	F	60422	\$59054.0000	INCREASE	YES	12/29/19	846
HINES	VENUS	M	80633	\$15.4500	RESIGNED	YES	11/23/19	846
HOLMES	DANASHA		80633	\$15.4500	RESIGNED	YES	11/28/19	846
HOWARD	ERICA	R	80633	\$15.4500	RESIGNED	YES	12/05/19	846
HOWELL	BRENDA		80633	\$15.4500	RESIGNED	YES	12/10/19	846
HUFF	JAMILYAH	Т	80633	\$15.4500	RESIGNED	YES	01/19/20	846
HUGHES	DESHAWN	W	80633	\$15.4500	RESIGNED	YES	11/26/19	846
IACONTINO	PETER	D	81111	\$72687.0000	INCREASE	YES	01/19/20	846
ISLAM	MOHAMMED	Α	22427	\$103631.0000	INCREASE	NO	01/26/20	846
JACKSON	JOSHUA	J	80633	\$15.4500	RESIGNED	YES	01/14/20	846
JACKSON	KENNELL	D	80633	\$15.4500	RESIGNED	YES	01/16/20	846
JAMES	ROXANNE		80633	\$15.4500	RESIGNED	YES	01/26/20	846
JORGE	MANUEL	J	60421	\$47135.0000	APPOINTED	YES	01/19/20	846
JOSEPH	FAAITMAH	E	80633	\$15.4500	RESIGNED	YES	12/06/19	846
KRAKER	MELISSA	J	60440	\$59269.0000	INCREASE	NO	01/26/20	846
LACY	DEIRDRA	A	60430	\$47909.0000	INCREASE	YES	01/19/20	846
LATIPOV	EMIL		91644	\$60.8400	APPOINTED	YES	01/27/20	846
LEONARD	ERICA		80633	\$15.4500	RESIGNED	YES	11/22/19	846
LEWIS	KATRINA	N	80633	\$15.4500	RESIGNED	YES	12/11/19	846
LINDSAY	RICHSHAR	L	80633	\$15.4500	RESIGNED	YES	10/26/19	846
LONG	ADENA	L	12627	\$75591.0000	RESIGNED	NO	02/03/19	846
LOWMAN	SHALIK		80633	\$15.4500	RESIGNED	YES	01/19/20	846
LUMENE	WILNES		80633	\$15.4500	RESIGNED	YES	01/25/20	846

DEPT OF PARKS & RECREATION FOR PERIOD ENDING 02/07/20

			TITLE					
NAME			NUM	SALARY	ACTION	PROV	EFF DATE	AGENCY
MADDOX	DARRELL	C	80633	\$15.4500	RESIGNED	YES	01/19/20	846
MAGALASHVILI	MICHAEL		80633	\$15.4500	RESIGNED	YES	01/20/20	846
MAKRIS	HARALAMB		91830	\$292.5300	INCREASE	YES	01/26/20	846
MARTIN	DUSTIN	Α	80633	\$15.4500	RESIGNED	YES	01/26/20	846
MARTINEZ	YHTOMIT	L	60421	\$49160.0000	APPOINTED	YES	01/19/20	846
MARTINO	ADRIANE		80633	\$15.4500	RESIGNED	YES	01/26/20	846
MATOS	MARIA	L	80633	\$15.4500	RESIGNED	YES	12/29/19	846
MAZZARISI JR	ALBERT	J	92340	\$392.7000	APPOINTED	NO	01/05/20	846
MCBRIDE	JALESSA	S	80633	\$15.4500	RESIGNED	YES	01/26/20	846
MCBRIDE	JARON	В	60440	\$59269.0000	INCREASE	NO	01/26/20	846
MCCLOUD	SHEQUEEN		80633	\$15.4500	RESIGNED	YES	12/03/19	846
MCMANUS	MICHAEL	P	60421	\$50635.0000	APPOINTED	YES	01/19/20	846
MEGNATH	RONN		91644	\$486.7200	APPOINTED	YES	01/26/20	846
MILES	JULIAN	E	80633	\$15.4500	RESIGNED	YES	01/26/20	846
MILLER	BILAL		80633	\$15.4500	RESIGNED	YES	01/01/20	846
MILLER	EILEEN		80633	\$15.4500	RESIGNED	YES	12/17/19	846
MINGO	DANIELLE		80633	\$15.4500	RESIGNED	YES	01/16/20	846
MINGO	MARIE	C	80633	\$15.4500	RESIGNED	YES	11/21/19	846
MONTALVO	TASHA		80633	\$15.4500	RESIGNED	YES	12/27/19	846
MORRELL	KYAESUNE	L	80633	\$15.4500	RESIGNED	YES	12/11/19	846
MOUZON	EBONEY		80633	\$15.4500	RESIGNED	YES	11/01/19	846
MYHR	KIRSTEN	L	21315	\$77921.0000	INCREASE	YES	01/26/20	846
NICHOLAS	JAUNDENE		80633	\$15.4500	RESIGNED	YES	12/06/19	846
NOEL	ANTHIA	С	80633	\$15.4500	RESIGNED	YES	10/29/19	846
ORR	ELIZABET	S	80633	\$15.4500	RESIGNED	YES	11/28/19	846
OVIEDO	GILBERT		80633	\$15.4500	RESIGNED	YES	11/13/19	846
PARKER	DIVA	S	80633	\$15.4500	RESIGNED	YES	01/26/20	846
PATANKAR	AZHAR	N	34202	\$77921.0000	RESIGNED	YES	01/15/20	846
PATANKAR	AZHAR	N	20410	\$73007.0000	RESIGNED	NO	01/15/20	846
PATTON	JONATHAN		92340	\$392.7000	APPOINTED	NO	01/05/20	846
PEREZ	ADELA	М	80633	\$15.4500	RESIGNED	YES	11/22/19	846
PETERS	ENDAZSIA		80633	\$15.4500	RESIGNED	YES	01/18/20	846
RAMBERT	SHAWN	Ι	80633	\$15.4500	RESIGNED	YES	12/09/19	846
RAMLAL	TYRON		81106	\$52247.0000	RESIGNED	NO	01/17/20	846
RAMOS	STEPHANI		80633	\$15.4500	RESIGNED	YES	10/27/19	846
RAMOS ROLDAN	JOSE	A	80633	\$15.4500	RESIGNED	YES	11/28/19	846
REID	MICHELLE		80633	\$15.4500	RESIGNED	YES	01/21/20	846
REYES	JULIO	L	90641	\$16.6200	INCREASE	YES	01/08/20	846
RICHARDSON	CHERYL		80633	\$15.4500	RESIGNED	YES	01/23/20	846
RIVERA	JESSICA	C	80633	\$15.4500	RESIGNED	YES	01/13/20	846
RIVERA	YOLANDA	I	80633	\$15.4500	RESIGNED	YES	01/26/20	846
RODRIGUEZ	ARIEL	F	81310	\$20.7900	APPOINTED	YES	01/12/20	846
ROGER	KAUTASIA		80633	\$15.4500	RESIGNED	YES	01/22/20	846
ROMAN	ALFRED	S	34202	\$77921.0000	APPOINTED	YES	01/26/20	846
ROSARIO LOPEZ	KATHERIN		80633	\$15.4500	RESIGNED	YES	11/22/19	846
ROSE	SHAVASIA		80633	\$15.4500	RESIGNED	YES	01/15/20	846
SANNINO	SCOTT	A	92340	\$392.7000	APPOINTED	NO	01/05/20	846
SANTIAGO	DANNY	Ι	80633	\$15.4500	RESIGNED	YES	12/28/19	846
SASS	SABRINA	R	80633	\$15.4500	RESIGNED	YES	01/17/20	846
SCHLACKMAN	STEPHAN	A	90641	\$34716.0000	TERMINATED	YES	01/29/20	846
SEXTON	VERONICA	C	80633	\$15.4500	RESIGNED	YES	12/12/19	846

	DEPT OF CITYWIDE ADMIN SVCS FOR PERIOD ENDING 02/07/20												
NAME	TITLE NUM	FOR PERIOD ENDING 02/07/2 SALARY ACTION		/ EFF DATE	AGENCY	NAME		TITLE	SALARY	ACTION	PROV	EFF DATE	AGENCY
SHEEHY	KEVIN W 91644	\$486.7200 RETIRED	NO		846	ANTWI	DORITHA F	10209	\$17.0000	APPOINTED	YES	01/21/20	868
SHEFFIELD	CORIN J 80633	\$15.0000 RESIGNED	YES		846	BALINA BERGHOLZ	MANUELIT A PENNIELL	91650 31105	\$280.0000 \$47705.0000	DECEASED RESIGNED	NO NO	01/12/20 01/26/20	868 868
SHINE SILVEIRA	SHANTEL D 90641 JOSEPH D 21315	\$34716.0000 TERMINAT: \$77921.0000 INCREASE	ED YES		846 846	BLAKE	SERENA	10124	\$49390.0000	APPOINTED	YES	01/21/20	868
SLAVEN	ERIC M 92340	\$392.7000 APPOINTE			846	BOSEMAN BROWN	VINCENT J DONELL L	90644 90644	\$32260.0000 \$36915.0000	TERMINATED RESIGNED	YES	01/29/20 12/16/19	868 868
SMALLS	EBONY S 80633	\$15.4500 RESIGNED	YES		846	BROWN	LESLIE A	54739	\$85000.0000	RESIGNED	YES	01/19/20	868
SMITH STANLEY	ANASTASI M 06070 LAMONT D 80633	\$24.9000 RESIGNED \$15.4500 RESIGNED	YES	1. 1.	846 846	BROWN	LYDIA M	80633	\$15.4500	RESIGNED	YES	01/12/20	868
STANLEY	SYEIDDA M 80633	\$15.4500 RESIGNED	YES	01/15/20	846	CAMPBELL CASEY	GEM J MICHELLE	12200 80633	\$32480.0000 \$15.4500	RESIGNED RESIGNED	NO YES	01/19/20 01/07/20	868 868
STEVENS STEWART	BRITTANY D 80633 ARTHUR C 90641	\$15.4500 RESIGNED \$52247.0000 DISMISSE	YES YES		846 846	CERDA	SARITA	10124	\$54474.0000	INCREASE	NO	01/19/20	868
STEWART	CAMILLA 80633	\$15.4500 RESIGNED	YES		846	CHASE-MCMILLAN CHRISME	ANGELIQU R DARLYNE M	10124 10124	\$57000.0000 \$56798.0000	APPOINTED APPOINTED	NO NO	01/19/20 01/19/20	868 868
STRAKER	MICHAEL A 56057	\$49876.0000 RETIRED	YES		846	CUETO	SOLANNY D	10251	\$56800.0000	APPOINTED	YES	10/20/19	868
TAYLOR TEPLITSKIY	MICHAEL S 80633 BORIS 60421	\$15.4500 RESIGNED \$50635.0000 APPOINTE	YES YES	., ,	846 846	DE LA ROSA DURMAZ	CRIS ZAFER	95615 10050	\$120704.0000 \$128889.0000	INCREASE PROMOTED	YES NO	01/26/20 01/19/20	868 868
THOMAS	EMMANUEL B 06664	\$17.7200 INCREASE	YES		846	ESPINAL	ARLEEN	12626	\$57590.0000	APPOINTED	NO	01/19/20	868
TOLENTINO	ANDREA P 80633	\$15.4500 RESIGNED	YES		846	EVANGELISTA	SPARKY B	56058	\$54100.0000	APPOINTED	YES	01/21/20	868 868
TORRES TOYLOY	TENDRA L 80633 MELANIE D 80633	\$15.4500 RESIGNED \$15.4500 RESIGNED	YES		846 846	FISHMAN FRANKLIN	TORREY CHRISTOP T	95615 12627	\$76135.0000 \$75591.0000	RESIGNED TERMINATED	NO	09/08/19 01/26/20	868
TYNES	TAWANA M 80633	\$15.4500 RESIGNED	YES		846	GOLCHHA	SURBHI	10209	\$19.0000	RESIGNED	YES	12/20/19	868
VADEN VARGAS	BRITTANY S 80633 ANA L 56056	\$15.4500 RESIGNED \$41555.0000 RETIRED	YES		846 846	GREGORY HERNANDEZ	DEANNA P ANTONIO	80633 70810	\$15.4500 \$46737.0000	RESIGNED RESIGNED	YES NO	01/19/20 11/27/19	868 868
VELEZ CARSON	JANICE 80633	\$15.4500 RESIGNED	YES		846	JINS	AMMU S	10050	\$117959.0000	PROMOTED	NO	01/19/20	868
VILLANUEVA	NATHALIE E 80633	\$15.4500 RESIGNED	YES	1. 1.	846	LEWIS LLOYD	TANYA ROCKELLE S	80633 10026	\$15.4500 \$127243.0000	RESIGNED TRANSFER	YES NO	01/19/20 01/26/20	868 868
VILLARREAL WALKER	JACQUELI 60440 PHILLIP 81111	\$59269.0000 INCREASE \$72687.0000 INCREASE	NO YES		846 846	LONON	PAMELA D	1002C	\$67250.0000	RETIRED	NO	02/01/20	868
WALLS	MONAE C 56058	\$66950.0000 RESIGNED	YES		846	MARTIN MEEKS	VANESSA S DONNA L	10209 10026	\$17.0000 \$149315.0000	RESIGNED RETIRED	YES	01/22/20 06/02/19	868 868
WHITE	SAYQUANA M 80633	\$15.4500 RESIGNED	YES		846	OFORI	DONNA L QUEEN	10124	\$44142.0000	APPOINTED	NO NO	01/19/20	868
WILLIAMS WILSON	AFRICA C 80633 MAGENTA A 80633	\$15.4500 RESIGNED \$15.4500 RESIGNED	YES		846 846	PERRY	JOANNE L	80633	\$15.4500	RESIGNED	YES	01/19/20	868
WOODHOUSE	RONALD D 22427	\$110000.0000 INCREASE	NO		846	PICARO RAMAKIS	PASQUALE A DIONISIO	91873 70817	\$334.3200 \$54226.0000	PROMOTED RESIGNED	NO NO	08/04/19 01/29/20	868 868
WRIGHT	SHATAIRA 80633	\$15.4500 RESIGNED	YES		846	RODRIGUEZ	OMAR	80633	\$15.4500	APPOINTED	YES	01/21/20	868
ZAYAS ZINNERMAN	HARRY 90641 DERRICK L 80633	\$40009.0000 RETIRED \$15.4500 RESIGNED	YES		846 846	SAAVEDRA VANDERPOOL	ZAONI JADA M	80633 54739	\$15.4500 \$81600.0000	RESIGNED RESIGNED	YES YES	01/17/20 01/23/20	868 868
	DERRICK E 00033	VIS. 1500 KEDIGKED	120	01/23/20	010	WASHINGTON	SHAKITA L		\$32260.0000	RESIGNED	YES	01/23/20	868
		PT. OF DESIGN & CONSTRUCT FOR PERIOD ENDING 02/07/2				DISTRICT ATTORNEY-MANHATTAN							
NAME	TITLE NUM	SALARY ACTION	DDO1	/ EFF DATE	AGENCY	FOR PERIOD ENDING 02/07/20 TITLE							
AHMED	SHAKEEL 10015	\$163592.0000 RETIRED	NO		850	NAME		NUM	SALARY	ACTION		EFF DATE	
ASKINS	DENNIS 21915	\$71227.0000 RETIRED	NO		850	AGNIFILO BABINSKYY	SOFIA A VOLODYMY	56057 10209	\$44253.0000 \$1.0000	APPOINTED APPOINTED	YES YES	01/26/20 01/21/20	901 901
BAILEY CABEZA	JADE M 8299A KELLY J 10209	\$123600.0000 INCREASE \$17.3000 RESIGNED	YES		850 850	BRITO	SHARLENE G	56057	\$44253.0000	APPOINTED	YES	01/26/20	901
CANGEA	MONICA G 83008	\$136000.0000 RETIRED	YES	06/02/19	850	CADE CLANCY	HARRISON S JUSTIN O	10209 92005	\$1.0000 \$364.1400	APPOINTED APPOINTED	YES YES	01/21/20 01/26/20	901 901
CHANG	HARRISON H 21215 MARIA 10251	\$103000.0000 INCREASE \$62820.0000 INCREASE	YES		850	FOCHIOS	ALEXANDR Y	56057	\$44253.0000	APPOINTED	YES	01/26/20	901
CINTRON DAMRI	DHANRAJ 8299A	\$62820.0000 INCREASE \$123150.0000 INCREASE	NO YES		850 850	GARLAND GLICKMAN	ELIZABET B	10209 90622	\$1.0000	APPOINTED INCREASE	YES YES	01/29/20	901 901
DASTIS	JEANNIE 20215	\$100814.0000 RESIGNED	NO		850	GOODE	JENNA S	56057	\$52106.0000 \$44253.0000	RESIGNED	YES	01/12/20 01/23/20	901
FOURNIER MERCHANT	JAIME A 10004 DARLENE 10124	\$137248.0000 RESIGNED \$51091.0000 RETIRED	NO NO		850 850	GYORI	ANNA M	10209	\$1.0000	APPOINTED	YES	01/21/20	901
PATEL	KRUPESH 8299A	\$123150.0000 INCREASE	YES		850	HAGERTY HASBUN	TARYN F NICHOLAS O	56057 10209	\$48909.0000 \$1.0000	RESIGNED APPOINTED	YES YES	01/26/20 01/28/20	901 901
PELUSO	NICHOLAS 10004	\$121434.0000 RETIRED	NO		850	JAFAR	SURESH	10209	\$1.0000	APPOINTED	YES	01/22/20	901
SCHATZ TADROS	PHILIP M 83008 ASHRAF M 06706	\$108900.0000 RETIRED \$192000.0000 APPOINTE	YES YES		850 850	JANUS KEARSLEY	TAMAR S SARAH L	10209 56057	\$1.0000 \$50000.0000	APPOINTED APPOINTED	YES YES	01/29/20 01/26/20	901 901
11121102		7 2,200010000 1111011111		02/25/20		KRAMER	ERIN D	10135	\$185654.0000	RESIGNED	YES	01/31/20	901
		SPT OF INFO TECH & TELECO				MCBRIDE MENDRINOS	DANIEL J DIMITRI A	56057 10209	\$45000.0000 \$1.0000	APPOINTED APPOINTED	YES	01/26/20 01/29/20	901 901
	TITLE	FOR PERIOD ENDING 02/07/2)			MONTESINO	ILVIN A		\$48909.0000		YES	01/29/20	901
NAME	NUM	SALARY ACTION	PROV	FFF DATE	AGENCY	NEVARES ACEVEDO			\$44253.0000		YES	01/26/20	901
ASHE BROWN	DAVON C 10260 LESLIE A 06824	\$35083.0000 RESIGNED \$118000.0000 APPOINTE	NO YES		858 858	NG OH	CINDY S SUMMER M	56057 10209	\$52801.0000 \$1.0000	RESIGNED APPOINTED	YES YES	01/21/20 01/21/20	901 901
CASTILLO	LESLIE A 06824 RALPH CH S 82984	\$118000.0000 APPOINTE \$130000.0000 APPOINTE			858	PASSESER	DANIEL L		\$91612.0000	APPOINTED	YES	01/19/20	901
CHANNA	SREENATH R 82984	\$125000.0000 APPOINTE			858	PECK ROVIRA RAMOS-IZ	JESSICA C ADRIAN I		\$84000.0000 \$44253.0000	RESIGNED APPOINTED	YES YES	01/25/20 01/26/20	
CHAU EISENBERG	PHILIP 95713 NEIL J 10074	\$75000.0000 APPOINTE \$223761.0000 APPOINTE			858 858	SANJURO	LARON	90644	\$32260.0000	APPOINTED	YES	01/26/20	901
GLADDEN	DARRELL A 10260	\$38856.0000 RESIGNED	NO		858	VELIKODNY VILA	MAXWELL SAMANTHA	10209 31013	\$1.0000 \$57200.0000	APPOINTED APPOINTED	YES YES	01/24/20 01/26/20	
HARTE	STEVEN A 10050	\$229948.0000 APPOINTE			858	ZAVGORODNY	DIMITRI	56058	\$90000.0000	APPOINTED	YES	01/26/20	
HASSAN HOFFMAIER	MOHAMMAD A 20246 ARIEL L 56058	\$66000.0000 APPOINTE \$68800.0000 APPOINTE			858 858				BRONX DISTRICT	r ammodnev			
HOSSAIN	NOIMUL M 10209	\$17.3000 APPOINTE		01/21/20	858			F	OR PERIOD ENDI				
JAMES JAVID	STACY A 10260 SAFA 10209	\$35083.0000 RESIGNED \$16.0000 RESIGNED	NO YES		858 858			TITLE	43.7.3.DV	1 CET CAT	DDO) annar
JOHN	JOBY 10260	\$35083.0000 RESIGNED	NO		858	NAME BARKER	GEORGIA D	NUM 30114	\$146200.0000	ACTION APPOINTED	YES	01/21/20	902
KU	ANDREW 10209	\$17.3000 APPOINTE			858	BROOKING JR	JOSEPH C	56057	\$44083.0000	INCREASE	YES	01/24/20	
KWIAT LEVIN	JONATHAN S 1020B JOSHUA H 10009	\$18.3000 APPOINTE \$115000.0000 APPOINTE			858 858	CRESPO JIMENEZ	NIURKA A YOISY V	30830 56057	\$53000.0000 \$44083.0000	INCREASE	YES YES	01/26/20 01/12/20	
MCCAULEY	BRIDGET 10260	\$35083.0000 RESIGNED	NO		858	JOHNSON	KALIFA A	30830	\$53000.0000	INCREASE	YES	01/12/20	902
MEKVABISHVILI	ZURAB 1020B	\$20.7600 APPOINTE			858	KHAN WALKER	IFTEKHAR A AVI V	05322 56057	\$65815.0000	INCREASE RESIGNED	YES	01/17/20 01/26/20	
NG OSIBODU	JOHN C 13632 DAVID O 12626	\$127243.0000 RESIGNED \$62197.0000 APPOINTE	NO YES		858 858	WEBSON	SALINA A		\$44083.0000 \$53000.0000	APPOINTED	YES	01/26/20	
PANDIT	SHEKHAR S 13643	\$94244.0000 APPOINTE			858	WHITE	SHARICE L		\$30878.0000	DECREASE	YES	07/07/19	902
SRIPARKHAO	JIRANYA 13643	\$91499.0000 DECREASE	NO		858	WILLIAMS	MAURICE T	56057	\$51500.0000	RESIGNED	YES	01/19/20	902
SUN TOMURA	LI 95622 JUNKO 10050	\$135000.0000 APPOINTE \$169546.0000 INCREASE	NO YES		858 858				TRICT ATTORNEY		Y		
YOON	JOHN P 13633	\$77000.0000 APPOINTE			858			F(TITLE	OR PERIOD ENDI	NG 02/07/20			
		CONSUMER AFFAIRS				NAME AYALA	CASEY J	NUM 56057	\$44083.0000	ACTION APPOINTED	PROV	01/21/20	AGENCY 903
	I TITLE	FOR PERIOD ENDING 02/07/2)			COHN-GELTNER	MICHAEL A	56058	\$76872.0000	RESIGNED	YES	01/17/20	903
NAME	NUM	SALARY ACTION	PROV	FFF DATE	AGENCY	GOEDTEL GREEN	CASEY E STEPHFON	56057 30830	\$44083.0000 \$57824.0000	APPOINTED APPOINTED	YES	01/21/20 01/26/20	903 903
MARTINEZ	BENJULKY B 8297A	\$69693.0000 TRANSFER	NO	01/05/20	866	HAGERTY	TARYN F	30830	\$57824.0000	APPOINTED	YES	01/26/20	903
SPILLER TRACY	LATASHA 33995 SEAN M 10209	\$48883.0000 RESIGNED \$15.7500 APPOINTE	YES YES		866 866	JAMES KLESTZICK	ADAM E YONATAN Y	56057 30114	\$44083.0000 \$72000.0000	APPOINTED RESIGNED	YES	01/21/20 01/19/20	
	January 1 10207			-, 2, , 20	200			55111	T. 2000.0000		110	,, 20	,

LATE NOTICE

CITYWIDE ADMINISTRATIVE SERVICES

■ SOLICITATION

Goods

ACS-PROCESSED AND FROZEN FOODS - Competitive Sealed Bids - PIN#8572000180 - Due 4-2-20 at 10:00 A.M.

Use the following address unless otherwise specified in notice, to secure, examine or submit bid/proposal documents, vendor prequalification and other forms; specifications/blueprints; other information; and for opening and reading of bids at date and time specified above.

Citywide Administrative Services, 1 Centre Street, 18th Floor, New York, NŸ 10007-1602. Marilyn Brettschneider (212) 386-0423;

Fax: (212) 313-3154; mbrettsc@dcas.nyc.gov

ず m16

DOC-PROCESSED FRESH AND FROZEN FOODS (GP) -

Competitive Sealed Bids - PIN# 8572000191 - Due 4-2-20 at 10:00 A.M.

Use the following address unless otherwise specified in notice, to secure, examine or submit bid/proposal documents, vendor prequalification and other forms; specifications/blueprints; other information; and for opening and reading of bids at date and time

Ĉitywide Administrative Services, 1 Centre Street, 18th Floor, New York, NY 10007-1602. Marilyn Brettschneider (212) 386-0423;

Fax: (212) 313-3154; mbrettsc@dcas.nyc.gov

≠ m16

OFFICE OF CITYWIDE PROCUREMENT

■ SOLICITATION

Goods

CEREAL - Competitive Sealed Bids - PIN#8572000175 -Due 4-2-20 at 10:00 A.M.

A copy of the bid can be downloaded from the City Record Online site at www.nyc.gov/cityrecord. Enrollment is free. Vendors may also request the bid by contacting Vendor Relations via email, at dcasdmssbids@dcas.nyc.gov.

Use the following address unless otherwise specified in notice, to secure, examine or submit bid/proposal documents, vendor prequalification and other forms; specifications/blueprints; other information; and for opening and reading of bids at date and time specified above.

Ĉitywide Administrative Services, 1 Centre Street, 18th Floor, New York, NY 10007-1602. Fa-Tai Shieh (212) 386-0537; fshieh@dcas.nyc.gov

≠ m16

DOC HALAL PROCESSED FRESH AND FROZEN FOODS

- Competitive Sealed Bids - PIN#8572000181 -Due 4-2-20 at 10:00 A.M.

A copy of the bid can be downloaded from the City Record Online site at www.nyc.gov/cityrecord. Enrollment is free. Vendors may also request the bid by contacting Vendor Relations via email, at dcasdmssbids@dcas.nyc.gov.

Use the following address unless otherwise specified in notice, to secure, examine or submit bid/proposal documents, vendor prequalification and other forms; specifications/blueprints; other information; and for opening and reading of bids at date and time specified above.

Ĉitywide Administrative Services, 1 Centre Street, 18th Floor, New York, NY 10007-1602. Mirta A Jarret (212) 386-6345; mjarrett@dcas.nyc.gov

DOC - MEATS AND POULTRY FOR GENERAL POPULATION

- Competitive Sealed Bids - PIN# 8572000163 - Due 4-2-20 at 10:00 A.M.

A copy of the bid can be downloaded from the City Record Online site, at www.nyc.gov/cityrecord. Enrollment is free. Vendors may also request the bid by contacting Vendor Relations, via email, at

dcasdmssbids@dcas.nyc.gov, by telephone (212) 386-0044, or by fax, at

Use the following address unless otherwise specified in notice, to secure, examine or submit bid/proposal documents, vendor prequalification and other forms; specifications/blueprints; other information; and for opening and reading of bids at date and time specified above.

Citywide Administrative Services, 1 Centre Street, 18th Floor, New York, NY 10007-1602. Fa-Tai Shieh (212) 386-0537; fshieh@dcas.nyc.gov

≠ m16

CONTRACT AWARD HEARINGS

NOTE: LOCATION(S) ARE ACCESSIBLE TO INDIVIDUALS USING WHEELCHAIRS OR OTHER MOBILITY DEVICES. FOR FURTHER INFORMATION ON ACCESSIBILITY OR TO MAKE A REQUEST FOR ACCOMMODATIONS, SUCH AS SIGN LANGUAGE INTERPRETATION SERVICES. PLEASE CONTACT THE MAYOR'S OFFICE OF CONTRACT SERVICES (MOCS) VIA E-MAIL AT DISABILITYAFFAIRS@MOCS.NYC.GOV OR VIA PHONE AT (212) 788-0010. ANY PERSON REQUIRING REASONABLE ACCOMMODATION FOR THE PUBLIC HEARING SHOULD CONTACT MOCS AT LEAST THREE (3) BUSINESS DAYS IN ADVANCE OF THE HEARING TO ENSURE AVAILABILITY.



CORRECTION

■ PUBLIC HEARINGS

NOTICE IS HEREBY GIVEN that a Contract Public Hearing will be held on Thursday, March 26, 2020, at 1 Centre Street, Mezzanine, Borough of Manhattan, commencing at 10:00 AM on the following:

IN THE MATTER of a proposed contract between the Department of Correction of the City of New York and The Fortune Society, Inc., 29-76 Northern Boulevard, Long Island City, NY 11101, to provide a Individualized Correction Achievement Network (ICAN) - (Manhattan - Option III) for Re-Entry Services for High-Risk Inmates. The contract amount is \$1,237,500.00. The term of the contract will be from January 28, 2020 to January 27, 2021. PIN #: 072201229SPP, E-PIN #: 07212P0005002N002.

The proposed contractor has been selected by Negotiated Acquisition Extension, pursuant to Section 3-04 (b)(2)(iii) of the Procurement Policy Board Rules.

A draft copy of the proposed contract may be inspected at the NYC Department of Correction, Central Office of Procurement, 75-20 Astoria Blvd., Suite 160, East Elmhurst, NY 11370, from March 16, 2020 to March 26, 2020, exclusive of Saturdays, Sundays and holidays, between the hours of 9:00 AM and 4:00 PM.

IN THE MATTER of a proposed contract between the Department of Correction of the City of New York and The Fortune Society, Inc., 29-76 Northern Boulevard, Long Island City, NY 11101, to provide a Individualized Correction Achievement Network (ICAN) - (Queens -Option IV) for Re-Entry Services for High-Risk Inmates. The contract amount is \$1,237,500.00. The term of the contract will be from January 28, 2020 to January 27, 2021. PIN #: 072201229SPP, E-PIN #: 07212P0005001N002.

The proposed contractor has been selected by Negotiated Acquisition Extension, pursuant to Section 3-04 (b)(2)(iii) of the Procurement Policy Board Rules.

A draft copy of the proposed contract may be inspected at the NYC Department of Correction, Central Office of Procurement, 75-20 Astoria Blvd., Suite 160, East Elmhurst, NY 11370, from March 16, 2020 to March 26, 2020, exclusive of Saturdays, Sundays and holidays, between the hours of 9:00 AM and 4:00 PM.



SMALL BUSINESS SERVICES

■ PUBLIC HEARINGS

NOTICE IS HEREBY GIVEN that a Contract Public Hearing will be held on Thursday, March 26, 2020, at 1 Centre Street, Mezzanine, Borough of Manhattan, commencing at 10:00 AM on the following:

IN THE MATTER of a proposed Purchase Order/Contract between the New York City Department of Small Business Services, on behalf of the Mayor's Office of Minority or Women-Owned Business Enterprises ("OM/WBE"), and the contractor listed below, to acquire the services of a Consultant who can perform a commercial insurance market analysis, with a focus on the availability and costs associated with the City's contractual insurance obligations of contractors and/or subcontractors. The contract term shall be from March 30, 2020 to June 30, 2021.

Contractor/Address

Amount

PIN#

Sullivan-Hernandez Agency, Inc. 161-15 Rockaway Blvd., Suite 109 Queens, NY 11434 \$198,800.00 801-20SBS25139

The Vendor has been selected pursuant to Section 3-08 (c)(1)(iv) of the Procurement Policy Board Rules.

A draft copy of the proposed Purchase Order/Contract is available for public inspection at the Department of Small Business Services, 1 Liberty Plaza, 11th Floor, New York, NY 10006, from March 16, 2020 to March 26, 2020, excluding weekends and Holidays, from 9:00 AM to 5:00 PM.

Anyone who wishes to speak at this public hearing should request to do so in writing. The written request must be received by the Agency within five business days after publication of this notice. Written requests to speak should be sent to Mr. Daryl Williams, Agency Chief Contracting Officer, Department of Small Business Services, 1 Liberty Plaza, 11th Floor, New York, NY 10006, or email to procurementhelpdesk@sbs.nyc.gov.



≠ m16

VETERANS' SERVICES

■ PUBLIC HEARINGS

NOTICE IS HEREBY GIVEN that a Contract Public Hearing will be held on Thursday, March 26, 2020, at 1 Centre Street, Mezzanine, Borough of Manhattan, commencing at 10:00 AM on the following:

IN THE MATTER of a proposed Purchase Order/Contract between the NYC Department of Veterans Services and Terrance Craig Holliday DBA TCH Consulting, located at 123 Meadowbrook Road, Hempstead, NY 11550, for the provision of consultant services to temporarily fill the duties and responsibilities of DVS' Assistant Commissioner for Engagement and Community Services at 1 Centre Street, 22nd Floor, Suite 2208, New York, NY 10007. The amount of this Purchase Order/Contract is \$145,000.00. The term shall be from January 7, 2020 to October 31, 2020 with an option to extend for 12 additional months. PIN # .0632020002

The Vendor has been selected pursuant to Section 3-08(c)(1)(iv) of the Procurement Policy Board Rules.

A draft copy of the Purchase Order/Contract is available for public inspection at the New York City Department of Veterans' Services, 1 Centre Street, #2208, New York, NY 10007, Monday through Friday, excluding Holidays, from March 16, 2020 to March 26, 2020, from 10:00 AM to 4:00 PM. Contact Glenda Garcia at 212-416-5250.



ず m16

OFFICE OF THE MAYOR

■ NOTICE

EMERGENCY EXECUTIVE ORDER NO. 98
DECLARATION OF LOCAL STATE OF EMERGENCY
March 12, 2020
EMERGENCY EXECUTIVE ORDER

WHEREAS, there is currently an outbreak of novel coronavirus disease 2019 ("COVID-19"), a respiratory illness, first detected in Wuhan City, Hubei Province, China, and it continues to expand with a growing number of international locations, including the United States. A "novel coronavirus" is a strain that has not been previously found in humans:

WHEREAS, on January 31, 2020, the United States Secretary of Health and Human Services announced a nationwide public health emergency to respond to COVID-19;

WHEREAS, on March 1, 2020, the City of New York confirmed its first case of COVID-19;

WHEREAS, on March 11, 2020, the World Health Organization characterized COVID-19 as a pandemic, the first ever pandemic caused by a coronavirus;

WHEREAS, COVID-19 has been detected in thousands of people worldwide and can be spread from person to person. The City has been working to identify and test others in the City that have potentially been exposed to COVID-19;

WHEREAS, this worldwide outbreak of COVID-19 is emerging and rapidly evolving;

WHEREAS, the number of confirmed cases of COVID-19 has risen steadily;

WHEREAS, the City and all of its agencies are prepared to respond to COVID-19 and are committed to protecting the health and well-being of all New Yorkers;

WHEREAS, the City urges the public to stay home if they are ill and consult with their doctor if they are experiencing more severe symptoms such as shortness of breath, are older adults, or are any age with chronic medical conditions that increase the likelihood of more severe COVID-19 disease;

WHEREAS, the public is directed to call 311 if they are unable to contact a health provider to seek care for any reason;

WHEREAS, the City recommends all New Yorkers follow the Centers for Disease Control's stringent guidance for cleaning and disinfection;

WHEREAS, the City is working closely and coordinating with its agency partners, including the Metropolitan Transportation Authority and Port Authority of New York and New Jersey, as well as State and Federal officials to ensure that it is prepared and ready to address any future cases of COVID-19;

WHEREAS, the risk of community spread throughout New York City impacts the life and health of the public and public health is imperiled by the person-to-person spread of COVID-19; and

WHEREAS, on March 7, 2020, New York State Governor Andrew Cuomo declared a State disaster emergency for the entire State of New York to address the threat that COVID-19 poses to the health and welfare of New York residents and visitors;

NOW, THEREFORE, pursuant to the powers vested in me by the laws of the State of New York and the City of New York, including but not limited to the New York Executive Law, the Charter and Administrative Code of the City of New York, and the common law authority to protect the public in the event of an emergency, it is hereby ordered:

Section 1. State of Emergency. A state of emergency is hereby declared to exist within the City of New York.

Section 2. I hereby direct all agency heads, including Emergency Management, the Department of Health and Mental Hygiene, Community Affairs, Fire, Police, Sanitation, Buildings and Transportation to take all appropriate and necessary steps to preserve public safety and the health of their employees, and to render all required and available assistance to protect the security, well-being and health of the residents of the City.

Section 3. The State of Emergency shall remain in effect for a period not to exceed thirty days or until rescinded, whichever occurs first. Additional declarations to extend the State of Emergency for additional periods not to exceed thirty days will be issued if needed. The remainder of this Order shall remain in effect for five (5) days unless terminated at an earlier date. This Order may be extended for additional periods not to exceed five (5) days each during the pendency of the local state of emergency.

Section 4. This Executive Order shall take effect immediately.

Bill de Blasio, MAYOR