

# THE CITY RECORD

Official Journal of The City of New York

THE CITY RECORD U.S.P.S.0114-660
Printed on paper containing 30% post-consumer material

**VOLUME CXLV NUMBER 87** 

FRIDAY, MAY 4, 2018

Price: \$4.00

TABLE OF CONTENTS			
PUBLIC HEARINGS AND MEETING City Planning Commission	97 25 26 26 26 26 26		
COURT NOTICES           Supreme Court.         23           Bronx County.         23           Richmond County         23           Court Notice Maps.         23	$\frac{28}{30}$		
PROPERTY DISPOSITION Citywide Administrative Services .23 Office of Citywide Procurement .23 Police23	32		
PROCUREMENT Aging	33		
Design and Construction	33 33		
Finance	33 33 33		
Commission on Human Rights	აა 34		

Parks and Recreation	.2334
Public Library - Queens	
School Construction Authority	
Transportation	
Bridges	
IT and Telecom	
Sidewalk Management	
Traffic	
	2000
CONTRACT AWARD HEARINGS	
Aging	.2335
Citywide Administrative Services	.2337
Consumer Affairs	.2337
Correction	.2337
Design and Construction	.2337
Finance	.2338
Health and Mental Hygiene	.2338
Homeless Services	.2339
Housing Preservation and Development	.2339
Human Resources Administration	.2339
Information Technology and Telecommunications.	
Mayor's Office of Criminal Justice	
Small Business Services	
Transportation	
÷	
SPECIAL MATERIALS	
Citywide Administrative Services	
Transportation	
Changes in Personnel	.2345
LATE NOTICE	
Office of the Mayor	2346
Citywide Administrative Services	
Office of Citywide Procurement	
Correction	
Mayor's Office of Criminal Justice	
·	
READER'S GUIDE	2352

## THE CITY RECORD BILL DE BLASIO

Mayor

#### LISETTE CAMILO

Commissioner, Department of Citywide Administrative Services

#### ELI BLACHMAN

Editor, The City Record

Published Monday through Friday except legal holidays by the New York City Department of Citywide Administrative Services under Authority of Section 1066 of the New York City Charter.

Subscription \$500 a year, \$4.00 daily (\$5.00 by mail). Periodicals Postage Paid at New York, N.Y. POSTMASTER: Send address changes to THE CITY RECORD, 1 Centre Street, 17th Floor, New York, N.Y. 10007-1602

Editorial Office/Subscription Changes: The City Record, 1 Centre Street, 17th Floor, New York, N.Y. 10007-1602 (212) 386-0055

Visit The New City Record Online (CROL) at www.nyc.gov/cityrecord for a searchable database of all notices published in the City Record.

## PUBLIC HEARINGS AND MEETINGS

See Also: Procurement; Agency Rules

#### CITY PLANNING COMMISSION

■ PUBLIC HEARINGS

NOTICE IS HEREBY GIVEN that resolutions have been adopted by the City Planning Commission, scheduling a public hearing on the following matters to be held at NYC City Planning Commission Hearing Room, Lower Concourse, 120 Broadway, New York, NY, on Wednesday, May 9, 2018, at 10:00 A.M.

# BOROUGH OF MANHATTAN Nos. 1-6 SPECIAL INWOOD DISTRICT REZONING No. 1

CD 12 C 180204 ZMM IN THE MATTER OF an application submitted by NYC Economic Development Corporation, pursuant to Section 197-c and 201 of the

Development Corporation, pursuant to Section 197-c and 201 of the New York City Charter for the amendment of the Zoning Map, Section Nos. 1b, 1d, 3a and 3c:

- eliminating from within an existing R7-2 District a C1-3 District bounded by West 207<sup>th</sup> Street, a line 100 feet northwesterly of Ninth Avenue, West 206<sup>th</sup> Street, and a line 100 feet southeasterly of Tenth Avenue;
- 2. eliminating from within an existing R7-2 District a C1-4 District bounded by:
  - Payson Avenue, a line 100 feet northwesterly of Dyckman Street, a line 100 feet northwesterly of Broadway, West 204<sup>th</sup> Street, Broadway, Academy Street, a line 100 feet southeasterly of Broadway, a line 200 feet northeasterly of Dyckman Street, Broadway, and Dyckman Street;
  - b. Cooper Street, a line 150 feet northeasterly of 207<sup>th</sup> Street, a line 100 feet northwesterly of Broadway, Isham Street, Broadway, West 213<sup>th</sup> Street, a line 100 feet southeasterly of Broadway, Isham Street, a line 100 feet southeasterly of Broadway, a line 150 feet northeasterly of West 20<sup>th</sup> Street, Tenth Avenue, a line 100 feet southwesterly of West 207<sup>th</sup> Street, Broadway, the northeasterly boundary line of a Park (Dyckman House Park), a line midway between Cooper Street and Broadway, and a line 100 feet southwesterly of West 207<sup>th</sup> Street;
  - a line 100 feet northwesterly of Broadway, West 215th Street, Broadway, and a northeasterly boundary line of a Park;
  - a line 100 feet northwesterly of Sherman Avenue, a line midway between Dyckman Street and Thayer Street, Nagle Avenue, and Thayer Street;

- e. a line 100 feet northwesterly of Nagle Avenue, a line midway between Dyckman Street and Thayer Street, Sherman Avenue, and Thayer Street;
- f. Sherman Avenue, West 204<sup>th</sup> Street, a line 100 feet southeasterly of Sherman Avenue, and Academy Street; and
- g. Tenth Avenue, a line midway between West 205<sup>th</sup> Street and West 206<sup>th</sup> Street, a line 100 feet southeasterly of Tenth Avenue, and a line midway between West 203<sup>rd</sup> Street and West 204<sup>th</sup> Street;
- changing from an R7-2 District to an R7A District property, bounded by:
  - Staff Street, a line 100 feet southwesterly of Dyckman Street, Seaman Avenue, and Riverside Drive;
  - b. the northeasterly centerline prolongation of Staff Street, the southwesterly and southeasterly boundary lines of a Park (Inwood Hill Park), the southeasterly boundary lines of a Park (Isham Park) and its north easterly prolongation, West 218th Street, a line 125 feet northwesterly of Broadway, West 215th Street, Broadway, West 213th Street, a line 100 fet northwesterly of Tenth Avenue, Sherman Avenue, Isham Street, a line 100 feet southeasterly of Sherman Avenue, a line 150 feet northeasterly of West 207th Street, a line 150 feet northeasterly of Sherman Avenue, a line 150 feet northeasterly of West 207th Street, a line 125 feet northwesterly of Broadway, West 207th Street, a line 100 feet southeasterly of Cooper Street, a line 100 feet northeasterly of West 204th Street, a northwesterly boundary line of a Park (Dyckman House Park) and its southwesterly prolongation, West 204th Street, a line 100 feet southeasterly of Cooper Street, Academy Street, a line 125 feet northwesterly of Broadway, and Dyckman Street;
  - c. Broadway, a line midway between Dyckman Street and Thayer Street, Nagle Avenue, and Thayer Street;
  - a line midway between Vermilyea Avenue and Broadway, a line 100 feet southwesterly of West 207<sup>th</sup> Street, Tenth Avenue, Nagle Avenue, and a line 200 feet northeasterly of Dyckman Street; and
  - e. a line 100 feet southeasterly of Tenth Avenue, West 206<sup>th</sup> Street, a line 100 feet northwesterly of Ninth Avenue, and a line midway between West 203<sup>rd</sup> Street and West 204<sup>th</sup> Street;
- changing from a C4-4 District to an R7A District property, bounded by a line midway between Broadway and Vermilyea Avenue, a line 200 feet northeasterly of Dyckman Street, Nagle Avenue, and a line 100 feet northeasterly of Dyckman Street;
- changing from a C8-3 District to an R7A District property, bounded by:
  - Staff Street, Dyckman Street, Seaman Avenue, and a line 100 feet southwesterly of Dyckman Street;
  - b. a line 100 feet northwesterly of Tenth Avenue, a line 300 feet northeasterly of Isham Street, and Sherman Avenue;
  - c. a line 125 feet northwesterly of Broadway, West  $218^{\rm th}$  Street, Broadway, and West  $215^{\rm th}$  Street; and
  - a line 100 feet southeasterly of Sherman Avenue, Isham Street, a line 150 feet southeasterly of Sherman Avenue, and a line 150 feet northeasterly of West 207th Street;
- 5. changing from an M1-1 District to an R7A District property, bounded by a line 100 feet southeasterly of Tenth Avenue, a line midway between West 203<sup>rd</sup> Street and West 204<sup>th</sup> Street, a line 100 feet northwesterly of Ninth Avenue, West 203<sup>rd</sup> Street, a line 300 feet southeasterly of Tenth Avenue, and West 202<sup>nd</sup> Street;
- changing from an R7-2 District to an R7D District property, bounded by:
  - a. a line 125 feet northwesterly of Broadway, Academy Street, a line 100 feet southeasterly of Cooper Street, West 204<sup>th</sup> Street, the northwesterly boundary lines of a Park (Dyckman House Park), a line 100 feet southeasterly of Cooper Street, a line 100 feet southwesterly of West 207<sup>th</sup> Street, a line midway between Broadway and Vermilyea Avenue, a line 150 feet southwesterly of Academy Street, Broadway, and Cumming Street; and
  - a line midway between Broadway and Vermilyea Avenue, a line 100 feet northeasterly of West 207<sup>th</sup> Street, Post Avenue, and a line 100 feet southwesterly of West 207<sup>th</sup> Street;
- changing from a C8-3 District to an R7D District property, bounded by a line 100 feet northwesterly of Broadway, West 218<sup>th</sup> Street, Broadway, and West 215<sup>th</sup> Street;

- changing from an M1-1 District to an R8 District property, bounded by the northeasterly street line of former West 208<sup>th</sup> Street\*, the U.S. Pierhead and Bulkhead Line, West 207<sup>th</sup> Street, and a line 100 feet southeasterly of Ninth Avenue;
- changing from an M3-1 District to an R8 District property, bounded by:
  - West 207<sup>th</sup> Street, the U.S. Pierhead and Bulkhead Line, West 206<sup>th</sup> Street, and a line 100 feet southeasterly of Ninth Avenue: and
  - West 205<sup>th</sup> Street, the U.S. Pierhead and Bulkhead Line, West 204<sup>th</sup> Street, and Ninth Avenue;
- changing from an R7-2 District to an R8A District property, bounded by:
  - a line 100 feet southeasterly of Cooper Street, West 207<sup>th</sup>
     Street, a line 125 feet northwesterly of Broadway, a line 100 feet northeasterly of West 207<sup>th</sup> Street, a line midway between Broadway and Vermilyea Avenue and its northeasterly prolongation, and a line 100 feet southwesterly of West 207<sup>th</sup> Street; and
  - b. Post Avenue, a line 100 feet northeasterly of West 207<sup>th</sup> Street, Tenth Avenue, West 207<sup>th</sup> Street, a line 100 feet northwesterly of Ninth Avenue, West 206<sup>th</sup> Street, a line 100 feet southeasterly of Tenth Avenue, a line midway between West 203<sup>rd</sup> Street and West 204<sup>th</sup> Street, Tenth Avenue, and a line 100 feet southwesterly of West 207<sup>th</sup> Street;
- 11. changing from an M1-1 District to an R8A District property, bounded by:
  - Tenth Avenue, a line midway between West 203<sup>rd</sup> Street and West 204<sup>th</sup> Street, a line 100 feet southeasterly of Tenth Avenue, and West 203<sup>rd</sup> Street;
  - b. a line 100 feet northwesterly of Ninth Avenue, West  $206^{\rm th}$  Street, Ninth Avenue, and West  $203^{\rm rd}$  Street; and
  - c. a line passing through a point at angle 35 degrees to the northeasterly street line of West 207<sup>th</sup> Street distant 180 feet southeasterly (as measured along the street line) from the point of intersection of the northeasterly street line of West 207<sup>th</sup> Street and the southeasterly street line of Tenth Avenue, a line 100 feet northwesterly of Ninth Avenue, West 207<sup>th</sup> Street, and a line 180 feet southeasterly of Tenth Avenue;
- changing from an M3-1 District to an R8A District property, bounded by Ninth Avenue, West 206<sup>th</sup> Street, a line 100 feet southeasterly of Ninth Avenue, and West 205<sup>th</sup> Street;
- 13. changing from an M1-1 District to an R9A District property, bounded by:
  - a. Tenth Avenue, West  $203^{\rm rd}$  Street, a line 100 feet southeasterly of Tenth Avenue, West  $202^{\rm nd}$  Street, a line 150 feet southeasterly of Tenth Avenue, and West  $201^{\rm st}$  Street; and
  - a line 100 feet northwesterly of Ninth Avenue, a line 100 feet northeasterly of West 207th Street, Ninth Avenue, the northeasterly Street line of former West 208th Street\*, a line 100 feet southeasterly of Ninth Avenue, West 207th Street, Ninth Avenue, and West 206th Street;
- changing from an M3-1 District to an R9A District property, bounded by Ninth Avenue, West 207th Street, a line 100 feet southeasterly of Ninth Avenue, and West 206th Street;
- 15. changing from an R7-2 District to a C4-4D District property, bounded by:
  - a. a line 125 feet northwesterly of Broadway, Cumming Street, Broadway, a line 150 feet southwesterly of Academy Street, a line midway between Vermilyea Avenue and Broadway, a line 200 feet northeasterly of Dyckman Street, Broadway, and Dyckman Street; and
  - a line 150 feet southeasterly of Sherman Avenue, a line 150 feet northeasterly of West 207<sup>th</sup> Street, Tenth Avenue, and a line 100 feet northeasterly of West 207<sup>th</sup> Street;
- 16. changing from a C4-4 District to a C4-4D District property, bounded by:
  - a. Broadway, a line 200 feet northeasterly of Dyckman Street, a line midway between Vermilyea Avenue and Broadway, and a line midway between Thayer Street and Dyckman Street; and
  - a line midway between Post Avenue and Nagle Avenue and its southwesterly prolongation, a line 100 feet northeasterly of Dyckman Street, Nagle Avenue, and a line midway between Thayer Street and Dyckman Avenue;

- 17. changing from a C8-3 District to a C4-4D District property, bounded by:
  - Broadway, West 218<sup>th</sup> Street, Tenth Avenue, and West 214<sup>th</sup> Street; and
  - a line 100 feet northwesterly of Tenth Avenue, West 213<sup>th</sup>
     Street, Tenth Avenue, a line 150 feet northeasterly of West 207<sup>th</sup> Street, a line 150 feet southeasterly of Sherman Avenue, Isham Street, Sherman Avenue, and a line 300 feet northeasterly of Isham Street;
- 18. changing from a C8-4 District to a C4-4D District property, bounded by Broadway, West  $214^{\rm th}$  Street, Tenth Avenue, and West  $213^{\rm th}$  Street;
- 19. changing from a C4-4 District to a C4-5D District property, bounded by a line midway between Vermilyea Avenue and Broadway and its southwesterly prolongation, a line 100 feet northeasterly of Dyckman Street, a line midway between Post Avenue and Nagle Avenue and its southwesterly prolongation, and a line midway between Thayer Street and Dyckman Street;
- 20. changing from an M1-1 District to a C6-2 District property, bounded by Broadway, a line midway between West 218<sup>th</sup> Street and West 219<sup>th</sup> Street, a line 100 feet northwesterly of Ninth Avenue, West 219<sup>th</sup> Street, Ninth Avenue, and West 218<sup>th</sup> Street;
- 21. changing from an M3-1 District to a C6-2 District property, bounded by Ninth Avenue, the southeasterly centerline prolongation of West 220th Street, a line 110 feet southeasterly of Ninth Avenue, a line 50 feet southwesterly of the southeasterly centerline prolongation of West 220th Street, the U.S. Pierhead and Bulkhead Line, and the southeasterly centerline prolongation of West 118th Street;
- changing from an M2-1 District to an M1-4 District property, bounded by Broadway, the U.S. Pierhead and Bulkhead Line, the southeasterly centerline prolongation of West 220<sup>th</sup> Street, and Ninth Avenue;
- 23. changing from an M3-1 District to an M1-4 District property, bounded by the southeasterly centerline prolongation of West 220th Street, the U.S. Pierhead and Bulkhead Line, a line 50 feet southwesterly of the southeasterly centerline prolongation of West 220th Street, and a line 110 feet southeasterly of Ninth Avenue;
- 24. changing from an M1-1 District to an M1-5 District property, bounded by Broadway, Ninth Avenue, West 219th Street, a line 100 feet northwesterly of Ninth Avenue, and a line midway between West 218th Street and West 219th Street;
- 25 changing from an M3-1 District to an M2-4 District property, bounded by Ninth Avenue, West 204<sup>th</sup> Street, the U.S. Pierhead and Bulkhead Line, and West 202<sup>nd</sup> Street;
- 26. establishing within a proposed R7A District a C2-4 District bounded by:
  - Staff Street, Dyckman Street, Payson Avenue, a line 100 feet northeasterly of Dyckman Street, a line 125 feet northwesterly of Broadway, Dyckman Street, Seaman Avenue, and a line 100 feet southwesterly of Dyckman Street;
  - a line 100 feet northwesterly of Sherman Avenue, a line midway between Thayer Street and Dyckman Street, a line 100 feet southeasterly of Sherman Avenue, and Thayer Street:
  - a line 100 feet northwesterly of Nagle Avenue, a line midway between Thayer Street and Dyckman Street, Nagle Avenue, and Thayer Street;
  - a line 100 feet northwesterly of Sherman Avenue, a line 250 feet northeasterly of Dyckman Street, a line 100 feet southeasterly of Sherman Avenue, and a line 100 feet northeasterly of Dyckman Street;
  - e. Vermilyea Avenue, Academy Street, a line 100 feet northwesterly of Vermilyea Avenue, a line 100 feet northeasterly of Academy Street, a line 100 feet southeasterly of Vermilyea Avenue, and a line 100 feet southwesterly of Academy Street;
  - f. a line 100 feet northwesterly of Sherman Avenue, a line 100 feet northeasterly of Academy Street, Sherman Avenue, a line 100 feet southwesterly of West 204th Street, a line 100 feet northwesterly of Sherman Avenue, West 204th Street, Sherman Avenue, a line 100 feet southwesterly of West 207th Street, a line 100 feet southwesterly of Sherman Avenue, and Academy Street;

- g. a line 100 feet northwesterly of Post Avenue, a line 100 feet northeasterly of West 204<sup>th</sup> Street, Post Avenue, and West 204<sup>th</sup> Street;
- a line 100 feet northwesterly of Nagle Avenue, Academy Street, Nagle Avenue, and a line 100 feet southwesterly of Academy Street;
- i. Cooper Street, a line 150 feet northeasterly of West 207<sup>th</sup> Street, a line 100 feet northwesterly of Broadway, a line 100 feet northeasterly of Isham Street, Broadway, West 213<sup>th</sup> Street, a line 100 feet southeasterly of Broadway, West 211<sup>th</sup> Street, Broadway, Isham Street, a line 100 feet southeasterly of West 207<sup>th</sup> Street, a line 100 feet northwesterly of Sherman Avenue, a line 100 feet southwesterly of Isham Street, Sherman Avenue, Isham Street, a line 100 feet southeasterly of Sherman Avenue, a line 150 feet northeasterly of West 207<sup>th</sup> Street, a line 150 feet southeasterly of Sherman Avenue, a line 150 feet northeasterly of Sherman Avenue, a line 100 feet northeasterly of West 207<sup>th</sup> Street, a line 125 feet northwesterly of Broadway, West 207<sup>th</sup> Street, a line 100 feet southeasterly of Cooper Street, and a line 100 feet southwesterly of West 207<sup>th</sup> Street;
- j. a line 100 feet northwesterly of Sherman Avenue, a line 175 feet northeasterly of Isham Street, Sherman Avenue, and Isham Street:
- a line 100 feet northwesterly of Broadway, West 215<sup>th</sup> Street, Broadway, and a northeasterly boundary line of a Park;
- Indian Road, West 218<sup>th</sup> Street a line 150 feet southeasterly of Indian Road, and a line 100 feet southwesterly of West 218<sup>th</sup> Street;
- m. a line 100 feet southeasterly of Tenth Avenue, West 206<sup>th</sup> Street, a line 100 feet northwesterly of Ninth Avenue, and a line midway between West 205<sup>th</sup> Street and west 206<sup>th</sup> Street; and
- n. a line 100 feet southeasterly of Tenth Avenue, a line midway between West 204<sup>th</sup> Street and West 205<sup>th</sup> Street, a line 100 feet northwesterly of Ninth Avenue, and a line midway between West 203<sup>rd</sup> Street and West 204<sup>th</sup> Street;
- 27. establishing within a proposed R7D District a C2-4 District bounded by:
  - a. a line 125 feet northwesterly of Broadway, Academy Street, a line 100 feet southeasterly of Cooper Street, West 204<sup>th</sup> Street, Broadway, Academy Street, a line 100 feet southeasterly of Broadway, a line 150 feet southwesterly of Academy Street, Broadway, and Cumming Street;
  - a line 100 feet southeasterly of Broadway, a line 100 feet southwesterly of West 207<sup>th</sup> Street, a line midway between Vermilyea Avenue and Broadway, and Academy Street;
  - a line 100 feet southeasterly of Cooper Street, a line 100 feet southwesterly of West 207<sup>th</sup> Street Broadway, and the northeasterly boundary line of a Park (Dyckman House Park);
  - d. a line midway between Vermilyea Avenue and Broadway, a line 100 feet northeasterly of West  $207^{\rm th}$  Street, Post Avenue, and a line 100 feet southwesterly of West  $207^{\rm th}$  Street; and
  - e. a line 100 feet northwesterly of Broadway, West 218th Street, Broadway, and West 215th Street;
- 28. establishing within a proposed R8 District a C2-4 District bounded by:
  - a line 100 feet southeasterly of Ninth Avenue, the southwesterly street line of former West 208<sup>th</sup> Street\*, the U.S. Pierhead and Bulkhead Line, and West 206<sup>th</sup> Street; and
  - Ninth Avenue, West 205<sup>th</sup> Street, the U.S. Pierhead and Bulkhead Line, and West 204<sup>th</sup> Street;
- 29. establishing within a proposed R8A District a C2-4 District bounded by:
  - a line 100 feet southeasterly of Cooper Street, West 207<sup>th</sup>
     Street, a line 125 feet northwesterly of Broadway, a line 100 feet northeasterly of West 207<sup>th</sup> Street, a line midway between Vermilyea Avenue and Broadway, and a line 100 feet southwesterly of West 207<sup>th</sup> Street;
  - b. Post Avenue, a line 100 feet northeasterly of West  $207^{\rm th}$  Street, Tenth Avenue, and a line 100 feet southwesterly of West  $207^{\rm th}$  Street;
  - c. a line 100 feet southeasterly of Tenth Avenue, West 207<sup>th</sup> Street, a line 180 feet southeasterly of Tenth Avenue, a line passing through a point at angle 35 degrees to the northeasterly street line of West 207<sup>th</sup> Street distant 180 feet southeasterly (as measured along the street line) from the point of intersection of the northeasterly street line of West

- $207^{\rm th}$  Street and the southeasterly street line of Tenth Avenue, a line 100 feet northwesterly of Ninth Avenue, and West  $206^{\rm th}$  Street;
- d. a line midway between West  $205^{\rm th}$  Street and West  $206^{\rm th}$  Street, a line 100 feet southeasterly of Tenth Avenue, West  $203^{\rm rd}$  Street, and Tenth Avenue; and
- e. a line 100 feet northwesterly of Ninth Avenue, West 206<sup>th</sup> Street, a line 100 feet southeasterly of Ninth Avenue, West 205<sup>th</sup> Street, Ninth Avenue, and West 203<sup>rd</sup> Street;
- 30. establishing within a proposed R9A District a C2-4 District bounded by:
  - a. a line 100 feet northwesterly of Ninth Avenue, a line 100 feet northeasterly of 207<sup>th</sup> Street, Ninth Avenue, the southwesterly street line of former West 208<sup>th</sup> Street\*, a line 100 feet southeasterly of Ninth Avenue, and West 206<sup>th</sup> Street: and
  - b. Tenth Avenue, West 203<sup>rd</sup> Street, a line 100 feet southeasterly of Tenth Avenue, a line midway between West 201<sup>st</sup> Street and West 202<sup>nd</sup> Street, a line 150 feet southeasterly of Tenth Avenue, and West 201<sup>st</sup> Street and its northwesterly centerline prolongation;
- 31. establishing a Special Inwood District (IN) bounded by a line 125 feet northwesterly of Broadway, Academy Street, a line 100 feet southeasterly of Cooper Street, West 204th Street, Broadway, the northeasterly boundary line of a Park (Dyckman House Park) and its southeasterly prolongation, a line 100 feet southeasterly of Cooper Street, West 207th Street, a line 125 feet northwesterly of Broadway, a line 100 feet northeasterly of West 207th Street, a line 150 feet southeasterly of Sherman Avenue, Isham Street, Sherman Avenue, a line 300 feet northeasterly of Isham Street, a line 100 feet northwesterly of Tenth Avenue, West 213th Street, Broadway, West 215th Street, a line midway between Park Terrace East and Broadway, Wet 218th Street, Broadway, the U.S. Pierhead and Bulkhead Line, West 218th Street and its southeasterly centerline prolongation, Tenth Avenue, West 207th Street, a line 180 feet southeasterly of Tenth Avenue, a line passing through a point at angle 35 degrees to the northeasterly street line of West 207th Street distant 180 feet southeasterly (as measured along the street line) from the point of intersection of the northeasterly street line of Tenth Avenue, a line 100 feet northwesterly of Ninth Avenue, a line 100 feet northeasterly of West 207th Street, Ninth Avenue, a line 100 feet northeasterly of West 208th Street, a line 100 feet southeasterly of Ninth Avenue, the northeasterly of Ninth Avenue, the northeasterly of Ninth Avenue, a line 100 feet southeasterly of Street, Tenth Avenue, a line 100 feet southwesterly of West 207th Street, a line midway between Vermilyea Avenue and Broadway, a line 100 feet northeasterly of Dyckman Street, Nagle Avenue, a line 100 feet southwesterly of Dyckman Street, Broadway, and Dyckman Street;

Borough of Manhattan, Community District 12, as shown on a diagram (for illustrative purposes only) dated January 16, 2018.

\*Note: West 208th Street between Ninth Avenue and the U.S. Pierhead and Bulkhead Line and Academy Street between West  $201^{\rm st}$  Street and the U.S. Pierhead and Bulkhead Line are proposed to be demapped under a concurrent related application (C 180073 MMM) for an amendment of the City Map.

#### No. 2

CD 12 C 180204(A) ZMM IN THE MATTER OF an application submitted by NYC Economic Development Corporation, pursuant to Section 197-c and 201 of the New York City Charter for the amendment of the Zoning Map, Section Nos. 1b, 1d, 3a and 3c:

- eliminating from within an existing R7-2 District a C1-3 District bounded by West 207<sup>th</sup> Street, a line 100 feet northwesterly of Ninth Avenue, West 206<sup>th</sup> Street, and a line 100 feet southeasterly of Tenth Avenue:
- 2. eliminating from within an existing R7-2 District a C1-4 District bounded by:
  - a. Payson Avenue, a line 100 feet northwesterly of Dyckman Street, a line 100 feet northwesterly of Broadway, West 204<sup>th</sup> Street, Broadway, Academy Street, a line 100 feet southeasterly of Broadway, a line 200 feet northeasterly of Dyckman Street, Broadway, and Dyckman Street;
  - b. Cooper Street, a line 150 feet northeasterly of 207<sup>th</sup> Street, a line 100 feet northwesterly of Broadway, Isham Street, Broadway, West 213<sup>th</sup> Street, a line 100 feet southeasterly of Broadway, Isham Street, a line 100 feet southeasterly of Broadway, a line 150 feet northeasterly of West 20<sup>th</sup> Street, Tenth Avenue, a line 100 feet southwesterly of West 207<sup>th</sup>

- Street, Broadway, the northeasterly boundary line of a Park (Dyckman House Park), a line midway between Cooper Street and Broadway, and a line 100 feet southwesterly of West 207<sup>th</sup> Street:
- a line 100 feet northwesterly of Broadway, West 215<sup>th</sup> Street, Broadway, and a northeasterly boundary line of a Park;
- a line 100 feet northwesterly of Sherman Avenue, a line midway between Dyckman Street and Thayer Street, Nagle Avenue, and Thayer Street;
- e. a line 100 feet northwesterly of Nagle Avenue, a line midway between Dyckman Street and Thayer Street, Sherman Avenue, and Thayer Street;
- f. Sherman Avenue, West 204<sup>th</sup> Street, a line 100 feet southeasterly of Sherman Avenue, and Academy Street; and
- g. Tenth Avenue, a line midway between West 205<sup>th</sup> Street and West 206<sup>th</sup> Street, a line 100 feet southeasterly of Tenth Avenue, and a line midway between West 203<sup>rd</sup> Street and West 204<sup>th</sup> Street:
- 3. changing from an R7-2 District to an R7A District property, bounded by:
  - Staff Street, a line 100 feet southwesterly of Dyckman Street, Seaman Avenue, and Riverside Drive;
  - the northeasterly centerline prolongation of Staff Street, the southwesterly and southeasterly boundary lines of a Park (Inwood Hill Park), the southeasterly boundary lines of a Park (Isham Park) and its north easterly prolongation, West 218th Street, a line 125 feet northwesterly of Broadway, West 215th Street, Broadway, West 213th Street, a line 100 feet northwesterly of Tenth Avenue, Sherman Avenue, Isham Street, a line 100 feet southeasterly of Sherman Avenue, a line 150 feet northeasterly of West 207th Street, a line 150 feet southeasterly of Sherman Avenue, a line 100 feet northeasterly of West 207th Street, a line 125 feet northwesterly of Broadway, West 207th Street, a line 100 feet southeasterly of Cooper Street, a line 100 feet northeasterly of West 204th Street, a northwesterly boundary line of a Park (Dyckman House Park) and its southwesterly prolongation, West 204th Street, a line 100 feet southeasterly of Cooper Street, Academy Street, a line 125 feet northwesterly of Broadway, and Dyckman Street;
  - Broadway, a line midway between Dyckman Street and Thayer Street, Nagle Avenue, and Thayer Street;
  - a line midway between Vermilyea Avenue and Broadway, a line 100 feet southwesterly of West 207<sup>th</sup> Street, Tenth Avenue, Nagle Avenue, and a line 200 feet northeasterly of Dyckman Street; and
  - e. a line 100 feet southeasterly of Tenth Avenue, West  $206^{\rm th}$  Street, a line 100 feet northwesterly of Ninth Avenue, and a line midway between West  $203^{\rm rd}$  Street and West  $204^{\rm th}$  Street;
- changing from a C4-4 District to an R7A District property, bounded by a line midway between Broadway and Vermilyea Avenue, a line 200 feet northeasterly of Dyckman Street, Nagle Avenue, and a line 100 feet northeasterly of Dyckman Street;
- changing from a C8-3 District to an R7A District property, bounded by:
  - a. a line 100 feet northwesterly of Tenth Avenue, a line 300 feet northeasterly of Isham Street, and Sherman Avenue;
  - a line 125 feet northwesterly of Broadway, West 218th Street, Broadway, and West 215th Street; and
  - c. a line 100 feet southeasterly of Sherman Avenue, Isham Street, a line 150 feet southeasterly of Sherman Avenue, and a line 150 feet northeasterly of West 207<sup>th</sup> Street;
- changing from an M1-1 District to an R7A District property, bounded by a line 100 feet southeasterly of Tenth Avenue, a line midway between West 203<sup>rd</sup> Street and West 204<sup>th</sup> Street, a line 100 feet northwesterly of Ninth Avenue, and West 203<sup>rd</sup> Street;
- changing from a C8-3 District to an R7D District property, bounded by a line 100 feet northwesterly of Broadway, West 218<sup>th</sup> Street, Broadway, and West 215<sup>th</sup> Street;
- changing from an M1-1 District to an R8 District property, bounded by the northeasterly street line of former West 208<sup>th</sup> Street\*, the U.S. Pierhead and Bulkhead Line, West 207<sup>th</sup> Street, and a line 100 feet southeasterly of Ninth Avenue;
- changing from an M3-1 District to an R8 District property, bounded by:

- a. West 207th Street, the U.S. Pierhead and Bulkhead Line, West 206th Street, and a line 100 feet southeasterly of Ninth Avenue; and
- West 205<sup>th</sup> Street, the U.S. Pierhead and Bulkhead Line, West 204<sup>th</sup> Street, and Ninth Avenue;
- 10. changing from an R7-2 District to an R8A District property, bounded by Post Avenue, a line 100 feet northeasterly of West 207th Street, Tenth Avenue, West 207th Street, a line 100 feet northwesterly of Ninth Avenue, West 206th Street, a line 100 feet southeasterly of Tenth Avenue, a line midway between West 203rd Street and West 204th Street, Tenth Avenue, and a line 100 feet southwesterly of West 207th Street;
- 11. changing from an M1-1 District to an R8A District property, bounded by:
  - a. Tenth Avenue, a line midway between West  $203^{\rm rd}$  Street and West  $204^{\rm th}$  Street, a line 100 feet southeasterly of Tenth Avenue, and West  $203^{\rm rd}$  Street;
  - a line 100 feet northwesterly of Ninth Avenue, West 206<sup>th</sup> Street, Ninth Avenue, and West 203<sup>rd</sup> Street; and
  - c. a line passing through a point at angle 35 degrees to the northeasterly street line of West 207<sup>th</sup> Street distant 180 feet southeasterly (as measured along the street line) from the point of intersection of the northeasterly street line of West 207<sup>th</sup> Street and the southeasterly street line of Tenth Avenue, a line 100 feet northwesterly of Ninth Avenue, West 207<sup>th</sup> Street, and a line 180 feet southeasterly of Tenth Avenue;
- changing from an M3-1 District to an R8A District property, bounded by Ninth Avenue, West 206<sup>th</sup> Street, a line 100 feet southeasterly of Ninth Avenue, and West 205<sup>th</sup> Street;
- 13. changing from an M1-1 District to an R9A District property, bounded by a line 100 feet northwesterly of Ninth Avenue, a line 100 feet northeasterly of West 207th Street, Ninth Avenue, the northeasterly Street line of former West 208th Street\*, a line 100 feet southeasterly of Ninth Avenue, West 207th Street, Ninth Avenue, and West 206th Street;
- changing from an M3-1 District to an R9A District property, bounded by Ninth Avenue, West 207th Street, a line 100 feet southeasterly of Ninth Avenue, and West 206th Street;
- changing from a C8-3 District to a C4-4A District property, bounded by Staff Street, Dyckman Street, Seaman Avenue, and a line 100 feet southwesterly of Dyckman Street;
- 16. changing from an R7-2 District to a C4-4D District property, bounded by:
  - a. a line 125 feet northwesterly of Broadway, Cumming Street, Broadway, a line 150 feet southwesterly of Academy Street, a line midway between Vermilyea Avenue and Broadway, a line 200 feet northeasterly of Dyckman Street, Broadway, and Dyckman Street;
  - b. a line 100 feet southeasterly of Cooper Street, West 207<sup>th</sup> Street, a line 125 feet northwesterly of Broadway, a line 100 feet northeasterly of West 207<sup>th</sup> Street, a line midway between Broadway and Vermilyea Avenue and its northeasterly prolongation, and a line 100 feet southwesterly of West 207<sup>th</sup> Street; and
  - a line 150 feet southeasterly of Sherman Avenue, a line 150 feet northeasterly of West 207th Street, Tenth Avenue, and a line 100 feet northeasterly of West 207th Street;
- 17. changing from a C4-4 District to a C4-4D District property, bounded by:
  - Broadway, a line 200 feet northeasterly of Dyckman Street, a line midway between Vermilyea Avenue and Broadway, and a line midway between Thayer Street and Dyckman Street; and
  - a line midway between Post Avenue and Nagle Avenue and its southwesterly prolongation, a line 100 feet northeasterly of Dyckman Street, Nagle Avenue, and a line midway between Thayer Street and Dyckman Avenue;
- 18. changing from a C8-3 District to a C4-4D District property, bounded by:
  - Broadway, West 218<sup>th</sup> Street, Tenth Avenue, and West 214<sup>th</sup> Street: and
  - a line 100 feet northwesterly of Tenth Avenue, West 213<sup>th</sup>
     Street, Tenth Avenue, a line 150 feet northeasterly of West
     207<sup>th</sup> Street, a line 150 feet southeasterly of Sherman Avenue,
     Isham Street, Sherman Avenue, and a line 300 feet
     northeasterly of Isham Street;

- changing from an R7-2 District to a C4-5D District property, bounded by:
  - a. a line 100 feet northwesterly of Broadway, Academy Street, a line 100 feet southeasterly of Cooper Street, West 204<sup>th</sup> Street, the northwesterly boundary lines of a Park (Dyckman House Park), a line 100 feet southeasterly of Cooper Street, a line 100 feet southwesterly of West 207<sup>th</sup> Street, a line midway between Broadway and Vermilyea Avenue, a line 150 feet southwesterly of Academy Street, Broadway, and Cumming Street; and
  - b. a line midway between Broadway and Vermilyea Avenue, a line 100 feet northeasterly of West  $207^{\rm th}$  Street, Post Avenue, and a line 100 feet southwesterly of West  $207^{\rm th}$  Street;
- 20. changing from a C4-4 District to a C4-5D District property, bounded by a line midway between Vermilyea Avenue and Broadway and its southwesterly prolongation, a line 100 feet northeasterly of Dyckman Street, a line midway between Post Avenue and Nagle Avenue and its southwesterly prolongation, and a line midway between Thayer Street and Dyckman Street;
- changing from an M1-1 District to a C6-2 District property, bounded by Broadway, a line midway between West 218<sup>th</sup> Street and West 219<sup>th</sup> Street, a line 100 feet northwesterly of Ninth Avenue, West 219<sup>th</sup> Street, Ninth Avenue, and West 218<sup>th</sup> Street;
- 22. changing from an M2-1 District to a C6-2 District property, bounded by Ninth Avenue, the south easterly centerline prolongation of West 218<sup>th</sup> Street, the U.S. Pierhead and Bulkhead Line, and the southeasterly prolongation of a line 22 feet northeasterly of the southwesterly street line of West 218<sup>th</sup> Street;
- 23. changing from an M3-1 District to a C6-2 District property, bounded by Ninth Avenue, the southeasterly centerline prolongation of West 220<sup>th</sup> Street, a line 110 feet southeasterly of Ninth Avenue, a line 50 feet southwesterly of the southeasterly centerline prolongation of West 220<sup>th</sup> Street, the U.S. Pierhead and Bulkhead Line, and the southeasterly centerline prolongation of West 118<sup>th</sup> Street;
- changing from a C8-4 District to a C6-2A District property, bounded by Broadway, West 214<sup>th</sup> Street, Tenth Avenue, and West 213<sup>th</sup> Street;
- changing from an M2-1 District to an M1-4 District property, bounded by Broadway, the U.S. Pierhead and Bulkhead Line, the southeasterly centerline prolongation of West 220th Street, and Ninth Avenue.
- 26. changing from an M3-1 District to an M1-4 District property, bounded by the southeasterly centerline prolongation of West 220<sup>th</sup> Street, the U.S. Pierhead and Bulkhead Line, a line 50 feet southwesterly of the southeasterly centerline prolongation of West 220<sup>th</sup> Street, and a line 110 feet southeasterly of Ninth Avenue;
- 27. changing from an M1-1 District to an M1-5 District property, bounded by Broadway, Ninth Avenue, West 219th Street, a line 100 feet northwesterly of Ninth Avenue, and a line midway between West 218th Street and West 219th Street;
- 28. changing from an M3-1 District to an M2-4 District property, bounded by Ninth Avenue, West  $204^{\rm th}$  Street, the U.S. Pierhead and Bulkhead Line, and West  $202^{\rm nd}$  Street;
- 29. changing from an M1-1 District to an M1-4/R7A District property, bounded by a line 100 feet southeasterly of Tenth Avenue, West 203<sup>rd</sup> Street, a line 300 feet southeasterly of Tenth Avenue, and West 202<sup>nd</sup> Street:
- 30. changing from an M1-1 District to an M1-4/R9A District property, bounded by Tenth Avenue, West 203<sup>rd</sup> Street, a line 100 feet southeasterly of Tenth Avenue, West 202<sup>nd</sup> Street, a line 150 feet southeasterly of Tenth Avenue, and West 201<sup>st</sup> Street;
- 31. establishing within a proposed R7A District a C2-4 District bounded by:
  - Payson Avenue, a line 100 feet northeasterly of Dyckman Street, a line 125 feet northwesterly of Broadway, and Dyckman Street;
  - a line 100 feet northwesterly of Sherman Avenue, a line midway between Thayer Street and Dyckman Street, a line 100 feet southeasterly of Sherman Avenue, and Thayer Street:
  - a line 100 feet northwesterly of Nagle Avenue, a line midway between Thayer Street and Dyckman Street, Nagle Avenue, and Thayer Street;

- a line 100 feet northwesterly of Sherman Avenue, a line 250 feet northeasterly of Dyckman Street, a line 100 feet southeasterly of Sherman Avenue, and a line 100 feet northeasterly of Dyckman Street;
- e. Vermilyea Avenue, Academy Street, a line 100 feet northwesterly of Vermilyea Avenue, a line 100 feet northeasterly of Academy Street, a line 100 feet southeasterly of Vermilyea Avenue, and a line 100 feet southwesterly of Academy Street;
- f. a line 100 feet northwesterly of Sherman Avenue, a line 100 feet northeasterly of Academy Street, Sherman Avenue, a line 100 feet southwesterly of West 204th Street, a line 100 feet northwesterly of Sherman Avenue, West 204th Street, Sherman Avenue, a line 100 feet southwesterly of West 207th Street, a line 100 feet southeasterly of Sherman Avenue, and Academy Street;
- a line 100 feet northwesterly of Post Avenue, a line 100 feet northeasterly of West 204th Street, Post Avenue, and West 204th Street;
- a line 100 feet northwesterly of Nagle Avenue, Academy Street, Nagle Avenue, and a line 100 feet southwesterly of Academy Street;
- i. Cooper Street, a line 150 feet northeasterly of West 207<sup>th</sup> Street, a line 100 feet northwesterly of Broadway, a line 100 feet northeasterly of Isham Street, Broadway, West 213<sup>th</sup> Street, a line 100 feet southeasterly of Broadway, West 211<sup>th</sup> Street, Broadway, Isham Street, a line 100 feet southeasterly of Broadway, a line 150 feet northeasterly of West 207<sup>th</sup> Street, a line 100 feet northwesterly of Sherman Avenue, a line 100 feet southwesterly of Isham Street, Sherman Avenue, Isham Street, a line 100 feet southeasterly of Sherman Avenue, a line 150 feet northeasterly of West 207<sup>th</sup> Street, a line 150 feet southeasterly of Sherman Avenue, a line 100 feet northeasterly of West 207<sup>th</sup> Street, a line 125 feet northwesterly of Broadway, West 207<sup>th</sup> Street, a line 100 feet southeasterly of Cooper Street, and a line 100 feet southwesterly of West 207<sup>th</sup> Street;
- j. a line 100 feet northwesterly of Sherman Avenue, a line 175 feet northeasterly of Isham Street, Sherman Avenue, and Isham Street;
- a line 100 feet northwesterly of Broadway, West 215<sup>th</sup> Street, Broadway, and a northeasterly boundary line of a Park;
- Indian Road, West 218th Street a line 150 feet southeasterly of Indian Road, and a line 100 feet southwesterly of West 218th Street;
- m. a line 100 feet southeasterly of Tenth Avenue, West 206<sup>th</sup> Street, a line 100 feet northwesterly of Ninth Avenue, and a line midway between West 205<sup>th</sup> Street and west 206<sup>th</sup> Street; and
- a line 100 feet southeasterly of Tenth Avenue, a line midway between West 204<sup>th</sup> Street and West 205<sup>th</sup> Street, a line 100 feet northwesterly of Ninth Avenue, and a line midway between West 203<sup>rd</sup> Street and West 204<sup>th</sup> Street;
- establishing within a proposed R7D District a C2-4 District bounded by a line 100 feet northwesterly of Broadway, West 218<sup>th</sup> Street, Broadway, and West 215<sup>th</sup> Street;
- 33. establishing within a proposed R8 District a C2-4 District bounded by:
  - a. Inne 100 feet southeasterly of Ninth Avenue, the southwesterly street line of former West 208<sup>th</sup> Street\*, the U.S. Pierhead and Bulkhead Line, and West 206<sup>th</sup> Street; and
  - Ninth Avenue, West 205th Street, the U.S. Pierhead and Bulkhead Line, and West 204th Street;
- 34. establishing within a proposed R8A District a C2-4 District bounded by:
  - a. Post Avenue, a line 100 feet northeasterly of West 207<sup>th</sup> Street, Tenth Avenue, and a line 100 feet southwesterly of West 207<sup>th</sup> Street:
  - b. a line 100 feet southeasterly of Tenth Avenue, West 207<sup>th</sup> Street, a line 180 feet southeasterly of Tenth Avenue, a line passing through a point at angle 35 degrees to the northeasterly street line of West 207<sup>th</sup> Street distant 180 feet southeasterly (as measured along the street line) from the point of intersection of the northeasterly street line of West 207<sup>th</sup> Street and the southeasterly street line of Tenth Avenue, a line 100 feet northwesterly of Ninth Avenue, and West 206<sup>th</sup> Street;

- a line midway between West 205<sup>th</sup> Street and West 206<sup>th</sup> Street, a line 100 feet southeasterly of Tenth Avenue, West 203<sup>rd</sup> Street, and Tenth Avenue; and
- a line 100 feet northwesterly of Ninth Avenue, West 206<sup>th</sup> Street, a line 100 feet southeasterly of Ninth Avenue, West 205<sup>th</sup> Street, Ninth Avenue, and West 203<sup>rd</sup> Street;
- 35. establishing within a proposed R9A District a C2-4 District bounded by a line 100 feet northwesterly of Ninth Avenue, a line 100 feet northeasterly of 207th Street, Ninth Avenue, the southwesterly street line of former West 208th Street\*, a line 100 feet southeasterly of Ninth Avenue, and West 206th Street; and
- establishing a Special Inwood District (IN) bounded by a line 125 feet northwesterly of Broadway, Academy Street, a line 100 feet southeasterly of Cooper Street, West 204th Street, Broadway, the northeasterly boundary line of a Park (Dyckman House Park) and its southeasterly prolongation, a line 100 feet southeasterly of Cooper Street, West 207th Street, a line 125 feet northeasterly of Broadway, a line 100 feet northeasterly of West 207<sup>th</sup> Street, a line 150 feet southeasterly of Sherman Avenue, Isham Street, Sherman Avenue, a line 300 feet northeasterly of Isham Street, a line 100 feet northwesterly of Tenth Avenue, West 213th Street, Broadway, West 215th Street, a line midway between Park Terrace East and Broadway, Wet 218th Street, Broadway, the U.S. Pierhead and Bulkhead Line the southeasterly prolongation of a line 22 and Bulkhead Line, the southeasterly prolongation of a line 22 feet northeasterly of the southwesterly street line of West 218<sup>th</sup> Street, Tenth Avenue, West 207<sup>th</sup> Street, a line 180 feet southeasterly of Tenth Avenue, a line passing through a point at angle 35 degrees to the northeasterly street line of West 207th Street distant 180 feet southeasterly (as measured along the street line) from the point of intersection of the northeasterly street line of West 207th Street and the southeasterly street line of Tenth Avenue, a line 100 feet northwesterly of Ninth Avenue, a line 100 feet northeasterly of West 207th Street, Ninth Avenue, the northeasterly street line of former West 208th Street\*, the U.S. Pierhead and Bulkhead Line, West 206th Street, a line 100 feet southeasterly of Ninth Avenue, West 205th Street, the U.S. Pierhead and Bulkhead Line, the centerline of former Academy Street, West 201st Street, Tenth Avenue, a line 100 feet southwesterly of West 207th Street, a line midway between Vermilyea Avenue and Broadway, a line 100 feet northeasterly of Dyckman Street, Nagle Avenue, a line 100 feet southwesterly of Dyckman Street, Broadway, and Dyckman Street;

Borough of Manhattan, Community District 12, as shown on a diagram (for illustrative purposes only) dated April 18, 2018.

\*Note: West 208th Street between Ninth Avenue and the U.S. Pierhead and Bulkhead Line is proposed to be demapped under a concurrent related application (C 180073 MMM) for an amendment of the City Map.

#### No. 3

CD 12 N 180205 ZRM IN THE MATTER OF an application submitted by the New York City Economic Development Corporation, pursuant to Section 201 of the New York City Charter, for an amendment of the Zoning Resolution of the City of New York establishing the Special Inwood District (Article XIV, Chapter 2), and modifying related Sections, including Appendix F, for the purpose of establishing a Mandatory Inclusionary Housing area

Matter <u>underlined</u> is new, to be added; Matter <u>struck out</u> is to be deleted; Matter within # # is defined in Section 12-10; \*\*\* indicates where unchanged text appears in the Zoning Resolution

#### ARTICLE I - GENERAL PROVISIONS

 ${\bf Chapter~1-Title,~Establishments~of~Controls~and~Interpretations~of~Regulations}$ 

11-122 Districts established

Establishment of the Special Hunts Point District

In order to carry out the special purposes of this Resolution as set forth in Article X, Chapter 8, the #Special Hunts Point District# is hereby established.

Establishment of the Special Inwood District

In order to carry out the special purposes of this Resolution as set forth in Article XIV, Chapter 2, the #Special Inwood District# is hereby established

Establishment of Special Limited Commercial District

In order to carry out the special purposes of this Resolution as set forth in Article VIII, Chapter 3, the #Special Limited Commercial District# is hereby established.

#### Chapter 2 - Construction of Language and Definitions

#### 12-10 **DEFINITIONS**

Special Hunts Point District

The "Special Hunts Point District" is a Special Purpose District designated by the letters "HP" in which special regulations set forth in Article X, Chapter 8, apply.

Special Inwood District

The "Special Inwood District" is a Special Purpose District designated by the letters "IN" in which special regulations set forth in Article XIV, Chapter 2, apply.

Special Limited Commercial District

The "Special Limited Commercial District" is a Special Purpose District designated by the letters "LC" in which special regulations set forth in Article VIII, Chapter 3, apply.

#### Chapter 4 - Sidewalk Cafe Regulations

#### Special Zoning Districts Where Certain Sidewalk Cafes Are Permitted

Manhattan #Enclosed #Unenclosed Sidewalk Sidewalk Cafe# Cafe# \* \* \* **Hudson Square District** Yes Yes **Inwood District** Yes. No Limited Commercial District  $No^1$ No \* \* \*

#### ARTICLE II - RESIDENCE DISTRICT REGULATIONS

Chapter 3 - Residential Bulk Regulations in Residence **Districts** 

23-00

#### APPLICABILITY AND GENERAL PURPOSES

**Applicability of This Chapter** 

Special regulations applying to #large-scale residential developments# or #residential uses# in #large-scale community facility developments# are set forth in Article VII, Chapter 8.

Special regulations applying only in Special Purpose Districts are set forth in Articles VIII, IX, X, XI, XII and XIII and XIV.

## **Quality Housing Program**

- In the districts indicated without a letter suffix, the optional Quality Housing #bulk# regulations permitted as an alternative, pursuant to paragraph (b) of this Section, shall not apply to:
  - (2) Special Purpose Districts

However, such optional Quality Housing #bulk# regulations are permitted as an alternative to apply in the following Special Purpose Districts:

#Special Grand Concourse Preservation District#; #Special Inwood District#;

#Special Harlem River Waterfront District#;

#### Chapter 4 - Bulk Regulations for Community Facilities in Residence Districts

24-00

#### APPLICABILITY, GENERAL PURPOSES AND DEFINITIONS

Applicability of This Chapter

Special regulations applying to #large-scale community facility developments# or to #community facility uses# in #large-scale residential developments# are set forth in Article VII, Chapter 8.

Special regulations applying only in Special Purpose Districts are set forth in Articles VIII, IX, X, XI, XII  $\frac{1}{2}$  and XIV.

#### ARTICLE III - COMMERCIAL DISTRICT REGULATIONS

Chapter 3 - Bulk Regulations for Commercial or Community Facility Buildings in Commercial Districts

### APPLICABILITY, GENERAL PURPOSES AND DEFINITIONS

Applicability of This Chapter

Special regulations applying to #large-scale residential developments#, #community facility uses# in #large-scale residential developments# or #large-scale community facility developments# are set forth in Article VII. Chapter 8.

Special regulations applying only in Special Purpose Districts are set forth in Articles VIII, IX, X, XI, XII, and XIII and XIV.

#### Chapter 4 - Bulk Regulations for Residential Buildings in Commercial Districts

#### APPLICABILITY AND DEFINITIONS

Applicability of This Chapter

Existing #buildings or other structures# that do not comply with one or more of the applicable #bulk# regulations are #noncomplying buildings or other structures# and are subject to the regulations set forth in Article V, Chapter 4.

Special regulations applying only in Special Purpose Districts are set forth in Articles VIII, IX, X, XI, XII, and XIII and XIV.

#### Chapter 5 - Bulk Regulations for Mixed Buildings in Commercial Districts

35-00

#### APPLICABILITY AND DEFINITIONS

#### **Applicability of This Chapter**

Existing #buildings or other structures# that do not comply with one or more of the applicable #bulk# regulations are #noncomplying buildings or other structures# and are subject to the regulations set forth in Article V, Chapter 4.

Special regulations applying only in Special Purpose Districts are set forth in Articles VIII, IX, X, XI, XII, and XIII and XIV.

#### Chapter 7 - Special Urban Design Regulations 37-00

#### GENERAL PURPOSES

Special urban design regulations are set forth in this Chapter to improve the quality of the streetscape and to promote a lively and engaging pedestrian experience along commercial streets in various

The provisions of this Chapter shall apply as follows:

\* \* \*

Section 37-30, inclusive, sets forth special streetscape provisions that apply in conjunction with provisions specified in the supplemental use provisions of Article III, Chapter 2, special provisions for certain areas in Article VI, or in Special Purpose Districts in Articles VIII through XIII XÍV;

## ARTICLE IV – MANUFACTURING DISTRICT REGULATIONS Chapter 3 - Bulk Regulations

43-00

#### APPLICABILITY AND GENERAL PROVISIONS

43-01

**Applicability of This Chapter** 

\* \*

Special regulations applying to #large-scale community facility developments# are set forth in Article VII, Chapter 8.

Special regulations applying only in Special Purpose Districts are set forth in Articles VIII, IX, X, XI, XII, and XIII and XIV.

## ARTICLE VI – SPECIAL REGULATIONS APPLICABLE TO CERTAIN AREAS

Chapter 2 - Special Regulations Applying in the Waterfront Area  $\,$ 

62-10

GENERAL PROVISIONS

\*

Applicability of District Regulations

The regulations of this Chapter shall apply in the #Special St. George District# +-following Special Purpose Districts except as specifically modified within the North Waterfront Subdistrict Special Purpose District provisions:

#Special Inwood District# #Special St. George District#.

**32-9**0

WATERFRONT ACCESS PLANS

62-94

**Borough of Manhattan** 

The following Waterfront Access Plans are hereby established within the Borough of Manhattan. All applicable provisions of Article VI, Chapter 2 remain in effect within the areas delineated by such plans, except as expressly set forth otherwise in the plans:

 $\begin{array}{ll} \underline{M\text{-}1\text{:}} & Inwood, in the \ \#Special \ Inwood \ District \# \ as \ set \ forth \ in \\ & Section \ 142\text{-}60 \ (Inwood \ Waterfront \ Access \ Plan) \end{array}$ 

\* \* \*

#### ARTICLE XIV - SPECIAL PURPOSE DISTRICTS

#### **Chapter 2 - Special Inwood District**

#### 142-00 GENERAL PURPOSES

The "Special Inwood District" established in this Resolution is designed to promote and protect public health, safety and general welfare. These general goals include, among others, the following specific purposes:

- (a) to create a lively and attractive built environment that will provide amenities and services for the use and enjoyment of area residents, workers and visitors;
- (b) to encourage well-designed #development# that complements and enhances the built character of the neighborhood;
- (c) to enhance neighborhood economic diversity by broadening the range of housing choices for residents of varied incomes;
- (d) to maintain and establish physical and visual public access to and along the waterfront:
- (e) to promote the pedestrian orientation of ground floor uses in appropriate locations, and thus safeguard a traditional quality of higher density areas of the City;
- (f) to take advantage of the waterfront along the Harlem River, Sherman Creek, and the North Cove and create a public open space network;
- (g) to focus higher-density development in appropriate locations along wide, mixed-use corridors with good access to transit;
- (h) to provide flexibility of architectural design within limits established to assure adequate access of light and air to streets and public access areas, and thus encourage more attractive and economic building forms; and
- (i) to promote the most desirable use of land and development in accordance with the District Plan for the Inwood waterfront, and thus conserve and enhance the value of land and buildings, and thereby protect the City's tax revenues.

#### 142-01 General Provisions

The provisions of this Chapter shall apply within the #Special Inwood District#. The regulations of all other Chapters of this Resolution are applicable, except as superseded, supplemented or modified by the provisions of this Chapter. In the event of a conflict between the provisions of this Chapter and other regulations of this Resolution, the provisions of this Chapter shall control. However, in #flood zones#, in the event of a conflict between the provisions of this Chapter and the provisions of Article VI, Chapter 4 (Special Regulations Applying in Flood Hazard Areas), the provisions of Article VI, Chapter 4, shall control

#### 142-02

#### District Plan and Maps

The regulations of this Chapter are designed to implement the #Special Inwood District# Plan. The District Plan, including Map 1 (Subdistricts and Subareas) and Map 2 (Ground Floor Use and Curb Cut Regulations), is set forth in the Appendix to this Chapter and is hereby incorporated as part of this Resolution for the purpose of specifying locations where the special regulations and requirements set forth in this Chapter apply. In order to carry out the purposes and provisions of this Chapter, district maps are located in the Appendix to this Chapter and are hereby incorporated and made an integral part of this Resolution. They are incorporated for the purpose of specifying locations where special regulations and requirements, as set forth in the text of this Chapter, apply.

Map 1. Special Inwood District - Subdistricts and Subareas

Map 2. Special Inwood District - Ground Floor Use and Curb Cut Regulations

Map 3. Waterfront Access Plan: Parcel Designation

Map 4. Waterfront Access Plan: Public Access Areas

Map 5. Waterfront Access Plan: Visual Corridors

#### 142-03

#### Subdistricts and Subareas

In order to carry out the provisions of this Chapter, five subdistricts are established, as follows:

Sherman Creek Subdistrict A

Tip of Manhattan Subdistrict B

Commercial "U" Subdistrict C

Upland Area Subdistrict D

 $\underline{Infrastructure\ Zone\ Subdistrict\ E}$ 

In each of these subdistricts, certain special regulations apply which do not apply within the remainder of the #Special Inwood District#. Within certain subdistricts, subareas are established, as follows:

Within Sherman Creek Subdistrict A:

Subarea A1

Subarea A2

Subarea A3

Within Tip of Manhattan Subdistrict B:

Subarea B1

Subarea B2

Subarea B3

Subarea B4

The location and boundaries of subdistricts and subareas are outlined on Map 1 (Special Inwood District - Subdistricts and Subareas) in the Appendix to this Chapter.

142-04 Applicability

#### <u>142-041</u>

#### Applicability of the Quality Housing Program

In the #Special Inwood District#, any #buildings# containing #residences#, or any #building# containing #long-term care facilities# or philanthropic or non-profit institutions with sleeping accommodations, shall be #developed# or #enlarged# in accordance with the Quality Housing Program and the regulations of Article II, Chapter 8 shall apply. The #bulk# regulations of this Chapter shall be considered the applicable #bulk# regulations for #Quality Housing buildings#.

#### 142-042

Applicability of the Inclusionary Housing Program

For the purposes of applying the Inclusionary Housing Program provisions set forth in Section 23-154 and 23-90, #Mandatory Inclusionary Housing areas# within the #Special Inwood District# are shown in APPENDIX F of this Resolution.

#### 142-05

#### Modification of Use and Bulk Regulations for Zoning Lots Fronting on Former West 208th Street

Where the #lot line# of a #zoning lot# coincides with the former boundary of West 208th Street, as shown on Map 1 in the Appendix to this Chapter, such #lot line# shall be considered a #street line# for the purpose of applying all #use# and #bulk# regulations of this Resolution.

#### 142-06

#### Development over a Street in Subarea A1

In Subarea A1, as shown on Map 1 (Special Inwood District — Subdistricts and Subareas) in the Appendix to this Chapter, when a volume above a #street#, or portion thereof, has been eliminated, discontinuedor closed, such volume may, at the option of an owner of a #zoning lot# adjoining such volume, be considered part of the adjoining #zoning lot#, and a #development# or #enlargement# may be located within such volume that is part of or connected to a #building# on the adjoining #zoning lot# utilizing #floor area# generated by the adjoining #zoning lot#, provided that the #street# below the volume is provided with lighting in accordance with Department of Transportation standards. In no event shall such volume contribute to the amount of #lot area# of any #zoning lot# for the purposes of generating #floor area#.

#### **142-07**

#### Shoreline boundary

For the purposes of this Chapter, the #shoreline# shall be as shown on a survey available on the Department of City Planning website

#### 142-10

#### SPECIAL USE REGULATIONS

The underlying #use# regulations are modified by the provisions of this Section, inclusive.

#### 142-11 Permitted Uses

#Physical culture or health establishments# shall be permitted as-of-right in C2-4, C4-4D, C4-5D, C6-2, M1-4 and M1-5 Districts. For the purposes of applying the underlying regulations to such #use#, a #physical culture or health establishment# shall be considered a Use Group 9 #use# and shall be within parking requirement category B.

In Subarea B1, as shown on Map 1 (Special Inwood District — Subdistricts and Subareas) in the Appendix to this Chapter, commercial or public utility vehicle storage, open or enclosed, including #accessory# motor fuel pumps, as listed in Use Group 16C, shall be a permitted #use#.

In Subareas B2 and B3, as shown on Map 1, all #uses# listed in Use Groups 3 and 4 shall be permitted #uses#, and Use Group 6A food stores, including supermarkets, grocery stores, or delicatessen stores, shall not be limited to #floor area# per establishment.

#### 142-112

#### Special provisions for transient hotels

The #development# or #enlargement# of a #building# containing a #transient hotel#, as listed in Section 32-14 (Use Group 5), or the #conversion# or change of #use# within an existing #building# to a #transient hotel#, shall only be allowed in C2 Districts, subject to the locational criteria set forth in the double-asterisked footnote of Use Group 5 in Section 32-14, and in C4, C6 or M1 Districts:

- (a) upon certification by the Chairperson of the City Planning
  Commission to the Commissioner of Buildings that the residential
  development goal, as set forth in this Section, has been met, or
- (b) where such residential development goal has not been met, by special permit by the City Planning Commission. To permit such a #transient hotel#, the Commission shall find that:
  - (1) sufficient sites are available in the area to meet the residential development goal; or
  - (2) a harmonious mix of #residential# and non-#residential#
    uses has been established in the area, and the #transient
    hotel# is consistent with the character of the surrounding
    area

The Commission may prescribe additional conditions and safeguards to minimize adverse effects on the character of the surrounding area.

For the purpose of applying the provisions of this Section, the residential development goal shall be met when at least 3,860 #dwelling units# within the #Special Inwood District# have received temporary or final certificates of occupancy subsequent to [date of adoption].

#### 142-113

#### Regulations for manufacturing uses in Subareas B2 and B3

In Subareas B2 and B3, as shown on Map 1 (Special Inwood District – Subdistricts and Subareas) in the Appendix to this Chapter, the #manufacturing uses# permitted in M1 Districts shall be subject to the modifications set forth in Section 123-22 (Modification of Use Groups 16, 17 and 18), inclusive.

#### <u>142-12</u>

#### **Location of Uses**

In C2 Districts mapped within R7 or R8 Districts, for #buildings# constructed after [date of adoption], the underlying provisions of Section 32-421 (Limitation on floors occupied by commercial uses) shall be modified to permit #commercial uses# listed in Use Groups 6, 7, 8, 9 or 14 on the second #story# of a #building# occupied on one or more of its upper #stories# by #residential uses# or by #community facility uses#, and provided no #commercial uses# are located directly over any #dwelling units#.

In C4 or C6 Districts, the underlying provisions of Section 32-422 (Location of floors occupied by commercial uses) shall be modified for #mixed buildings# to permit #dwelling units# on the same #story# as a #commercial use# provided no access exists between such #uses# at any level containing #dwelling units#, and provided no #commercial uses# are located directly over any #dwelling units#. However, such #commercial uses# may be located over #dwelling units# by authorization of the City Planning Commission upon a finding that sufficient separation of #residential uses# from #commercial uses# exists within the #building#.

In Subareas A1, B2 and B3, as shown on Map 1 (Special Inwood District – Subdistricts and Subareas) in the Appendix to this Chapter, no #uses# listed in Use Group 6A, 6C or 10A shall be permitted above the ground floor level.

#### 142-13

#### Enclosure Requirements in Subdistrict E

In Subdistrict E, #commercial# and #manufacturing# activities and storage #uses# shall not be subject to the provisions of Section 42-41 (Enclosure of Commercial and Manufacturing Activities) or Section 42-42 (Enclosure or Screening of Storage).

#### 142-14 Ground Floor Level Requirements

For the purposes of applying the special #ground floor level# streetscape provisions set forth in Section 37-30 to this Chapter, any portion of a #ground floor level street# frontage along #streets# designated on Map 2 (Ground Floor Use and Curb Cut Regulations) in the Appendix to this Chapter shall be considered #primary street frontages#, and shall consist of Type 1 and Type 2 #primary street frontages#. A #ground floor level street# frontage along any other #street# shall be considered a #secondary street frontage#. For the purposes of this Section, defined terms shall include those in Sections 12-10 and 37-311.

The provisions of this Section shall apply to #developments# or #ground floor level enlargements#.

- (a) Along #primary street frontages#
  - (1) Type 1 #primary street frontages#

For #buildings#, or portions thereof, with Type 1 #primary street frontage#, #uses# on the #ground floor level#, to the minimum depth set forth in Section 37-32 (Ground Floor Depth Requirements for Certain Uses), shall be limited to non-#residential uses#, except for Type 1 lobbies and entrances and exits to #accessory# parking spaces provided in accordance with the applicable provisions of Section 37-33 (Maximum Width of Certain Uses). Group parking facilities located on the #ground floor level# shall be wrapped by #floor area# in accordance with the provisions of paragraph (a) of Section 37-35 (Parking Wrap and Screening Requirements). #Ground floor level street walls# shall be glazed in accordance with the provisions set forth in Section 37-34 (Minimum Transparency Requirements), except that in M1 Districts in Subdistrict B, where the #ground floor level# is occupied by #uses# in Use Groups 16, 17 or 18, up to 50 percent of the #ground floor level street wall# width may be exempt from such regulations.

#### (2) Type 2 #primary street frontages#

For #buildings#, or portions thereof, with Type 2 #primary street frontage#, all #uses# permitted by the underlying district shall be permitted on the #ground floor level#, provided that group parking facilities located on the #ground floor level# shall be wrapped by #floor area# in accordance with the provisions of paragraph (a) of Section 37-35.

However, in Subarea A1 or B1, as shown on Map 1, for #buildings# containing predominantly commercial or public utility vehicle storage, including #accessory# fuel pumps, as listed in Use Group 16C, the screening provisions of Paragraph (b) of Section 37-35 may be utilized as an alternative to such wrapping requirement and any transparency requirements need not apply.

#### (b) Along #secondary street frontages#

For #buildings#, or portions thereof, with #secondary street frontage#, all #uses# permitted by the underlying district shall be permitted on the #ground floor level#, provided that any off-street parking spaces on the #ground floor level# shall be wrapped or screened in accordance with Section 37-35. Entrances and exits to accessory parking facilities shall be subject to the provisions of Paragraph (b) of Section 37-33.

#### (c) For blank walls

In #Commercial Districts# or #Manufacturing Districts#, any #street wall# width exceeding 50 feet with no transparent elements on the #ground floor level# shall provide planting or wall treatment in accordance with the provisions of Section 142-141 (Special Streetscape Provisions for Blank Walls).

The level of the finished floor of such ground floor shall be located not higher than five feet above nor lower than five feet below the as-built level of the adjoining #street#.

In C4-5D Districts, and in C2 Districts mapped within R7D Districts, the provisions of Section 32-434 (Ground floor use in C4-5D and C6-3D Districts and in certain C2 Districts) shall not apply. In lieu thereof, the provisions of this Section shall apply.

#### 142-141 Special Streetscape Provisions for Blank Walls

Where visual mitigation elements are required on a blank wall along the #ground floor level street wall#, pursuant to the provisions of Section 142-14 (Ground Floor Level Requirements), at least 75 percent of the linear footage of any such blank wall shall be treated by any of the following visual mitigation elements, or both.

#### (a) Planting

When planting is provided as a visual mitigation element, any combination of perennials, annuals, decorative grasses or shrubs shall be provided in planting beds, raised planting beds or planter boxes in front of the #street wall#. Each foot in width of a planting bed, raised planting bed or planter box, as measured parallel to the #street wall#, shall satisfy one linear foot of frontage mitigation requirement. Such planting bed shall extend to a depth of at least three feet, inclusive of any structure containing the planted material. Any individual planted area shall have a width of at least five feet, and the height of such planting, inclusive of any structure containing the planted materials, shall be at least three feet.

At least 25 percent of such #street wall# width shall be planted in accordance with the provisions of this paragraph.

#### (b) Wall treatment

When a wall treatment is provided as a visual mitigation element, permitted signs, graphic or sculptural art, rustication, decorative screening or latticework, or living plant material, shall be provided along the #street wall#. Each linear foot of wall treatment shall constitute one linear foot of frontage mitigation requirement. Such wall treatment shall extend to a height of at least 10 feet, as measured from the level of the adjoining sidewalk or grade, and have a minimum width of 10 feet, as measured parallel to the #street wall#.

#### 142-20 SPECIAL FLOOR AREA REGULATIONS

The underlying #floor area# regulations are modified by the provisions of this Section, inclusive.

#### 142-21

#### Floor Area Regulations on Waterfront Blocks

On #waterfront blocks#, the provisions of Section 62-31 (Bulk Computations on Waterfront Zoning Lots) shall be modified so that #lot area# that is seaward of the #shoreline# shall not be included for the purpose of determining allowable #floor area# or to satisfy any other #bulk# regulation.

#### <u>142-22</u>

#### <u>Floor Area Regulations in Subareas A2, A3 and B1</u>

In Subareas A2, A3 and B1, as shown on Map 1 (Special Inwood District – Subdistricts and Subareas) in the Appendix to this Chapter, the #floor area# regulations shall be modified as follows:

For #zoning lots# without a #shoreline#, or for #zoning lots# with a #shoreline# length of 100 feet or less, the maximum #residential floor area ratio# shall be 4.6. For #zoning lots# with a #shoreline# length of more than 100 feet, the maximum #residential floor area ratio# shall be as set forth in Paragraph (d) of Section 23-154 (Inclusionary Housing) for the particular district.

For #zoning lots# that are divided by zoning district boundary lines, #floor area# may be distributed within a #zoning lot# without regard to zoning district boundary lines.

#Accessory# parking located below a height of 33 feet shall be exempt from the definition of #floor area#.

#### 142-23

#### Floor Area Regulations in Subarea B2 and B3

In Subarea B2, as shown on Map 1 (Special Inwood District — Subdistricts and Subareas) in the Appendix to this Chapter, all permitted #uses# shall have a permitted #floor area ratio# of 2.0. In Subarea B3, as shown on Map 1, the base #floor area ratio# shall be 5.0, and may be increased only in accordance with the provisions of this Section.

The Chairperson of the City Planning Commission shall allow, by certification, a transfer of #floor area# from a #zoning lot# located in Subarea B2 to a #zoning lot# located in Subarea B3 provided that the provisions of this Section are met. For the purpose of this Section, a "granting lot" shall mean a #zoning lot# within Subarea B2 that transfers #floor area#, pursuant to this Section, and a "receiving lot" shall mean a #zoning lot# within Subarea B3 that receives additional #floor area#, pursuant to this Section.

Such certification for a transfer of #floor area# shall be subject to the following conditions:

- (a) the maximum amount of #floor area# that may be transferred from a granting lot shall be based on a #floor area ratio# of 2.0, less the total #floor area# of all existing #buildings# on the granting lot and any previously transferred #floor area#;
- (b) each transfer, once completed, shall irrevocably reduce the amount of #floor area# that may be #developed# or #enlarged# on the granting lot by the amount of #floor area# transferred;
- (c) for #developments# or #enlargements#, which in the aggregate for both the granting lot and the receiving lot, involve an increase in the #floor area# of more than 20,000 square feet of the amount existing on [date of adoption], a waterfront certification, pursuant to Section 62-811 (Waterfront public access and visual corridors) has been granted; and
- (d) prior to the issuance of a building permit, as set forth in this Section, the owners of the granting lot and the receiving lot shall submit to the Chairperson a copy of the transfer instrument legally sufficient in both form and content to effect such a transfer. Notice of the restrictions upon further #development# or #enlargement# of the granting lot and the receiving lot shall be filed by the owners of the respective lots in the Office of the Register of the City of New York (County of New York). Proof of recordation shall be submitted to the Chairperson.

Both the transfer instrument and the notices of restrictions shall specify the total amount of #floor area# transferred and shall specify, by #block# and lot and numbers, the granting lot and the receiving lot that are a party to such transfer.

An application filed with the Chairperson for certification, pursuant to this Section shall be made jointly by the owners of the granting lot and the receiving lot, and shall include site plans and zoning calculations for the granting lot and receiving lot showing the additional #floor area# associated with the transfer, and any such other information as may be required by the Chairperson.

The Chairperson shall certify to the Department of Buildings that a #development# is in compliance with the provisions of this Section only after the transfer instrument and notice of restrictions required by this Section have been executed and recorded with proof of recordation provided to the Chairperson. Such certification shall be a precondition to the filing for or issuing of any building permit allowing more than the basic maximum #floor area ratio# for such #development#.

A separate application shall be filed for each transfer of #floor area# to any #zoning lot#, pursuant to this Section.

#### <u>142-30</u> SPECIAL YARD REGULATIONS

The underlying #yard# regulations are modified by the provisions of this Section.

In Subareas A1 and B3, as shown on Map 1 (Special Inwood District – Subdistricts and Subareas) in the Appendix to this Chapter, no #rear yard equivalents# are required for #through lots# or #through lot# portions of a #zoning lot#.

In Subdistrict D, no #rear yard# is required along any portion of a #rear lot line# that is coincident with a #lot line# of the rail yard for the Metropolitan Transportation Authority located east of Tenth Avenue between West 207th Street and West 215th Street.

A #waterfront yard#, as defined in Section 62-11 (Definitions), shall be provided on any portion of a #zoning lot#, located within 40 feet of the #shoreline#. Any other #yard# regulations shall be inapplicable within such portion of a #zoning lot#.

#### <u>142-40</u> SPECIAL HEIGHT AND SETBACK REGULATIONS

In Subareas A1, B2 and in Subdistrict E, as shown on Map 1 (Special Inwood District – Subdistricts and Subareas) in the Appendix to this Chapter, the height and setback regulations of the underlying districts shall apply.

In Subareas A2, A3, B1, B3 and B4, the height and setback regulations of Sections 142-41 through 142-47 shall apply, and all heights shall be measured from the #base plane#.

In Subdistricts C and D, the height and setback regulations of the underlying districts are modified by Sections 142-48 (Special Regulations for Certain Sites in Subdistrict C) and 142-49 (Height and Setback for Certain Sites in Subdistricts C and D), as applicable.

#### 142-41 Permitted Obstructions in Subareas A2, A3, B1, B3 and B4

In Subareas A2, A3, B1, B3 and B4, as shown on Map 1 (Special Inwood District — Subdistricts and Subareas) in the Appendix to this Chapter, the provisions of Section 33-42 (Permitted Obstructions) shall apply to all #buildings#. In addition, along all #street# frontages, dormers may penetrate a maximum base height in accordance with the provisions of Paragraph (c)(1) of Section 23-621 (Permitted obstructions in certain districts), and balconies shall be permitted in conjunction with #residential uses# as set forth in Section 23-132 (Balconies in R6 through R10 Districts).

#### 142-42 Height and Setback for Zoning Lots in Subareas A2, A3 and B1 With 100 Feet or Less of Shoreline

In Subareas A2, A3 and B1, as shown on Map 1 (Special Inwood District – Subdistricts and Subareas) in the Appendix to this Chapter, for #zoning lots# that do not have a #shoreline# or that have a #shoreline# with a length of 100 feet or less, the height and setback regulations for R7A Districts set forth in Sections 23-662 (Maximum height of buildings and setback regulations) and 23-664 (Modified height and setback regulations for certain Inclusionary Housing buildings or affordable independent residences for seniors), as applicable, shall apply.

The #street wall# location requirements of Paragraph (b) of Section 35-651 shall apply to #street# frontages along and within 50 feet of Ninth Avenue, and the #street wall# requirements of Paragraphs (a)(1) and (2) of Section 35-651 shall apply along all other #street# frontages of the #zoning lot#. The #street wall# articulation provisions of Paragraph (e) of Section 35-651 shall apply along all #street# frontages.

#### 142-43

#### Height and Setback for Zoning Lots in Subarea A2 With More Than 100 Feet of Shoreline

In Subarea A2, as shown on Map 1 (Special Inwood District — Subdistricts and Subareas) in the Appendix to this Chapter, for #zoning lots# that have a #shoreline# with a length of more than 100 feet, the following height and setback regulations shall apply:

#### (a) #Street wall# location

The #street wall# location requirements of paragraph (b) of Section 35-651 shall apply to #street# frontages along and within 50 feet of Ninth Avenue, and the #street wall# requirements of Paragraphs (a)(1) and (2) of Section 35-651 shall apply along all other #street# frontages of the #zoning lot#. For the purposes of applying such regulations, all #street walls# shall extend to at least the minimum base height set forth in Paragraph (b) of this Section, or the height of the #building#, whichever is less. The #street wall# articulation provisions of Paragraph (e) of Section 35-651 shall apply along all #street# frontages.

(b) Base height and setbacks

The minimum base height shall be 60 feet on all #street# frontages. Within R9A Districts, or C1 or C2 Districts mapped within R9A Districts, the maximum base height shall be 105 feet. Within R8 Districts, or C1 or C2 Districts mapped within R8 Districts, the maximum base height before setback shall be 105 feet if the #building's# maximum overall height does not exceed 155 feet, or 85 feet if a #building# is developed with a tower in accordance with the regulations of Paragraph (e) of this Section.

At a height not lower than the minimum base height nor higher than the maximum base height specified for the applicable district, a setback with a minimum depth of 10 feet shall be provided from the #street wall# of the base. The provisions of Paragraphs (c)(2) through (c)(4) of Section 23-662 (Maximum height of buildings and setback regulations) shall apply to such setbacks.

(c) Within 70 feet of the #shoreline#

Within 70 feet of the #shoreline#, the height of a #building# along 30 percent of the length of a #zoning lot#, as measured parallel to Ninth Avenue, shall be limited to a maximum height of 30 feet, and the height along the remaining 70 percent may rise to a maximum height of 85 feet.

(d) Maximum #building# height

The maximum #building# height shall be 155 feet, except where towers are provided in accordance with Paragraph (e) of this Section.

(e) Optional tower regulations

For #zoning lots# that have a #lot area# of more than one acre, a "tower" shall be permitted above a height of 125 feet, provided that:

- (1) the gross area of any #story# shall not exceed 9,000 square feet, except that any dormers provided within the setback area shall not be included in such gross area;
- (2) the gross area of any #story# above 205 feet shall not exceed 90 percent of the gross area of the highest #story# that is located entirely below a height of 205 feet;
- (3) no portion of such tower shall be located within 80 feet of the #shoreline#;
- (4) the width of such tower shall not exceed 100 feet, as measured parallel to Ninth Avenue. Such width shall be measured in plan and shall include the total width of the combined #lot coverage# of all #stories# above 125 feet; and
- (5) The maximum height of such tower shall not exceed 245 feet.

#Zoning lots# with a #lot area# in excess of 1.5 acres may contain a second tower, provided that the heights of the two towers differ by at least 50 feet from each other, and provided that the combined width of the towers does not exceed 140 feet, as measured parallel to Ninth Avenue. Such width shall be measured in plan and shall include the total width of the combined #lot coverage# of all #stories# above 125 feet.

#### 142-44 Height and Setback for Zoning Lots in Subarea A3 With More Than 100 Feet of Shoreline

In Subarea A3, as shown on Map 1 (Special Inwood District — Subdistricts and Subareas) in the Appendix to this Chapter, for #zoning lots# that have a #shoreline# with a length of more than 100 feet, the height and setback regulations of this Section shall apply:

(a) Base along West 207th Street and Ninth Avenue

Along the West 207th Street and Ninth Avenue frontages, all #buildings# shall have a minimum base height of 60 feet, or the height of the #building#, whichever is less, and a maximum base height of 105 feet. The #street wall# location requirements of Paragraph (a)(1) and (2) of Section 35-651 shall apply along both #streets#. The boundary of any easement required for a #street# or sidewalk widening, pursuant to Section 142-64 shall be considered the #street line# for the purpose of this Section.

At a height not lower than the minimum base height nor higher than the maximum base height, a setback with a minimum depth of 10 feet shall be provided from the #street wall# of the base. The provisions of Paragraphs (c)(2) through (c)(4) of Section 23-662 (Maximum height of buildings and setback regulations) shall apply to such setbacks.

- (b) Within 70 feet of the #shoreline#
  - Within 70 feet of the #shoreline#, the maximum #building# height shall be 85 feet.
- (c) Within 30 feet of former West 208th Street

Within 30 feet of Former West 208th Street, as shown on Map 1 in the Appendix to this Chapter, the height of a #building# along 30 percent of the length of a #zoning lot#, as measured along the former extent of West 208th Street, shall not exceed 30 feet, and the height of the remaining 70 percent may rise to a maximum height of 85 feet.

(d) Maximum #building# height

Within the portion of the #zoning lot# that is beyond 100 feet of West 207th Street, the maximum #building# height shall be limited to 145 feet. Within the portion of the #zoning lot# that is within 100 feet of West 207th Street, the maximum #building# height shall be 175 feet, except where towers are provided in accordance with Paragraph (e) of this Section.

(e) Optional tower regulations

For #zoning lots# that have a #lot area# of more than one acre, a "tower" shall be permitted above a height of 175 feet, provided that:

- (1) the gross area of any #story# shall not exceed 10,000 square feet, except that any dormers provided within the setback area shall not be included in such gross area;
- (2) the gross area of any #story# above 255 feet shall not exceed 90 percent of the gross area of the highest #story# that is located entirely below a height of 255 feet; and
- (3) The maximum height of such tower shall not exceed 295 feet.

#### 142-45 Height and Setback for Zoning Lots in Subarea B1 With More Than 100 Feet of Shoreline

In Subarea B1, as shown on Map 1 (Special Inwood District — Subdistricts and Subareas) in the Appendix to this Chapter, for #zoning lots# that have a #shoreline# with a length of more than 100 feet, the height and setback regulations of Section 142-43 (Height and Setback for Sites in Subarea A2 With More Than 100 Feet of Shoreline) shall apply, except that Paragraph (e) of such Section shall be modified to allow the gross area of any #story# in a tower to be up to 10,000 square feet and to rise to a height of 265 feet, provided that the gross area of any #story# above 225 feet shall not exceed 90 percent of the gross area of the highest #story# that is located entirely below 225 feet. All #visual corridors# established by Section 142-60 (INWOOD WATERFRONT ACCESS PLAN) shall be treated as a #street line# for the purposes of applying all height and setback regulations.

#### 142-46 Height and Setback in Subarea B3

In Subarea B3, as shown on Map 1 (Special Inwood District – Subdistricts and Subareas) in the Appendix to this Chapter, the maximum #building# height shall be 125 feet within 10 feet of a #street line#. Beyond 10 feet of a #street line#, the maximum #building# height shall be 265 feet.

#### 142-47 Height and Setback in Subarea B4

In Subarea B4, as shown on Map 1 (Special Inwood District — Subdistricts and Subareas) in the Appendix to this Chapter, the height of a #building# within 10 feet of a #street line# shall not exceed 125 feet. Portions of #buildings# located beyond 10 feet of a #street line# may rise to a maximum height of 210 feet. Any #development# or #enlargement# with frontage on West 218th Street must provide a sidewalk widening with a minimum depth of five feet along such frontage. The boundary of such sidewalk widening shall be considered the #street line# for the purpose of this Section.

#### 142-48 Special Regulations for Certain Sites in Subdistrict C

In Subdistrict C, as shown on Map 1 (Special Inwood District — Subdistricts and Subareas) in the Appendix to this Chapter, for #zoning lots# which share a #side lot line# with an adjacent #zoning lot# that is #developed# with a #building# constructed prior to December 15, 1961 that contains #residences# with #legally required windows# facing and located within 15 feet of, the shared #side lot line#, the underlying height and setback provisions shall be modified by the provisions of this Section.

The #street wall# location provisions of Paragraph (b)(1) of Section 35-651 shall apply except that where an adjoining #zoning lot# contains #residences# with #legally required windows# facing and within 15 feet of a shared #side lot line#, the #street wall# of a #building# need not extend along the entire #street# frontage of such a #zoning lot# if an open area is provided above the level of the first #story# or a height of 15 feet, whichever is lower, along the entire shared #side lot line#. Where such

an open area is provided, the #street# frontage of such open area may be excluded for the purpose of applying the #street wall# location provisions of Paragraph (b)(2) of Section 35-651.

In addition, where an open area with a depth of at least 15 feet, as measured perpendicular from the shared #side lot line#, and is provided in the form of a recess, #court# or other open area is provided along shared #side lot line#, and such open area is provided adjacent to all portions of a #building# on an adjoining #zoning lot# that contain #legally required windows# facing and located within 15 feet of the shared #side lot line#, the maximum height for the #building# set forth in Section 23-662, 23-664, 35-652 or 35-654, as applicable, may be increased by 10 feet; and the maximum number of #stories#, if applicable, may be increased by one.

#Zoning lots# may apply the regulations of this Section along multiple #side lot lines# where applicable, but in no case shall the permitted #building# height be increased by more than one #story# or 10 feet, whichever is lower.

#### 142-49

## Height and Setback for Certain Zoning Lots in Subdistricts C and D

In Subdistrict D, as shown on Map 1 (Special Inwood District — Subdistricts and Subareas) in the Appendix to this Chapter, for portions of #zoning lots# that are located within 30 feet of West 201st Street, the underlying height and setback regulations of Section 23-66 (Height and Setback Requirements for Quality Housing Buildings) shall be modified to limit maximum #building# height to 85 feet.

In Subdistricts C and D, for portions of #zoning lots# located within 100 feet of a #street# that contains an elevated rail line, the underlying height and setback regulations shall be modified as follows:

- (a) the minimum required base height shall be 25 feet;
- (b) the maximum permitted #building# height shall be 165 feet and the maximum number of #stories# shall be 16; and
- (c) along the frontage of a #street# that contains an elevated rail line, the #street wall# location regulations of paragraph (a)(1) of Section 35-651 shall apply.

# 142-50 SPECIAL OFF-STREET PARKING AND LOADING REGULATIONS

The underlying off-street parking and loading regulations are modified by the provisions of this Section, inclusive.

#### 142-51

#### Required Accessory Parking Spaces for Residences

The requirements of Sections 25-23 (Requirements Where Group Parking Facilities Are Provided) are modified to require #accessory residential# off-street parking spaces for a minimum of 20 percent of new #residences#, The number of #accessory# off-street parking spaces required may be reduced or waived as set forth in the underlying district regulations.

#### 142-52

## Required Accessory Parking Spaces for Commercial or Community Facility Uses in Certain Districts

No #accessory# parking is required for new #commercial# or #community facility uses# in #mixed buildings# in C2-4, C4-4D, or C4-5D Districts.

#### 142 - 53

#### Public Use of Accessory Parking

All required or permitted #accessory# off-street parking spaces may be made available for public use. However, any such space shall be made available to the occupant of a #residence# to which it is #accessory# within 30 days after written request for such space is made to the landlord.

#### **142-5**4

#### Accessory Parking on a Roof in Subarea A1

In Subarea A1, the underlying off-street parking regulations of Section 44-11 (General Provisions) are modified to permit #accessory# parking to be located on the roof of any #story# of a #building#.

#### 142-55 Curb Cuts

For #zoning lots# with frontage along both a #street# specified as a Type 1 or Type 2 primary street on Map 2 (Ground Floor Use and Curb Cut Regulations) in the Appendix to this Chapter, and along a frontage that is not specified on Map 2, no curb cuts accessing off-street parking facilities or loading berths shall be permitted for along the primary street frontage.

#### **142-60**

#### INWOOD WATERFRONT ACCESS PLAN

The provisions of Article VI, Chapter 2, (Special Regulations Applying in the Waterfront Area), shall apply, except as superseded, supplemented or modified by the provisions of this Section, inclusive

Map 3 (Waterfront Access Plan: Parcel Designation), Map 4 (Waterfront Access Plan: Public Access Areas), and Map 5 (Waterfront Access Plan: Visual Corridors) in the Appendix to this Chapter show the boundaries of the area comprising the Inwood Waterfront Access Plan, boundaries of parcels within the Plan, and the location of certain features mandated or permitted by the Plan.

The Plan has been divided into parcels consisting of tax blocks and lots and other lands as established on [date of adoption], as follows:

Parcel 1:	block 2215, lots 877 and 885; and block 2197, lots 67,
	71, 74 and 174
Parcel 2/3:	block 2197, lot 47 and 75
Parcel 4:	block 2188, lot 1
Parcel 5:	block 2187, lots 1, 5, 7 and 20
Parcel 6:	block 2185, lots 25, 36 and 51
Parcel 7:	block 2185, lots 1 and 10
Parcel 8:	block 2184, lots 20 and 40

Within the #Special Inwood District#, the parcels of land designated in this Section need not be contiguous for the area to be considered to be a Waterfront Access Plan, pursuant to Section 62-911.

For the purposes of this Section, inclusive, defined terms shall include those listed in Section 12-10 (DEFINITIONS) and Section 62-11 (Definitions).

#### 142-61

#### Lot area and waterfront public access area requirements

For the purposes of determining requirements for #waterfront public access areas#, #lot area# shall not include any portion of a #zoning# lot <u>that is seaward of the #shoreline. For the purposes of determining the</u> applicability of #waterfront public access area# requirements, pursuant to Section 62-52, all #zoning lots# with portions located within 40 feet of the #shoreline# shall be considered #waterfront zoning lots#.

On Parcel 1, as shown on Map 3 (Waterfront Access Plan: Parcel Designation) in the Appendix to this Chapter, for the purposes of calculating the total #waterfront public access area# requirements on a "granting lot," as described in Section 142-23 (Floor Regulations in Subarea B2 and B3), #lot area# shall be the combined #lot area# of all "granting lots" and all "receiving lots.

#### 142-62

#### Tip of Manhattan, Subdistrict B

In Tip of Manhattan Subdistrict B, for Parcels 1, 2 & 3, as shown on Map 3 (Waterfront Access Plan: Parcel Designation) in the Appendix to this Chapter, the following regulations shall apply.

Applicability of #waterfront public access area requirements# to <u>Use Group 16</u>

In Subarea B1, as shown on Map 1, #developments# of #buildings# containing exclusively commercial or public utility vehicle storage, including #accessory# fuel pumps, as listed in Use Group 16C, shall be exempted from #waterfront public access area# requirements#.

- #Shore public walkways#
  - <u>(1)</u> the minimum width of a #shore public walkway# set forth in Section 62-53 (Shore Public Walkways) shall be reduced to 20
  - the minimum width of the screening buffer shall be five feet;
  - on Parcel 1, no #shore public walkway# shall be required.
- #Upland connections# (c)

On Parcel 2/3, #upland connections# shall be provided along the shared boundary between Parcels 1 and Parcel 2/3, and within 100 feet south of the prolongation of the southerly #street line# of West 219th Street.

- #Supplemental public access areas#
  - on Parcel 1, #supplemental public access area# shall be bounded by Ninth Avenue to the west, the shared boundary of Parcels 1 and 2 to the south, and the stabilized shore to the east. Section 62-571 (Location and area requirements for supplemental public access areas) shall not apply to such #supplemental public access area#;
  - on Parcel 2/3, #supplemental public access area# shall be located at the intersection of the #upland connection# and the #shore public walkway#. Section 62-571 shall be modified to allow the longest side of such #supplemental public access area# to adjoin the #upland connection# provided that the maximum depth measured perpendicular to the #upland connection# does not exceed 1.5 times the width measured parallel to the #upland connection#.

**#Visual corridors#** 

#Visual corridors# shall be provided at three locations as shown on Map 5 (Waterfront Access Plan: Visual Corridors) in the Appendix to

- within the prolongation of the #street lines# of West 220th <u>(1)</u> Street:
- (2)within the prolongation of the #street lines# of Ninth Avenue;
- <u>(3)</u> within the area between the prolongation of the centerline of West 218th Street and a line parallel to and 50 feet north of such centerline. In the event that such #visual corridor abuts# an open area with a minimum depth of 20 feet along the entire length of such #visual corridor#, and an easement for such open area has been recorded against the property, the minimum dimension of a #visual corridor# set forth in 62-512 (Dimensions of visual corridors) may be reduced to 30 feet.

#### 142-63

Sherman Creek Subdistrict A
In the Sherman Creek Subdistrict A, Parcels 4, 5, 6, 7 and 8, as shown on
Map 3 (Waterfront Access Plan: Parcel Designation) in the Appendix to
this Chapter, the following regulations shall apply.

- (a) #Shore public walkways#
  - #Waterfront zoning lots# that have a #shoreline# measuring more than 100 feet shall provide a #shore public walkway# as required by Section 62-53 (Requirements for Shore Public <u>Walkways)</u>.
  - #Zoning lots# within or partially within 40 feet of the #shoreline# that do not #abut# the #shoreline#, or that contain a #shoreline# measuring 100 feet or less shall provide either:
    - a #shore public walkway#, located partly on the #zoning lot# and partly on an adjoining #waterfront zoning lot#; or
    - a #shore public walkway# on any portion of the #zoning lot# within 40 feet of the #shoreline#. Such #shore public walkway# shall have a minimum width of 14 feet, and its pedestrian circulation path shall connect to and provide access from adjoining public #streets#, parks or public places. Such #shore public walkway# shall extend beyond 40 feet of the #shoreline# as necessary to satisfy the minimum dimensional requirements, but the total area of the #shore public walkway# need not exceed an area equivalent to that portion of the #zoning lot# within 40 feet of the #shoreline#. The provisions of Section 62-62 (Design Requirements for Shore Public Walkways and Supplemental Public Access Areas) shall be modified to allow the circulation path to have a minimum width of 10 feet and to be located entirely beyond 10 feet from the #shoreline#. In addition, for Parcels 5, 6 or 7, the planting requirements set forth in Paragraph (c)(1) of Section 62-62 need not apply.

Where the #zoning lot# does not include the #shoreline#, the design of the #shore public walkway# shall be compatible with the future improvement of public access areas on the land between the #zoning lot# and the #shoreline#.

- The primary circulation path required, pursuant to Section 62-62 shall be provided at a minimum elevation of 7.5 feet above the #shoreline#, except that such requirement need not include portions of a circulation path that slope downward to meet the elevation of an existing publicly accessible sidewalk.
- #Supplemental public access areas#

On Parcel 4, no #supplemental public access area# shall be required.

#### Special Regulations on Parcel 4

 $\underline{Section~62\text{-}811~(Waterfront~public~access~and~visual~corridors)~shall}$ not apply to Parcel 4, as shown on Map 3 (Waterfront Access Plan: Parcel Designation) in the Appendix to this Chapter. In lieu thereof, the following regulations shall apply. Required Certification

No excavation or building permit shall be issued for any #development# on Parcel 4 until the Chairperson of the City Planning Commission has certified to the Department of Buildings, that:

- a site plan has been submitted showing compliance with the provisions of Sections 62-50 (GENERAL REQUIREMENTS FOR VISUAL CORRIDORS AND WATERFRONT PUBLIC ACCESS AREAS) and 62-60 (DESIGN REQUIREMENTS FOR WATERFRONT PUBLIC ACCESS AREAS) as modified by Section 142-60 (INWOOD WATERFRONT ACCESS PLAN);
- the Chairperson has certified that an easement, the requirements for which shall be determined in consultation

with the Department of Transportation, has been provided to enlarge the adjoining mapped #streets#, an instrument creating such easement has been recorded in the Office of the City Register, and a certified copy of such easement has been submitted to the Department of City Planning; and

(3) an acceptable restrictive declaration is executed and filed, pursuant to Section 62-74 (Requirements for Recordation).

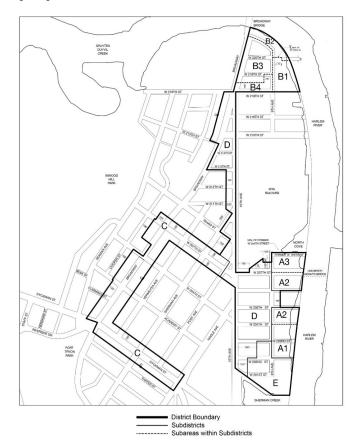
#### (b) Buildout of Adjoining #Streets#

No certificate of occupancy for any #development# on Parcel 4 shall be issued until the Department of Buildings has been furnished with a certification by the Department of Transportation that adjoining mapped #streets# have been built out to Department of Transportation standards.

Within 45 days of receipt of a complete application, the Chairperson shall either certify that the proposed #development# complies with the requirements of this Section or disapprove such application, citing the nature of any failure to comply. Failure to certify or disapprove such application within the 45 day period will release the Department of Buildings or the Department of Business Services from any obligation to withhold the excavation or building permit and authorize such agency to determine compliance with the provisions of this Section.

#### APPENDIX Special Inwood District Plan

Map 1. Special Inwood District – Subdistricts and Subareas



**Subdistricts and Subareas:** 

A - Sherman Creek Subdistrict A

Subarea A1 Subarea A2 Subarea A3

B - Tip of Manhattan Subdistrict B

Subarea B1 Subarea B2

Subarea B3

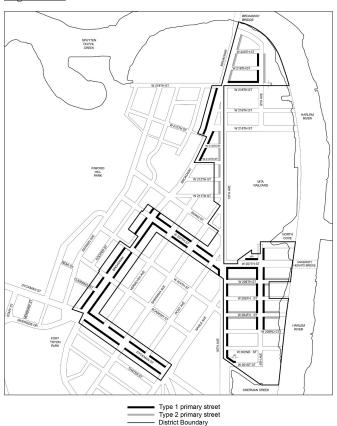
Subarea B4

C - Commercial "U" Subdistrict C

D - Upland Area Subdistrict D

E - Infrastructure Zone Subdistrict E

Map 2. Special Inwood District – Ground Floor Use and Curb Cut Regulations



Map 3. Waterfront Access Plan: Parcel Designation

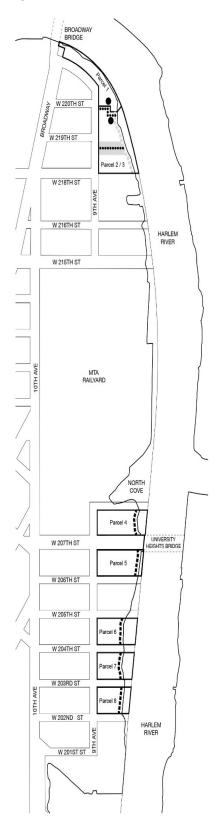


#### Parcel Designation

--- WAP boundary

Parcel line
2185/1, 10 Tax Block / Lot Numbers

Map 4. Waterfront Access Plan: Public Access Areas



#### **Public Access Areas**

— Parcel line

Shore Public Walkway - 20-ft minimum required

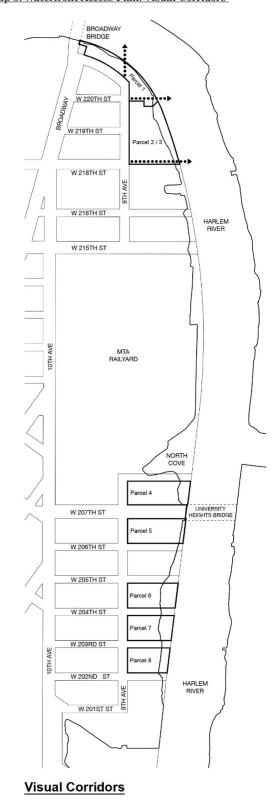
Shore Public Walkway - 40-ft minimum required, or as modified by Section 142-63(a)

Supplemental Public Access Area

•••••• Upland Connection (Designated Location)

Upland Connection (Flexible Zone)

Map 5. Waterfront Access Plan: Visual Corridors



---- Parcel line

····· Visual Corridor

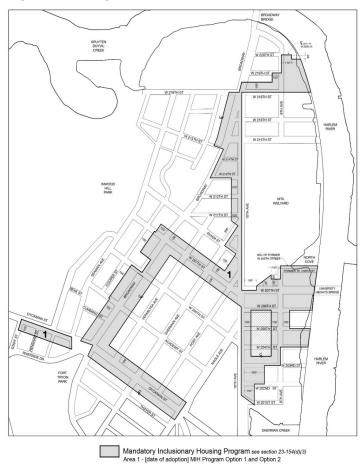
#### APPENDIX F

**Inclusionary Housing Designated Areas and Mandatory Inclusionary Housing Areas** 

#### MANHATTAN

\* \* \*

Manhattan Community District 12 Map 1 – (date of adoption)



Portion of Community District 12, Manhattan

\* \* \*

Excluded Area

No. 4

CD 12 N 180205(A) ZRM

IN THE MATTER OF an application submitted by the New York City Economic Development Corporation, pursuant to Section 201 of the New York City Charter, for an amendment of the Zoning Resolution of the City of New York establishing the Special Inwood District (Article XIV, Chapter 2), and modifying related Sections, including Appendix F, for the purpose of establishing a Mandatory Inclusionary Housing area.

Matter <u>underlined</u> is new, to be added; Matter <del>struck out</del> is to be deleted;

Matter within # # is defined in Section 12-10;

\* \* indicates where unchanged text appears in the Zoning Resolution

#### ARTICLE I - GENERAL PROVISIONS

Chapter 1 - Title, Establishments of Controls and Interpretations of Regulations

11-122

Districts established

Establishment of the Special Hunts Point District

In order to carry out the special purposes of this Resolution as set forth in Article X, Chapter 8, the #Special Hunts Point District# is hereby established.

Establishment of the Special Inwood District

In order to carry out the special purposes of this Resolution as set forth in Article XIV, Chapter 2, the #Special Inwood District# is hereby established.

Establishment of Special Limited Commercial District

In order to carry out the special purposes of this Resolution as set forth in Article VIII, Chapter 3, the #Special Limited Commercial District# is hereby established.

\* \* \*

#### Chapter 2 - Construction of Language and Definitions

12-10 DEFINITIONS

\* \* \*

Special Hunts Point District

The "Special Hunts Point District" is a Special Purpose District designated by the letters "HP" in which special regulations set forth in Article X, Chapter 8, apply.

Special Inwood District

The "Special Inwood District" is a Special Purpose District designated by the letters "IN" in which special regulations set forth in Article XIV, Chapter 2, apply.

Special Limited Commercial District

The "Special Limited Commercial District" is a Special Purpose District designated by the letters "LC" in which special regulations set forth in Article VIII, Chapter 3, apply.

#### Chapter 4 - Sidewalk Cafe Regulations

\* \* \*

#### 14-44 Special Zoning Districts Where Certain Sidewalk Cafes Are Permitted

#### ARTICLE II - RESIDENCE DISTRICT REGULATIONS

Chapter 3 - Residential Bulk Regulations in Residence Districts

23-00

#### APPLICABILITY AND GENERAL PURPOSES

23.01

Applicability of This Chapter

\* \* \*

Special regulations applying to #large-scale residential developments# or #residential uses# in #large-scale community facility developments# are set forth in Article VII, Chapter 8.

Special regulations applying only in Special Purpose Districts are set forth in Articles VIII, IX, X, XI, XII  $\frac{1}{2}$  and XIII  $\frac{1}{2}$  and XIV.

23-011 Quality Housing Program

(d) In the districts indicated without a letter suffix, the optional Quality Housing #bulk# regulations permitted as an alternative, pursuant to Paragraph (b) of this Section, shall not apply to:

\* \* \*

(3) Special Purpose Districts

However, such optional Quality Housing #bulk# regulations are permitted as an alternative to apply in the following Special Purpose Districts:

\* \* \*

#Special Grand Concourse Preservation District#;
#Special Inwood District#;

#Special Harlem River Waterfront District#;

Chapter 4 - Bulk Regulations for Community Facilities in Residence Districts

24-00

APPLICABILITY, GENERAL PURPOSES AND DEFINITIONS

#### 24-01 **Applicability of This Chapter**

Special regulations applying to #large-scale community facility developments# or to #community facility uses# in #large-scale residential developments# are set forth in Article VII, Chapter 8.

Special regulations applying only in Special Purpose Districts are set forth in Articles VIII, IX, X, XI, XII and, XIII and XIV.

#### ARTICLE III - COMMERCIAL DISTRICT REGULATIONS

Chapter 3 - Bulk Regulations for Commercial or Community **Facility Buildings in Commercial Districts** 

APPLICABILITY, GENERAL PURPOSES AND DEFINITIONS

**Applicability of This Chapter** 

Special regulations applying to #large-scale residential developments#, #community facility uses# in #large-scale residential developments# or #large-scale community facility developments# are set forth in Article VII, Chapter 8.

Special regulations applying only in Special Purpose Districts are set forth in Articles VIII, IX, X, XI, XII, and XIII and XIV.

\* \* \*

#### Chapter 4 - Bulk Regulations for Residential Buildings in Commercial Districts

#### APPLICABILITY AND DEFINITIONS

**Applicability of This Chapter** 

\* \* \*

Existing #buildings or other structures# that do not comply with one or more of the applicable #bulk# regulations are #noncomplying buildings or other structures# and are subject to the regulations set forth in Article V, Chapter 4.

Special regulations applying only in Special Purpose Districts are set forth in Articles VIII, IX, X, XI, XII, and XIII and XIV.

#### Chapter 5 - Bulk Regulations for Mixed Buildings in **Commercial Districts**

#### APPLICABILITY AND DEFINITIONS

#### **Applicability of This Chapter**

Existing #buildings or other structures# that do not comply with one or more of the applicable #bulk# regulations are #noncomplying buildings or other structures# and are subject to the regulations set forth in Article V, Chapter 4.

Special regulations applying only in Special Purpose Districts are set forth in Articles VIII, IX, X, XI, XII,  $\frac{1}{2}$  and XIV.

#### Chapter 7 - Special Urban Design Regulations

#### **GENERAL PURPOSES**

Special urban design regulations are set forth in this Chapter to improve the quality of the streetscape and to promote a lively and engaging pedestrian experience along commercial streets in various neighborhoods.

The provisions of this Chapter shall apply as follows:

Section 37-30, inclusive, sets forth special streetscape provisions that apply in conjunction with provisions specified in the supplemental use provisions of Article III, Chapter 2, special provisions for certain areas in Article VI, or in Special Purpose Districts in Articles VIII through XIII XIV;

## ARTICLE IV - MANUFACTURING DISTRICT REGULATIONS

Chapter 3 - Bulk Regulations

43-00

APPLICABILITY AND GENERAL PROVISIONS

#### **Applicability of This Chapter**

Special regulations applying to #large-scale community facility developments# are set forth in Article VII, Chapter 8.

Special regulations applying only in Special Purpose Districts are set forth in Articles VIII, IX, X, XI, XII, and XIII and XIV.

#### ARTICLE VI - SPECIAL REGULATIONS APPLICABLE TO **CERTAIN AREAS**

Chapter 2 - Special Regulations Applying in the Waterfront

62-10

#### GENERAL PROVISIONS

#### Applicability of District Regulations

The regulations of this Chapter shall apply in the #Special St. George District# + following Special Purpose Districts except as specifically modified within the North Waterfront Subdistrict Special Purpose District provisions:

#Special Inwood District#

#Special St. George District#.

#### WATERFRONT ACCESS PLANS

**Borough of Manhattan** 

The following Waterfront Access Plans are hereby established within the Borough of Manhattan. All applicable provisions of Article VI, Chapter 2 remain in effect within the areas delineated by such plans, except as expressly set forth otherwise in the plans:

M-1: Inwood, in the #Special Inwood District# as set forth in Section 142-60 (Inwood Waterfront Access Plan)

#### ARTICLE XIV - SPECIAL PURPOSE DISTRICTS

#### Chapter 2 - Special Inwood District

#### **GENERAL PURPOSES**

The "Special Inwood District" established in this Resolution is designed to promote and protect public health, safety and general welfare. These general goals include, among others, the following specific purposes:

- to create a lively and attractive built environment that will provide amenities and services for the use and enjoyment of area residents, workers and visitors:
- to encourage well-designed #development# that complements and enhances the built character of the neighborhood;
- to enhance neighborhood economic diversity by broadening the range of housing choices for residents of varied incomes;
- to maintain and establish physical and visual public access to and along the waterfront;
- $\frac{to\ promote\ the\ pedestrian\ orientation\ of\ ground\ floor\ uses\ in\ appropriate\ locations,\ and\ thus\ safeguard\ a\ traditional\ quality\ of\ and\ the safeguard\ a\ traditional\ quality\ of\ the safeguard\ a\ traditional\ quality\ quality\$ (n) <u>higher density areas of the City;</u>
- to take advantage of the waterfront along the Harlem River, (0) Sherman Creek, and the North Cove and create a public open space network;
- to focus higher-density development in appropriate locations along wide, mixed-use corridors with good access to transit;
- to provide flexibility of architectural design within limits established to assure adequate access of light and air to streets and public access areas, and thus encourage more attractive and economic building forms; and
- to promote the most desirable use of land and development in accordance with the District Plan for the Inwood waterfront, and thus conserve and enhance the value of land and buildings, and thereby protect the City's tax revenues.

#### 142-01 General Provisions

The provisions of this Chapter shall apply within the #Special Inwood District#. The regulations of all other Chapters of this Resolution

are applicable, except as superseded, supplemented or modified by the provisions of this Chapter. In the event of a conflict between the provisions of this Chapter and other regulations of this Resolution, the provisions of this Chapter shall control. However, in #flood zones#, in the event of a conflict between the provisions of this Chapter and the provisions of Article VI, Chapter 4 (Special Regulations Applying in Flood Hazard Areas), the provisions of Article VI, Chapter 4, shall

#### 142-02 District Plan and Maps

The regulations of this Chapter are designed to implement the #Special Inwood District# Plan. The District Plan, including Map 1 (Special Inwood District – Subdistricts and Subareas), Map 2 (Special Inwood District – Ground Floor Use and Curb Cut Regulations) and Map 3 (Special Inwood District - Transit Easement Zones) is set forth in the Appendix to this Chapter and is hereby incorporated as part of this Resolution for the purpose of specifying locations where the special regulations and requirements set forth in this Chapter apply. In order to carry out the purposes and provisions of this Chapter, district maps are located in the Appendix to this Chapter and are hereby incorporated and made an integral part of this Resolution. They are incorporated for the purpose of specifying locations where special regulations and requirements, as set forth in the text of this Chapter, apply.

Map 1. Special Inwood District - Subdistricts and Subareas

Map 2. Special Inwood District – Ground Floor Use and Curb Cut Regulations

Map 3. Special Inwood District - Transit Easement Zones

Map 4. Waterfront Access Plan: Parcel Designation

Map 5. Waterfront Access Plan: Public Access Areas

Map 6. Waterfront Access Plan: Visual Corridors

#### 142-03 Subdistricts and Subareas

In order to carry out the provisions of this Chapter, five subdistricts are established, as follows:

Sherman Creek Subdistrict A

Tip of Manhattan Subdistrict B

Commercial "U" Subdistrict C

Upland Area Subdistrict D

Infrastructure Zone Subdistrict E

In each of these subdistricts, certain special regulations apply which do not apply within the remainder of the #Special Inwood District#.
Within certain subdistricts, subareas are established, as follows:

#### Within Sherman Creek Subdistrict A:

Subarea A1

<u>Subarea A2</u>

Subarea A3

Within Tip of Manhattan Subdistrict B:

Subarea B1

Subarea B2 Subarea B3

Subarea B4

The location and boundaries of subdistricts and subareas are outlined on Map 1 (Special Inwood District - Subdistricts and Subareas) in the Appendix to this Chapter.

#### 142-04 Applicability

### 142-041

#### Applicability of the Quality Housing Program

In the #Special Inwood District#, any #building# containing #residences#, or any #building# containing #long-term care facilities# or philanthropic or non-profit institutions with sleeping accommodations, shall be #developed# or #enlarged# in accordance with the Quality Housing Program and the regulations of Article II, Chapter 8 shall apply. The #bulk# regulations of this Chapter shall be considered the applicable #bulk# regulations for #Quality Housing buildings#.

#### Applicability of the Inclusionary Housing Program

For the purposes of applying the Inclusionary Housing Program provisions set forth in Section 23-154 and 23-90, #Mandatory Inclusionary Housing areas# within the #Special Inwood District# are shown in APPENDIX F of this Resolution.

## Applicability of Article XII, Chapter 3

In M1 Districts paired with a #Residence District#, the special #use#, #bulk# and parking and loading provisions of Article XII, Chapter 3 (Special Mixed Use District) shall apply, except where modified by the provisions of this Chapter, and shall supplement or supersede the provisions of the designated #Residence# or M1 District, as applicable.

## Modification of Use and Bulk Regulations for Zoning Lots Fronting on Former West 208th Street

Where the #lot line# of a #zoning lot# coincides with the former boundary of West 208th Street, as shown on Map 1 in the Appendix to this Chapter, such #lot line# shall be considered a #street line# for the purpose of applying all #use# and #bulk# regulations of this Resolution.

#### **142-06**

#### Development over a Street in Subarea A1

<u> In Subarea A1, as shown on Map 1 (Special Inwood District – </u> Subdistricts and Subareas) in the Appendix to this Chapter, when a volume above a #street#, or portion thereof, has been eliminated, discontinued or closed, such volume may, at the option of an owner of a #zoning lot# adjoining such volume, be considered part of the adjoining #zoning lot#, and a #development# or #enlargement# may be located within such volume that is part of or connected to a #building# on the adjoining #zoning lot# utilizing #floor area# generated by the adjoining #zoning lot#, provided that the #street# below the volume is provided with lighting in accordance with Department of Transportation standards. In no event shall such volume contribute to the amount of #lot area# of any #zoning lot# for the purposes of generating #floor area#.

#### 142-07

#### Shoreline boundary

For the purposes of this Chapter, the #shoreline# shall be as shown on a survey available on the Department of City Planning website

#### Off-street Relocation of Subway Station Entrances

For all #developments# or #enlargements# involving ground floor level construction on a #zoning lot# that is wholly or partially located within a Transit Easement Zone, as shown on Map 3 (Special Inwood District – Transit Easement Zones) in the Appendix to this Chapter, a transit easement volume may be required on such #zoning lot# for public access between the #street# and the adjacent above- or below-grade subway station.

#### (a) Transit Easement

Prior to filing any application with the Department of Buildings rior to filing any application with the Department of Buildings for an excavation permit, foundation permit, new building permit or alteration permit for a #development# or #enlargement#, the owner of the #zoning lot# shall file an application with the Metropolitan Transportation Authority (MTA) and the Chairperson of the City Planning Commission requesting a certification as to whether or not a transit easement volume is required on the #zoning lot#.

Within 60 days of receipt of such application, the MTA and the Chairperson shall jointly certify whether or not a transit easement volume is required on the #zoning lot#. Failure to certify within the 60-day period will release the owner from any obligation to provide a transit easement volume on such #zoning lot#.

When the MTA and the Chairperson indicate that a transit easement volume is required, the MTA shall, in consultation with the owner of the #zoning lot# and the Chairperson, determine the appropriate type of transit easement and reasonable dimensions for such transit easement volume.

The owner shall submit a site plan showing a proposed location of such transit easement volume that would provide access between the #street# and the adjacent subway station and be compatible with the proposed #development# or #enlargement# on the #zoning lot# for joint approval and final certification by the MTA and the Chairperson. The MTA and the Chairperson shall comment on such site plan within 45 days of its receipt and may, within such 45-day period or following its expiration, permit the granting of an excavation permit while the location and size of the transit easement volume is being finalized. Upon joint approval of a site plan by the MTA and the Chairperson, copies of such certification shall be forwarded by the Chairperson to the Department of Buildings.

Legally enforceable instruments, running with the land, creating a transit easement volume, and setting forth the obligations of either the MTA or the owner and developer, their successors and assigns, to design and construct the improvement, shall be executed and recorded in a form acceptable to the MTA and the

Chairperson. The execution and recording of such instruments shall be a precondition to the issuance of any foundation permit, new building permit, or alteration permit by the Department of Buildings allowing such #development# or #enlargement#.

#### (b) Construction and Maintenance

Where a transit easement volume is required, pursuant to this Section, transit access improvements within such volume shall be constructed and maintained either by the MTA or the owner of the #zoning lot# with the #development# or #enlargement#.

- (1) Where such mass transit improvement is constructed and maintained by the owner of the #development # or #enlargement#:
  - (i) a transit access improvement shall be provided in accordance with standards set forth by the MTA;
  - (ii) such improvement shall be accessible to the public at all times, except as otherwise approved by the MTA;
  - (iii) such improvement shall include #signs# to announce accessibility to the public. Such #signs# shall be exempt from the maximum #surface area# of non-#illuminated signs# permitted by Section 32-642 (Non-illuminated signs): and
  - (iv) no temporary certificate of occupancy shall be granted by the Department of Buildings for the #building# until the Chairperson of the City Planning Commission, acting in consultation with the MTA, has certified that the improvement is substantially complete and usable by the public.
- (2) Where such mass transit improvement is constructed and maintained by the MTA:
  - (i) Where the construction of the improvement is not contemporaneous with the construction of the #development# or #enlargement#, any underground walls constructed along the #front lot line# adjacent to a below-grade subway station shall include a knockout panel, not less than 12 feet wide, below #curb level# down to the bottom of the easement. The actual location and size of such knockout panel shall be determined through consultation with the MTA.
  - (ii) Temporary construction access shall be granted to the MTA on portions of the #zoning lot# outside of the transit easement volume, as necessary, to enable construction within and connection to the transit easement volume.
  - (iii) In the event that the MTA has approved of obstructions associated with the #development# or #enlargement# within the transit easement volume, such as building columns or footings, such construction and maintenance shall exclude any such obstructions within the transit easement volume.

#### (c) Additional modifications

Where a transit easement volume is required, pursuant to paragraph (a) of this Section, the Chairperson of the City Planning Commission shall certify the following modifications in conjunction with such transit easement volume certification:

- (1) the edge of the transit easement volume facing the #street# shall be considered a #street wall# for the purposes of applying the #street wall# location provisions set forth in Section 142-40 (SPECIAL HEIGHT AND SETBACK REGULATIONS), inclusive, irrespective of whether such volume is incorporated into a #building#;
- (2) for #zoning lots# adjacent to a below-grade subway station, the maximum height for the #building# set forth in Section 142-40, inclusive, shall be increased by 10 feet, and the maximum number of #stories#, if applicable, shall be increased by one, except where the provisions of Section 142-48 (Special Regulations for Certain Sites in Subdistrict C) are being utilized;
- (3) the floor space contained within any transit easement volume required, pursuant to this Section shall be excluded from the definition of #floor area#; and
- (4) the street frontage of such transit easement volume shall be excluded for the purpose of applying the provisions of Section 142-14 (Ground Floor Level Requirements).

#### (d) Temporary Use

Any easement volume required on a #zoning lot#, pursuant to paragraph (a) of this Section may be temporarily used for any permitted #commercial# or #community facility uses# until such time as required by the MTA for transit access improvements. The floor space allocated to such temporary #uses# within the

transit easement volume shall continue to be exempt from the definition of #floor area# and shall not be included for the purpose of calculating #accessory# off-street parking, bicycle parking, or loading berths.

Improvements or construction of a temporary nature within the easement volume for such temporary #uses# shall be removed by the owner of the #building# or portion of the #zoning lot# within which the easement volume is located prior to the time at which public #use# of the easement area is required, except as otherwise specified by the MTA. A minimum notice of six months in writing shall be given by the MTA to the owner of the #building# or portion of the #zoning lot# in order to vacate the occupants of such temporary #uses#.

#### (e) Termination of an easement volume

In the event that the MTA and the City Planning Commission jointly notify the Department of Buildings and the owner in writing that a transit easement volume is not required on a #zoning lot# in its final construction plans, the restrictions imposed on such #zoning lot# by the provisions of this Section shall lapse, following receipt of notification thereof by the owner, and the owner shall have the right to record an instrument reciting the consent of the MTA to the extinguishment of the easement volume.

On any #zoning lot# which has been #developed# or #enlarged# in accordance with the provisions of this Section and on which termination of transit easement has been certified, pursuant to this paragraph, any floor space in a previously required transit easement volume shall continue to be exempt from the definition of #floor area# and shall not be included for the purpose of calculating requirements for #accessory# off-street parking. bicycle parking or loading berths. However, where such previously required volume is located within a #building#, the ground floor space shall be subject to the provisions of Section 142-14.

#### 142-10 SPECIAL USE REGULATIONS

The underlying #use# regulations are modified by the provisions of this Section, inclusive. In M1-4/R7A and M1-4/R9A Districts, the #use# regulations of Article XII, Chapter 3 of the #Special Mixed Use District# shall apply, except where modified by the provisions of this Section.

#### 142-11 Permitted Uses

#Physical culture or health establishments# shall be permitted asof-right in C2-4, C4-4D, C4-5D, C6-2, M1-4 and M1-5 Districts. For the purposes of applying the underlying regulations to such #use#, a #physical culture or health establishment# shall be considered a Use Group 9 #use# and shall be within parking requirement category B.

In Subarea B1, as shown on Map 1 (Special Inwood District — Subdistricts and Subareas) in the Appendix to this Chapter, commercial or public utility vehicle storage, open or enclosed, including #accessory# motor fuel pumps, as listed in Use Group 16C, shall be a permitted #use#.

In Subareas B2 and B3, as shown on Map 1, all #uses# listed in Use Groups 3 and 4 shall be permitted #uses#, and Use Group 6A food stores, including supermarkets, grocery stores, or delicatessen stores, shall not be limited to #floor area# per establishment.

### Special provisions for transient hotels

The #development# or #enlargement# of a #building# containing a #transient hotel#, as listed in Section 32-14 (Use Group 5), or the #conversion# or change of #use# within an existing #building# to a #transient hotel#, shall only be allowed in C2 Districts, subject to the locational criteria set forth in the double-asterisked footnote of Use Group 5 in Section 32-14, and in C4, C6 or M1 Districts:

- (c) upon certification by the Chairperson of the City Planning
  Commission to the Commissioner of Buildings that the residential
  development goal, as set forth in this Section, has been met, or
- (d) where such residential development goal has not been met, by special permit by the City Planning Commission. To permit such a #transient hotel#, the Commission shall find that:
  - (3) sufficient sites are available in the area to meet the residential development goal; or
  - (4) a harmonious mix of #residential# and non-#residential# uses has been established in the area, and the #transient hotel# is consistent with the character of the surrounding area.

The Commission may prescribe additional conditions and safeguards to minimize adverse effects on the character of the surrounding area.

For the purpose of applying the provisions of this Section, the residential development goal shall be met when at least 3,860 #dwelling units# within the #Special Inwood District# have received temporary or final certificates of occupancy subsequent to [date of adoption].

#### 142-113

#### Regulations for manufacturing uses in Subareas B2 and B3

In Subareas B2 and B3, as shown on Map 1 (Special Inwood District – Subdistricts and Subareas) in the Appendix to this Chapter, the #manufacturing uses# permitted in M1 Districts shall be subject to the modifications set forth in Section 123-22 (Modification of Use Groups 16, 17 and 18), inclusive.

#### 142-12 Location of Uses

In C2 Districts mapped within R7 or R8 Districts, for #buildings#constructed after [date of adoption], the underlying provisions of Section 32-421 (Limitation on floors occupied by commercial uses) shall be modified to permit #commercial uses# listed in Use Groups 6, 7, 8, 9 or 14 on the second #story# of a #building# occupied on one or more of its upper #stories# by #residential uses# or by #community facility uses#, and provided no #commercial uses# are located directly over any #dwelling units#.

Within the portion of the C2-4 District mapped within an R8A District and the portion of the C2-4 District mapped within an R9A District, where located east of Tenth Avenue, south of West 207th Street, west of Ninth Avenue and north of West 206th Street, the underlying provisions of Section 32-421 (Limitation on floors occupied by commercial uses) shall be inapplicable. In lieu thereof, Section 32-422 (Location of floors occupied by commercial uses) shall apply.

In C4 or C6 Districts, the underlying provisions of Section 32-422 (Location of floors occupied by commercial uses) shall be modified for #mixed buildings# to permit #dwelling units# on the same #story# as a #commercial use# provided no access exists between such #uses# at any level containing #dwelling units#, and provided no #commercial uses# are located directly over any #dwelling units#. However, such #commercial uses# may be located over #dwelling units# by authorization of the City Planning Commission upon a finding that sufficient separation of #residential uses# from #commercial uses# exists within the #building#.

In Subareas A1, B2 and B3, as shown on Map 1 (Special Inwood District – Subdistricts and Subareas) in the Appendix to this Chapter, no #uses# listed in Use Group 6A, 6C or 10A shall be permitted above the ground floor level.

#### 142-13 Enclosure Requirements in Subdistrict E

In Subdistrict E, #commercial# and #manufacturing# activities and storage #uses# shall not be subject to the provisions of Section 42-41 (Enclosure of Commercial and Manufacturing Activities) or Section 42-42 (Enclosure or Screening of Storage).

#### 142-14 Ground Floor Level Requirements

For the purposes of applying the special #ground floor level# streetscape provisions set forth in Section 37-30 to this Chapter, any portion of a #ground floor level street# frontage along #streets# designated on Map 2 (Ground Floor Use and Curb Cut Regulations) in the Appendix to this Chapter shall be considered #primary street frontages#, and shall consist of Type 1, Type 2 and Type 3 #primary street frontages#. A #ground floor level street# frontage along any other #street# shall be considered a #secondary street frontage#. For the purposes of this Section, defined terms shall include those in Sections 12-10 and 37-311.

The provisions of this Section shall apply to #developments# or #ground floor level enlargements#.

#### (d) Along #primary street frontages#

#### (3) Type 1 #primary street frontages#

For #buildings#, or portions thereof, with Type 1 #primary street frontage#, #uses# on the #ground floor level#, to the minimum depth set forth in Section 37-32 (Ground Floor Depth Requirements for Certain Uses), shall be limited to non-#residential uses#, except for Type 1 lobbies and entrances and exits to #accessory# parking spaces provided in accordance with the applicable provisions of Section 37-33 (Maximum Width of Certain Uses). Group parking facilities located on the #ground floor level# shall be wrapped by #floor area# in accordance with the provisions of paragraph (a) of Section 37-35 (Parking Wrap and Screening Requirements). #Ground floor level street walls# shall be glazed in accordance with the provisions set forth in Section 37-34 (Minimum Transparency Requirements), except that in M1 Districts in Subdistrict B, where the #ground floor level# is occupied by #uses# in Use Groups 16, 17 or 18, up to 50

percent of the #ground floor level street wall# width may be exempt from such regulations.

#### (4) Type 2 #primary street frontages#

For #buildings#, or portions thereof, with Type 2 #primary street frontage#, all #uses# permitted by the underlying district shall be permitted on the #ground floor level#, provided that group parking facilities located on the #ground floor level# shall be wrapped by #floor area# in accordance with the provisions of Paragraph (a) of Section 37-35.

#### (5) Type 3 #primary street frontages#

For #buildings#, or portions thereof, with Type 3 #primary street frontage#, #uses# on the #ground floor level# shall comply with the regulations applicable to Type 1 #primary street frontages#. In addition, the following regulations shall apply to the #ground floor level# to a depth of 30 feet from the #street line#:

- (i) an aggregate width equal to at least 50 percent of a #building's street wall# shall be occupied by #commercial uses# listed in Use Groups 5, 6A, 6C excluding banks and loan offices, 7B, 8A, 8B, 9A, 10 or 12; and
- (ii) the maximum #street wall# width of a bank or loan office, as listed in Use Group 6C, shall not exceed 25 feet.

However, in Subarea A1 or B1, as shown on Map 1, for #buildings# containing predominantly commercial or public utility vehicle storage, including #accessory# fuel pumps, as listed in Use Group 16C, the screening provisions of Paragraph (b) of Section 37-35 may be utilized as an alternative to such wrapping requirement and any transparency requirements need not apply.

#### (e) Along #secondary street frontages#

For #buildings#, or portions thereof, with #secondary street frontage#, all #uses# permitted by the underlying district shall be permitted on the #ground floor level#, provided that any off-street parking spaces on the #ground floor level# shall be wrapped or screened in accordance with Section 37-35. Entrances and exits to accessory parking facilities shall be subject to the provisions of Paragraph (b) of Section 37-33.

#### (f) For blank walls

In #Commercial Districts# or #Manufacturing Districts#, any #street wall# width exceeding 50 feet with no transparent elements on the #ground floor level# shall provide planting or wall treatment in accordance with the provisions of Section 142-141 (Special Streetscape Provisions for Blank Walls).

The level of the finished floor of such ground floor shall be located not higher than five feet above nor lower than five feet below the as-built level of the adjoining #street#.

In C4-5D Districts, and in C2 Districts mapped within R7D Districts, the provisions of Section 32-434 (Ground floor use in C4-5D and C6-3D Districts and in certain C2 Districts) shall not apply. In lieu thereof, the provisions of this Section shall apply.

#### <u> 142-141</u> Special Streetscape Provisions for Blank Walls

Where visual mitigation elements are required on a blank wall along the #ground floor level street wall#, pursuant to the provisions of Section 142-14 (Ground Floor Level Requirements), at least 75 percent of the linear footage of any such blank wall shall be treated by any of the following visual mitigation elements, or both.

#### (a) Planting

When planting is provided as a visual mitigation element, any combination of perennials, annuals, decorative grasses or shrubs shall be provided in planting beds, raised planting beds or planter boxes in front of the #street wall#. Each foot in width of a planting bed, raised planting bed or planter box, as measured parallel to the #street wall#, shall satisfy one linear foot of frontage mitigation requirement. Such planting bed shall extend to a depth of at least three feet, inclusive of any structure containing the planted material. Any individual planted area shall have a width of at least five feet, and the height of such planting, inclusive of any structure containing the planted materials, shall be at least three feet.

At least 25 percent of such #street wall# width shall be planted in accordance with the provisions of this paragraph.

#### (b) Wall treatment

When a wall treatment is provided as a visual mitigation element, permitted signs, graphic or sculptural art, rustication, decorative screening or latticework, or living plant material, shall be provided along the #street wall#. Each linear foot of wall treatment shall constitute one linear foot of frontage mitigation requirement. Such wall treatment shall extend to a height of at

least 10 feet, as measured from the level of the adjoining sidewalk or grade, and have a minimum width of 10 feet, as measured parallel to the #street wall#.

#### 142-20 SPECIAL FLOOR AREA REGULATIONS

The underlying #floor area# regulations are modified by the provisions of this Section, inclusive.

#### 142-21

#### Floor Area Regulations on Waterfront Blocks

On #waterfront blocks#, the provisions of Section 62-31 (Bulk Computations on Waterfront Zoning Lots) shall be modified so that #lot area# that is seaward of the #shoreline# shall not be included for the purpose of determining allowable #floor area# or to satisfy any other #bulk# regulation.

#### 142-22

#### Floor Area Regulations in Subareas A2, A3 and B1

In Subareas A2, A3 and B1, as shown on Map 1 (Special Inwood District – Subdistricts and Subareas) in the Appendix to this Chapter, the #floor area# regulations shall be modified as follows:

For #zoning lots# without a #shoreline#, or for #zoning lots# with a #shoreline# length of 100 feet or less, the maximum #residential floor area ratio# shall be 4.6. For #zoning lots# with a #shoreline# length of more than 100 feet, the maximum #residential floor area ratio# shall be as set forth in Paragraph (d) of Section 23-154 (Inclusionary Housing) for the particular district.

For #zoning lots# that are divided by zoning district boundary lines, #floor area# may be distributed within a #zoning lot# without regard to zoning district boundary lines.

#Accessory# parking located below a height of 33 feet shall be exempt from the definition of #floor area#.

#### 142-23

#### Floor Area Regulations in Subarea B2 and B3

In Subarea B2, as shown on Map 1 (Special Inwood District – Subdistricts and Subareas) in the Appendix to this Chapter, all permitted #uses# shall have a permitted #floor area ratio# of 2.0. In Subarea B3, as shown on Map 1, the base #floor area ratio# shall be 5.0, and may be increased only in accordance with the provisions of this Section.

The Chairperson of the City Planning Commission shall allow, by certification, a transfer of #floor area# from a #zoning lot# located in Subarea B2 to a #zoning lot# located in Subarea B3 provided that the provisions of this Section are met. For the purpose of this Section, a "granting lot" shall mean a #zoning lot# within Subarea B2 that transfers #floor area#, pursuant to this Section, and a "receiving lot" shall mean a #zoning lot# within Subarea B3 that receives additional #floor area#, pursuant to this Section.

Such certification for a transfer of #floor area# shall be subject to the following conditions:

- (a) the maximum amount of #floor area# that may be transferred from a granting lot shall be based on a #floor area ratio# of 2.0, less the total #floor area# of all existing #buildings# on the granting lot and any previously transferred #floor area#;
- (b) each transfer, once completed, shall irrevocably reduce the amount of #floor area# that may be #developed# or #enlarged# on the granting lot by the amount of #floor area# transferred;
- (c) for #developments# or #enlargements#, which in the aggregate for both the granting lot and the receiving lot, involve an increase in the #floor area# of more than 20,000 square feet of the amount existing on [date of adoption], a waterfront certification, pursuant to Section 62-811 (Waterfront public access and visual corridors) has been granted; and
- (d) prior to the issuance of a building permit, as set forth in this Section, the owners of the granting lot and the receiving lot shall submit to the Chairperson a copy of the transfer instrument legally sufficient in both form and content to effect such a transfer. Notice of the restrictions upon further #development# or #enlargement# of the granting lot and the receiving lot shall be filed by the owners of the respective lots in the Office of the Register of the City of New York (County of New York). Proof of recordation shall be submitted to the Chairperson.

Both the transfer instrument and the notices of restrictions shall specify the total amount of #floor area# transferred and shall specify, by #block# and lot numbers, the granting lot and the receiving lot that are a party to such transfer.

An application filed with the Chairperson for certification, pursuant to this Section shall be made jointly by the owners of the granting lot and the receiving lot, and shall include site plans and zoning calculations for the granting lot and receiving lot showing the additional #floor

area# associated with the transfer, and any such other information as may be required by the Chairperson.

The Chairperson shall certify to the Department of Buildings that a #development# is in compliance with the provisions of this Section only after the transfer instrument and notice of restrictions required by this Section have been executed and recorded with proof of recordation provided to the Chairperson. Such certification shall be a precondition to the filing for or issuing of any building permit allowing more than the basic maximum #floor area ratio# for such #development#.

A separate application shall be filed for each transfer of #floor area# to any #zoning lot#, pursuant to this Section.

#### <u>142-24</u>

#### Floor Area Regulations in Subdistrict D

For #zoning lots# that are located partially in a #Commercial District# mapped within an R8A District and partially in a #Commercial District# mapped within an R9A District, #residential floor area# may transfer across the zoning district boundary from the #Commercial District# mapped within an R8A District to the #Commercial District# mapped within an R9A District.

#### 142 - 25

#### Special Commercial and Community Facility Floor Area Regulations in Subdistricts C and D

Within Subdistricts C and D, the maximum #floor area ratio# permitted for #commercial# and #community facility uses# shall be modified as follows:

#### (a) Within Subdistrict C

- (1) within the C4-4D District mapped around the intersection of Broadway and 207th Street, the maximum #community facility floor area ratio# shall be 4.2;
- (2) within the portion of the C4-4D District mapped around the intersection of Broadway and Dyckman Street that is west of Broadway, the maximum #community facility floor area ratio# and #commercial floor area ratio# shall be 4.2; and
- (3) within the portion of the C4-4D District mapped around the intersection of Broadway and Dyckman Street that is east of Broadway and that is within 100 feet of Dyckman Street, the maximum #community facility floor area ratio# and #commercial floor area ratio# shall be 4.2.

#### (b) Within Subdistrict D

- (1) within the C2-4 District mapped within an R7D District to the west of Broadway, the maximum #community facility floor area ratio# shall be 4.0;
- (2) within the C4-4D Districts mapped to the west of Tenth Avenue, the maximum #community facility floor area ratio# and #commercial floor area ratio# shall be 4.2; and
- (3) within the portion of the C2-4 District mapped within an R8A District or the portion of the C2-4 District mapped within an R9A District, where located east of Tenth Avenue, south of West 207th Street, west of Ninth Avenue and north of West 206th Street, the #commercial floor area ratio# shall be 3.5.

#### 142-30 SPECIAL YARD REGULATIONS

The underlying #yard# regulations are modified by the provisions of this Section

In M1-4/R7A and M1-4/R9A Districts in Subareas A1 and B3 as shown on Map 1 (Special Inwood District – Subdistricts and Subareas) in the Appendix to this Chapter, and in the portion of the C2-4 District mapped within an R8A District or the portion of the C2-4 District mapped within an R9A District, where located east of Tenth Avenue, south of West 207th Street, west of Ninth Avenue, and north of West 206th Street, no #rear yard equivalents# are required for #through lots# or #through lot# portions of a #zoning lot#.

In Subdistrict D, no #rear yard# is required along any portion of a #rear lot line# that is coincident with a #lot line# of the rail yard for the Metropolitan Transportation Authority located east of Tenth Avenue between West 207th Street and West 215th Street.

A #waterfront yard#, as defined in Section 62-11 (Definitions), shall be provided on any portion of a #zoning lot# located within 40 feet of the #shoreline#. Any other #yard# regulations shall be inapplicable within such portion of a #zoning lot#.

#### 142-40 SPECIAL HEIGHT AND SETBACK REGULATIONS

In Subareas A1 and B2, and in Subdistrict E, as shown on Map 1 (Special Inwood District – Subdistricts and Subareas) in the Appendix to this Chapter, the height and setback regulations of the underlying districts shall apply.

In Subareas A2, A3, B1, B3 and B4, the height and setback regulations of the underlying district regulations are modified by Sections 142-41 through 142-47 shall apply, and all heights shall be measured from the #base plane#.

In Subdistricts C and D, the height and setback regulations of the underlying district regulations are modified by Sections 142-48 (Special Regulations for Certain Sites in Subdistrict C) and 142-49 (Height and Setback for Certain Sites in Subdistricts C and D), as applicable.

#### 142 - 41

#### Permitted Obstructions in Subareas A2, A3, B1, B3 and B4

In Subareas A2, A3, B1, B3 and B4, as shown on Map 1 (Special Inwood District — Subdistricts and Subareas) in the Appendix to this Chapter, the provisions of Section 33-42 (Permitted Obstructions) shall apply to all #buildings#. In addition, along all #street# frontages, dormers may penetrate a maximum base height in accordance with the provisions of Paragraph (c)(1) of Section 23-621 (Permitted obstructions in certain districts), and balconies shall be permitted in conjunction with #residential uses# as set forth in Section 23-132 (Balconies in R6 through R10 Districts).

#### 142-42

#### Height and Setback for Zoning Lots in Subareas A2, A3 and B1 With 100 Feet or Less of Shoreline

In Subareas A2, A3 and B1, as shown on Map 1 (Special Inwood District – Subdistricts and Subareas) in the Appendix to this Chapter, for #zoning lots# that do not have a #shoreline# or that have a #shoreline# with a length of 100 feet or less, the height and setback regulations for R7A Districts set forth in Sections 23-662 (Maximum height of buildings and setback regulations) and 23-664 (Modified height and setback regulations for certain Inclusionary Housing buildings or affordable independent residences for seniors), as applicable, shall apply.

The #street wall# location requirements of Paragraph (b) of Section 35-651 shall apply to #street# frontages along and within 50 feet of Ninth Avenue, and the #street wall# requirements of paragraphs (a)(1) and (2) of Section 35-651 shall apply along all other #street# frontages of the #zoning lot#. The #street wall# articulation provisions of Paragraph (e) of Section 35-651 shall apply along all #street# frontages.

#### 142-43

#### Height and Setback for Zoning Lots in Subarea A2 With More Than 100 Feet of Shoreline

In Subarea A2, as shown on Map 1 (Special Inwood District — Subdistricts and Subareas) in the Appendix to this Chapter, for #zoning lots# that have a #shoreline# with a length of more than 100 feet, the following height and setback regulations shall apply:

#### (f) #Street wall# location

The #street wall# location requirements of Paragraph (b) of Section 35-651 shall apply to #street# frontages along and within 50 feet of Ninth Avenue, and the #street wall# requirements of Paragraphs (a)(1) and (2) of Section 35-651 shall apply along all other #street# frontages of the #zoning lot#. For the purposes of applying such regulations, all #street walls# shall extend to at least the minimum base height set forth in Paragraph (b) of this Section, or the height of the #building#, whichever is less. The #street wall# articulation provisions of Paragraph (e) of Section 35-651 shall apply along all #street# frontages.

#### (g) Base height and setbacks

The minimum base height shall be 60 feet on all #street# frontages. Within R9A Districts, or C1 or C2 Districts mapped within R9A Districts, the maximum base height shall be 105 feet. Within R8 Districts, or C1 or C2 Districts mapped within R8 Districts, the maximum base height before setback shall be 105 feet if the #building's# maximum overall height does not exceed 155 feet, or 85 feet if a #building# is developed with a tower in accordance with the regulations of Paragraph (e) of this Section.

At a height not lower than the minimum base height nor higher than the maximum base height specified for the applicable district, a setback with a minimum depth of 10 feet shall be provided from the #street wall# of the base. The provisions of Paragraphs (c)(2) through (c)(4) of Section 23-662 (Maximum height of buildings and setback regulations) shall apply to such setbacks.

#### (h) Within 70 feet of the #shoreline#

Within 70 feet of the #shoreline#, the height of a #building# along 30 percent of the length of a #zoning lot#, as measured parallel to Ninth Avenue, shall be limited to a maximum height of 30 feet, and the height along the remaining 70 percent may rise to a maximum height of 85 feet.

(i) Maximum #building# height

The maximum #building# height shall be 155 feet, except where towers are provided in accordance with Paragraph (e) of this Section.

(j) Optional tower regulations

For #zoning lots# that have a #lot area# of more than one acre, a "tower" shall be permitted above a height of 125 feet, provided that:

- (6) the gross area of any #story# shall not exceed 9,000 square feet, except that any dormers provided within the setback area shall not be included in such gross area;
- (7) the gross area of any #story# above 205 feet shall not exceed 90 percent of the gross area of the highest #story# that is located entirely below a height of 205 feet;
- (8) no portion of such tower shall be located within 80 feet of the #shoreline#;
- (9) the width of such tower shall not exceed 100 feet, as measured parallel to Ninth Avenue. Such width shall be measured in plan and shall include the total width of the combined #lot coverage# of all #stories# above 125 feet; and
- (10) The maximum height of such tower shall not exceed 245 feet.

  #Zoning lots# with a #lot area# in excess of 1.5 acres may contain a second tower, provided that the heights of the two towers differ by at least 50 feet from each other, and provided that the combined width of the towers does not exceed 140 feet, as measured parallel to Ninth Avenue. Such width shall be measured in plan and shall include the total width of the combined #lot coverage# of all #stories# above 125 feet.

#### 142-44 Height and Setback for Zoning Lots in Subarea A3 With More Than 100 Feet of Shoreline

In Subarea A3, as shown on Map 1 (Special Inwood District – Subdistricts and Subareas) in the Appendix to this Chapter, for #zoning lots# that have a #shoreline# with a length of more than 100 feet, the height and setback regulations of this Section shall apply:

(e) Base along West 207th Street and Ninth Avenue

Along the West 207th Street and Ninth Avenue frontages, all #buildings# shall have a minimum base height of 60 feet, or the height of the #building#, whichever is less, and a maximum base height of 105 feet. The #street wall# location requirements of Paragraph (a)(1) and (2) of Section 35-651 shall apply along both #streets#. The boundary of any easement required for a #street# or sidewalk widening, pursuant to Section 142-64 shall be considered the #street line# for the purpose of this Section.

At a height not lower than the minimum base height nor higher than the maximum base height, a setback with a minimum depth of 10 feet shall be provided from the #street wall# of the base.

The provisions of Paragraphs (c)(2) through (c)(4) of Section 23-662 (Maximum height of buildings and setback regulations) shall apply to such setbacks.

(f) Within 70 feet of the #shoreline#

Within 70 feet of the #shoreline#, the maximum #building# height shall be 85 feet.

(g) Within 30 feet of former West 208th Street

Within 30 feet of Former West 208th Street, as shown on Map 1 in the Appendix to this Chapter, the height of a #building# along 30 percent of the length of a #zoning lot#, as measured along the former extent of West 208th Street, shall not exceed 30 feet, and the height of the remaining 70 percent may rise to a maximum height of 85 feet.

(h) Maximum #building# height

Within the portion of the #zoning lot# that is beyond 100 feet of West 207th Street, the maximum #building# height shall be limited to 145 feet. Within the portion of the #zoning lot# that is within 100 feet of West 207th Street, the maximum #building# height shall be 175 feet, except where towers are provided in accordance with Paragraph (e) of this Section.

(f) Optional tower regulations

For #zoning lots# that have a #lot area# of more than one acre, a "tower" shall be permitted above a height of 175 feet within the portion of the #zoning lot# that is within 100 feet of West 207<sup>th</sup> Street, provided that:

- (4) the gross area of any #story# shall not exceed 10,000 square feet, except that any dormers provided within the setback area shall not be included in such gross area;
- (5) the gross area of any #story# above 255 feet shall not exceed 90 percent of the gross area of the highest #story# that is located entirely below a height of 255 feet; and
- 6) The maximum height of such tower shall not exceed 295 feet.

#### <u>142-45</u> <u>Height and Setback for Zoning Lots in Subarea B1 With More</u> <u>Than 100 Feet of Shoreline</u>

In Subarea B1, as shown on Map 1 (Special Inwood District — Subdistricts and Subareas) in the Appendix to this Chapter, for #zoning lots# that have a #shoreline# with a length of more than 100 feet, the height and setback regulations of Section 142-43 (Height and Setback for Sites in Subarea A2 With More Than 100 Feet of Shoreline) shall apply, except that paragraph (e) of such Section shall be modified to allow the gross area of any #story# in a tower to be up to 10,000 square feet and to rise to a height of 265 feet, provided that the gross area of any #story# above 225 feet shall not exceed 90 percent of the highest #story# that is located entirely below 225 feet. The #visual corridor# located between a line parallel to and 20 feet south of the prolongation of the centerline of West 218th Street and a line parallel to and 30 feet north of such centerline established by Section 142-60 (INWOOD WATERFRONT ACCESS PLAN) shall be treated as a narrow #street line# for the purposes of applying all height and setback regulations.

#### 142-46 Height and Setback in Subarea B3

In Subarea B3, as shown on Map 1 (Special Inwood District – Subdistricts and Subareas) in the Appendix to this Chapter, the maximum #building# height shall be 125 feet within 10 feet of a #street line#. Beyond 10 feet of a #street line#, the maximum #building# height shall be 265 feet.

#### 142-47 Height and Setback in Subarea B4

In Subarea B4, as shown on Map 1 (Special Inwood District — Subdistricts and Subareas) in the Appendix to this Chapter, the height of a #building# within 10 feet of a #street line# shall not exceed 125 feet. Portions of #buildings# located beyond 10 feet of a #street line# may rise to a maximum height of 210 feet. Any #development# or #enlargement# with frontage on West 218th Street must provide a sidewalk widening with a minimum depth of five feet along such frontage. Any #development# or #enlargement# with frontage on Ninth Avenue must provide a sidewalk widening with a minimum depth of five feet along such frontage.

#### 142-48

Special Regulations for Certain Sites in Subdistrict C
In Subdistrict C, as shown on Map 1 (Special Inwood District —
Subdistricts and Subareas) in the Appendix to this Chapter, for
#zoning lots# that share a #side lot line# with an adjacent #zoning lot#
that is #developed# with a #building# constructed prior to December
15, 1961 that contains #residences# with #legally required windows#
facing and located within 15 feet of the shared #side lot line#, the
underlying height and setback provisions shall be modified by the
provisions of this Section.

The #street wall# location provisions of Paragraph (b)(1) of Section 35-651 shall apply except that where an adjoining #zoning lot# contains #residences# with #legally required windows# facing and within 15 feet of a shared #side lot line#, the #street wall# of a #building# need not extend along the entire #street# frontage of such a #zoning lot# if an open area is provided above the level of the first #story# or a height of 15 feet, whichever is lower, along the entire shared #side lot line#. Where such an open area is provided, the #street# frontage of such open area may be excluded for the purpose of applying the #street wall# location provisions of Paragraph (b)(2) of Section 35-651.

In addition, where an open area with a depth of at least 15 feet, as measured perpendicular from the shared #side lot line#, and is provided in the form of a recess, #court# or other open area is provided along shared #side lot line#, and such open area is provided adjacent to all portions of a #building# on an adjoining #zoning lot# that contain #legally required windows# facing and located within 15 feet of the shared #side lot line#, the maximum height for the #building# set forth in Section 23-662, 23-664, 35-652 or 35-654, as applicable, may be increased by 10 feet; and the maximum number of #stories#, if applicable, may be increased by one.

#Zoning lots# may apply the regulations of this Section along multiple #side lot lines# where applicable, but in no case shall the permitted #building# height be increased by more than one #story# or 10 feet, whichever is lower.

#### <u>142-49</u>

### Height and Setback for Certain Zoning Lots in Subdistricts C and D

In Subdistricts C and D, as shown on Map 1 (Special Inwood District – Subdistricts and Subareas) in the Appendix to this Chapter, all #non-residential buildings# in C4 and C6 Districts shall follow the height and setback regulations of Paragraph (b) of Section 23-664 (Modified height and setback regulations for certain Inclusionary Housing buildings or affordable independent residences for seniors) for the applicable residential equivalent.

In Subdistrict D, all #developments# or #enlargements# on zoning lots# within M1-4/R7A and M1-4/R9A Districts shall follow the height and setback regulations of Paragraph (b) of Section 23-664, for the applicable #Residence District#, except portions of #zoning lots# that are located within 30 feet of West 201st Street shall be limited to a maximum #building# height to 85 feet.

In Subdistricts C and D, for portions of #zoning lots# located within 100 feet of a #street# that contains an elevated rail line, the underlying height and setback regulations shall be modified as follows:

- (d) the minimum required base height shall be 25 feet;
- (e) the maximum permitted #building# height shall be 165 feet and the maximum number of #stories# shall be 16; and
- (f) along the frontage of a #street# that contains an elevated rail line, the #street wall# location regulations of Paragraph (a)(1) of Section 35-651 shall apply.

#### 142-50

## SPECIAL OFF-STREET PARKING AND LOADING REGULATIONS

The underlying off-street parking and loading regulations are modified by the provisions of this Section, inclusive.

#### 142-51

#### Required Accessory Parking Spaces for Residences

The requirements of Sections 25-23 (Requirements Where Group Parking Facilities Are Provided) are modified to require #accessory residential# off-street parking spaces for a minimum of 20 percent of new #residences#, The number of #accessory# off-street parking spaces required may be reduced or waived as set forth in the underlying district regulations.

#### **142-52**

#### Required Accessory Parking Spaces for Commercial or Community Facility Uses in Certain Districts

No #accessory# parking is required for new #commercial# or #community facility uses# in #mixed buildings# in C2-4, C4-4D, or C4-5D Districts.

#### 142-53

#### Public Use of Accessory Parking

All required or permitted #accessory# off-street parking spaces may be made available for public use. However, any such space shall be made available to the occupant of a #residence# to which it is #accessory# within 30 days after written request for such space is made to the landlord.

#### **142-5**4

#### Accessory Parking on a Roof in Subarea A1

In Subarea A1, the underlying off-street parking regulations of Section 44-11 (General Provisions) are modified to permit #accessory# parking to be located on the roof of any #story# of a #building#.

#### 142-55 Curb Cuts

Curb cuts accessing off-street parking facilities or loading berths shall not be permitted along the #streets# specified as a Type 1 or Type 2 primary street on Map 2 (Special Inwood District—Ground Floor Use and Curb Cut Regulations) in the Appendix to this Chapter on #zoning lots# that also have frontage on a #street# that is not specified on Map 2.

#### 142-60 INWOOD WATERFRONT ACCESS PLAN

The provisions of Article VI, Chapter 2, (Special Regulations Applying in the Waterfront Area), shall apply, except as superseded, supplemented or modified by the provisions of this Section, inclusive.

Map 4 (Waterfront Access Plan: Parcel Designation), Map 5 (Waterfront Access Plan: Public Access Areas), and Map 6 (Waterfront Access Plan: Visual Corridors) in the Appendix to this Chapter show the boundaries of the area comprising the Inwood Waterfront Access Plan, boundaries of parcels within the Plan, and the location of certain features mandated or permitted by the Plan.

The Plan has been divided into parcels consisting of tax blocks and lots and other lands as established on [date of adoption], as follows:

Parcel 1:	block 2215, lots 877 and 885; and block 2197, lots 67,
	71, 74 and 174
Parcel 2/3:	block 2197, lot 47 and 75
Parcel 4:	block 2197, portion of lot 1
Parcel 5:	block 2188, lot 1
Parcel 6:	block 2187, lots 1, 5, 7 and 20
Parcel 7:	block 2185, lots 25, 36 and 51
Parcel 8:	block 2185, lots 1 and 10
Parcel 9:	block 2184, lots 20 and 40

Within the #Special Inwood District#, the parcels of land designated in this Section need not be contiguous for the area to be considered to be a Waterfront Access Plan, pursuant to Section 62-911.

For the purposes of this Section, inclusive, defined terms shall include those listed in Section 12-10 (DEFINITIONS) and Section 62-11 (Definitions).

#### 142-61

Lot area and waterfront public access area requirements

For the purposes of determining requirements for #waterfront public access areas#, #lot area# shall not include any portion of a #zoning# lot that is seaward of the #shoreline. For the purposes of determining the applicability of #waterfront public access area# requirements, pursuant to Section 62-52, all #zoning lots# with portions located within 40 feet of the #shoreline# shall be considered #waterfront zoning lots#.

On Parcel 1, as shown on Map 4 (Waterfront Access Plan: Parcel Designation) in the Appendix to this Chapter, for the purposes of calculating the total #waterfront public access area# requirements on a "granting lot," as described in Section 142-23 (Floor Regulations in Subarea B2 and B3), #lot area# shall be the combined #lot area# of all "granting lots" and all "receiving lots."

#### 142-62

#### Tip of Manhattan, Subdistrict B

In Tip of Manhattan Subdistrict B, for Parcels 1 and 2/3, as shown on Map 4 (Waterfront Access Plan: Parcel Designation) in the Appendix to this Chapter, the following regulations shall apply.

(b) Applicability of #waterfront public access area requirements# to Use Group 16

In Subarea B1, as shown on Map 1, #developments# of #buildings# containing exclusively commercial or public utility vehicle storage, including #accessory# fuel pumps, as listed in Use Group 16C, shall be exempted from #waterfront public access area# requirements.

- (c) #Shore public walkways#
  - (4) the minimum width of a #shore public walkway# set forth in Section 62-53 (Shore Public Walkways) shall be reduced to 20 feet:
  - (5) the minimum width of the screening buffer shall be five feet;
  - (6) on Parcel 1, no #shore public walkway# shall be required.
- (f) #Upland connections#

On Parcel 2/3, #upland connections# shall be provided along the shared boundary between Parcels 1 and Parcel 2/3, and within the area located between a line parallel to and 20 feet south of the prolongation of the centerline of West 218th Street and a line parallel to and 30 feet north of such centerline.

- (g) #Supplemental public access areas#
  - (1) on Parcel 1, #supplemental public access area# shall be bounded by Ninth Avenue to the west, the shared boundary of Parcels 1 and 2/3 to the south, and the stabilized shore to the east. Section 62-571 (Location and area requirements for supplemental public access areas) shall not apply to such #supplemental public access area#;
  - (2) on Parcel 2/3, #supplemental public access area#, if required, shall be located at the intersection of the #upland connection# and the #shore public walkway#. Section 62-571 shall be modified to allow the longest side of such #supplemental public access area# to adjoin the #upland connection# provided that the maximum depth measured perpendicular to the #upland connection# does not exceed 1.5 times the width measured parallel to the #upland connection#.

#### (h) #Visual corridors#

#Visual corridors# shall be provided at three locations as shown on Map 6 (Waterfront Access Plan: Visual Corridors) in the Appendix to this Chapter:

(1) within the prolongation of the #street lines# of West 220th Street;

- (2) within the prolongation of the #street lines# of Ninth Avenue;
- (3) within the area located between a line parallel to and 20 feet south of the prolongation of the centerline of West 218th Street and a line parallel to and 30 feet north of such centerline. In the event that such #visual corridor abuts# an open area with a minimum depth of 20 feet along the entire length of such #visual corridor#, and an easement for such open area has been recorded against the property, the minimum dimension of a #visual corridor# set forth in 62-512 (Dimensions of visual corridors) may be reduced to 30 feet.

#### 42-63

Sherman Creek Subdistrict A

In the Sherman Creek Subdistrict A, Parcels 5, 6, 7, 8 and 9, as shown on Map 4 (Waterfront Access Plan: Parcel Designation) in the Appendix to this Chapter, the following regulations shall apply.

- (c) #Shore public walkways#
  - (1) #Waterfront zoning lots# that have a #shoreline# measuring more than 100 feet shall provide a #shore public walkway# as required by Section 62-53 (Requirements for Shore Public Walkways).
  - (2) #Zoning lots# within or partially within 40 feet of the #shoreline# that do not #abut# the #shoreline#, or that contain a #shoreline# measuring 100 feet or less shall provide either:
    - (i) <u>a #shore public walkway#, located partly on the #zoning lot# and partly on an adjoining #waterfront zoning lot#; or</u>
    - (ii) a #shore public walkway# on any portion of the #zoning lot# within 40 feet of the #shoreline#. Such #shore public walkway# shall have a minimum width of 14 feet, and its pedestrian circulation path shall connect to and provide access from adjoining public #streets#, parks or public places. Such #shore public walkway# shall extend beyond 40 feet of the #shoreline# as necessary to satisfy the minimum dimensional requirements, but the total area of the #shore public walkway# need not exceed an area equivalent to that portion of the #zoning lot# within 40 feet of the #shoreline#. The provisions of Section 62-62 (Design Requirements for Shore Public Walkways and Supplemental Public Access Areas) shall be modified to allow the circulation path to have a minimum width of 10 feet and to be located entirely beyond 10 feet from the #shoreline#. In addition, for Parcels 6, 7 or 8, the planting requirements set forth in paragraph (c)(1) of Section 62-62 need not apply.

Where the #zoning lot# does not include all of the adjacent #shoreline#, the design of the #shore public walkway# shall be compatible with the future improvement of public access areas on the land between the #zoning lot# and the #shoreline#.

- (3) The primary circulation path required, pursuant to Section 62-62 shall be provided at a minimum elevation of 7.5 feet above the #shoreline#, except that such requirement need not include portions of a circulation path that slope downward to meet the elevation of an existing publicly accessible sidewalk.
- (d) #Supplemental public access areas#

On Parcel 5, no #supplemental public access area# shall be required.

#### 142-64 Special Regulations on Parcel 5

(b) Section 62-811 (Waterfront public access and visual corridors) shall not apply to Parcel 5, as shown on Map 4 (Waterfront Access Plan: Parcel Designation) in the Appendix to this Chapter. In lieu thereof, the following regulations shall apply. Required Certification

No excavation or building permit shall be issued for any #development# on Parcel 5 until the Chairperson of the City Planning Commission has certified to the Department of Buildings, that:

- a site plan has been submitted showing compliance with the provisions of Sections 62-50 (GENERAL REQUIREMENTS FOR VISUAL CORRIDORS AND WATERFRONT PUBLIC ACCESS AREAS) and 62-60 (DESIGN REQUIREMENTS FOR WATERFRONT PUBLIC ACCESS AREAS) as modified by Section 142-60 (INWOOD WATERFRONT ACCESS PLAN);
- (2) the Chairperson has certified that an easement, the requirements for which shall be determined in consultation with the Department of Transportation, has been provided to enlarge the adjoining mapped #streets#, an instrument

- creating such easement has been recorded in the Office of the City Register, and a certified copy of such easement has been submitted to the Department of City Planning; and
- (3) an acceptable restrictive declaration is executed and filed, pursuant to Section 62-74 (Requirements for Recordation).

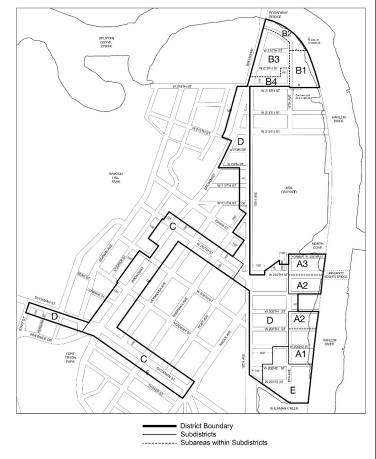
#### (c) Buildout of Adjoining #Streets#

No certificate of occupancy for any #development# on Parcel 5 shall be issued until the Department of Buildings has been furnished with a certification by the Department of Transportation that adjoining mapped #streets# have been built out to Department of Transportation standards.

Within 45 days of receipt of a complete application, the Chairperson shall either certify that the proposed #development# complies with the requirements of this Section or disapprove such application, citing the nature of any failure to comply. Failure to certify or disapprove such application within the 45 day period will release the Department of Buildings or the Department of Business Services from any obligation to withhold the excavation or building permit and authorize such agency to determine compliance with the provisions of this Section.

#### APPENDIX Special Inwood District Plan

Map 1. Special Inwood District – Subdistricts and Subareas



**Subdistricts and Subareas:** 

A - Sherman Creek Subdistrict A

Subarea A1

Subarea A2 Subarea A3

B – Tip of Manhattan Subdistrict B

Subarea B1

Subarea B2

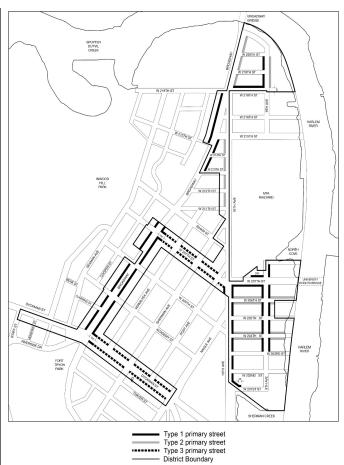
Subarea B3 Subarea B4

C - Commercial "U" Subdistrict C

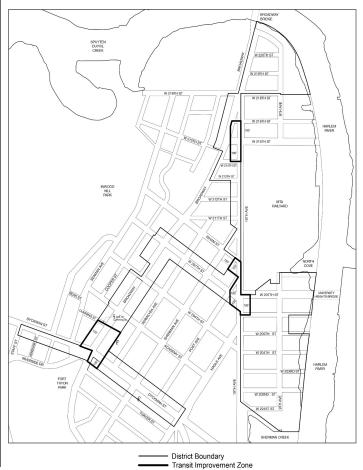
D - Upland Area Subdistrict D

E - Infrastructure Zone Subdistrict E

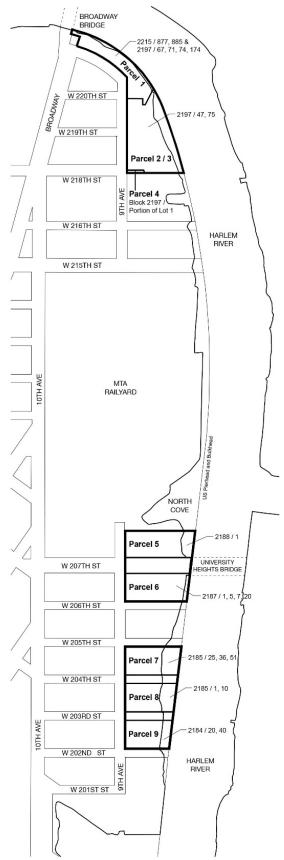
<u>Map 2. Special Inwood District – Ground Floor Use and Curb Cut Regulations</u>



Map 3. Special Inwood District - Transit Easement Zones



Map 4. Waterfront Access Plan: Parcel Designation

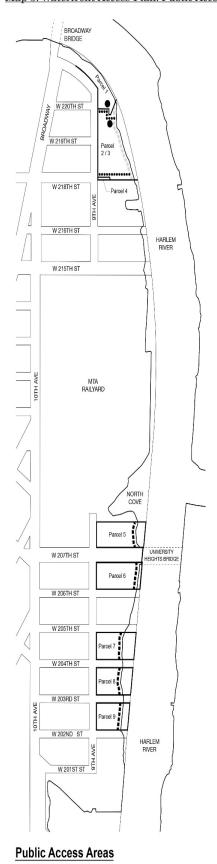


### **Parcel Designation**

WAP boundaryParcel line

2185 / 1, 10 Tax Block / Lot numbers

Map 5. Waterfront Access Plan: Public Access Areas



---- Parcel line

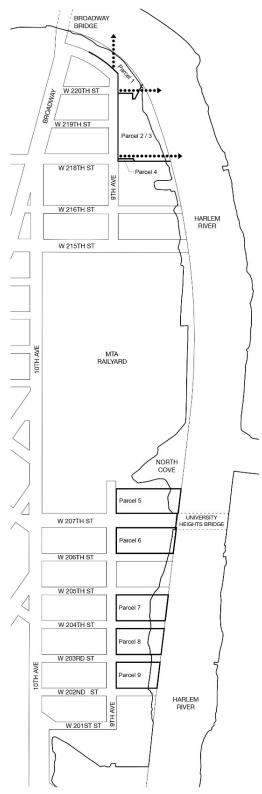
Shore Public Walkway - 20-ft minimum required

Shore Public Walkway - 40-ft minimum required, or as modified by Section 142-63(a)

Supplemental Public Access Area

...... Upland Connection (Designated Location)

Map 6. Waterfront Access Plan: Visual Corridors



#### **Visual Corridors**

Parcel line
Visual Corridor

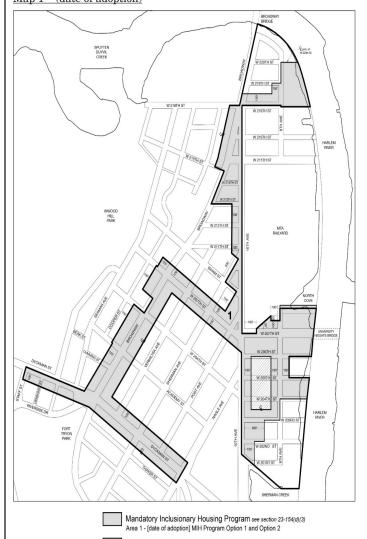
#### APPENDIX F

Inclusionary Housing Designated Areas and Mandatory Inclusionary Housing Areas

MANHATTAN

\* \* \*

Manhattan Community District 12 Map 1 – (date of adoption)



Excluded Area

Portion of Community District 12, Manhattan

\* \* \*

#### No. 5 CD 12 C 180206 PPM

**IN THE MATTER OF** an application submitted by the Department of Citywide Administrative Services (DCAS), pursuant to Section 197-c of New York City Charter, for the disposition of three City-Owned properties (Block 2185, Lot 36; Block 2197, Lot 47; and Block 2197, Lot 75), pursuant to zoning.

No. 6

CD 12

C 180207 PQM
IN THE MATTER OF an application, pursuant to Section 197-c of the
New York City Charter, submitted by the Department of Citywide
Administrative Services, to acquire approximately 18,000 square feet
of space located at 4780 Broadway (Block 2233, Lot 13 and part of Lot
20) for use as a library; to acquire property along the Harlem River
(Block 2197, Lot 47) to enlarge an existing City-owned property (Block
2197, Lot 75) to establish street and waterfront frontage; and by the
Department of Citywide Administrative Services and the Department
of Parks and Recreation, for the acquisition of property, located along
the Harlem River (Block 2183, Part of Lot 1; Block 2184, Part of Lot 1)
for use public open space and waterfront access.

#### No. 7

CD 12 C 180208 HAM
IN THE MATTER OF an application submitted by the Department of
Housing Preservation and Development (HPD)

- 1. pursuant to Article 16 of the General Municipal Law of New York State for:
  - a) the designation of properties located at 4780 Broadway (Block 2233, Lot 13) and 630 Academy Street (Block 2233, p/o Lot 20), as an Urban Development Action Area; and

- b) an Urban Development Action Area Project for such area; and
- 2. pursuant to Section 197-c of the New York City Charter for the disposition of property to a developer selected by HPD

to facilitate affordable housing and community facility space in Borough of Manhattan, Community District 12.

No. 8

CD 12 C 180073 MMM IN THE MATTER OF an application, submitted by The New York City Economic Development Corporation, pursuant to Sections 197-c and 199 of the New York City Charter and Section 5-430 *et seq.* of the New York City Administrative Code for an amendment to the City Map involving:

- the elimination, discontinuance and closing of Exterior Street between West 202<sup>nd</sup> Street and West 208<sup>th</sup> Street;
- the elimination, discontinuance and closing of Academy Street between the U.S. Pierhead and Bulkhead Line and West 201st Street:
- the elimination, discontinuance and closing of West 201st Street and West 208th Street between the U.S. Pierhead and Bulkhead Line and Ninth Avenue;
- the elimination, discontinuance and closing of a volume of a portion of West 203<sup>rd</sup> Street between Ninth Avenue and the U.S. Pierhead and Bulkhead Line;
- the adjustment of grades and block dimensions necessitated thereby;

including authorization for any acquisition or disposition of real property related thereto in accordance with Map No. 30254 dated January 11, 2018 and signed by the Borough President.

#### NOTICE

On Wednesday May 9, 2018, at 10:00 A.M., at the CPC Public Hearing Room, located at 120 Broadway, Lower Concourse in Lower Manhattan, a public hearing is being held by the City Planning Commission to receive comments related to a Draft Environmental Impact Statement (DEIS) concerning an application by the Economic Development Corporation of the City of New York (EDC) for approval of several discretionary actions (ULURP Nos. 180204 ZMM, N180205 ZRM and 180206 PPM, 180207 PQM 180208 HAM, 180073 MMM) including zoning map amendments, zoning text amendments, the disposition of City-Owned property and designation/approval of an Urban Development Action Area Project (UDAAP) in the Inwood neighborhood of Manhattan Community District 12.

The public hearing will also consider a modified application proposed by the applicant (C 180204(A) ZMM and N 180204(A) ZRM).

These actions are intended to preserve the existing building fabric in areas west of Tenth Avenue, extend the mixeduse character of Inwood east to the Harlem River, provide neighborhood access to the Harlem River, redevelop the existing Inwood Library with a new mixed-use affordable housing and library development, and facilitate the development of new affordable housing.

Written comments on the DEIS are requested and will be received and considered by the Office of the Deputy Mayor for Housing and Economic Development (DME), the Lead Agency, until Tuesday, May 21, 2018.

This hearing is being held, pursuant to the State Environmental Quality Review Act (SEQRA) and City Environmental Quality Review (CEQR), CEQR No. 17DME007M.

Nos. 9, 10 & 11 EAST 14<sup>TH</sup> STREET AND IRVING PLACE No. 9

CD 3

C 180201 ZMM

**IN THE MATTER OF** an application submitted by Fourteenth at Irving, LLC and the NYC Economic Development Corporation, pursuant to Sections 197-c and 201 of the New York City Charter for the amendment of the Zoning Map, Section No. 12c:

- changing from a C6-1 District to a C6-4 District property, bounded by a line midway between East 14th Street and East 13th Street, the southerly centerline prolongation of Irving Place, East 13th Street, and a line 475 westerly of Third Avenue;
- changing from a C6-2A District to a C6-4 District property, bounded by a line midway between East 14th Street and East 13th Street, a line 325 feet westerly of Third Avenue, East 13th Street, and the southerly centerline prolongation of Irving Place; and

3. changing from a C6-3X District to a C6-4 District property, bounded by East 14th Street, a line 325 feet westerly of Third Avenue, a line midway between East 14th Street and East 13th Street, and the southerly centerline prolongation of Irving Place;

as shown on a diagram (for illustrative purposes only) dated January 29, 2018, and subject to the conditions of the CEQR Declaration E-457.

No. 10

CD 3 N 180202 ZRM

IN THE MATTER OF an application submitted by Fourteenth at Irving, LLC and New York City Economic Development Corporation, pursuant to Section 201 of the New York City Charter, for an amendment of the Zoning Resolution of the City of New York, modifying Article VII, Chapter 4 (Special Permits by the City Planning Commission) and modifying Appendix F for the purpose of establishing a Mandatory Inclusionary Housing area.

Matter <u>underlined</u> is new, to be added;

Matter struck out is to be deleted;

Matter within # # is defined in Section 12-10;

\* \* \* indicates where unchanged text appears in the Zoning Resolution

#### ARTICLE VII - ADMINISTRATION

Chapter 4 - Special Permits by the City Planning Commission

\* \* \*

**74-72** 

**Bulk Modification** 

74-72

Height and setback and yard regulations

(a) In C4-7, C5-2, C5-3, C5-4, C6-1A, C6-4, C6-5, C6-6, C6-7 or M1-6 Districts, the City Planning Commission may permit modification of the height and setback regulations, including tower coverage controls, for #developments# or #enlargements# located on a #zoning lot# having a minimum #lot area# of 40,000 square feet or occupying an entire #block#.

In C5-3, C6-6 and C6-7 Districts on such #zoning lots#, <u>and in C6-4 Districts as set forth in Paragraph (e) of this Section</u>, the Commission also may modify #yard# and court regulations, and regulations governing the minimum required distance between #buildings# and/or the minimum required distance between #legally required windows# and walls or #lot lines#, provided that the Commission finds that such modifications:

- (1) provide a better distribution of #bulk# on the #zoning lot#;
- (2) result in a better relationship of the #building# to open areas, adjacent #streets# and surrounding development; and
- (3) provide adequate light and air for #buildings# on the #zoning lot# and neither impair access to light and air to #legally required windows# in adjacent #buildings# nor adversely affect adjacent #zoning lots# by unduly restricting access to light and air to surrounding #streets# and properties.

As a condition of this special permit, if any open area extending along a #side lot line# is provided at any level, such open area shall be at least eight feet in width.

\* \* \*

(e) The City Planning Commission may also permit modification of all #bulk# regulations as set forth in paragraph (a) of this Section on #zoning lots# with a minimum #lot area# of 30,000 square feet, where such #zoning lot# is located in a C6-4 District in Manhattan Community District 3, has frontage on a #wide street# and existed on [date of adoption].

APPENDIX F

Inclusionary Housing Designated Areas and Mandatory Inclusionary Housing Areas

MANHATTAN

**Manhattan Community District 3** 

\* \* \*

Map 2 – [date of adoption]

#### [PROPOSED MAP]



Portion of Community District 3, Borough of Manhattan

Area 1 — [date of adoption] MIH Program Option 1 and Option 2

#### \* \* \* No. 11

**CD** 3 C 180203 ZSM

IN THE MATTER OF an application submitted by Fourteenth at Irving, LLC, pursuant to Sections 197-c and 201 of the New York City Charter for the grant of a special permit, pursuant to Section 74-7213 of the Zoning Resolution to modify the rear yard regulations of Section 23-53 (Rear Yards) and the height and setback regulations of Section 33-43 (Maximum Height of Walls and Required Setbacks) to facilitate the development of a 21-story commercial building on property, located at 124 East  $14^{\rm th}$  Street (Block 559, Lots 16 & 55), in a C6-4\*\* District, partially within the Special Union Square District, Borough of Manhattan, Community District 3.

- \* Note: Section 74-721 of the Zoning Resolution is proposed to be changed under a concurrent related application for a Zoning Text amendment (N 180202 ZRM).
- \*\* Note: The site is proposed to be rezoned by changing from existing C6-1, C6-2A and C6-3X Districts to a C6-4 District under a concurrent related application for a Zoning Map change (C 180201 ZMM).

Plans for this proposal are on file with the City Planning Commission, and may be seen, at 120 Broadway, 31st Floor, New York, NY 10271-0001.

### BOROUGH OF BROOKLYN

**CD 13** N 180317 PXK

IN THE MATTER OF a Notice of Intent to acquire office space submitted by the Department of Citywide Administrative Services, pursuant to Section 195 of the New York City Charter for use of property, located at 2926 West 19th Street (entirety of Block 7060) (Human Resources Administration offices).

YVETTE V. GRUEL, Calendar Officer City Planning Commission 120 Broadway, 31st Floor, New York, NY 10271

Telephone (212) 720-3370 a25-m9

#### COMMUNITY BOARDS

■ PUBLIC HEARINGS

NOTICE IS HEREBY GIVEN that the following matters have been scheduled for public hearing by Community Board:

#### BOROUGH OF BROOKLYN

COMMUNITY BOARD NO. 07 - Wednesday, May 9, 2018, 6:30 P.M., P.S. 130, 713 Caton Avenue, Brooklyn, NY.

#C170213 ZMK

57 Caton Place Rezoning

IN THE MATTER OF an application submitted by 47 Caton Partners, LLC, pursuant to Sections 197-c and 201 of the New York City Charter for the amendment of the Zoning Map, Section No. 16d: changing from a for the amendment of the Zoning Map, Section No. 16d: changing from a C8-2 District to an R7A District property, bounded by Ocean Parkway, a line 150 feet northeasterly of East 8th Street, Caton Place, a line 50 feet northeasterly of East 8th Street, the southeasterly boundary line of a park and its southwesterly prolongation, and East 8th Street; and establishing within the proposed R7A District, a C2-4 District bounded by Ocean parkway, a line 50 feet northeasterly of East 8th Street.

m3-9

**NOTICE IS HEREBY GIVEN** that the following matters have been scheduled for public hearing by Community Board:

COMMUNITY BOARD NO. 11 - Monday, May 7, 2018, 7:30 P.M., M.S. 158, 46-35 Oceania Street, Bayside, NY.

Cal. No. 624-68-BZ

An application has been submitted to the NYC Board of Standards and Appeals for an extension of term of a variance previously granted permitting in an R3-2 zoning district, a two-story enlargement to an existing building occupied as a wholesale plumbing supply house, stores, office and an extension of time to obtain a Certificate of Occupancy.

m1-7

NOTICE IS HEREBY GIVEN that the following matters have been scheduled for public hearing by Community Board:

#### BOROUGH OF QUEENS

COMMUNITY BOARD NO. 08 - Monday, May 7, 2018, 7:30 P.M., Queens Community Board District Office 8, 197-15 Hillside Avenue, Hollis, NY.

BSA# 539-66-BZ

Arthur Stein of 173-12 Operating Co., Inc.

61-19 Fresh Meadow Lane

Block 6902 Lot 18

This application is filed, pursuant to Sections 72-01 and 72-22 of the Zoning Resolution to reopen and amend the variance of a gasoline service station previously granted under BSA Cal. NO.: 539-66-BZ, to permit the proposed reconstruction of an existing gasoline station with a new accessory convenience store.

m1-7

NOTICE IS HEREBY GIVEN that the following matters have been scheduled for public hearing by Community Board:

#### BOROUGH OF BROOKLYN

COMMUNITY BOARD NO. 03 - Monday, May 7, 2018, 7:00 P.M., 1368 Fulton Street, Brooklyn, NY.

LSSNY Early Life Center
IN THE MATTER OF an application submitted by the Administration for Children's Services and the Department of Citywide Administrative Services, pursuant to Section 197-c of the New York City Charter, for the acquisition of property, located at 265 Marcus Garvey Boulevard (Block 1624, Lot I) for continued use as a child care center.

NOTICE IS HEREBY GIVEN that the following matters have been scheduled for public hearing by Community Board:

#### BOROLIGH OF THE BRONX

COMMUNITY BOARD NO. 08 - Monday, May 7, 2018, 7:30 P.M., Riverdale YM/YWHA at 5625 Arlington Avenue, Bronx, NY.

#C180321 ZSX

Hebrew Home for the Aged
IN THE MATTER OF an application submitted by Hebrew Home for
the Aged at Riverdale, Inc., The Hebrew Home for the Aged, at
Riverdale Foundation, Inc., and Hebrew Home Housing Development
Fund Company, Inc., pursuant to Sections 197-c and 201 of the New York City Charter for the grant of a special permit, pursuant to Section 74-901 (a) of the Zoning Resolution to modify the use regulations of Section 22-13 to allow a long-term care facility (Use Group 3) in an R1-1 District (Block 5933, Lot 55), on property, located at 5701-596 1

Palisade Avenue (Block 5933, Lots 55, 210, 224, 225 and 230), in R 1-1 and R4 Districts, within the Special Natural Area District (NA-2), Borough of the Bronx, Community District 8.

m3-7

#### **BOARD OF CORRECTION**

#### ■ MEETING

Please take note that the next meeting of the Board of Correction, will be held on May 8th, at 9:00 A.M. The location of the meeting, will be 125 Worth Street, New York, NY 10013, in the Auditorium, on the 2nd Floor.

At that time there will be a discussion of various issues concerning New York City's correctional system.

m2-8

#### **EMPLOYEES' RETIREMENT SYSTEM**

#### ■ MEETING

Please be advised that the next Regular Meeting of the Board of Trustees of the New York City Employees' Retirement System, has been scheduled for Thursday, May 10, 2018, at 9:30 A.M.

To be held at the New York City Employees' Retirement System, 335 Adams Street, 22nd Floor, Boardroom, Brooklyn, NY 11201-3751.

Melanie Whinnery, Executive Director

m3-9

#### FINANCE

#### ■ PUBLIC HEARINGS

A meeting of the New York City Banking Commission, is scheduled for Thursday, May 10, 2018, at 1:00 P.M.

Location: 59 Maiden Lane, 28th Floor, Large Conference Room, New York, NY 10038.



m3-10

## FRANCHISE AND CONCESSION REVIEW COMMITTEE

#### ■ PUBLIC HEARINGS

**PUBLIC NOTICE IS HEREBY GIVEN** that the Franchise and Concession Review Committee, will hold a public meeting on Wednesday, May 9, 2018, at 2:30 P.M., at 2 Lafayette Street, 14th Floor, Conference Room, Borough of Manhattan.

NOTE: Individuals requesting Sign Language Interpreters should contact the Mayor's Office of Contract Services, 253 Broadway, 9th Floor, New York, NY 10007 (212)788-0010, no later than SEVEN (7) BUSINESS DAYS PRIOR TO THE PUBLIC MEETING.

a30-m9

## INFORMATION TECHNOLOGY AND TELECOMMUNICATIONS

■ PUBLIC HEARINGS

NOTICE OF A FRANCHISE AND CONCESSION REVIEW COMMITTEE ("FCRC") PUBLIC HEARING, to be held on Monday, May 7, 2018, commencing at 2:30 P.M., at 2 Lafayette Street, 14th Floor Auditorium, Borough of Manhattan, relating to: A proposed second amendment to a public communications structure franchise agreement between the City of New York and CityBridge, LLC ("CityBridge"), that will modify (1) the schedule and deployment of Structures to be installed, (2) the criteria applicable to siting of each

Structure, (3) the provision of ancillary services, and (4) the timing of franchise compensation payments.

A copy of the proposed second amendment may be viewed by appointment at the Department of Information Technology and Telecommunications, 2 Metrotech Center, 4th Floor, Brooklyn, NY 11201, commencing April 16, 2018, through May 7, 2018, excluding Saturdays, Sundays and holidays. Paper copies of the proposed second amendment may be obtained, by appointment, at a cost of \$.25 per page. All payments shall be made at the time of pickup by check or money order made payable to the New York City Department of Finance. The proposed second amendment may also be obtained in PDF form at no cost, by email request. Interested parties should contact franchiseinfo@doitt.nyc.gov, to request an appointment or a PDF of the amendment.

NOTE: Individuals requesting sign language interpreters or any other accommodation of disability at the public hearing should contact the Mayor's Office of Contract Services, Public Hearing Unit, 253 Broadway, 9th Floor, New York, NY 10007, (212) 788-0010, no later than SEVEN (7) BUSINESS DAYS PRIOR TO THE PUBLIC HEARING. TDD users should call Verizon relay service.

The Hearing may be cablecast on NYCMedia channels.

Accessibility questions: (212) 788-0010, by: Thursday, April 26, 2018, 5:00 P.M.



a16-m7

#### LANDMARKS PRESERVATION COMMISSION

■ PUBLIC HEARINGS

NOTICE IS HEREBY GIVEN that, pursuant to the provisions of Title 25, Chapter 3 of the Administrative Code of the City of New York (Sections 25-303, 25-307, 25-308, 25-309, 25-313, 25-318, 25-320) on Tuesday, May 15, 2018, a public hearing will be held at 1 Centre Street, 9th Floor, Borough of Manhattan, with respect to the following properties and then followed by a public meeting. The final order and estimated times for each application will be posted on the Landmarks Preservation Commission website, the Friday before the hearing. Any person requiring reasonable accommodation in order to participate in the hearing or attend the meeting should contact the Landmarks Commission no later than five (5) business days before the hearing or meeting.

## **39-44 47th Street - Sunnyside Gardens Historic District** LPC-19-23628 - Block 149 - Lot 52 - Zoning: R4 CERTIFICATE OF APPROPRIATENESS

A simplified Art Deco style rowhouse, designed by Clarence Stein and Henry Wright and built in 1925. Application is to replace windows.

#### 39-25 48th Street - Sunnyside Gardens Historic District LPC-19-20557 - Block 133 - Lot 29 - Zoning: R4 CERTIFICATE OF APPROPRIATENESS

A simplified Colonial Revival style rowhouse, designed by Clarence Stein and Henry Wright and built in 1927. Application is to legalize and modify the stoop and legalize the areaway paving.

#### 175-12 Murdock Avenue - Addisleigh Park Historic District LPC-19-18923 - Block - Lot 120 - Zoning: R2 CERTIFICATE OF APPROPRIATENESS

A Medieval Revival style house, designed by G. English and built in 1928-29. Application is to legalize a masonry wall constructed without Landmarks Preservation Commission Permits and to install light fixtures, gates, and pavers.

#### 81-02 35th Avenue - Jackson Heights Historic District LPC-19-14494 - Block 1281 - Lot 1 - Zoning: R7-1 CERTIFICATE OF APPROPRIATENESS

A Neo-Tudor style church building, designed by F.P. Platt and built between 1920-1923. Application is to install signage.

#### 187 Dean Street - Boerum Hill Historic District LPC-19-21989 - Block 189 - Lot 45 - Zoning: R6B CERTIFICATE OF APPROPRIATENESS

A late Italianate style rowhouse, built in 1870-71. Application is to construct a rear yard addition and alter the areaway.

#### 284 Lafayette Avenue - Clinton Hill Historic District LPC-19-21987 - Block 1947 - Lot 15 - Zoning: R6B CERTIFICATE OF APPROPRIATENESS

An Italianate style rowhouse, built in 1873. Application is to construct a rear yard addition.

#### 43 Willow Place - Brooklyn Heights Historic District LPC-19-25031 - Block 260 - Lot 5 - Zoning: R6 CERTIFICATE OF APPROPRIATENESS

A Greek Revival style rowhouse, built in 1846. Application is to replace windows

**2 Eastern Parkway - Individual Landmark** LPC-19-20286 - Block 1183 - Lot 2 - **Zoning:** R-6

#### BINDING REPORT

A Modern Classical style library building with Art Deco style detailing, designed by Alfred Morton Githens and Francis Keally and built in 1935-41. Application is to alter the Flatbush Avenue façade, install new window and door openings, and install signage and lighting.

#### 630 Bergen Street - Prospect Heights Historic District LPC-19-23891 - Block 1144 - Lot 47 - Zoning: R7A CERTIFICATE OF APPROPRIATENESS

A Romanesque Revival style flats building, designed by Timothy A. Remsen and built c. 1894. Application is to legalize the replacement of windows without Landmarks Preservation Commission permits.

#### 510 Fifth Avenue - Individual and Interior Landmark LPC-19-22206 - Block 1258 - Lot 40 - Zoning: C5-3 CERTIFICATE OF APPROPRIATENESS

An International style building, designed by Skidmore, Owings, & Merrill and built in 1953-54. Application is to install a security desk and modify partitions at the elevator lobby.

#### 128 West 119th Street - Mount Morris Park Historic District LPC-19-22351 - Block 1903 - Lot 147 - Zoning: R7-2 CERTIFICATE OF APPROPRIATENESS

A Renaissance Revival style rowhouse, designed by Alfred H. Taylor and built in 1897-98. Application is to replace windows.

#### 2633 Adam Clayton Powell Jr. Boulevard - Individual Landmark LPC-19-21410 - Block 2016 - Lot 60 - Zoning: R7-2 ADVISORY REPORT

A housing project, designed by Archibald Manning Brown, and built in 1936-1937. Application is to replace storefront infill, install new window and door openings, a skylight, a canopy, and signage.

m2-15

NOTICE IS HEREBY GIVEN that, pursuant to the provisions of Title 25, Chapter 3 of the Administrative Code of the City of New York (Sections 25-303, 25-307, 25-308, 25-309, 25-313, 25-318, 25-320) on Tuesday, May 8, 2018, a public hearing will be held, at 1 Centre Street, 9th Floor, Borough of Manhattan, with respect to the following properties and then followed by a public meeting. The final order and estimated times for each application will be posted on the Landmarks Preservation Commission website, the Friday before the hearing. Any person requiring reasonable accommodation in order to participate in the hearing or attend the meeting, should contact the Landmarks Commission no later than five (5) business days before the hearing or meeting.

#### 454 Fulton Street - Individual Landmark LPC-19-18814 - Block 157 - Lot 9 - Zoning: C5-4 CERTIFICATE OF APPROPRIATENESS

A department store designed by Robert D. Kohn and Charles Butler and built in 1924-1925, and expanded in 1928-1929. Application is to install signage.

#### 565A Carlton Avenue - Prospect Heights Historic District LPC-19-17675 - Block 1137 - Lot 6 - Zoning: R6B CERTIFICATE OF APPROPRIATENESS

An Italianate style rowhouse built c. 1869-1880. Application is to construct rear yard and rooftop additions.

#### 17 Bleecker Street - NoHo East Historic District LPC-19-20186 - Block 529 - Lot 50 - Zoning: M1-5B CERTIFICATE OF APPROPRIATENESS

A Neo-Classical style store and loft building, designed by Frederick Ebeling and built in 1909. Application is to legalize the installation of storefront infill, in non-compliance with Certificate of No Effect 19-11252.

## 75 Bank Street - Greenwich Village Historic District LPC-19-23183 - Block 624 - Lot 7504 - Zoning: C1-6 CERTIFICATE OF APPROPRIATENESS

An apartment house, designed by Irving Margon and built in 1938. Application is to legalize the removal of stairs and the installation of a service ramp and security cameras and conduit without Landmarks Preservation Commission permit(s).

#### 428 Lafayette Street - NoHo Historic District LPC-19-22891 - Block 545 - Lot 40 - Zoning: M1-5B CERTIFICATE OF APPROPRIATENESS

A Greek Revival style townhouse, designed by Seth Geer and built in 1832-33. Application is to alter an entrance bay and install a throughwindow louver.

## **89 Greene Street - SoHo-Cast Iron Historic District** LPC-19-20018 - Block 500 - Lot 7507 - Zoning: M1-5A CERTIFICATE OF APPROPRIATENESS

A store and loft building, designed by J.B. Snook and built in 1886-87. Application is to install a bracket sign.

## 120 Prince Street - SoHo-Cast Iron Historic District LPC-19-17979 - Block 500 - Lot 16 - Zoning: M1-5A CERTIFICATE OF APPROPRIATENESS

A store and light manufacturing building, designed by Fred S. Schlesinger and built in 1892-93. Application is to legalize the installation of a flagpole

without Landmarks Preservation Commission permit(s).

#### 30 East 21st Street - Ladies' Mile Historic District LPC-19-18706 - Block 849 - Lot 55 - Zoning: M1-5M CERTIFICATE OF APPROPRIATENESS

A Neo-Renaissance style store and loft building, designed by Ralph Samuel Townsend and built in 1897-98. Application is to install a barrier-free access ramp.

#### 950 Park Avenue - Park Avenue Historic District LPC-19-19188 - Block 1493 - Lot 37 - Zoning: R10 CERTIFICATE OF APPROPRIATENESS

A Renaissance Revival style apartment building, designed by J.E.R. Carpenter and built in 1919-20. Application is to replace windows.

#### 1065 Park Avenue - Park Avenue Historic District LPC-19-13316 - Block 1516 - Lot 1 - Zoning: R10 CERTIFICATE OF APPROPRIATENESS

A Modern style apartment building, designed by Stephen C. Lyras and built in 1969-73. Application is to establish a master plan governing the future installation of windows.

## 157 East 70th Street - Upper East Side Historic District LPC-19-22629 - Block 1405 - Lot 24 - Zoning: R8B R9X CERTIFICATE OF APPROPRIATENESS

An altered rowhouse originally built c. 1879, with the current façade built, pursuant to Certificate of Appropriateness 95-0132. Application is to alter the façade, ironwork and areaway.

### 2633 Adam Clayton Powell Jr. Boulevard - Individual Landmark

LPC-19-21410 - Block 2016 - Lot 60- Zoning: R7-2 ADVISORY REPORT

A housing project designed by Archibald Manning Brown, and built in 1936-1937. Application is to replace storefront infill, install new window and door openings, a skylight, a canopy, and signage.

#### 1680 Lexington Avenue - Individual Landmark LPC-19-23899 - Block 1633 - Lot 13 - Zoning: R7-2 BINDING REPORT

A Neo-Grec style public school building, designed by David I. Stagg and built in 1879-82. Application is to install signage in the yard and an air conditioning unit in the alley.

#### 799 Fort Washington Avenue - Individual Landmark LPC-19-20929 - Block 2179 - Lot 701 - Zoning: R7-2 CERTIFICATE OF APPROPRIATENESS

A museum complex composed of portions of medieval buildings and modern structures, designed by Charles Collens and built between 1934 and 1938. Application is to replace a window.

a25-m8

NOTICE IS HEREBY GIVEN that, pursuant to the provisions of Title 25, Chapter 3 of the Administrative Code of the City of New York (Sections 25-303, 25-307, 25-308, 25-309, 25-313, 25-318, 25-320) on *Tuesday, May 8, 2018, at 9:30 A.M.*, a public hearing will be held, at 1 Centre Street, 9th Floor, Borough of Manhattan, with respect to the following properties and then followed by a public meeting. The final order and estimated times for each application will be posted on the Landmarks Preservation Commission website, the Friday before the hearing. Please note that the order and estimated times are subject to change. Any person requiring reasonable accommodation in order to participate in the hearing or attend the meeting, should contact the Landmarks Commission no later than five (5) business days before the hearing or meeting.

#### ITEM TO BE HEARD

ITEM No. 1 LP-2599

## Proposed Boerum Hill Historic District Extension, Borough of Brooklyn

AREA I

Area I of the proposed Boerum Hill Historic District Extension consists of the property, bounded by a line beginning on the southern curbline of Dean Street at a point on a line extending northerly from a portion of the western property line of 86 Dean Street, then extending southerly along the western property line of 96 Dean Street, southerly along the western property line of 90 Bergen Street to the southern curbline of Bergen Street easterly to a point on a line extending northerly from the western property line of 90 Bergen Street, then extending southerly along the western property line of 90 Bergen Street, easterly along the southern property line of 90 Bergen Street to 134 Bergen Street, northerly along the eastern property line of 134 Bergen Street to the centerline of Bergen Street easterly along said centerline to its intersection with the centerline of Hoyt Street, then along said centerline of Hoyt Street to a point formed by its intersection with a line extending easterly from the southern curbline of Dean Street, then following the curbline of Dean Street to the point extending northerly from the western property line of 86 Dean Street.

#### AREA II

Area II of the proposed Boerum Hill Historic District Extension consists of the property, bounded by a line beginning on the eastern curbline of Nevins Street at a point on a line extending westerly from the northern property line of 245 Bergen Street, then extending southerly along the curbline of Nevins Street to a point on a line extending westerly along the southern property lines of 258 Wyckoff Street then extending westerly along the southern property line of 258 Wyckoff Street to 196 Wyckoff Street aka 169 Bond Street, the extending northerly along the centerline of Bond Street to the intersection of a line extending westerly from the northern property line of 143 Bond Street, then easterly along the northern property line of 143 Bond Street, southerly along a portion of the eastern property line of 143 Bond Street, then easterly along the northern property line of 149 Bond Street, then easterly along the northern property line of 199 Bergen Street to the point of beginning.

#### AREA III

Area III of the proposed Boerum Hill Historic District Extension consists of the property, bounded by a line beginning on the southern curbline of Atlantic Avenue at a point on a line extending northerly from the eastern property line of 428 Atlantic Avenue then following southerly the eastern property line of 428 Atlantic Avenue, then westerly along the southern property line of 428 Atlantic Avenue to 426 Atlantic Avenue, northerly along a portion of the western property line of 426 Atlantic Avenue, then westerly along the southern property line of 424 Atlantic Avenue to 414 Atlantic Avenue, then southerly along a portion of the eastern property line of 414 Atlantic Avenue, then westerly to the intersection of the centerline of Bond Street, then southerly along the centerline of Bond Street to the intersection of the center line of Pacific Street, then following westerly along the centerline of Pacific Street to the intersection of a line extending northerly from the eastern property line of 358 Pacific Street, then southerly along the eastern property line of 358 Pacific Street, then westerly along the southern property line of 358 Pacific Street, northerly along the western property line of 358 Pacific Street to the southern curbline of Pacific Street, then westerly to the intersection of a line extending southerly from the western property line of 351 Pacific Street, following the western property line of 351 Pacific Street to the southern property line of 368 Atlantic Avenue, then westerly along the southern property line of 368 Atlantic Avenue to the eastern curbline of Hoyt Street, then northerly along the western property line of 348 Atlantic Avenue to the intersection of the southern curbline of Atlantic Avenue, then westerly along the southern curbline of Atlantic Avenue to the intersection of a line extending southerly from the western property line of 365 Atlantic Avenue, then northerly along the western property line of 365 Atlantic Avenue, then westerly along the northern property line of 365 Atlantic Avenue, northerly along a portion of the western property line of 367 Atlantic Avenue then easterly along the northern property line of 367 Atlantic Avenue, then southerly along a portion of the eastern property line of 367 Atlantic Avenue, then easterly along the northern property line of 369 Atlantic Avenue to 389 Atlantic Ave, southerly along the eastern property line of 389 Atlantic Avenue to the southern curbline of Atlantic Avenue easterly to the point of beginning.

Accessibility questions: Lorraine Roach-Steele (212) 669-7815, lroach-steele@lpc.nyc.gov, by: Thursday, April 26, 2018, 4:00 P.M.



#### COURT NOTICES

#### SUPREME COURT

**BRONX COUNTY** 

■ NOTICE

#### I.A.S. PART 21 NOTICE OF ACQUISITION INDEX NUMBER 42104/2018E CONDEMNATION PROCEEDING

IN THE MATTER OF the Application of the CITY OF NEW YORK Relative to Acquiring Permanent Storm Sewer and Water Main Easements in Block 5636, Part of Lot 100, and a Permanent Storm Sewer Easement in Block 5636, Part of Lot 177, located in the Bronx, for the construction of the

CITY ISLAND WATER MAIN AND STORM SEWER OUTFALLS PROJECT,

Located on the land under the waters of Eastchester Bay in the vicinity of Kilroe Street, and both upland and lands under the waters of Eastchester Bay in the vicinity of Minniefored Avenue, in the Borough of the Bronx, City and State of New York.

PLEASE TAKE NOTICE, that by order of the Supreme Court of the State of New York, County of Bronx, IA Part 21 (Hon. Ben R. Barbato, J.S.C.), duly entered in the office of the Clerk of the County of Bronx on March 26, 2018, the application of the CITY OF NEW YORK ("CITY") to acquire certain real property, for the construction of a water main and storm sewer outfall, was granted and the CITY was thereby authorized to file an acquisition map with the Office of the City Register. Said map, showing the property acquired by the CITY, was filed with the City Register on April 6, 2018. Title to the real property vested in the CITY on April 6, 2018.

PLEASE TAKE FURTHER NOTICE, that the CITY has acquired the following parcels of real property in, over, above, through and beneath the lands described herein, for the City's free right to enter into and upon the easements for the purpose of constructing, inspecting, using, operating, maintaining, repairing or replacing the aforesaid sewers and/or water mains, and, pursuant to the Terms of Permanent Easements, delineated below, shall affect the following parcels delineated below and as more particularly described in the annexed Exhibit A:

Damage Parcel	Block	Lot	Property Interest Acquired
1	5636	Part of Lot 100	Permanent Easement
2	5636	Part of 177	Permanent Easement
3	5636	Part of 177 and adjacent Lands under water	Permanent Easement *This property is being acquired subject to the interests of the State of New York, if any.

#### TERMS OF PERMANENT EASEMENTS

In order to allow the City, its agents, servants, workers or contractors, together with their tools, equipment, vehicles and materials, at all times to install, operate, maintain and reconstruct certain storm sewers and appurtenant structures, and/or water mains, the restrictions described below are placed in perpetuity upon the easement areas:

- a. No permanent structure of any kind shall be erected within, above, or under the easement areas without the prior written approval of the New York City Department of Environmental Protection.
- b. Vehicular access at all times shall be available to the City or its agents, public or private, to construct, reconstruct, lay, relay, maintain, operate and inspect the existing/ proposed sewers and/or water mains within the easements.
- c. No materials or equipment of any kind shall be placed for storage within or over said easements.
- No trees or shrubs of any kind shall be planted within or over said easement areas.
- e. All new footings to be constructed for any new structures shall be completely outside of the easements and, located at such elevations so that no loading of any kind is transmitted from the footing to the existing/proposed sewers.
- f. Within the easement areas the condemnee will be permitted to grade, place pavement for use as a parking area and erect any nonpermanent improvement, but if access to the sewers and/or water mains are required for the purpose of constructing, maintaining, repairing or reconstruction of the existing/proposed sewers and/or water mains within the easement areas, the condemnee, his heirs, assigns and successors shall bear the cost of removing and replacing the pavement and nonpermanent improvement installed by the condemnee.

PLEASE TAKE FURTHER NOTICE, that, pursuant to said Order, and to §§ 503 and 504 of the Eminent Domain Procedure Law of the State of New York, each and every person interested in the real property acquired in the above-referenced proceeding and having any claim or demand on account thereof, shall have a period of one calendar year from the date of service of The Notice of Acquisition for this proceeding, to file a written claim with the Clerk of the Court of Bronx County, and to serve within the same time a copy thereof on the Corporation Counsel of the City of New York, Tax and Bankruptcy

Litigation Division, 100 Church Street, New York, NY 10007. Pursuant to EDPL § 504, the claim shall include:

- a. the name and post office address of the condemnee;
- reasonable identification by reference to the acquisition map, or otherwise, of the property affected by the acquisition, and the condemnee's interest therein;
- a general statement of the nature and type of damages claimed, including a schedule of fixture items which comprise part or all of the damages claimed; and,
- d. if represented by an attorney, the name, address and telephone number of the condemnee's attorney.

Pursuant to EDPL §503(C), in the event a claim is made for fixtures or for any interest other than the fee in the real property acquired, a copy of the claim, together with the schedule of fixture items, if applicable, shall also be served upon the fee owner of said real property.

#### EXHIBIT A

## PROPOSED SEWER AND WATER MAIN EASEMENTS IN LOT 100 BLOCK 5636 DAMAGE PARCEL 1 - Part of Lot 100 in Block 5636

All that certain plot, piece or parcel of land, with improvements thereof erected, situate, lying and being in the Borough and County of the Bronx, City and State of New York, as bounded and described as follows:

Beginning at a point on the westerly line of the said City Island Avenue, said point being distant 61.17 feet northwestwardly from the intersection of the southwesterly line of the said City Island Avenue with the northerly line of the said Kilroe Street:

Running thence, southeastwardly and along the southwesterly line of the said City Island Avenue, a distance of 60.00 feet to a point, said point being distant 1.17 feet northwestwardly from the intersection of the southwesterly line of the said City Island Avenue (varied width) with the northerly line of the said Kilroe Street.

Thence, eastwardly, forming an interior angle of 257°23'42" with the previous course and through the bed of City Island Avenue, a distance of 40.74 feet to a northwesterly prolongation of a southwesterly line of City Island Avenue (80 feet wide).

Thence, southeastwardly, forming an interior angle of 101°12′06" with the previous course, along the said northwesterly prolongation of the southwesterly line of City Island Avenue (80 feet wide) and through the bed of City Island Avenue, a distance of 35.44 feet to a point on the northerly line of lot 645 as shown on the "Map of Estate of Elizabeth R. B. King", filed as Map No. 53 on May 26, 1883.

Thence, westwardly, forming an interior angle of 79°20'06" with the previous course and through the beds of City Island Avenue and the said Kilroe Street (westward extent of Kilroe Street not shown on Final Map) and along the said northerly line of lot 645 as shown on the "Map of Estate of Elizabeth R. B. King" and its westerly prolongation, a distance of 355.23 feet to point of the exterior line of the water grant to Benjamin Palmer and others, dated May 27, 1763.

Thence, northwestwardly, forming an interior angle of 98°59'51" with the previous course and along the said exterior line of water grant to Benjamin Palmer and others, dated May 27, 1763, a distance of 350.00 feet to a point.

Thence, southeastwardly, forming an interior angle of  $41^{\circ}00'18$ " with the previous course and through tax lot 100 in the Bronx tax block 5636, a distance of 391.77 feet to a point.

Thence, eastwardly, forming an interior angle of  $219^{\circ}59'51$ " with the previous course and through tax lot 100 in the Bronx tax block 5636, a distance of 50.00 feet to the point of beginning.

This parcel consists of part of tax lot 100 in the Bronx tax block 5636 and comprises an area of 63,548 square feet or 1.45886 of an acre.

#### PROPOSED SEWER EASEMENT IN LOT 177 BLOCK 5636 DAMAGE PARCEL 2 - Part of Lot 177 in Block 5636

All that certain plot, piece or parcel of land, with improvements thereof erected, situate, lying and being in the Borough and County of the Bronx, City and State of New York, as bounded and described as follows:

Beginning at a point on the westerly line of Minnieford Avenue (48.10 feet wide) where the same is intersected by the northerly line of lot 629 as shown on the "Map of Estate of Elizabeth R. B. King", filed as Map No. 53 on May 26, 1883, said point being distant 75.70 feet northwardly from the intersection of the westerly line of the said Minnieford Avenue with the northerly line of the said Bridge Street;

Running thence, northwestwardly, forming an angle of 63°26'30" on its northerly side with the westerly line of the said Minnieford Avenue and along the said northerly line of lot 629 as shown on the "Map of Estate of Elizabeth R. B. King", a distance of 179 feet more or less to a point on the mean high water line as shown on the "Map of Estate of Elizabeth R. B. King", filed as Map No. 53 on May 26, 1883.

Thence, northeastwardly, forming an approximate interior angle of 65°17' with the previous course and along the said mean high water line as shown on the "Map of Estate of Elizabeth R. B. King", filed as Map No. 53 on May 26, 1883, through tax lot 177 in the Bronx tax block 5636, a distance of 28 feet more or less feet to a point on the said mean high water line.

Thence, northeastwardly, forming an approximate interior angle of 190°21' with the previous course and continuing along the said mean high water line as shown on the "Map of Estate of Elizabeth R. B. King", filed as Map No. 53 on May 26, 1883, through tax lot 177 in the Bronx tax block 5636, a distance of 10 feet more or less feet to a point.

Thence, southeastwardly, forming an approximate interior angle of 104°35' with the previous course, and through tax lot 177 in the Bronx tax block 5636, a distance of 147 feet more or less to a point on the westerly line of the said Minnieford Avenue.

Thence, southwardly, forming an interior angle of 116°33'30" with the previous course and along the westerly line of the said Minnieford Avenue, a distance of 39.13 feet to the point of beginning.

This parcel consists of part of tax lot 177 in the Bronx tax block 5636 and comprises an area of approximately 5,687 square feet or 0.13056 of an acre more or less.

## DAMAGE PARCEL 3 - Part of Lot 177 in Block 5636 and adjacent lands under water

All that certain plot, piece or parcel of land, with improvements thereof erected, situate, lying and being in the Borough and County of the Bronx, City and State of New York, as bounded and described as follows:

Commencing at a point on the westerly line of Minnieford Avenue (48.10 feet wide) where the same is intersected by the northerly line of lot 629 as shown on the "Map of Estate of Elizabeth R. B. King", filed as Map No. 53 on May 26, 1883, said point being distant 75.70 feet northwardly from the intersection of the westerly line of the said Minnieford Avenue with the northerly line of the said Bridge Street; thence northwestwardly, forming an angle of 63°26'30" on its northerly side with the westerly line of the said Minnieford Avenue and along the said northerly line of lot 629 as shown on the "Map of Estate of Elizabeth R. B. King", a distance of 179 feet more or less to a point on the mean high water line as shown on the "Map of Estate of Elizabeth R. B. King", filed as Map No. 53 on May 26, 1883, said point being the point of beginning;

Running thence, northwestwardly, continuing in the direction of the previous course, a distance of 20 feet more or less to a point on the mean high water line as located by NYC Department of Design and Construction in May 2014.

Thence, northeastwardly, forming an approximate interior angle of 78°23' with the previous course and along the said mean high water line as located by NYC Department of Design and Construction in May 2014, a distance of 35.7 feet to a point on the said mean high water line.

Thence, southeastwardly, forming an approximate interior angle of 101°37' with the previous course, and part of the distance through tax lot 177 in the Bronx tax block 5636, a distance of 27 feet more or less to a point on the mean high water line as shown on the "Map of Estate of Elizabeth R. B. King", filed as Map No. 53 on May 26, 1883.

Thence, southwestwardly, forming an approximate interior angle of 75°25′ with the previous course and along the said mean high water line as shown on the "Map of Estate of Elizabeth R. B. King", filed as Map No. 53 on May 26, 1883, through tax lot 177 in the Bronx tax block 5636, a distance of 10 feet more or less feet to a point.

Thence, forming an approximate interior angle of 169°39' with the previous course and continuing along the said mean high water line as shown on the "Map of Estate of Elizabeth R. B. King", filed as Map No. 53 on May 26, 1883, through tax lot 177 in the Bronx tax block 5636, a distance of 28 feet more or less feet to the point of beginning.

This parcel consists of an area between mean high water line as located by NYC Department of Design and Construction in May 2014 and the mean high water line as shown on the "Map of Estate of Elizabeth R. B. King", filed as Map No. 53 on May 26, 1883 partially located within tax lot 177 in the Bronx tax block 5636 and comprises an area of approximately 861 square feet or 0.00198 of an acre more or less. This property is being acquired subject to the interests of the State of New York, if any.

Dated: New York, NY April 23, 2018 ZACHARY W. CARTER Corporation Counsel of the City of New York Attorney for the Condemnor, 100 Church Street New York, NY 10007 (212) 356-2140

#### RICHMOND COUNTY

■ NOTICE

# IA PART 89 NOTICE OF PETITION INDEX NUMBER CY4509/2018 CONDEMNATION PROCEEDING

IN THE MATTER OF the Application of the CITY OF NEW YORK Relative to Acquiring Title in Fee Simple to Property, located in Staten Island, including All or Parts of

#### DAHLIA STREET

generally bounded by WOODROW ROAD and SHIFT PLACE, in the Borough of Staten Island, City and State of New York.

PLEASE TAKE NOTICE that the City of New York (the "City") intends to make an application to the Supreme Court of the State of New York, Richmond County, IA Part 89, for certain relief. The application will be made at the following time and place: At the Kings County Courthouse, located at 360 Adams Street, in the Borough of Brooklyn, City and State of New York, on Thursday, May 31, 2018, at 2:30 P.M., or as soon thereafter as counsel can be heard.

The application is for an order:

- authorizing the City to file an acquisition map in the Richmond County Clerk's Office;
- directing that, upon the filing of the order granting the relief sought in this petition and the filing of the acquisition map, title to the property sought to be acquired and described below shall vest in the City in fee simple absolute;
- providing that the compensation which should be made to the owners of the interests in real property sought to be acquired and described above be ascertained and determined by the Court without a jury;
- d. directing that within thirty days of the vesting of title to the property, the City shall cause a notice of acquisition to be published in at least ten successive issues of The City Record, an official newspaper published in the City of New York, and shall serve a copy of such notice by first class mail on each condemnee or his, her, or its attorney of record;
- e. directing that each condemnee shall have a period of two calendar years from the vesting date for this proceeding, in which to file a written claim, demand or notice of appearance with the Clerk of this Court and to serve a copy of the same upon the Corporation Counsel of the City of New York, 100 Church Street, New York, NY 10007.

The City of New York, in this proceeding, intends to acquire title in fee simple absolute to certain real property where not heretofore acquired for the same purpose, for the reconstruction of roadways, sidewalks and curbs, and appurtenances in the Borough of Staten Island, City and State of New York.

The real property which is to be acquired in fee simple absolute in this proceeding is described as follows:

**ALL** that certain plot, piece or parcel of land, with the building and improvements thereof erected, situate, lying and being in the borough of Staten Island, County of Richmond, City and State of New York, being bounded and described as follows:

**BEGINNING** at the corner formed by the intersection of the northerly side of Woodrow Road with the westerly side of Dahlia Street;

**RUNNING THENCE** along the westerly line of Dahlia Street, North 18 degrees 56 minutes 14 seconds West, a distance of 484.01 feet to a point:

**THENCE** North 73 degrees 34 minutes 22 seconds East, a distance of 50.00 feet to a point;

**THENCE** parallel or nearly parallel with the easterly side of Dahlia Street, South 18 degrees 53 minutes 13 seconds East, a distance of 497.09 feet to a point;

**THENCE** along a curve deflecting to the left with a radius of 10.97 feet and a central angle of 35 degrees 17 minutes 22 seconds, a distance of 6.67 feet to a point;

THENCE the following two courses and distances:

- South 78 degrees 24 minutes 46 seconds West, a distance of 36.06 feet to a point;
- South 82 degrees 08 minutes 46 seconds West, a distance of 15.87 feet to a point;

**THENCE** North 18 degrees 56 minutes 14 seconds West, a distance of 14.01 feet to the point or place of **BEGINNING**.

Surveys, maps or plans of the property to be acquired are on file in the office of the Corporation Counsel of the City of New York, 100 Church Street, New York, NY 10007.

PLEASE TAKE FURTHER NOTICE THAT, pursuant to Eminent Domain Procedure Law § 402(B)(4), any party seeking to oppose the acquisition must interpose a verified answer, which must contain specific denial of each material allegation of the petition controverted by the opponent, or any statement of new matter deemed by the opponent to be a defense to the proceeding. Pursuant to CPLR § 403, said answer must be served upon the office of the Corporation Counsel at least seven (7) days before the date that the petition is noticed to be heard.

Dated: New York, NY March 19, 2018

ZACHARY W. CARTER Corporation Counsel of the City of New York Attorney for the Condemnor 100 Church Street New York, NY 10007 Tel. (212) 356-2170

#### SEE MAP(S) IN BACK OF PAPER

m2-15

#### IA PART 89 NOTICE OF PETITION INDEX NUMBER CY4505/2018 CONDEMNATION PROCEEDING

IN THE MATTER OF the Application of the CITY OF NEW YORK Relative to Acquiring Title in Fee Simple to Property, located in Staten Island, including All or Parts of

## RUSTIC PLACE from CLEVELAND AVENUE to HILLSIDE TERRACE

in the Borough of Staten Island, City and State of New York.

PLEASE TAKE NOTICE, that the City of New York ("City") intends to make an application to the Supreme Court of the State of New York, Richmond County, IA Part 89, for certain relief. The application will be made at the following time and place: At the Kings County Courthouse, located at 360 Adams Street, in the Borough of Brooklyn, City and State of New York, on May 31, 2018, at 2:30 P.M., or as soon thereafter as counsel can be heard.

The application is for an order:

- authorizing the City to file an acquisition map in the Richmond County Clerk's Office;
- directing that, upon the filing of the order granting the relief sought in this petition and the filing of the acquisition map, title to the property sought to be acquired and described above shall vest in the City in fee simple absolute;
- providing that the compensation which should be made to the owners of the real property sought to be acquired and described above be ascertained and determined by the Court without a jury;
- d. directing that within thirty days of the vesting of title, the City shall cause a notice of acquisition to be published in at least ten successive issues of The City Record, an official newspaper published in the City of New York, and shall serve a copy of such notice by first class mail on each condemnee or his, her, or its attorney of record; and
- e. directing that each condemnee shall have a period of two calendar years from the vesting date for this proceeding, in which to file a written claim, demand or notice of appearance with the Clerk of this Court and to serve a copy of the same upon the Corporation Counsel of the City of New York, 100 Church Street, New York, NY 10007.

The City of New York, in this proceeding, intends to acquire title in fee simple absolute to certain real property where not heretofore acquired for the same purpose, for the construction of sanitary and storm sewers and appurtenances in the Borough of Staten Island, City and State of New York.

The real property that is to be acquired in fee simple absolute in this proceeding is described as follows:

#### Rustic Place from Cleveland Avenue to Hillside Terrace

**ALL** that certain plot, piece or parcel of land, with improvements thereof erected, situate, lying and being in the Borough of Staten Island, County of Richmond, City and State of New York, as bounded and described as follows:

**BEGINNING** at a point being the corner formed by the intersection of the northerly line of Rustic Place (50 feet wide) with the easterly line of Cleveland Avenue (60 feet wide);

**RUNNING THENCE** North 64 degrees 53 minutes 30 seconds East along said northerly line of Rustic Place, for a distance of 235.26 feet to an angle point;

**THENCE** North 41 degrees 02 minutes 11 seconds East along northwesterly line of said Rustic Place and its northeastwardly prolongation, for a distance of 214.92 feet to a point in the bed of Hillside Terrace (60 feet wide), said point being on the northeasterly line of Damage Parcel No. 5A as shown on Acquisition and Damage Map No. 4245;

**THENCE** South 48 degrees 54 minutes 22 seconds East through the bed of said Hillside Terrace and along northeasterly lines of Damage Parcels No. 5A and 6A as shown on said Acquisition and Damage Map No. 4245, for a distance of 50.00 feet to a point on the northeastwardly prolongation of the southeasterly line of the said Rustic Place;

**THENCE** South 41 degrees 02 minutes 11 seconds West along southeasterly line of said Rustic Place and its northeastwardly prolongation, for a distance of 225.43 feet to an angle point;

**THENCE** South 64 degrees 53 minutes 30 seconds West along southerly line of said Rustic Place, for a distance of 240.90 feet to a point being the intersection of said southerly line of Rustic Place with the easterly line of Cleveland Avenue;

**THENCE** North 30 degrees 44 minutes 18 seconds West along the northwestwardly prolongation of the said easterly line of Cleveland Avenue, for a distance of 50.24 feet back to the point or place of **BEGINNING** 

Above described parcel consists of bed of Rustic Place between Cleveland Avenue and Hillside Terrace. This parcel comprises an area of 22,912 Sq. Ft. or 0.52599 acres.

The above-described property shall be acquired subject to encroachments, if any, so long as said encroachments shall stand, as delineated on Damage and Acquisition Map No. 4245.

Surveys, maps or plans of the property to be acquired are on file in the office of the Corporation Counsel of the City of New York, 100 Church Street, New York, NY 10007.

PLEASE TAKE FURTHER NOTICE THAT, pursuant to EDPL § 402(B)(4), any party seeking to oppose the acquisition must interpose a verified answer, which must contain specific denial of each material allegation of the petition controverted by the opponent, or any statement of new matter deemed by the opponent to be a defense to the proceeding. Pursuant to CPLR § 403, said answer must be served upon the office of the Corporation Counsel at least seven (7) days before the date that the petition is noticed to be heard.

Dated: New York, NY March 23, 2018

ZACHARY W. CARTER Corporation Counsel of the City of New York Attorney for the Condemnor 100 Church Street New York, NY 10007 Tel. (212) 356-4064

SEE MAP(S) IN BACK OF PAPER

m2-15

#### I.A. PART 89 NOTICE OF PETITION INDEX NUMBER CY4510/2018 CONDEMNATION PROCEEDING

IN THE MATTER OF the Application of the CITY OF NEW YORK Relative to Acquiring Title in fee Simple to Property Known as Richmond County Tax Block 707, part of and adjacent to Lot 16, for the construction of the

#### VICTORY AND MANOR INTERSECTION PROJECT, STAGE 1,

Located in the area generally bounded by Victory Boulevard from east of Winthrop Place to Sommers Lane, in the Borough of Staten Island, City and State of New York.

PLEASE TAKE NOTICE that the City of New York (the "City") intends to make an application to the Supreme Court of the State of New York, Richmond County, IA Part 89 for certain relief.

The application will be made at the following time and place: at the Kings County Courthouse, located at 360 Adams Street, in the Borough of Brooklyn, City and State of New York, on Thursday, May 31, 2018, at 2:30 P.M., or as soon thereafter as counsel can be heard.

The application is for an order:

- Authorizing the City to file an acquisition map in the Richmond County Clerk's Office;
- b. Directing that, upon the filing of the order granting the relief sought in this petition and the filing of the acquisition map, title

- to the property sought to be acquired and described below shall vest in the City in fee simple absolute:
- c. Providing that the compensation which should be made to the owners of the property sought to be acquired and described below be ascertained and determined by the Court without a jury;
- d. Directing that within thirty days of the vesting of title to the property, the City shall cause a notice of acquisition to be published in at least ten successive issues of The City Record, an official newspaper published in the City of New York, and shall serve a copy of such notice by first class mail on each condemnee or his, her, or its attorney of record;
- e. Directing that each condemnee shall have a period of two calendar years from the vesting date for this proceeding, in which to file a written claim, demand or notice of appearance with the Clerk of this Court and to serve a copy of the same upon the Corporation Counsel of the City of New York, 100 Church Street, New York, NY, 10007.

The City of New York, in the proceeding, intends to acquire title in fee simple absolute to certain real property where not heretofore acquired for street purposes, including the reconstruction of sanitary sewers, water mains, roadways, sidewalks and curbs, and appurtenances in the Borough of Staten Island, City and State of New York.

The real property which is to be acquired in fee simple absolute in the proceeding is described as follows:

**ALL THAT** certain plot, piece or parcel of land, situate, lying and being in the Borough of State Island, County of Richmond, City and State of New York as bounded and described as follows:

**BEGINNING AT** a point formed by the intersection of the southerly right of way line of Victory Boulevard (100 feet wide) with the easterly line of Winthrop Place (50 feet wide), from said point of beginning;

**RUNNING THENCE** northwesterly, North 05 degrees – 46 minutes – 44 seconds west, a distance of 14.19 feet to a point;

**THENCE**, northeasterly, North 84 degrees – 11 minutes – 16 seconds east, a distance of 12.17 feet to a point;

**THENCE,** northwesterly, North 05 degrees – 45 minutes – 02 seconds west, a distance of 11.22 feet to a point;

**THENCE**, northeasterly, North 84 degrees – 14 minutes – 58 seconds east, a distance of 172.26 feet to a point;

**THENCE**, southeasterly, South 03 degrees – 09 minutes - 17 seconds east, a distance of 26.32 feet to a point;

**THENCE**, southwesterly, South 84 degrees – 31 minutes – 19 seconds west, a distance of 183.22 feet to the point and place of beginning.

Containing 4,617 square feet or 0.1060 acres.

Surveys, map or plans of the property to be acquired are on file in the office of the Corporation Counsel of the City of New York, 100 Church Street, New York, NY 10007.

PLEASE TAKE FURTHER NOTICE THAT, pursuant to Eminent Domain Procedure Law  $\S$  402(B)(4), any party seeking to oppose the acquisition must interpose a verified answer, which must contain specific denial of each material allegation of the petition controverted by the opponent, or any statement of new matter deemed by the opponent to be a defense to the proceeding. Pursuant to CPLR  $\S$  403, said answer must be served upon the office of the Corporation Counsel at least seven (7) days before the date that the petition is noticed to be heard.

Dated: New York, NY April 25, 2018 ZACHARY W. CARTER Corporation Counsel of the City of New York Attorney for the Condemnor, 100 Church Street New York, NY 10007 (212) 356-2170

SEE MAP(S) IN BACK OF PAPER

#### PROPERTY DISPOSITION

#### CITYWIDE ADMINISTRATIVE SERVICES

#### ■ SALE

The City of New York in partnership with PropertyRoom.com posts vehicle and heavy machinery auctions online every week at: https://www.propertyroom.com/s/nyc+fleet

All auctions are open to the public and registration is free.

Vehicles can be viewed in person by appointment at: Kenben Industries Ltd., 1908 Shore Parkway, Brooklyn, NY 11214. Phone: (718) 802-0022

m30-s11

#### OFFICE OF CITYWIDE PROCUREMENT

#### ■ NOTICE

The Department of Citywide Administrative Services, Office of Citywide Procurement is currently selling surplus assets on the internet. Visit http://www.publicsurplus.com/sms/nycdcas.ny/browse/home

To begin bidding, simply click on 'Register' on the home page.

There are no fees to register. Offerings may include but are not limited to: office supplies/equipment, furniture, building supplies, machine tools, HVAC/plumbing/electrical equipment, lab equipment, marine equipment, and more.

Public access to computer workstations and assistance with placing bids is available at the following locations:

- DCAS Central Storehouse, 66-26 Metropolitan Avenue, Middle Village, NY 11379
- DCAS, Office of Citywide Procurement, 1 Centre Street, 18th Floor, New York, NY 10007

j2-d31

#### **POLICE**

#### ■ NOTICE

## OWNERS ARE WANTED BY THE PROPERTY CLERK DIVISION OF THE NEW YORK CITY POLICE DEPARTMENT

The following list of properties is in the custody of the Property Clerk Division without claimants:

Motor vehicles, boats, bicycles, business machines, cameras, calculating machines, electrical and optical property, furniture, furs, handbags, hardware, jewelry, photographic equipment, radios, robes, sound systems, surgical and musical instruments, tools, wearing apparel, communications equipment, computers, and other miscellaneous articles.

Items are recovered, lost, abandoned property obtained from prisoners, emotionally disturbed, intoxicated and deceased persons; and property obtained from persons incapable of caring for themselves.

#### INQUIRIES

Inquiries relating to such property should be made in the Borough concerned, at the following office of the Property Clerk.

#### FOR MOTOR VEHICLES (All Boroughs):

- Springfield Gardens Auto Pound, 174-20 North Boundary Road, Queens, NY 11430, (718) 553-9555
- Erie Basin Auto Pound, 700 Columbia Street, Brooklyn, NY 11231, (718) 246-2030

#### FOR ALL OTHER PROPERTY

- Manhattan 1 Police Plaza, New York, NY 10038, (646) 610-5906
- Brooklyn 84th Precinct, 301 Gold Street, Brooklyn, NY 11201, (718) 875-6675
- Bronx Property Clerk 215 East 161 Street, Bronx, NY 10451, (718) 590-2806

- Queens Property Clerk 47-07 Pearson Place, Long Island City, NY 11101, (718) 433-2678
- Staten Island Property Clerk 1 Edgewater Plaza, Staten Island, NY 10301, (718) 876-8484

j2-d31

#### **PROCUREMENT**

#### "Compete To Win" More Contracts!

Thanks to a new City initiative - "Compete To Win" - the NYC Department of Small Business Services offers a new set of FREE services to help create more opportunities for minority and women-owned businesses to compete, connect and grow their business with the City. With NYC Construction Loan, Technical Assistance, NYC Construction Mentorship, Bond Readiness, and NYC Teaming services, the City will be able to help even more small businesses than before.

• Win More Contracts at nyc.gov/competetowin

"The City of New York is committed to achieving excellence in the design and construction of its capital program, and building on the tradition of innovation in architecture and engineering that has contributed to the City's prestige as a global destination. The contracting opportunities for construction/construction services and construction-related services that appear in the individual agency listings below reflect that commitment to excellence."

#### **HHS ACCELERATOR**

To respond to human services Requests for Proposals (RFPs), in accordance with Section 3-16 of the Procurement Policy Board Rules of the City of New York ("PPB Rules"), vendors must first complete and submit an electronic prequalification application using the City's Health and Human Services (HHS) Accelerator System. The HHS Accelerator System is a web-based system maintained by the City of New York for use by its human services Agencies to manage procurement. The process removes redundancy by capturing information about boards, filings, policies, and general service experience centrally. As a result, specific proposals for funding are more focused on program design, scope, and budget.

Important information about the new method

- Prequalification applications are required every three years.
- Documents related to annual corporate filings must be submitted on an annual basis to remain eligible to compete.
- Prequalification applications will be reviewed to validate compliance with corporate filings, organizational capacity, and relevant service experience.
- Approved organizations will be eligible to compete and would submit electronic proposals through the system.

The Client and Community Service Catalog, which lists all Prequalification service categories and the NYC Procurement Roadmap, which lists all RFPs to be managed by HHS Accelerator may be viewed at http://www.nyc.gov/html/hhsaccelerator/html/roadmap/roadmap.shtml. All current and prospective vendors should frequently review information listed on roadmap to take full advantage of upcoming opportunities for funding.

#### Participating NYC Agencies

HHS Accelerator, led by the Office of the Mayor, is governed by an Executive Steering Committee of Agency Heads who represent the following NYC Agencies:

Administration for Children's Services (ACS)

Department for the Aging (DFTA)

Department of Consumer Affairs (DCA)

Department of Corrections (DOC)

Department of Health and Mental Hygiene (DOHMH)

Department of Homeless Services (DHS)

Department of Probation (DOP)

Department of Small Business Services (SBS)

Department of Youth and Community Development (DYCD)

Housing and Preservation Department (HPD)

Human Resources Administration (HRA) Office of the Criminal Justice Coordinator (CJC)

To sign up for training on the new system, and for additional information about HHS Accelerator, including background materials, user guides and video tutorials, please visit www.nyc.gov/hhsaccelerator

#### AGING

#### CONTRACT PROCUREMENT AND SUPPORT SERVICES

■ AWARD

Human Services/Client Services

**DISCRETIONARY AWARDS** - BP/City Council Discretionary -PIN# 12518L0167001

The Department for the Aging, has awarded discretionary contracts, to each of the three (3) vendors shown below. The term of each of the contracts is from 7/1/17 to 6/30/18.

Bergen Basin Comm Development Corp. Millenium Development Corp. 2331 Bergen Avenue Brooklyn, NY 11234

EPIN: 12518L0167001 Amt: \$250,000

Jewish Community Council of Greater Coney Island Inc.

3001 West 37th Street Brooklyn, NY 11224

EPIN: 12518L0141001 Amt: \$279,891

Services and Advocacy for Gay, Lesbian, Bisexual, and Transgender Elders, Inc. 305 Seventh Avenue - 15th Floor

New York, NY 10001

EPIN: 12518L0160001 Amt: \$657,587

**☞** m4

#### **DESIGN AND CONSTRUCTION**

#### AGENCY CHIEF CONTRACTING OFFICE

■ AWARD

Construction / Construction Services

CONSTRUCTION OF STORM SEWER AND WATER MAIN IN 95TH STREET BETWEEN 160TH AVE AND 162ND AVE, ETC.-BOROUGH OF QUEENS - Competitive Sealed Bids -PIN# 85018B0057 - AMT: \$9,745,979.71 - TO: Paul J. Scariano Inc., 12 Potter Avenue, New Rochelle, NY 10801. PROJECT SEQ200490 • REHABILITATION OF PEDESTRIAN RAMP AT

DESIGNATED LOCATIONS- BOROUGH OF THE BRONX - Competitive Sealed Bids - PIN# 85018B0027 - AMT: \$6,664,977.00 -

- Competitive Sealed Bids - PIN# 85018B0027 - AMT: \$6,664,977.00 - TO: Paul J Scariano Inc., 12 Potter Avenue, New Rochelle, NY 10801. 
● RECONSTRUCTION OF EAST 25TH STREET PLAZA-BOROUGH OF MANHATTAN - Competitive Sealed Bids - PIN# 85017B0017 - AMT: \$5,391,204.36 - TO: Perfetto Contracting Co. Inc., 152 41st Street, Brooklyn, NY 11232. 
● CONSTRUCTION OF SANITARY SEWERS AND APPURTENANCES IN VARIOUS LOCATIONS - BOROUGH OF BROOKLYN - Competitive Sealed Bids - PIN# 85018B0062 - AMT: \$49,679.581.33 - TO: Triumph Construction Corp. 1354 Senece

BROOKLYN - Competitive Sealed Bids - PIN# 85018B0062 - AMT: \$49,679,581.33 - TO: Triumph Construction Corp., 1354 Seneca Avenue, Bronx, NY 10474.

● INSTALLATION OF WATER MAINS AND APPURTENANCES FOR NEW BUILDING CONSTRUCTION AND FOR IMPROVEMENTS TO THE NEW BUILDING CONSTRUCTION AND FOR IMPROVEMENT TO THE CITYS WATER MAIN DISTRIBUTION SYSTEM AND FIRE PROTECTION IN VARIOUS LOCATIONS-MANHATTAN - Competitive Sealed Bids - PIN# 85018B0002 - AMT: \$3,979,540.16 - TO: Paul J. Scariano Inc., 12 Potter Avenue, New Rochelle, NY 10801.

● RECONSTRUCTION OF DISTRIBUTION WATER MAIN IN SOUTH CONDUIT AVE ETC.-BOROUGH OF QUEENS -

SOUTH CONDUIT AVE ETC.-BOROUGH OF QUEENS Competitive Sealed Bids - PIN# 85018B0063 - AMT: \$5,653,305.28 TO: Maspeth Supply Co, LLC, 55-14 48th Street, Maspeth, NY 11378.

INSTALLATION OF SIDEWALKS, ADJACENT CURBS AND
PEDESTRIANS RAMPS NECESSARY IN VARIOUS

LOCATIONS - - Competitive Sealed Bids - PIN# 85018B0031 - AMT: \$1,693,771.00 - TO: Vales Construction Corp, 64 Cross Pond Road, Pound Ridge, NY 10576.

● INSTALLATION OF WATER MAINS AND APPURTENANCES FOR NEW BUILDING CONSTRUCTION AND FOR IMPROVEMENT TO THE CITYS WATER MAIN DISTRIBUTION SYSTEM AND FIRE PROTECTION IN VARIOUS LOCATION-STATEN ISLAND AND BROOKLYN - Competitive Sealed Bids -

PIN# 85018B0068 - AMT: \$4,650,000.00 - TO: J. Pizzirusso Landscaping Corp, 7104 Avenue W, Brooklyn, NY 11234.

**◆** m4

## **DISTRICT ATTORNEY - NEW YORK COUNTY**

#### PURCHASING

■ SOLICITATION

Construction / Construction Services

GENERAL CONTRACTOR FOR INTERIOR OFFICE RENOVATION - Competitive Sealed Bids - PIN# 20180600076 -Due 6-4-18

• SPRINKLER FIRE SUPPRESSION CONTRACTOR FOR INTERIOR OFFICE RENOVATION - Competitive Sealed Bids -PIN# 20180600024 - Due 6-4-18

• PLUMBING CONTRACTOR FOR INTERIOR OFFICE RENOVATION - Competitive Sealed Bids - PIN# 20180600023 -Due 6-4-18

• MECHANICAL CONTRACTOR FOR INTERIOR OFFICE **RENOVATION** - Competitive Sealed Bids - PIN# 20180600025 -Due 6-4-18

• ELECTRICAL CONTRACTOR FOR INTERIOR OFFICE RENOVATION - Competitive Sealed Bids - PIN# 20180600077 -Due 6-4-18

Use the following address unless otherwise specified in notice, to secure, examine or submit bid/proposal documents, vendor prequalification and other forms; specifications/blueprints; other information; and for opening and reading of bids at date and time specified above.

District Attorney - New York County, tellasonl@dany.nyc.gov. Lisa Tellason (212) 335-9823; tellasonl@dany.nyc.gov

**ず** m4

#### **FINANCE**

#### AGENCY CHIEF CONTRACTING OFFICE

■ AWARD

Goods

 $\begin{tabular}{ll} \textbf{TONER CARTRIDGES} - Innovative Procurement - Other - PIN# 83618IM0001 - AMT: $136,102.30 - TO: Photikon Corporation, \\ \end{tabular}$ Inc., 100 Photikon Drive, Fairport, NY 14450.

This Award was made in accordance with the innovated procurement method, PPB Rules 3-12, that would allow for MWBE purchases up to \$150K.

**≠** m4

## HEALTH AND MENTAL HYGIENE

#### AGENCY CHIEF CONTRACTING OFFICE

■ INTENT TO AWARD

Services (other than human services)

VIDEO INTERACTION PROJECT (VIP) - Sole Source - Available only from a single source - PIN# 19PH008701R0X00 - Due 5-17-18 at 10:00 A.M.

DOHMH intends to enter a Sole Source agreement with New York University (NYU) for the Video Interaction Project (VIP), which will be conducted at Elmhurst Hospital in New York City. VIP is a parent education program that utilizes pediatric primary care to decrease poverty-related achievement gaps in child development and school readiness through promotion of positive parenting activities. VIP was developed to support the Division of Family Child Health's Early Childhood Health and Development Unit, which is geared toward promoting the health and development of children from birth to age five. DOHMH determined that NYU is the sole provider of these services as the VIP was developed by and is copyrighted by Pediatricians and Pediatrician Researchers at NYU. In addition, NYU is the only entity with the expertise and experience to implement and support the development and implementation of new VIP sites.

Any vendor that believes they can also provide these services are welcome to submit an expression of interest via email to bnedd@health. nyc.gov, no later than 5/17/2018, by 10:00 A.M. All questions and concerns regarding this sole source should also be submitted via email.

Use the following address unless otherwise specified in notice, to secure, examine or submit bid/proposal documents, vendor prequalification and other forms; specifications/blueprints; other information; and for opening and reading of bids at date and time specified above.

Health and Mental Hygiene, Gotham Center, 42-09 28th Street, CN 30A, Long Island City, NY 11101. Brianna Nedd (347) 396-6799;

Fax: (347) 396-6758; bnedd@heath.nyc.gov

m1-7

#### **COMMISSION ON HUMAN RIGHTS**

■ AWARD

Services (other than human services)

#### MICROSOFT DYNAMICS SOLUTIONS DEVELOPER -

Innovative Procurement - Other - PIN# 226002 - AMT: \$47,600.00 - TO: Global IT Solutions USI Inc., 1133 East 35th Street, Suite # 2D, Brooklyn, NY 11210.

The CCHR intends to procure a Microsoft Dynamics Solutions Developer, pursuant to PPB Rule 3-12. This procurement opportunity is limited to businesses certified as Minority or Women-Owned Business Enterprises, pursuant to Section 1304 of the New York City Charter.

The Microsoft Dynamics Solutions Developer consultant will collaborate with other software developers, business analysts, software architects and IT professionals to configure, develop and enhance the Commission's Microsoft Dynamics Solution.

The City's new M/WBE Procurement method, requires that all M/WBE encumbrances between \$20K to \$150K be posted in the City Record.

• DATA INTEGRITY ANALYST - Innovative Procurement - Other - PIN# 226003 - AMT: \$35,100.00 - TO: RMT Tracking Corporation, 112 West 34th Street, 18th Floor, New York, NY 10120.

The CCHR intends to procure a Data Integrity Analyst, pursuant to PPB Rule 3-12. This procurement opportunity is limited to businesses certified as Minority or Women-Owned Business Enterprises, pursuant to Section 1304 of the New York City Charter.

The Data Integrity Analyst will be responsible for cleansing and analyzing data from our Case Tracking System and Matter Management System.

The City's new M/WBE Procurement method, requires that all M/WBE encumbrances between \$20K to \$150K be posted in the City Record.

• QUALITY ASSURANCE CONSULTANT - Innovative
Procurement - Other - PIN# 226001 - AMT: \$34,125.00 - TO: UAO
Enterprise Inc., 1227 North 4th Street, Philadelphia, PA 19122.
The CCHR intends to procure a Quality Assurance consultant, pursuant to PPB Rule 3-12. This procurement opportunity is limited to businesses certified as Minority or Women-Owned Businesse Enterprises, pursuant to Section 1304 of the New York City Charter.
The Quality Assurance consultant will test the acceptability of its Microsoft Dynamics solution by performing functional, system and regression testing of Microsoft Dynamics.

The City's new M/WBE Procurement method, requires that all M/WBE encumbrances between \$20K to \$150K be posted in the City Record.

**ず** m4

#### PARKS AND RECREATION

■ VENDOR LIST

Construction Related Services

PREQUALIFIED VENDOR LIST: GENERAL CONSTRUCTION, NON-COMPLEX GENERAL CONSTRUCTION SITE WORK ASSOCIATED WITH NEW YORK CITY DEPARTMENT OF PARKS AND RECREATION ("DPR" AND/OR "PARKS") PARKS AND PLAYGROUNDS CONSTRUCTION AND RECONSTRUCTION PROJECTS.

DPR is seeking to evaluate and pre-qualify a list of general contractors (a "PQL") exclusively to conduct non-complex general construction site work involving the construction and reconstruction of DPR parks and playgrounds projects not exceeding \$3 million per contract ("General Construction").

By establishing contractor's qualification and experience in advance, DPR will have a pool of competent contractors from which it can draw to promptly and effectively reconstruct and construct its parks, playgrounds, beaches, gardens and green-streets. DPR will select contractors from the General Construction PQL for non-complex general construction site work of up to \$3,000,000.00 per contract, through the use of a Competitive Sealed Bid solicited from the PQL generated from this RFQ.

The vendors selected for inclusion in the General Construction PQL will be invited to participate in the NYC Construction Mentorship. NYC Construction Mentorship focuses on increasing the use of small NYC contracts, and winning larger contracts with larger values. Firms participating in NYC Construction Mentorship will have the opportunity to take management classes and receive on-the-job training provided by a construction management firm.

 $\rm DPR$  will only consider applications for this General Construction PQL from contractors who meet any one of the following criteria:

- The submitting entity must be a Certified Minority/Woman Business enterprise (M/WBE)\*;
- 2) The submitting entity must be a registered joint venture or have a valid legal agreement as a joint venture, with at least one of the entities in the joint venture being a certified M/WBE\*;
- 3) The submitting entity must indicate a commitment to sub-contract no less than 50 percent of any awarded job to a certified M/WBE for every work order awarded.

\* Firms that are in the process of becoming a New York City-Certified M/WBE, may submit a PQL application and submit a M/WBE Acknowledgement Letter, which states the Department of Small Business Services has begun the Certification process.

Application documents may also be obtained online at: http://a856-internet.nyc.gov/nycvendoronline/home.asap.; or http://www.nycgovparks.org/opportunities/business.

Use the following address unless otherwise specified in notice, to secure, examine or submit bid/proposal documents, vendor prequalification and other forms; specifications/blueprints; other information; and for opening and reading of bids at date and time specified above.

Parks and Recreation, Olmsted Center Annex, Flushing Meadows— Corona Park, Flushing, NY 11368. Alicia H. Williams (718) 760-6925; Fax: (718) 760-6885; dmwbe.capital@parks.nyc.gov

i2-d31

#### **PUBLIC LIBRARY - QUEENS**

■ SOLICITATION

Human Services / Client Services

# PRE-EMPLOYMENT FULL BACKGROUND CHECK SERVICES - Request for Proposals - PIN# 1117-1 - Due 5-25-18 at 3:00 P.M.

*Use the following address* unless otherwise specified in notice, to secure, examine or submit bid/proposal documents, vendor prequalification and other forms; specifications/blueprints; other information; and for opening and reading of bids at date and time specified above.

Public Library - Queens, 89-11 Merrick Boulevard, Jamaica, NY 11432. William R. Funk (718) 990-0782; Fax: (718) 658-2945; rfpcotract@queenslibrary.org



**ኇ** m4

#### SCHOOL CONSTRUCTION AUTHORITY

■ SOLICITATION

Construction / Construction Services

**FIRE ALARM/PA/CLOCK SYSTEMS** - Competitive Sealed Bids - PIN# SCA18-17740D-1 - Due 5-18-18 at 11:00 A.M.

IS 162 (Brooklyn

SCA system-generated category: \$1,000,001 to \$4,000,000 Pre-Bid Meeting Date: May 7, 2018, at 11:00 A.M., at 1390 Willoughby Avenue, Brooklyn, NY 11237.

Potential bidders are encouraged to attend, but this walkthrough is not mandatory. Meet at the Custodian's Office. Bidders must be Pre-Qualified by the SCA at the time of Bid opening.

Use the following address unless otherwise specified in notice, to secure, examine or submit bid/proposal documents, vendor prequalification and other forms; specifications/blueprints; other information; and for opening and reading of bids at date and time specified above.

School Construction Authority, 30-30 Thomson Avenue, Long Island City, NY 11101. Edison Aguilar (718) 472-8641; Fax: (718) 472-8290; eaguilar@nycsca.org

#### TRANSPORTATION

**BRIDGES** 

■ VENDOR LIST

Services (other than human services)

#### PRE-QUALIFICATION LIST FOR BRIDGE DESIGN AND CONSTRUCTION SUPPORT SERVICES AND RESIDENT ENGINEERING INSPECTION SERVICES

The Department of Transportation invites engineering firms to be considered for inclusion on the agency's Pre-Qualified Lists (FY'19/ FY'20) for the following categories of service: (1) Bridge Design and Construction Support Services and/or (2) Bridge Resident Engineering Inspection (REI) Services. In order for a firm to be Pre-Qualified the firm must meet specific criteria requirements as stated on the Pre-Qualification Forms and SF330 Forms which can be obtained from the New York City Department of Transportation (NYCDOT). Information and applications to be included on such lists may be submitted at any time. The information and applications may be obtained from the NYCDOT's Agency Chief Contracting Office or from DOT's website (http://www.nyc.gov/html/dot/html/about/doing-business. shtml). Firms already on the Pre-Qualified Lists will need to be re-certified for inclusion on the list(s).

For the two categories described above, three (3) lists (Large, Medium and Small) are established according to project size. No firm may be placed on more than two of the three lists for the Bridge Design and Construction Support Services or the Bridge Resident Engineering Inspection Services category. Firms that are placed on these Pre-Qualified lists may be invited to receive RFPs (Request for Proposals) on selected Capital Bridge Projects without additional public notification. The Pre-Qualification Lists are as follows:

SMALL BRIDGE DESIGN/REI: (for projects less than \$15 million construction cost

MEDIUM BRIDGE DESIGN/REI: (for projects of \$15 to \$40 million construction cost)

LARGE BRIDGE DESIGN/REI: (for projects in excess of \$40 million construction cost)

Use the following address unless otherwise specified in notice, to secure, examine or submit bid/proposal documents, vendor prequalification and other forms; specifications/blueprints; other information; and for opening and reading of bids at date and time specified above.

Transportation, Office of the Agency Chief Contracting Officer, 55 Water Street, 8th Floor, Room 825, New York, NY 10041, Hours 10:00 A.M. to 3:00 P.M., Monday thru Friday. Window Services (212) 839-9308.

**≠** m4-10

#### IT AND TELECOM

■ AWARD

Services (other than human services)

COMMVAULT PREMIER SOFTWARE MAINTENANCE SUPPORT AND COMMVAULT MANAGED SERVICES SUPPORT - Innovative Procurement - Available only from a single source - PIN# 841-2-18 - AMT: \$87,564.43 - TO: Compulink Technologies Inc., 260 West 39th Street, #302, New York, NY 10018.

**≠** m4

#### SIDEWALK MANAGEMENT

■ AWARD

Goods

VARIOUS BARRICADES FOR DOT SIM - Innovative Procurement - Other - PIN# 84118PO104SIM - AMT: \$100,000.00 - TO: Traffic Lane Closures, LLC, PO Box 726, Brewster, NY 10509.

Pursuant to Section 3-12 of the New York City Procurement Policy Board (PPB) Rules NYCDOT has procured Barricades

The New York City Department of Transportation (NYCDOT) on behalf of all New York City agencies and entities subject to the New York City Procurement Policy Board (PPB) Rules, utilized the Innovative Procurement Method under Section 3-12 of the Procurement Policy Board Rules.

TRAFFIC

■ SOLICITATION

Construction / Construction Services

INSTALLATION AND REMOVAL OF BICYCLE FACILITY PAVEMENT MARKINGS IN ALL BOROUGHS, CITY OF NEW YORK - Competitive Sealed Bids - PIN# 84117MBTR119 - Due 6-4-18 at 11:00 A.M.

The DBE goal for this project is 3 percent. A printed copy of the bid can also be purchased. A deposit of \$50.00 is required for the bid documents in the form of a Certified Check or Money Order payable to: New York City Department of Transportation. NO CASH ACCEPTED. Company address, telephone and fax numbers are required when picking up contract documents. (Entrance is located on the South Side of the Building facing the Vietnam Veterans Memorial). Proper of the Bunding facing the victual veterals removed. Floper government issued identification is required for entry to the building (driver's license, passport, etc.). A Pre-Bid Meeting (Optional) will be held on May 14, 2018, at 2:00 P.M., at 55 Water Street, Ground Floor Conference Room, New York, NY 10041. For additional information, please contact Shaneza Shinath at (212) 839-9294

Use the following address unless otherwise specified in notice, to secure, examine or submit bid/proposal documents, vendor prequalification and other forms; specifications/blueprints; other information; and for opening and reading of bids at date and time specified above.

Transportation, Contract Management Unit, 55 Water Street, Ground

Floor, New York, NY 10041. Bid Window (212) 839-9435.

**ず** m4

#### CONTRACT AWARD HEARINGS

NOTE: INDIVIDUALS REQUESTING SIGN LANGUAGE INTERPRETERS/TRANSLATORS SHOULD CONTACT THE MAYOR'S OFFICE OF CONTRACT SERVICES PUBLIC HEARINGS UNIT, 253 BROADWAY, 9TH FLOOR, NEW YORK, NY 10007, (212) 788-7490, NO LATER THAN TEN (10) BUSINESS DAYS PRIOR TO THE PUBLIC HEARING. TDD USERS SHOULD CALL VERIZON RELAY SERVICES.

#### **AGING**

■ PUBLIC HEARINGS

NOTICE IS HEREBY GIVEN that a Contract Public Hearing, will be held on Monday, May 14, 2018, at the Department for the Aging, 2 Lafayette Street, 4th Floor Conference Room, Borough of Manhattan, commencing at 11:30 A.M. on the following:

IN THE MATTER OF the ten (10) proposed contracts between the Department for the Aging of the City of New York and the Contractors listed below, for the provision of Caregiver Services for older adults in NYC. The term of these contracts will be from July 1, 2018 to June 30, 2019, with no renewal options. The contract amounts and the Community Districts in which the programs are located are identified below:

	Contractor/Address	E-PIN/PIN	Amount	Boro/ CDs
1	Presbyterian Senior Services- 2095 Broadway, Suite 409, New York, NY 10023	EPIN 12510P0002001N002/ PIN 12519CARE1K1	\$772,666	Bronx, CDs 1-12
2	Presbyterian Senior Services - 2095 Broadway, Suite 409, New York, NY 10023	EPIN 12515X0005CNVN002/ PIN 12519CARE14K	\$772,543	Bronx. Borough Wide
3	Heights & Hills Inc. 57 Willoughby Street - 4 <sup>th</sup> Floor, Brooklyn, NY 11201	EPIN 12510P0007001N002/ PIN 12519CARE2K4	\$770,765	Brooklyn, CDs 2,6,7,8,9 &17
4	Services Now for Adult Persons - 80-45 Winchester Boulevard/Building 4/CBU 29, Queens Village, NY 11427	EPIN 12510P0012001N001/ PIN 12519CARE4K3	\$769,814	Queens, CDs 10,12,13 &14

5	Sunnyside Community Services Inc 43-31 39 <sup>th</sup> Street, Sunnyside, NY 11104	EPIN 12510P0004001N003/ PIN 12519CARE4K1	\$768,065	Queens, CDs 1-6 & 9
6	Jewish Community Center of Staten Island Inc 1466 Manor Road, Staten Island, NY 10314	EPIN 12510P0017CNVN002/ PIN 12519CARE5K1	\$780,920	Staten Island CDs 1, 2 & 3
7	Jewish Association for Services for the Aged - 247 West 37 <sup>th</sup> Street, 9 <sup>th</sup> Floor, New York, NY 10018	EPIN 12510P0003001N002/ PIN 12519CARE2K2	\$770,495	Brooklyn CDs 9, 13 14, 15, 17 & 18
8	VISIONS - 500 Greenwich Street, 3 <sup>rd</sup> Floor, New York, NY 10013	EPIN 12510P0008001N002/ PIN 12519CARE6K5	\$777,001	Citywide
9	Services and Advocacy for Gay, Lesbian, Bisexual and Transgender - 305 Seventh Avenue, 15 <sup>th</sup> Floor, New York, NY 10001	EPIN 12510P00010001N002/ PIN 12519CARE6K3	\$767,858	Citywide
10	Hamilton- Madison House - 253 South Street, 2 <sup>nd</sup> Floor, New York, NY 10002	EPIN 12510P0016CNVN002/ PIN 12519CARE6K1	\$774,874	Citywide

The proposed contracts have been selected by Negotiated Acquisition Extension, pursuant to Section 3-04 (b)(2)(iii) of the PPB Rules.

Anyone who wishes to speak at this Public Hearing should request to do so in writing. The written request must be received by the Agency within 5 business days after publication of this notice. Written request to speak should be sent to Erkan Solak, Agency Chief Contracting Officer, at the Department for the Aging (DFTA), 2 Lafayette Street, Room 400, New York, NY 10007. If DFTA receives no written requests to speak within the prescribed time, DFTA reserves the right not to conduct the Public Hearing.

A draft copy of the proposed contracts are available for public inspection at the Office of the Department for the Aging, Contract Procurement and Support Services, 2 Lafayette Street, Room 400, New York, NY 10007, on business days, from May 4, 2018 to May 14, 2018, excluding holidays, from 10:00 A.M. to 4:00 P.M.

Accessibility questions: Michelle Biondi (212) 602-7747, mbiondi@aging.nyc.gov, by: Wednesday, May 9, 2018, 10:00 A.M.



 ${\bf NOTICE~IS~HEREBY~GIVEN}$  that a Contract Public Hearing, will be held on Monday, May 14, 2018, at the Department for the Aging, 2 Lafayette Street, 4th Floor, Conference Room, Borough of Manhattan, commencing at 11:30 A.M. on the following:

**IN THE MATTER OF** the twenty two (22) proposed contracts between the Department for the Aging of the City of New York and the Contractors listed below, for the provision of Home Delivered Meals in NYC. The term of these contracts will be from July 1, 2018 to June 30, 2019 with no renewal options. The contract amounts and the Community Districts in which the programs are located are identified below.

	Contractor/Address	E-PIN/PIN	Amount	Boro/ CDS
1	Jewish Association for Services for the Aged - 247 West 37th Street, 9th Floor New York, NY 10018	EPIN 12508P0047CNVN004/ PIN 12519HMNA29G	\$2,062,461	Brooklyn, CDs 13 and 15
2	Jewish Association for Services for the Aged - 247 West 37th Street, 9th Floor New York, NY 10018	EPIN 12508P0045CNVN005/ PIN 12519HMNA46G	\$816,259	Queens CD 14
3	Jewish Association for Services for the Aged - 247 West 37th Street, 9th Floor New York, NY 10018	EPIN 12508P0046CNVN004/ PIN 12519HMNA29E	\$1,800,848	Brooklyn, CDs 12 &14

4	Catholic Charities Neighborhood Svs 191 Joralemon Street, 14 <sup>th</sup> Floor Brooklyn, NY 11201	EPIN 12508P0036CNVN004/ PIN 12519HMNA46E	\$2,167,377	Queens CDs 9, 10 & 12
5	Catholic Charities Neighborhood Svs 191 Joralemon Street, 14 <sup>th</sup> Floor Brooklyn, NY 11201	EPIN 12511X0007CNVN004/ PIN 12519HMNA46N	\$1,222,830	Queens CDs 1 & 3
6	Catholic Charities Neighborhood Svs 191 Joralemon Street, 14 <sup>th</sup> Floor Brooklyn, NY 11201	EPIN 12509N0054CNVN003/ PIN 12519HMNA46H	\$1,218,629	Queens CDs 8,11 and 13
7	Corona Congregational Church - 102-18 34 <sup>th</sup> Avenue, Corona, NY 11368	EPIN 12511X0008CNVN004/ PIN 12519HMNA46S	\$1,193,493	Queens CD 3
8	Peter Cardella Senior Citizen Center - 68-52 Fresh Pond Road, Ridgewood, NY 11385	EPIN 12511X0006CNVN004/ PIN 12519HMNA46P	\$937,461	Queens CD 5
9	Services Now for Older Adult Persons - 80-45 Winchester Boulevard/Building 4/CBU 29, Queens Village, NY 11427	EPIN 12512X0006CNVN003/ PIN 12519HMNA46J	\$750,777	Queens, CD 13
10	Riseboro Community Partnership 555 Bushwick Avenue Brooklyn, NY 11206	EPIN 12508P0048CNVN004/ PIN 12519HMNA29R	\$1,440,411	Brooklyn CD 4
11	Riseboro Community Partnership 555 Bushwick Avenue Brooklyn, NY 11206	EPIN 12514X0001CNVN003/ PIN 12519HMNA29H	\$1,880,164	Brooklyn CD 4
12	Bay Ridge Center, Inc 411 Ovington Avenue Brooklyn, NY 11209	EPIN 12515X0001CNVN003/ PIN 12519HMNA29F	\$1,321,137	Brooklyn CD 10
13	Wayside Outreach Development Inc. 460 Dumont Avenue Brooklyn, NY 11212	EPIN 12508P0032CNVN004/ PIN 12519HMNA29D	\$2,108,141	Brooklyn CDs 16, 18 and 5
14	Regional Aid for Interim Needs - 811 Morris Park Avenue Bronx, NY 10462	EPIN 12508P0025CNVN004/ PIN 12519HMNA15Z	\$2,021,691	Bronx CDs 7, 8, 11 and 12
15	Regional Aid for Interim Needs - 811 Morris Park Avenue Bronx, NY 10462	EPIN 12508P0027CNVN004/ PIN 12519HMNA15Y	\$1,376,750	Bronx CDs 9 and 10
16	Queens Community House - 108-25 62 <sup>nd</sup> Drive, Forest Hills, NY 11375	EPIN 12511X0009CNVN004/ PIN 12519HMNA46R	\$1,543,917	Queens CD 6
17	Mid-Bronx Senior Citizens Council, Inc 900 Grand Concourse Bronx, NY 10451	EPIN 12508P0050CNVN004/ PIN 12519HMNA15X	\$1,986,910	Bronx CDs 1, 2, 3, 4, 5 and 6
18	Charles A. Walburg - 163 West 125th Street, Room 1320, New York, NY 10027	EPIN 12508P0034CNVN004/ PIN 12519HMNA36J	\$2,124,974	Manhattan CDs 9, 10 and 12
19	Stanley M. Isaacs Neighborhood Center Inc 415 East 93 <sup>rd</sup> Street, New York, NY 10128	EPIN 12508P0051CNVN004/ PIN 12519HMNA36H	\$2,220,177	Manhattan CDs 8 and 11
20	Henry Street Settlement - 265 Henry Street, New York, NY 10002	EPIN 12508P0037CNVN004/ PIN 12519HMNA36F	\$2,960,627	Manhattan CDs 1, 2, 3, 5 and 6

21 Encore Community \$2,405,605 Manhattan 12508P0030CNVN004/ CDs 4 and 7 Services PIN 12519HMNA36G 239 West 49th Street, New York, NY 10019 22 Meals on Wheels of S.I.-EPIN \$2,839,970 Staten 12508P0024CNVN004/ 304 Port Richmond Island PIN 12519HMNA556 CDs 1, 2, 3 Staten Island, NY 10302

The proposed contracts are being funded through a Negotiated Acquisition Extension, pursuant to Section 3-04(b)(2)(iii) of the PPB Rules

Anyone who wishes to speak at this Public Hearing should request to do so in writing. The written request must be received by the Agency within 5 business days after publication of this notice. Written request to speak should be sent to Erkan Solak, Agency Chief Contracting Officer, at the Department for the Aging (DFTA), 2 Lafayette Street, Room 400, New York, NY 10007. If DFTA receives no written requests to speak within the prescribed time, DFTA reserves the right not to conduct the Public Hearing.

A draft copy of the proposed contracts are available for public inspection at the Office of the Department for the Aging, Contract Procurement and Support Services, 2 Lafayette Street, Room 400, New York, NY 10007, on business days, from May 4, 2018 to May 14, 2018, excluding Holidays, from 10:00 A.M. to 4:00 P.M.

Accessibility qestions: Michelle Biondi (212) 602-7747, mbiondi@aging. nyc.gov, by: Wednesday, May 9, 2018, 10:00 A.M.



**☞** m4

#### CITYWIDE ADMINISTRATIVE SERVICES

**■ PUBLIC HEARINGS** 

**NOTICE IS HEREBY GIVEN** that a Contract Public Hearing, will be held on Thursday, May 17, 2018, in Spector Hall, 22 Reade Street, Main Floor, Borough of Manhattan, commencing at 10:00 A.M. on the following:

IN THE MATTER OF a proposed contract between the Department of Citywide Administrative Services of the City of New York, on behalf of New York City Department of Homeless Services, and American Science & Engineering Inc. (AS&E), 829 Middlesex Turnpike, Billerica, MA 01821, for procuring Mini Z Handheld X-Ray Machines. The proposed contract is in the amount of \$148,856.00. The term of the contract will be two years from the date of Notice of Award. PIN #: 8571800228, E-PIN #: 07118S0003001.

The proposed contractor has been selected by Sole Source Procurement Method, pursuant to Section 3-05 of the Procurement Policy Board Rules.

A draft copy of the contract may be inspected at the Office of Citywide Procurement, Vendor Relation Unit, 1 Centre Street, 18th Floor, New York, NY 10007, on business days, excluding legal holidays, from May 4, 2018 to May 17, 2018, between the hours of 9:00 A.M. and 4:00 P.M.



**≠** m4

## **CONSUMER AFFAIRS**

■ PUBLIC HEARINGS

**NOTICE IS HEREBY GIVEN** that a Contract Public Hearing, will be held on Thursday, May 17, 2018, in Spector Hall, 22 Reade Street, Borough of Manhattan, commencing at 10:00 A.M., on the following:

IN THE MATTER OF a proposed contract between the Department of Consumer Affairs and Ariva, Inc., 69 East 167th Street, Bronx, NY 10452, for the provision of the Ready to Rent program, which seeks to help New York City residents increase their awareness of and access to affordable housing. The term of this contract shall be from July 1, 2017 to June 30, 2018. The contract amount will be \$230,000.00. E-PIN #: 86618L0001001.

The proposed contractor is being funded through City Council Discretionary Funds appropriation, pursuant to Section 1-02 (e) of the Procurement Policy Board Rules.

A draft copy of the proposed contract is available for public inspection at the New York City Department of Consumer Affairs, Office of the

Agency Chief Contracting Officer, 42 Broadway, 8th Floor, New York, NY 10004, from May 4, 2018 to May 17, 2018, from 10:00 A.M. and 3:00 P.M.



**≠** m4

#### CORRECTION

■ PUBLIC HEARINGS

**NOTICE IS HEREBY GIVEN** that a Contract Public Hearing, will be held on Thursday, May 17, 2018, in Spector Hall, 22 Reade Street, Main Floor, Borough of Manhattan, commencing at 10:00 A.M. on the following:

IN THE MATTER OF a proposed Purchase Order/Contract between the Department of Correction of the City of New York and Derive Technologies LLC., located at 110 William Street, 14th Floor, New York, NY 10038, for Hewlett-Packard Executive laptops. The amount of this Purchase Order/Contract will be \$147,985.68. The term will be from the contract registration to June 30, 2018. PIN #: 072 2-1602-0226-2018.

The Vendor has been selected, pursuant to Section 3-12 of the Procurement Policy Board Rules.

A draft copy of the Purchase Order/Contract will be available for public inspection at the Office of NYC Department of Correction, Central Office of Procurement, 75-20 Astoria Boulevard, Suite 160, East Elmhurst, NY 11370, from May 4, 2018 to May 17, 2018, excluding weekends and holidays, from 9:00 A.M. and 4:00 P.M.



**≠** m4

NOTICE IS HEREBY GIVEN that a Contract Public Hearing will be held on Thursday, May 17, 2018, in Spector Hall, 22 Reade Street, Borough of Manhattan, commencing at 10:00 A.M. on the following:

IN THE MATTER OF a proposed contract between the Department of Correction of the City of New York and Zayo Group LLC, 414 West 14th Street, New York, NY 10014, for dark fiber internet network for the New York City Department of Correction. The contract is in the amount of \$316,800.00. The term of this Agreement is from March 1, 2018 to February 28, 2021, unless terminated sooner, pursuant to the Agreement. PIN #: 072 2-1602-0210-2018, E-PIN #: 0728U0009001.

The proposed contract is a Subscription, pursuant to Section 1-02 (f)(5) of the Procurement Policy Board Rules.

A draft copy of the contract may be inspected at the NYC Department of Correction, Central Office of Procurement, 75-20 Astoria Boulevard, Suite 160, East Elmhurst, NY 11370, commencing May 4, 2018 to May 17, 2018, exclusive of Saturdays, Sundays and Holidays, between the hours of 9:00 A.M. and 4:00 P.M.



**☞** m4

## DESIGN AND CONSTRUCTION

■ PUBLIC HEARINGS

**NOTICE IS HEREBY GIVEN** that a Contract Public Hearing, will be held on Thursday, May 17, 2018, in Spector Hall, 22 Reade Street, Main Floor, Borough of Manhattan, commencing at 10:00 A.M. on the following:

IN THE MATTER OF a proposed contract between the Department of Design and Construction of the City of New York and The Brookdale Hospital Medical Center, One Brookdale Plaza, Brooklyn, NY 11212, for Project 850 HLKNBROKE, reimbursement for the purchase of Medical Equipment for The Brookdale Hospital Medical Center. The contract amount shall be \$506,800.00. The contract term shall be five years from the date of registration. PIN #: 8502017HL1256D, E-PIN #: 85017L0029001.

The proposed consultant is being funded through the City Council's office by means of line appropriation discretionary funding, pursuant to Section 1-02 (e) of the Procurement Policy Board Rules.

A draft copy of the proposed contract is available for public inspection at the Department of Design and Construction, Legal Division, 30-30 Thomson Avenue, Fourth Floor, Long Island City, NY 11101, from May 4, 2018 to May 17, 2018, excluding Saturdays, Sundays and holidays, from 9:00 A.M. to 4:00 P.M. Contact Bruce Rudolph at (718) 391-1732.

IN THE MATTER OF a proposed contract between the Department of Design and Construction of the City of New York and Queens Borough Public Library, 8911 Merrick Boulevard, Jamaica, NY 11432, for

LQD122-CL, Renovation of the Queens Central Library, Borough of Queens. The contract amount shall be \$7,005,520.00. The contract term shall be 1,095 Consecutive Calendar Days from date of registration. PIN #: 8502013LQ0003P, E-PIN #: 85013S0006001.

The proposed consultant has been selected by Sole Source Procurement method, pursuant to Section 3-05 of the Procurement Policy Board Rules.

A draft copy of the proposed contract is available for public inspection at the Department of Design and Construction, Professional Contracts Section, 30-30 Thomson Avenue, Fourth Floor, Long Island City, NY 11101, from May 4, 2018 to May 17, 2018, excluding Saturdays, Sundays and holidays, from 9:00 A.M. to 4:00 P.M. Contact Maritza Ortega, at  $(718)\,391\text{-}1542$ .



**≠** m4

#### **FINANCE**

#### ■ PUBLIC HEARINGS

**NOTICE IS HEREBY GIVEN** that a Contract Public Hearing, will be held on Thursday, May 17, 2018, in Spector Hall, 22 Reade Street, Main Floor, Borough of Manhattan, commencing at 10:00 A.M. on the following:

IN THE MATTER OF a proposed contract between the Department of Finance and IPT LLC, 205 West Main Street, Suite 402, Somerville, NJ 08876, for the provision of Booting Services for Parking Debt Enforcement. The amount of this contract will not exceed \$17,000,000.00. The Agreement term will commence on May 1, 2018 to April 30, 2019. E-PIN #: 83612S0005CNVN001.

The proposed contractor has been selected by Negotiated Acquisition Extension Method, pursuant to Section 3-04 (b)(2)(iii) of the Procurement Policy Board Rules.

A draft electronic copy and paper copy of the proposed contract will be available for inspection at the Department of Finance, 1 Centre Street, Room 1040A, New York, NY 10007, on business days, from May 4, 2018 through May 17, 2018, excluding holidays, from 10:00 A.M. to 4:00 P.M.

Anyone who wishes to speak at this public hearing should request to do so in writing. The written request must be received by the Department of Finance within five (5) business days after publication of this notice. Written requests to speak should be sent to Adenike Bamgboye, Agency Chief Contracting Officer, at 1 Centre Street, Room 1040, New York, NY 10007, or via email BamgboyeA@finance.nyc.gov.

IN THE MATTER OF a proposed contract between New York City Department of Finance and New York State Industries for the Disabled, Inc., located at 11 Columbia Circle Drive, Albany, NY 12203, for provision of Imaging and Data Services. The contract is in an amount not to exceed \$829,500.00. The Agreement term will commence on January 20, 2018 to January 19, 2019, with two additional one-year renewal options. E-PIN #: 83618M0001001.

The proposed contractor has been selected by Required Method (Preferred Source), pursuant to Section 1-02 (d)(1) of the Procurement Policy Board Rules.

A draft electronic copy and paper copy of the proposed contract will be available for inspection at the Department of Finance, 1 Centre Street, Room 1040A, New York, NY 10007, on business days, from May 4, 2018 through May 16, 2018, excluding holidays, from 10:00 A.M. to 4:00 P.M.

Anyone who wishes to speak at this public hearing should request to do so in writing. The written request must be received by the Department of Finance within five (5) business days after publication of this notice. Written requests to speak should be sent to Adenike Bamgboye, Agency Chief Contracting Officer, at 1 Centre Street, Room 1040, New York, NY 10007, or via email BamgboyeA@finance.nyc.gov.



**☞** m4

#### **HEALTH AND MENTAL HYGIENE**

#### ■ PUBLIC HEARINGS

**NOTICE IS HEREBY GIVEN** that a Contract Public Hearing, will be held on Thursday, May 17, 2018, in Spector Hall, 22 Reade Street, Main Floor, Borough of Manhattan, commencing at 10:00 A.M. on the following:

IN THE MATTER OF a proposed contract between the Department of Health and Mental Hygiene and Institute for Community Living Inc., located at 125 Broad Street, 3rd Floor, New York, NY 10004, for the provision of supported housing scattered-SMI individuals. The term of this contract shall be from July 1, 2018 to June 30, 2027. The contract

amount will be \$1,104,354.00. PIN #: 19AZ005101R0X00, E-PIN #: 81618M0013009.

The proposed contractor was selected by Required Method, pursuant to Section 1-02 (d)(1) of the Procurement Policy Board Rules.

A draft copy of the proposed contract is available for public inspection at the New York City Department of Health and Mental Hygiene, Office of the Agency Chief Contracting Officer, 42-09 28th Street - 17th Floor, Long Island City, NY 11101, from May 4, 2018 to May 17, 2018, excluding Saturdays, Sundays and holidays, between the hours of 10:00 A.M. and 4:00 P.M.

IN THE MATTER OF a proposed contract between the Department of Health and Mental Hygiene and The Mental Health Association of NYC Inc, located at 50 Broadway, 19th Floor, New York, NY 10004, for the provision of Adolescent Mental Health Services. The term of this contract shall be from July 1, 2018 to June 30, 2027. The contract amount will be \$3,949,821.00. PIN #: 19AS008501R0X0, E-PIN #: 81618M0016001

The proposed contractor was selected by Required Method, pursuant to Section 1-02 (d)(1) of the Procurement Policy Board Rules.

A draft copy of the proposed contract is available for public inspection at the New York City Department of Health and Mental Hygiene, Office of the Agency Chief Contracting Officer, 42-09 28th Street - 17th Floor, Long Island City, NY 11101, from May 4, 2018 to May 17, 2018, excluding Saturdays, Sundays and holidays, between the hours of 10:00 A.M. and 4:00 P.M.



**☞** m4

**NOTICE IS HEREBY GIVEN** that a Contract Public Hearing, will be held on Thursday, May 17, 2018, in Spector Hall, 22 Reade Street, Main Floor, Borough of Manhattan, commencing at 10:00 A.M. on the following:

IN THE MATTER OF a proposed contract between the Department of Health and Mental Hygiene and Postgraduate Center for Mental Health, located at 158 East 35th Street, New York, NY 10016, for the provision of NY/NY III Congregate Supportive Housing Program - Population Option I- Chronically homeless single adults who suffer from a serious mental illness (SMI). The term of this contract shall be from July 1, 2018 to June 30, 2021, and contains two three-year options to renew from July 1, 2021 to June 30, 2024, and from July 1, 2024 to June 30, 2027. The contract shall be in an amount not to exceed \$2,061,159.00. E-PIN #: 81618P0009001, PIN #: 08P0076378R0X00.

The proposed contractor was selected by means of the Competitive Sealed Proposal Method, pursuant to Section 3-03 of the Procurement Policy Board Rules.

A draft copy of the proposed contract is available for public inspection at the New York City Department of Health and Mental Hygiene, Office of the Agency Chief Contracting Officer, 42-09 28th Street - 17th Floor, Long Island City, NY 11101, from May 4, 2018 to May 17, 2018, excluding Saturdays, Sundays and Holidays, between the hours of 10:00 A.M. and 4:00 P.M.



**ず** m4

**NOTICE IS HEREBY GIVEN** that a Contract Public Hearing, will be held on Thursday, May 17, 2018, in Spector Hall, 22 Reade Street, Main Floor, Borough of Manhattan, commencing at 10:00 A.M. on the following:

IN THE MATTER OF a proposed contract between the Department of Health and Mental Hygiene and IMS Government Solutions Inc., located at 8280 Willow Oaks Corporate Drive, Suite 775, Fairfax, VA 22031, to provide patient level transaction data spanning three years for opioid analgesics, benzodiazepines, and stimulants. The term of this contract shall be from July 3, 2017 to June 30, 2018. The contract amount will be \$173,421.47. PIN #: 18AS032201R0X00, E-PIN #: 81618S0024001.

The proposed contractor was selected by Sole Source procurement method, pursuant to Section 3-05 of the Procurement Policy Board Rules.

A draft copy of the proposed contract is available for public inspection at the New York City Department of Health and Mental Hygiene, Office of the Agency Chief Contracting Officer, 42-09 28th Street - 17th Floor, Long Island City, NY 11101, from May 4, 2018 to May 17, 2018, from 10:00 A.M. and 4:00 P.M.

IN THE MATTER OF a proposed contract between the Department of Health and Mental Hygiene and New York Center for Child Development, located at 159 West 127th Street, New York, NY 10027, for the provision of Early Childhood Mental Health Network program. The term of this contract shall be from July 1, 2018 to June 30, 2019, with two options to renew from July 1, 2019 to June 30, 2022 and from

July 1, 2022 to June 30, 2025. The contract amount will be \$541,540.00. PIN #: 18AO008802R0X00, E-PIN #: 81618N0012001

The proposed contractor was selected by Negotiated Acquisition Method, pursuant to Section 3-04 of the Procurement Policy Board Rules.

A draft copy of the proposed contract is available for public inspection at the New York City Department of Health and Mental Hygiene, Office of the Agency Chief Contracting Officer, 42-09 28th Street - 17th Floor, Long Island City, NY 11101, from May 4, 2018 to May 17, 2018, excluding Saturdays, Sundays and Holidays, between the hours of 10:00 A.M. and 4:00 P.M.



#### HOMELESS SERVICES

#### ■ PUBLIC HEARINGS

**NOTICE IS HEREBY GIVEN** that a Contract Public Hearing, will be held on Thursday, May 17, 2018, in Spector Hall, 22 Reade Street, Main Floor, Borough of Manhattan, commencing at 10:00 A.M. on the following:

IN THE MATTER OF a proposed contract between the Department of Homeless Services of the City of New York and the contractor listed below, to develop and operate a Stand Alone Transitional Residence for Homeless Single Adults. The term of this contract will be from July 1, 2018 to June 30, 2023 with one option to renew from July 1, 2023 to June 30, 2027.

Vendor/Address	Site/Address	<u>E-PIN #</u>	<u>Amount</u>
George Daly Housing Development Fund Company, Inc. 11 Park Place, Suite 1416 New York, NY 10007	269 East 4th Street New York, NY 10009	07110P0002210	\$11,279,532.00

The proposed contractor has been selected by Competitive Sealed Proposal Method (Open Ended Request for Proposals), pursuant to Section 3-03 (b)(2) of the Procurement Policy Board Rules.

A draft copy of the proposed contract is available for public inspection at the Human Resources Administration of the City of New York, 150 Greenwich Street, 37th Floor, New York, NY 10007, on business days, from May 4, 2018 to May 17, 2018, excluding Saturdays, Sundays and holidays, from 10:00 A.M. to 5:00 P.M. If you need to schedule an inspection appointment and/or need additional information, please contact Paul Romain, at (929) 221-5555.



**NOTICE IS HEREBY GIVEN** that a Contract Public Hearing, will be held on Thursday, May 17, 2018, in Spector Hall, 22 Reade Street, Main Floor, Borough of Manhattan, commencing at 10:00 A.M. on the following:

IN THE MATTER OF a proposed contract between the Department of Homeless Services of the City of New York and the contractor listed below, to develop and operate a Stand-Alone Transitional Residence for Homeless Families with Children. The term of this contract will be from June 1, 2018 to May 31, 2023 with one option to renew from June 1, 2023 to May 31, 2027.

## <u>Vendor/Address</u> <u>Site /Address</u> <u>E-PIN #</u> <u>Amount</u>

Home/Life 64 Kingston Avenue 07110P0002192 \$16,438,667.00 Services Inc. Brooklyn, NY 11216 1222 Avenue M, Suite 306 Brooklyn, NY 11230

The proposed contractor has been selected by Competitive Sealed Proposal Method (Open Ended Request for Proposal), pursuant to Section 3-03 (b)(2) of the Procurement Policy Board Rules.

A draft copy of the proposed contract is available for public inspection at the Human Resources Administration of the City of New York, Office of Contracts, 150 Greenwich Street, 37th Floor, New York, NY 10007, on business days, from May 4, 2018 to May 17, 2018, between the hours of 10:00 A.M. and 5:00 P.M., excluding Saturdays, Sundays and Holidays. If you need to schedule an inspection appointment and/or need additional information, please contact Paul Romain, at (929) 221-5555.



#### HOUSING PRESERVATION AND DEVELOPMENT

■ PUBLIC HEARINGS

**NOTICE IS HEREBY GIVEN** that a Contract Public Hearing, will be held on Thursday, May 17, 2018, in Spector Hall, 22 Reade Street, Main Floor, Borough of Manhattan, commencing at 10:00 A.M. on the following:

IN THE MATTER OF a proposed contract between the Department of Housing Preservation and Development and Catholic Migration Services Inc, 191 Joralemon Street, Brooklyn, NY 11201, for a Housing Preservation Initiative contract, Borowide, in Queens. The contract amount shall be \$102,000.00. The term of the contract will be for a period of one year from July 1, 2017 to June 30, 2018. E-PIN #: 80618L0008001.

The proposed contractor was selected by City Council Line Item Appropriation, Discretionary Funds, pursuant to Section 1-02 (e) of the Procurement Policy Board Rules.

A draft copy of the proposed contract will be available for inspection at the Department of Housing Preservation and Development, 100 Gold Street, Room 8B-05, New York, NY 10038, on business days, from May 4, 2018 through May 17, 2018, excluding holidays, from 10:00 A.M. to 4:00 P.M. Contact Mr. Jay Bernstein, Deputy Agency Chief Contracting Officer, Room 8B-05, at (212) 863-6657.

**IN THE MATTER OF** three (3) proposed contracts between the Department of Housing Preservation and Development and the contractors listed below, for a Stabilizing NYC contract. The term of each of the contracts will be for a period of one year from July 1, 2017 to June 30, 2018.

Contractor Name/Address	<b>Amount</b>	<u>E -PIN #</u>
(1) The Crenulated Company Ltd 1512 Townsend Avenue Bronx, NY 10452 Borough/CDs Served: Citywide	\$137,000.00	80618L0017001
(2) Chhaya Community Development Corporation 37-43 77th Street Jackson Heights, NY 11372 Borough/CDs Served: Citywide	\$125,000.00	80618L0012001
(3) Woodside on the Move Inc 39-42 59th Street Woodside, NY 11377 Borough/CDs Served: Citywide	\$125,000.00	80618L0069001

The proposed contractors were selected by City Council Line Item Appropriation/Discretionary Funds, pursuant to Section 1-02 (e) of the Procurement Policy Board Rules.

Draft copies of the proposed contracts are available for inspection at the Department of Housing Preservation and Development, 100 Gold Street, Room 8B-05, New York, NY 10038, on business days, from May 4, 2018 through May 17, 2018, excluding holidays, from 10:00 A.M. to 4:00 P.M. Contact Mr. Jay Bernstein, Deputy Agency Chief Contracting Officer, Room 8B-05, at (212) 863-6657.

IN THE MATTER OF a proposed contract between the Department of Housing Preservation and Development and Pratt Area Community Council Inc dba IMPACCT Brooklyn, 1000 Dean Street, Suite 420, Brooklyn, NY 11238, for a Stabilizing NYC contract Citywide. The contract amount shall be \$102,000.00. The term of the contract will be for a period of one year from July 1, 2017 to June 30, 2018. E-PIN #: 80618L0053001.

The proposed contractor was selected by City Council Line Item Appropriation, Discretionary Funds, pursuant to Section 1-02 (e) of the Procurement Policy Board Rules.

A draft copy of the proposed contract is available for inspection at the Department of Housing Preservation and Development, 100 Gold Street, Room 8B-05, New York, NY 10038, on business days, from May 4, 2018 through May 17, 2018, excluding holidays, from 10:00 A.M. to 4:00 P.M. Contact Mr. Jay Bernstein, Deputy Agency Chief Contracting Officer, Room 8B-05, at (212) 863-6657.



**☞** m4

## **HUMAN RESOURCES ADMINISTRATION**

■ PUBLIC HEARINGS

**≠** m4

NOTICE IS HEREBY GIVEN that a Contract Public Hearing, will be held on Thursday, May 17, 2018, in Spector Hall, 22 Reade Street, Main Floor, Borough of Manhattan, commencing at 10:00 A.M. on the following:

**IN THE MATTER OF** a proposed contract between the Human Resources Administration and the contractor listed below, for Support Services for WebText Communication Software. The contract term shall be from July 1, 2017 to June 30, 2020.

Contractor/Address	<u>E-PIN #</u>	<b>Amount</b>	Service Area
WEBTEXT LLC 36e Main Street, #201 Norristown, PA 19401	09617S0003001	\$297,000.00	Citywide

The proposed contractor has been selected by Sole Source Procurement Method, pursuant to Section 3-05 (b)(2) of the Procurement Policy Board Rules.

A draft copy of the proposed contract is available for public inspection at the Human Resources Administration of the City of New York, 150 Greenwich Street, 37th Floor, New York, NY 10007, from May 4, 2018 to May 17, 2018, Monday through Friday, excluding holidays, from 10:00 A.M. to 5:00 P.M.

**IN THE MATTER OF** five (5) proposed contracts between the Human Resources Administration of the City of New York and the contractors listed below, to provide Supportive Housing of Single Room Occupancy's for Homeless Single Adults. The term of these contracts will be from July 1, 2018 to June 30, 2024.

Contractor/Address	<u>E-PIN #</u>	Amount	Service Area
Bowery Residents' Committee, Inc. 131 West 25th Street New York, NY 10001	09618R0003001	\$1,483,146.00	Manhattan
Broadway Housing Communities, Inc. 10 Fort Washington Avenue New York, NY 10032	09618R0003002	\$6,272,113.00	Manhattan
Camba Inc. 1720 Church Avenue Brooklyn, NY 11226	09618R0003003	\$717,120.00	Brooklyn
Camba Inc. 1720 Church Avenue Brooklyn, NY 11226	09618R0003004	\$649,800.00	Brooklyn
Clinton Housing Development Company 403 West 40th Street New York, NY 10018	09618R0003005	\$889,522.00	Manhattan

The proposed contractors have been selected through the Required Authorized Source Method, pursuant to Section 1-02 (d)(2) of the Procurement Policy Board Rules.

Draft copies of the proposed contracts are available for public inspection at the Human Resources Administration of the City of New York, Office of Contracts, 150 Greenwich Street, 37th Floor, New York, NY 10007, on business days, from May 4, 2018 to May 17, 2018, between the hours of 10:00 A.M. and 5:00 P.M., excluding Saturdays, Sundays and holidays. If you need to schedule an inspection appointment and/or need additional information, please contact Paul Romain, at  $(929)\ 221\text{-}5555$ .

IN THE MATTER OF five (5) proposed contracts between the Human Resources Administration of the City of New York and the contractors listed below, to provide Supportive Housing of Single Room Occupancy's for Homeless Single Adults. The term of these contracts will be from July 1, 2018 to June 30, 2024.

Contractor/Address	<u>E-PIN #</u>	<u>Amount</u>	Service Area		
Clinton Housing Development Company 403 West 40th Street New York, NY 10018	09618R0003006	\$895,165.00	Manhattan		
Clinton Housing Development Company 403 West 40th Street New York, NY 10018	09618R0003007	\$990,221.00	Manhattan		
Breaking Ground II HDFC 505 8th Avenue New York, NY 10018	09618R0003008	\$1,796,574.00	Manhattan, Brooklyn		
Community Access, Inc. 2 Washington Street New York, NY 10004	09618R0003009	\$1,182,181.00	Bronx		
Community Counseling and Mediation Services, Inc. 1 Hoyt Street Brooklyn, NY 11201	09618R0003010	\$591,800.00	Brooklyn		

The proposed contractors have been selected through the Required Authorized Source Method, pursuant to Section 1-02 (d)(2) of the Procurement Policy Board Rules.

Draft copies of the proposed contracts are available for public inspection at the Human Resources Administration of the City of New York, Office of Contracts, 150 Greenwich Street, 37th Floor, New York, NY 10007, on business days, from May 4, 2018 to May 17, 2018, between the hours of 10:00 A.M. and 5:00 P.M., excluding Saturdays, Sundays and holidays. If you need to schedule an inspection appointment and/or need additional information, please contact Paul Romain, at  $(929)\ 221\text{-}5555$ .

IN THE MATTER OF five (5) proposed contracts between the Human Resources Administration of the City of New York and the contractors listed below, to provide Supportive Housing of Single Room Occupancy's for Homeless Single Adults. The term of these contracts will be from July 1, 2018 to June 30, 2024.

I	Contractor/ Address	<u>E-PIN #</u>	<u>Amount</u>	Service Area
	Geel Community Union Avenue HDFC 2516 Grand Avenue Bronx, NY 10468	09618R0003011	\$441,840.00	Bronx
	Lantern Community Services, Inc. 494 8th Avenue New York, NY 10001	09618R0003012	\$2,733,174.00	Manhattan, Brooklyn
	Metropolitan NY Coordinating Council on Jewish Poverty 77 Water Street, 7th Floor New York, NY 10005	09618R0003013	\$656,214.00	Brooklyn
	Providence House Inc. 703 Lexington Avenue Brooklyn, NY 11221	09618R0003014	\$432,180.00	Brooklyn
	Second Henry Street HDFC 265 Henry Street New York, NY 10002	09618R0003015	\$748,800.00	Manhattan

The proposed contractors have been selected through the Required Authorized Source Method, pursuant to Section 1-02 (d)(2) of the Procurement Policy Board Rules.

Draft copies of the proposed contracts are available for public inspection at the Human Resources Administration of the City of New York, Office of Contracts, 150 Greenwich Street, 37th Floor, New York, NY 10007, on business days, from May 4, 2018 to May 17, 2018, between the hours of 10:00 A.M. and 5:00 P.M., excluding Saturdays, Sundays and holidays. If you need to schedule an inspection appointment and/or need additional information, please contact Paul Romain, at (929) 221-5555.

IN THE MATTER OF five (5) proposed contracts between the Human Resources Administration of the City of New York and the contractors listed below, to provide Supportive Housing of Single Room Occupancy's for Homeless Single Adults. The term of these contracts will be from July 1, 2018 to June 30, 2024.

ce Area
lyn
attan,
attan

The proposed contractors have been selected through the Required Authorized Source Method, pursuant to Section 1-02 (d)(2) of the Procurement Policy Board Rules.

Draft copies of the proposed contracts are available for public inspection at the Human Resources Administration of the City of New York, Office of Contracts, 150 Greenwich Street, 37th Floor, New York, NY 10007, on business days, from May 4, 2018 to May 17, 2018, between the hours of 10:00 A.M. and 5:00 P.M., excluding Saturdays, Sundays and holidays. If you need to schedule an inspection appointment and/or need additional information, please contact Paul Romain, at (929) 221-5555.



NOTICE IS HEREBY GIVEN that a Contract Public Hearing will be held on Thursday, May 17, 2018, in Spector Hall, 22 Reade Street, Main Floor, Borough of Manhattan, commencing at 10:00 A.M. on the following:

IN THE MATTER OF a proposed contract between the Human Resources Administration of the City of New York and the contractor listed below, for the provision of Transitional (Tier II) Housing and Supportive Services for Domestic Violence Survivors (OERFP). The term of this contract will be for five years from July 1, 2018 to June 30, 2023, with one four-year renewal option from July 1, 2023 to June 30, 2027.

#### Contractor/Address E-PIN # Amount Service Area

Urban Resource Institute 09616I0002002 \$16,505,300.00 Citywide 75 Broad Street, Suite 505 New York, NY 10004

The proposed contractor has been selected through the HHS ACCELERATOR Method, pursuant to Section 3-16 of the Procurement Policy Board Rules.

A draft copy of the proposed contract is available for public inspection at the Human Resources Administration of the City of New York, 150 Greenwich Street, 37th Floor, New York, NY 10007, on business days, from May 4, 2018 to May 17, 2018, excluding Saturdays, Sundays and Holidays, from 10:00 A.M. to 5:00 P.M. If you need to schedule an inspection appointment and/or need additional information, please contact Paul Romain, at (929) 221-5555.



# INFORMATION TECHNOLOGY AND TELECOMMUNICATIONS

■ PUBLIC HEARINGS

**NOTICE IS HEREBY GIVEN** that a Contract Public Hearing, will be held on Thursday, May 17, 2018, in Spector Hall, 22 Reade Street, Main Floor, Borough of Manhattan, commencing at 10:00 A.M. on the following:

IN THE MATTER OF a proposed contract between the Department of Information Technology and Telecommunications and Windstream Holdings, Inc., located at 4001 North Rodney Parham Road, Little Rock, AR 77212-2459, for Citywide Telecommunication Services. The term of the contract shall be for five years from date of written notice to proceed, with two four-year renewal options. The contract amount is \$3,000,000.00. E-PIN #: 85813P0002010.

The proposed contractor was selected by Competitive Sealed Proposal Method, pursuant to Section 3-03 of the Procurement Policy Board Rules.

A draft copy of the proposed contract is available for public inspection at the Department of Information Technology and Telecommunications, 15 MetroTech Center, 18th Floor, Brooklyn, NY 11201, from May 4, 2018 to May 17, 2018, from 10:00 A.M. to 4:00 P.M., excluding Saturdays, Sundays and holidays. All interested parties must contact Vito Pulito, at vpulito@doitt.nyc.gov or (718) 403-8502 to schedule an appointment.



NOTICE IS HEREBY GIVEN that a Contract Public Hearing will be held on Thursday, May 17, 2018, in Spector Hall, 22 Reade Street, Main Floor, Borough of Manhattan, commencing at 10:00 A.M. on the following:

IN THE MATTER OF a proposed contract between the Department of Information Technology and Telecommunications and New York Foundation for the Arts, located at 20 Jay Street, Suite 740, Brooklyn, NY 11201, for the RFP for Women's Media and Entertainment Content Grant Program Administration. The term of the contract shall be for three years from the Notice to Proceed, with two two-year renewal periods. The contract amount is \$3,156,945.00. E-PIN #: 85817P0003001.

The proposed contractor has been selected by Competitive Sealed Proposal procurement method, pursuant to Section 3-03 of the Procurement Policy Board Rules.

A draft copy of the proposed contract is available for public inspection at the Department of Information Technology and Telecommunications, 15 Metrotech, 18th Floor, Brooklyn, NY 11201, from May 4, 2018 to May 17, 2018, Monday to Friday, from 10:00 A.M. to 3:00 P.M., excluding Holidays.



**NOTICE IS HEREBY GIVEN** that a Contract Public Hearing will be held on Thursday, May 17, 2018, in Spector Hall, 22 Reade Street, Borough of Manhattan, commencing at 10:00 A.M. on the following:

IN THE MATTER OF a proposed contracts between the Department of Information Technology and Telecommunications and Next Millennium Production Ltd., 31 Howard Street, #5A, New York, NY 10013, to provide Media Programming Services. The term of the contract shall be one year from September 18, 2018 to September 17, 2019. The contract amount is \$500,000.00. E- PIN #: 85811P0001001N001.

The proposed contractor was selected by Negotiated Acquisition Extension procurement method, pursuant to Section 3-04 (b)(2)(iii) of the Procurement Policy Board Rules.

A draft copy of the proposed contract is available for public inspection at the Department of Information Technology and Telecommunications, 5 Metrotech Center, 18th Floor, Brooklyn, NY 11201, from May 4, 2018 to May 17, 2018, Monday to Friday, from 10:00 A.M. to 4:00 P.M., excluding Holidays. Interested parties should contact Francis Agyin, at (718) 403-8506 or fagyin@doitt.nyc.gov.



#### MAYOR'S OFFICE OF CRIMINAL JUSTICE


■ PUBLIC HEARINGS

**NOTICE IS HEREBY GIVEN** that a Contract Public Hearing, will be held on Thursday, May 17, 2018, in Spector Hall, 22 Reade Street, Spector Hall, Borough of Manhattan, commencing at 10:00 A.M. on the following:

IN THE MATTER OF a proposed contract between the Mayor's Office of Criminal Justice (MOCJ) and New York State Unified Court System, located at 25 Beaver Street, New York, NY 10004, to hire youth resource coordinators to support case processing efficiency and access to resources. The contract term shall be from May 1, 2018 to June 30, 2020, with four one-year options to renew. The contract shall be in an amount not to exceed \$1,250,000.00. E-PIN #: 00218T0008001.

The proposed contract is with another government, public authority or public benefit corporation, pursuant to Section 1-02(f)(1) of the Procurement Policy Board Rules.

A draft copy of the proposed contract shall be available for inspection by members of the public between May 4, 2018 and May 17, 2018, excluding Saturdays, Sundays and holidays, during the hours of 9:00 A.M. and 12:00 P.M. and 2:00 P.M. and 4:00 P.M., at 1 Centre Street, Room 1012N, New York, NY 10007.



#### SMALL BUSINESS SERVICES

■ PUBLIC HEARINGS

**NOTICE IS HEREBY GIVEN** that a Contract Public Hearing, will be held on Thursday, May 17, 2018, in Spector Hall, 22 Reade Street, Main Floor, Borough of Manhattan, commencing at 10:00 A.M. on the following:

IN THE MATTER OF a proposed contract between the Department of Small Business Services (DSBS) and the contractor listed below, to support day laborers, job referral, support and legal services, and workforce training and development in the Borough of Manhattan. The term of the contract shall be for 12 months, from July 1, 2017 to June 30, 2018.

# Contractor/AddressAmountE-PIN #Catholic Charities Community Services\$125,000.0080118L0150001Archdiocese of New York

1011 First Avenue New York, NY 10022

The proposed contractor has been selected by City Council Discretionary Funds appropriation, pursuant to Section 1-02 (e) of the Procurement Policy Board Rules.

A draft copy of the proposed contract is available for public inspection at the Department of Small Business Services, 110 William Street, 7th Floor, New York, NY 10038, from May 4, 2018 to May 17, 2018, excluding weekends and holidays, from 9:00 A.M. to 5:00 P.M.

Anyone who wishes to speak at this public hearing should request to do so in writing. The written request must be received by the Agency 80118L0147001

within five (5) business days after publication of this notice. Written requests to speak should be sent to Mr. Daryl Williams, Agency Chief Contracting Officer, Department of Small Business Services, 110 William Street, 7th Floor, New York, NY 10038, or email to procurementhelpdesk@sbs.nyc.gov. If the agency does not receive a written request to speak, within five (5) business days, then the public hearing will be cancelled.

IN THE MATTER OF a proposed contract between the Department of Small Business Services (DSBS) and the contractor listed below, to support day laborers, job referral, support and legal services, and workforce training and development in the Borough of Manhattan. The term of the contract shall be for 12 months from July 1, 2017 to June 30, 2018.

## <u>Contractor/Address</u> <u>Amount</u> <u>E-PIN #</u>

East River Development Alliance, Inc. dba Urban Upbound 12-11 40th Avenue Long Island City, NY 11101

The proposed contractor has been selected by City Council Discretionary Funds appropriation, pursuant to Section 1-02 (e) of the Procurement Policy Board Rules.

\$125,000.00

A draft copy of the proposed contract is available for public inspection at the Department of Small Business Services, 110 William Street, 7th Floor, New York, NY 10038, from May 4, 2018 to May 17, 2018, excluding weekends and holidays, from 9:00 A.M. to 5:00 P.M.

Anyone who wishes to speak at this public hearing should request to do so in writing. The written request must be received by the Agency within five (5) business days after publication of this notice. Written requests to speak should be sent to Mr. Daryl Williams, Agency Chief Contracting Officer, Department of Small Business Services, 110 William Street, 7th Floor, New York, NY 10038, or email to procurementhelpdesk@sbs.nyc.gov. If the agency does not receive a written request to speak, within five (5) business days, then the public hearing will be cancelled.

IN THE MATTER OF a proposed contract between the Department of Small Business Services (DSBS) and the contractor listed below, to support day laborers centers, job referral, support and legal services and workforce training and development. The term of the contract shall be for 12 months from July 1, 2017 to June 30, 2018.

# Contractor/Address Amount E-PIN # Northern Manhattan Coalition for \$125,000.00 80118L0148001

Northern Manhattan Coalition for Immigrant Rights 5030 Broadway, Suite #637 New York, NY 10033

The proposed contractor has been selected by City Council Discretionary Funds appropriation, pursuant to Section 1-02 (e) of the Procurement Policy Board Rules.

A draft copy of the proposed contract is available for public inspection at the Department of Small Business Services, 110 William Street, 7th Floor, New York, NY 10038, from May 4, 2018 to May 17, 2018, excluding weekends and holidays, from 9:00 A.M. to 5:00 P.M.

Anyone who wishes to speak at this public hearing should request to do so in writing. The written request must be received by the Agency within five (5) business days after publication of this notice. Written requests to speak should be sent to Mr. Daryl Williams, Agency Chief Contracting Officer, Department of Small Business Services, 110 William Street, 7th Floor, New York, NY 10038, or email to procurementhelpdesk@sbs.nyc.gov. If the agency does not receive a written request to speak, within five (5) business days, then the public hearing will be cancelled.

IN THE MATTER OF a proposed contract between the Department of Small Business Services (DSBS) and the contractor listed below, to provide services to promote business development in the Borough of Queens through a variety of initiatives. term of the contract shall be for 12 months from July 1, 2017 to June 30, 2018.

#### Contractor/Address Amount E-PIN #

Staten Island Economic Development Corporation \$237,500.00 80118L0151001 900 South Avenue, Suite 402 Staten Island, NY 10314

The proposed contractor has been selected by City Council Discretionary Funds appropriation, pursuant to Section 1-02 (e) of the Procurement Policy Board Rules.

A draft copy of the proposed contract is available for public inspection at the Department of Small Business Services, 110 William Street, 7th Floor, New York, NY 10038, from May 4, 2018 to May 17, 2018, excluding weekends and holidays, from 9:00 A.M. to 5:00 P.M.

Anyone who wishes to speak at this public hearing should request to do so in writing. The written request must be received by the Agency

within five (5) business days after publication of this notice. Written requests to speak should be sent to Mr. Daryl Williams, Agency Chief Contracting Officer, Department of Small Business Services, 110 William Street, 7th Floor, New York, NY 10038, or email to procurementhelpdesk@sbs.nyc.gov.

**IN THE MATTER OF** a proposed contract between the Department of Small Business Services (DSBS) and the contractor listed below, to support day laborers centers, job referral, support and legal services and workforce training and development. The term of the contract shall be for 12 months from July 1, 2017 to June 30, 2018.

\$125,000.00

#### Contractor/Address Amount E-PIN #

Third Sector New England 89 South Street, Suite #700 Boston, MA 02111

The proposed contractor has been selected by City Council Discretionary Funds appropriation, pursuant to Section 1-02 (e) of the Procurement Policy Board Rules.

A draft copy of the proposed contract is available for public inspection at the Department of Small Business Services, 110 William Street, 7th Floor, New York, NY 10038, from May 4, 2018 to May 17, 2018, excluding weekends and holidays, from 9:00 A.M. to 5:00 P.M.

Anyone who wishes to speak at this public hearing should request to do so in writing. The written request must be received by the Agency within five (5) business days after publication of this notice. Written requests to speak should be sent to Mr. Daryl Williams, Agency Chief Contracting Officer, Department of Small Business Services, 110 William Street, 7th Floor, New York, NY 10038, or email to procurementhelpdesk@sbs.nyc.gov. If the agency does not receive a written request to speak, within five (5) business days, then the public hearing will be cancelled.



**☞** m4

80118L0149001

#### TRANSPORTATION

■ PUBLIC HEARINGS

**NOTICE IS HEREBY GIVEN** that a Contract Public Hearing, will be held on Thursday, May 17, 2018, in Spector Hall, 22 Reade Street, Main Floor, Borough of Manhattan, commencing at 10:00 A.M. on the following:

IN THE MATTER OF a proposed Purchase Order/Contract between the Department of Transportation of the City of New York and Compulink Technologies, Inc., located at 260 West 39th Street, #302, New York, NY 10081, for the purchase of Architecture Engineering Construction Collection IC Government Multi-user ELD Annual Subscription. The amount of this Purchase Order/Contract will be \$120,001.48. The term will be one year from the date of registration. Agency PIN #: 84118MBTR262.

The Vendor has been selected, pursuant to Section 3-12 of the Procurement Policy Board Rules.

A draft copy of the proposed Purchase Order/Contract will be available for public inspection at the Department of Transportation, Office of the Agency Chief Contracting Officer, 55 Water Street, New York, NY 10041, from May 4, 2018 to May 17, 2018, excluding Saturdays, Sundays and legal holidays, from 9:00 A.M. to 5:00 P.M.

IN THE MATTER OF a proposed contract between the Department of Transportation of the City of New York and Michael Baker Engineering, Inc., 14 Penn Plaza, 225 West 34th Street, Suite 1304, New York, NY 10122, for the provision of Total Design and Construction Support Services for the Rehabilitation of East 156th Street Bridge over Access to Housing and Concourse Village Avenue Bridge over Metro North, Borough of The Bronx. The contract amount shall be \$11,842,725.77. The contract term shall be 2,008 Consecutive Calendar Days from the Date of Written Notice to Proceed for the Final Completion of Construction Contract. E-PIN #: 84118P0010001, PIN #: 84118BXBR141.

The proposed consultant has been selected by Competitive Sealed Proposal Method, pursuant to Section 3-03 of the Procurement Policy Board Rules.

A draft copy of the proposed contract is available for public inspection at the Department of Transportation, Office of the Agency Chief Contracting Officer, 55 Water Street, New York, NY 10041, from May 4, 2018 to May 17, 2018, excluding Saturdays, Sundays and legal holidays, from 9:00 A.M. to 5:00 P.M.



# **SPECIAL MATERIALS**

## CITYWIDE ADMINISTRATIVE SERVICES

■ NOTICE

# OFFICIAL FUEL PRICE (\$) SCHEDULE NO. 8124 FUEL OIL AND KEROSENE

CONTR. NO.	ITEM NO.	FUEL/OIL TYPE		DELIVERY	VENDOR	CHANGE (\$)	PRICE (\$) EFF. 4/30/2018
3687331	1.0	#2DULS		CITYWIDE BY TW	SPRAGUE	.0525 GAL.	2.3557 GAL.
3687331	2.0	#2DULS		PICK-UP	SPRAGUE	.0526 GAL.	2.2510 GAL.
3687331	3.0	#2DULS	Winterized	CITYWIDE BY TW	SPRAGUE	.0525 GAL.	2.5540 GAL.
3687331	4.0	#2DULS	Winterized	PICK-UP	SPRAGUE	.0525 GAL.	2.4492 GAL.
3687331	5.0	#1DULS		CITYWIDE BY TW	SPRAGUE	.0529 GAL.	2.6409 GAL.
3687331	6.0	#1DULS		PICK-UP	SPRAGUE	.0529 GAL.	2.5361 GAL.
3687331	7.0	#2DULS	>=80%	CITYWIDE BY TW	SPRAGUE	.0525 GAL.	2.3835 GAL.
3687331	8.0	#2DULS	Winterized	CITYWIDE BY TW	SPRAGUE	.0525 GAL.	2.6745 GAL.
3687331	9.0	B100	B100<=20%	CITYWIDE BY TW	SPRAGUE	.0155 GAL.	2.7256 GAL.
3687331	10.0	#2DULS	>=80%	PICK-UP	SPRAGUE	.0525 GAL.	2.2787 GAL.
3687331	11.0	#2DULS	Winterized	PICK-UP	SPRAGUE	.0525 GAL.	2.5697 GAL.
3687331	12.0	B100	B100 <=20%	PICK-UP	SPRAGUE	.0155 GAL.	2.6208 GAL.
3687331	13.0	#1DULS	>=80%	CITYWIDE BY TW	SPRAGUE	.0529 GAL.	2.6505 GAL.
3687331	14.0	B100	B100 <=20%	CITYWIDE BY TW	SPRAGUE	.0155 GAL.	2.7345 GAL.
3687331	15.0	#1DULS	>=80%	PICK-UP	SPRAGUE	.0529 GAL.	2.5457 GAL.
3687331	16.0	B100 #2DULS	B100 <=20%	PICK-UP	SPRAGUE	.0155 GAL. .0525 GAL.	2.6297 GAL. 2.3163 GAL.
3687331 3687192	17.0 1.0	Jet		BARGE MTF III & ST. WI FLOYD BENNETT	SPRAGUE SPRAGUE	.0525 GAL. .0504 GAL.	3.0266 GAL.
3587289	2.0	#4B5		MANHATTAN	UNITED METRO	.0297 GAL.	2.2642 GAL.
3587289	5.0	#4B5		BRONX	UNITED METRO	.0297 GAL.	2.2630 GAL.
3587289	8.0	#4B5		BROOKLYN	UNITED METRO	.0297 GAL.	2.2572 GAL.
3587289	11.0	#4B5		QUEENS	UNITED METRO	.0297 GAL.	2.2625 GAL.
3587289	14.0	#4B5		RICHMOND	UNITED METRO	.0297 GAL.	2.3479 GAL.
3687007	1.0	#2B5		MANHATTAN	SPRAGUE	.0507 GAL.	2.2899 GAL.
3687007	4.0	#2B5		BRONX	SPRAGUE	.0507 GAL.	2.2789 GAL.
3687007	7.0	#2B5		BROOKLYN	SPRAGUE	.0507 GAL.	2.2956 GAL.
3687007	10.0	#2B5		QUEENS	SPRAGUE	.0507 GAL.	2.2918 GAL.
3687007	13.0	#2B5		RICHMOND	SPRAGUE	.0507 GAL.	2.4562 GAL.
3687007		#2B5		RACK PICK-UP	SPRAGUE	.0507 GAL.	2.2177 GAL.
3687007	16.0	#2B10		CITYWIDE BY TW	SPRAGUE	.0488 GAL.	2.4512 GAL.
3687007	17.0	#2B20		CITYWIDE BY TW	SPRAGUE	.0451 GAL.	2.4782 GAL.
3787198	18.0	#2DULS		CITYWIDE BY TW	SPRAGUE	.0525 GAL.	2.5659 GAL.
3787198	19.0	B100		CITYWIDE BY TW	SPRAGUE	.0155 GAL.	3.1301 GAL.
3787198	20.0	#2DULS		PICK-UP	SPRAGUE	.0525 GAL.	2.4112 GAL.
3787198	21.0	B100		PICK-UP	SPRAGUE	.0155 GAL.	2.9754 GAL.
<b>NOTE:</b>							
3687331	#2DULS	SB5	95% ITEM 7.0 & 5% ITEM 9.0	CITYWIDE BY TW	SPRAGUE	.0507 GAL.	2.4006 GAL.
3687331	#2DULS	SB10	90% ITEM 7.0 & 10% ITEM 9.0	CITYWIDE BY TW	SPRAGUE	.0488 GAL.	2.4177 GAL.
3687331	#2DULS		80% ITEM 7.0 & 20% ITEM 9.0	CITYWIDE BY TW	SPRAGUE	.0451 GAL.	2.4519 GAL.
3687331	#2DULS		95% ITEM 10.0 & 5% ITEM 12.0	PICK-UP	SPRAGUE	.0507 GAL.	2.2958 GAL.
3687331	#2DULS		90% ITEM 10.0 & 10% ITEM 12.0	PICK-UP	SPRAGUE	.0488 GAL.	2.3129 GAL.
3687331	#2DULS		80% ITEM 10.0 & 20% ITEM 12.0	PICK-UP	SPRAGUE	.0451 GAL.	2.3471 GAL.
3687331	#1DULS		80% ITEM 13.0 & 20% ITEM 14.0	CITYWIDE BY TW	SPRAGUE	.0454 GAL.	2.6673 GAL.
3687331	#1DULS		80% ITEM 15.0 & 20% ITEM 16.0	PICK-UP	SPRAGUE	.0454 GAL. .0340 GAL.	2.5625 GAL.
3787198			50% ITEM 18.0 & 50% ITEM 19.0 50% ITEM 20.0 & 50% ITEM 21.0	CITYWIDE BY TW	SPRAGUE SPRAGUE		2.8480 GAL. 2.4006 GAL.
3787198	#2DULS	0696		PICK-UP		.0340 GAL.	2.4006 GAL.
				PRICE (\$) SCHEDULE NO. IL, PRIME AND START	8125		
CONTR. NO.	ITEM NO.	FUEL/OIL TYPE		DELIVERY	VENDOR	CHANGE (\$)	PRICE (\$) EFF. 4/30/2018
3487119 3487119 3487119	1.0 79.0 157.0	#2B5 #2B5 #2B5		MANHATTAN BRONX & MANH CD 10 BKLYN, QUEENS, SI	PACIFIC ENERGY PACIFIC ENERGY PACIFIC ENERGY	.0478 GAL. .0478 GAL. .0478 GAL.	2.4596 GAL. 2.4596 GAL. 2.4596 GAL.
				PRICE (\$) SCHEDULE NO. L OIL AND REPAIRS	8126		
P.O. NO.	ITEM NO.	FUEL/OIL TYPE		DELIVERY	VENDOR	CHANGE (\$)	PRICE (\$) EFF. 4/30/2018
3787250 3787250	1.0 2.0	#2B5 #4B5		CITYWIDE BY TW CITYWIDE BY TW	PACIFIC ENERGY PACIFIC ENERGY	.0507 GAL. .0297 GAL.	2.3478 GAL. 2.1809 GAL.

#### OFFICIAL FUEL PRICE (\$) SCHEDULE NO. 8127 GASOLINE

CONTR. NO.	ITEM NO.	FUEL/OIL TYPE	DELIVERY	VENDOR	CHANGE (\$)	PRICE (\$) EFF. 4/30/2018
3787120	1.0	Reg UL	CITYWIDE BY TW	GLOBAL MONTELLO	.0438 GAL.	2.1834 GAL.
3787120	2.0	Prem UL	CITYWIDE BY TW	GLOBAL MONTELLO	.0306 GAL.	2.2981 GAL.
3787120	3.0	Reg UL	PICK-UP	GLOBAL MONTELLO	.0439 GAL.	2.1184 GAL.
3787120	4.0	Prem UL	PICK-UP	GLOBAL MONTELLO	.0306 GAL.	2.2331 GAL.
3787121	5.0	E85 (Summer)	CITYWIDE BY DELIVERY	UNITED METRO	0068 GAL.	2.0687 GAL.

#### NOTE:

As of January 1, 2017, the Bio-Diesel Blender Tax Credit has been rescinded for \$1.00 per gallon on B100. Therefore, for deliveries after January 1, 2017, the contractor will no longer be deducting the tax credit as a separate line item on the invoice. Should the tax credit be extended, it will once again appear as deduction and line item on the invoice.

Federal excise taxes are imposed on taxable fuels, (i.e., gasoline, kerosene, and diesel), when removed from a taxable fuel terminal. This fuel excise tax does not include Leaking Underground Storage Tank (LUST) tax. LUST tax applies to motor fuels for both diesel and gasoline invoices. Going forward, LUST Tax will appear as an additional fee at the rate of \$0.001 per gallon and will be shown as a separate line item on your invoice.

The National Oilheat Research Allliance (NORA) resumed operations in 2014. A related assessment of \$.002 per gallon has been added to the posted weekly fuel prices and will appear as a separate line item on invoices. This fee applies to heating oil only and since 2015 has included #4 heating oil. NORA has been authorized through February 2019. All other terms and conditions remain unchanged.

#### REMINDER FOR ALL AGENCIES:

Please send inspection copy of receiving report for all gasoline (E85, UL & PREM) delivered by tank wagon to OCP/Bureau of Quality Assurance (BQA), 1 Centre Street, 18th Floor, New York, NY 10007.

**ኇ** m4

#### TRANSPORTATION

#### ■ NOTICE

PUBLIC NOTICE OF A CONCESSION OPPORTUNITY FOR THE OPERATION, MANAGEMENT AND MAINTENANCE OF A PEDESTRIAN PLAZA, LOCATED AT PARK AVENUE (WEST) AND PERSHING SQUARE EAST BETWEEN EAST  $41^{\rm st}$  STREET AND EAST  $42^{\rm ND}$  STREET, IN THE BOROUGH OF MANHATTAN

Pursuant to the Concession Rules of the City of New York, the Department of Transportation ("DOT"), intends to enter into a concession for the operation, management, and maintenance of a pedestrian plaza located at Park Avenue (West) and Pershing Square East between East 41st Street and East 42nd Street, in the borough of Manhattan ("Licensed Plaza"), including through DOT-approved events, sponsorships, and subconcessions, including but not limited to providing for the sale of any of the following: prepared food, flowers, locally grown produce or locally manufactured products, merchandise (such as souvenirs or T-shirts) that promotes the neighborhood or the concessionaire, or other similar merchandise within the Licensed Plaza.

Subconcessions would be awarded based on solicitations issued by the concessionaire in the basic form of Request for Proposals or Request for Bids, subject to DOT's prior written approval of both solicitation and award.

DOT has identified the Grand Central District Management Association, Inc. as a potential concessionaire, but DOT will consider additional expressions of interest from other potential concessionaires for the operation, management, and maintenance of the Licensed Plaza. In order to qualify, interested organizations should be active in the neighborhood of the Licensed Plaza and have demonstrated experience in the management, operation and maintenance of publicly-accessible facilities, including but not limited to programming/events management and concession or retail operation/management.

Organizations may express interest in the proposed concession by contacting Emily Weidenhof, Director of Public Space by email at plazas@dot.nyc.gov, or in writing at, 55 Water Street, 6th Floor, New York, NY 10041, by May 7, 2018. Ms. Weidenhof may also be contacted with any questions relating to the proposed concession by email or by telephone at (212) 839-4325.

Please note that the New York City Comptroller is charged with the audit of concession agreements in New York City. Any person or entity that believes that there has been unfairness, favoritism or impropriety in the concession process should inform the Comptroller, Office of Contract Administration, 1 Centre Street, New York, NY 10007, telephone number (212) 669-2323.

a25-m8

PUBLIC NOTICE OF A CONCESSION OPPORTUNITY FOR THE OPERATION, MANAGEMENT AND MAINTENANCE OF A PEDESTRIAN PLAZA, LOCATED AT THIRD AVENUE, EAST  $149^{\rm TH}$  STREET, WILLIS AVENUE AND EAST  $148^{\rm TH}$  STREET, IN THE

#### BOROUGH OF THE BRONX

Pursuant to the Concession Rules of the City of New York, the Department of Transportation ("DOT") intends to enter into a concession for the operation, management, and maintenance of a pedestrian plaza located at Third Avenue, East 149th Street, Willis Avenue and East 148th Street, in the borough of the Bronx ("Licensed Plaza"), including through DOT-approved events, sponsorships, and subconcessions, including but not limited to providing for the sale of any of the following: prepared food, flowers, locally grown produce or locally manufactured products, merchandise (such as souvenirs or T-shirts) that promotes the neighborhood or the concessionaire, or other similar merchandise within the Licensed Plaza

Subconcessions would be awarded based on solicitations issued by the concessionaire in the basic form of Request for Proposals or Request for Bids, subject to DOT's prior written approval of both solicitation and award

It should be noted that the Licensed Plaza previously received FCRC Step 1 approval on September 8, 2010 to enter into negotiations with the South Bronx Overall Economic Development Corporation ("SoBRO"). However, in recent years as this Licensed Plaza has been developed and constructed, SoBRO has indicated to DOT that it is no longer interested nor has the capacity to undertake the overall management of the Licensed Plaza.

DOT has now identified the HUB-Third Avenue Merchants District Management Association, Inc. as a potential concessionaire, but DOT will consider additional expressions of interest from other potential concessionaires for the operation, management, and maintenance of the Licensed Plaza. In order to qualify, interested organizations should be active in the neighborhood of the Licensed Plaza and have demonstrated experience in the management, operation and maintenance of publicly-accessible facilities, including but not limited to programming/events management and concession or retail operation/management.

Organizations may express interest in the proposed concession by contacting Emily Weidenhof, Director of Public Space by email at plazas@dot.nyc.gov, or in writing at, 55 Water Street, 6<sup>th</sup> Floor, New York, NY 10041 by May 7, 2018. Ms. Weidenhof may also be contacted with any questions relating to the proposed concession by email or by telephone at (212) 839-4325.

Please note that the New York City Comptroller, is charged with the audit of concession agreements in New York City. Any person or entity that believes that there has been unfairness, favoritism or impropriety in the concession process should inform the Comptroller, Office of Contract Administration, 1 Centre Street, New York, NY 10007, telephone number (212) 669-2323.

CHANGI	ES IN P	ERSC	DNNEL				
			PARTMENT OF TRA				
NAME		TITLE	SALARY	ACTION	PROV	EFF DATE	AGENC
PETERS	DINIECE I		\$93675.0000	INCREASE	YES	02/25/18	841
READE	MARY ROS A		\$23.1400	APPOINTED	NO	03/25/18	841
ROBINSON	KHARI I		\$23.0800	RESIGNED	YES	03/04/18	841
RYAN SAFATLE	BRENDAN C		\$21.1600 \$63.0600	APPOINTED APPOINTED	YES YES	03/18/18 03/18/18	841 841
SALERNI	ROBERT	90692	\$21.1600	APPOINTED	YES	03/18/18	841
SAULS	DEBORAH A		\$27.7900	DECEASED	NO	03/16/18	841
SCHULER	JOSEPH T		\$57875.0000	INCREASE	YES	03/04/18	841
SECK	JOSHUA F	. ,	\$57875.0000	INCREASE	YES	03/04/18	841
SHI SIBRIAN	JIAJI JONAS	1001A 90910	\$98796.0000 \$45270.0000	PROMOTED APPOINTED	NO YES	01/28/18 03/25/18	841 841
SIBRIAN SINAI	REBECCA H		\$35683.0000	RESIGNED	YES	03/25/18	841
SINGH	DEWAN	1001A	\$101216.0000	PROMOTED	NO	01/28/18	841
SINGH	MANJIT	1001A	\$116355.0000	PROMOTED	NO	01/28/18	841
SINGH	SCOTTY	90692	\$21.1600	APPOINTED	YES	03/18/18	841
SINGH	VISHNU	91645	\$467.2000	APPOINTED	NO NO	03/04/18	841
SUTTON TALISIC JR	GABRIEL G BRICCIO H		\$33875.0000 \$90000.0000	RESIGNED INCREASE	NO YES	03/16/18 02/25/18	841 841
TORRES	STEBEN A		\$49705.0000	APPOINTED	YES	02/25/18	841
URENA	RUBEN	92071	\$370.1600	INCREASE	YES	02/25/18	841
VERAMALLAY	VEREN	31715	\$48398.0000	INCREASE	YES	02/25/18	841
		20					
		F	PARTMENT OF TRA OR PERIOD ENDIN				
		TITLE	t Day		25011	>	- anna
NAME VOLNYANSKY	GREGORY	NUM 1001A	\$82194.0000	PROMOTED	PROV NO	01/28/18	AGENC 841
WADOLOWSKI	JONATHAN A		\$19.9000	APPOINTED	YES	01/28/18	841
WAXON	KEVIN F		\$57875.0000	INCREASE	YES	03/23/18	841
WEST	STEPHANI	90692	\$21.1600	APPOINTED	YES	03/18/18	841
WU	XIAOPING	1001A	\$103784.0000	PROMOTED	NO	01/28/18	841
XU	CHAO	91547	\$49705.0000	RESIGNED	YES	03/22/18	841
YEMEN	KELLEY F		\$74965.0000	RESIGNED	NO	03/19/18	841
ZHANG	MICHAEL	20215	\$57958.0000	APPOINTED	YES	03/25/18	841
ZULFIQAR	SANA	40510	\$46747.0000	APPOINTED	YES	03/25/18	841
		D.	EPT OF PARKS &	RECREATION			
		F: TITLE	OR PERIOD ENDIN	IG 04/06/18			
NAME		NUM	SALARY	ACTION	PROV	EFF DATE	AGENC
ADAMSON	JUNE M		\$15.4800	INCREASE	YES	03/15/18	846
AGOSTO	DORIS	90641	\$15.4800	APPOINTED	YES	03/20/18	846
ALEXANDER	KURT N		\$18.1300	DECREASE	YES	10/01/17	846
ANTONUCCI	RUSSELL J		\$160000.0000	INCREASE	NO NO	03/18/18 03/25/18	846 846
BAEZ BAIZE	JOSE G		\$67664.0000 \$15.0300	PROMOTED APPOINTED	NO YES	03/25/18	846 846
BARADA	JACQUELI	56058	\$64000.0000	INCREASE	YES	03/20/18	846
BLACK	DEAN ROY A		\$15.4800	APPOINTED	YES	03/29/18	846
BODDIE	RENE	81111	\$67664.0000	PROMOTED	NO	03/25/18	846
BOSTICK	HARVEY	90641	\$15.4800	APPOINTED	YES	03/22/18	846
BUTLER	RAMONA I		\$32317.0000	RESIGNED	YES	03/18/18	846
CARSON	DOREATHA	90641	\$15.4800	INCREASE	YES	03/15/18	846
CARTER	ARRIANNE I		\$15.4800	APPOINTED	YES	03/15/18	846
CASTRO CHAPPELL	MIGUEL A		\$67664.0000 \$67664.0000	PROMOTED PROMOTED	NO NO	03/25/18 03/25/18	846 846
CHIQUITO	DIANA M		\$70000.0000	INCREASE	NO	03/25/18	846
CLANCY	COLLEEN A		\$48636.0000	RETIRED	NO	03/30/18	846
COLLIER	WALTER I		\$37164.0000	DISMISSED	YES	03/31/18	846
COUSO JR	CARLOS	81111	\$67664.0000	PROMOTED	NO	03/25/18	846
DAMORE	PAUL S		\$145000.0000	INCREASE	YES	03/18/18	846
DANIEL	TAMEEKA K		\$15.4800	INCREASE	YES	03/15/18	846 846
DEL RISCO DOMINGUEZ	CHARLES VIRGINIA A	60414 56058	\$40000.0000 \$36.9900	APPOINTED APPOINTED	YES YES	03/20/18 03/16/18	846 846
DRAYTON	ANTHONY J		\$67664.0000	PROMOTED	NO	03/16/18	846
DUVERNAY	JEAN A		\$67664.0000	PROMOTED	NO	03/25/18	846
FERCHAW	WARREN J		\$67664.0000	PROMOTED	NO	03/25/18	846
FISHER	JEROME	81111	\$67664.0000	PROMOTED	NO	03/25/18	846
FLORA	ZACHARY	56058	\$64000.0000	RESIGNED	YES	03/27/18	846
FLORES	EDWIN E	81111	\$67664.0000	PROMOTED	NO	03/25/18	846
FORMAN FOSTER	FRANK F PETER	81111 81111	\$67664.0000 \$67664.0000	PROMOTED PROMOTED	NO NO	03/25/18 03/25/18	846 846
GARCIA	HYACINTH F		\$15.4800	APPOINTED	YES	03/25/18	846
		D	EPT OF PARKS &	RECREATION		•	
		F) TITLE	OR PERIOD ENDIN	iG 04/06/18			
NAME		NUM	SALARY	ACTION	PROV	EFF DATE	AGENO
GIRTON	FRANKLIN G	90641	\$48701.0000	RETIRED	YES	03/24/18	846
GOLDBERG	NORMAN I		\$70405.0000	DECEASED	NO	02/10/18	846
GONZALEZ	MELENE C		\$15.4800	APPOINTED	YES		846
GREEN	HAROLD A		\$20.2548	APPOINTED	YES	03/20/18	846
GUZMAN HARLEY	PORFIRIO DARRELL G	90641 81111	\$15.4800 \$67664.0000	APPOINTED PROMOTED	YES NO	03/15/18 03/25/18	846 846
HARPER-BROME	SUZETTE	56058	\$62000.0000	INCREASE	YES	03/23/18	846
				INCIDIID	110		

HARRISON

HENDERSON

JACKSON

NORMAN

JAMELL J 90641 ALLYSON 81111

81111

\$67664.0000 PROMOTED

\$67664.0000 PROMOTED

\$15.4800 INCREASE

YES 03/15/18 846

NO 03/25/18 846

03/25/18 846

CAI DOLAN

JAGTIANI								
	ANITA		1002A	\$67898.0000	RESIGNED	NO	03/18/18	846
JAMES	CHRISTOP		81111	\$67664.0000	PROMOTED	NO	03/25/18	846
JENKINS	MALCOLM	L	81111	\$67664.0000	PROMOTED	NO	03/25/18	846
JENNINGS	PATRICK	J	56057	\$49191.0000	DECEASED	YES	03/20/18	846
JONES	LAWRENCE		81111	\$67664.0000	PROMOTED	NO	03/25/18	846
JONES	MARION	L	90641	\$15.4800	APPOINTED	YES	03/15/18	846
KNOTT		I	90641	\$15.4800	INCREASE	YES		
	MARIEKE						03/19/18	846
LASANTA	STEVEN	A	90641	\$15.4800	APPOINTED	YES	03/15/18	846
LEE	BRYANT		81106	\$48719.0000	RETIRED	NO	03/22/18	846
LEMARIE	NATHANIE	R	60421	\$40633.0000	RESIGNED	YES	10/11/16	846
LEWIS	NORETTHA	D	90641	\$15.4800	INCREASE	YES	03/15/18	846
LI	RICKY		20410	\$62000.0000	RESIGNED	YES	03/18/18	846
LIGHTY	BERNARD		81111	\$67664.0000	PROMOTED	NO	03/25/18	846
LOZANO JR	ISRAEL		81111	\$67664.0000	PROMOTED	NO	03/25/18	846
LUNA	EMELYN		90641	\$15.4800	INCREASE	YES	03/15/18	846
MALDONADO	DOMINICA		81111	\$67664.0000	PROMOTED	NO	03/25/18	846
MANGANO	PHILIP		81111	\$67664.0000	PROMOTED	NO	03/25/18	846
MARCHI	LOUIS		56058	\$70355.0000	RETIRED	YES	03/23/10	846
		М			APPOINTED	YES		
MARSHALL	KAMESHA		90641	\$15.4800			03/15/18	846
MARTINEZ	CECI	Y	81111	\$67664.0000	PROMOTED	NO	03/25/18	846
MOODY	DENNIS		90641	\$48948.0000	RETIRED	YES	03/23/18	846
MORALES-ROBINSO	MANUEL		90641	\$15.4800	INCREASE	YES	03/15/18	846
MOREAU	ASHLEY		80633	\$13.5000	RESIGNED	YES	03/18/18	846
MUCCIACCIARO	FRANCO		81111	\$67664.0000	PROMOTED	NO	03/25/18	846
NELSON	STEVEN	C	21306	\$55039.0000	RESIGNED	YES	03/25/18	846
NIE	YAN MEI		60421	\$47135.0000	RESIGNED	YES	02/01/18	846
ODIE	IMTAZ	P	81111	\$67664.0000	PROMOTED	NO	03/25/18	846
PALAFOX	VICTORIA		06070	\$20.1600	RESIGNED	YES	03/25/18	846
		S					03/25/18	
PARSON	STEFON		81111	\$67664.0000	PROMOTED	NO		846
PETERSON	CURTIS	W	81111	\$67664.0000	PROMOTED	NO	03/25/18	846
PRITCHETT	RAYKWON	_	90641	\$15.4800	APPOINTED	YES	03/15/18	846
REED	RHONDA	R	90641	\$15.4800	INCREASE	YES	03/15/18	846
REYES	GLADYS		90641	\$15.4800	APPOINTED	YES	03/20/18	846
REYNOLDS	DANIEL	P	10071	\$90000.0000	INCREASE	NO	02/28/18	846
RIVERA	HECTOR	М	81111	\$67664.0000	PROMOTED	NO	03/25/18	846
ROBINSON	TONIA		81111	\$67664.0000	INCREASE	YES	03/19/18	846
ROLLINS	ARTHUR	G	95827	\$160000.0000	INCREASE	YES	03/18/18	846
ROMAN	MARGARIT		90641	\$15.4800	APPOINTED	YES	03/15/18	846
ROUSE	MICHELLE	7.7	81106	\$48693.0000	RESIGNED	NO	03/23/18	846
		٧	81111			NO		846
SANTANA	YAHAIDA			\$67664.0000	PROMOTED		03/25/18	
SCOONES	LAWRENCE		05387	\$145000.0000	INCREASE	YES	03/18/18	846
				EPT OF PARKS &				
			F	OR PERIOD ENDIN	G 04/06/18			
			TITLE					
NAME			NUM	SALARY	ACTION	PROV	EFF DATE	AGENCY
SEELEY	YOLANDA	R	80633	\$13.5000	RESIGNED	YES	03/20/18	846
SIGADEL	JEFFREY	S	05387	\$145000.0000	INCREASE	YES	03/18/18	846
SILVA	MICHELLE		81111	\$67664.0000	PROMOTED	NO	03/25/18	846
TARIQ	MARYUM	В	90641	\$15.4800	APPOINTED	YES	03/26/18	846
		T				NO		
TAYLOR	AMY		81111	\$67664.0000	PROMOTED		03/25/18	846
THEOPHILE	FRANKLYN	R	81111	\$67664.0000	PROMOTED	NO	03/25/18	846
VALLE MOJICA	ROBERTO		90641	\$37164.0000			02/16/18	846
			20041	\$3/104.0000	RESIGNED	YES	02/10/10	010
VARICK	RICHARD	A	90641	\$15.4800	APPOINTED	YES	03/17/18	846
VARICK VEGA		A						
	RICHARD	A R	90641	\$15.4800	APPOINTED	YES	03/17/18	846
VEGA	RICHARD HUGO	R	90641 56058	\$15.4800 \$36.9900	APPOINTED APPOINTED	YES YES	03/17/18 03/16/18	846 846
VEGA VOLQUEZ BAEZ	RICHARD HUGO ALBERTO	R	90641 56058 90641	\$15.4800 \$36.9900 \$15.4800	APPOINTED APPOINTED APPOINTED	YES YES YES	03/17/18 03/16/18 03/23/18 03/25/18	846 846 846
VEGA VOLQUEZ BAEZ WADOLOWSKI WARD	RICHARD HUGO ALBERTO JONATHAN STEVEN	R A M	90641 56058 90641 81310 81111	\$15.4800 \$36.9900 \$15.4800 \$40410.0000 \$67664.0000	APPOINTED APPOINTED APPOINTED RESIGNED PROMOTED	YES YES YES NO NO	03/17/18 03/16/18 03/23/18 03/25/18 03/25/18	846 846 846 846
VEGA VOLQUEZ BAEZ WADOLOWSKI WARD WICKEL	RICHARD HUGO ALBERTO JONATHAN STEVEN KELSEY	R A M	90641 56058 90641 81310 81111 22122	\$15.4800 \$36.9900 \$15.4800 \$40410.0000 \$67664.0000 \$65920.0000	APPOINTED APPOINTED APPOINTED RESIGNED PROMOTED RESIGNED	YES YES YES NO NO YES	03/17/18 03/16/18 03/23/18 03/25/18 03/25/18 03/25/18	846 846 846 846 846
VEGA VOLQUEZ BAEZ WADOLOWSKI WARD WICKEL WILLIAMS	RICHARD HUGO ALBERTO JONATHAN STEVEN KELSEY JACOB	R A M	90641 56058 90641 81310 81111 22122 81106	\$15.4800 \$36.9900 \$15.4800 \$40410.0000 \$67664.0000 \$65920.0000 \$48636.0000	APPOINTED APPOINTED APPOINTED RESIGNED PROMOTED RESIGNED INCREASE	YES YES YES NO NO YES YES	03/17/18 03/16/18 03/23/18 03/25/18 03/25/18 03/25/18 03/18/18	846 846 846 846 846 846
VEGA VOLQUEZ BAEZ WADOLOWSKI WARD WICKEL	RICHARD HUGO ALBERTO JONATHAN STEVEN KELSEY	R A M	90641 56058 90641 81310 81111 22122	\$15.4800 \$36.9900 \$15.4800 \$40410.0000 \$67664.0000 \$65920.0000	APPOINTED APPOINTED APPOINTED RESIGNED PROMOTED RESIGNED INCREASE	YES YES YES NO NO YES	03/17/18 03/16/18 03/23/18 03/25/18 03/25/18 03/25/18	846 846 846 846 846 846
VEGA VOLQUEZ BAEZ WADOLOWSKI WARD WICKEL WILLIAMS	RICHARD HUGO ALBERTO JONATHAN STEVEN KELSEY JACOB	R A M	90641 56058 90641 81310 81111 22122 81106 81111	\$15.4800 \$36.9900 \$15.4800 \$40410.0000 \$65920.0000 \$48636.0000 \$67664.0000	APPOINTED APPOINTED APPOINTED RESIGNED PROMOTED RESIGNED INCREASE PROMOTED	YES YES YES NO NO YES YES NO	03/17/18 03/16/18 03/23/18 03/25/18 03/25/18 03/25/18 03/18/18	846 846 846 846 846 846
VEGA VOLQUEZ BAEZ WADOLOWSKI WARD WICKEL WILLIAMS	RICHARD HUGO ALBERTO JONATHAN STEVEN KELSEY JACOB	R A M	90641 56058 90641 81310 81111 22122 81106 81111	\$15.4800 \$36.9900 \$15.4800 \$40410.000 \$67664.0000 \$65920.0000 \$48636.0000 \$67664.0000	APPOINTED APPOINTED APPOINTED RESIGNED PROMOTED RESIGNED INCREASE PROMOTED	YES YES YES NO NO YES YES NO	03/17/18 03/16/18 03/23/18 03/25/18 03/25/18 03/25/18 03/18/18	846 846 846 846 846 846
VEGA VOLQUEZ BAEZ WADOLOWSKI WARD WICKEL WILLIAMS	RICHARD HUGO ALBERTO JONATHAN STEVEN KELSEY JACOB	R A M	90641 56058 90641 81310 81111 22122 81106 81111 DEPT	\$15.4800 \$36.9900 \$15.4800 \$40410.0000 \$65920.0000 \$48636.0000 \$67664.0000	APPOINTED APPOINTED APPOINTED RESIGNED PROMOTED RESIGNED INCREASE PROMOTED	YES YES YES NO NO YES YES NO	03/17/18 03/16/18 03/23/18 03/25/18 03/25/18 03/25/18 03/18/18	846 846 846 846 846 846
VEGA VOLQUEZ BAEZ WADOLOWSKI WARD WICKEL WILLIAMS WILLIAMS	RICHARD HUGO ALBERTO JONATHAN STEVEN KELSEY JACOB	R A M	90641 56058 90641 81310 81111 22122 81106 81111 DEP	\$15.4800 \$36.9900 \$15.4800 \$40410.0000 \$67664.0000 \$48636.0000 \$48636.0000 \$67664.0000 \$000 PERIOD ENDIN	APPOINTED APPOINTED APPOINTED RESIGNED PROMOTED RESIGNED INCREASE PROMOTED CONSTRUCTION G 04/06/18	YES YES YES NO NO YES YES	03/17/18 03/16/18 03/23/18 03/25/18 03/25/18 03/25/18 03/18/18 03/25/18	846 846 846 846 846 846 846 846
VEGA VOLQUEZ BAEZ WADOLOWSKI WARD WICKEL WILLIAMS WILLIAMS IV	RICHARD HUGO ALBERTO JONATHAN STEVEN KELSEY JACOB CLARENCE	R A M A F	90641 56058 90641 81310 81111 22122 81106 81111 DEP: FO TITLE NUM	\$15.4800 \$36.9900 \$15.4800 \$40410.0000 \$67664.0000 \$48636.0000 \$47664.0000 \$67664.0000 \$67664.0000 \$67864.0000	APPOINTED APPOINTED APPOINTED APPOINTED RESIGNED PROMOTED RESIGNED INCREASE PROMOTED CONSTRUCTION G 04/06/18 ACTION	YES YES NO NO YES YES NO	03/17/18 03/16/18 03/23/18 03/25/18 03/25/18 03/25/18 03/18/18 03/25/18	846 846 846 846 846 846 846 846
VEGA VOLQUEZ BAEZ WADOLOWSKI WARD WICKEL WILLIAMS WILLIAMS IV  NAME CASES	RICHARD HUGO ALBERTO JONATHAN STEVEN KELSEY JACOB CLARENCE	R A M A F	90641 56058 90641 81310 81111 22122 81106 81111 DEP' F( TITLE NUM	\$15.4800 \$36.9900 \$15.4800 \$40410.0000 \$67664.0000 \$65920.0000 \$48636.0000 \$67664.0000 F. OF DESIGN & OR PERIOD ENDIN SALARY \$61104.0000	APPOINTED APPOINTED APPOINTED APPOINTED PROMOTED RESIGNED INCREASE PROMOTED CONSTRUCTION G 04/06/18 ACTION APPOINTED	YES YES YES NO NO YES YES NO PROV	03/17/18 03/16/18 03/23/18 03/25/18 03/25/18 03/25/18 03/25/18 03/25/18 EFF DATE 01/28/18	846 846 846 846 846 846 846 846 846 846
VEGA VOLQUEZ BABZ WADOLOWSKI WARD WICKEL WILLIAMS WILLIAMS IV  NAME CASES CASTILLO	RICHARD HUGO ALBERTO JONATHAN STEVEN KELSEY JACOB CLARENCE  KIMBERLE CRISTIAN	R A M A F	90641 56058 90641 81310 81111 22122 81106 81111 DEP' FO TITLE NUM 34202 20215	\$15.4800 \$36.9900 \$15.4800 \$40410.0000 \$67664.0000 \$65920.0000 \$48636.0000 \$67664.0000 F. OF DESIGN & DR PERIOD ENDIN SALARY \$61104.0000 \$86700.0000	APPOINTED APPOINTED APPOINTED RESIGNED PROMOTED RESIGNED INCREASE PROMOTED CONSTRUCTION G 04/06/18 ACTION APPOINTED RESIGNED	YES YES NO NO YES YES NO PROV YES NO	03/17/18 03/16/18 03/23/18 03/25/18 03/25/18 03/25/18 03/25/18 03/25/18 03/25/18 EFF DATE 01/28/18 03/20/18	846 846 846 846 846 846 846 846 846 845 846
VEGA VOLQUEZ BAEZ WADOLOWSKI WARD WICKEL WILLIAMS WILLIAMS IV  NAME CASES CASTILLO COFFMAN	RICHARD HUGO ALBERTO JONATHAN STEVEN KELSEY JACOB CLARENCE  KIMBERLE CRISTIAN JOSEPH	R A M A F	90641 56058 90641 81310 81111 22122 81106 81111 DEP' F( TITLE NUM 34202 20215 8300B	\$15.4800 \$36.9900 \$15.4800 \$40410.0000 \$67664.0000 \$48636.0000 \$48636.0000 \$7664.0000 F. OF DESIGN & DR PERIOD ENDIN SALARY \$61104.0000 \$86700.0000 \$85000.0000	APPOINTED APPOINTED APPOINTED RESIGNED PROMOTED RESIGNED PROMOTED CONSTRUCTION G 04/06/18 ACTION APPOINTED INCREASE INCREASE	YES YES NO NO YES YES NO PROV YES NO YES	03/17/18 03/16/18 03/23/18 03/25/18 03/25/18 03/25/18 03/25/18 03/25/18 03/25/18 03/25/18 03/25/18	846 846 846 846 846 846 846 846 846 850 850
VEGA VOLQUEZ BAEZ WADOLOWSKI WARD WICKEL WILLIAMS WILLIAMS IV  NAME CASES CASTILLO COFFMAN DAS	RICHARD HUGO ALBERTO JONATHAN STEVEN KELSEY JACOB CLARENCE  KIMBERLE CRISTIAN JOSEPH ADWAIT	R A M A F	90641 56058 90641 81310 81111 22122 81106 81111 DEP' FC TITLE NUM 34202 20215 8300B 10015	\$15.4800 \$36.9900 \$15.4800 \$40410.0000 \$67664.0000 \$48636.0000 \$67664.0000 F. OF DESIGN & OR PERIOD ENDIN SALARY \$61104.0000 \$85700.0000 \$85000.0000 \$130755.0000	APPOINTED APPOINTED APPOINTED APPOINTED ESSIGNED PROMOTED RESIGNED INCREASE PROMOTED CONSTRUCTION G 04/06/18 ACTION APPOINTED RESIGNED INCREASE INCREASE INCREASE	YES YES NO NO YES YES NO PROV YES NO YES YES	03/17/18 03/16/18 03/23/18 03/25/18 03/25/18 03/25/18 03/25/18 03/25/18 03/25/18 EFF DATE 01/28/18 03/20/18 03/20/18 03/21/18	846 846 846 846 846 846 846 846 850 850 850 850
VEGA VOLQUEZ BAEZ WADOLOWSKI WARD WICKEL WILLIAMS WILLIAMS IV  NAME CASES CASTILLO COFFMAN DAS FRANCIS	RICHARD HUGO ALBERTO JONATHAN STEVEN KELSEY JACOB CLARENCE  KIMBERLE CRISTIAN JOSEPH ADMAIT JERMAINE	R A M A F	90641 56058 90641 81310 22122 81106 81111 DEP' FC TITLE NUM 34202 20215 8300B 10015 8300B	\$15.4800 \$36.9900 \$15.4800 \$40410.0000 \$67664.0000 \$67664.0000 \$67664.0000 \$67664.0000 \$100000000000000000000000000000000	APPOINTED APPOINTED APPOINTED RESIGNED PROMOTED RESIGNED INCREASE PROMOTED CONSTRUCTION G 04/06/18 ACTION APPOINTED RESIGNED INCREASE INCREASE INCREASE	YES YES NO NO YES YES NO PROV YES NO YES YES YES YES	03/17/18 03/16/18 03/25/18 03/25/18 03/25/18 03/25/18 03/25/18 03/25/18 03/25/18 03/25/18 03/25/18 03/20/18 03/11/18 03/20/18 03/11/18 01/28/18	846 846 846 846 846 846 846 846 846 850 850 850 850
VEGA VOLQUEZ BAEZ WADOLOWSKI WARD WICKEL WILLIAMS WILLIAMS IV  NAME CASES CASTILLO COFFMAN DAS	RICHARD HUGO ALBERTO JONATHAN STEVEN KELSEY JACOB CLARENCE  KIMBERLE CRISTIAN JOSEPH ADWAIT	R A M A F	90641 56058 90641 81310 81111 22122 81106 81111 DEP' FC TITLE NUM 34202 20215 8300B 10015	\$15.4800 \$36.9900 \$15.4800 \$40410.0000 \$67664.0000 \$48636.0000 \$67664.0000 F. OF DESIGN & OR PERIOD ENDIN SALARY \$61104.0000 \$85700.0000 \$85000.0000 \$130755.0000	APPOINTED APPOINTED APPOINTED RESIGNED PROMOTED RESIGNED INCREASE PROMOTED CONSTRUCTION G 04/06/18 ACTION APPOINTED RESIGNED INCREASE INCREASE INCREASE	YES YES NO NO YES YES NO PROV YES NO YES YES	03/17/18 03/16/18 03/23/18 03/25/18 03/25/18 03/25/18 03/25/18 03/25/18 03/25/18 EFF DATE 01/28/18 03/20/18 03/20/18 03/21/18	846 846 846 846 846 846 846 846 846 850 850 850 850
VEGA VOLQUEZ BAEZ WADOLOWSKI WARD WICKEL WILLIAMS WILLIAMS IV  NAME CASES CASTILLO COFFMAN DAS FRANCIS	RICHARD HUGO ALBERTO JONATHAN STEVEN KELSEY JACOB CLARENCE  KIMBERLE CRISTIAN JOSEPH ADMAIT JERMAINE	R A M A F	90641 56058 90641 81310 22122 81106 81111 DEP' FC TITLE NUM 34202 20215 8300B 10015 8300B	\$15.4800 \$36.9900 \$15.4800 \$40410.0000 \$67664.0000 \$67664.0000 \$67664.0000 \$67664.0000 \$100000000000000000000000000000000	APPOINTED APPOINTED APPOINTED RESIGNED PROMOTED RESIGNED INCREASE PROMOTED CONSTRUCTION G 04/06/18 ACTION APPOINTED RESIGNED INCREASE INCREASE INCREASE TRANSFER	YES YES NO NO YES YES NO PROV YES NO YES YES YES YES	03/17/18 03/16/18 03/25/18 03/25/18 03/25/18 03/25/18 03/25/18 03/25/18 03/25/18 03/25/18 03/25/18 03/20/18 03/11/18 03/20/18 03/11/18 01/28/18	846 846 846 846 846 846 846 846 846 850 850 850 850 850 850
VEGA VOLQUEZ BAEZ WADOLOWSKI WARD WICKEL WILLIAMS WILLIAMS IV  NAME CASES CASTILLO COFFMAN DAS FRANCIS GEORGE	RICHARD HUGO JONATHAN STEVEN KELSEY JACOB CLARENCE  KIMBERLE CRISTIAN JOSEPH ADWAIT JERMAINE PHILIP	R A M A F	90641 56058 90641 81310 81111 22122 81106 81111 DEPT FO TITLE NUM 34202 20215 8300B 10015 8300B 22426	\$15.4800 \$36.9900 \$15.4800 \$40410.0000 \$67664.0000 \$48636.0000 \$48636.0000 \$7. OF DESIGN & DR PERIOD ENDIN SALARY \$61104.0000 \$86700.0000 \$85000.0000 \$35000.0000 \$35000.0000 \$55170.0000	APPOINTED APPOINTED APPOINTED APPOINTED RESIGNED PROMOTED RESIGNED INCREASE PROMOTED CONSTRUCTION G 04/06/18  ACTION APPOINTED INCREASE INCREASE INCREASE INCREASE INCREASE TRANSFER APPOINTED	YES YES NO NO YES YES NO PROV YES NO YES YES NO YES YES NO	03/17/18 03/16/18 03/25/18 03/25/18 03/25/18 03/25/18 03/25/18 03/25/18 03/25/18 03/25/18 03/20/18 03/20/18 03/20/18 03/20/18 03/25/18	846 846 846 846 846 846 846 846 846 850 850 850 850 850 850 850
VEGA VOLQUEZ BAEZ WADOLOWSKI WARD WICKEL WILLIAMS WILLIAMS IV  NAME CASES CASTILLO COFFMAN DAS FRANCIS GEORGE HYSAJ	RICHARD HUGO JONATHAN STEVEN KELSEY JACOB CLARENCE  KIMBERLE CRISTIAN JOSEPH ADWAIT JEMAINE PHILIP ENEA	R A M A F	90641 56058 90641 81310 81111 22122 81106 81111 DEP! F( TITLE NUM 34202 20215 8300B 10015 8300B 22426 20210	\$15.4800 \$36.9900 \$15.4800 \$40410.0000 \$67664.0000 \$48636.0000 \$48636.0000 \$7664.0000 F. OF DESIGN & DR PERIOD ENDIN SALARY \$61104.0000 \$85700.0000 \$85000.0000 \$130755.0000 \$55170.0000 \$55170.0000 \$51104.0000	APPOINTED APPOINTED APPOINTED APPOINTED ESSIGNED PROMOTED RESIGNED INCREASE PROMOTED CONSTRUCTION G 04/06/18 ACTION APPOINTED RESIGNED INCREASE INCREASE INCREASE INCREASE TRANSFER APPOINTED APPOINTED	YES YES YES NO NO YES YES NO YES YES NO YES YES NO YES YES YES YES YES YES	03/17/18 03/16/18 03/23/18 03/25/18 03/25/18 03/25/18 03/25/18 03/25/18 03/125/18 03/11/18 03/25/18 03/11/18 01/28/18 03/25/18	846 846 846 846 846 846 846 846 850 850 850 850 850 850 850 850
VEGA VOLQUEZ BAEZ WADOLOWSKI WARD WICKEL WILLIAMS WILLIAMS WILLIAMS IV  NAME CASES CASTILLO COFFMAN DAS FRANCIS GEORGE HYSAJ JAFRI	RICHARD HUGO ALBERTO JONATHAN STEVEN KELSEY JACOB CLARENCE  KIMBERLE CCHISTIAN JOSEPH ADWAIT JERMAINE PHILIP ENEA SYED ZUH	R A M A F	90641 56058 90641 81310 81111 22122 81106 81111 DEP' F( TITLE NUM 34202 20215 8300B 10015 8300B 22426 20210	\$15.4800 \$36.9900 \$15.4800 \$40410.0000 \$67664.0000 \$48636.0000 \$67664.0000 F. OF DESIGN & OR PERIOD ENDIN SALARY \$61104.0000 \$86700.0000 \$85000.0000 \$85000.0000 \$85000.0000 \$55170.0000 \$61104.0000 \$61104.0000	APPOINTED APPOINTED APPOINTED RESIGNED PROMOTED RESIGNED INCREASE PROMOTED CONSTRUCTION G 04/06/18  ACTION APPOINTED INCREASE INCREASE INCREASE INCREASE INCREASE TRANSFER APPOINTED INCREASE TRANSFER APPOINTED INCREASE	YES YES YES NO NO YES YES NO PROV YES NO YES YES YES YES YES YES YES	03/17/18 03/16/18 03/25/18 03/25/18 03/25/18 03/25/18 03/25/18 03/25/18 03/25/18 03/25/18 03/25/18 03/25/18 03/25/18 03/25/18 03/25/18 03/25/18 03/25/18 03/25/18 03/25/18	846 846 846 846 846 846 846 846 850 850 850 850 850 850 850 850 850 850
VEGA VOLQUEZ BAEZ WADOLOWSKI WARD WICKEL WILLIAMS WILLIAMS WILLIAMS IV  NAME CASES CASTILLO COFFMAN DAS FRANCIS GEORGE HYSAJ JAFRI KUGLER LOMBAY	RICHARD HUGO JONATHAN STEVEN KELSEY JACOB CLARENCE  KIMBERLE CRISTIAN JOSEPH ADWAIT JERMAINE PHILIP ENEA SYED ZUH FRANK JOSHUA	R A M A F	90641 56058 90641 81310 81111 22122 81106 81111 DEP: TITLE NUM 34202 20215 8300B 10015 8300B 22426 20210 20210 40004	\$15.4800 \$36.9900 \$15.4800 \$40410.0000 \$67664.0000 \$48633.0000 \$48633.0000 \$67664.0000 F. OF DESIGN & DR PERIOD ENDIN SALARY \$61104.0000 \$85000.0000 \$85000.0000 \$85000.0000 \$55170.0000 \$61104.0000 \$125000.0000 \$72000.0000	APPOINTED APPOINTED APPOINTED RESIGNED PROMOTED RESIGNED INCREASE PROMOTED CONSTRUCTION G 04/06/18  ACTION APPOINTED INCREASE INCREASE INCREASE INCREASE TRANSFER APPOINTED APPOINTED APPOINTED INCREASE INCREASE INCREASE INCREASE INCREASE INCREASE INCREASE TRANSFER APPOINTED INCREASE APPOINTED INCREASE APPOINTED	YES YES YES NO NO YES YES NO PROV YES NO YES YES YES YES YES YES YES YES	03/17/18 03/16/18 03/25/18	846 846 846 846 846 846 846 846 850 850 850 850 850 850 850 850 850 850
VEGA VOLQUEZ BAEZ WADOLOWSKI WARD WICKEL WILLIAMS WILLIAMS IV  NAME CASES CASTILLO COFFMAN DAS FRANCIS GEORGE HYSAJ JAPRI KUGLER LOMBAY MALDONADO-ROUBE	RICHARD HUGO ALBERTO ALBERTO ALBERTO KELSEY JACOB CLARENCE  KIMBERLE CRISTIAN JOSEPH ADWAIT JERMAINE PHILIP ENEA SYED ZUH FRANK CARLOS	R A M A F	90641 56058 90641 81310 81111 22122 81106 81111 DEP: TITLE NUM 34202 20215 8300B 10015 8300B 20426 20210 20210 10004 8300B	\$15.4800 \$36.9900 \$15.4800 \$40410.0000 \$67664.0000 \$655920.00000 \$48636.0000 \$67664.0000 F. OF DESIGN & OR PERIOD ENDIN SALARY \$61104.0000 \$85000.0000 \$130755.0000 \$88000.0000 \$55170.0000 \$55170.0000 \$61104.0000 \$61104.0000 \$72000.00000 \$72000.00000	APPOINTED APPOINTED APPOINTED APPOINTED APPOINTED RESIGNED PROMOTED INCREASE PROMOTED CONSTRUCTION G 04/06/18  ACTION APPOINTED INCREASE INCREASE INCREASE INCREASE INCREASE INCREASE APPOINTED APPOINTED APPOINTED APPOINTED APPOINTED APPOINTED APPOINTED	YES YES YES NO NO YES YES NO PROV YES NO YES YES YES YES YES YES YES YES YES	03/17/18 03/16/18 03/23/18 03/25/18 03/25/18 03/25/18 03/25/18 03/25/18 03/25/18 03/11/18 03/25/18 03/11/18 03/25/18 03/25/18 03/25/18 03/25/18 03/25/18 03/25/18 03/25/18 03/25/18 03/25/18 03/25/18 03/25/18 03/25/18 03/25/18 03/25/18	846 846 846 846 846 846 846 846 846 850 850 850 850 850 850 850 850 850 850
VEGA VOLQUEZ BAEZ WADOLOWSKI WARD WICKEL WILLIAMS WILLIAMS WILLIAMS IV  NAME CASES CASTILLO COFFMAN DAS FRANCIS GEORGE HYSAJ JAFRI KUGLER LOMBAY MALDONADO-ROUBE MARTINEZ VEGA	RICHARD HUGO JONATHAN STEVEN KELSEY JACOB CLARENCE  KIMBERLE CRISTIAN JOSEPH ADWAIT JERMAINE PHILIP ENEA SYED ZUH FRANK JOSHUA CARLOS DALEANA	R A M A F	90641 56058 90641 81310 81111 22122 81106 81111 DEP'F FTITLE NUM 34202 20215 8300B 10015 8300B 22426 20210 10004 1002C 83300B 22426	\$15.4800 \$36.9900 \$15.4800 \$40410.0000 \$67664.0000 \$67664.0000 \$67664.0000 \$1.0F DESIGN & PERIOD ENDIN \$3LARY \$61104.0000 \$85000.0000 \$130755.0000 \$85000.0000 \$55170.0000 \$51104.0000 \$61104.0000 \$125000.0000 \$72000.0000 \$85500.0000 \$85500.0000 \$61104.0000	APPOINTED APPOINTED APPOINTED RESIGNED PROMOTED RESIGNED INCREASE PROMOTED CONSTRUCTION G 04/06/18 ACTION APPOINTED RESIGNED INCREASE INCREASE INCREASE INCREASE TRANSFER APPOINTED INCREASE APPOINTED APPOINTED INCREASE APPOINTED INCREASE APPOINTED INCREASE APPOINTED INCREASE APPOINTED INCREASE INCREASE APPOINTED INCREASE	YES YES YES NO NO YES YES NO PROV YES YES NO YES YES YES YES NO YES YES YES YES NO YES YES YES NO	03/17/18 03/16/18 03/25/18	846 846 846 846 846 846 846 846 850 850 850 850 850 850 850 850 850 850
VEGA VOLQUEZ BAEZ WADOLOWSKI WARD WICKEL WILLIAMS WILLIAMS IV  NAME CASES CASTILLO COFFMAN DAS FRANCIS GEORGE HYSAJ JAFRI KUGLER LOMBAY MALDONADO-ROUBE MARTINEZ VEGA PICHARDO	RICHARD HUGO JONATHAN STEVEN KELSEY JACOB CLARENCE  KIMBERLE CRISTIAN JOSEPH ADWAIT ADWAIT ENEA SYED ZUH FRANK JOSHUA CARLOS DALEANN ELLERY	R A M A F	90641 56058 90641 81310 81111 22122 81106 81111 DEP' FK TITLE NUM 34202 20215 8300B 20210 20210 20210 20210 8300B 2426 20210 8300B 2426 8300B	\$15.4800 \$36.9900 \$15.4800 \$40410.0000 \$67664.0000 \$67664.0000 \$48636.0000 \$67664.0000 F. OF DESIGN & PERIOD ENDIN SALARY \$61104.0000 \$85000.0000 \$35000.0000 \$130755.0000 \$85000.0000 \$51104.0000 \$61104.0000 \$125000.0000 \$72000.0000 \$55500.0000 \$55500.0000 \$125000.0000 \$125000.0000 \$104.0000 \$104.0000 \$104.0000 \$104.0000	APPOINTED APPOINTED APPOINTED RESIGNED PROMOTED RESIGNED INCREASE PROMOTED  CONSTRUCTION G 04/06/18  ACTION APPOINTED INCREASE INCREASE INCREASE INCREASE INCREASE INCREASE TRANSFER APPOINTED INCREASE RETIRED	YES YES YES YES NO NO YES YES NO PROV YES	03/17/18 03/16/18 03/25/18 03/25/18 03/25/18 03/25/18 03/25/18 03/25/18 03/25/18 03/25/18 03/25/18 03/20/18 03/20/18 03/25/18	846 846 846 846 846 846 846 846 850 850 850 850 850 850 850 850 850 850
VEGA VOLQUEZ BAEZ WADOLOWSKI WARD WICKEL WILLIAMS WILLIAMS WILLIAMS IV  NAME CASES CASTILLO COFFMAN DAS FRANCIS GEORGE HYSAJ JAFRI KUGLER LOMBAY MALDONADO-ROUBE MARTINEZ VEGA PICHARDO POMPILUS	RICHARD HUGO JONATHAN STEVEN KELSEY JACOB CLARENCE  KIMBERLE CRISTIAN JOSEPH ADWAIT JERMAINE PHILIP ENEA SYED ZUH FRANK JOSHUA CARLOS DALEANA CARLOS DALEANA DALEANY DONEL	R A M A F	90641 56058 90641 81310 81111 22122 81106 81111 DEP: TITLE NUM 34202 20215 8300B 10015 8300B 20210 20210 10004 1002C 8300B 22426 1001A 20210	\$15.4800 \$36.9900 \$15.4800 \$40410.0000 \$67664.0000 \$67664.0000 \$48636.0000 \$67664.0000 F. OF DESIGN & DR PERIOD ENDIN SALARY \$61104.0000 \$86700.0000 \$85000.0000 \$130755.0000 \$51104.0000 \$51104.0000 \$61104.0000 \$125000.0000 \$12	APPOINTED APPOINTED APPOINTED RESIGNED PROMOTED RESIGNED PROMOTED CONSTRUCTION G 04/06/18  ACTION APPOINTED INCREASE INCREASE INCREASE INCREASE INCREASE INCREASE TRANSFER APPOINTED APPOINTED APPOINTED APPOINTED APPOINTED INCREASE	YES YES YES YES YES NO NO YES YES NO PROV YES	03/17/18 03/16/18 03/25/18	846 846 846 846 846 846 846 846 850 850 850 850 850 850 850 850 850 850
VEGA VOLQUEZ BAEZ WADOLOWSKI WARD WICKEL WILLIAMS WILLIAMS WILLIAMS IV  NAME CASES CASTILLO COFFMAN DAS FRANCIS GEORGE HYSAJ JAFRI KUGLER LOMBAY MALDONADO-ROUBE MARTINEZ VEGA PICHARDO POMPILUS RAPOSO	RICHARD HUGO ALBERTO ALBERTO ALBERTO KELSEY JACOB CLARENCE  KIMBERLE CRISTIAN JOSEPH ADWAIT JERMAINE PHILIP ENEA SYED ZUH FRANK JOSHUA CARLOS DALEANA CLLERY DONEL PEDRO	RAM MAF	90641 56058 90641 81310 81111 22122 81106 81111 DEP' F( TITLE NUM 34202 20215 8300B 10015 8300B 20210 20210 10004 8300B 22426 1001A 20210 20210 20210 20210	\$15.4800 \$36.9900 \$15.4800 \$40410.0000 \$67664.0000 \$67664.0000 \$67664.0000 \$67664.0000 \$100000000000000000000000000000000	APPOINTED APPOINTED APPOINTED APPOINTED APPOINTED APPOINTED RESIGNED PROMOTED INCREASE PROMOTED CONSTRUCTION G 04/06/18  ACTION APPOINTED INCREASE INCREASE INCREASE INCREASE INCREASE INCREASE INCREASE INCREASE INCREASE APPOINTED APPOINTED INCREASE APPOINTED INCREASE RETIRED INCREASE RETIRED INCREASE RESIGNED	YES YES YES YES YES NO YES YES YES YES YES YES YES YES	03/17/18 03/16/18 03/25/18	846 846 846 846 846 846 846 846 846 850 850 850 850 850 850 850 850 850 850
VEGA VOLQUEZ BAEZ WADOLOWSKI WARD WICKEL WILLIAMS WILLIAMS WILLIAMS IV  NAME CASES CASTILLO COFFMAN DAS FRANCIS GEORGE HYSAJ JAFRI KUGLER LOMBAY MALDONADO-ROUBE MARTINEZ VEGA PICHARDO POMPILUS RAPOSO SEVILLA	RICHARD HUGO JONATHAN STEVEN KELSEY JACOB CLARENCE  KIMBERLE CRISTIAN JOSEPH ADWAIT JERMAINE PHILIP ENEA SYED ZUH FRANK JOSHUA CARLOS DALEANA ELLERY DONEL PEDRO JULIO	RAM MAF	90641 56058 90641 81310 81111 22122 81106 81111 DEP' FK TITLE NUM 34202 20215 8300B 10015 8300B 22426 20210 10004 1002C 8300B 22426 1001A 20210 20210 20210 20210 20210 20210	\$15.4800 \$36.9900 \$15.4800 \$40410.0000 \$67664.0000 \$67664.0000 \$67664.0000 \$67664.0000 \$67664.0000 \$100000 \$1000000000000000000000000	APPOINTED APPOINTED APPOINTED RESIGNED PROMOTED RESIGNED INCREASE PROMOTED  ACTION APPOINTED RESIGNED INCREASE APPOINTED INCREASE APPOINTED INCREASE APPOINTED INCREASE RETIRED INCREASE RETIRED INCREASE RETIRED INCREASE RETIRED INCREASE RETIRED APPOINTED APPOINTED	YES YES YES YES NO NO PROV YES YES NO PROV YES	03/17/18 03/16/18 03/25/18	846 846 846 846 846 846 846 846 850 850 850 850 850 850 850 850 850 850
VEGA VOLQUEZ BAEZ WADOLOWSKI WARD WICKEL WILLIAMS WILLIAMS WILLIAMS IV  NAME CASES CASTILLO COFFMAN DAS FRANCIS GEORGE HYSAJ JAFRI KUGLER LOMBAY MALDONADO-ROUBE MARTINEZ VEGA PICHARDO POMPILUS RAPOSO	RICHARD HUGO ALBERTO ALBERTO ALBERTO KELSEY JACOB CLARENCE  KIMBERLE CRISTIAN JOSEPH ADWAIT JERMAINE PHILIP ENEA SYED ZUH FRANK JOSHUA CARLOS DALEANA CLLERY DONEL PEDRO	RAM MAF	90641 56058 90641 81310 81111 22122 81106 81111 DEP' F( TITLE NUM 34202 20215 8300B 10015 8300B 20210 20210 10004 8300B 22426 1001A 20210 20210 20210 20210	\$15.4800 \$36.9900 \$15.4800 \$40410.0000 \$67664.0000 \$67664.0000 \$67664.0000 \$67664.0000 \$100000000000000000000000000000000	APPOINTED APPOINTED APPOINTED RESIGNED PROMOTED RESIGNED INCREASE PROMOTED  ACTION APPOINTED RESIGNED INCREASE APPOINTED INCREASE APPOINTED INCREASE APPOINTED INCREASE RETIRED INCREASE RETIRED INCREASE RETIRED INCREASE RETIRED INCREASE RETIRED APPOINTED APPOINTED	YES YES YES YES YES NO YES YES YES YES YES YES YES YES	03/17/18 03/16/18 03/25/18	846 846 846 846 846 846 846 846 846 850 850 850 850 850 850 850 850 850 850
VEGA VOLQUEZ BAEZ WADOLOWSKI WARD WICKEL WILLIAMS WILLIAMS WILLIAMS IV  NAME CASES CASTILLO COFFMAN DAS FRANCIS GEORGE HYSAJ JAFRI KUGLER LOMBAY MALDONADO-ROUBE MARTINEZ VEGA PICHARDO POMPILUS RAPOSO SEVILLA	RICHARD HUGO JONATHAN STEVEN KELSEY JACOB CLARENCE  KIMBERLE CRISTIAN JOSEPH ADWAIT JERMAINE PHILIP ENEA SYED ZUH FRANK JOSHUA CARLOS DALEANA ELLERY DONEL PEDRO JULIO	RAM MAF	90641 56058 90641 81310 81111 22122 81106 81111 DEP' FK TITLE NUM 34202 20215 8300B 10015 8300B 22426 20210 10004 1002C 8300B 22426 1001A 20210 20210 20210 20210 20210 20210	\$15.4800 \$36.9900 \$15.4800 \$40410.0000 \$67664.0000 \$67664.0000 \$67664.0000 \$67664.0000 \$67664.0000 \$100000 \$1000000000000000000000000	APPOINTED APPOINTED APPOINTED RESIGNED PROMOTED RESIGNED INCREASE PROMOTED CONSTRUCTION G 04/06/18  ACTION APPOINTED INCREASE INCREASE INCREASE INCREASE INCREASE INCREASE TRANSFER APPOINTED APPOINTED APPOINTED INCREASE APPOINTED INCREASE RESIGNED APPOINTED INCREASE APPOINTED INCREASE APPOINTED INCREASE RESIGNED APPOINTED INCREASE RESIGNED APPOINTED INCREASE RESIGNED APPOINTED INCREASE RESIGNED APPOINTED INCREASE	YES YES YES YES NO NO PROV YES YES NO PROV YES	03/17/18 03/16/18 03/25/18	846 846 846 846 846 846 846 846 850 850 850 850 850 850 850 850 850 850
VEGA VOLQUEZ BAEZ WADOLOWSKI WARD WICKEL WILLIAMS WILLIAMS WILLIAMS IV  NAME CASES CASTILLO COFFMAN DAS FRANCIS GEORGE HYSAJ JAFRI KUGLER LOMBAY MALDONADO-ROUBE MARTINEZ VEGA PICHARDO POMPILUS RAPOSO SEVILLA SINGH	RICHARD HUGO JONATHAN STEVEN KELSEY JACOB CLARENCE  KIMBERLE CRISTIAN JOSEPH ADWAIT JERMAINE PHILIP ENEA SYED ZUH FRANK JOSHUA CARLOS DALEANA ELLERY DOMEL PEDRO KHEMNARI	RAMMAF PM BD	90641 56058 90641 81310 81111 22122 81106 811111 DEP: TITLE NUM 34202 20215 8300B 20210 20210 20210 20210 20210 20210 20210 20210 20210 20210 20210 20210 20210 20210 20210 20210 20210 20210	\$15.4800 \$36.9900 \$15.4800 \$40410.0000 \$67664.0000 \$67664.0000 \$48636.0000 \$67664.0000 F. OF DESIGN & OR PERIOD ENDIN SALARY \$61104.0000 \$85700.0000 \$85000.0000 \$130755.0000 \$61104.0000 \$61104.0000 \$125000.0000 \$125000.0000 \$125000.0000 \$125000.0000 \$61104.0000 \$10823.0000 \$61104.0000 \$10823.0000 \$61104.0000 \$10823.0000 \$61104.0000 \$61104.0000 \$61104.0000 \$61104.0000 \$61104.0000	APPOINTED APPOINTED APPOINTED RESIGNED PROMOTED RESIGNED INCREASE PROMOTED CONSTRUCTION G 04/06/18  ACTION APPOINTED INCREASE INCREASE INCREASE INCREASE INCREASE INCREASE TRANSFER APPOINTED APPOINTED APPOINTED INCREASE APPOINTED INCREASE RESIGNED APPOINTED INCREASE APPOINTED INCREASE APPOINTED INCREASE RESIGNED APPOINTED INCREASE RESIGNED APPOINTED INCREASE RESIGNED APPOINTED INCREASE RESIGNED APPOINTED INCREASE	YES YES YES YES NO NO YES YES NO YES YES NO YES	03/17/18 03/16/18 03/25/18	846 846 846 846 846 846 846 846 850 850 850 850 850 850 850 850 850 850
VEGA VOLQUEZ BAEZ WADOLOWSKI WARD WICKEL WILLIAMS WILLIAMS WILLIAMS IV  NAME CASES CASTILLO COFFMAN DAS FRANCIS GEORGE HYSAJ JAPRI KUGLER LOMBAY MALDONADO-ROUBE MARTINEZ VEGA PICHARDO POMPILUS RAPOSO SEVILLA SINGH SOLDEVERE	RICHARD HUGO JONATHAN STEVEN KELSEY JACOB CLARENCE  KIMBERLE CRISTIAN JOSEPH ADMAIT JERMAINE PHILIP ENEA SYED ZUH FRANK JOSHUA CARLOS DALEANA ELLERY DONEL PEDRO JULIO KKEMMARI JOSEPH	RAMMAF PM BD	90641 56058 90641 81310 81111 22122 81106 81111 DEP: TITLE NUM 34202 20215 8300B 10015 8300B 22426 20210 20210 10002 8300B 22426 1002C 8300B 22426 20210	\$15.4800 \$36.9900 \$15.4800 \$36.9900 \$15.4800 \$40410.0000 \$67664.0000 \$655920.0000 \$48636.0000 \$67664.0000  F. OF DESIGN & OR PERIOD ENDIN  SALARY \$61104.0000 \$886700.0000 \$85000.0000 \$130755.0000 \$88000.0000 \$55170.0000 \$55170.0000 \$51104.0000 \$125000.0000 \$125000.0000 \$125000.0000 \$125000.0000 \$61104.0000 \$61104.0000 \$61104.0000 \$61104.0000 \$66817.0000 \$110000.0000	APPOINTED APPOINTED APPOINTED RESIGNED PROMOTED RESIGNED PROMOTED CONSTRUCTION G 04/06/18  ACTION APPOINTED INCREASE INCREASE INCREASE INCREASE INCREASE INCREASE INCREASE TRANSFER APPOINTED APPOINTED APPOINTED APPOINTED INCREASE APPOINTED INCREASE APPOINTED INCREASE RESIGNED INCREASE RESIGNED INCREASE RESIGNED INCREASE RESIGNED INCREASE RESIGNED	YES YES YES YES YES NO NO NO YES YES NO PROV YES	03/17/18 03/16/18 03/23/18 03/25/17 03/25/17 09/07/14	846 846 846 846 846 846 846 846 850 850 850 850 850 850 850 850 850 850
VEGA VOLQUEZ BAEZ WADOLOWSKI WARD WICKEL WILLIAMS WILLIAMS WILLIAMS IV  NAME CASES CASTILLO COFFMAN DAS FRANCIS GEORGE HYSAJ JAPRI KUGLER LOMBAY MALDONADO-ROUBE MARTINEZ VEGA PICHARDO POMPILUS RAPOSO SEVILLA SINGH SOLDEVERE	RICHARD HUGO JONATHAN STEVEN KELSEY JACOB CLARENCE  KIMBERLE CRISTIAN JOSEPH ADMAIT JERMAINE PHILIP ENEA SYED ZUH FRANK JOSHUA CARLOS DALEANA ELLERY DONEL PEDRO JULIO KKEMMARI JOSEPH	RAMMAF PM BD	90641 56058 90641 81310 81111 22122 81106 81111  DEP' FK TITLE NUM 34202 20215 8300B 10015 8300B 22426 20210 20210 20210 20210 20210 20210 20210 20210 20210 20210 20210 20210 20210 20210 20210 20210 20210 20210	\$15.4800 \$36.9900 \$15.4800 \$36.9900 \$15.4800 \$40410.0000 \$67664.0000 \$655920.0000 \$48636.0000 \$67664.0000  F. OF DESIGN & OR PERIOD ENDIN  SALARY \$61104.0000 \$886700.0000 \$85000.0000 \$130755.0000 \$88000.0000 \$55170.0000 \$55170.0000 \$51104.0000 \$125000.0000 \$125000.0000 \$125000.0000 \$125000.0000 \$61104.0000 \$61104.0000 \$61104.0000 \$61104.0000 \$66817.0000 \$110000.0000	APPOINTED APPOINTED APPOINTED APPOINTED RESIGNED PROMOTED RESIGNED INCREASE PROMOTED  ACTION  ACTION APPOINTED INCREASE INCREASE INCREASE INCREASE INCREASE INCREASE INCREASE INCREASE INCREASE TRANSFER APPOINTED INCREASE APPOINTED INCREASE RETIRED INCREASE RETIRED INCREASE RESIGNED APPOINTED INCREASE RESIGNED APPOINTED INCREASE RESIGNED RESIGNED RETIRED	YES YES YES YES YES NO NO NO YES YES NO PROV YES	03/17/18 03/16/18 03/23/18 03/25/17 03/25/17 09/07/14	846 846 846 846 846 846 846 846 850 850 850 850 850 850 850 850 850 850
VEGA VOLQUEZ BAEZ WADOLOWSKI WARD WICKEL WILLIAMS WILLIAMS WILLIAMS IV  NAME CASES CASTILLO COFFMAN DAS FRANCIS GEORGE HYSAJ JAPRI KUGLER LOMBAY MALDONADO-ROUBE MARTINEZ VEGA PICHARDO POMPILUS RAPOSO SEVILLA SINGH SOLDEVERE	RICHARD HUGO JONATHAN STEVEN KELSEY JACOB CLARENCE  KIMBERLE CRISTIAN JOSEPH ADMAIT JERMAINE PHILIP ENEA SYED ZUH FRANK JOSHUA CARLOS DALEANA ELLERY DONEL PEDRO JULIO KKEMMARI JOSEPH	RAMMAF PM BD	90641 56058 90641 81310 81111 22122 81106 81111 DEP: TITLE NUM 34202 20215 8300B 20215 20215 20215 10004 1002C 8300B 22426 20210 202	\$15.4800 \$36.9900 \$15.4800 \$40410.0000 \$67664.0000 \$67664.0000 \$48636.0000 \$67664.0000 F. OF DESIGN & PERIOD ENDIN SALARY \$61104.0000 \$85000.0000 \$85000.0000 \$130755.0000 \$61104.0000 \$61104.0000 \$61104.0000 \$125000.0000 \$61104.0000 \$61104.0000 \$61104.0000 \$61104.0000 \$61104.0000 \$61104.0000 \$61104.0000 \$61104.0000 \$61104.0000 \$7200.0000 \$61104.0000 \$61104.0000 \$61104.0000 \$61104.0000 \$61104.0000 \$61104.0000 \$61104.0000 \$7900.0000 \$61104.0000 \$61104.0000 \$61104.0000 \$61104.0000 \$61104.0000 \$61104.0000 \$61104.0000 \$61104.0000	APPOINTED APPOINTED APPOINTED RESIGNED PROMOTED RESIGNED INCREASE PROMOTED  CONSTRUCTION G 04/06/18  ACTION APPOINTED INCREASE INCREASE INCREASE INCREASE INCREASE TRANSFER APPOINTED APPOINTED APPOINTED APPOINTED INCREASE INCREASE TRANSFER APPOINTED INCREASE APPOINTED INCREASE RESIGNED INCREASE RESIGNED INCREASE RESIGNED INCREASE RESIGNED INCREASE RESIGNED RETIRED INCREASE RESIGNED RETIRED	YES YES YES YES YES NO NO NO YES YES NO PROV YES	03/17/18 03/16/18 03/23/18 03/25/17 03/25/17 09/07/14	846 846 846 846 846 846 846 846 850 850 850 850 850 850 850 850 850 850
VEGA VOLQUEZ BAEZ WADOLOWSKI WARD WICKEL WILLIAMS WILLIAMS WILLIAMS IV  NAME CASES CASTILLO COFFMAN DAS FRANCIS GEORGE HYSAJ JAPRI KUGLER LOMBAY MALDONADO-ROUBE MARTINEZ VEGA PICHARDO POMPILUS RAPOSO SEVILLA SINGH SOLDEVERE	RICHARD HUGO JONATHAN STEVEN KELSEY JACOB CLARENCE  KIMBERLE CRISTIAN JOSEPH ADMAIT JERMAINE PHILIP ENEA SYED ZUH FRANK JOSHUA CARLOS DALEANA ELLERY DONEL PEDRO JULIO KKEMMARI JOSEPH	RAMMAF PM BD	90641 50058 90641 81310 81111 22122 81106 81111 DEP'F FITTLE NUM 34202 20215 8300B 20426 20210 10004 1002C 8300B 22426 1001A 20210 202	\$15.4800 \$36.9900 \$15.4800 \$40410.0000 \$67664.0000 \$67664.0000 \$48636.0000 \$67664.0000 F. OF DESIGN & PERIOD ENDIN \$61104.0000 \$85000.0000 \$35000.0000 \$130755.0000 \$85000.0000 \$51104.0000 \$1104.0000 \$61104.0000	APPOINTED APPOINTED APPOINTED RESIGNED PROMOTED RESIGNED INCREASE PROMOTED  CONSTRUCTION G 04/06/18  ACTION APPOINTED INCREASE INCREASE INCREASE INCREASE INCREASE TRANSFER APPOINTED APPOINTED APPOINTED APPOINTED INCREASE INCREASE TRANSFER APPOINTED INCREASE APPOINTED INCREASE RESIGNED INCREASE RESIGNED INCREASE RESIGNED INCREASE RESIGNED INCREASE RESIGNED RETIRED INCREASE RESIGNED RETIRED	YES YES YES YES YES NO NO NO YES YES NO PROV YES	03/17/18 03/16/18 03/23/18 03/25/17 03/25/17 09/07/14	846 846 846 846 846 846 846 846 850 850 850 850 850 850 850 850 850 850
VEGA VOLQUEZ BAEZ WADOLOWSKI WARD WICKEL WILLIAMS WILLIAMS WILLIAMS IV  NAME CASES CASTILLO COFFMAN DAS FRANCIS GEORGE HYSAJ JAFRI KUGLER LOMBAY MALDONADO-ROUBE MARTINEZ VEGA PICHARDO POMPILUS RAPOSO SEVILLA SINGH SOLDEVERE TASBIHI	RICHARD HUGO JONATHAN STEVEN KELSEY JACOB CLARENCE  KIMBERLE CRISTIAN JOSEPH ADMAIT JERMAINE PHILIP ENEA SYED ZUH FRANK JOSHUA CARLOS DALEANA ELLERY DONEL PEDRO JULIO KKEMMARI JOSEPH	RAMMAF PM BD	90641 56058 90641 81310 81111 22122 81106 81111  DEP' FTITLE NUM 34202 20215 8300B 10015 8300B 22426 20210 10004 1002C 8300B 22426 1001A 20210 21015 10033 34202 DEE FTITLE	\$15.4800 \$36.9900 \$15.4800 \$36.9900 \$15.4800 \$40410.0000 \$67664.0000 \$67664.0000 \$67664.0000 \$1.0F DESIGN &  OR PERIOD ENDIN  SALARY \$61104.0000 \$86700.0000 \$85000.0000 \$130755.0000 \$85000.0000 \$55170.0000 \$61104.0000 \$61104.0000 \$61104.0000 \$61104.0000 \$125000.0000 \$72000.0000 \$61104.0000 \$61104.0000 \$61104.0000 \$108823.0000 \$61104.0000 \$108823.0000 \$7860.0000 \$787860.0000 \$787860.0000 \$787860.0000 \$787899.0000 \$7999.0000  PT OF INFO TECH	APPOINTED APPOINTED APPOINTED RESIGNED PROMOTED RESIGNED INCREASE PROMOTED CONSTRUCTION G 04/06/18  ACTION APPOINTED RESIGNED INCREASE INCREASE INCREASE INCREASE INCREASE INCREASE INCREASE INCREASE APPOINTED INCREASE APPOINTED INCREASE RETIRED INCREASE RETIRED INCREASE RESIGNED APPOINTED APPOINTED APPOINTED INCREASE RESIGNED APPOINTED APPOINT	YES YES YES YES YES NO NO NO YES YES NO YES YES NO YES	03/17/18 03/16/18 03/25/18	846 846 846 846 846 846 846 846 850 850 850 850 850 850 850 850 850 850
VEGA VOLQUEZ BAEZ WADOLOWSKI WARD WICKEL WILLIAMS WILLIAMS WILLIAMS IV  NAME CASES CASTILLO COFFMAN DAS FRANCIS GEORGE HYSAJ JAFRI KUGLER LOMBAY MALDONADO-ROUBE MARTINEZ VEGA PICHARDO POMPILUS RAPOSO SEVILLA SINGH SOLDEVERE TASBIHI	RICHARD HUGO JONATHAN STEVEN KELSEY JACOB CLARENCE  KIMBERLE CRISTIAN JOSEPH ADWAIT JERMAINE PHILIP ENEA SYED ZUH FRANK JOSHUA CARLOS DALEANA ELLERY DOMEL PEDRO KHEMNARI JOSEPH FLORA	RAMMAF PM BD AR WCUM	90641 56058 90641 81310 81111 22122 81106 81111  DEP: TITLE NUM 342025 8300B 10015 8300B 22426 20210 20210 20210 20210 20210 20210 20210 21015 10033 34202  DEI TITLE NUM	\$15.4800 \$36.9900 \$15.4800 \$40410.0000 \$67664.0000 \$67664.0000 \$48636.0000 \$67664.0000 F. OF DESIGN & PERIOD ENDIN SALARY \$61104.0000 \$85000.0000 \$35000.0000 \$35000.0000 \$55170.0000 \$61104.0000 \$125000.0000 \$72000.0000 \$125000.0000 \$125000.0000 \$125000.0000 \$125000.0000 \$125000.0000 \$125000.0000 \$72000.0000 \$104.0000 \$104.0000 \$108823.0000 \$61104.0000 \$61104.0000 \$61104.0000 \$72000.00000 \$72000.00000 \$72000.0000 \$72000.0000	APPOINTED APPOINTED APPOINTED RESIGNED PROMOTED RESIGNED INCREASE PROMOTED CONSTRUCTION G 04/06/18  ACTION ACTION RESIGNED INCREASE INCREASE INCREASE INCREASE INCREASE INCREASE TRANSFER APPOINTED INCREASE APPOINTED INCREASE RESIGNED INCREASE RESIGNED APPOINTED INCREASE RESIGNED INCREASE RESIGNED RETIRED INCREASE RESIGNED APPOINTED INCREASE RESIGNED RETIRED INCREASE RESIGNED RETIRED  & TELECOMM G 04/06/18 ACTION	YES YES YES YES YES NO NO NO YES YES NO YES YES NO YES	03/17/18 03/16/18 03/25/18 03/25/18 03/25/18 03/25/18 03/25/18 03/25/18 03/25/18 03/25/18 03/25/18 03/25/18 03/25/18 03/25/18 03/25/18 03/25/18 03/25/18 03/25/18 03/25/18 03/25/18 03/18/18 03/25/18 03/18/18 03/25/18 03/18/18 03/25/18 03/18/18 03/25/18 03/18/18 03/25/18 03/18/18 03/25/18 03/18/18 03/25/18 03/18/18 03/25/18 03/18/18 03/25/18 03/18/18 03/25/18 03/18/18 03/25/18 03/25/18 03/18/18 03/25/18 03/25/18 03/25/18 03/25/18 03/25/18 03/25/18 03/25/18 03/25/18 03/25/18 03/25/18 03/25/18 03/25/18 03/25/18	846 846 846 846 846 846 846 850 850 850 850 850 850 850 850 850 850
VEGA VOLQUEZ BAEZ WADOLOWSKI WARD WICKEL WILLIAMS WILLIAMS WILLIAMS IV  NAME CASES CASTILLO COFFMAN DAS FRANCIS GEORGE HYSAJ JAPRI KUGLER LOMBAY MALDONADO-ROUBE MARTINEZ VEGA PICHARDO POMPILUS RAPOSO SEVILLA SINGH SOLDEVERE TASBIHI  NAME ABBASI	RICHARD HUGO JONATHAN STEVEN KELSEY JACOB CLARENCE  KIMBERLE CRISTIAN JOSEPH ADWAIT JERMAINE PHILIP ENEA SYED ZUH FRANK JOSHUA CARLOS DALEANA DALEANA DALEANA DALEANA JULIO KHEMNARI JUSEPH FLORA  AZIZ	RAMMAF PM BD	90641 56058 90641 81310 81111 22122 81106 81111  DEP: TITLE NUM 34202 20215 8300B 20426 20210 20210 4002C 8300B 22426 10014 4002C 8300B 22426 10014 1002C 8300B 22426 10013 34202 10033 34202 DEI TITLE NUM 10050	\$15.4800 \$36.9900 \$15.4800 \$36.9900 \$15.4800 \$40410.0000 \$67664.0000 \$67664.0000 \$48636.0000 \$67664.0000  F. OF DESIGN & OR PERIOD ENDIN  SALARY \$61104.0000 \$85000.0000 \$85000.0000 \$851004.0000 \$61104.0000 \$61104.0000 \$61104.0000 \$61104.0000 \$61104.0000 \$61104.0000 \$72000.0000 \$61104.0000 \$61104.0000 \$77000.0000	APPOINTED APPOINTED APPOINTED APPOINTED RESIGNED PROMOTED RESIGNED INCREASE PROMOTED CONSTRUCTION G 04/06/18  ACTION APPOINTED INCREASE INCREASE INCREASE INCREASE INCREASE INCREASE TRANSFER APPOINTED APPOINTED INCREASE APPOINTED INCREASE APPOINTED INCREASE RESIGNED APPOINTED INCREASE RESIGNED INCREASE RESIGNED APPOINTED APPOINTED APPOINTED APPOINTED APPOINTED ACTION APPOINTED	YES YES YES YES NO NO NO YES YES NO PROV YES	03/17/18 03/16/18 03/25/18	846 846 846 846 846 846 846 846 850 850 850 850 850 850 850 850 850 850
VEGA VOLQUEZ BAEZ WADOLOWSKI WARD WICKEL WILLIAMS WILLIAMS WILLIAMS IV  NAME CASES CASTILLO COFFMAN DAS FRANCIS GEORGE HYSAJ JAFRI KUGLER LOMBAY MALDONADO-ROUBE MARTINEZ VEGA PICHARDO POMPILUS RAPOSO SEVILLA SINGH SOLDEVERE TASBIHI  NAME ABBASI ADHIKARI-KADARI	RICHARD HUGO JONATHAN STEVEN KELSEY JACOB CLARENCE  KIMBERLE CRISTIAN JOSEPH ADWAIT JERMAINE PHILIP ENEA SYED ZUH FRANK JOSHUA CCARLOS DALEANA ELLERY DOBL PEDRO JULIO KHEMNARI JOSEPH FLORA  AZIZ ASHMA	RAMMAF PM BD AR WCUM	90641 56058 90641 81310 81111 22122 81106 81111  DEP'F FI TITLE NUM 10015 10014 1002C 8300B 22426 10014 20210 20210 20210 20202 20210 21015 10033 34202  DEST TITLE NUM 10050 10058	\$15.4800 \$36.9900 \$15.4800 \$36.9900 \$15.4800 \$40410.0000 \$67664.0000 \$67664.0000 \$67664.0000 \$67664.0000 \$1.0000 \$86700.0000 \$86700.0000 \$85500.0000 \$130755.0000 \$88000.0000 \$55170.0000 \$61104.0000 \$61104.0000 \$125000.0000 \$72000.0000 \$125000.0000 \$125000.0000 \$125000.0000 \$125000.0000 \$125000.0000 \$125000.0000 \$125000.0000 \$125000.0000 \$125000.0000 \$104.0000 \$105000.0000 \$10000.0000 \$10000.0000 \$11000.0000 \$11000.0000 \$11000.0000 \$11000.0000 \$11000.0000 \$11000.0000 \$11000.0000 \$11000.0000 \$110000.0000 \$110000.0000	APPOINTED APPOINTED APPOINTED APPOINTED RESIGNED PROMOTED RESIGNED INCREASE PROMOTED CONSTRUCTION G 04/06/18 ACTION APPOINTED RESIGNED INCREASE APPOINTED INCREASE APPOINTED INCREASE RETIRED INCREASE RETIRED INCREASE RETIRED INCREASE RESIGNED APPOINTED APPOINTED APPOINTED APPOINTED APPOINTED ACTION APPOINTED APPOINTED APPOINTED APPOINTED APPOINTED ACTION APPOINTED	YES YES YES YES NO NO YES NO YES NO YES	03/17/18 03/16/18 03/25/18	846 846 846 846 846 846 846 846 850 850 850 850 850 850 850 850 850 850
VEGA VOLQUEZ BAEZ WADOLOWSKI WARD WICKEL WILLIAMS WILLIAMS WILLIAMS IV  NAME CASES CASTILLO COFFMAN DAS FRANCIS GEORGE HYSAJ JAFRI KUGLER LOMBAY MALDONADO-ROUBE MARTINEZ VEGA PICHARDO POMPILUS RAPOSO SEVILLA SINGH SOLDEVERE TASBIHI  NAME ABBASI ADBIKARI-KADARI AHEARN	RICHARD HUGO JONATHAN STEVEN KELSEY JACOB CLARENCE  KIMBERLE CRISTIAN JOSEPH ADWAIT ADWAIT JOSHUA CARLOS SYED ZUH FRANK JOSHUA CARLOS CARLOS CARLOS CARLOS CARLOS SYED ZUH FRANK JOSHUA CARLOS CARLOS CARLOS SYED ZUH FRANK JOSHUA CARLOS CARLOS CARLOS SYED ZUH FRANK JOSHUA CARLOS CARLOS SYED ZUH FRANK JOSHUA CARLOS CARLOS SYED ZUH FRANK JOSHUA CARLOS CAR	RAMMAF PM BD AR WCUM	90641 50058 90641 81310 81111 22122 81106 81111  DEP' FY TITLE NUM 34202 20215 8300B 10015 8300B 22426 20210 10004 1002C 8300B 22426 1001A 20210 20210 20105 10033 34202  DEI TITLE NUM 10050 13631 13631	\$15.4800 \$36.9900 \$15.4800 \$15.4800 \$40410.0000 \$67664.0000 \$67664.0000 \$67664.0000 \$67664.0000 \$67664.0000 \$100000000000000000000000000000000	APPOINTED APPOINTED APPOINTED APPOINTED RESIGNED PROMOTED RESIGNED INCREASE PROMOTED  ACTION  ACTION APPOINTED INCREASE RAPPOINTED INCREASE APPOINTED INCREASE RESIGNED APPOINTED APPOINTED  & TELECOMM G 04/06/18 ACTION APPOINTED APPOINTED APPOINTED APPOINTED APPOINTED APPOINTED	YES YES YES YES YES YES NO NO NO YES NO YES NO YES NO YES	03/17/18 03/16/18 03/25/18 03/18/18 03/18/18 02/20/18 03/18/18 02/20/18 03/18/18 02/20/18 03/18/18 02/20/18 03/25/18	846 846 846 846 846 846 846 846 850 850 850 850 850 850 850 850 850 850
VEGA VOLQUEZ BAEZ WADOLOWSKI WARD WICKEL WILLIAMS WILLIAMS WILLIAMS IV  NAME CASES CASTILLO COFFMAN DAS FRANCIS GEORGE HYSAJ JAFRI KUGLER LOMBAY MALDONADO-ROUBE MARTINEZ VEGA PICHARDO POMPILUS RAPOSO SEVILLA SINGH SOLDEVERE TASBIHI  NAME ABBASI ADHIKARI-KADARI	RICHARD HUGO JONATHAN STEVEN KELSEY JACOB CLARENCE  KIMBERLE CRISTIAN JOSEPH ADWAIT JERMAINE PHILIP ENEA SYED ZUH FRANK JOSHUA CCARLOS DALEANA ELLERY DOBL PEDRO JULIO KHEMNARI JOSEPH FLORA  AZIZ ASHMA	RAMMAF PM BD AR WCUM	90641 56058 90641 81310 81111 22122 81106 81111  DEP'F FI TITLE NUM 10015 10014 1002C 8300B 22426 10014 20210 20210 20210 20202 20210 21015 10033 34202  DEST TITLE NUM 10050 10058	\$15.4800 \$36.9900 \$15.4800 \$36.9900 \$15.4800 \$40410.0000 \$67664.0000 \$67664.0000 \$67664.0000 \$67664.0000 \$1.0000 \$86700.0000 \$86700.0000 \$85500.0000 \$130755.0000 \$88000.0000 \$55170.0000 \$61104.0000 \$61104.0000 \$125000.0000 \$72000.0000 \$125000.0000 \$125000.0000 \$125000.0000 \$125000.0000 \$125000.0000 \$125000.0000 \$125000.0000 \$125000.0000 \$125000.0000 \$104.0000 \$105000.0000 \$10000.0000 \$10000.0000 \$11000.0000 \$11000.0000 \$11000.0000 \$11000.0000 \$11000.0000 \$11000.0000 \$11000.0000 \$11000.0000 \$110000.0000 \$110000.0000	APPOINTED APPOINTED APPOINTED APPOINTED RESIGNED PROMOTED RESIGNED INCREASE PROMOTED  ACTION  ACTION APPOINTED INCREASE RAPPOINTED INCREASE APPOINTED INCREASE RESIGNED APPOINTED APPOINTED  & TELECOMM G 04/06/18 ACTION APPOINTED APPOINTED APPOINTED APPOINTED APPOINTED APPOINTED	YES YES YES YES NO NO YES NO YES NO YES	03/17/18 03/16/18 03/25/18	846 846 846 846 846 846 846 846 850 850 850 850 850 850 850 850 850 850
VEGA VOLQUEZ BAEZ WADOLOWSKI WARD WICKEL WILLIAMS WILLIAMS WILLIAMS IV  NAME CASES CASTILLO COFFMAN DAS FRANCIS GEORGE HYSAJ JAFRI KUGLER LOMBAY MALDONADO-ROUBE MARTINEZ VEGA PICHARDO POMPILUS RAPOSO SEVILLA SINGH SOLDEVERE TASBIHI  NAME ABBASI ADBIKARI-KADARI AHEARN	RICHARD HUGO JONATHAN STEVEN KELSEY JACOB CLARENCE  KIMBERLE CRISTIAN JOSEPH ADWAIT ADWAIT JOSHUA CARLOS SYED ZUH FRANK JOSHUA CARLOS CARLOS CARLOS CARLOS CARLOS SYED ZUH FRANK JOSHUA CARLOS CARLOS CARLOS SYED ZUH FRANK JOSHUA CARLOS CARLOS CARLOS SYED ZUH FRANK JOSHUA CARLOS CARLOS SYED ZUH FRANK JOSHUA CARLOS CARLOS SYED ZUH FRANK JOSHUA CARLOS CAR	RAMMAF PM BD AR WCUM	90641 50058 90641 81310 81111 22122 81106 81111  DEP' FY TITLE NUM 34202 20215 8300B 10015 8300B 22426 20210 10004 1002C 8300B 22426 1001A 20210 20210 20105 10033 34202  DEI TITLE NUM 10050 13631 13631	\$15.4800 \$36.9900 \$15.4800 \$15.4800 \$40410.0000 \$67664.0000 \$67664.0000 \$67664.0000 \$67664.0000 \$67664.0000 \$100000000000000000000000000000000	APPOINTED APPOINTED APPOINTED RESIGNED PROMOTED RESIGNED PROMOTED RESIGNED INCREASE PROMOTED  ACTION G 04/06/18  ACTION APPOINTED INCREASE INCREASE INCREASE INCREASE INCREASE INCREASE TRANSFER APPOINTED APPOINTED INCREASE RESIGNED APPOINTED	YES YES YES YES YES NO NO NO YES YES NO YES YES NO YES	03/17/18 03/16/18 03/25/18 03/18/18 03/18/18 02/20/18 03/18/18 02/20/18 03/18/18 02/20/18 03/18/18 02/20/18 03/25/18	846 846 846 846 846 846 846 846 850 850 850 850 850 850 850 850 850 850
VEGA VOLQUEZ BAEZ WADOLOWSKI WARD WICKEL WILLIAMS WILLIAMS WILLIAMS IV  NAME CASES CASTILLO COFFMAN DAS FRANCIS GEORGE HYSAJ JAFRI KUGLER LOMBAY MALDONADO-ROUBE MARTINEZ VEGA PICHARDO POMPILUS RAPOSO SEVILLA SINGH SOLDEVERE TASBIHI  NAME ABBASI ADHIKARI-KADARI AHEARN AHMED	RICHARD HUGO JONATHAN STEVEN KELSEY JACOB CLARENCE  KIMBERLE CRISTIAN JOSEPH ADWAIT JIEMANIE PHILIP ENEA SYED ZUH FRANK JOSHUA CARLOS DALEANA LEANA JOSEPH JULIO KHEMNARI JOSEPH FLORA  AZIZ AZIZ ASHMA MARK MOHAMMAD	RAMMAF PM BD AR WCUM	90641 56058 90641 81310 81111 22122 81106 81111  DEP: TITLE NUM 34202 20215 8300B 22426 20210 20210 20210 20210 20210 20210 20210 21015 10033 34202  DEI TTTLE NUM 10050 13631 13631	\$15.4800 \$36.9900 \$15.4800 \$36.9900 \$15.4800 \$40410.0000 \$67664.0000 \$65920.0000 \$48636.0000 \$67664.0000 \$7. OF DESIGN & PERIOD ENDIN  SALARY \$61104.0000 \$85000.0000 \$85000.0000 \$85000.0000 \$61104.0000 \$61104.0000 \$125000.0000 \$61104.0000 \$61104.0000 \$125000.0000 \$72000.0000 \$61104.0000 \$72000.0000 \$72000.0000 \$72000.0000 \$72000.0000 \$72000.0000 \$72000.0000 \$72000.0000 \$72000.0000 \$72000.0000 \$72000.0000 \$72000.0000 \$72000.0000 \$710000.0000 \$7110000.0000 \$7110000.0000 \$7110000.0000 \$712900.0000 \$712900.0000 \$712900.0000 \$712900.0000 \$712900.0000 \$712900.0000 \$712900.0000 \$712900.0000 \$712900.0000 \$712900.0000	APPOINTED APPOINTED APPOINTED RESIGNED PROMOTED RESIGNED INCREASE PROMOTED APOINTED ACTION APPOINTED RESIGNED INCREASE APPOINTED INCREASE RETITED INCREASE RETITED INCREASE RESIGNED APPOINTED TERMINATED	YES YES YES YES YES NO NO NO YES YES NO YES YES NO YES	03/17/18 03/16/18 03/25/18	846 846 846 846 846 846 846 846 850 850 850 850 850 850 850 850 850 850
VEGA VOLQUEZ BAEZ WADOLOWSKI WARD WICKEL WILLIAMS WILLIAMS WILLIAMS IV  NAME CASES CASTILLO COFFMAN DAS FRANCIS GEORGE HYSAJ JAPRI KUGLER LOMBAY MALDONADO-ROUBE MARTINEZ VEGA PICHARDO POMPILUS RAPOSO SEVILLA SINGH SOLDEVERE TASBIHI  NAME ABBASI ADHIKARI-KADARI AHEARN AHMED BARROW	RICHARD HUGO JONATHAN STEVEN KELSEY JACOB CLARENCE  KIMBERLE CRISTIAN JOSEPH ADWAIT JERMAINE PHILIP ENEA SYED ZUH FRANK JOSHUA CARLOS DALEANA ELLERY DONEL PEDRO JULIO KHEMNARI JOSEPH FLORA  AZIZ ASHMA MARK MARK MORHAMMAD VA	RAAMMAAFF PMMBDD	90641 50058 90641 3110 81111 22122 81106 81111  DEP'F FITTLE NUM 34202 20215 8300B 22426 20210 10004 1002C 8300B 22426 1001A 20210 20202 20210 21015 8300B 21426 1001A 20210 21015 8300B 21426 1001A 10050 13631 13631 13631	\$15.4800 \$36.9900 \$15.4800 \$36.9900 \$15.4800 \$40410.0000 \$67664.0000 \$67664.0000 \$67664.0000 \$67664.0000 \$67664.0000 \$86700.0000 \$86700.0000 \$85500.0000 \$130755.0000 \$88000.0000 \$55170.0000 \$61104.0000 \$72000.0000 \$72000.0000 \$61104.0000 \$61104.0000 \$61104.0000 \$61104.0000 \$77900.0000 \$77910.0000 \$77910.0000 \$77910.0000 \$77910.0000 \$77910.0000 \$77910.0000 \$77910.0000 \$77910.0000	APPOINTED APPOINTED APPOINTED APPOINTED RESIGNED PROMOTED RESIGNED INCREASE PROMOTED  ACTION APPOINTED RESIGNED INCREASE APPOINTED INCREASE RETIRED INCREASE RETIRED INCREASE RESIGNED APPOINTED INCREASE RESIGNED APPOINTED APPOINTED INCREASE APPOINTED INCREASE RESIGNED APPOINTED TINCREASE APPOINTED APPOINTED TINCREASE RESIGNED APPOINTED TINCREASE RESIGNED APPOINTED TINCREASE RESIGNED TINCREASE RESIGNED TINCREASE RESIGNED TINCREASE RESIGNED TINCREASE RESIGNED TINCREASE RESIGNED TINCREASE TRESIGNED TRESIGN	YES YES YES YES NO NO YES NO YES NO YES	03/17/18 03/16/18 03/25/18 02/04/18 02/04/18 02/04/18 02/04/18 03/22/18	846 846 846 846 846 846 846 846 850 850 850 850 850 850 850 850 850 850

NGUYEN

DURICK	CAROLYN	A	13631	\$71294.0000	INCREASE	NO	02/04/18	858
EDAFE	PEACE	0	13631	\$66751.0000	RESIGNED	YES	03/27/18	858
FERNANDEZ	JOHN		13631	\$71294.0000	INCREASE	NO	03/07/18	858
GAVRILENKO	VLADIMIR		13631	\$90000.0000	APPOINTED	NO	02/04/18	858
GELMAN	ANGELA		13631	\$71294.0000	INCREASE	NO	02/04/18	858
HARRIS	WILLIAM		10009	\$115000.0000	APPOINTED	YES	03/25/18	858
IPPOLITO	MATTHEW	Α	13631	\$81985.0000	APPOINTED	NO	02/04/18	858
JULES	STEVE	F	13651	\$43197.0000	RESIGNED	YES	03/18/18	858
KARIM	IMRAN	U	13631	\$71294.0000	INCREASE	NO	03/07/18	858
KEANE	TIMOTHY	D	13651	\$54846.0000	APPOINTED	NO	01/28/18	858
KRAVETS	PETER		13652	\$108150.0000	TERMINATED	NO	03/18/18	858
KRISHNAN	ANAND		13631	\$71294.0000	INCREASE	NO	02/04/18	858
LEVITSKAYA	LARISA		13631	\$71294.0000	INCREASE	NO	02/04/18	858
MINER	MICHAEL	D	1002F	\$58926.0000	APPOINTED	NO	02/11/18	858
MONEGRO	EMILIO		13631	\$78691.0000	APPOINTED	NO	02/04/18	858
OZMAN	MARK	I	13631	\$82905.0000	APPOINTED	NO	02/04/18	858
PALITZ	ARIEL		10009	\$130000.0000	APPOINTED	YES	03/18/18	858
RAGUBIR	BEJAI		13652	\$116000.0000	INCREASE	NO	03/25/18	858
RAKOVICH	ELENA		13631	\$81985.0000	APPOINTED	NO	02/04/18	858
REECE	LARRY		13632	\$123600.0000	RESIGNED	YES	03/16/18	858
RIVERA	DAVID	C	10074	\$115000.0000	APPOINTED	YES	03/25/18	858
RODRIGUEZ	LISANDRO		13631	\$71294.0000	APPOINTED	NO	02/04/18	858
ROY	AMITAVA		13631	\$71294.0000	APPOINTED	NO	02/04/18	858
SIMMONS	LENORA		13631	\$76764.0000	APPOINTED	NO	02/04/18	858
SINGH	SUKHWIND		13631	\$81985.0000	APPOINTED	NO	02/04/18	858
SOOKDEO	ANIL	R	10050	\$150000.0000	INCREASE	YES	03/18/18	858
SUNDARESH	CHANDRAS		13651	\$54846.0000	APPOINTED	YES	01/28/18	858
SUTTON JR	CAMERON		8297A	\$92000.0000	APPOINTED	YES	03/25/18	858
TAM	CHELSIA	W	13631	\$71294.0000	INCREASE	NO	02/04/18	858
TOMURA	JUNKO		1002F	\$58926.0000	APPOINTED	NO	02/28/18	858
TRUONG	THIEN KI	В	54745	\$67352.0000	RESIGNED	YES	03/04/18	858
UDIS	DIMITRI		13631	\$100000.0000	APPOINTED	NO	02/04/18	858
VEMPALLE	SWARNALA		13631	\$121540.0000	APPOINTED	NO	02/04/18	858
VESPERTINO	FRANCESC	L	13651	\$65351.0000	RESIGNED	NO	03/07/18	858
WALLACE	TYISHA	N	10260	\$32658.0000	RESIGNED	NO	03/21/18	858
YIP	FRED	F	13631	\$86767.0000	APPOINTED	NO	02/04/18	858
ZHAO	XUEFENG		13631	\$97850.0000	APPOINTED	NO	02/04/18	858

#### CONSUMER AFFAIRS

FOR PERIOD ENDING 04/06/18

		TITLE					
NAME		NUM	SALARY	ACTION	PROV	EFF DATE	AGENCY
GEORGE	PHILIP	22426	\$68000.0000	APPOINTED	YES	03/25/18	866
MONTES	INGRID	1002F	\$58926.0000	INCREASE	NO	02/09/18	866

#### DEPT OF CITYWIDE ADMIN SVCS FOR PERIOD ENDING 04/06/18

			TITLE					
NAME			NUM	SALARY	ACTION	PROV	EFF DATE	AGENCY
BAINES	DONDRE	K	80633	\$13.5000	APPOINTED	YES	03/18/18	868
BARRIERA	ALEXIS		80633	\$13.5000	APPOINTED	YES	03/18/18	868
BEAUFORD	DANA		12749	\$45123.0000	APPOINTED	NO	03/18/18	868
BELABBAS	CHERIFA		10050	\$115000.0000	RESIGNED	YES	12/30/17	868
BODDIE	LIANA	В	31105	\$38617.0000	APPOINTED	NO	03/18/18	868
BONAPARTE	ERNST		30087	\$89638.0000	APPOINTED	YES	03/18/18	868
BORK	DIANA	E	12627	\$75591.0000	APPOINTED	YES	12/26/17	868
CAMPBELL	ANWAR	0	13622	\$71330.0000	APPOINTED	YES	03/18/18	868
CAPUTO JR	STEVEN	Α	95613	\$160000.0000	APPOINTED	YES	03/18/18	868
CARTER	PRECIOUS	D	80633	\$13.5000	APPOINTED	YES	03/18/18	868
CHAUDHARY	SANJAY		1001A	\$95018.0000	PROMOTED	NO	03/11/18	868
CHEN	IFAN		10050	\$120000.0000	APPOINTED	YES	03/18/18	868
CHIN	KAR YEN		56057	\$45000.0000	INCREASE	YES	03/04/18	868
CHOWDHURY	TASHRIF		10209	\$14.0000	APPOINTED	YES	03/28/18	868
CLAUDIO	ANGEL		10050	\$110000.0000	APPOINTED	YES	03/18/18	868
DAVIS	DERRICK	J	90644	\$34364.0000	RESIGNED	YES	02/18/18	868
DEFILLIPPO	JUSTIN	М	91940	\$94346.2800	APPOINTED	YES	03/18/18	868
DHAMI	GURBACHA		10050	\$125000.0000	APPOINTED	YES	03/25/18	868
DMYTRUK	OLEKSAND		91650	\$280.0000	RESIGNED	NO	03/25/18	868
DOLDRON	NAEEMAH	Z	10116	\$7.3500	RESIGNED	YES	06/21/09	868
ESPANOL	CLAUDETT	Z	95615	\$100000.0000	APPOINTED	YES	03/26/18	868
GREIFF	KEITH		13632	\$104000.0000	PROMOTED	NO	03/18/18	868
HERNANDEZ	NANCY	A	80633	\$13.5000	APPOINTED	YES	03/19/18	868
ISLAM I	NYALLAH	K	90644	\$34364.0000	DISMISSED	YES	03/27/18	868
JACKSON	LETISHA	J	80633	\$13.5000	RESIGNED	YES	02/15/18	868
JOHNSON	KIRK	М	56057	\$50000.0000	APPOINTED	YES	03/18/18	868
JOSEPH	STEPHKA	S	10209	\$14.0000	APPOINTED	YES	03/20/18	868
JULES	STEVE	F	13622	\$85000.0000	APPOINTED	NO	03/18/18	868
KERR	CORRELLI	S	80633	\$13.5000	RESIGNED	YES	02/18/18	868
LAM	JOSEPH		13632	\$91699.0000	PROMOTED	NO	03/18/18	868
LI	RICKY		20410	\$72000.0000	APPOINTED	YES	03/18/18	868
LOVETT	JEANETTE		56056	\$30273.0000	RESIGNED	YES	03/18/18	868
MA	YAN HUA		40526	\$50720.0000	INCREASE	NO	03/04/18	868
MAEWEATHER	SHAKIM	R	80633	\$13.5000	RESIGNED	YES	03/04/18	868
MALDONADO	ADRIAN		91644	\$486.7200	RETIRED	NO	03/31/18	868
MARTE	RAFAEL	В	90644	\$34364.0000	RETIRED	YES	03/31/18	868
MILLER	QIYANNA		80633	\$13.5000	APPOINTED	YES	03/18/18	868
MOUSSA	MICHAEL	L	22427	\$92700.0000	RESIGNED	YES	03/25/18	868
PARKER	CHARLES	L	70817	\$51993.0000	PROMOTED	NO	02/14/18	868

#### DEPT OF CITYWIDE ADMIN SVCS FOR PERIOD ENDING 04/06/18

	1 010	LHILLOD	THEFT	0 1/ 0
TIT	LE			
NITT	м	CAT.ADV		астто

NAME		NUM	SALARY	ACTION	PROV	EFF DATE	AGENCY
PATEL	HIMANSHU V	1001A	\$108150.0000	PROMOTED	NO	03/11/18	868
POTHIWIT	SAKKAPAN	1001A	\$114021.0000	PROMOTED	NO	03/11/18	868
RESS	CONNIE A	10033	\$160000.0000	RESIGNED	YES	09/09/17	868
SCIBETTA	SALVATOR	12991	\$166000.0000	APPOINTED	YES	03/18/18	868

ı	SINHA	PRERNA		95615	\$55000.0000	RESIGNED	YES	09/03/17	868
ı	SUKONNIK	MARINA	L	30087	\$89638.0000	APPOINTED	YES	03/18/18	868
ı	SULLIVAN	JOHN	J	92005	\$349.1600	APPOINTED	NO	03/18/18	868
ı	WILLIAMS	CHRISTA	S	80633	\$13.5000	APPOINTED	YES	03/18/18	868
ı	WONG	ALICE		95615	\$66950.0000	RESIGNED	YES	09/24/17	868
I	YON	JOSEPH	A	56057	\$42000.0000	INCREASE	YES	03/04/18	868
I				דת	STRICT ATTORNE	ν_ΜΔΝΗΔΨΨΔΝ			
ı					R PERIOD ENDIN				
I				TITLE	A TENTOD ENDIN	0 01/00/10			
ı	NAME			NUM	SALARY	ACTION	PROV	EFF DATE	AGENCY
ı	AL-KAABAH II	JEFFREY	Ι	56057	\$60000.0000	RESIGNED	YES	03/18/18	901
ı	JANG	LI JUAN		56057	\$44598.0000	APPOINTED	YES	03/18/18	901
ı	KHANNA	NATHASHA		56057	\$44598.0000	APPOINTED	YES	03/18/18	901
١	MARTINEZ	MATTHEW		10209	\$1.0000	RESIGNED	YES	03/27/18	901
ı	MUNDO SMART	LIZETTE		56057	\$49635.0000	RESIGNED	YES	03/29/18	901

#### BRONX DISTRICT ATTORNEY FOR PERIOD ENDING 04/06/18

YES 03/25/18 901

		TITLE					
NAME		NUM	SALARY	ACTION	PROV	EFF DATE	AGENCY
ALLEN	NICOLE E	56058	\$60000.0000	APPOINTED	YES	03/18/18	902
CURIS	ANTIGONE	30114	\$66900.0000	RESIGNED	YES	03/25/18	902

VIRGINIA T 30114 \$101500.0000 RESIGNED

## LATE NOTICE

## OFFICE OF THE MAYOR

■ NOTICE

#### NOTICE OF A PUBLIC HEARING ON PROPOSED LOCAL LAWS

PURSUANT TO STATUTORY REQUIREMENT, NOTICE IS **HEREBY GIVEN** that proposed local laws numbered and titled hereinafter have been passed by the Council and that a public hearing on such proposed local laws will be held in the Blue Room at City Hall, Borough of Manhattan, New York City, on May 14, 2018, at 4:00 P.M:

Int. 48-A - A Local Law to amend the administrative code of the City of New York, in relation to the creation of wind maps demonstrating wind energy generation potential within the City.

**Int. 50-A** - A Local Law to amend the New York City noise control code, the administrative code of the City of New York and the New York City building code, in relation to small wind turbines.

**Int. 96-A** - A Local Law to amend the administrative code of the City of New York, in relation to allowing residential cooperatives to consolidate required energy efficiency reports.

Int. 598-A - A Local Law to amend the administrative code of the City of New York, in relation to requiring that all City-Owned buildings be powered by green energy sources by 2050.

Int. 858 - A Local Law to amend the New York City charter, in relation to anti-sexual harassment trainings at City agencies, as proposed in introduction number 612-A for the year 2018, and to amend a local law in relation to climate surveys and action plans to combat sexual harassment and equal employment opportunity violations at City agencies, as proposed in introduction number 664-A for the year 2018, in relation to certain amendments.

#### Bill de Blasio Mayor

NOTE: Individuals requesting Sign Language Interpreters should contact the Mayor's Office of City Legislative Affairs, 253 Broadway,  $4^{\rm th}$  Floor, New York, NY 10007, (212) 788-3678, no later than five days prior to the public hearing.

**ず** m4

#### CITYWIDE ADMINISTRATIVE SERVICES

#### OFFICE OF CITYWIDE PROCUREMENT

■ AWARD

160 PCS FOR DCAS NEW HIRES - Innovative Procurement - Other - PIN# 85618RQ1567 - AMT: \$149,800.00 - TO: Maureen Data Systems

Inc., 307 West 38th Street, New York, NY 10018.
The vendor was selected by means of the M/WBE innovative procurement mechanism, pursuant to Section 3-12 of the PPB Rules.

• BOILERS, HIGH PRESSURE - Innovative Procurement - Other - PIN# 856181368 - AMT: \$75,384.00 - TO: Sid's Supply Company Inc., 432 East 165th Street, Bronx, NY 10456.

The vendor was selected by means of the M/WBE innovative procurement mechanism, pursuant to Section 3-12 of the PPB Rules.

• m4

#### ■ SOLICITATION

#### Goods

 $\bf DOC$  COMMISSARY ITEMS II RE-AD - Competitive Sealed Bids - PIN# 8571800296 - Due 5-23-18 at 10:00 A.M.

A copy of the bid can be downloaded from The City Record Online site at www.nyc.gov/cityrecord. Enrollment is free. Vendors may also request the bid by contacting Vendor Relations via email at dcasdmssbids@dcas. nyc.gov, by telephone (212) 386-0044, or by fax at (212) 669-7585.

*Use the following address* unless otherwise specified in notice, to secure, examine or submit bid/proposal documents, vendor prequalification and other forms; specifications/blueprints; other information; and for opening and reading of bids at date and time specified above.

Ćitywide Administrative Services, 1 Centre Street, 18th Floor, New York, NY 10007-1602. Fa-tai Shieh (212) 386-0537; fshieh@dcas.nyc.gov

**☞** m4

#### CONTRACT AWARD HEARINGS

NOTE: INDIVIDUALS REQUESTING SIGN LANGUAGE INTERPRETERS/TRANSLATORS SHOULD CONTACT THE MAYOR'S OFFICE OF CONTRACT SERVICES, PUBLIC HEARINGS UNIT, 253 BROADWAY, 9TH FLOOR, NEW YORK, NY 10007, (212) 788-7490, NO LATER THAN TEN (10) BUSINESS DAYS PRIOR TO THE PUBLIC HEARING. TDD USERS SHOULD CALL VERIZON RELAY SERVICES.

#### CORRECTION

#### ■ PUBLIC HEARINGS

**NOTICE IS HEREBY GIVEN** that a Contract Public Hearing, will be held on Thursday, May 17, 2018, in Spector Hall, 22 Reade Street, Main Floor, Borough of Manhattan, commencing at 10:00 A.M. on the following:

IN THE MATTER OF a proposed contract between the New York City Department of Correction (DOC) and Plhardyman LLC, 967 Hartsville New Marlboro Road, New Marlborough, MA 01230, to provide services for the Classification of Adolescents and Women. The contract amount will be \$105,300.00. The contract term will be 365 Consecutive Calendar Days from the Notice to Proceed. PIN #: 07218N0010001.

The proposed contractor has been selected by Negotiated Acquisition method, pursuant to Section 3-04 of the Procurement Policy Board Rules

A draft copy of the proposed contract is available for public inspection at the Department of Correction, Central Office of Procurement, 75-20 Astoria Boulevard, Suite 160, East Elmhurst, NY 11370, commencing May 4, 2018 to May 17, 2018, exclusive of Saturdays, Sundays and Holidays, between the hours of 8:00 A.M. and 4:00 P.M.



**ず** m4

#### MAYOR'S OFFICE OF CRIMINAL JUSTICE

#### ■ PUBLIC HEARINGS

**NOTICE IS HEREBY GIVEN** that a Contract Public Hearing, will be held on May 17, 2018, in Spector Hall, 22 Reade Street, Main Floor, Borough of Manhattan, commencing at 10:00 A.M. on the following:

IN THE MATTER OF five (5) proposed contracts between the Mayor's Office of Criminal Justice (MOCJ) and the contractors listed below, to provide professional services in the three distinct areas of (1) Research and Technical Assistance, (2) Media, Communications, and Conference Coordination, and (3) Strategy and Operations Consulting. The terms of these contracts shall be from July 1, 2018 to June 30, 2021 with one three-year option to renew for the period July 1, 2021 to June 30, 2024.

l	Vendor/Address	E-PIN #	Amount	Service Are
	Accenture LLP 1345 Avenue of the Americas, New York, NY 10105	00217P0007051	\$909,091.00	Citywide
	Sierra-Cedar Inc. 1255 Alderman Drive, Alpharetta, GA 30005	00217P0007052	\$909,091.00	Citywide
	PricewaterhouseCoopers Public Sector LLP 1800 Tysons Boulevard, 6th Floor, McLean, VA 22102	00217P0007053	\$909,091.00	Citywide
	Public Consulting Group Inc. 148 State Street, Boston, MA 02109	00217P0007054	\$909,091.00	Citywide
	McKinsey & Company Inc. Washington, D.C. 1200 19th Street NW, Suite 1100 Washington, DC 20036	00217P0007055	\$909,091.00	Citywide

The proposed contractors have been selected by Competitive Sealed Proposal method, pursuant to Section 3-03 of the Procurement Policy Board Rules and are being funded through City Tax Levy Funds appropriation.

Extracts of the draft contracts scope, specifications, terms and conditions shall be available for inspection by members of the public between May 4, 2018 and May 17, 2018, excluding Saturdays, Sundays and Holidays, during the hours of 9:00 A.M. and 12:00 P.M. and 2:00 P.M. and 4:00 P.M., at 1 Centre Street, Room 1012N, New York, NY 10007.

IN THE MATTER OF six (6) proposed contracts between the Mayor's Office of Criminal Justice (MOCJ) and the contractors listed below, to provide professional services in the three distinct areas of (1) Research and Technical Assistance, (2) Media, Communications, and Conference Coordination, and (3) Strategy and Operations Consulting. The terms of these contracts shall be from July 1, 2018 to June 30, 2021 with one three-year option to renew for the period July 1, 2021 to June 30, 2024.

T. DIN: "

Vendor/Address	E-PIN #	Amount	Service Are
KPMG LLP 345 Park Avenue, New York, NY 10154	00217P0007056	\$909,091.00	Citywide
Justice Management Institute, 3033 Wilson Boulevard, Suite 700, Arlington, VA 22201	00217P0007057	\$909,091.00	Citywide
Health Management Associates Inc., 120 North Washington Square, Suite 705 Lansing, MI 48933	00217P0007058	\$909,091.00	Citywide
The Boston Consulting Group, Inc., 10 Hudson Yards, New York, NY 10001	00217P0007059	\$909,091.00	Citywide
Bennett Midland LLC 245 West 29th Street, Floor 12A, New York, NY 10001	00217P0007060	\$909,091.00	Citywide
New York University, 70 Washington Square South, New York, NY 10012	00217P0007061	\$909,091.00	Citywide

The proposed contractors have been selected by Competitive Sealed Proposal method, pursuant to Section 3-03 of the Procurement Policy Board Rules and are being funded through City Tax Levy Funds appropriation.

Extracts of the draft contracts scope, specifications, terms and conditions shall be available for inspection by members of the public between May 4, 2018 and May 17, 2018, excluding Saturdays, Sundays and Holidays, during the hours of 9:00 A.M. and 12:00 P.M. and 2:00

P.M. and 4:00 P.M., at 1 Centre Street, Room 1012N, New York, NY 10007

IN THE MATTER OF five (5) proposed contracts between the Mayor's Office of Criminal Justice (MOCJ) and the contractors listed below, to provide professional services in the three distinct areas of (1) Research and Technical Assistance, (2) Media, Communications, and Conference Coordination, and (3) Strategy and Operations Consulting. The terms of these contracts shall be from July 1, 2018 to June 30, 2021 with one three-year option to renew for the period July 1, 2021 to June 30, 2024.

_		
E-PIN #	Amount	Service Area
00217P0007036	\$1,000,000.00	Citywide
00217P0007037	\$1,000,000.00	Citywide
00217P0007038	\$1,000,000.00	Citywide
00217P0007039	\$1,000,000.00	Citywide
00217P0007040	\$1,000,000.00	Citywide
	00217P0007036 00217P0007037 00217P0007038 00217P0007039	00217P0007036 \$1,000,000.00 00217P0007037 \$1,000,000.00 00217P0007038 \$1,000,000.00 00217P0007039 \$1,000,000.00

The proposed contractors have been selected by Competitive Sealed Proposal method, pursuant to Section 3-03 of the Procurement Policy Board Rules and are being funded through City Tax Levy Funds appropriation.

Extracts of the draft contracts scope, specifications, terms and conditions shall be available for inspection by members of the public between May 4, 2018 and May 17, 2018, excluding Saturdays, Sundays and Holidays, during the hours of 9:00 A.M. and 12:00 P.M. and 2:00 P.M. and 4:00 P.M., at 1 Centre Street, Room 1012N, New York, NY 10007.

IN THE MATTER OF five (5) proposed contracts between the Mayor's Office of Criminal Justice (MOCJ) and the contractors listed below, to provide professional services in the three distinct areas of (1) Research and Technical Assistance, (2) Media, Communications, and Conference Coordination, and (3) Strategy and Operations Consulting. The term of these contracts shall be from July 1, 2018 to June 30, 2021 with one three-year option to renew for the period July 1, 2021 to June 30, 2024.

three-year option to rene	w for the period a	July 1, 2021 to	June 30, 2024.
Vendor/Address	E-PIN #	Amount	Service Area
National Opinion Research Center 55 East Monroe, 20th Floor Chicago, IL 60603		\$1,000,000.00	Citywide
New York University 70 Washington Square South, New York, NY 10012	00217P0007032	\$1,000,000.00	Citywide
Crime Lab New York 291 Broadway, Suite 1101, New York, NY 10007	00217P0007033	\$1,000,000.00	Citywide
Urban Institute 2100 M Street NW, Washington, DC 20037	00217P0007034	\$1,000,000.00	Citywide
Fund for the City of New York/Center for Court Innovation, 520 Eighth Avenue, 18th Floor, New York, NY 10018	00217P0007035	\$1,000,000.00	Citywide

The proposed contractors have been selected by Competitive Sealed Proposal method, pursuant to Section 3-03 of the Procurement Policy Board Rules and are being funded through City Tax Levy Funds appropriation.

Extracts of the draft contracts scope, specifications, terms and conditions shall be available for inspection by members of the public between May 4, 2018 and May 17, 2018, excluding Saturdays, Sundays and Holidays, during the hours of 9:00 A.M. and 12:00 P.M. and 2:00 P.M. and 4:00 P.M., at 1 Centre Street, Room 1012N, New York, NY 10007.

IN THE MATTER OF five (5) proposed contracts between the Mayor's Office of Criminal Justice (MOCJ) and the contractors listed below, to provide professional services in the three distinct areas of (1) Research and Technical Assistance, (2) Media, Communications, and Conference Coordination, and (3) Strategy and Operations Consulting. The terms of these contracts shall be from July 1, 2018 to June 30, 2021 with one three-year option to renew for the period July 1, 2021 to June 30, 2024.

68 3rd Street, Brooklyn, NY 11231 Cloudred Multimedia LLC 00217P0007042 \$1,000,00 594 Broadway, Suite 611, New York, NY 10012 Art Not War 00217P0007043 \$1,000,00 153 Columbia Street, Suite #2, Brooklyn, NY 11231 Center for Urban 00217P0007044 \$1,000,00 Pedagogy, Inc. 232 3rd Street, Suite #D201, Brooklyn, NY 11215	١	Vendor/Address	E-PIN #	Amount	Service Area
594 Broadway, Suite 611, New York, NY 10012 Art Not War 00217P0007043 \$1,000,00 153 Columbia Street, Suite #2, Brooklyn, NY 11231 Center for Urban 00217P0007044 \$1,000,00 Pedagogy, Inc. 232 3rd Street, Suite #D201, Brooklyn, NY 11215 Partner & Partners, LLC 00217P0007045 \$1,000,00 150 West 28th Street, Suite #800,		68 3rd Street,	00217P0007041	\$1,000,000.00	Citywide
153 Columbia Street, Suite #2, Brooklyn, NY 11231  Center for Urban 00217P0007044 \$1,000,00 Pedagogy, Inc. 232 3rd Street, Suite #D201, Brooklyn, NY 11215  Partner & Partners, LLC 00217P0007045 \$1,000,00 150 West 28th Street, Suite #800,		594 Broadway, Suite 611,	00217P0007042	\$1,000,000.00	Citywide
Pedagogy, Inc. 232 3rd Street, Suite #D201, Brooklyn, NY 11215 Partner & Partners, LLC 00217P0007045 \$1,000,00 150 West 28th Street, Suite #800,		153 Columbia Street, Suite #2,	00217P0007043	\$1,000,000.00	Citywide
150 West 28th Street, Suite #800,		Pedagogy, Inc. 232 3rd Street, Suite #D201,	00217P0007044	\$1,000,000.00	Citywide
		150 West 28th Street, Suite #800,	00217P0007045	\$1,000,000.00	Citywide

The proposed contractors have been selected by Competitive Sealed Proposal method, pursuant to Section 3-03 of the Procurement Policy Board Rules and are being funded through City Tax Levy Funds appropriation.

Extracts of the draft contracts scope, specifications, terms and conditions shall be available for inspection by members of the public between May 4, 2018 and May 17, 2018, excluding Saturdays, Sundays and Holidays, during the hours of 9:00 A.M. and 12:00 P.M. and 2:00 P.M. and 4:00 P.M., at 1 Centre Street, Room 1012N, New York, NY 10007.


IN THE MATTER OF five (5) proposed contracts between the Mayor's Office of Criminal Justice (MOCJ) and the contractors listed below, to provide professional services in the three distinct areas of (1) Research and Technical Assistance, (2) Media, Communications, and Conference Coordination, and (3) Strategy and Operations Consulting. The terms of these contracts shall be from July 1, 2018 to June 30, 2021 with one three-year option to renew for the period July 1, 2021 to June 30, 2024.

l	Vendor/Address	E-PIN #	Amount	Service Area
	Write It Up Inc. 193 Clinton Avenue, Suite 4B, Brooklyn, NY 11205	00217P0007046	\$1,000,000.00	Citywide
	Bellweather LLC dba Bellweather Agency, 43-01 22nd Street, Studio 402, Long Island City, NY 11101	00217P0007047	\$1,000,000.00	Citywide
	Kodiak Starr Inc. 423 Allison Street NW Washington, DC 20011	00217P0007048	\$1,000,000.00	Citywide
	r6catalyst, LLC 23 Dawson Avenue West Orange, NJ 07052	00217P0007049	\$1,000,000.00	Citywide
	Spitfire Strategies, LLC 1800 M Street NW - Suite 300 North, Washington, DC 20036	00217P0007050	\$1,000,000.00	Citywide

The proposed contractors have been selected by Competitive Sealed Proposal method, pursuant to Section 3-03 of the Procurement Policy Board Rules and are being funded through City Tax Levy Funds appropriation.

Extracts of the draft contracts scope, specifications, terms and conditions shall be available for inspection by members of the public between May 4, 2018 and May 17, 2018, excluding Saturdays, Sundays and Holidays, during the hours of 9:00 A.M. and 12:00 P.M. and 2:00 P.M. and 4:00 P.M., at 1 Centre Street, Room 1012N, New York, NY 10007.





181.14" T.W. 179.45" DEED

STREET

MARK A. CANU ASSOCIATE COMMISSIONER DIVISION OF PROGRAM MANAGEMENT

OLTON OLIVER, L.S.
DIRECTOR
OFFICE OF SITE ENGINEERI

POWELL 522.22 STREET

IN THE MATTER OF ACQUIRING TITLE IN FEE SIMPLE TO ALL OR P.
OF CAMELA STREET
FROM WOODROW ROAD TO A POINT APPROX. 495 FEET
MORTHWESTERLY
THEREOF IN THE BOROUGH OF STATEN ISLAND, RICHMOND COL
CITY AND STATE OF NEW YORK


ACQUISITION AND DAMAGE MAP No. 4239

Department of Design and Construction

8E-818

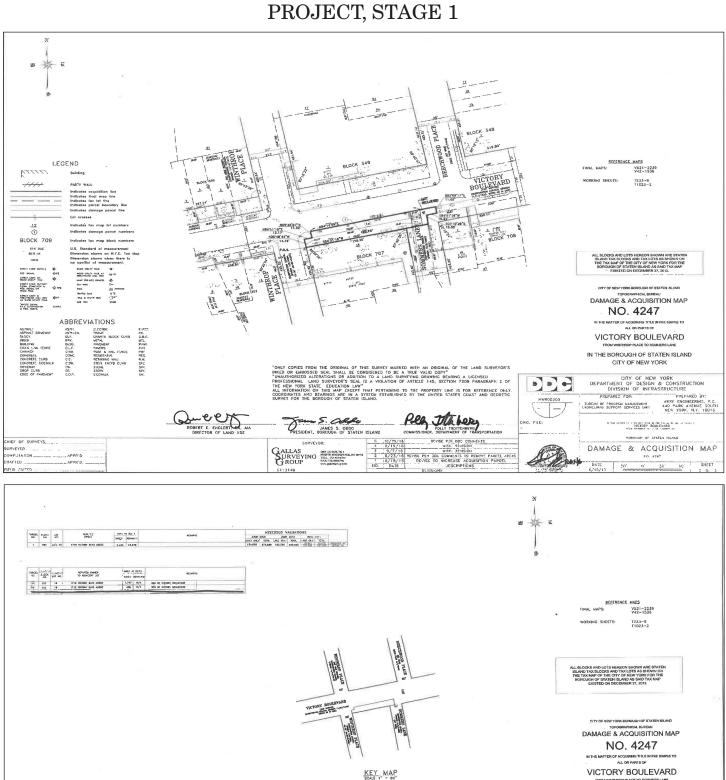
3746 D

# COURT NOTICE MAPS FOR RUSTIC PLACE FROM CLEVELAND AVENUE TO HILLSIDE TERRACE





# COURT NOTICE MAPS FOR VICTORY AND MANOR INTERSECTION



PRESIDENT, BOROUGH OF STATEN ISLAND SURVEYING NORTH BRUTEN IN THE PROUP

IEF OF SURVEYS.

CITY OF NEW YORK
DEPARTMENT OF DESIGN & CONSTRUCTION
DIVISION OF INFRASTRUCTURE
PREFARED FOR:
AND EMBOREPHING 14 1232441 Annt 16 FFF FFFT 11 A

IN THE BOROUGH OF STATEN ISLAND CITY OF NEW YORK

DAMAGE & ACQUISITION MAP

## **READER'S GUIDE**

The City Record (CR) is published each business day. The Procurement section of the City Record is comprised of notices of proposed New York City procurement actions, contract awards, and other procurement-related information. Notice of solicitations and other notices for most procurement methods valued at or above \$100,000 for goods, services, and construction must be published once in the City Record, among other requirements. Other procurement methods authorized by law, such as sole source procurements, require notice in the City Record for five consecutive editions. Unless otherwise specified, the agencies and offices listed are open for business Monday through Friday from 9:00 A.M. to 5:00 P.M., except on legal holidays.

# NOTICE TO ALL NEW YORK CITY CONTRACTORS

The New York State Constitution ensures that all laborers, workers or mechanics employed by a contractor or subcontractor doing public work are to be paid the same wage rate that prevails in the trade where the public work is being done. Additionally, New York State Labor Law §§ 220 and 230 provide that a contractor or subcontractor doing public work in construction or building service must pay its employees no less than the prevailing wage. Section 6-109 (the Living Wage Law) of the New York City Administrative Code also provides for a "living wage", as well as prevailing wage, to be paid to workers employed by City contractors in certain occupations. The Comptroller of the City of New York is mandated to enforce prevailing wage. Contact the NYC Comptroller's Office at www.comptroller.nyc.gov, and click on Prevailing Wage Schedules to view rates.

# CONSTRUCTION/CONSTRUCTION SERVICES OR CONSTRUCTION-RELATED SERVICES

The City of New York is committed to achieving excellence in the design and construction of its capital program, and building on the tradition of innovation in architecture and engineering that has contributed to the City's prestige as a global destination.

#### VENDOR ENROLLMENT APPLICATION

VENDOR ENROLLMENT APPLICATION

New York City procures approximately \$17 billion worth of goods, services, construction and construction-related services every year. The NYC Procurement Policy Board Rules require that agencies primarily solicit from established mailing lists called bidder/proposer lists. Registration for these lists is free of charge. To register for these lists, prospective suppliers should fill out and submit the NYC-FMS Vendor Enrollment application, which can be found online at www.nyc.gov/selltonyc. To request a paper copy of the application, or if you are uncertain whether you have already submitted an application, call the Vendor Enrollment Center at (212) 857-1680.

# SELLING TO GOVERNMENT TRAINING WORKSHOP

New and experienced vendors are encouraged to register New and experienced vendors are encouraged to registe for a free training course on how to do business with New York City. "Selling to Government" workshops are conducted by the Department of Small Business Services at 110 William Street, New York, NY 10038. Sessions are convened on the second Tuesday of each month from 10:00 A.M. to 12:00 P.M. For more information, and to register, call (212) 618-8845 or visit www.nyc.gov/html/sbs/nycbiz and click on Summary of Services, followed by Selling to Government.

#### PRE-QUALIFIED LISTS

New York City procurement policy permits agencies to develop and solicit from pre-qualified lists of vendors, under prescribed circumstances. When an agency decides to develop a pre-qualified list, criteria for pre-qualification must be clearly explained in the solicitation and notice of the opportunity to pre-qualify for that solicitation must be published in at least five issues of the CR. Information and qualification questionnaires for inclusion on such lists may be obtained directly from the Agency Chief Contracting questionnaires for inclusion on such lists may be obtained directly from the Agency Chief Contracting Officer at each agency (see Vendor Information Manual). A completed qualification questionnaire may be submitted to an Agency Chief Contracting Officer at any time, unless otherwise indicated, and action (approval or denial) shall be taken by the agency within 90 days from the date of submission. Any denial or revocation of pre-qualified status can be appealed to the Office of Administrative Trials and Hearings (OATH). Section 3-10 of the Procurement Policy Board Rules describes the criteria for the general use of pre-qualified lists. For information regarding specific pre-qualified lists, please visit www.nyc.gov/selltonyc.

#### NON-MAYORAL ENTITIES

The following agencies are not subject to Procurement Policy Board Rules and do not follow all of the above procedures: City University, Department of Education, Metropolitan Transportation Authority, Health & Hospitals Corporation, and the Housing Authority. Suppliers interested in applying for inclusion on bidders lists for Non-Mayoral entities should contact these

entities directly at the addresses given in the Vendor Information Manual.

#### PUBLIC ACCESS CENTER

The Public Access Center is available to suppliers and the public as a central source for supplier-related information through on-line computer access. The Center is located at 253 Broadway, 9th floor, in lower Manhattan, and is open Monday through Friday from 9:30 A.M. to 5:00 P.M., except on legal holidays. For more information, contact the Mayor's Office of Contract Services at (212) 341-0933 or visit www.nyc.gov/mocs.

# ATTENTION: NEW YORK CITY MINORITY AND WOMEN-OWNED BUSINESS ENTERPRISES

Join the growing number of Minority and Women-Owned Business Enterprises (M/WBEs) that are competing for New York City's business. In order to become certified for the program, your company must substantiate that it: (1) is at least fifty-one percent (51%) owned, operated and controlled by a minority or woman and (2) is either located in New York City or has a significant tie to New York City's business community. To obtain a copy of the certification application and to learn more about this program, contact the Department of Small Business Services at (212) 513-6311 or visit www.nyc.gov/sbs and click on M/WBE Certification and Access.

#### PROMPT PAYMENT

It is the policy of the City of New York to pay its bills promptly. The Procurement Policy Board Rules generally require that the City pay its bills within 30 days after the receipt of a proper invoice. The City pays interest on all late invoices. However, there are certain types of payments that are not eligible for interest; these are listed in Section 4-06 of the Procurement Policy Board Rules. The Comptroller and OMB determine the interest rate on late payments twice a year: in January and in

#### PROCUREMENT POLICY BOARD RULES

The Rules may also be accessed on the City's website at www.nyc.gov/selltonyc  $\,$ 

#### COMMON ABBREVIATIONS USED IN THE CR

The CR contains many abbreviations. Listed below are simple explanations of some of the most common ones appearing in the CR: Chief Cents

rency Chief Contracting Officer mount of Contract
mpetitive Sealed Bid including multi-step mpetitive Sealed Proposal including multi- ep
e City Record newspaper emonstration Project
d/Proposal due date; bid opening date
nergency Procurement anchise and Concession Review Committee
vitation to Bid tergovernmental Purchasing
cally Based Business Enterprise nority/Women's Business Enterprise
egotiated Acquisition ward to Other Than Lowest Responsive
dder/Proposer ocurement Identification Number
ocurement Policy Board
e-qualified Vendors List quest for Expressions of Interest
quest for Information quest for Proposals
quest for Qualifications le Source Procurement
bject to State and/or Federal requirements

#### KEY TO METHODS OF SOURCE SELECTION

The Procurement Policy Board (PPB) of the City of New York has by rule defined the appropriate methods of source selection for City procurement and reasons justifying their use. The CR procurement notices of many agencies include an abbreviated reference to the source selection method utilized. The following is a list of those methods and the abbreviations used:

Competitive Sealed Bidding including multistep Special Case Solicitations/Summary of

	Circumstances:
CSP	Competitive Sealed Proposal including multi-
	step
CP/1	Specifications not sufficiently definite
CP/2	Judgement required in best interest of City
CP/3	Testing required to evaluate
CB/PQ/4	
CP/PQ/4	CSB or CSP from Pre-qualified Vendor List/
•	Advance qualification screening needed
DP	Demonstration Project
SS	Sole Source Procurement/only one source
RS	Procurement from a Required Source/ST/FED
NA	Negotiated Acquisition
	For ongoing construction project only:
NA/8	Compelling programmatic needs
NA/9	New contractor needed for changed/additional
	work
NA/10	Change in scope, essential to solicit one or
	limited number of contractors
NA/11	Immediate successor contractor required due
	to termination/default
	For I and I american and the

For Legal services only:

NA/12	Specialized legal devices needed; CSP not
WA	advantageous Solicitation Based on Waiver/Summary of
	Circumstances (Client Services/CSB or CSP
TT7 A =	only)
WA1	Prevent loss of sudden outside funding
WA2	Existing contractor unavailable/immediate need
WA3	Unsuccessful efforts to contract/need
WAS	continues
IG	Intergovernmental Purchasing (award only)
IG/F	Federal
IG/F IG/S	State
	Other
IG/O	Cuici
$_{\rm EM}$	Emergency Procurement (award only):
777.574	An unforeseen danger to:
EM/A	Life
EM/B	Safety
EM/C	Property
EM/D	A necessary service
AC	Accelerated Procurement/markets with
	significant short-term price fluctuations
SCE	Service Contract Extension/insufficient time;
	necessary service; fair price Award to Other
	Than Lowest Responsible & Responsive
	Bidder or Proposer/Reason (award only)
OLB/a	anti-apartheid preference
OLB/b	local vendor preference
OT D/-	

#### HOW TO READ CR PROCUREMENT NOTICES

recycled preference

other: (specify)

OLB/d

Procurement notices in the CR are arranged by alphabetically listed Agencies, and within Agency, by Division if any. The notices for each Agency (or Division) are further divided into three subsections: Solicitations, Awards; and Lists & Miscellaneous notices. Each of these subsections separately lists notices pertaining to Goods, Services, or Construction.

Notices of Public Hearings on Contract Awards appear at the end of the Procurement Section.

at the end of the Procurement Section.

At the end of each Agency (or Division) listing is a paragraph giving the specific address to contact to secure, examine and/or to submit bid or proposal documents, forms, plans, specifications, and other information, as well as where bids will be publicly opened and read. This address should be used for the purpose specified unless a different one is given in the individual notice. In that event, the directions in the individual notice should be followed.

The following is a SAMPLE notice and an explanation of the notice format used by the CR.

#### SAMPLE NOTICE

#### POLICE

m27-30

#### DEPARTMENT OF YOUTH SERVICES

#### ■ SOLICITATIONS

Services (Other Than Human Services)

BUS SERVICES FOR CITY YOUTH PROGRAM -Competitive Sealed Bids– PIN# 056020000293 DUE 04-21-03 AT 11:00 A.M.

Use the following address unless otherwise specified in notice, to secure, examine or submit bid/proposal documents, vendor pre-qualification and other forms; specifications/blueprints; other information; and for opening and reading of bids at date and time

specified above.
NYPD, Contract Administration Unit,
51 Chambers Street, Room 310, New York, NY 10007.
Manuel Cruz (646) 610-5225.

**≠**m27-30

ITEM	EXPLANATION
POLICE DEPARTMENT	Name of contracting agency
DEPARTMENT OF	Name of contracting division
YOUTH SERVICES	
■ SOLICITATIONS	Type of Procurement action
$Services \ (Other \ Than \ Human \\ Services)$	Category of procurement
BUS SERVICES FOR CITY YOUTH PROGRAM	Short Title
CSB	Method of source selection
CDD	Method of Source Selection
PIN #056020000293	Procurement identification number
	Procurement identification
PIN #056020000293	Procurement identification number Bid submission due 4-21-03 by 11:00 A.M.; bid opening date/

Date that notice appears in The

City Record