THE CITY RECORD Official Journal of The City of New York

VOLUME CXLV NUMBER 84

TUESDAY, MAY 1, 2018

Price: \$4.00

TABLE OF CONTENTS

PUBLIC HEARINGS AND MEETINGS
Borough President - Queens
City Council
City Planning Commission
Community Boards
Franchise and Concession Review
Committee
Information Technology and
Telecommunications
Landmarks Preservation Commission 2195
Mayor's Office of Contract Services2196
Board of Standards and Appeals2196
COURT NOTICES
~ ~ ~ ~ ~ ~ ~ ~ ~ ~ ~ ~ ~ ~ ~ ~ ~ ~ ~ ~

Supreme Court.							•	•	•			.2197
Bronx County.												.2197

PROPERTY DISPOSITION

PROCUREMENT
Office of Citywide Procurement 2198 Police 2199
Citywide Administrative Services2198

Citywide Administrative Services2199	
Office of Citywide Procurement	
Design and Construction	
Design and Construction	

Contracts2200Environmental Protection.2200Wastewater Treatment.2200Health and Mental Hygiene2200Agency Chief Contracting Officer2200Homeless Services2201Housing Authority.2201Procurement.2201Understand2201Human Resources Administration2201Office of Contracts2202Mayor's Fund to Advance New York City2202Programs and Policy2202Parks and Recreation2202

CONTRACT AWARD HEARINGS

Administration for Children's Services . . . 2202

SPECIAL MATERIALS

City Planning	
Office of Collective Bargaining	2204
Office of Management and Budget	
Mayor's Office of Contract Services	2204
Transportation	2205
Changes in Personnel	2205

LATE NOTICE

2206
2207
2207
2207
2207
2207

THE CITY RECORD BILL DE BLASIO

Mayor

LISETTE CAMILO Commissioner, Department of Citywide

Administrative Services

ELI BLACHMAN

Editor, The City Record

Published Monday through Friday except legal holidays by the New York City Department of Citywide Administrative Services under Authority of Section 1066 of the New York City Charter.

Subscription \$500 a year, \$4.00 daily (\$5.00 by mail). Periodicals Postage Paid at New York, N.Y. POSTMASTER: Send address changes to THE CITY RECORD, 1 Centre Street, 17th Floor, New York, N.Y. 10007-1602

Editorial Office/Subscription Changes: The City Record, 1 Centre Street, 17th Floor, New York, N.Y. 10007-1602 (212) 386-0055

Visit The New City Record Online (CROL) at www.nyc.gov/cityrecord for a searchable database of all notices published in the City Record.

CD Q05 - BSA #867-55 BZ

IN THE MATTER OF an application submitted by Nasir J. Kahnzada, on behalf of Manny Kumar, pursuant to Section 11-411 of the NYC Zoning Resolution, for a waiver of the Rules of Practice and Procedure for extension of time to obtain a Certificate of Occupancy, to extend the term of variance for an additional period of 10 years and amendment of the previously approved variance to facilitate an enlargement and conversion of auto repair shop to a convenience store in an R4-1 district, located at **66-15 Borden Avenue**, Block 2394, Lot 8, Zoning Map 13c, Maspeth, Borough of Queens.

CD Q08 - BSA #194-97 BZ

IN THE MATTER OF an application submitted by the Sheldon Lobel, PC, on behalf of Auto Service Management Corporation, pursuant to Section 11-411 of the NYC Zoning Resolution, for an extension of term for a previously granted variance and an a waiver of the Board's Rules of Procedure to allow the continued operation of an existing automotive repair establishment, located in an R4B District at 84-12 164th Street, Block 9792, Lot 31, Zoning Map 14d, Fresh Meadows, Borough of Queens.

CD Q01 – BSA #2018-1 BZ

IN THE MATTER OF an application submitted by Fox Rothschild LLP, on behalf of 11-02 37th Avenue LLC, pursuant to Section 73-44 of the NYC Zoning Resolution, for a Special Permit to allow a reduction accessory parking for a proposed office use (Use Group 6B), located in an M1-3 District at **11-02 37th Avenue**, Block 361, Lot 18, Zoning Map 9b, Astoria, Borough of Queens.

CD Q04 - ULURP #180098 ZMQ

IN THE MATTER OF an application submitted by AA 304 GC TIC LLC, pursuant to Sections 197-c and 201 of the New York City Charter for an amendment of the Zoning Map, Section No. 9d:

- 1. eliminating from within an existing R6 District a C1-3 District, bounded by a line 180 feet southerly of Roosevelt Avenue, Baxter Avenue, the northwesterly centerline prolongation of Ithaca Street, and 82nd Street; and
- 2. changing from an R6 District to a C4-5X District property, bounded by a line 180 feet southerly of Roosevelt Avenue, Baxter Avenue, the northwesterly centerline prolongation of Ithaca Street, and 82nd Street;

PUBLIC HEARINGS AND MEETINGS

See Also: Procurement; Agency Rules

BOROUGH PRESIDENT - QUEENS

PUBLIC HEARINGS

NOTICE IS HEREBY GIVEN that a Public Hearing, will be held by the Borough President of Queens, Melinda Katz, on **Thursday May 3**, 2018 at 10:30 A.M., in the Borough President's Conference Room, located at 120-55 Queens Boulevard, Kew Gardens, NY 11424, on the following items: Borough of Queens, Community District 4, as shown on a diagram (for illustrative purposes only), dated January 29, 2018, and subject to the conditions of CEQR Declaration E-463. (Related application ULURP # 180099 ZRQ)

CD Q04 - ULURP #180099 ZRQ

IN THE MATTER OF an application submitted by AA 304 GC TIC LLC, pursuant to Sections 197-c and 201 of the New York City Charter for a Zoning Text Amendment to amend Appendix F of the NYC Zoning Resolution (Inclusionary Housing Designated Area), to designate the project area as a Mandatory Inclusionary Housing (MIH) Area, Borough of Queens, Community District 4, as shown on a diagram (for illustrative purposes only), dated January 29, 2018, and subject to the conditions of CEQR Declaration E-463. (Related application. ULURP # 180098 ZMQ)

CD Q08 - ULURP #180241 PCQ

IN THE MATTER OF an application submitted by the Department of Parks and Recreation and the Department of Citywide Administrative Services, pursuant to Section 197-c of the NYC Charter, for site selection and acquisition of property, located in an R2A District, at 182nd Street between 69th and 73rd Avenues, for preservation of open space, Block 7135, Lots 54 & 60, Zoning Map 14c, Fresh Meadows, Borough of Queens.

CD Q02 - ULURP #180243 PCQ

IN THE MATTER OF an application submitted by the Department of Parks and Recreation and the Department of Citywide Administrative Services, pursuant to Section 197-c of the NYC Charter, for site selection and acquisition of property, located in an R4 District, at 39th Avenue between 50th and 51st Streets, for preservation use as a park, Block 129, Lot 30, Zoning Map 9b, Sunnyside, Borough of Queens.

NOTE: Individuals requesting Sign Language Interpreters should contact the Borough President's Office, (718) 286-2860, or email planning@queensbp.org no later than FIVE BUSINESS DAYS PRIOR TO THE PUBLIC HEARING.

ð

a27-m3

CITY COUNCIL

PUBLIC HEARINGS

NOTICE IS HEREBY GIVEN that the council has scheduled the following public hearings on the matters indicated below:

The Subcommittee on Zoning and Franchises will hold a public hearing on the following matter, in the Council Committee Room, 16th Floor, 250 Broadway, New York, NY 10007, commencing at 9:30 A.M., on Tuesday, May 1, 2018:

QUEENS CB - 2

MANHATTAN CB - 10

PIATTO

20185176 TCQ

Application, pursuant to Section 20-226 of the Administrative Code of the City of New York concerning the petition of Piatto LLC, d/b/a Piatto, for a new revocable consent to establish, maintain, operate and use an unenclosed sidewalk café, located at 1-50 50th Avenue.

The Subcommittee on Landmarks, Public Siting and Maritime Uses will hold a public hearing in the Council Committee Room, 16th Floor, 250 Broadway, New York, NY 10007, commencing at 12:00 P.M., on Tuesday, May 1, 2018.

The Subcommittee on Planning, Dispositions and Concessions, will hold a public hearing on the following matters in the Council Committee Room, 16th Floor, 250 Broadway, New York, NY 10007, commencing at 2:00 P.M., on Tuesday, May 1, 2018:

BETHANY PLACE

20185271 HAM

Application submitted by the New York City Department of Housing Preservation and Development, pursuant to Section 577 of Article XI of the Private Housing Finance Law for approval of a new real property tax exemption for property, located at Block 2047, Lots 7 and 10, and termination of the prior exemption, Community District 10, Council District 9.

BROOKLYN CB - 16

20185329 HAK

Application submitted by the New York City Department of Housing Preservation and Development, pursuant to Section 577 of Article XI of the Private Housing Finance Law for approval of a new real property tax exemption for property, located at Block 1499, Lot 13 and Block 1502, Lot 18, Community District 16, Borough of Brooklyn, Council District 41.

CSH

TWO BUILDINGS TENANTS UNITED HDFC **MANHATTAN CB - 3** 20185330 HAM

Application submitted by the New York City Department of Housing Preservation and Development, pursuant to Section 696 of Article 16 of the General Municipal Law for approval of an urban development action area project, a real property tax exemption for the Disposition Area or Exemption Area, pursuant to Section 577 of Article XI of the Private Housing Finance Law, waiver of the area designation requirement and waiver of Sections 197-c and 197-d of the New York City Charter for property, located at 280 East 3rd Street (Block 372, Lot 12) and 230 East 4th Street (Block 399, Lot 24), in Community District 3, Borough of Manhattan, Council District 2.

Accessibility questions: Land Use Division - (212) 482-5154, by: Thursday, April 26, 2018, 3:00 P.M.

🔏 🗼 🖾 🎰 oc 🛲 🕐 cc 🛄 🚥

a25-m1

CITY PLANNING COMMISSION

■ PUBLIC HEARINGS

NOTICE IS HEREBY GIVEN that resolutions have been adopted by the City Planning Commission, scheduling a public hearing on the following matters to be held at NYC City Planning Commission Hearing Room, Lower Concourse, 120 Broadway, New York, NY, on Wednesday, May 9, 2018, at 10:00 A.M.

BOROUGH OF MANHATTAN Nos. 1-6 SPECIAL INWOOD DISTRICT REZONING No. 1

CD 12

C 180204 ZMM

IN THE MATTER OF an application submitted by NYC Economic Development Corporation, pursuant to Section 197-c and 201 of the New York City Charter for the amendment of the Zoning Map, Section Nos. 1b, 1d, 3a and 3c:

- eliminating from within an existing R7-2 District a C1-3 District 1. bounded by West 207th Street, a line 100 feet northwesterly of Ninth Avenue, West 206th Street, and a line 100 feet southeasterly of Tenth Avenue;
- 2. eliminating from within an existing R7-2 District a C1-4 District bounded by:
 - Payson Avenue, a line 100 feet northwesterly of Dyckman a. Street, a line 100 feet northwesterly of Broadway, West 204th Street, Broadway, Academy Street, a line 100 feet southeasterly of Broadway, a line 200 feet northeasterly of Dyckman Street, Broadway, and Dyckman Street;
 - Cooper Street, a line 150 feet northeasterly of 207th Street, a b. line 100 feet northwesterly of Broadway, Isham Street, Broadway, West 213th Street, a line 100 feet southeasterly of Broadway, Isham Street, a line 100 feet southeasterly of Broadway, a line 150 feet northeasterly of West 20th Street, Tenth Avenue, a line 100 feet southwesterly of West 207th Street, Broadway, the northeasterly boundary line of a Park (Dyckman House Park), a line midway between Cooper Street and Broadway, and a line 100 feet southwesterly of West 207th Street;
 - a line 100 feet northwesterly of Broadway, West 215th Street, c. Broadway, and a northeasterly boundary line of a Park;
 - a line 100 feet northwesterly of Sherman Avenue, a line d. midway between Dyckman Street and Thayer Street, Nagle Avenue, and Thayer Street;
 - a line 100 feet northwesterly of Nagle Avenue, a line midway e. between Dyckman Street and Thayer Street, Sherman Avenue, and Thayer Street;

- f. Sherman Avenue, West 204th Street, a line 100 feet southeasterly of Sherman Avenue, and Academy Street; and
- g. Tenth Avenue, a line midway between West 205th Street and West 206th Street, a line 100 feet southeasterly of Tenth Avenue, and a line midway between West 203rd Street and West 204th Street;
- 2. changing from an R7-2 District to an R7A District property, bounded by:
 - a. Staff Street, a line 100 feet southwesterly of Dyckman Street, Seaman Avenue, and Riverside Drive;
 - the northeasterly centerline prolongation of Staff Street, the b. southwesterly and southeasterly boundary lines of a Park (Inwood Hill Park), the southeasterly boundary lines of a Park (Isham Park) and its north easterly prolongation, West 218th Street, a line 125 feet northwesterly of Broadway, West 215th Street, Broadway, West 213th Street, a line 100 fet northwesterly of Tenth Avenue, Sherman Avenue, Isham Street, a line 100 feet southeasterly of Sherman Avenue, a line 150 feet northeasterly of West 207th Street, a line 150 feet southeasterly of Sherman Avenue, a line 100 feet northeasterly of West 207th Street, a line 125 feet northwesterly of Broadway, West 207th Street, a line 100 feet southeasterly of Cooper Street, a line 100 feet northeasterly of West 204th Street, a northwesterly boundary line of a Park (Dyckman House Park) and its southwesterly prolongation, West 204th Street, a line 100 feet southeasterly of Cooper Street, Academy Street, a line 125 feet northwesterly of Broadway, and Dyckman Street;
 - c. Broadway, a line midway between Dyckman Street and Thayer Street, Nagle Avenue, and Thayer Street;
 - d. a line midway between Vermilyea Avenue and Broadway, a line 100 feet southwesterly of West 207th Street, Tenth Avenue, Nagle Avenue, and a line 200 feet northeasterly of Dyckman Street; and
 - e. a line 100 feet southeasterly of Tenth Avenue, West 206th Street, a line 100 feet northwesterly of Ninth Avenue, and a line midway between West 203rd Street and West 204th Street;
- changing from a C4-4 District to an R7A District property, bounded by a line midway between Broadway and Vermilyea Avenue, a line 200 feet northeasterly of Dyckman Street, Nagle Avenue, and a line 100 feet northeasterly of Dyckman Street;
- 4. changing from a C8-3 District to an R7A District property, bounded by:
 - a. Staff Street, Dyckman Street, Seaman Avenue, and a line 100 feet southwesterly of Dyckman Street;
 - b. a line 100 feet northwesterly of Tenth Avenue, a line 300 feet northeasterly of Isham Street, and Sherman Avenue;
 - c. a line 125 feet northwesterly of Broadway, West $218^{\rm th}$ Street, Broadway, and West $215^{\rm th}$ Street; and
 - a line 100 feet southeasterly of Sherman Avenue, Isham Street, a line 150 feet southeasterly of Sherman Avenue, and a line 150 feet northeasterly of West 207th Street;
- 5. changing from an M1-1 District to an R7A District property, bounded by a line 100 feet southeasterly of Tenth Avenue, a line midway between West 203rd Street and West 204th Street, a line 100 feet northwesterly of Ninth Avenue, West 203rd Street, a line 300 feet southeasterly of Tenth Avenue, and West 202nd Street;
- 6. changing from an R7-2 District to an R7D District property, bounded by:
 - a. a line 125 feet northwesterly of Broadway, Academy Street, a line 100 feet southeasterly of Cooper Street, West 204th Street, the northwesterly boundary lines of a Park (Dyckman House Park), a line 100 feet southeasterly of Cooper Street, a line 100 feet southwesterly of West 207th Street, a line midway between Broadway and Vermilyea Avenue, a line 150 feet southwesterly of Academy Street, Broadway, and Cumming Street; and
 - a line midway between Broadway and Vermilyea Avenue, a line 100 feet northeasterly of West 207th Street, Post Avenue, and a line 100 feet southwesterly of West 207th Street;

- changing from a C8-3 District to an R7D District property, bounded by a line 100 feet northwesterly of Broadway, West 218th Street, Broadway, and West 215th Street;
- changing from an M1-1 District to an R8 District property, bounded by the northeasterly street line of former West 208th Street*, the U.S. Pierhead and Bulkhead Line, West 207th Street, and a line 100 feet southeasterly of Ninth Avenue;
- 9. changing from an M3-1 District to an R8 District property, bounded by:
 - a. West 207th Street, the U.S. Pierhead and Bulkhead Line, West 206th Street, and a line 100 feet southeasterly of Ninth Avenue; and
 - b. West 205th Street, the U.S. Pierhead and Bulkhead Line, West 204th Street, and Ninth Avenue;
- 10. changing from an R7-2 District to an R8A District property, bounded by:
 - a. a line 100 feet southeasterly of Cooper Street, West 207th Street, a line 125 feet northwesterly of Broadway, a line 100 feet northeasterly of West 207th Street, a line midway between Broadway and Vermilyea Avenue and its northeasterly prolongation, and a line 100 feet southwesterly of West 207th Street; and
 - Post Avenue, a line 100 feet northeasterly of West 207th Street, Tenth Avenue, West 207th Street, a line 100 feet northwesterly of Ninth Avenue, West 206th Street, a line 100 feet southeasterly of Tenth Avenue, a line midway between West 203rd Street and West 204th Street, Tenth Avenue, and a line 100 feet southwesterly of West 207th Street;
- 11. changing from an M1-1 District to an R8A District property, bounded by:
 - a. Tenth Avenue, a line midway between West 203rd Street and West 204th Street, a line 100 feet southeasterly of Tenth Avenue, and West 203rd Street;
 - b. a line 100 feet northwesterly of Ninth Avenue, West $206^{\rm th}$ Street, Ninth Avenue, and West $203^{\rm rd}$ Street; and
 - c. a line passing through a point at angle 35 degrees to the northeasterly street line of West 207th Street distant 180 feet southeasterly (as measured along the street line) from the point of intersection of the northeasterly street line of West 207th Street and the southeasterly street line of Tenth Avenue, a line 100 feet northwesterly of Ninth Avenue, West 207th Street, and a line 180 feet southeasterly of Tenth Avenue;
- changing from an M3-1 District to an R8A District property, bounded by Ninth Avenue, West 206th Street, a line 100 feet southeasterly of Ninth Avenue, and West 205th Street;
- 13. changing from an M1-1 District to an R9A District property, bounded by:
 - a. Tenth Avenue, West 203rd Street, a line 100 feet southeasterly of Tenth Avenue, West 202nd Street, a line 150 feet southeasterly of Tenth Avenue, and West 201st Street; and
 - a line 100 feet northwesterly of Ninth Avenue, a line 100 feet northeasterly of West 207th Street, Ninth Avenue, the northeasterly Street line of former West 208th Street*, a line 100 feet southeasterly of Ninth Avenue, West 207th Street, Ninth Avenue, and West 206th Street;
- changing from an M3-1 District to an R9A District property, bounded by Ninth Avenue, West 207th Street, a line 100 feet southeasterly of Ninth Avenue, and West 206th Street;
- 15. changing from an R7-2 District to a C4-4D District property, bounded by:
 - a. a line 125 feet northwesterly of Broadway, Cumming Street, Broadway, a line 150 feet southwesterly of Academy Street, a line midway between Vermilyea Avenue and Broadway, a line 200 feet northeasterly of Dyckman Street, Broadway, and Dyckman Street; and
 - b. a line 150 feet southeasterly of Sherman Avenue, a line 150 feet northeasterly of West 207th Street, Tenth Avenue, and a line 100 feet northeasterly of West 207th Street;
- 16. changing from a C4-4 District to a C4-4D District property, bounded by:

TUESDAY, MAY 1, 2018

- a. Broadway, a line 200 feet northeasterly of Dyckman Street, a line midway between Vermilyea Avenue and Broadway, and a line midway between Thayer Street and Dyckman Street; and
- b. a line midway between Post Avenue and Nagle Avenue and its southwesterly prolongation, a line 100 feet northeasterly of Dyckman Street, Nagle Avenue, and a line midway between Thayer Street and Dyckman Avenue;
- 17. changing from a C8-3 District to a C4-4D District property, bounded by:
 - a. Broadway, West $218^{\rm th}$ Street, Tenth Avenue, and West $214^{\rm th}$ Street; and
 - a line 100 feet northwesterly of Tenth Avenue, West 213th Street, Tenth Avenue, a line 150 feet northeasterly of West 207th Street, a line 150 feet southeasterly of Sherman Avenue, Isham Street, Sherman Avenue, and a line 300 feet northeasterly of Isham Street;
- changing from a C8-4 District to a C4-4D District property, bounded by Broadway, West 214th Street, Tenth Avenue, and West 213th Street;
- 19. changing from a C4-4 District to a C4-5D District property, bounded by a line midway between Vermilyea Avenue and Broadway and its southwesterly prolongation, a line 100 feet northeasterly of Dyckman Street, a line midway between Post Avenue and Nagle Avenue and its southwesterly prolongation, and a line midway between Thayer Street and Dyckman Street,
- 20. changing from an M1-1 District to a C6-2 District property, bounded by Broadway, a line midway between West 218th Street and West 219th Street, a line 100 feet northwesterly of Ninth Avenue, West 219th Street, Ninth Avenue, and West 218th Street;
- 21. changing from an M3-1 District to a C6-2 District property, bounded by Ninth Avenue, the southeasterly centerline prolongation of West 220th Street, a line 110 feet southeasterly of Ninth Avenue, a line 50 feet southwesterly of the southeasterly centerline prolongation of West 220th Street, the U.S. Pierhead and Bulkhead Line, and the southeasterly centerline prolongation of West 118th Street;
- 22. changing from an M2-1 District to an M1-4 District property, bounded by Broadway, the U.S. Pierhead and Bulkhead Line, the southeasterly centerline prolongation of West 220th Street, and Ninth Avenue;
- 23. changing from an M3-1 District to an M1-4 District property, bounded by the southeasterly centerline prolongation of West 220th Street, the U.S. Pierhead and Bulkhead Line, a line 50 feet southwesterly of the southeasterly centerline prolongation of West 220th Street, and a line 110 feet southeasterly of Ninth Avenue;
- 24. changing from an M1-1 District to an M1-5 District property, bounded by Broadway, Ninth Avenue, West 219th Street, a line 100 feet northwesterly of Ninth Avenue, and a line midway between West 218th Street and West 219th Street;
- 25 changing from an M3-1 District to an M2-4 District property, bounded by Ninth Avenue, West 204th Street, the U.S. Pierhead and Bulkhead Line, and West 202nd Street;
- 26. establishing within a proposed R7A District a C2-4 District bounded by:
 - a. Staff Street, Dyckman Street, Payson Avenue, a line 100 feet northeasterly of Dyckman Street, a line 125 feet northwesterly of Broadway, Dyckman Street, Seaman Avenue, and a line 100 feet southwesterly of Dyckman Street;
 - a line 100 feet northwesterly of Sherman Avenue, a line midway between Thayer Street and Dyckman Street, a line 100 feet southeasterly of Sherman Avenue, and Thayer Street;
 - c. a line 100 feet northwesterly of Nagle Avenue, a line midway between Thayer Street and Dyckman Street, Nagle Avenue, and Thayer Street;
 - d. a line 100 feet northwesterly of Sherman Avenue, a line 250 feet northeasterly of Dyckman Street, a line 100 feet southeasterly of Sherman Avenue, and a line 100 feet northeasterly of Dyckman Street;
 - e. Vermilyea Avenue, Academy Street, a line 100 feet northwesterly of Vermilyea Avenue, a line 100 feet northeasterly of Academy Street, a line 100 feet southeasterly of Vermilyea Avenue, and a line 100 feet southwesterly of Academy Street;
 - f. a line 100 feet northwesterly of Sherman Avenue, a line 100 feet northeasterly of Academy Street, Sherman Avenue, a line 100 feet southwesterly of West 204th Street, a line 100 feet northwesterly of Sherman Avenue, West 204th Street, Sherman Avenue, a line 100 feet southwesterly of West 207th

Street, a line 100 feet southeasterly of Sherman Avenue, and Academy Street;

- g. a line 100 feet northwesterly of Post Avenue, a line 100 feet northeasterly of West 204th Street, Post Avenue, and West 204th Street;
- h. a line 100 feet northwesterly of Nagle Avenue, Academy Street, Nagle Avenue, and a line 100 feet southwesterly of Academy Street;
- Cooper Street, a line 150 feet northeasterly of West 207th i. Street, a line 100 feet northwesterly of Broadway, a line 100 feet northeasterly of Isham Street, Broadway, West 213th Street, a line 100 feet southeasterly of Broadway, West 211th Street, Broadway, Isham Street, a line 100 feet southeasterly of Broadway, a line 150 feet northeasterly of West 207th Street, a line 100 feet northwesterly of Sherman Avenue, a line 100 feet southwesterly of Isham Street, Sherman Avenue, Isham Street, a line 100 feet southeasterly of Sherman Avenue, a line 150 feet northeasterly of West 207th Street, a line 150 feet southeasterly of Sherman Avenue, a line 100 feet northeasterly of West 207th Street, a line 125 feet northwesterly of Broadway, West 207th Street, a line 100 feet southeasterly of Cooper Street, and a line 100 feet southwesterly of West 207th Street;
- j. a line 100 feet northwesterly of Sherman Avenue, a line 175 feet northeasterly of Isham Street, Sherman Avenue, and Isham Street;
- k. a line 100 feet northwesterly of Broadway, West 215th Street, Broadway, and a northeasterly boundary line of a Park;
- Indian Road, West 218th Street a line 150 feet southeasterly of Indian Road, and a line 100 feet southwesterly of West 218th Street;
- m. a line 100 feet southeasterly of Tenth Avenue, West 206th Street, a line 100 feet northwesterly of Ninth Avenue, and a line midway between West 205th Street and west 206th Street; and
- n. a line 100 feet southeasterly of Tenth Avenue, a line midway between West 204th Street and West 205th Street, a line 100 feet northwesterly of Ninth Avenue, and a line midway between West 203rd Street and West 204th Street;
- 27. establishing within a proposed R7D District a C2-4 District bounded by:
 - a line 125 feet northwesterly of Broadway, Academy Street, a line 100 feet southeasterly of Cooper Street, West 204th Street, Broadway, Academy Street, a line 100 feet southeasterly of Broadway, a line 150 feet southwesterly of Academy Street, Broadway, and Cumming Street;
 - b. a line 100 feet southeasterly of Broadway, a line 100 feet southwesterly of West 207th Street, a line midway between Vermilyea Avenue and Broadway, and Academy Street;
 - c. a line 100 feet southeasterly of Cooper Street, a line 100 feet southwesterly of West 207th Street Broadway, and the northeasterly boundary line of a Park (Dyckman House Park);
 - d. a line midway between Vermilyea Avenue and Broadway, a line 100 feet northeasterly of West 207th Street, Post Avenue, and a line 100 feet southwesterly of West 207th Street; and
 - e. a line 100 feet northwesterly of Broadway, West $218^{\rm th}$ Street, Broadway, and West $215^{\rm th}$ Street;
- 28. establishing within a proposed R8 District a C2-4 District bounded by:
 - a. a line 100 feet southeasterly of Ninth Avenue, the southwesterly street line of former West 208th Street*, the U.S. Pierhead and Bulkhead Line, and West 206th Street; and
 - b. Ninth Avenue, West 205th Street, the U.S. Pierhead and Bulkhead Line, and West 204th Street;
- 29. establishing within a proposed R8A District a C2-4 District bounded by:
 - a line 100 feet southeasterly of Cooper Street, West 207th Street, a line 125 feet northwesterly of Broadway, a line 100 feet northeasterly of West 207th Street, a line midway between Vermilyea Avenue and Broadway, and a line 100 feet southwesterly of West 207th Street;

3.

- Post Avenue, a line 100 feet northeasterly of West 207th Street, Tenth Avenue, and a line 100 feet southwesterly of West 207th Street;
- c. a line 100 feet southeasterly of Tenth Avenue, West 207th Street, a line 180 feet southeasterly of Tenth Avenue, a line passing through a point at angle 35 degrees to the northeasterly street line of West 207th Street distant 180 feet southeasterly (as measured along the street line) from the point of intersection of the northeasterly street line of West 207th Street and the southeasterly street line of Tenth Avenue, a line 100 feet northwesterly of Ninth Avenue, and West 206th Street;
- d. a line midway between West 205th Street and West 206th Street, a line 100 feet southeasterly of Tenth Avenue, West 203rd Street, and Tenth Avenue; and
- e. a line 100 feet northwesterly of Ninth Avenue, West 206th Street, a line 100 feet southeasterly of Ninth Avenue, West 205th Street, Ninth Avenue, and West 203rd Street;
- 30. establishing within a proposed R9A District a C2-4 District bounded by:
 - a line 100 feet northwesterly of Ninth Avenue, a line 100 feet northeasterly of 207th Street, Ninth Avenue, the southwesterly street line of former West 208th Street^{*}, a line 100 feet southeasterly of Ninth Avenue, and West 206th Street; and
 - b. Tenth Avenue, West 203rd Street, a line 100 feet southeasterly of Tenth Avenue, a line midway between West 201st Street and West 202nd Street, a line 150 feet southeasterly of Tenth Avenue, and West 201st Street and its northwesterly centerline prolongation;
- 31. establishing a Special Inwood District (IN) bounded by a line 125 feet northwesterly of Broadway, Academy Street, a line 100 feet southeasterly of Cooper Street, West 204th Street, Broadway, the northeasterly boundary line of a Park (Dyckman House Park) and its southeasterly prolongation, a line 100 feet southeasterly of Cooper Street, West 207th Street, a line 125 feet northwesterly of Broadway, a line 100 feet northeasterly of West 207th Street, a line 150 feet southeasterly of Sherman Avenue, Isham Street, Sherman Avenue, a line 300 feet northeasterly of Isham Street, a line 100 feet northwesterly of Tenth Avenue, West 213th Street, Broadway, West 215th Street, a line midway between Park Terrace East and Broadway, Wet 218th Street, Broadway, the U.S. Pierhead and Bulkhead Line, West 218th Street and its southeasterly centerline prolongation, Tenth Avenue, West 207th Street, a line 180 feet southeasterly of Tenth Avenue, a line passing through a point at angle 35 degrees to the northeasterly street line of West 207th Street distant 180 feet southeasterly (as measured along the street line) from the point of intersection of the northeasterly street line of West 207^{th} Street and the southeasterly street line of Tenth Avenue, a line 100 feet northwesterly of Ninth Avenue, a line 100 feet northeasterly of West 207th Street, Ninth Avenue, the northeasterly street line of former West 208th Street, Ninth Avenue, t Pierhead and Bulkhead Line, West 206th Street, a line 100 feet southeasterly of Ninth Avenue, West 205th Street, the U.S. Pierhead and Bulkhead Line, the former centerline of Academy Street^t West 201st Street Toorth Avenue a line 100 feet Street*, West 201st Street, Tenth Avenue, a line 100 feet southwesterly of West 207th Street, a line midway between Vermilyea Avenue and Broadway, a line 100 feet northeasterly of Dyckman Street, Nagle Avenue, a line 100 feet southwesterly of Dyckman Street, Broadway, and Dyckman Street;

Borough of Manhattan, Community District 12, as shown on a diagram (for illustrative purposes only) dated January 16, 2018.

*Note: West 208th Street between Ninth Avenue and the U.S. Pierhead and Bulkhead Line and Academy Street between West 201st Street and the U.S. Pierhead and Bulkhead Line are proposed to be demapped under a concurrent related application (C 180073 MMM) for an amendment of the City Map.

CD 12

No. 2

C 180204(A) ZMM

IN THE MATTER OF an application submitted by NYC Economic Development Corporation, pursuant to Section 197-c and 201 of the New York City Charter for the amendment of the Zoning Map, Section Nos. 1b, 1d, 3a and 3c:

- eliminating from within an existing R7-2 District a C1-3 District bounded by West 207th Street, a line 100 feet northwesterly of Ninth Avenue, West 206th Street, and a line 100 feet southeasterly of Tenth Avenue;
- 2. eliminating from within an existing R7-2 District a C1-4 District bounded by:
 - a. Payson Avenue, a line 100 feet northwesterly of Dyckman Street, a line 100 feet northwesterly of Broadway, West 204th

Street, Broadway, Academy Street, a line 100 feet southeasterly of Broadway, a line 200 feet northeasterly of Dyckman Street, Broadway, and Dyckman Street;

- b. Cooper Street, a line 150 feet northeasterly of 207th Street, a line 100 feet northwesterly of Broadway, Isham Street, Broadway, West 213th Street, a line 100 feet southeasterly of Broadway, Isham Street, a line 100 feet southeasterly of Broadway, a line 150 feet northeasterly of West 20th Street, Tenth Avenue, a line 100 feet southwesterly of West 207th Street, Broadway, the northeasterly boundary line of a Park (Dyckman House Park), a line midway between Cooper Street and Broadway, and a line 100 feet southwesterly of West 207th Street;
- c. a line 100 feet northwesterly of Broadway, West 215th Street, Broadway, and a northeasterly boundary line of a Park;
- d. a line 100 feet northwesterly of Sherman Avenue, a line midway between Dyckman Street and Thayer Street, Nagle Avenue, and Thayer Street;
- e. a line 100 feet northwesterly of Nagle Avenue, a line midway between Dyckman Street and Thayer Street, Sherman Avenue, and Thayer Street;
- f. Sherman Avenue, West 204th Street, a line 100 feet southeasterly of Sherman Avenue, and Academy Street; and
- g. Tenth Avenue, a line midway between West 205th Street and West 206th Street, a line 100 feet southeasterly of Tenth Avenue, and a line midway between West 203rd Street and West 204th Street;
- changing from an R7-2 District to an R7A District property, bounded by:
 - a. Staff Street, a line 100 feet southwesterly of Dyckman Street, Seaman Avenue, and Riverside Drive;
 - b. the northeasterly centerline prolongation of Staff Street, the southwesterly and southeasterly boundary lines of a Park (Inwood Hill Park), the southeasterly boundary lines of a Park (Isham Park) and its north easterly prolongation, West 218th Street, a line 125 feet northwesterly of Broadway, West 215th Street, a line 125 feet northwesterly of Broadway, West 215th Street, a line 100 feet northwesterly of Sherman Avenue, Isham Street, a line 100 feet southeasterly of Sherman Avenue, a line 150 feet northeasterly of Sherman Avenue, a line 150 feet southeasterly of Sherman Avenue, a line 100 feet southeasterly of Broadway, West 207th Street, a line 100 feet northwesterly of Broadway, West 207th Street, a line 125 feet northwesterly of Broadway, West 207th Street, a line 100 feet southeasterly of Cooper Street, a line 100 feet northeasterly of West 204th Street, a line 100 feet northwesterly boundary line of a Park (Dyckman House Park) and its southwesterly prolongation, West 204th Street, a line 105 feet northwesterly of Street, a line 105 feet northwesterly of Street, a line 105 feet northwesterly of Street, a line 105 feet northwesterly boundary line of a Park (Dyckman House Park) and its northwesterly of Broadway, and Dyckman Street;
- c. Broadway, a line midway between Dyckman Street and Thayer Street, Nagle Avenue, and Thayer Street;
- d. a line midway between Vermilyea Avenue and Broadway, a line 100 feet southwesterly of West 207th Street, Tenth Avenue, Nagle Avenue, and a line 200 feet northeasterly of Dyckman Street; and
- e. a line 100 feet southeasterly of Tenth Avenue, West 206th Street, a line 100 feet northwesterly of Ninth Avenue, and a line midway between West 203rd Street and West 204th Street;
- 4. changing from a C4-4 District to an R7A District property, bounded by a line midway between Broadway and Vermilyea Avenue, a line 200 feet northeasterly of Dyckman Street, Nagle Avenue, and a line 100 feet northeasterly of Dyckman Street;
- 5. changing from a C8-3 District to an R7A District property, bounded by:
 - a. a line 100 feet northwesterly of Tenth Avenue, a line 300 feet northeasterly of Isham Street, and Sherman Avenue;
 - b. a line 125 feet northwesterly of Broadway, West $218^{\rm th}$ Street, Broadway, and West $215^{\rm th}$ Street; and
 - c. a line 100 feet southeasterly of Sherman Avenue, Isham Street, a line 150 feet southeasterly of Sherman Avenue, and a line 150 feet northeasterly of West 207th Street;
- changing from an M1-1 District to an R7A District property, bounded by a line 100 feet southeasterly of Tenth Avenue, a line midway between West 203rd Street and West 204th Street, a line 100 feet northwesterly of Ninth Avenue, and West 203rd Street;
- changing from a C8-3 District to an R7D District property, bounded by a line 100 feet northwesterly of Broadway, West 218th Street, Broadway, and West 215th Street;

- changing from an M1-1 District to an R8 District property, bounded by the northeasterly street line of former West 208th Street*, the U.S. Pierhead and Bulkhead Line, West 207th Street, and a line 100 feet southeasterly of Ninth Avenue;
- 9. changing from an M3-1 District to an R8 District property, bounded by:
 - a. West 207th Street, the U.S. Pierhead and Bulkhead Line, West 206th Street, and a line 100 feet southeasterly of Ninth Avenue; and
 - b. West 205th Street, the U.S. Pierhead and Bulkhead Line, West 204th Street, and Ninth Avenue;
- 10. changing from an R7-2 District to an R8A District property, bounded by Post Avenue, a line 100 feet northeasterly of West 207th Street, Tenth Avenue, West 207th Street, a line 100 feet northwesterly of Ninth Avenue, West 206th Street, a line 100 feet southeasterly of Tenth Avenue, a line midway between West 203rd Street and West 204th Street, Tenth Avenue, and a line 100 feet southwesterly of West 207th Street;
- 11. changing from an M1-1 District to an R8A District property, bounded by:
 - a. Tenth Avenue, a line midway between West 203rd Street and West 204th Street, a line 100 feet southeasterly of Tenth Avenue, and West 203rd Street;
 - b. a line 100 feet northwesterly of Ninth Avenue, West $206^{\rm th}$ Street, Ninth Avenue, and West $203^{\rm rd}$ Street; and
 - c. a line passing through a point at angle 35 degrees to the northeasterly street line of West 207th Street distant 180 feet southeasterly (as measured along the street line) from the point of intersection of the northeasterly street line of West 207th Street and the southeasterly street line of Tenth Avenue, a line 100 feet northwesterly of Ninth Avenue, West 207th Street, and a line 180 feet southeasterly of Tenth Avenue;
- changing from an M3-1 District to an R8A District property, bounded by Ninth Avenue, West 206th Street, a line 100 feet southeasterly of Ninth Avenue, and West 205th Street;
- 13. changing from an M1-1 District to an R9A District property, bounded by a line 100 feet northwesterly of Ninth Avenue, a line 100 feet northeasterly of West 207th Street, Ninth Avenue, the northeasterly Street line of former West 208th Street*, a line 100 feet southeasterly of Ninth Avenue, West 207th Street, Ninth Avenue, and West 206th Street;
- changing from an M3-1 District to an R9A District property, bounded by Ninth Avenue, West 207th Street, a line 100 feet southeasterly of Ninth Avenue, and West 206th Street;
- 15. changing from a C8-3 District to a C4-4A District property, bounded by Staff Street, Dyckman Street, Seaman Avenue, and a line 100 feet southwesterly of Dyckman Street;
- 16. changing from an R7-2 District to a C4-4D District property, bounded by:
 - a. a line 125 feet northwesterly of Broadway, Cumming Street, Broadway, a line 150 feet southwesterly of Academy Street, a line midway between Vermilyea Avenue and Broadway, a line 200 feet northeasterly of Dyckman Street, Broadway, and Dyckman Street;
 - b. a line 100 feet southeasterly of Cooper Street, West 207th Street, a line 125 feet northwesterly of Broadway, a line 100 feet northeasterly of West 207th Street, a line midway between Broadway and Vermilyea Avenue and its northeasterly prolongation, and a line 100 feet southwesterly of West 207th Street; and
 - c. a line 150 feet southeasterly of Sherman Avenue, a line 150 feet northeasterly of West 207th Street, Tenth Avenue, and a line 100 feet northeasterly of West 207th Street;
- 17. changing from a C4-4 District to a C4-4D District property, bounded by:
 - a. Broadway, a line 200 feet northeasterly of Dyckman Street, a line midway between Vermilyea Avenue and Broadway, and a line midway between Thayer Street and Dyckman Street; and
 - b. a line midway between Post Avenue and Nagle Avenue and its southwesterly prolongation, a line 100 feet northeasterly of Dyckman Street, Nagle Avenue, and a line midway between Thayer Street and Dyckman Avenue;
- 18. changing from a C8-3 District to a C4-4D District property, bounded by:
 - a. Broadway, West $218^{\rm th}$ Street, Tenth Avenue, and West $214^{\rm th}$ Street; and
 - b. a line 100 feet northwesterly of Tenth Avenue, West 213^{th}

Street, Tenth Avenue, a line 150 feet northeasterly of West 207th Street, a line 150 feet southeasterly of Sherman Avenue, Isham Street, Sherman Avenue, and a line 300 feet northeasterly of Isham Street;

- 19. changing from an R7-2 District to a C4-5D District property, bounded by:
 - a line 100 feet northwesterly of Broadway, Academy Street, a line 100 feet southeasterly of Cooper Street, West 204th
 Street, the northwesterly boundary lines of a Park (Dyckman House Park), a line 100 feet southeasterly of Cooper Street, a line 100 feet southwesterly of West 207th Street, a line midway between Broadway and Vermilyea Avenue, a line 150 feet southwesterly of Academy Street, Broadway, and Cumming Street; and
 - a line midway between Broadway and Vermilyea Avenue, a line 100 feet northeasterly of West 207th Street, Post Avenue, and a line 100 feet southwesterly of West 207th Street;
- 20. changing from a C4-4 District to a C4-5D District property, bounded by a line midway between Vermilyea Avenue and Broadway and its southwesterly prolongation, a line 100 feet northeasterly of Dyckman Street, a line midway between Post Avenue and Nagle Avenue and its southwesterly prolongation, and a line midway between Thayer Street and Dyckman Street;
- 21. changing from an M1-1 District to a C6-2 District property, bounded by Broadway, a line midway between West 218th Street and West 219th Street, a line 100 feet northwesterly of Ninth Avenue, West 219th Street, Ninth Avenue, and West 218th Street;
- 22. changing from an M2-1 District to a C6-2 District property, bounded by Ninth Avenue, the south easterly centerline prolongation of West 218th Street, the U.S. Pierhead and Bulkhead Line, and the southeasterly prolongation of a line 22 feet northeasterly of the southwesterly street line of West 218th Street;
- 23. changing from an M3-1 District to a C6-2 District property, bounded by Ninth Avenue, the southeasterly centerline prolongation of West 220th Street, a line 110 feet southeasterly of Ninth Avenue, a line 50 feet southwesterly of the southeasterly centerline prolongation of West 220th Street, the U.S. Pierhead and Bulkhead Line, and the southeasterly centerline prolongation of West 118th Street;
- changing from a C8-4 District to a C6-2A District property, bounded by Broadway, West 214th Street, Tenth Avenue, and West 213th Street;
- 25. changing from an M2-1 District to an M1-4 District property, bounded by Broadway, the U.S. Pierhead and Bulkhead Line, the southeasterly centerline prolongation of West 220th Street, and Ninth Avenue;
- 26. changing from an M3-1 District to an M1-4 District property, bounded by the southeasterly centerline prolongation of West 220th Street, the U.S. Pierhead and Bulkhead Line, a line 50 feet southwesterly of the southeasterly centerline prolongation of West 220th Street, and a line 110 feet southeasterly of Ninth Avenue;
- 27. changing from an M1-1 District to an M1-5 District property, bounded by Broadway, Ninth Avenue, West 219th Street, a line 100 feet northwesterly of Ninth Avenue, and a line midway between West 218th Street and West 219th Street;
- changing from an M3-1 District to an M2-4 District property, bounded by Ninth Avenue, West 204th Street, the U.S. Pierhead and Bulkhead Line, and West 202nd Street;
- 29. changing from an M1-1 District to an M1-4/R7A District property, bounded by a line 100 feet southeasterly of Tenth Avenue, West 203rd Street, a line 300 feet southeasterly of Tenth Avenue, and West 202nd Street;
- 30. changing from an M1-1 District to an M1-4/R9A District property, bounded by Tenth Avenue, West 203rd Street, a line 100 feet southeasterly of Tenth Avenue, West 202nd Street, a line 150 feet southeasterly of Tenth Avenue, and West 201st Street;

- 31. establishing within a proposed R7A District a C2-4 District bounded by:
 - a. Payson Avenue, a line 100 feet northeasterly of Dyckman Street, a line 125 feet northwesterly of Broadway, and Dyckman Street;
 - a line 100 feet northwesterly of Sherman Avenue, a line midway between Thayer Street and Dyckman Street, a line 100 feet southeasterly of Sherman Avenue, and Thayer Street;
 - c. a line 100 feet northwesterly of Nagle Avenue, a line midway between Thayer Street and Dyckman Street, Nagle Avenue, and Thayer Street;
 - d. a line 100 feet northwesterly of Sherman Avenue, a line 250 feet northeasterly of Dyckman Street, a line 100 feet southeasterly of Sherman Avenue, and a line 100 feet northeasterly of Dyckman Street;
 - e. Vermilyea Avenue, Academy Street, a line 100 feet northwesterly of Vermilyea Avenue, a line 100 feet northeasterly of Academy Street, a line 100 feet southeasterly of Vermilyea Avenue, and a line 100 feet southwesterly of Academy Street;
 - f. a line 100 feet northwesterly of Sherman Avenue, a line 100 feet northeasterly of Academy Street, Sherman Avenue, a line 100 feet southwesterly of West 204th Street, a line 100 feet northwesterly of Sherman Avenue, West 204th Street, Sherman Avenue, a line 100 feet southwesterly of West 207th Street, a line 100 feet southeasterly of Sherman Avenue, and Academy Street;
 - g. a line 100 feet northwesterly of Post Avenue, a line 100 feet northeasterly of West 204th Street, Post Avenue, and West 204th Street;
 - h. a line 100 feet northwesterly of Nagle Avenue, Academy Street, Nagle Avenue, and a line 100 feet southwesterly of Academy Street;
 - i. Cooper Street, a line 150 feet northeasterly of West 207th Street, a line 100 feet northwesterly of Broadway, a line 100 feet northeasterly of Isham Street, Broadway, West 213th Street, a line 100 feet southeasterly of Broadway, West 211th Street, Broadway, Isham Street, a line 100 feet southeasterly of Broadway, a line 150 feet northeasterly of West 207th Street, a line 100 feet northwesterly of Sherman Avenue, a line 100 feet southwesterly of Isham Street, Sherman Avenue, a line 150 feet northeasterly of West 207th Street, a line 150 feet northeasterly of Sherman Avenue, a line 150 feet northeasterly of Street, a line 125 feet northeasterly of West 207th Street, a line 125 feet northeasterly of Cooper Street, and a line 100 feet southeasterly of Cooper Street, and a line 100 feet southwesterly of West 207th Street, a line 100 feet southwesterly of Street, a line 100 feet southeasterly of Street, a line 100 feet southeasterly of Street, a line 100 feet southeasterly of West 207th Street, a line 100 feet southeasterly of West 207th Street, a line 100 feet southeasterly of Cooper Street, and a line 100 feet southwesterly of West 207th Street;
 - j. a line 100 feet northwesterly of Sherman Avenue, a line 175 feet northeasterly of Isham Street, Sherman Avenue, and Isham Street;
 - k. a line 100 feet northwesterly of Broadway, West 215th Street, Broadway, and a northeasterly boundary line of a Park;
 - Indian Road, West 218th Street a line 150 feet southeasterly of Indian Road, and a line 100 feet southwesterly of West 218th Street;
 - m. a line 100 feet southeasterly of Tenth Avenue, West 206th Street, a line 100 feet northwesterly of Ninth Avenue, and a line midway between West 205th Street and west 206th Street; and
 - a line 100 feet southeasterly of Tenth Avenue, a line midway between West 204th Street and West 205th Street, a line 100 feet northwesterly of Ninth Avenue, and a line midway between West 203rd Street and West 204th Street;
- establishing within a proposed R7D District a C2-4 District bounded by a line 100 feet northwesterly of Broadway, West 218th Street, Broadway, and West 215th Street;
- 33. establishing within a proposed R8 District a C2-4 District bounded by:
 - a. a line 100 feet southeasterly of Ninth Avenue, the southwesterly street line of former West 208th Street*, the U.S. Pierhead and Bulkhead Line, and West 206th Street; and
 - b. Ninth Avenue, West 205th Street, the U.S. Pierhead and Bulkhead Line, and West 204th Street;
- 34. establishing within a proposed R8A District a C2-4 District bounded by:

- a. Post Avenue, a line 100 feet northeasterly of West 207th Street, Tenth Avenue, and a line 100 feet southwesterly of West 207th Street;
- a line 100 feet southeasterly of Tenth Avenue, West 207th Street, a line 180 feet southeasterly of Tenth Avenue, a line passing through a point at angle 35 degrees to the northeasterly street line of West 207th Street distant 180 feet southeasterly (as measured along the street line) from the point of intersection of the northeasterly street line of West 207th Street and the southeasterly street line of Tenth Avenue, a line 100 feet northwesterly of Ninth Avenue, and West 206th Street;
- c. a line midway between West 205th Street and West 206th Street, a line 100 feet southeasterly of Tenth Avenue, West 203rd Street, and Tenth Avenue; and
- d. a line 100 feet northwesterly of Ninth Avenue, West 206th Street, a line 100 feet southeasterly of Ninth Avenue, West 205th Street, Ninth Avenue, and West 203rd Street;
- 35. establishing within a proposed R9A District a C2-4 District bounded by a line 100 feet northwesterly of Ninth Avenue, a line 100 feet northeasterly of 207th Street, Ninth Avenue, the southwesterly street line of former West 208th Street*, a line 100 feet southeasterly of Ninth Avenue, and West 206th Street; and
- establishing a Special Inwood District (IN) bounded by a line 125 36. feet northwesterly of Broadway, Academy Street, a line 100 feet southeasterly of Cooper Street, West 204th Street, Broadway, the northeasterly boundary line of a Park (Dyckman House Park) and its southeasterly prolongation, a line 100 feet southeasterly of Cooper Street, West 207th Street, a line 125 feet northwesterly of Broadway, a line 100 feet northeasterly of West 207th Street, a line 150 feet southeasterly of Sherman Avenue, Isham Street, Sherman Avenue, a line 300 feet northeasterly of Isham Street, a line 100 feet northwesterly of Tenth Avenue, West 213th Street, Broadway, West 215th Street, a line midway between Park Terrace East and Broadway, Wet 218th Street, Broadway, the U.S. Pierhead and Bulkhead Line, the southeasterly prolongation of a line 22 feet northeasterly of the southwesterly street line of West 218th Street, Tenth Avenue, West 207th Street, a line 180 feet southeasterly of Tenth Avenue, a line passing through a point at angle 35 degrees to the northeasterly street line of West 207th Street distant 180 feet southeasterly (as measured along the street line) from the point of intersection of the northeasterly street line of West 207th Street and the southeasterly street line of Tenth Avenue, a line 100 feet northwesterly of Ninth Avenue, a line 100 feet northeasterly of West 207th Street, Ninth Avenue, the northeasterly street line of former West 208th Street*, the U.S. Pierhead and Bulkhead Line, West 206th Street, a line 100 feet southeasterly of Ninth Avenue, West 205th Street, the U.S. Pierhead and Bulkhead Line, the centerline of former Academy Street, West 201st Street, Tenth Avenue, a line 100 feet southwesterly of West 207th Street, a line midway between Vermilyea Avenue and Broadway, a line 100 feet northeasterly of Dyckman Street, Nagle Avenue, a line 100 feet southwesterly of Dyckman Street, Broadway, and Dyckman Street;

Borough of Manhattan, Community District 12, as shown on a diagram (for illustrative purposes only) dated April 18, 2018.

*Note: West 208th Street between Ninth Avenue and the U.S. Pierhead and Bulkhead Line is proposed to be demapped under a concurrent related application (C 180073 MMM) for an amendment of the City Map.

No. 3

N 180205 ZRM

IN THE MATTER OF an application submitted by the New York City Economic Development Corporation, pursuant to Section 201 of the New York City Charter, for an amendment of the Zoning Resolution of the City of New York establishing the Special Inwood District (Article XIV, Chapter 2), and modifying related Sections, including Appendix F, for the purpose of establishing a Mandatory Inclusionary Housing area.

Matter <u>underlined</u> is new, to be added; Matter struck out is to be deleted; Matter within # # is defined in Section 12-10; * * * indicates where unchanged text appears in the Zoning Resolution

* * *

* * *

ARTICLE I - GENERAL PROVISIONS

Chapter 1 - Title, Establishments of Controls and Interpretations of Regulations

11-122 Districts established

CD 12

In order to communit the appendix nurrance of this	ct		(2) Special Purpose Districts
In order to carry out the special purposes of this in Article X, Chapter 8, the #Special Hunts Poin established.		However, such optional Quality Housing #bulk# regulations are permitted as an alternative to apply in the following Special Purpose Districts:	
Establishment of the Special Inwood District			* * *
In order to carry out the special purposes of this forth in Article XIV, Chapter 2, the #Special Inw established.	Resolution ood Distric	#Special Grand Concourse Preservation District#; #Special Inwood District#; #Special Harlem River Waterfront District#;	
Establishment of Special Limited Commercial D)istrict		* * *
In order to carry out the special purposes of this in Article VIII, Chapter 3, the #Special Limited is hereby established.			Chapter 4 - Bulk Regulations for Community Facilities in Residence Districts
* * *			24-00 APPLICABILITY, GENERAL PURPOSES AND DEFINITIONS
Chapter 2 - Construction of Language and * * *	Definition	15	24-01 Applicability of This Chapter
12-10			* * *
DEFINITIONS * * *			Special regulations applying to #large-scale community facility developments# or to #community facility uses# in #large-scale residential developments# are set forth in Article VII, Chapter 8.
Special Hunts Point District			Special regulations applying only in Special Purpose Districts are set
The "Special Hunts Point District" is a Special P designated by the letters "HP" in which special r Article X, Chapter 8, apply.			forth in Articles VIII, ÎX, X, XI, XII and, XIII <u>and XIV</u> . * * *
Special Inwood District			ARTICLE III - COMMERCIAL DISTRICT REGULATIONS
The "Special Inwood District" is a Special Purpo by the letters "IN" in which special regulations s Chapter 2, apply.	<u>se District</u> set forth in	<u>designated</u> Article XIV,	Chapter 3 - Bulk Regulations for Commercial or Community Facility Buildings in Commercial Districts 33-00
Special Limited Commercial District			APPLICABILITY, GENERAL PURPOSES AND DEFINITIONS
The "Special Limited Commercial District" is a S District designated by the letters "LC" in which forth in Article VIII, Chapter 3, apply.			33-01 Applicability of This Chapter * * *
* * * Chapter 4 – Sidewalk Cafe Regulations * * *			Special regulations applying to #large-scale residential developments#, #community facility uses# in #large-scale residential developments# or #large-scale community facility developments# are set forth in Article VII, Chapter 8.
14-44 Special Zoning Districts Where Certain Sid Permitted	lewalk Ca	fes Are	Special regulations applying only in Special Purpose Districts are set forth in Articles VIII, IX, X, XI, XII, and XIII and XIV.
* * *			
	Enclosed Sidewalk Cafe#	#Unenclosed Sidewalk Cafe#	* * * Chapter 4 - Bulk Regulations for Residential Buildings in Commercial Districts
	Sidewalk	Sidewalk	Chapter 4 - Bulk Regulations for Residential Buildings in
* * * Hudson Square District	Sidewalk Cafe# Yes	Sidewalk Cafe# Yes	Chapter 4 - Bulk Regulations for Residential Buildings in Commercial Districts 34-00 APPLICABILITY AND DEFINITIONS 34-01 Applicability of This Chapter
* * *	Sidewalk Cafe#	Sidewalk Cafe#	Chapter 4 - Bulk Regulations for Residential Buildings in Commercial Districts 34-00 APPLICABILITY AND DEFINITIONS 34-01 Applicability of This Chapter * * *
* * * Hudson Square District <u>Inwood District</u> Limited Commercial District	Sidewalk Cafe# Yes	Sidewalk Cafe# Yes	Chapter 4 - Bulk Regulations for Residential Buildings in Commercial Districts 34-00 APPLICABILITY AND DEFINITIONS 34-01 Applicability of This Chapter
* * * Hudson Square District <u>Inwood District</u> Limited Commercial District * * *	Sidewalk Cafe# Yes <u>No</u> No	Sidewalk Cafe# Yes <u>Yes</u> No ¹	Chapter 4 - Bulk Regulations for Residential Buildings in Commercial Districts 34-00 APPLICABILITY AND DEFINITIONS 34-01 Applicability of This Chapter * * * Existing #buildings or other structures# that do not comply with one or more of the applicable #bulk# regulations are #noncomplying buildings or other structures# and are subject to the regulations set forth in Article V, Chapter 4. Special regulations applying only in Special Purpose Districts are set
* * * Hudson Square District <u>Inwood District</u> Limited Commercial District * * * ARTICLE II – RESIDENCE DISTRICT REG	Sidewalk Cafe# Yes <u>No</u> No	Sidewalk Cafe# Yes <u>Yes</u> No ¹	Chapter 4 - Bulk Regulations for Residential Buildings in Commercial Districts 34-00 APPLICABILITY AND DEFINITIONS 34-01 Applicability of This Chapter *** Existing #buildings or other structures# that do not comply with one or more of the applicable #bulk# regulations are #noncomplying buildings or other structures# and are subject to the regulations set forth in Article V, Chapter 4. Special regulations applying only in Special Purpose Districts are set forth in Articles VIII, IX, X, XI, XII, and XIII and XIV.
* * * Hudson Square District <u>Inwood District</u> Limited Commercial District * * *	Sidewalk Cafe# Yes <u>No</u> No	Sidewalk Cafe# Yes <u>Yes</u> No ¹	Chapter 4 - Bulk Regulations for Residential Buildings in Manuerical Districts 34-00 APPLICABILITY AND DEFINITIONS 34-01 Applicability of This Chapter *** Existing #buildings or other structures# that do not comply with one or more of the applicable #bulk# regulations are #noncomplying buildings or other structures# and are subject to the regulations set forth in Article V, Chapter 4. Special regulations applying only in Special Purpose Districts are set forth in Articles VIII, IX, X, XII, and XIII and XIV. * * *
* * * Hudson Square District <u>Inwood District</u> Limited Commercial District * * * ARTICLE II – RESIDENCE DISTRICT REG Chapter 3 – Residential Bulk Regulations in	Sidewalk Cafe# Yes <u>No</u> No FULATION n Residen	Sidewalk Cafe# Yes <u>Yes</u> No ¹	Chapter 4 - Bulk Regulations for Residential Buildings in Commercial Districts 34-00 APPLICABILITY AND DEFINITIONS 34-01 Applicability of This Chapter *** Existing #buildings or other structures# that do not comply with one or more of the applicable #bulk# regulations are #noncomplying buildings or other structures# and are subject to the regulations set forth in Article V, Chapter 4. Special regulations applying only in Special Purpose Districts are set forth in Articles VIII, IX, X, XII, and XIII and XIV. *** Chapter 5 - Bulk Regulations for Mixed Buildings in Commercial Districts
* * * Hudson Square District <u>Inwood District</u> Limited Commercial District * * * ARTICLE II – RESIDENCE DISTRICT REG Chapter 3 – Residential Bulk Regulations in Districts 23-00 APPLICABILITY AND GENERAL PURPOS 23-01 Applicability of This Chapter	Sidewalk Cafe# Yes <u>No</u> No FULATION n Residen	Sidewalk Cafe# Yes <u>Yes</u> No ¹	Chapter 4 - Bulk Regulations for Residential Buildings in Commercial Districts 34-00 APPLICABILITY AND DEFINITIONS 34-01 Applicability of This Chapter *** Existing #buildings or other structures# that do not comply with one or more of the applicable #bulk# regulations are #noncomplying buildings or other structures# and are subject to the regulations set forth in Article V, Chapter 4. Special regulations applying only in Special Purpose Districts are set forth in Articles VIII, IX, X, XI, XII, and XIII and XIV. *** Chapter 5 - Bulk Regulations for Mixed Buildings in Commercial Districts 35-00 APPLICABILITY AND DEFINITIONS 35-01
* * * Hudson Square District <u>Inwood District</u> Limited Commercial District * * * ARTICLE II – RESIDENCE DISTRICT REG Chapter 3 – Residential Bulk Regulations in Districts 23-00 APPLICABILITY AND GENERAL PURPOS 23-01 Applicability of This Chapter * * *	Sidewalk Cafe# Yes <u>No</u> No ULATION n Residen ES	Sidewalk Cafe# Yes <u>Yes</u> No ¹	Chapter 4 - Bulk Regulations for Residential Buildings in Commercial Districts 34-00 APPLICABILITY AND DEFINITIONS 34-01 Applicability of This Chapter *** Existing #buildings or other structures# that do not comply with one or more of the applicable #bulk# regulations are #noncomplying buildings or other structures# and are subject to the regulations set forth in Article V, Chapter 4. Special regulations applying only in Special Purpose Districts are set forth in Articles VIII, IX, X, XI, XII, and XIII and XIV. *** Chapter 5 - Bulk Regulations for Mixed Buildings in Commercial Districts 35-00 APPLICABILITY AND DEFINITIONS 35-01 Applicability of This Chapter
* * * Hudson Square District Inwood District Limited Commercial District * * * ARTICLE II – RESIDENCE DISTRICT REG Chapter 3 – Residential Bulk Regulations in Districts 23-00 APPLICABILITY AND GENERAL PURPOS 23-01 Applicability of This Chapter * * * Special regulations applying to #large-scale resis or #residential uses# in #large-scale community are set forth in Article VII, Chapter 8.	Sidewalk Cafe# Yes <u>No</u> No ULATION n Residen ES dential dev facility dev	Sidewalk Cafe# Yes <u>Yes</u> No ¹ NS ace	Chapter 4 - Bulk Regulations for Residential Buildings in Commercial Districts 34-00 APPLICABILITY AND DEFINITIONS 34-01 Applicability of This Chapter *** Existing #buildings or other structures# that do not comply with one or more of the applicable #bulk# regulations are #noncomplying buildings or other structures# and are subject to the regulations set forth in Article V, Chapter 4. Special regulations applying only in Special Purpose Districts are set forth in Articles VIII, IX, X, XI, XII, and XIII and XIV. *** Chapter 5 - Bulk Regulations for Mixed Buildings in Commercial Districts 35-00 APPLICABILITY AND DEFINITIONS 35-01 Applicability of This Chapter ***
* * * Hudson Square District Inwood District Limited Commercial District * * * ARTICLE II – RESIDENCE DISTRICT REG Chapter 3 – Residential Bulk Regulations in Districts 23-00 APPLICABILITY AND GENERAL PURPOS 23-01 Applicability of This Chapter * * * Special regulations applying to #large-scale resis or #residential uses# in #large-scale community are set forth in Article VII, Chapter 8. Special regulations applying only in Special Pur forth in Articles VIII, IX, X, XI, XII and XIII and	Sidewalk Cafe# Yes <u>No</u> No FULATION n Residen ES dential dev facility dev	Sidewalk Cafe# Yes <u>Yes</u> No ¹ NS ace	Chapter 4 - Bulk Regulations for Residential Buildings in Commercial Districts 34-00 APPLICABILITY AND DEFINITIONS 34-01 Applicability of This Chapter *** Existing #buildings or other structures# that do not comply with one or more of the applicable #bulk# regulations are #noncomplying buildings or other structures# and are subject to the regulations set forth in Article V, Chapter 4. Special regulations applying only in Special Purpose Districts are set forth in Articles VIII, IX, X, XI, XII, and XIII and XIV. *** Chapter 5 - Bulk Regulations for Mixed Buildings in Commercial Districts 35-00 APPLICABILITY AND DEFINITIONS 35-01 Applicability of This Chapter *** Existing #buildings or other structures# that do not comply with one or more of the applicable #bulk# regulations are #noncomplying buildings or other structures# and are subject to the regulations set forth in Article V, Chapter 4.
* * * Hudson Square District Inwood District Limited Commercial District * * * ARTICLE II – RESIDENCE DISTRICT REG Chapter 3 – Residential Bulk Regulations is Districts 23-00 APPLICABILITY AND GENERAL PURPOS 23-01 Applicability of This Chapter * * * Special regulations applying to #large-scale resis or #residential uses# in #large-scale community are set forth in Article VII, Chapter 8. Special regulations applying only in Special Pur forth in Articles VIII, IX, X, XI, XII and XIII and * * * 23-011 Quality Housing Program	Sidewalk Cafe# Yes <u>No</u> No FULATION n Residen ES dential dev facility dev	Sidewalk Cafe# Yes <u>Yes</u> No ¹ NS ace	Chapter 4 - Bulk Regulations for Residential Buildings in Commercial Districts 34-00 APPLICABILITY AND DEFINITIONS 34-01 Applicability of This Chapter *** Existing #buildings or other structures# that do not comply with one or more of the applicable #bulk# regulations are #noncomplying buildings or other structures# and are subject to the regulations set forth in Article V, Chapter 4. Special regulations applying only in Special Purpose Districts are set forth in Articles VIII, IX, X, XI, XII, and XIII and XIV. *** Chapter 5 - Bulk Regulations for Mixed Buildings in Commercial Districts 35-00 APPLICABILITY AND DEFINITIONS 35-01 Applicability of This Chapter *** Existing #buildings or other structures# that do not comply with one or more of the applicable #bulk# regulations are #noncomplying buildings or other structures# and are subject to the regulations set forth in
* * * Hudson Square District Inwood District Limited Commercial District * * * ARTICLE II – RESIDENCE DISTRICT REG Chapter 3 – Residential Bulk Regulations in Districts 23-00 APPLICABILITY AND GENERAL PURPOS 23-01 Applicability of This Chapter * * * Special regulations applying to #large-scale resid or #residential uses# in #large-scale community are set forth in Article VII, Chapter 8. Special regulations applying only in Special Pur forth in Articles VIII, IX, X, XI, XII and XIII and * * *	Sidewalk Cafe# Yes <u>No</u> No FULATION n Residen ES dential dev facility dev pose Distri XIV.	Sidewalk Cafe# Yes Yes No ¹ NS ace	Chapter 4 - Bulk Regulations for Residential Buildings in Commercial Districts 34-00 APPLICABILITY AND DEFINITIONS 34-01 Applicability of This Chapter *** Existing #buildings or other structures# that do not comply with one or more of the applicable #bulk# regulations are #noncomplying buildings or other structures# and are subject to the regulations set forth in Article V, Chapter 4. Special regulations applying only in Special Purpose Districts are set forth in Articles VIII, IX, X, XI, XII, and XIII and XIV. *** Chapter 5 - Bulk Regulations for Mixed Buildings in Commercial Districts 35-00 APPLICABILITY AND DEFINITIONS 35-01 Applicability of This Chapter *** Existing #buildings or other structures# that do not comply with one or more of the applicable #bulk# regulations are #noncomplying buildings or other structures# and are subject to the regulations set forth in Article V, Chapter 4. Special regulations applying only in Special Purpose Districts are set forth in Articles VIII, IX, X, XI, XII, and XIII and XIV.

Special urban design regulations are set forth in this Chapter to

improve the quality of the streetscape and to promote a lively and engaging pedestrian experience along commercial streets in various neighborhoods.

The provisions of this Chapter shall apply as follows:

* * *

(c) Section 37-30, inclusive, sets forth special streetscape provisions that apply in conjunction with provisions specified in the supplemental use provisions of Article III, Chapter 2, special provisions for certain areas in Article VI, or in Special Purpose Districts in Articles VIII through XHI XIV;

ARTICLE IV – MANUFACTURING DISTRICT REGULATIONS Chapter 3 - Bulk Regulations

43-00 APPLICABILITY AND GENERAL PROVISIONS 43-01

Applicability of This Chapter

* * *

Special regulations applying to #large-scale community facility developments# are set forth in Article VII, Chapter 8.

Special regulations applying only in Special Purpose Districts are set forth in Articles VIII, IX, X, XI, XII, and XIII and XIV.

* * *

ARTICLE VI – SPECIAL REGULATIONS APPLICABLE TO CERTAIN AREAS

Chapter 2 - Special Regulations Applying in the Waterfront Area

* * *

* * *

62-10 GENERAL PROVISIONS

62-13 Applicability of District Regulations

The regulations of this Chapter shall apply in the **#Special St. George**-District# + <u>following Special Purpose Districts</u> except as specifically modified within the <u>North Waterfront Subdistrict Special Purpose</u> District provisions:

* * *

<u>#Special Inwood District#</u> <u>#Special St. George District#.</u>

62-90 WATERFRONT ACCESS PLANS

62-94

Borough of Manhattan

The following Waterfront Access Plans are hereby established within the Borough of Manhattan. All applicable provisions of Article VI, Chapter 2 remain in effect within the areas delineated by such plans, except as expressly set forth otherwise in the plans:

> <u>M-1:</u> Inwood, in the #Special Inwood District# as set forth in Section 142-60 (Inwood Waterfront Access Plan)

ARTICLE XIV - SPECIAL PURPOSE DISTRICTS

Chapter 2 - Special Inwood District

142-00

GENERAL PURPOSES

The "Special Inwood District" established in this Resolution is designed to promote and protect public health, safety and general welfare. These general goals include, among others, the following specific purposes:

- (a) to create a lively and attractive built environment that will provide amenities and services for the use and enjoyment of area residents, workers and visitors;
- (b) to encourage well-designed #development# that complements and enhances the built character of the neighborhood;
- (c) to enhance neighborhood economic diversity by broadening the range of housing choices for residents of varied incomes;
- (d) to maintain and establish physical and visual public access to and along the waterfront;
- (e) to promote the pedestrian orientation of ground floor uses in appropriate locations, and thus safeguard a traditional quality of higher density areas of the City;

- (f) to take advantage of the waterfront along the Harlem River, Sherman Creek, and the North Cove and create a public open space network;
- (g) to focus higher-density development in appropriate locations along wide, mixed-use corridors with good access to transit;
- (h) to provide flexibility of architectural design within limits established to assure adequate access of light and air to streets and public access areas, and thus encourage more attractive and economic building forms; and
- (i) to promote the most desirable use of land and development in accordance with the District Plan for the Inwood waterfront, and thus conserve and enhance the value of land and buildings, and thereby protect the City's tax revenues.

<u>142-01</u> General Provisions

The provisions of this Chapter shall apply within the #Special Inwood District#. The regulations of all other Chapters of this Resolution are applicable, except as superseded, supplemented or modified by the provisions of this Chapter. In the event of a conflict between the provisions of this Chapter and other regulations of this Resolution, the provisions of this Chapter shall control. However, in #flood zones#, in the event of a conflict between the provisions of this Chapter and the provisions of Article VI, Chapter 4 (Special Regulations Applying in Flood Hazard Areas), the provisions of Article VI, Chapter 4, shall control.

142-02

District Plan and Maps

The regulations of this Chapter are designed to implement the #Special Inwood District# Plan. The District Plan, including Map 1 (Subdistricts and Subareas) and Map 2 (Ground Floor Use and Curb Cut Regulations), is set forth in the Appendix to this Chapter and is hereby incorporated as part of this Resolution for the purpose of specifying locations where the special regulations and requirements set forth in this Chapter apply. In order to carry out the purposes and provisions of this Chapter, district maps are located in the Appendix to this Chapter and are hereby incorporated and made an integral part of this Resolution. They are incorporated for the purpose of specifying locations where special regulations and requirements, as set forth in the text of this Chapter, apply.

Map 1. Special Inwood District - Subdistricts and Subareas

- <u>Map 2. Special Inwood District Ground Floor Use and Curb</u> <u>Cut Regulations</u>
- Map 3. Waterfront Access Plan: Parcel Designation
- Map 4. Waterfront Access Plan: Public Access Areas
- Map 5. Waterfront Access Plan: Visual Corridors

<u>142-03</u> Subdistricts and Subareas

In order to carry out the provisions of this Chapter, five subdistricts are established, as follows:

Sherman Creek Subdistrict A

Tip of Manhattan Subdistrict B

Commercial "U" Subdistrict C

Upland Area Subdistrict D

Infrastructure Zone Subdistrict E

In each of these subdistricts, certain special regulations apply which do not apply within the remainder of the #Special Inwood District#. Within certain subdistricts, subareas are established, as follows:

Within Sherman Creek Subdistrict A:

Subarea A1	
Subarea A2	
Subarea A3	

Within Tip of Manhattan Subdistrict B:

Subarea	B1
Subarea	B2
Subarea	B3
Subarea	B4

<u>The location and boundaries of subdistricts and subareas are outlined</u> on Map 1 (Special Inwood District - Subdistricts and Subareas) in the <u>Appendix to this Chapter.</u>

<u>142-04</u> Applicability

<u>142-041</u>

Applicability of the Quality Housing Program

In the #Special Inwood District#, any #buildings# containing #residences#, or any #building# containing #long-term care facilities# or philanthropic or non-profit institutions with sleeping accommodations, shall be #developed# or #enlarged# in accordance with the Quality Housing Program and the regulations of Article II. Chapter 8 shall apply. The #bulk# regulations of this Chapter shall be considered the applicable #bulk# regulations for #Quality Housing buildings#.

142-042

Applicability of the Inclusionary Housing Program

For the purposes of applying the Inclusionary Housing Program provisions set forth in Section 23-154 and 23-90, #Mandatory Inclusionary Housing areas# within the #Special Inwood District# are shown in APPENDIX F of this Resolution.

142-05

Modification of Use and Bulk Regulations for Zoning Lots Fronting on Former West 208th Street

Where the #lot line# of a #zoning lot# coincides with the former boundary of West 208th Street, as shown on Map 1 in the Appendix to this Chapter, such #lot line# shall be considered a #street line# for the purpose of applying all #use# and #bulk# regulations of this Resolution.

<u>142-06</u>

Development over a Street in Subarea A1

In Subarea A1, as shown on Map 1 (Special Inwood District – Subdistricts and Subareas) in the Appendix to this Chapter, when a volume above a #street#, or portion thereof, has been eliminated, discontinuedor closed, such volume may, at the option of an owner of a #zoning lot# adjoining such volume, be considered part of the adjoining #zoning lot#, and a #development# or #enlargement# may be located within such volume that is part of or connected to a #building# on the adjoining #zoning lot# utilizing #floor area# generated by the adjoining #zoning lot#, provided that the #street# below the volume is provided with lighting in accordance with Department of Transportation standards. In no event shall such volume contribute to the amount of #lot area# of any #zoning lot# for the purposes of generating #floor area#.

<u>142-07</u>

Shoreline boundary

For the purposes of this Chapter, the #shoreline# shall be as shown on a survey available on the Department of City Planning website

<u>142-10</u> SPECIAL USE REGULATIONS

The underlying #use# regulations are modified by the provisions of this Section, inclusive.

<u>142-11</u> Permitted Uses

<u>#Physical culture or health establishments# shall be permitted asof-right in C2-4, C4-4D, C4-5D, C6-2, M1-4 and M1-5 Districts. For the purposes of applying the underlying regulations to such #use#, a #physical culture or health establishment# shall be considered a Use Group 9 #use# and shall be within parking requirement category B.</u>

In Subarea B1, as shown on Map 1 (Special Inwood District – Subdistricts and Subareas) in the Appendix to this Chapter, commercial or public utility vehicle storage, open or enclosed, including #accessory# motor fuel pumps, as listed in Use Group 16C, shall be a permitted #use#.

In Subareas B2 and B3, as shown on Map 1, all #uses# listed in Use Groups 3 and 4 shall be permitted #uses#, and Use Group 6A food stores, including supermarkets, grocery stores, or delicatessen stores, shall not be limited to #floor area# per establishment.

<u>142-112</u>

Special provisions for transient hotels

The #development# or #enlargement# of a #building# containing a #transient hotel#, as listed in Section 32-14 (Use Group 5), or the #conversion# or change of #use# within an existing #building# to a #transient hotel#, shall only be allowed in C2 Districts, subject to the locational criteria set forth in the double-asterisked footnote of Use Group 5 in Section 32-14, and in C4, C6 or M1 Districts:

- (a) upon certification by the Chairperson of the City Planning Commission to the Commissioner of Buildings that the residential development goal, as set forth in this Section, has been met, or
- (b) where such residential development goal has not been met, by special permit by the City Planning Commission. To permit such a #transient hotel#, the Commission shall find that:
 - (1) sufficient sites are available in the area to meet the residential development goal; or
 - (2) a harmonious mix of #residential# and non-#residential# uses has been established in the area, and the #transient hotel# is consistent with the character of the surrounding area.

The Commission may prescribe additional conditions and safeguards to minimize adverse effects on the character of the surrounding area.

For the purpose of applying the provisions of this Section, the residential development goal shall be met when at least 3,860 #dwelling units# within the #Special Inwood District# have received temporary or final certificates of occupancy subsequent to [date of adoption].

142-113

Regulations for manufacturing uses in Subareas B2 and B3

In Subareas B2 and B3, as shown on Map 1 (Special Inwood District – Subdistricts and Subareas) in the Appendix to this Chapter, the #manufacturing uses# permitted in M1 Districts shall be subject to the modifications set forth in Section 123-22 (Modification of Use Groups 16, 17 and 18), inclusive.

<u>142-12</u>

Location of Uses

In C2 Districts mapped within R7 or R8 Districts, for #buildings# constructed after [date of adoption], the underlying provisions of Section 32-421 (Limitation on floors occupied by commercial uses) shall be modified to permit #commercial uses# listed in Use Groups 6, 7, 8, 9 or 14 on the second #story# of a #building# occupied on one or more of its upper #stories# by #residential uses# or by #community facility_ uses#, and provided no #commercial uses# are located directly over any #dwelling units#.

In C4 or C6 Districts, the underlying provisions of Section 32-422 (Location of floors occupied by commercial uses) shall be modified for #mixed buildings# to permit #dwelling units# on the same #story# as a #commercial use# provided no access exists between such #uses# at any level containing #dwelling units#, and provided no #commercial uses# are located directly over any #dwelling units#. However, such #commercial uses# may be located over #dwelling units# by authorization of the City Planning Commission upon a finding that sufficient separation of #residential uses# from #commercial uses# exists within the #building#.

In Subareas A1, B2 and B3, as shown on Map 1 (Special Inwood District – Subdistricts and Subareas) in the Appendix to this Chapter, no #uses# listed in Use Group 6A, 6C or 10A shall be permitted above the ground floor level.

142-13

Enclosure Requirements in Subdistrict E

In Subdistrict E, #commercial# and #manufacturing# activities and storage #uses# shall not be subject to the provisions of Section 42-41 (Enclosure of Commercial and Manufacturing Activities) or Section 42-42 (Enclosure or Screening of Storage).

<u>142-14</u> <u>Ground Floor Level Requirements</u>

For the purposes of applying the special #ground floor level# streetscape provisions set forth in Section 37-30 to this Chapter, any portion of a #ground floor level street# frontage along #streets# designated on Map 2 (Ground Floor Use and Curb Cut Regulations) in the Appendix to this Chapter shall be considered #primary street frontages#, and shall consist of Type 1 and Type 2 #primary street frontages#. A #ground floor level street# frontage along any other #street# shall be considered a #secondary street frontage#. For the purposes of this Section, defined terms shall include those in Sections 12-10 and 37-311.

The provisions of this Section shall apply to #developments# or #ground floor level enlargements#.

- (a) Along #primary street frontages#
 - (1) Type 1 #primary street frontages#

For #buildings#, or portions thereof, with Type 1 #primary street frontage#, #uses# on the #ground floor level#, to the minimum depth set forth in Section 37-32 (Ground Floor Depth Requirements for Certain Uses), shall be limited to non-#residential uses#, except for Type 1 lobbies and entrances and exits to #accessory# parking spaces provided in accordance with the applicable provisions of Section 37-33 (Maximum Width of Certain Uses). Group parking facilities located on the #ground floor level# shall be wrapped by #floor area# in accordance with the provisions of paragraph (a) of Section 37-35 (Parking Wrap and Screening Requirements). #Ground floor level street walls# shall be glazed in accordance with the provisions set forth in Section 37-34 (Minimum Transparency_ Requirements), except that in M1 Districts in Subdistrict B, where the #ground floor level# is occupied by #uses# in Use Groups 16, 17 or 18, up to 50 percent of the #ground floor level street wall# width may be exempt from such regulations.

(2) <u>Type 2 #primary street frontages#</u>

For #buildings#, or portions thereof, with Type 2 #primary street frontage#, all #uses# permitted by the underlying district shall be permitted on the #ground floor level#, provided that group parking facilities located on the #ground floor level# shall be wrapped by #floor area# in accordance with the provisions of paragraph (a) of Section 37-35.

However, in Subarea A1 or B1, as shown on Map 1, for #buildings# containing predominantly commercial or public utility vehicle storage, including #accessory# fuel pumps, as listed in Use Group 16C, the screening provisions of Paragraph (b) of Section 37-35 may be utilized as an alternative to such wrapping requirement and any transparency requirements need not apply.

(b) Along #secondary street frontages#

For #buildings#, or portions thereof, with #secondary street frontage#, all #uses# permitted by the underlying district shall be permitted on the #ground floor level#, provided that any off-street parking spaces on the #ground floor level# shall be wrapped or screened in accordance with Section 37-35. Entrances and exits to accessory parking facilities shall be subject to the provisions of Paragraph (b) of Section 37-33.

(c) For blank walls

In #Commercial Districts# or #Manufacturing Districts#, any #street wall# width exceeding 50 feet with no transparent elements on the #ground floor level# shall provide planting or wall treatment in accordance with the provisions of Section 142-141 (Special Streetscape Provisions for Blank Walls).

The level of the finished floor of such ground floor shall be located not higher than five feet above nor lower than five feet below the as-built level of the adjoining #street#.

In C4-5D Districts, and in C2 Districts mapped within R7D Districts, the provisions of Section 32-434 (Ground floor use in C4-5D and C6-3D Districts and in certain C2 Districts) shall not apply. In lieu thereof, the provisions of this Section shall apply.

<u>142-141</u>

Special Streetscape Provisions for Blank Walls

Where visual mitigation elements are required on a blank wall along the #ground floor level street wall#, pursuant to the provisions of Section 142-14 (Ground Floor Level Requirements), at least 75 percent of the linear footage of any such blank wall shall be treated by any of the following visual mitigation elements, or both.

(a) Planting

When planting is provided as a visual mitigation element, any combination of perennials, annuals, decorative grasses or shrubs shall be provided in planting beds, raised planting beds or planter boxes in front of the #street wall#. Each foot in width of a planting bed, raised planting bed or planter box, as measured parallel to the #street wall#, shall satisfy one linear foot of frontage mitigation requirement. Such planting bed shall extend to a depth of at least three feet, inclusive of any structure containing the planted material. Any individual planted area shall have a width of at least five feet, and the height of such planting, inclusive of any structure containing the planted materials, shall be at least three feet.

At least 25 percent of such #street wall# width shall be planted in accordance with the provisions of this paragraph.

(b) Wall treatment

When a wall treatment is provided as a visual mitigation element, permitted signs, graphic or sculptural art, rustication, decorative screening or latticework, or living plant material, shall be provided along the #street wall#. Each linear foot of wall treatment shall constitute one linear foot of frontage mitigation requirement. Such wall treatment shall extend to a height of at least 10 feet, as measured from the level of the adjoining sidewalk or grade, and have a minimum width of 10 feet, as measured parallel to the #street wall#.

<u>142-20</u>

SPECIAL FLOOR AREA REGULATIONS

The underlying #floor area# regulations are modified by the provisions of this Section, inclusive.

<u>142-21</u>

Floor Area Regulations on Waterfront Blocks

On #waterfront blocks#, the provisions of Section 62-31 (Bulk Computations on Waterfront Zoning Lots) shall be modified so that #lot area# that is seaward of the #shoreline# shall not be included for the purpose of determining allowable #floor area# or to satisfy any other #bulk# regulation.

<u>142-22</u>

Floor Area Regulations in Subareas A2, A3 and B1

<u>In Subareas A2, A3 and B1, as shown on Map 1 (Special Inwood District</u> – <u>Subdistricts and Subareas</u>) in the Appendix to this Chapter, the #floor area# regulations shall be modified as follows:

For #zoning lots# without a #shoreline#, or for #zoning lots# with a #shoreline# length of 100 feet or less, the maximum #residential floor area ratio# shall be 4.6. For #zoning lots# with a #shoreline# length of more than 100 feet, the maximum #residential floor area ratio# shall be as set forth in Paragraph (d) of Section 23-154 (Inclusionary Housing) for the particular district.

For #zoning lots# that are divided by zoning district boundary lines, #floor area# may be distributed within a #zoning lot# without regard to zoning district boundary lines. #Accessory# parking located below a height of 33 feet shall be exempt

from the definition of #floor area#.

<u>142-23</u>

Floor Area Regulations in Subarea B2 and B3

In Subarea B2, as shown on Map 1 (Special Inwood District – Subdistricts and Subareas) in the Appendix to this Chapter, all permitted #uses# shall have a permitted #floor area ratio# of 2.0. In Subarea B3, as shown on Map 1, the base #floor area ratio# shall be 5.0, and may be increased only in accordance with the provisions of this Section.

The Chairperson of the City Planning Commission shall allow, by certification, a transfer of #floor area# from a #zoning lot# located in Subarea B2 to a #zoning lot# located in Subarea B3 provided that the provisions of this Section are met. For the purpose of this Section, a "granting lot" shall mean a #zoning lot# within Subarea B2 that transfers #floor area#, pursuant to this Section, and a "receiving lot" shall mean a #zoning lot# within Subarea B3 that receives additional #floor area#, pursuant to this Section.

Such certification for a transfer of #floor area# shall be subject to the following conditions:

- (a) the maximum amount of #floor area# that may be transferred from a granting lot shall be based on a #floor area ratio# of 2.0, less the total #floor area# of all existing #buildings# on the granting lot and any previously transferred #floor area#;
- (b) each transfer, once completed, shall irrevocably reduce the amount of #floor area# that may be #developed# or #enlarged# on the granting lot by the amount of #floor area# transferred;
- (c) for #developments# or #enlargements#, which in the aggregate for both the granting lot and the receiving lot, involve an increase in the #floor area# of more than 20,000 square feet of the amount existing on [date of adoption], a waterfront certification, pursuant to Section 62-811 (Waterfront public access and visual corridors) has been granted; and
- (d) prior to the issuance of a building permit, as set forth in this Section, the owners of the granting lot and the receiving lot shall submit to the Chairperson a copy of the transfer instrument legally sufficient in both form and content to effect such a transfer. Notice of the restrictions upon further #development# or #enlargement# of the granting lot and the receiving lot shall be filed by the owners of the respective lots in the Office of the Register of the City of New York (County of New York). Proof of recordation shall be submitted to the Chairperson.

Both the transfer instrument and the notices of restrictions shall specify the total amount of #floor area# transferred and shall specify, by #block# and lot and numbers, the granting lot and the receiving lot that are a party to such transfer.

An application filed with the Chairperson for certification, pursuant to this Section shall be made jointly by the owners of the granting lot and the receiving lot, and shall include site plans and zoning calculations for the granting lot and receiving lot showing the additional #floor area# associated with the transfer, and any such other information as may be required by the Chairperson.

The Chairperson shall certify to the Department of Buildings that a #development# is in compliance with the provisions of this Section only after the transfer instrument and notice of restrictions. required by this Section have been executed and recorded with proof of recordation provided to the Chairperson. Such certification shall be a precondition to the filing for or issuing of any building permit allowing more than the basic maximum #floor area ratio# for such #development#.

A separate application shall be filed for each transfer of #floor area# to any #zoning lot#, pursuant to this Section.

142-30 SPECIAL YARD REGULATIONS

The underlying #yard# regulations are modified by the provisions of this Section.

In Subareas A1 and B3, as shown on Map 1 (Special Inwood District – Subdistricts and Subareas) in the Appendix to this Chapter, no #rear yard equivalents# are required for #through lots# or #through lot# portions of a #zoning lot#.

In Subdistrict D, no #rear yard# is required along any portion of a #rear lot line# that is coincident with a #lot line# of the rail yard for the Metropolitan Transportation Authority located east of Tenth Avenue between West 207th Street and West 215th Street.

A #waterfront yard#, as defined in Section 62-11 (Definitions), shall be provided on any portion of a #zoning lot#, located within 40 feet of the #shoreline#. Any other #yard# regulations shall be inapplicable within such portion of a #zoning lot#.

142-40

SPECIAL HEIGHT AND SETBACK REGULATIONS

In Subareas A1, B2 and in Subdistrict E, as shown on Map 1 (Special Inwood District – Subdistricts and Subareas) in the Appendix to this Chapter, the height and setback regulations of the underlying districts shall apply.

In Subareas A2, A3, B1, B3 and B4, the height and setback regulations of Sections 142-41 through 142-47 shall apply, and all heights shall be measured from the #base plane#.

In Subdistricts C and D, the height and setback regulations of the underlying districts are modified by Sections 142-48 (Special Regulations for Certain Sites in Subdistrict C) and 142-49 (Height and Setback for Certain Sites in Subdistricts C and D), as applicable.

142-41

Permitted Obstructions in Subareas A2, A3, B1, B3 and B4

In Subareas A2, A3, B1, B3 and B4, as shown on Map 1 (Special Inwood District – Subdistricts and Subareas) in the Appendix to this Chapter, the provisions of Section 33-42 (Permitted Obstructions) shall apply to all #buildings#. In addition, along all #street# frontages, dormers may penetrate a maximum base height in accordance with the provisions of Paragraph (c)(1) of Section 23-621 (Permitted obstructions in certain districts), and balconies shall be permitted in conjunction with #residential uses# as set forth in Section 23-132 (Balconies in R6 through R10 Districts).

<u>142-42</u>

Height and Setback for Zoning Lots in Subareas A2, A3 and B1 With 100 Feet or Less of Shoreline

In Subareas A2, A3 and B1, as shown on Map 1 (Special Inwood District – Subdistricts and Subareas) in the Appendix to this Chapter, for #zoning lots# that do not have a #shoreline# or that have a #shoreline# with a length of 100 feet or less, the height and setback regulations for R7A Districts set forth in Sections 23-662 (Maximum height of buildings and setback regulations) and 23-664 (Modified height and setback regulations for certain Inclusionary Housing buildings or affordable independent residences for seniors), as applicable, shall apply.

The #street wall# location requirements of Paragraph (b) of Section 35-651 shall apply to #street# frontages along and within 50 feet of Ninth Avenue, and the #street wall# requirements of Paragraphs (a)(1) and (2) of Section 35-651 shall apply along all other #street# frontages of the #zoning lot#. The #street wall# articulation provisions of Paragraph (e) of Section 35-651 shall apply along all #street# frontages.

<u>142-43</u>

Height and Setback for Zoning Lots in Subarea A2 With More Than 100 Feet of Shoreline

In Subarea A2, as shown on Map 1 (Special Inwood District – Subdistricts and Subareas) in the Appendix to this Chapter, for #zoning lots# that have a #shoreline# with a length of more than 100 feet, the following height and setback regulations shall apply:

(a) #Street wall# location

The #street wall# location requirements of paragraph (b) of Section 35-651 shall apply to #street# frontages along and within 50 feet of Ninth Avenue, and the #street wall# requirements of Paragraphs (a)(1) and (2) of Section 35-651 shall apply along all other #street# frontages of the #zoning lot#. For the purposes of applying such regulations, all #street walls# shall extend to at least the minimum base height set forth in Paragraph (b) of this Section, or the height of the #building#, whichever is less. The #street wall# articulation provisions of Paragraph (e) of Section 35-651 shall apply along all #street# frontages.

(b) Base height and setbacks

The minimum base height shall be 60 feet on all #street#_ frontages. Within R9A Districts, or C1 or C2 Districts mapped within R9A Districts, the maximum base height shall be 105_ feet. Within R8 Districts, or C1 or C2 Districts mapped within R8 Districts, the maximum base height before setback shall be 105 feet if the #building's# maximum overall height does not exceed 155 feet, or 85 feet if a #building# is developed with a tower in accordance with the regulations of Paragraph (e) of this Section.

At a height not lower than the minimum base height nor higher than the maximum base height specified for the applicable district, a setback with a minimum depth of 10 feet shall be provided from the #street wall# of the base. The provisions of Paragraphs (c)(2) through (c)(4) of Section 23-662 (Maximum height of buildings and setback regulations) shall apply to such setbacks.

(c) Within 70 feet of the #shoreline#

Within 70 feet of the #shoreline#, the height of a #building# along 30 percent of the length of a #zoning lot#, as measured parallel to Ninth Avenue, shall be limited to a maximum height of 30 feet, and the height along the remaining 70 percent may rise to a maximum height of 85 feet.

(d) Maximum #building# height

The maximum #building# height shall be 155 feet, except where towers are provided in accordance with Paragraph (e) of this Section.

(e) Optional tower regulations

For #zoning lots# that have a #lot area# of more than one acre, a "tower" shall be permitted above a height of 125 feet, provided that:

- (1) the gross area of any #story# shall not exceed 9,000 square feet, except that any dormers provided within the setback area shall not be included in such gross area;
- (2) the gross area of any #story# above 205 feet shall not exceed 90 percent of the gross area of the highest #story# that is located entirely below a height of 205 feet;
- (3) no portion of such tower shall be located within 80 feet of the #shoreline#;
- (4) the width of such tower shall not exceed 100 feet, as measured parallel to Ninth Avenue. Such width shall be measured in plan and shall include the total width of the combined #lot coverage# of all #stories# above 125 feet; and
- (5) The maximum height of such tower shall not exceed 245 feet.

#Zoning lots# with a #lot area# in excess of 1.5 acres may contain a second tower, provided that the heights of the two towers differ by at least 50 feet from each other, and provided that the combined width of the towers does not exceed 140 feet, as measured parallel to Ninth Avenue. Such width shall be measured in plan and shall include the total width of the combined #lot coverage# of all #stories# above 125 feet.

<u>142-44</u>

Height and Setback for Zoning Lots in Subarea A3 With More Than 100 Feet of Shoreline

In Subarea A3, as shown on Map 1 (Special Inwood District – Subdistricts and Subareas) in the Appendix to this Chapter, for #zoning lots# that have a #shoreline# with a length of more than 100 feet, the height and setback regulations of this Section shall apply:

(a) Base along West 207th Street and Ninth Avenue

Along the West 207th Street and Ninth Avenue frontages, all #buildings# shall have a minimum base height of 60 feet, or the height of the #building#, whichever is less, and a maximum base height of 105 feet. The #street wall# location requirements of Paragraph (a)(1) and (2) of Section 35-651 shall apply along both #streets#. The boundary of any easement required for a #street# or sidewalk widening, pursuant to Section 142-64 shall be considered the #street line# for the purpose of this Section.

At a height not lower than the minimum base height nor higher than the maximum base height, a setback with a minimum depth of 10 feet shall be provided from the #street wall# of the base. The provisions of Paragraphs (c)(2) through (c)(4) of Section 23-662 (Maximum height of buildings and setback regulations) shall apply to such setbacks. shall be 85 feet.

(b) Within 70 feet of the #shoreline# Within 70 feet of the #shoreline#, the maximum #building# height

(c) Within 30 feet of former West 208th Street

Within 30 feet of Former West 208th Street, as shown on Map 1 in the Appendix to this Chapter, the height of a #building# along 30 percent of the length of a #zoning lot#, as measured along the former extent of West 208th Street, shall not exceed 30 feet, and the height of the remaining 70 percent may rise to a maximum height of 85 feet.

(d) Maximum #building# height

Within the portion of the #zoning lot# that is beyond 100 feet of West 207th Street, the maximum #building# height shall be limited to 145 feet. Within the portion of the #zoning lot# that is within 100 feet of West 207th Street, the maximum #building# height shall be 175 feet, except where towers are provided in accordance with Paragraph (e) of this Section.

(e) Optional tower regulations

For #zoning lots# that have a #lot area# of more than one acre, a "tower" shall be permitted above a height of 175 feet, provided that:

- (1) the gross area of any #story# shall not exceed 10,000 square feet, except that any dormers provided within the setback area shall not be included in such gross area;
- (2) the gross area of any #story# above 255 feet shall not exceed 90 percent of the gross area of the highest #story# that is located entirely below a height of 255 feet; and
- (3) The maximum height of such tower shall not exceed 295 feet.

<u>142-45</u> <u>Height and Setback for Zoning Lots in Subarea B1 With More</u> <u>Than 100 Feet of Shoreline</u>

In Subarea B1, as shown on Map 1 (Special Inwood District – Subdistricts and Subareas) in the Appendix to this Chapter, for #zoning lots# that have a #shoreline# with a length of more than 100 feet, the height and setback regulations of Section 142-43 (Height and Setback for Sites in Subarea A2 With More Than 100 Feet of Shoreline) shall apply, except that Paragraph (e) of such Section shall be modified to allow the gross area of any #story# in a tower to be up to 10,000 square feet and to rise to a height of 265 feet, provided that the gross area of any #story# above 225 feet shall not exceed 90 percent of the gross area of the highest #story# that is located entirely below 225 feet. All #visual corridors# established by Section 142-60 (INWOOD WATERFRONT ACCESS PLAN) shall be treated as a #street line# for the purposes of applying all height and setback regulations.

<u>142-46</u>

Height and Setback in Subarea B3

In Subarea B3, as shown on Map 1 (Special Inwood District – Subdistricts and Subareas) in the Appendix to this Chapter, the maximum #building# height shall be 125 feet within 10 feet of a #street line#. Beyond 10 feet of a #street line#, the maximum #building# height shall be 265 feet.

142-47

Height and Setback in Subarea B4

In Subarea B4, as shown on Map 1 (Special Inwood District – Subdistricts and Subareas) in the Appendix to this Chapter, the height of a #building# within 10 feet of a #street line# shall not exceed 125 feet. Portions of #buildings# located beyond 10 feet of a #street line# may rise to a maximum height of 210 feet. Any #development# or #enlargement# with frontage on West 218th Street must provide a sidewalk widening with a minimum depth of five feet along such frontage. The boundary of such sidewalk widening shall be considered the #street line# for the purpose of this Section.

<u>142-48</u>

Special Regulations for Certain Sites in Subdistrict C

In Subdistrict C, as shown on Map 1 (Special Inwood District – Subdistricts and Subareas) in the Appendix to this Chapter, for #zoning lots# which share a #side lot line# with an adjacent #zoning lot# that is #developed# with a #building# constructed prior to December 15, 1961 that contains #residences# with #legally required windows# facing and located within 15 feet of, the shared #side lot line#, the underlying height and setback provisions shall be modified by the provisions of this Section.

The #street wall# location provisions of Paragraph (b)(1) of Section 35-651 shall apply except that where an adjoining #zoning lot# contains #residences# with #legally required windows# facing and within 15 feet of a shared #side lot line#, the #street wall# of a #building# need not extend along the entire #street# frontage of such a #zoning lot# if an open area is provided above the level of the first #story# or a height of 15 feet, whichever is lower, along the entire shared #side lot line#. Where such an open area is provided, the #street# frontage of such open area may be excluded for the purpose of applying the #street wall# location provisions of Paragraph (b)(2) of Section 35-651.

In addition, where an open area with a depth of at least 15 feet, as measured perpendicular from the shared #side lot line#, and is provided in the form of a recess, #court# or other open area is provided along shared #side lot line#, and such open area is provided adjacent to all portions of a #building# on an adjoining #zoning lot# that contain #legally required windows# facing and located within 15 feet of the shared #side lot line#, the maximum height for the #building# set forth in Section 23-662, 23-664, 35-652 or 35-654, as applicable, may be increased by 10 feet; and the maximum number of #stories#, if applicable, may be increased by one.

#Zoning lots# may apply the regulations of this Section along multiple #side lot lines# where applicable, but in no case shall the permitted #building# height be increased by more than one #story# or 10 feet, whichever is lower.

<u>142-49</u>

Height and Setback for Certain Zoning Lots in Subdistricts C and D

In Subdistrict D, as shown on Map 1 (Special Inwood District – Subdistricts and Subareas) in the Appendix to this Chapter, for portions of #zoning lots# that are located within 30 feet of West 201st Street, the underlying height and setback regulations of Section 23-66 (Height and Setback Requirements for Quality Housing Buildings) shall be modified to limit maximum #building# height to 85 feet.

<u>In Subdistricts C and D, for portions of #zoning lots# located within</u> <u>100 feet of a #street# that contains an elevated rail line, the underlying</u> <u>height and setback regulations shall be modified as follows:</u>

- (a) the minimum required base height shall be 25 feet;
- (b) the maximum permitted #building# height shall be 165 feet and the maximum number of #stories# shall be 16; and
- (c) along the frontage of a #street# that contains an elevated rail line, the #street wall# location regulations of paragraph (a)(1) of Section 35-651 shall apply.

<u>142-50</u>

SPECIAL OFF-STREET PARKING AND LOADING REGULATIONS

The underlying off-street parking and loading regulations are modified by the provisions of this Section, inclusive.

<u>142-51</u>

Required Accessory Parking Spaces for Residences

The requirements of Sections 25-23 (Requirements Where Group Parking Facilities Are Provided) are modified to require #accessory residential# off-street parking spaces for a minimum of 20 percent of new #residences#, The number of #accessory# off-street parking spaces required may be reduced or waived as set forth in the underlying district regulations.

142-52

Required Accessory Parking Spaces for Commercial or Community Facility Uses in Certain Districts

<u>No #accessory# parking is required for new #commercial# or #community</u> <u>facility uses# in #mixed buildings# in C2-4, C4-4D, or C4-5D Districts.</u>

142-53

Public Use of Accessory Parking

All required or permitted #accessory# off-street parking spaces may be made available for public use. However, any such space shall be made available to the occupant of a #residence# to which it is #accessory# within 30 days after written request for such space is made to the landlord.

142-54

Accessory Parking on a Roof in Subarea A1

In Subarea A1, the underlying off-street parking regulations of Section 44-11 (General Provisions) are modified to permit #accessory# parking to be located on the roof of any #story# of a #building#.

<u>142-55</u>

Curb Cuts

For #zoning lots# with frontage along both a #street# specified as a Type 1 or Type 2 primary street on Map 2 (Ground Floor Use and Curb Cut Regulations) in the Appendix to this Chapter, and along a frontage that is not specified on Map 2, no curb cuts accessing off-street parking facilities or loading berths shall be permitted for along the primary street frontage.

42-60 INWOOD WATERFRONT ACCESS PLAN

The provisions of Article VI, Chapter 2, (Special Regulations Applying in the Waterfront Area), shall apply, except as superseded, supplemented or modified by the provisions of this Section, inclusive.

Map 3 (Waterfront Access Plan: Parcel Designation), Map 4 (Waterfront Access Plan: Public Access Areas), and Map 5 (Waterfront Access Plan: Visual Corridors) in the Appendix to this Chapter show the boundaries of the area comprising the Inwood Waterfront Access Plan, boundaries of parcels within the Plan, and the location of certain features mandated or permitted by the Plan.

The Plan has been divided into parcels consisting of tax blocks and lots and other lands as established on [date of adoption], as follows:

Parcel 1:	block 2215, lots 877 and 885; and block 2197, lots 67,
	<u>71, 74 and 174</u>
Parcel 2/3:	block 2197, lot 47 and 75
Parcel 4:	block 2188, lot 1
Parcel 5	block 2187 lots 1 5 7 and 20

block 2187, lots 1, 5, 7 and 20 block 2185, lots 25, 36 and 51 block 2185, lots 1 and 10 'arcel 5 Parcel 6:

Parcel 7:

Parcel 8 block 2184, lots 20 and 40

Within the #Special Inwood District#, the parcels of land designated in this Section need not be contiguous for the area to be considered to be a Waterfront Access Plan, pursuant to Section 62-911.

For the purposes of this Section, inclusive, defined terms shall include those listed in Section 12-10 (DEFINITIONS) and Section 62-11 (Definitions).

142-61

Lot area and waterfront public access area requirements

For the purposes of determining requirements for #waterfront public access areas#, #lot area# shall not include any portion of a #zoning# lot that is seaward of the #shoreline. For the purposes of determining the applicability of #waterfront public access area# requirements, pursuant to Section 62-52, all #zoning lots# with portions located within 40 feet of the #shoreline# shall be considered #waterfront zoning lots#.

On Parcel 1, as shown on Map 3 (Waterfront Access Plan: Parcel Designation) in the Appendix to this Chapter, for the purposes of calculating the total #waterfront public access area# requirements on a "granting lot," as described in Section 142-23 (Floor Regulations in Subarea B2 and B3), #lot area# shall be the combined #lot area# of all "granting lots" and all "receiving lots."

142-62

Tip of Manhattan, Subdistrict B

In Tip of Manhattan Subdistrict B, for Parcels 1, 2 & 3, as shown on Map 3 (Waterfront Access Plan: Parcel Designation) in the Appendix to this Chapter, the following regulations shall apply.

Applicability of #waterfront public access area requirements# to (a) Use Group 16

In Subarea B1, as shown on Map 1, #developments# of #buildings# containing exclusively commercial or public utility vehicle storage, including #accessory# fuel pumps, as listed in <u>Use Group 16C, shall be exempted from #waterfront public access</u> area# requirements#

- #Shore public walkways# <u>(b)</u>
 - the minimum width of a #shore public walkway# set forth in (1)Section 62-53 (Shore Public Walkways) shall be reduced to 20 feet:
 - (2)the minimum width of the screening buffer shall be five feet;
 - on Parcel 1, no #shore public walkway# shall be required. <u>(3)</u>
- **#Upland connections#** (c)

On Parcel 2/3, #upland connections# shall be provided along the shared boundary between Parcels 1 and Parcel 2/3, and within 100 feet south of the prolongation of the southerly #street line# of West 219th Street.

- <u>(d)</u> #Supplemental public access areas#
 - on Parcel 1, #supplemental public access area# shall be (1)of Parcels 1 and 2 to the south, and the stabilized shore to the east. Section 62-571 (Location and area requirements for supplemental public access areas) shall not apply to such #supplemental public access area#;
 - on Parcel 2/3, #supplemental public access area# shall be located at the intersection of the #upland connection# and the #shore public walkway#. Section 62-571 shall be modified to allow the longest side of such #supplemental public access area# to adjoin the #upland connection# provided that the (2)

maximum depth measured perpendicular to the #upland connection# does not exceed 1.5 times the width measured parallel to the #upland connection#.

<u>(e)</u> #Visual corridors#

#Visual corridors# shall be provided at three locations as shown on Map 5 (Waterfront Access Plan: Visual Corridors) in the Appendix to this Chapter:

- within the prolongation of the #street lines# of West 220th (1)Street;
- within the prolongation of the #street lines# of Ninth Avenue; (2)
- <u>(3)</u> within the area between the prolongation of the centerline of West 218th Street and a line parallel to and 50 feet north of such centerline. In the event that such #visual corridor abuts# an open area with a minimum depth of 20 feet along the entire length of such #visual corridor#, and an easement for such open area has been recorded against the property, the minimum dimension of a #visual corridor# set forth in 62-512 (Dimensions of visual corridors) may be reduced to 30 feet.

142-63

<u>Sherman Creek Subdistrict A</u>

In the Sherman Creek Subdistrict A, Parcels 4, 5, 6, 7 and 8, as shown on Map 3 (Waterfront Access Plan: Parcel Designation) in the Appendix to this Chapter, the following regulations shall apply.

- #Shore public walkways# (a)
 - (1)#Waterfront zoning lots# that have a #shoreline# measuring more than 100 feet shall provide a #shore public walkway# as required by Section 62-53 (Requirements for Shore Public Walkways).
 - (2)#Zoning lots# within or partially within 40 feet of the #shoreline# that do not #abut# the #shoreline#, or that contain a #shoreline# measuring 100 feet or less shall provide either:
 - a #shore public walkway#, located partly on the #zoning (i) lot# and partly on an adjoining #waterfront zoning lot#; or
 - a #shore public walkway# on any portion of the #zoning (ii) lot# within 40 feet of the #shoreline#. Such #shore public walkway# shall have a minimum width of 14 feet, and its pedestrian circulation path shall connect to and provide access from adjoining public #streets#, parks or public places. Such #shore public walkway# shall extend beyond 40 feet of the #shoreline# as necessary to satisfy the minimum dimensional requirements, but the total area of the #shore public walkway# need not exceed an area equivalent to that portion of the #zoning lot# within 40 feet of the #shoreline#. The provisions of Section 62-62 (Design Requirements for Shore Public Walkways and Supplemental Public Access Areas) shall be modified to allow the circulation path to have a minimum width of 10 feet and to be located entirely beyond 10 feet from the #shoreline#. In addition, for Parcels 5, 6 or 7, the planting requirements set forth in Paragraph (c)(1) of Section 62-<u>62 need not apply.</u>

Where the #zoning lot# does not include the #shoreline#, the design of the #shore public walkway# shall be compatible with the future improvement of public access areas on the land between the #zoning lot# and the #shoreline#.

- The primary circulation path required, pursuant to Section 62-62 shall be provided at a minimum elevation of 7.5 feet <u>(3)</u> above the #shoreline#, except that such requirement need not include portions of a circulation path that slope downward to meet the elevation of an existing publicly accessible sidewalk.
- #Supplemental public access areas# (b)

On Parcel 4, no #supplemental public access area# shall be required.

142-64

Special Regulations on Parcel 4

(a) Section 62-811 (Waterfront public access and visual corridors) shall not apply to Parcel 4, as shown on Map 3 (Waterfront Access Plan: Parcel Designation) in the Appendix to this Chapter. In lieu thereof, the following regulations shall apply. Required Certification

No excavation or building permit shall be issued for any #development# on Parcel 4 until the Chairperson of the City Planning Commission has certified to the Department of Buildings, that:

a site plan has been submitted showing compliance with the provisions of Sections 62-50 (GENERAL REQUIREMENTS FOR VISUAL CORRIDORS AND WATERFRONT PUBLIC ACCESS AREAS) and 62-60 (DESIGN REQUIREMENTS FOR (1)

WATERFRONT PUBLIC ACCESS AREAS) as modified by Section 142-60 (INWOOD WATERFRONT ACCESS PLAN);

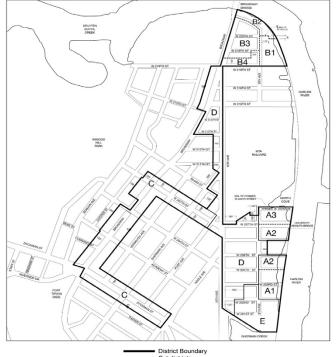
- (2) the Chairperson has certified that an easement, the requirements for which shall be determined in consultation with the Department of Transportation, has been provided to enlarge the adjoining mapped #streets#, an instrument creating such easement has been recorded in the Office of the City Register, and a certified copy of such easement has been submitted to the Department of City Planning; and
- (3) an acceptable restrictive declaration is executed and filed, pursuant to Section 62-74 (Requirements for Recordation).
- (b) Buildout of Adjoining #Streets#


No certificate of occupancy for any #development# on Parcel 4 shall be issued until the Department of Buildings has been furnished with a certification by the Department of Transportation that adjoining mapped #streets# have been built out to Department of Transportation standards.

Within 45 days of receipt of a complete application, the Chairperson shall either certify that the proposed #development# complies with the requirements of this Section or disapprove such application, citing the nature of any failure to comply. Failure to certify or disapprove such application within the 45 day period will release the Department of Buildings or the Department of Business Services from any obligation to withhold the excavation or building permit and authorize such agency to determine compliance with the provisions of this Section.

<u>APPENDIX</u> <u>Special Inwood District Plan</u>

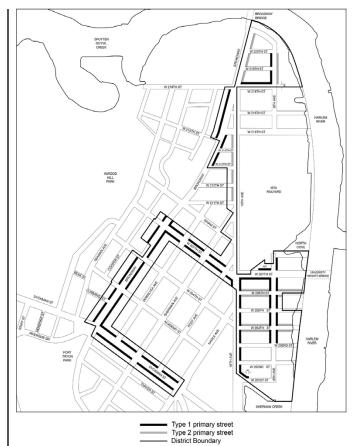
Map 1. Special Inwood District – Subdistricts and Subareas





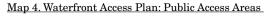
- Subdistricts and Subareas:
- A Sherman Creek Subdistrict A Subarea A1
 - Subarea A1 Subarea A2
 - Subarea A3
- B Tip of Manhattan Subdistrict B Subarea B1 Subarea B2 Subarea B3 Subarea B4
- C Commercial "U" Subdistrict C
- D Upland Area Subdistrict D
- E Infrastructure Zone Subdistrict E

<u>Map 2. Special Inwood District – Ground Floor Use and Curb Cut</u> <u>Regulations</u>

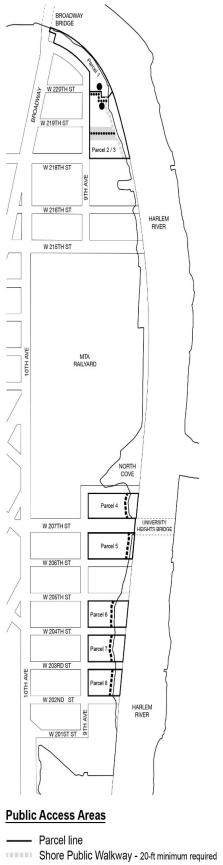


Map 3. Waterfront Access Plan: Parcel Designation





Map 5. Waterfront Access Plan: Visual Corridors

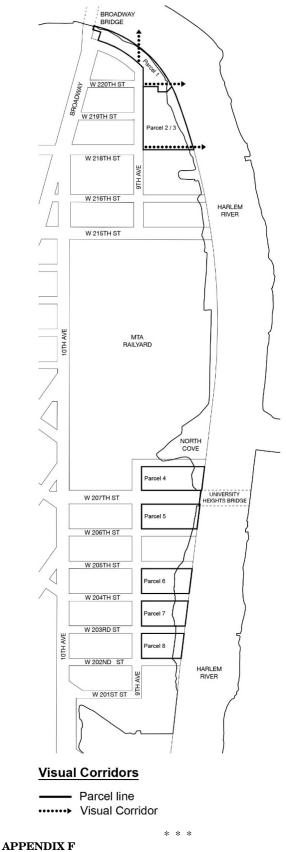


Shore Public Walkway - 40-ft minimum required, or as modified by Section 142-63(a)

Supplemental Public Access Area

Upland Connection (Designated Location)

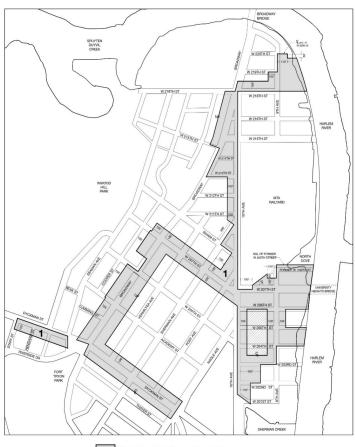
Upland Connection (Flexible Zone)



APPENDIX F Inclusionary Housing Designated Areas and Mandatory Inclusionary Housing Areas

MANHATTAN* * *

Manhattan Community District 12 Map 1 – (date of adoption)



Mandatory Inclusionary Housing Program see section 23-154(d)(3) Area 1 - [date of adoption] MIH Program Option 1 and Option 2 Excluded Area

Portion of Community District 12, Manhattan

* * * No. 4

CD 12

N 180205(A) ZRM

IN THE MATTER OF an application submitted by the New York City Economic Development Corporation, pursuant to Section 201 of the New York City Charter, for an amendment of the Zoning Resolution of the City of New York establishing the Special Inwood District (Article XIV, Chapter 2), and modifying related Sections, including Appendix F, for the purpose of establishing a Mandatory Inclusionary Housing area.

Matter <u>underlined</u> is new, to be added;

Matter struck out is to be deleted; Matter within # # is defined in Section 12-10;

* indicates where unchanged text appears in the Zoning Resolution

ARTICLE I - GENERAL PROVISIONS

Chapter 1 - Title, Establishments of Controls and Interpretations of Regulations

11-122 **Districts established**

Establishment of the Special Hunts Point District

In order to carry out the special purposes of this Resolution as set forth in Article X, Chapter 8, the #Special Hunts Point District# is hereby established

Establishment of the Special Inwood District

In order to carry out the special purposes of this Resolution as set forth in Article XIV, Chapter 2, the #Special Inwood District# is hereby established

Establishment of Special Limited Commercial District

In order to carry out the special purposes of this Resolution as set forth in Article VIII, Chapter 3, the #Special Limited Commercial District# is hereby established.

Chapter 2 - Construction of Language and Definitions

* *

DEFINITIONS

12 - 10

Special Hunts Point District

The "Special Hunts Point District" is a Special Purpose District designated by the letters "HP" in which special regulations set forth in Article X, Chapter 8, apply.

* *

Special Inwood District

The "Special Inwood District" is a Special Purpose District designated by the letters "IN" in which special regulations set forth in Article XIV, <u>Chapter 2, apply.</u>

Special Limited Commercial District

The "Special Limited Commercial District" is a Special Purpose District designated by the letters "LC" in which special regulations set forth in Article VIII, Chapter 3, apply.

* * *

Chapter 4 – Sidewalk Cafe Regulations

I

Special Zoning Districts Where Certain Sidewalk Cafes Are Permitted * * *

Manhattan				#Enclosed Sidewalk Cafe#	
	*	* :	k		
Hudson Square District				Yes	Yes
Inwood District				<u>No</u>	Yes
Limited Commercial District				No	No^1
	*	* :	k		

ARTICLE II - RESIDENCE DISTRICT REGULATIONS

Chapter 3 - Residential Bulk Regulations in Residence Districts

23-00APPLICABILITY AND GENERAL PURPOSES 23-01

Applicability of This Chapter

Special regulations applying to #large-scale residential developments# or #residential uses# in #large-scale community facility developments# are set forth in Article VII, Chapter 8.

Special regulations applying only in Special Purpose Districts are set forth in Articles VIII, IX, X, XI, XII and XIII and XIV.

23-011

24-00

Quality Housing Program * * *

- (d) In the districts indicated without a letter suffix, the optional Quality Housing #bulk# regulations permitted as an alternative, pursuant to Paragraph (b) of this Section, shall not apply to: * * *
 - (3) Special Purpose Districts

However, such optional Quality Housing #bulk# regulations are permitted as an alternative to apply in the following Special Purpose Districts:

#Special Grand Concourse Preservation District#; #Special Inwood District#; #Special Harlem River Waterfront District#;

* * *

Chapter 4 - Bulk Regulations for Community Facilities in Residence Districts

APPLICABILITY, GENERAL PURPOSES AND DEFINITIONS

24-01 Applicability of This Chapter

Special regulations applying to #large-scale community facility developments# or to #community facility uses# in #large-scale residential developments# are set forth in Article VII, Chapter 8.

Special regulations applying only in Special Purpose Districts are set forth in Articles VIII, IX, X, XI, XII and, XIII and XIV.

ARTICLE III - COMMERCIAL DISTRICT REGULATIONS

Chapter 3 - Bulk Regulations for Commercial or Community Facility Buildings in Commercial Districts

33-00 APPLICABILITY, GENERAL PURPOSES AND DEFINITIONS 33-01

* * * Special regulations applying to #large-scale residential developments#, #community facility uses# in #large-scale residential developments# or #large-scale community facility developments# are set forth in Article VII, Chapter 8.

Special regulations applying only in Special Purpose Districts are set forth in Articles VIII, IX, X, XI, XII, and XIII and XIV.

Chapter 4 - Bulk Regulations for Residential Buildings in Commercial Districts

34-00 APPLICABILITY AND DEFINITIONS 34-01

Applicability of This Chapter

Applicability of This Chapter

* * *

Existing #buildings or other structures# that do not comply with one or more of the applicable #bulk# regulations are #noncomplying buildings or other structures# and are subject to the regulations set forth in Article V, Chapter 4.

Special regulations applying only in Special Purpose Districts are set forth in Articles VIII, IX, X, XI, XII, and XIII and XIV.

Chapter 5 - Bulk Regulations for Mixed Buildings in Commercial Districts

35-00 APPLICABILITY AND DEFINITIONS

35-01 Applicability of This Chapter

* * *

Existing #buildings or other structures# that do not comply with one or more of the applicable #bulk# regulations are #noncomplying buildings or other structures# and are subject to the regulations set forth in Article V, Chapter 4.

Special regulations applying only in Special Purpose Districts are set forth in Articles VIII, IX, X, XI, XII, and XIII and XIV.

Chapter 7 - Special Urban Design Regulations 37-00

GENERAL PURPOSES

Special urban design regulations are set forth in this Chapter to improve the quality of the streetscape and to promote a lively and engaging pedestrian experience along commercial streets in various neighborhoods.

The provisions of this Chapter shall apply as follows:

* * *

(c) Section 37-30, inclusive, sets forth special streetscape provisions that apply in conjunction with provisions specified in the supplemental use provisions of Article III, Chapter 2, special provisions for certain areas in Article VI, or in Special Purpose Districts in Articles VIII through XIII XIV;

ARTICLE IV - MANUFACTURING DISTRICT REGULATIONS

Chapter 3 - Bulk Regulations

43-00 APPLICABILITY AND GENERAL PROVISIONS

43-01 Applicability of This Chapter

* * *

Special regulations applying to #large-scale community facility developments# are set forth in Article VII, Chapter 8.

Special regulations applying only in Special Purpose Districts are set forth in Articles VIII, IX, X, XI, XII, and XIII and XIV.

ARTICLE VI - SPECIAL REGULATIONS APPLICABLE TO CERTAIN AREAS

Chapter 2 - Special Regulations Applying in the Waterfront Area

62-10 GENERAL PROVISIONS

62-13

Applicability of District Regulations

The regulations of this Chapter shall apply in the <u>#Special St. George</u> <u>District# + following Special Purpose Districts</u> except as specifically modified within the <u>North Waterfront Subdistrict Special Purpose</u> <u>District provisions:</u>

* * *

* * *

#Special Inwood District#

#Special St. George District#.

62-90

WATERFRONT ACCESS PLANS

62-94

Borough of Manhattan

The following Waterfront Access Plans are hereby established within the Borough of Manhattan. All applicable provisions of Article VI, Chapter 2 remain in effect within the areas delineated by such plans, except as expressly set forth otherwise in the plans:

M-1: Inwood, in the #Special Inwood District# as set forth in Section 142-60 (Inwood Waterfront Access Plan)

* * *

ARTICLE XIV - SPECIAL PURPOSE DISTRICTS

Chapter 2 - Special Inwood District

<u>142-00</u> GENERAL PURPOSES

The "Special Inwood District" established in this Resolution is designed to promote and protect public health, safety and general welfare. These general goals include, among others, the following specific purposes:

- (j) to create a lively and attractive built environment that will provide amenities and services for the use and enjoyment of area residents, workers and visitors;
- (k) to encourage well-designed #development# that complements and enhances the built character of the neighborhood;
- (1) to enhance neighborhood economic diversity by broadening the range of housing choices for residents of varied incomes;
- (m) to maintain and establish physical and visual public access to and along the waterfront;
- (n) to promote the pedestrian orientation of ground floor uses in appropriate locations, and thus safeguard a traditional quality of higher density areas of the City;
- (o) to take advantage of the waterfront along the Harlem River, Sherman Creek, and the North Cove and create a public open space network;
- (p) to focus higher-density development in appropriate locations along wide, mixed-use corridors with good access to transit;
- (q) to provide flexibility of architectural design within limits established to assure adequate access of light and air to streets and public access areas, and thus encourage more attractive and economic building forms; and
- (r) to promote the most desirable use of land and development in accordance with the District Plan for the Inwood waterfront, and thus conserve and enhance the value of land and buildings, and thereby protect the City's tax revenues.

<u>142-01</u> General Provisions

The provisions of this Chapter shall apply within the #Special Inwood District#. The regulations of all other Chapters of this Resolution are applicable, except as superseded, supplemented or modified by the provisions of this Chapter. In the event of a conflict between the provisions of this Chapter and other regulations of this Resolution, the provisions of this Chapter shall control. However, in #flood zones#, in the event of a conflict between the provisions of this Chapter and the provisions of Article VI, Chapter 4 (Special Regulations Applying in Flood Hazard Areas), the provisions of Article VI, Chapter 4, shall control.

<u>142-02</u>

District Plan and Maps

The regulations of this Chapter are designed to implement the #Special Inwood District# Plan. The District Plan, including Map 1 (Special Inwood District – Subdistricts and Subareas), Map 2 (Special Inwood District – Ground Floor Use and Curb Cut Regulations) and Map 3 (Special Inwood District – Transit Easement Zones) is set forth in the Appendix to this Chapter and is hereby incorporated as part of this Resolution for the purpose of specifying locations where the special regulations and requirements set forth in this Chapter apply. In order to carry out the purposes and provisions of this Chapter, district maps are located in the Appendix to this Chapter and are hereby incorporated for the purpose of specifying locations where special regulations and requirements, as set forth in the text of this Chapter, apply.

Map 1. Special Inwood District – Subdistricts and Subareas

<u>Map 2. Special Inwood District – Ground Floor Use and Curb</u> <u>Cut Regulations</u>

Map 3. Special Inwood District – Transit Easement Zones

Map 4. Waterfront Access Plan: Parcel Designation

Map 5. Waterfront Access Plan: Public Access Areas

Map 6. Waterfront Access Plan: Visual Corridors

<u>142-03</u>

Subdistricts and Subareas

In order to carry out the provisions of this Chapter, five subdistricts are established, as follows:

Sherman Creek Subdistrict A

Tip of Manhattan Subdistrict B

Commercial "U" Subdistrict C

Upland Area Subdistrict D

Infrastructure Zone Subdistrict E

In each of these subdistricts, certain special regulations apply which do not apply within the remainder of the #Special Inwood District#. Within certain subdistricts, subareas are established, as follows:

Within Sherman Creek Subdistrict A:

<u>Subarea A1</u> Subarea A2 Subarea A3

Within Tip of Manhattan Subdistrict B:

Subarea B1 Subarea B2 Subarea B3 Subarea B4

The location and boundaries of subdistricts and subareas are outlined on Map 1 (Special Inwood District - Subdistricts and Subareas) in the Appendix to this Chapter.

<u>142-04</u> Applicability

142-041 Applicability of the Quality Housing Program

In the #Special Inwood District#, any #building# containing_ #residences#, or any #building# containing #long-term care facilities# or philanthropic or non-profit institutions with sleeping_ accommodations, shall be #developed# or #enlarged# in accordance with the Quality Housing Program and the regulations of Article II, Chapter 8 shall apply. The #bulk# regulations of this Chapter shall be considered the applicable #bulk# regulations for #Quality Housing buildings#.

<u>142-042</u>

Applicability of the Inclusionary Housing Program

For the purposes of applying the Inclusionary Housing Program provisions set forth in Section 23-154 and 23-90, #Mandatory Inclusionary Housing areas# within the #Special Inwood District# are shown in APPENDIX F of this Resolution.

<u>142-043</u> Applicability of Article XII, Chapter 3 In M1 Districts paired with a #Residence District#, the special #use#, #bulk# and parking and loading provisions of Article XII, Chapter 3 (Special Mixed Use District) shall apply, except where modified by the provisions of this Chapter, and shall supplement or supersede the provisions of the designated #Residence# or M1 District, as applicable. 142-05

Modification of Use and Bulk Regulations for Zoning Lots Fronting on Former West 208th Street

Where the #lot line# of a #zoning lot# coincides with the former boundary of West 208th Street, as shown on Map 1 in the Appendix to this Chapter, such #lot line# shall be considered a #street line# for the purpose of applying all #use# and #bulk# regulations of this Resolution.

142-06

Development over a Street in Subarea A1

In Subarea A1, as shown on Map 1 (Special Inwood District – Subdistricts and Subareas) in the Appendix to this Chapter, when a volume above a #street#, or portion thereof, has been eliminated, discontinued or closed, such volume may, at the option of an owner of a #zoning lot# adjoining such volume, be considered part of the adjoining #zoning lot#, and a #development# or #enlargement# may be located within such volume that is part of or connected to a #building# on the adjoining #zoning lot# utilizing #floor area# generated by the adjoining #zoning lot#, provided that the #street# below the volume is provided with lighting in accordance with Department of Transportation standards. In no event shall such volume contribute to the amount of #lot area# of any #zoning lot# for the purposes of generating #floor area#.

<u>142-07</u> Shoreline boundary

For the purposes of this Chapter, the #shoreline# shall be as shown on a survey available on the Department of City Planning website

<u>142-08</u>

Off-street Relocation of Subway Station Entrances

For all #developments# or #enlargements# involving ground floor level construction on a #zoning lot# that is wholly or partially located within a Transit Easement Zone, as shown on Map 3 (Special Inwood District – Transit Easement Zones) in the Appendix to this Chapter, a transit easement volume may be required on such #zoning lot# for public access between the #street# and the adjacent above- or below-grade subway station.

(a) Transit Easement

Prior to filing any application with the Department of Buildings for an excavation permit, foundation permit, new building permit or alteration permit for a #development# or #enlargement#, the owner of the #zoning lot# shall file an application with the Metropolitan Transportation Authority (MTA) and the Chairperson of the City Planning Commission requesting a certification as to whether or not a transit easement volume is required on the #zoning lot#.

Within 60 days of receipt of such application, the MTA and the Chairperson shall jointly certify whether or not a transit easement volume is required on the #zoning lot#. Failure to certify within the 60-day period will release the owner from any obligation to provide a transit easement volume on such #zoning lot#.

When the MTA and the Chairperson indicate that a transit easement volume is required, the MTA shall, in consultation with the owner of the #zoning lot# and the Chairperson, determine the appropriate type of transit easement and reasonable dimensions for such transit easement volume.

The owner shall submit a site plan showing a proposed location of such transit easement volume that would provide access between the #street# and the adjacent subway station and be compatible with the proposed #development# or #enlargement# on the #zoning lot# for joint approval and final certification by the MTA and the Chairperson. The MTA and the Chairperson shall comment on such site plan within 45 days of its receipt and may, within such 45-day period or following its expiration, permit the granting of an excavation permit while the location and size of the transit easement volume is being finalized. Upon joint approval of a site plan by the MTA and the Chairperson, copies of such certification shall be forwarded by the Chairperson to the Department of Buildings.

Legally enforceable instruments, running with the land, creating a transit easement volume, and setting forth the obligations of either the MTA or the owner and developer, their successors and assigns, to design and construct the improvement, shall be executed and recorded in a form acceptable to the MTA and the Chairperson. The execution and recording of such instruments shall be a precondition to the issuance of any foundation permit, new building permit, or alteration permit by the Department of Buildings allowing such #development# or #enlargement#. (b) Construction and Maintenance

Where a transit easement volume is required, pursuant to this Section, transit access improvements within such volume shall be constructed and maintained either by the MTA or the owner of the #zoning lot# with the #development# or #enlargement#.

- (1) Where such mass transit improvement is constructed and maintained by the owner of the #development # or #enlargement#:
 - (i) a transit access improvement shall be provided in accordance with standards set forth by the MTA;
 - (ii) such improvement shall be accessible to the public at all times, except as otherwise approved by the MTA;
 - such improvement shall include #signs# to announce accessibility to the public. Such #signs# shall be exempt from the maximum #surface area# of non-#illuminated signs# permitted by Section 32-642 (Non-illuminated signs); and
 - (iv) no temporary certificate of occupancy shall be granted by the Department of Buildings for the #building# until the Chairperson of the City Planning Commission, acting in consultation with the MTA, has certified that the improvement is substantially complete and usable by the public.
- (2) Where such mass transit improvement is constructed and maintained by the MTA:
 - (i) Where the construction of the improvement is not contemporaneous with the construction of the #development# or #enlargement#, any underground walls constructed along the #front lot line# adjacent to a below-grade subway station shall include a knockout panel, not less than 12 feet wide, below #curb level# down to the bottom of the easement. The actual location and size of such knockout panel shall be determined through consultation with the MTA.
 - (ii) Temporary construction access shall be granted to the MTA on portions of the #zoning lot# outside of the transit easement volume, as necessary, to enable construction within and connection to the transit easement volume.
 - (iii) In the event that the MTA has approved of obstructions associated with the #development# or #enlargement# within the transit easement volume, such as building columns or footings, such construction and maintenance shall exclude any such obstructions within the transit easement volume.
- (c) Additional modifications

Where a transit easement volume is required, pursuant to paragraph (a) of this Section, the Chairperson of the City Planning Commission shall certify the following modifications in conjunction with such transit easement volume certification:

- (1) the edge of the transit easement volume facing the #street# shall be considered a #street wall# for the purposes of applying the #street wall# location provisions set forth in Section 142-40 (SPECIAL HEIGHT AND SETBACK REGULATIONS), inclusive, irrespective of whether such volume is incorporated into a #building#;
- (2) for #zoning lots# adjacent to a below-grade subway station, the maximum height for the #building# set forth in Section 142-40, inclusive, shall be increased by 10 feet, and the maximum number of #stories#, if applicable, shall be increased by one, except where the provisions of Section 142-48 (Special Regulations for Certain Sites in Subdistrict C) are being utilized;
- (3) the floor space contained within any transit easement volume required, pursuant to this Section shall be excluded from the definition of #floor area#; and
- (4) the street frontage of such transit easement volume shall be excluded for the purpose of applying the provisions of Section 142-14 (Ground Floor Level Requirements).
- (d) Temporary Use

Any easement volume required on a #zoning lot#, pursuant to paragraph (a) of this Section may be temporarily used for any permitted #commercial# or #community facility uses# until such time as required by the MTA for transit access improvements. The floor space allocated to such temporary #uses# within the transit easement volume shall continue to be exempt from the definition of #floor area# and shall not be included for the purpose of calculating #accessory# off-street parking, bicycle parking, or loading berths. Improvements or construction of a temporary nature within the easement volume for such temporary #uses# shall be removed by the owner of the #building# or portion of the #zoning lot# within which the easement volume is located prior to the time at which public #use# of the easement area is required, except as otherwise specified by the MTA. A minimum notice of six months in writing shall be given by the MTA to the owner of the #building# or portion of the #zoning lot# in order to vacate the occupants of such temporary #uses#.

(e) <u>Termination of an easement volume</u>

In the event that the MTA and the City Planning Commission jointly notify the Department of Buildings and the owner in writing that a transit easement volume is not required on a #zoning lot# in its final construction plans, the restrictions imposed on such #zoning lot# by the provisions of this Section shall lapse, following receipt of notification thereof by the owner, and the owner shall have the right to record an instrument reciting the consent of the MTA to the extinguishment of the easement volume.

On any #zoning lot# which has been #developed# or #enlarged# in accordance with the provisions of this Section and on which termination of transit easement has been certified, pursuant to this paragraph, any floor space in a previously required transit easement volume shall continue to be exempt from the definition of #floor area# and shall not be included for the purpose of calculating requirements for #accessory# off-street parking, bicycle parking or loading berths. However, where such previously required volume is located within a #building#, the ground floor space shall be subject to the provisions of Section 142-14.

<u>142-10</u>

SPECIAL USE REGULATIONS

The underlying #use# regulations are modified by the provisions of this Section, inclusive. In M1-4/R7A and M1-4/R9A Districts, the #use# regulations of Article XII, Chapter 3 of the #Special Mixed Use District# shall apply, except where modified by the provisions of this Section.

<u>142-11</u>

Permitted Uses

#Physical culture or health establishments# shall be permitted asof-right in C2-4, C4-4D, C4-5D, C6-2, M1-4 and M1-5 Districts. For the purposes of applying the underlying regulations to such #use#, a #physical culture or health establishment# shall be considered a Use Group 9 #use# and shall be within parking requirement category B.

<u>In Subarea B1, as shown on Map 1 (Special Inwood District –</u> <u>Subdistricts and Subareas) in the Appendix to this Chapter,</u> <u>commercial or public utility vehicle storage, open or enclosed, including</u> <u>#accessory# motor fuel pumps, as listed in Use Group 16C, shall be a</u> <u>permitted #use#.</u>

In Subareas B2 and B3, as shown on Map 1, all #uses# listed in Use Groups 3 and 4 shall be permitted #uses#, and Use Group 6A food stores, including supermarkets, grocery stores, or delicatessen stores, shall not be limited to #floor area# per establishment.

<u>142-112</u> Special provisions for transient hotels

The #development# or #enlargement# of a #building# containing a #transient hotel#, as listed in Section 32-14 (Use Group 5), or the #conversion# or change of #use# within an existing #building# to a #transient hotel#, shall only be allowed in C2 Districts, subject to the locational criteria set forth in the double-asterisked footnote of Use Group 5 in Section 32-14, and in C4, C6 or M1 Districts:

- (c) upon certification by the Chairperson of the City Planning Commission to the Commissioner of Buildings that the residential development goal, as set forth in this Section, has been met, or
- (d) where such residential development goal has not been met, by special permit by the City Planning Commission. To permit such a #transient hotel#, the Commission shall find that:
 - (3) sufficient sites are available in the area to meet the residential development goal; or
 - (4) a harmonious mix of #residential# and non-#residential# uses has been established in the area, and the #transient hotel# is consistent with the character of the surrounding area.

The Commission may prescribe additional conditions and safeguards to minimize adverse effects on the character of the surrounding area.

For the purpose of applying the provisions of this Section, the residential development goal shall be met when at least 3,860 #dwelling units# within the #Special Inwood District# have received temporary or final certificates of occupancy subsequent to [date of adoption].

<u>142-113</u> **Regulations for manufacturing uses in Subareas B2 and B3**

In Subareas B2 and B3, as shown on Map 1 (Special Inwood District – Subdistricts and Subareas) in the Appendix to this Chapter, the #manufacturing uses# permitted in M1 Districts shall be subject to the modifications set forth in Section 123-22 (Modification of Use Groups 16, 17 and 18), inclusive.

142-12

Location of Uses

In C2 Districts mapped within R7 or R8 Districts, for #buildings# constructed after [date of adoption], the underlying provisions of Section 32-421 (Limitation on floors occupied by commercial uses) shall <u>be modified to permit #commercial uses# listed in Use Groups 6, 7, 8,</u> 9 or 14 on the second #story# of a #building# occupied on one or more of its upper #stories# by #residential uses# or by #community facility uses#, and provided no #commercial uses# are located directly over any #dwelling units#.

Within the portion of the C2-4 District mapped within an R8A District and the portion of the C2-4 District mapped within an R9A District, where located east of Tenth Avenue, south of West 207th Street, west of Ninth Avenue and north of West 206th Street, the underlying provisions of Section 32-421 (Limitation on floors occupied by commercial uses) shall be inapplicable. In lieu thereof, Section 32-422 (Location of floors occupied by commercial uses) shall apply.

In C4 or C6 Districts, the underlying provisions of Section 32-422 (Location of floors occupied by commercial uses) shall be modified for #mixed buildings# to permit #dwelling units# on the same #story# as a #commercial use# provided no access exists between such #uses# at any level containing #dwelling units#, and provided no #commercial uses# are located directly over any #dwelling units#. However, such #commercial uses# may be located over #dwelling units# by authorization of the City Planning Commission upon a finding that sufficient separation of #residential uses# from #commercial uses# exists within the #building#.

In Subareas A1, B2 and B3, as shown on Map 1 (Special Inwood District – Subdistricts and Subareas) in the Appendix to this Chapter, no #uses# listed in Use Group 6A, 6C or 10A shall be permitted above the ground floor level.

142 - 13

Enclosure Requirements in Subdistrict E

In Subdistrict E, #commercial# and #manufacturing# activities and storage #uses# shall not be subject to the provisions of Section 42-41 (Enclosure of Commercial and Manufacturing Activities) or Section 42-42 (Enclosure or Screening of Storage)

142 - 14

Ground Floor Level Requirements

For the purposes of applying the special #ground floor level# streetscape provisions set forth in Section 37-30 to this Chapter, any portion of a #ground floor level street# frontage along #streets# designated on Map 2 (Ground Floor Use and Curb Cut Regulations) in the Appendix to this Chapter shall be considered #primary street frontages#, and shall consist of Type 1, Type 2 and Type 3 #primary street frontages#. A #ground floor level street# frontage along any other #street# shall be considered a #secondary street frontage#. For the purposes of this Section defined terms shall include those in For the purposes of this Section, defined terms shall include those in Sections 12-10 and 37-311.

The provisions of this Section shall apply to #developments# or #ground floor level enlargements#.

(d) Along #primary street frontages#

(3)Type 1 #primary street frontages#

> For #buildings#, or portions thereof, with Type 1 #primary street frontage#, #uses# on the #ground floor level#, to the minimum depth set forth in Section 37-32 (Ground Floor Depth Requirements for Certain Uses), shall be limited to non-#residential uses#, except for Type 1 lobbies and entrances and exits to #accessory# parking spaces provided in accordance with the applicable provisions of Section 37-33 (Maximum Width of Certain Uses). Group parking facilities located on the #ground floor level# shall be wrapped by #floor area# in accordance with the provisions of paragraph (a) of area# in accordance with the provisions of paragraph (a) of Section 37-35 (Parking Wrap and Screening Requirements). #Ground floor level street walls# shall be glazed in accordance with the provisions set forth in Section 37-34 (Minimum Transparency Requirements), except that in M1 Districts in Subdistrict B, where the #ground floor level# is occupied by #uses# in Use Groups 16, 17 or 18, up to 50 percent of the #ground floor level street wall# width may be exempt from such regulations.

(4)<u>Type 2 #primary street frontages#</u> For #buildings#, or portions thereof, with Type 2 #primary

street frontage#, all #uses# permitted by the underlying district shall be permitted on the #ground floor level#, provided that group parking facilities located on the #ground floor level# shall be wrapped by #floor area# in accordance with the provisions of Paragraph (a) of Section 37-35.

Type 3 #primary street frontages# (5)

> For #buildings#, or portions thereof, with Type 3 #primary street frontage#, #uses# on the #ground floor level# shall comply with the regulations applicable to Type 1 #primary street frontages#. In addition, the following regulations shall apply to the #ground floor level# to a depth of 30 feet from the #street line#:

- an aggregate width equal to at least 50 percent of a #building's street wall# shall be occupied by #commercial uses# listed in Use Groups 5, 6A, 6C excluding banks and loan offices, 7B, 8A, 8B, 9A, 10 or 12; and (i)
- (ii) the maximum #street wall# width of a bank or loan office, as listed in Use Group 6C, shall not exceed 25 feet.

However, in Subarea A1 or B1, as shown on Map 1, for #buildings# containing predominantly commercial or public utility vehicle storage, including #accessory# fuel pumps, as listed in Use Group 16C, the screening provisions of Paragraph (b) of Section 37-35 may be utilized as an alternative to such wrapping requirement and any transparency requirements need not apply.

Along #secondary street frontages# (e)

For #buildings#, or portions thereof, with #secondary street frontage#, all #uses# permitted by the underlying district shall be permitted on the #ground floor level#, provided that any off-street parking spaces on the #ground floor level# shall be wrapped or screened in accordance with Section 37-35. Entrances and exits to accessory parking facilities shall be subject to the provisions of Paragraph (b) of Section 37-33.

<u>(f)</u> For blank walls

> In #Commercial Districts# or #Manufacturing Districts#, any #street wall# width exceeding 50 feet with no transparent elements on the #ground floor level# shall provide planting or wall (Special Streetscape Provisions for Blank Walls).

The level of the finished floor of such ground floor shall be located not higher than five feet above nor lower than five feet below the as-built level of the adjoining #street#.

In C4-5D Districts, and in C2 Districts mapped within R7D Districts, the provisions of Section 32-434 (Ground floor use in C4-5D and C6-3D Districts and in certain C2 Districts) shall not apply. In lieu thereof, the provisions of this Section shall apply.

142-141

Special Streetscape Provisions for Blank Walls

Where visual mitigation elements are required on a blank wall along the #ground floor level street wall#, pursuant to the provisions of Section 142-14 (Ground Floor Level Requirements), at least 75 percent of the linear footage of any such blank wall shall be treated by any of the following visual mitigation elements or bath the following visual mitigation elements, or both

(a) Planting

When planting is provided as a visual mitigation element, any combination of perennials, annuals, decorative grasses or shrubs shall be provided in planting beds, raised planting beds or planter boxes in front of the #street wall#. Each foot in width of a planting bed, raised planting bed or planter box, as measured parallel to the #street wall#, shall satisfy one linear foot of frontage mitigation requirement. Such planting bed shall extend to a depth of at least three feet, inclusive of any structure containing the planted material. Any individual planted area shall have a width of at least five feet, and the height of such planting, inclusive of any structure containing the planted materials, shall be at least three feet.

At least 25 percent of such #street wall# width shall be planted in accordance with the provisions of this paragraph.

(b) Wall treatment

When a wall treatment is provided as a visual mitigation element, permitted signs, graphic or sculptural art, rustication, decorative screening or latticework, or living plant material, shall be provided along the #street wall#. Each linear foot of wall treatment shall constitute one linear foot of frontage mitigation requirement. Such wall treatment shall extend to a height of at least 10 feet, as measured from the level of the adjoining sidewalk or grade, and have a minimum width of 10 feet, as measured parallel to the #street wall#.

142-20 SPECIAL FLOOR AREA REGULATIONS

The underlying #floor area# regulations are modified by the provisions of this Section, inclusive.

<u>142-21</u>

Floor Area Regulations on Waterfront Blocks

On #waterfront blocks#, the provisions of Section 62-31 (Bulk Computations on Waterfront Zoning Lots) shall be modified so that #lot area# that is seaward of the #shoreline# shall not be included for the purpose of determining allowable #floor area# or to satisfy any other #bulk# regulation.

142-22

Floor Area Regulations in Subareas A2, A3 and B1

In Subareas A2, A3 and B1, as shown on Map 1 (Special Inwood District – Subdistricts and Subareas) in the Appendix to this Chapter, the #floor area# regulations shall be modified as follows:

For #zoning lots# without a #shoreline#, or for #zoning lots# with a #shoreline# length of 100 feet or less, the maximum #residential floor area ratio# shall be 4.6. For #zoning lots# with a #shoreline# length of more than 100 feet, the maximum #residential floor area ratio# shall be as set forth in Paragraph (d) of Section 23-154 (Inclusionary Housing) for the particular district.

For #zoning lots# that are divided by zoning district boundary lines, #floor area# may be distributed within a #zoning lot# without regard to zoning district boundary lines.

#Accessory# parking located below a height of 33 feet shall be exempt from the definition of #floor area#.

<u>142-23</u>

Floor Area Regulations in Subarea B2 and B3

In Subarea B2, as shown on Map 1 (Special Inwood District – Subdistricts and Subareas) in the Appendix to this Chapter, all permitted #uses# shall have a permitted #floor area ratio# of 2.0. In Subarea B3, as shown on Map 1, the base #floor area ratio# shall be 5.0, and may be increased only in accordance with the provisions of this Section.

The Chairperson of the City Planning Commission shall allow, by certification, a transfer of #floor area# from a #zoning lot# located in Subarea B2 to a #zoning lot# located in Subarea B3 provided that the provisions of this Section are met. For the purpose of this Section, a "granting lot" shall mean a #zoning lot# within Subarea B2 that transfers #floor area#, pursuant to this Section, and a "receiving lot" shall mean a #zoning lot# within Subarea B3 that receives additional #floor area#, pursuant to this Section.

Such certification for a transfer of #floor area# shall be subject to the following conditions:

- (a) the maximum amount of #floor area# that may be transferred from a granting lot shall be based on a #floor area ratio# of 2.0, less the total #floor area# of all existing #buildings# on the granting lot and any previously transferred #floor area#;
- (b) each transfer, once completed, shall irrevocably reduce the amount of #floor area# that may be #developed# or #enlarged# on the granting lot by the amount of #floor area# transferred;
- (c) for #developments# or #enlargements#, which in the aggregate for both the granting lot and the receiving lot, involve an increase in the #floor area# of more than 20,000 square feet of the amount existing on [date of adoption], a waterfront certification, pursuant to Section 62-811 (Waterfront public access and visual corridors) has been granted; and
- (d) prior to the issuance of a building permit, as set forth in this Section, the owners of the granting lot and the receiving lot shall submit to the Chairperson a copy of the transfer instrument legally sufficient in both form and content to effect such a transfer. Notice of the restrictions upon further #development# or #enlargement# of the granting lot and the receiving lot shall be filed by the owners of the respective lots in the Office of the Register of the City of New York (County of New York). Proof of recordation shall be submitted to the Chairperson.

Both the transfer instrument and the notices of restrictions shall specify the total amount of #floor area# transferred and shall specify, by #block# and lot numbers, the granting lot and the receiving lot that are a party to such transfer.

An application filed with the Chairperson for certification, pursuant to this Section shall be made jointly by the owners of the granting lot and the receiving lot, and shall include site plans and zoning calculations for the granting lot and receiving lot showing the additional #floor area# associated with the transfer, and any such other information as may be required by the Chairperson.

The Chairperson shall certify to the Department of Buildings_ that a #development# is in compliance with the provisions of this Section only after the transfer instrument and notice of restrictions_ required by this Section have been executed and recorded with proof of recordation provided to the Chairperson. Such certification shall be a precondition to the filing for or issuing of any building permit allowing more than the basic maximum #floor area ratio# for such #development#.

A separate application shall be filed for each transfer of #floor area# to any #zoning lot#, pursuant to this Section.

<u>42-24</u>

Floor Area Regulations in Subdistrict D

For #zoning lots# that are located partially in a #Commercial District# mapped within an R8A District and partially in a #Commercial District# mapped within an R9A District, #residential floor area# may transfer across the zoning district boundary from the #Commercial District# mapped within an R8A District to the #Commercial District# mapped within an R9A District.

142-25

Special Commercial and Community Facility Floor Area Regulations in Subdistricts C and D

Within Subdistricts C and D, the maximum #floor area ratio# permitted for #commercial# and #community facility uses# shall be modified as follows:

- (a) Within Subdistrict C
 - (1) within the C4-4D District mapped around the intersection of Broadway and 207th Street, the maximum #community facility floor area ratio# shall be 4.2;
 - (2) within the portion of the C4-4D District mapped around the intersection of Broadway and Dyckman Street that is west of Broadway, the maximum #community facility floor area ratio# and #commercial floor area ratio# shall be 4.2; and
 - (3) within the portion of the C4-4D District mapped around the intersection of Broadway and Dyckman Street that is east of Broadway and that is within 100 feet of Dyckman Street, the maximum #community facility floor area ratio# and #commercial floor area ratio# shall be 4.2.
- (b) Within Subdistrict D
 - (1) within the C2-4 District mapped within an R7D District to the west of Broadway, the maximum #community facility floor area ratio# shall be 4.0;
 - (2) within the C4-4D Districts mapped to the west of Tenth Avenue, the maximum #community facility floor area ratio# and #commercial floor area ratio# shall be 4.2; and
 - (3) within the portion of the C2-4 District mapped within an R8A District or the portion of the C2-4 District mapped within an R9A District, where located east of Tenth Avenue, south of West 207th Street, west of Ninth Avenue and north of West 206th Street, the #commercial floor area ratio# shall be 3.5.

<u>142-30</u> SPECIAL YARD REGULATIONS

The underlying #yard# regulations are modified by the provisions of this Section.

In M1-4/R7A and M1-4/R9A Districts in Subareas A1 and B3 as shown on Map 1 (Special Inwood District – Subdistricts and Subareas) in the Appendix to this Chapter, and in the portion of the C2-4 District mapped within an R8A District or the portion of the C2-4 District mapped within an R9A District, where located east of Tenth Avenue, south of West 207th Street, west of Ninth Avenue, and north of West 206th Street, no #rear yard equivalents# are required for #through lots# or #through lot# portions of a #zoning lot#_

In Subdistrict D, no #rear yard# is required along any portion of a #rear lot line# that is coincident with a #lot line# of the rail yard for the Metropolitan Transportation Authority located east of Tenth Avenue between West 207th Street and West 215th Street.

A #waterfront yard#, as defined in Section 62-11 (Definitions), shall be provided on any portion of a #zoning lot# located within 40 feet of the #shoreline#. Any other #yard# regulations shall be inapplicable within such portion of a #zoning lot#.

142-40 SDECIA

SPECIAL HEIGHT AND SETBACK REGULATIONS

In Subareas A1 and B2, and in Subdistrict E, as shown on Map 1 (Special Inwood District – Subdistricts and Subareas) in the Appendix to this Chapter, the height and setback regulations of the underlying districts shall apply.

In Subareas A2, A3, B1, B3 and B4, the height and setback regulations of the underlying district regulations are modified by Sections 142-41 through 142-47 shall apply, and all heights shall be measured from the #base plane#.

In Subdistricts C and D, the height and setback regulations of the underlying district regulations are modified by Sections 142-48 (Special Regulations for Certain Sites in Subdistrict C) and 142-49 (Height and Setback for Certain Sites in Subdistricts C and D), as applicable.

<u>142-41</u> Permitted Obstructions in Subareas A2, A3, B1, B3 and B4

In Subareas A2, A3, B1, B3 and B4, as shown on Map 1 (Special Inwood District – Subdistricts and Subareas) in the Appendix to this Chapter, the provisions of Section 33-42 (Permitted Obstructions) shall apply to all #buildings#. In addition, along all #street# frontages, dormers may penetrate a maximum base height in accordance with the provisions of Paragraph (c)(1) of Section 23-621 (Permitted obstructions in certain districts), and balconies shall be permitted in conjunction with #residential uses# as set forth in Section 23-132 (Balconies in R6 through R10 Districts).

<u>142-42</u>

Height and Setback for Zoning Lots in Subareas A2, A3 and B1 With 100 Feet or Less of Shoreline

In Subareas A2, A3 and B1, as shown on Map 1 (Special Inwood District – Subdistricts and Subareas) in the Appendix to this Chapter, for #zoning lots# that do not have a #shoreline# or that have a #shoreline# with a length of 100 feet or less, the height and setback regulations for R7A Districts set forth in Sections 23-662 (Maximum height of buildings and setback regulations) and 23-664 (Modified height and setback regulations for certain Inclusionary Housing buildings or affordable independent residences for seniors), as applicable, shall apply.

The #street wall# location requirements of Paragraph (b) of Section 35-651 shall apply to #street# frontages along and within 50 feet of Ninth Avenue, and the #street wall# requirements of paragraphs (a)(1) and (2) of Section 35-651 shall apply along all other #street# frontages of the #zoning lot#. The #street wall# articulation provisions of Paragraph (e) of Section 35-651 shall apply along all #street# frontages.

<u>142-43</u>

Height and Setback for Zoning Lots in Subarea A2 With More Than 100 Feet of Shoreline

<u>In Subarea A2, as shown on Map 1 (Special Inwood District –</u> <u>Subdistricts and Subareas) in the Appendix to this Chapter, for</u> <u>#zoning lots# that have a #shoreline# with a length of more than 100</u> <u>feet, the following height and setback regulations shall apply:</u>

(f) #Street wall# location

The #street wall# location requirements of Paragraph (b) of Section 35-651 shall apply to #street# frontages along and within 50 feet of Ninth Avenue, and the #street wall# requirements of Paragraphs (a)(1) and (2) of Section 35-651 shall apply along all other #street# frontages of the #zoning lot#. For the purposes of applying such regulations, all #street walls# shall extend to at least the minimum base height set forth in Paragraph (b) of this Section, or the height of the #building#, whichever is less. The #street wall# articulation provisions of Paragraph (e) of Section 35-651 shall apply along all #street# frontages.

(g) Base height and setbacks

The minimum base height shall be 60 feet on all #street# frontages. Within R9A Districts, or C1 or C2 Districts mapped within R9A Districts, the maximum base height shall be 105 feet. Within R8 Districts, or C1 or C2 Districts mapped within R8 Districts, the maximum base height before setback shall be 105 feet if the #building's# maximum overall height does not exceed 155 feet, or 85 feet if a #building# is developed with a tower in accordance with the regulations of Paragraph (e) of this Section.

At a height not lower than the minimum base height nor higher than the maximum base height specified for the applicable district, a setback with a minimum depth of 10 feet shall be provided from the #street wall# of the base. The provisions of Paragraphs (c)(2) through (c)(4) of Section 23-662 (Maximum height of buildings and setback regulations) shall apply to such setbacks.

(h) Within 70 feet of the #shoreline#

Within 70 feet of the #shoreline#, the height of a #building# along 30 percent of the length of a #zoning lot#, as measured parallel to Ninth Avenue, shall be limited to a maximum height of 30 feet, and the height along the remaining 70 percent may rise to a maximum height of 85 feet.

(i) Maximum #building# height

<u>The maximum #building# height shall be 155 feet, except where</u> <u>towers are provided in accordance with Paragraph (e) of this</u> <u>Section.</u>

(j) Optional tower regulations

For #zoning lots# that have a #lot area# of more than one acre, a "tower" shall be permitted above a height of 125 feet, provided that:

- (6) the gross area of any #story# shall not exceed 9,000 square feet, except that any dormers provided within the setback area shall not be included in such gross area;
- (7) the gross area of any #story# above 205 feet shall not exceed 90 percent of the gross area of the highest #story# that is located entirely below a height of 205 feet;
- (8) no portion of such tower shall be located within 80 feet of the #shoreline#;
- (9) the width of such tower shall not exceed 100 feet, as measured parallel to Ninth Avenue. Such width shall be measured in plan and shall include the total width of the combined #lot coverage# of all #stories# above 125 feet; and
- (10) The maximum height of such tower shall not exceed 245 feet.

#Zoning lots# with a #lot area# in excess of 1.5 acres may contain a second tower, provided that the heights of the two towers differ by at least 50 feet from each other, and provided that the combined width of the towers does not exceed 140 feet, as measured parallel to Ninth Avenue. Such width shall be measured in plan and shall include the total width of the combined #lot coverage# of all #stories# above 125 feet.

<u>142-44</u>

Height and Setback for Zoning Lots in Subarea A3 With More Than 100 Feet of Shoreline

In Subarea A3, as shown on Map 1 (Special Inwood District – Subdistricts and Subareas) in the Appendix to this Chapter, for #zoning lots# that have a #shoreline# with a length of more than 100 feet, the height and setback regulations of this Section shall apply:

(e) Base along West 207th Street and Ninth Avenue

Along the West 207th Street and Ninth Avenue frontages, all #buildings# shall have a minimum base height of 60 feet, or the height of the #building#, whichever is less, and a maximum base height of 105 feet. The #street wall# location requirements of Paragraph (a)(1) and (2) of Section 35-651 shall apply along both #streets#. The boundary of any easement required for a #street# or sidewalk widening, pursuant to Section 142-64 shall be considered the #street line# for the purpose of this Section.

At a height not lower than the minimum base height nor higher than the maximum base height, a setback with a minimum depth of 10 feet shall be provided from the #street wall# of the base. The provisions of Paragraphs (c)(2) through (c)(4) of Section 23-662 (Maximum height of buildings and setback regulations) shall apply to such setbacks.

(f) Within 70 feet of the #shoreline#

Within 70 feet of the #shoreline#, the maximum #building# height shall be 85 feet.

(g) Within 30 feet of former West 208th Street

Within 30 feet of Former West 208th Street, as shown on Map 1 in the Appendix to this Chapter, the height of a #building# along 30 percent of the length of a #zoning lot#, as measured along the former extent of West 208th Street, shall not exceed 30 feet, and the height of the remaining 70 percent may rise to a maximum height of 85 feet.

(h) Maximum #building# height

Within the portion of the #zoning lot# that is beyond 100 feet of West 207th Street, the maximum #building# height shall be limited to 145 feet. Within the portion of the #zoning lot# that is within 100 feet of West 207th Street, the maximum #building# height shall be 175 feet, except where towers are provided in accordance with Paragraph (e) of this Section.

(f) Optional tower regulations

For #zoning lots# that have a #lot area# of more than one acre, a "tower" shall be permitted above a height of 175 feet within the portion of the #zoning lot# that is within 100 feet of West 207th Street, provided that:

- (4) the gross area of any #story# shall not exceed 10,000 square feet, except that any dormers provided within the setback area shall not be included in such gross area;
- (5) the gross area of any #story# above 255 feet shall not exceed 90 percent of the gross area of the highest #story# that is located entirely below a height of 255 feet; and
- (6) The maximum height of such tower shall not exceed 295 feet.

<u>142-45</u> <u>Height and Setback for Zoning Lots in Subarea B1 With More</u> <u>Than 100 Feet of Shoreline</u>

<u>In Subarea B1, as shown on Map 1 (Special Inwood District –</u> <u>Subdistricts and Subareas) in the Appendix to this Chapter, for</u>

#zoning lots# that have a #shoreline# with a length of more than 100 feet, the height and setback regulations of Section 142-43 (Height and Setback for Sites in Subarea A2 With More Than 100 Feet of Shoreline) shall apply, except that paragraph (e) of such Section shall be modified to allow the gross area of any #story# in a tower to be up to 10,000 square feet and to rise to a height of 265 feet, provided that the gross area of any #story# above 225 feet shall not exceed 90 percent of the gross area of the highest #story# that is located entirely below 225 feet. The #visual corridor# located between a line Parallel to and 20 feet south of the prolongation of the centerline of West 218th Street and a line parallel to and 30 feet north of such centerline established by Section 142-60 (INWOOD WATERFRONT ACCESS PLAN) shall be treated as a narrow #street line# for the purposes of applying all height and setback regulations.

142-46

Height and Setback in Subarea B3

In Subarea B3, as shown on Map 1 (Special Inwood District -Subdistricts and Subareas) in the Appendix to this Chapter, the maximum #building# height shall be 125 feet within 10 feet of a #street line#. Beyond 10 feet of a #street line#, the maximum #building# height shall be 265 feet.

<u>142-47</u>

Height and Setback in Subarea B4

In Subarea B4, as shown on Map 1 (Special Inwood District -Subdistricts and Subareas) in the Appendix to this Chapter, the height of a #building# within 10 feet of a #street line# shall not exceed 125 feet. Portions of #buildings# located beyond 10 feet of a #street line# may rise to a maximum height of 210 feet. Any #development# or #enlargement# with frontage on West 218th Street must provide a sidewalk widening with a minimum depth of five feet along such frontage. Any #development# or Henlargement# with frontage on Ninth Avenue must provide a sidewalk widening with a minimum depth of five feet along such frontage.

Special Regulations for Certain Sites in Subdistrict C In Subdistrict C, as shown on Map 1 (Special Inwood District Subdistricts and Subareas) in the Appendix to this Chapter, for #zoning lots# that share a #side lot line# with an adjacent #zoning lot# that is #developed# with a #building# constructed prior to December 15, 1961 that contains #residences# with #legally required windows# facing and located within 15 feet of the shared #side lot line#, the underlying height and setback provisions shall be modified by the provisions of this Section.

The #street wall# location provisions of Paragraph (b)(1) of Section 35-651 shall apply except that where an adjoining #zoning lot# contains #residences# with #legally required windows# facing and within 15 feet of a shared #side lot line#, the #street wall# of a #building# need not extend along the entire #street frontage of such a #zoning heed not extend along the entire #street# frontage of such a #zoning lot# if an open area is provided above the level of the first #story# or a height of 15 feet, whichever is lower, along the entire shared #side lot line#. Where such an open area is provided, the #street# frontage of such open area may be excluded for the purpose of applying the #street wall# location provisions of Paragraph (b)(2) of Section 35-651.

In addition, where an open area with a depth of at least 15 feet, as measured perpendicular from the shared #side lot line#, and is provided in the form of a recess, #court# or other open area is provided along shared #side lot line#, and such open area is provided adjacent to all portions of a #building# on an adjoining #zoning lot# that gentian #facilly received within that contain #legally required windows# facing and located within 15 feet of the shared #side lot line#, the maximum height for the #building# set forth in Section 23-662, 23-664, 35-652 or 35-654, as applicable, may be increased by 10 feet; and the maximum number of #stories#, if applicable, may be increased by one.

#Zoning lots# may apply the regulations of this Section along multiple #side lot lines# where applicable, but in no case shall the permitted #building# height be increased by more than one #story# or 10 feet, whichever is lower.

<u>142-49</u> <u>Height and Setback for Certain Zoning Lots in Subdistricts C</u> <u>and D</u>

In Subdistricts C and D, as shown on Map 1 (Special Inwood District – Subdistricts and Subareas) in the Appendix to this Chapter, all #non-residential buildings# in C4 and C6 Districts shall follow the (Modified height and setback regulations of Paragraph (b) of Section 23-664 (Modified height and setback regulations for certain Inclusionary Housing buildings or affordable independent residences for seniors) for the applicable residential equivalent.

In Subdistrict D, all #developments# or #enlargements# on zoning lots# within M1-4/R7A and M1-4/R9A Districts shall follow the height and setback regulations of Paragraph (b) of Section 23-664, for the applicable #Residence District#, except portions of #zoning lots# that are located within 30 feet of West 201st Street shall be limited to a maximum #building# height to 85 feet.

In Subdistricts C and D, for portions of #zoning lots# located <u>within 100 feet of a #street# that contains an elevated rail line,</u> the underlying height and setback regulations shall be modified as follows:

- the minimum required base height shall be 25 feet; (d)
- the maximum permitted #building# height shall be 165 feet and the maximum number of #stories# shall be 16; and <u>(e)</u>
- along the frontage of a #street # that contains an elevated rail line, the #street wall # location regulations of Paragraph (a)(1) of (f) Section 35-651 shall apply.

142-50 SPECIAL OFF-STREET PARKING AND LOADING REGULATIONS

The underlying off-street parking and loading regulations are modified by the provisions of this Section, inclusive.

142 - 51

Required Accessory Parking Spaces for Residences

<u>The requirements of Sections 25-23 (Requirements Where Group</u> Parking Facilities Are Provided) are modified to require #accessory residential# off-street parking spaces for a minimum of 20 percent of new #residences#, The number of #accessory# off-street parking spaces required may be reduced or waived as set forth in the underlying district regulations.

42-52

Required Accessory Parking Spaces for Commercial or Community Facility Uses in Certain Districts

C4-5D Districts.

<u>142-53</u> Public Use of Accessory Parking

All required or permitted #accessory# off-street parking spaces may be made available for public use. However, any such space shall be made available to the occupant of a #residence# to which it is #accessory# within 30 days after written request for such space is made to the landlord.

142-54

Accessory Parking on a Roof in Subarea A1

In Subarea A1, the underlying off-street parking regulations of Section 44-11 (General Provisions) are modified to permit #accessory# parking to be located on the roof of any #story# of a #building#.

142-55Curb Cuts

Curb cuts accessing off-street parking facilities or loading berths shall not be permitted along the #streets# specified as a Type 1 or Type 2 primary street on Map 2 (Special Inwood District –Ground Floor Use and Curb Cut Regulations) in the Appendix to this Chapter on #zoning lots# that also have frontage on a #street# that is not specified on Map 2.

142-60

INWOOD WATERFRONT ACCESS PLAN

The provisions of Article VI, Chapter 2, (Special Regulations Applying in the Waterfront Area), shall apply, except as superseded, supplemented or modified by the provisions of this Section, inclusive.

<u>Map 4 (Waterfront Access Plan: Parcel Designation), Map 5</u> (Waterfront Access Plan: Public Access Areas), and Map 6 (Waterfront Access Plan: Visual Corridors) in the Appendix to this Chapter show the boundaries of the area comprising the Inwood Waterfront Access Plan, boundaries of parcels within the Plan, and the location of certain features mandated or permitted by the Plan.

The Plan has been divided into parcels consisting of tax blocks and lots and other lands as established on [date of adoption], as follows:

Parcel 1:	block 2215, lots 877 and 885; and block 2197, lots
	<u>67, 71, 74 and 174</u>
<u>Parcel 2/3:</u>	block 2197, lot 47 and 75
Parcel 4:	block 2197, portion of lot 1
Parcel 5:	<u>block 2188, lot 1</u>
Parcel 6:	block 2187, lots 1, 5, 7 and 20
Parcel 7:	block 2185, lots 25, 36 and 51
Parcel 8:	block 2185, lots 1 and 10
Parcel 9:	block 2184, lots 20 and 40

Within the #Special Inwood District#, the parcels of land designated in this Section need not be contiguous for the area to be considered to be a Waterfront Access Plan, pursuant to Section 62-911.

For the purposes of this Section, inclusive, defined terms shall include those listed in Section 12-10 (DEFINITIONS) and Section 62-11 (Definitions).

142-61

Lot area and waterfront public access area requirements For the purposes of determining requirements for #waterfront public access areas#, #lot area# shall not include any portion of a #zoning# lot that is seaward of the #shoreline. For the purposes of determining the applicability of #waterfront public access area# requirements, pursuant to Section 62-52, all #zoning lots# with portions located within 40 feet of the #shoreline# shall be considered #waterfront zoning lots#.

On Parcel 1, as shown on Map 4 (Waterfront Access Plan: Parcel Designation) in the Appendix to this Chapter, for the purposes of calculating the total #waterfront public access area# requirements on a "granting lot," as described in Section 142-23 (Floor Regulations in Subarea B2 and B3), #lot area# shall be the combined #lot area# of all "granting lots" and all "receiving lots."

<u>142-62</u> <u>Tip of Manhattan, Subdistrict B</u>

In Tip of Manhattan Subdistrict B, for Parcels 1 and 2/3, as shown on Map 4 (Waterfront Access Plan: Parcel Designation) in the Appendix to this Chapter, the following regulations shall apply.

(b) Applicability of #waterfront public access area requirements# to Use Group 16

In Subarea B1, as shown on Map 1, #developments# of #buildings# containing exclusively commercial or public utility vehicle storage, including #accessory# fuel pumps, as listed in Use Group 16C, shall be exempted from #waterfront public access area# requirements.

- (c) #Shore public walkways#
 - (4) the minimum width of a #shore public walkway# set forth in Section 62-53 (Shore Public Walkways) shall be reduced to 20 feet;
 - (5) the minimum width of the screening buffer shall be five feet;
 - (6) on Parcel 1, no #shore public walkway# shall be required.
- (f) #Upland connections#

On Parcel 2/3, #upland connections# shall be provided along the shared boundary between Parcels 1 and Parcel 2/3, and within the area located between a line parallel to and 20 feet south of the prolongation of the centerline of West 218th Street and a line parallel to and 30 feet north of such centerline.

- (g) #Supplemental public access areas#
 - (1) on Parcel 1, #supplemental public access area# shall be bounded by Ninth Avenue to the west, the shared boundary of Parcels 1 and 2/3 to the south, and the stabilized shore to the east. Section 62-571 (Location and area requirements for supplemental public access areas) shall not apply to such #supplemental public access area#;
 - (2) on Parcel 2/3, #supplemental public access area#, if required, shall be located at the intersection of the #upland connection# and the #shore public walkway#. Section 62-571 shall be modified to allow the longest side of such. #supplemental public access area# to adjoin the #upland connection# provided that the maximum depth measured perpendicular to the #upland connection# does not exceed 1.5 times the width measured parallel to the #upland connection#.
- (h) #Visual corridors#

#Visual corridors# shall be provided at three locations as shown on Map 6 (Waterfront Access Plan: Visual Corridors) in the Appendix to this Chapter:

- (1) within the prolongation of the #street lines# of West 220th Street;
- (2) within the prolongation of the #street lines# of Ninth Avenue;
- (3) within the area located between a line parallel to and 20 feet south of the prolongation of the centerline of West 218th Street and a line parallel to and 30 feet north of such centerline. In the event that such #visual corridor abuts# an open area with a minimum depth of 20 feet along the entire length of such #visual corridor#, and an easement for such open area has been recorded against the property, the minimum dimension of a #visual corridor# set forth in 62-512 (Dimensions of visual corridors) may be reduced to 30 feet.

<u>142-63</u>

Sherman Creek Subdistrict A

In the Sherman Creek Subdistrict A, Parcels 5, 6, 7, 8 and 9, as shown on Map 4 (Waterfront Access Plan: Parcel Designation) in the Appendix to this Chapter, the following regulations shall apply.

- (c) #Shore public walkways#
 - (1) #Waterfront zoning lots# that have a #shoreline# measuring more than 100 feet shall provide a #shore public walkway# as required by Section 62-53 (Requirements for Shore Public Walkways).
 - (2) #Zoning lots# within or partially within 40 feet of the #shoreline# that do not #abut# the #shoreline#, or that contain a #shoreline# measuring 100 feet or less shall provide either:
 - (i) a #shore public walkway#, located partly on the #zoning lot# and partly on an adjoining #waterfront zoning lot#; or
 - a #shore public walkway# on any portion of the #zoning lot# within 40 feet of the #shoreline#. Such #shore public walkway# shall have a minimum width of 14 feet, and its pedestrian circulation path shall connect to and provide access from adjoining public #streets#, parks or public places. Such #shore public walkway# shall extend beyond 40 feet of the #shoreline# as necessary to satisfy the minimum dimensional requirements, but the total area of the #shore public walkway# need not exceed an area equivalent to that portion of the #zoning lot# within 40 feet of the #shoreline#. The provisions of Section 62-62 (Design Requirements for Shore Public Walkways and Supplemental Public Access Areas) shall be modified to allow the circulation path to have a minimum width of 10 feet and to be located entirely beyond 10 feet from the #shoreline#. In addition, for Parcels 6, 7 or 8, the planting requirements set forth in paragraph (c)(1) of Section 62-62 need not apply.

Where the #zoning lot# does not include all of the adjacent #shoreline#, the design of the #shore public walkway# shall be compatible with the future improvement of public access areas on the land between the #zoning lot# and the #shoreline#.

- (3) The primary circulation path required, pursuant to Section 62-62 shall be provided at a minimum elevation of 7.5 feet above the #shoreline#, except that such requirement need not include portions of a circulation path that slope downward to meet the elevation of an existing publicly accessible sidewalk.
- (d) <u>#Supplemental public access areas</u>#

On Parcel 5, no #supplemental public access area# shall be required. 42-64

Special Regulations on Parcel 5

 (b) Section 62-811 (Waterfront public access and visual corridors) shall not apply to Parcel 5, as shown on Map 4 (Waterfront Access Plan: Parcel Designation) in the Appendix to this Chapter. In lieu thereof, the following regulations shall apply. Required Certification

<u>No excavation or building permit shall be issued for any</u> #development# on Parcel 5 until the Chairperson of the City Planning Commission has certified to the Department of Buildings, that:

- (1) a site plan has been submitted showing compliance with the provisions of Sections 62-50 (GENERAL REQUIREMENTS FOR VISUAL CORRIDORS AND WATERFRONT PUBLIC ACCESS AREAS) and 62-60 (DESIGN REQUIREMENTS FOR WATERFRONT PUBLIC ACCESS AREAS) as modified by Section 142-60 (INWOOD WATERFRONT ACCESS PLAN);
- (2) the Chairperson has certified that an easement, the requirements for which shall be determined in consultation with the Department of Transportation, has been provided to enlarge the adjoining mapped #streets#, an instrument creating such easement has been recorded in the Office of the City Register, and a certified copy of such easement has been submitted to the Department of City Planning; and
- (3) an acceptable restrictive declaration is executed and filed, pursuant to Section 62-74 (Requirements for Recordation).
- (c) Buildout of Adjoining #Streets#

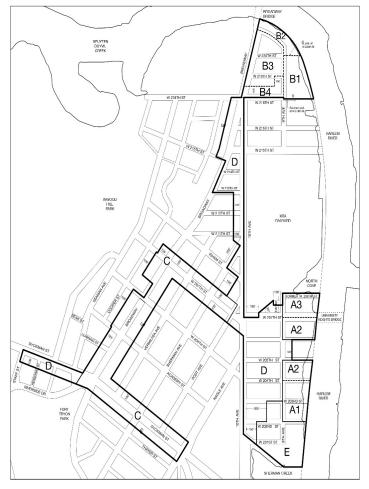
No certificate of occupancy for any #development# on Parcel 5 shall be issued until the Department of Buildings has been furnished with a certification by the Department of Transportation that adjoining mapped #streets# have been built out to Department of Transportation standards.

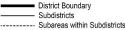
Within 45 days of receipt of a complete application, the Chairperson shall either certify that the proposed #development# complies with

the requirements of this Section or disapprove such application, citing the nature of any failure to comply. Failure to certify or disapprove such application within the 45 day period will release the Department of Buildings or the Department of Business Services from any obligation to withhold the excavation or building permit and authorize such agency to determine compliance with the provisions of this Section.

<u>APPENDIX</u> <u>Special Inwood District Plan</u>

Map 1. Special Inwood District – Subdistricts and Subareas



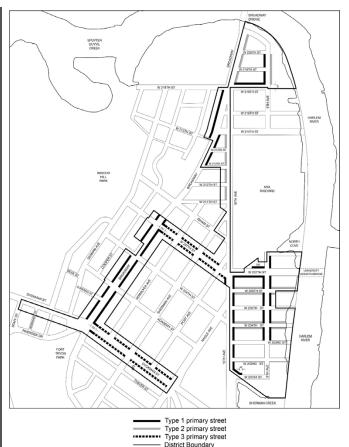


Subdistricts and Subareas:

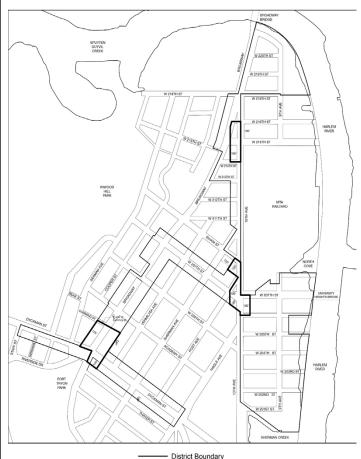
A – Sherman Creek Subdistrict A Subarea A1

- Subarea A2 Subarea A3
- B Tip of Manhattan Subdistrict B Subarea B1 Subarea B2
 - Subarea B3 Subarea B4
- C Commercial "U" Subdistrict C
- **D** Upland Area Subdistrict **D**
- E Infrastructure Zone Subdistrict E

<u>Map 2. Special Inwood District – Ground Floor Use and Curb Cut</u> <u>Regulations</u>

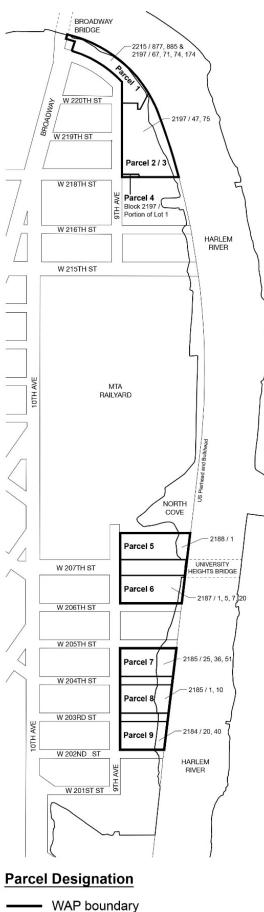


Map 3. Special Inwood District – Transit Easement Zones



Transit Improvement Zone

Map 4. Waterfront Access Plan: Parcel Designation



Parcel line

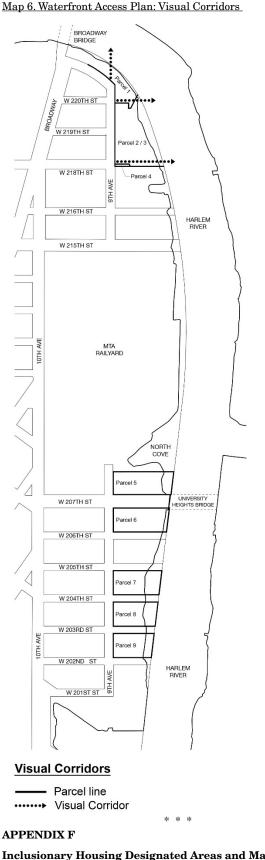
2185 / 1, 10 Tax Block / Lot numbers

BROADWAY W 220TH ST ADWAY BPC W 219TH ST W 218TH ST -Parcel 4 W 216TH ST HARLEM W 215TH ST MTA RAILYARD NORTH Parcel 5 UNIVERSITY W 207TH ST EIGHTS BRIDGI Parcel 6 W 206TH ST W 205TH ST W 204TH ST W 203RD ST AVE HT01 W 202ND ST HARLEM RIVER N W 201ST ST **Public Access Areas**

Map 5. Waterfront Access Plan: Public Access Areas

Parcel line

- Shore Public Walkway 20-ft minimum required
- Shore Public Walkway 40-ft minimum required, or as modified by Section 142-63(a)
- Supplemental Public Access Area
- Upland Connection (Designated Location)

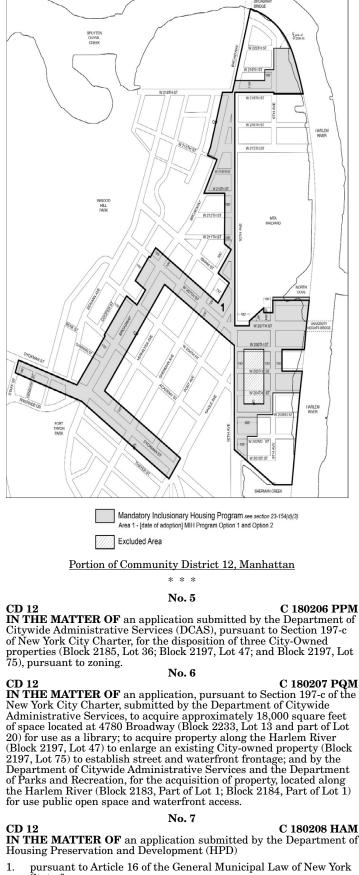


Inclusionary Housing Designated Areas and Mandatory Inclusionary Housing Areas

MANHATTAN

* *

<u>Manhattan Community District 12</u> <u>Map 1 – (date of adoption)</u>



- State for: a) the designation of properties located at 4780 Broadway
 - (Block 2233, Lot 13) and 630 Academy Street (Block 2233, p/o Lot 20), as an Urban Development Action Area; and
 - b) an Urban Development Action Area Project for such area; and

CD 3

2. pursuant to Section 197-c of the New York City Charter for the disposition of property to a developer selected by HPD

to facilitate affordable housing and community facility space in Borough of Manhattan, Community District 12.

No. 8 C 180073 MMM

CD 12 C 180073 MMM IN THE MATTER OF an application, submitted by The New York City Economic Development Corporation, pursuant to Sections 197-c and 199 of the New York City Charter and Section 5-430 *et seq.* of the New York City Administrative Code for an amendment to the City Map involving:

- the elimination, discontinuance and closing of Exterior Street between West 202nd Street and West 208th Street;
- the elimination, discontinuance and closing of Academy Street between the U.S. Pierhead and Bulkhead Line and West 201st Street;
- the elimination, discontinuance and closing of West 201st Street and West 208th Street between the U.S. Pierhead and Bulkhead Line and Ninth Avenue;
- the elimination, discontinuance and closing of a volume of a portion of West 203rd Street between Ninth Avenue and the U.S. Pierhead and Bulkhead Line;
- the adjustment of grades and block dimensions necessitated thereby;

including authorization for any acquisition or disposition of real property related thereto in accordance with Map No. 30254 dated January 11, 2018 and signed by the Borough President.

NOTICE

On Wednesday May 9, 2018, at 10:00 A.M., at the CPC Public Hearing Room, located at 120 Broadway, Lower Concourse in Lower Manhattan, a public hearing is being held by the City Planning Commission to receive comments related to a Draft Environmental Impact Statement (DEIS) concerning an application by the Economic Development Corporation of the City of New York (EDC) for approval of several discretionary actions (ULURP Nos. 180204 ZMM, N180205 ZRM and 180206 PPM, 180207 PQM 180208 HAM, 180073 MMM) including zoning map amendments, zoning text amendments, the disposition of City-Owned property and designation/approval of an Urban Development Action Area Project (UDAAP) in the Inwood neighborhood of Manhattan Community District 12.

The public hearing will also consider a modified application proposed by the applicant (C 180204(A) ZMM and N 180204(A) ZRM).

These actions are intended to preserve the existing building fabric in areas west of Tenth Avenue, extend the mixeduse character of Inwood east to the Harlem River, provide neighborhood access to the Harlem River, redevelop the existing Inwood Library with a new mixed-use affordable housing and library development, and facilitate the development of new affordable housing.

Written comments on the DEIS are requested and will be received and considered by the Office of the Deputy Mayor for Housing and Economic Development (DME), the Lead Agency, until Tuesday, May 21, 2018.

This hearing is being held, pursuant to the State Environmental Quality Review Act (SEQRA) and City Environmental Quality Review (CEQR), CEQR No. 17DME007M.

Nos. 9, 10 & 11 EAST 14TH STREET AND IRVING PLACE No. 9

CD 3

C 180201 ZMM

IN THE MATTER OF an application submitted by Fourteenth at Irving, LLC and the NYC Economic Development Corporation, pursuant to Sections 197-c and 201 of the New York City Charter for the amendment of the Zoning Map, Section No. 12c:

- 1. changing from a C6-1 District to a C6-4 District property, bounded by a line midway between East 14th Street and East 13th Street, the southerly centerline prolongation of Irving Place, East 13th Street, and a line 475 westerly of Third Avenue;
- changing from a C6-2A District to a C6-4 District property, bounded by a line midway between East 14th Street and East 13th Street, a line 325 feet westerly of Third Avenue, East 13th Street, and the southerly centerline prolongation of Irving Place; and

3. changing from a C6-3X District to a C6-4 District property, bounded by East 14th Street, a line 325 feet westerly of Third Avenue, a line midway between East 14th Street and East 13th Street, and the southerly centerline prolongation of Irving Place;

as shown on a diagram (for illustrative purposes only) dated January 29, 2018, and subject to the conditions of the CEQR Declaration E-457.

No. 10

N 180202 ZRM

IN THE MATTER OF an application submitted by Fourteenth at Irving, LLC and New York City Economic Development Corporation, pursuant to Section 201 of the New York City Charter, for an amendment of the Zoning Resolution of the City of New York, modifying Article VII, Chapter 4 (Special Permits by the City Planning Commission) and modifying Appendix F for the purpose of establishing a Mandatory Inclusionary Housing area.

Matter <u>underlined</u> is new, to be added; Matter struck out is to be deleted;

Matter within # # is defined in Section 12-10:

* * * indicates where unchanged text appears in the Zoning Resolution

ARTICLE VII - ADMINISTRATION

Chapter 4 – Special Permits by the City Planning Commission

* * *

74-72

Bulk Modification

74-721

Height and setback and yard regulations

a) In C4-7, C5-2, C5-3, C5-4, C6-1Å, C6-4, C6-5, C6-6, C6-7 or M1-6 Districts, the City Planning Commission may permit modification of the height and setback regulations, including tower coverage controls, for #developments# or #enlargements# located on a #zoning lot# having a minimum <u>#lot</u> area<u>#</u> of 40,000 square feet or occupying an entire #block#.

In C5-3, C6-6 and C6-7 Districts on such #zoning lots#, <u>and in</u> <u>C6-4 Districts as set forth in Paragraph (e) of this Section</u>, the Commission also may modify #yard# and court regulations, and regulations governing the minimum required distance between #buildings# and/or the minimum required distance between #legally required windows# and walls or #lot lines#, provided that the Commission finds that such modifications:

- (1) provide a better distribution of #bulk# on the #zoning lot#;
- (2) result in a better relationship of the #building# to open areas, adjacent #streets# and surrounding development; and
- (3) provide adequate light and air for #buildings# on the #zoning lot# and neither impair access to light and air to #legally required windows# in adjacent #buildings# nor adversely affect adjacent #zoning lots# by unduly restricting access to light and air to surrounding #streets# and properties.

As a condition of this special permit, if any open area extending along a #side lot line# is provided at any level, such open area shall be at least eight feet in width.

* * *

(e) The City Planning Commission may also permit modification of all #bulk# regulations as set forth in paragraph (a) of this Section on #zoning lots# with a minimum #lot area# of 30,000 square feet, where such #zoning lot# is located in a C6-4 District in Manhattan Community District 3, has frontage on a #wide street# and existed on [date of adoption].

* * *

* * *

* * *

APPENDIX F

Inclusionary Housing Designated Areas and Mandatory Inclusionary Housing Areas

MANHATTAN

Manhattan Community District 3

Map 2 – [date of adoption]

[PROPOSED MAP]



Mandatory Inclusionary Housing Program Area see Section 23-154(d)(3)

Area 1 — [date of adoption] MIH Program Option 1 and Option 2

Portion of Community District 3, Borough of Manhattan

* * * No. 11

C 180203 ZSM **CD** 3 IN THE MATTER OF an application submitted by Fourteenth at Irving, LLC, pursuant to Sections 197-c and 201 of the New York City Charter for the grant of a special permit, pursuant to Section 74-721* of the Zoning Resolution to modify the rear yard regulations of Section 23-53 (Rear Yards) and the height and setback regulations of Section 33-43 (Maximum Height of Walls and Required Setbacks) to facilitate the development of a 21-story commercial building on property, located at 124 East 14th Street (Block 559, Lots 16 & 55), in a C6-4** District, partially within the Special Union Square District, Borough of Manhattan, Community District 3.

 \ast Note: Section 74-721 of the Zoning Resolution is proposed to be changed under a concurrent related application for a Zoning Text amendment (N 180202 ZRM).

** Note: The site is proposed to be rezoned by changing from existing C6-1, C6-2A and C6-3X Districts to a C6-4 District under a concurrent related application for a Zoning Map change (C 180201 ZMM).

Plans for this proposal are on file with the City Planning Commission, and may be seen, at 120 Broadway, 31st Floor, New York, NY 10271-0001.

BOROUGH OF BROOKLYN No. 12

CD 13

N 180317 PXK

a25-m9

IN THE MATTER OF a Notice of Intent to acquire office space submitted by the Department of Citywide Administrative Services, pursuant to Section 195 of the New York City Charter for use of property, located at 2926 West 19th Street (entirety of Block 7060) (Human Resources Administration offices).

YVETTE V. GRUEL, Calendar Officer City Planning Commission 120 Broadway, 31st Floor, New York, NY 10271 Telephone (212) 720-3370

ð

COMMUNITY BOARDS

■ PUBLIC HEARINGS

NOTICE IS HEREBY GIVEN that the following matters have been scheduled for public hearing by Community Board:

BOROUGH OF BROOKLYN

COMMUNITY BOARD NO. 03 - Monday, May 7, 2018, 7:00 P.M., 1368 Fulton Street, Brooklyn, NY.

#C150252 PQK LSSNY Early Life Center

IN THE MATTER OF an application submitted by the Administration for Children's Services and the Department of Citywide Administrative Services, pursuant to Section 197-c of the New York City Charter, for (Block 1624, Lot I) for continued use as a child care center.

• m1-7

NOTICE IS HEREBY GIVEN that the following matters have been scheduled for public hearing by Community Board:

BOROUGH OF QUEENS

COMMUNITY BOARD NO. 11 - Monday, May 7, 2018, 7:30 P.M., M.S. 158, 46-35 Oceania Street, Bayside, NY.

Cal. No. 624-68-BZ

An application has been submitted to the NYC Board of Standards and Appeals for an extension of term of a variance previously granted permitting in an R3-2 zoning district, a two-story enlargement to an existing building occupied as a wholesale plumbing supply house, stores, office and an extension of time to obtain a Certificate of Occupancy.

• m1-7

NOTICE IS HEREBY GIVEN that the following matters have been scheduled for public hearing by Community Board:

BOROUGH OF QUEENS

COMMUNITY BOARD NO. 08 - Monday, May 7, 2018, 7:30 P.M., Queens Community Board District Office 8, 197-15 Hillside Avenue, Hollis, NY

BSA# 539-66-BZ

Arthur Stein of 173-12 Operating Co., Inc.

61-19 Fresh Meadow Lane

Block 6902 Lot 18

This application is filed, pursuant to Sections 72-01 and 72-22 of the Zoning Resolution to reopen and amend the variance of a gasoline service station previously granted under BSA Cal. NO.: 539-66-BZ, to permit the proposed reconstruction of an existing gasoline station with a new accessory convenience store.

• m1-7

NOTICE IS HEREBY GIVEN that the following matters have been scheduled for public hearing by Community Board:

BOROUGH OF STATEN ISLAND

COMMUNITY BOARD NO. 01 - Tuesday, May 1, 2018, 8:00 P.M., Staten Island Board Office, 1 Edgewater Plaza, Suite 217, Staten Island, NY.

Agenda

Agenda Two City Planning Applications Nos. N 180234 ZAR and N 180252 ZAR have been submitted for 11 and 17 Haven Esplanade, to build one - two family detached residence at each address in a Special Hillside Preservation District.

Board of Standards & Appeals Application No. 177-06-BZ, 1840 Richmond Terrace - extension of a term for variance and amendment to allow for changes to the prior Board Approval, for an automotive gas station to continue to operate.

NYC Planning Application No C 160401ZMR - 5 Bement Avenue, for an amendment to the zoning map, changing from an R3-1 District to a C2-2 District.

Board of Standards & Appeals Application No. 2017-48-A 36 Hardy Street - mosque and school, partially within the bed of a mapped street.

a30-m1

FRANCHISE AND CONCESSION REVIEW COMMITTEE

■ PUBLIC HEARINGS

PUBLIC NOTICE IS HEREBY GIVEN that the Franchise and Concession Review Committee, will hold a public meeting on Wednesday, May 9, 2018, at 2:30 P.M., at 2 Lafayette Street, 14th Floor, Conference Room, Borough of Manhattan.

NOTE: Individuals requesting Sign Language Interpreters should contact the Mayor's Office of Contract Services, 253 Broadway, 9th Floor,

New York, NY 10007 (212)788-0010, no later than SEVEN (7) BUSINESS DAYS PRIOR TO THE PUBLIC MEETING.

a30-m9

INFORMATION TECHNOLOGY AND TELECOMMUNICATIONS

PUBLIC HEARINGS

NOTICE OF A FRANCHISE AND CONCESSION REVIEW COMMITTEE ("FCRC") PUBLIC HEARING, to be held on Monday, May 7, 2018, commencing at 2:30 P.M., at 2 Lafayette Street, 14th Floor Auditorium, Borough of Manhattan, relating to: A proposed second amendment to a public communications structure franchise agreement between the City of New York and CityBridge, LLC ("CityBridge"), that will modify (1) the schedule and deployment of Structures to be installed, (2) the criteria applicable to siting of each Structure, (3) the provision of ancillary services, and (4) the timing of franchise composition programs. franchise compensation payments.

A copy of the proposed second amendment may be viewed by appointment at the Department of Information Technology and Telecommunications, 2 Metrotech Center, 4th Floor, Brooklyn, NY 11201, commencing April 16, 2018, through May 7, 2018, excluding Saturdays, Sundays and holidays. Paper copies of the proposed second All payments shall be made at the time of pickup by check or money order made payable to the New York City Department of Finance. The proposed second amendment may also be obtained in PDF form at no cost, by email request. Interested parties should contact franchiseinfo@ doitt.nyc.gov, to request an appointment or a PDF of the amendment.

NOTE: Individuals requesting sign language interpreters or any other accommodation of disability at the public hearing should contact the Mayor's Office of Contract Services, Public Hearing Unit, 253 Broadway, 9th Floor, New York, NY 10007, (212) 788-0010, no later than SEVEN (7) BUSINESS DAYS PRIOR TO THE PUBLIC HEARING. TDD users should call Varian relay service TDD users should call Verizon relay service.

The Hearing may be cablecast on NYCMedia channels.

Accessibility questions: (212) 788-0010, by: Thursday, April 26, 2018, 5:00 P.M.

a16-m7

LANDMARKS PRESERVATION COMMISSION

■ PUBLIC HEARINGS

*6*9

NOTICE IS HEREBY GIVEN that, pursuant to the provisions of Title 25, Chapter 3 of the Administrative Code of the City of New York (Sections 25-303, 25-307, 25-308, 25-309, 25-313, 25-318, 25-320) on Tuesday, May 8, 2018, a public hearing will be held, at 1 Centre Street, 9th Floor, Borough of Manhattan, with respect to the following properties and then followed by a public meeting. The final order and estimated times for each application will be posted on the Landmarks Preservation Commission website, the Friday before the hearing. Any person requiring reasonable accommodation in order to participate in the hearing or attend the meeting, should contact the Landmarks Commission no later than five (5) business days before the hearing or meeting.

454 Fulton Street - Individual Landmark LPC-19-18814 - Block 157 - Lot 9 - Zoning: C5-4 CERTIFICATE OF APPROPRIATENESS

A department store designed by Robert D. Kohn and Charles Butler and built in 1924-1925, and expanded in 1928-1929. Application is to install signage.

565A Carlton Avenue - Prospect Heights Historic District LPC-19-17675 - Block 1137 - Lot 6 - Zoning: R6B **CERTIFICATE OF APPROPRIATENESS**

An Italianate style rowhouse built c. 1869-1880. Application is to construct rear yard and rooftop additions.

17 Bleecker Street - NoHo East Historic District LPC-19-20186 - Block 529 - Lot 50 - Zoning: M1-5B CERTIFICATE OF APPROPRIATENESS

A Neo-Classical style store and loft building, designed by Frederick Ebeling and built in 1909. Application is to legalize the installation of storefront infill, in non-compliance with Certificate of No Effect 19-11252

75 Bank Street - Greenwich Village Historic District LPC-19-23183 - Block 624 - Lot 7504 - Zoning: C1-6 CERTIFICATE OF APPROPRIATENESS

An apartment house, designed by Irving Margon and built in 1938.

Application is to legalize the removal of stairs and the installation of a service ramp and security cameras and conduit without Landmarks Preservation Commission permit(s).

428 Lafayette Street - NoHo Historic District LPC-19-22891 - Block 545 - Lot 40 - Zoning: M1-5B CERTIFICATE OF APPROPRIATENESS

A Greek Revival style townhouse, designed by Seth Geer and built in 1832-33. Application is to alter an entrance bay and install a throughwindow louver.

89 Greene Street - SoHo-Cast Iron Historic District LPC-19-20018 - Block 500 - Lot 7507 - Zoning: M1-5A CERTIFICATE OF APPROPRIATENESS

A store and loft building, designed by J.B. Snook and built in 1886-87. Application is to install a bracket sign.

120 Prince Street - SoHo-Cast Iron Historic District LPC-19-17979 - Block 500 - Lot 16 - Zoning: M1-5A CERTIFICATE OF APPROPRIATENESS

A store and light manufacturing building, designed by Fred S. Schlesinger and built in 1892-93. Application is to legalize the installation of a flagpole without Landmarks Preservation Commission permit(s).

30 East 21st Street - Ladies' Mile Historic District LPC-19-18706 - Block 849 - Lot 55 - Zoning: M1-5M CERTIFICATE OF APPROPRIATENESS

A Neo-Renaissance style store and loft building, designed by Ralph Samuel Townsend and built in 1897-98. Application is to install a barrier-free access ramp.

950 Park Avenue - Park Avenue Historic District LPC-19-19188 - Block 1493 - Lot 37 - Zoning: R10 CERTIFICATE OF APPROPRIATENESS A Renaissance Revival style apartment building, designed by J.E.R.

Carpenter and built in 1919-20. Application is to replace windows.

1065 Park Avenue - Park Avenue Historic District LPC-19-13316 - Block 1516 - Lot 1 - Zoning: R10 CERTIFICATE OF APPROPRIATENESS

A Modern style apartment building, designed by Stephen C. Lyras and built in 1969-73. Application is to establish a master plan governing the future installation of windows.

157 East 70th Street - Upper East Side Historic District LPC-19-22629 - Block 1405 - Lot 24 - Zoning: R8B R9X CERTIFICATE OF APPROPRIATENESS

An altered rowhouse originally built c. 1879, with the current façade built, pursuant to Certificate of Appropriateness 95-0132. Application is to alter the facade, ironwork and areaway.

2633 Adam Clayton Powell Jr. Boulevard - Individual

Landmark LPC-19-21410 - Block 2016 - Lot 60- Zoning: R7-2 ADVISORY REPORT

A housing project designed by Archibald Manning Brown, and built in 1936-1937. Application is to replace storefront infill, install new window and door openings, a skylight, a canopy, and signage.

1680 Lexington Avenue - Individual Landmark LPC-19-23899 - Block 1633 - Lot 13 - Zoning: R7-2 BINDING REPORT

A Neo-Grec style public school building, designed by David I. Stagg and built in 1879-82. Application is to install signage in the yard and an air conditioning unit in the alley.

799 Fort Washington Avenue - Individual Landmark LPC-19-20929 - Block 2179 - Lot 701 - Zoning: R7-2 CERTIFICATE OF APPROPRIATENESS

A museum complex composed of portions of medieval buildings and modern structures, designed by Charles Collens and built between 1934 and 1938. Application is to replace a window.

a25-m8

NOTICE IS HEREBY GIVEN that, pursuant to the provisions of Title 25, Chapter 3 of the Administrative Code of the City of New York (Sections 25-303, 25-307, 25-308, 25-309, 25-318, 25-318, 25-320) on *Tuesday, May* 8, 2018, at 9:30 A.M., a public hearing will be held, at 1 Centre Street, 9th Floor, Borough of Manhattan, with respect to the following properties and then followed by a public meeting. The final order and estimated times for each application will be posted on the Landmarks Preservation Commission website, the Friday before the hearing. Please note that the order and estimated times are subject to change. Any person requiring reasonable accommodation in order to participate in the hearing or attend the meeting, should contact the Landmarks Commission no later than five (5) business days before the hearing or meeting.

ITEM TO BE HEARD

ITEM No. 1 LP-2599

> **Proposed Boerum Hill Historic District Extension**, Borough of Brooklyn

AREA I

Area I of the proposed Boerum Hill Historic District Extension consists of the property, bounded by a line beginning on the southern curbline of Dean Street at a point on a line extending northerly from a portion of the western property line of 86 Dean Street, then extending southerly along the western property line of 86 Dean Street, southerly along the western property line of 90 Bergen Street to the southern curbline of Bergen Street easterly to a point on a line extending northerly from the western property line of 90 Bergen Street, then extending southerly along the western property line of 90 Bergen Street, easterly along the southern property line of 90 Bergen Street to 134 Bergen Street, northerly along the eastern property line of 134 Bergen Street to the centerline of Bergen Street easterly along said centerline to its intersection with the centerline of Hoyt Street, then along said centerline of Hoyt Street to a point formed by its intersection with a line extending easterly from the southern curbline of Dean Street, then following the curbline of Dean Street to the point extending northerly from the western property line of 86 Dean Street.

AREA II

Area II of the proposed Boerum Hill Historic District Extension consists of the property, bounded by a line beginning on the eastern curbline of Nevins Street at a point on a line extending westerly from the northern property line of 245 Bergen Street, then extending southerly along the curbline of Nevins Street to a point on a line extending westerly along the southern property lines of 258 Wyckoff Street then extending westerly along the southern property line of 258 Wyckoff Street to 196 Wyckoff Street aka 169 Bond Street, the extending northerly along the centerline of Bond Street to the intersection of a line extending westerly from the northern property line of 143 Bond Street, then easterly along the northern property line of 143 Bond Street, southerly along a portion of the eastern property line of 143 Bond Street, then easterly along the northern property line of 199 Bergen Street to the point of beginning.

AREA III

Area III of the proposed Boerum Hill Historic District Extension consists of the property, bounded by a line beginning on the southern curbline of Atlantic Avenue at a point on a line extending northerly from the eastern property line of 428 Atlantic Avenue then following southerly the eastern property line of 428 Atlantic Avenue, then westerly along the southern property line of 428 Atlantic Avenue to 426 Atlantic Avenue, northerly along a portion of the western property line of 426 Atlantic Avenue, then westerly along the southern property line of 424 Atlantic Avenue to 414 Atlantic Avenue, then southerly along a portion of the eastern property line of 414 Atlantic Avenue, then westerly to the intersection of the centerline of Bond Street, then southerly along the centerline of Bond Street to the intersection of the center line of Pacific Street, then following westerly along the centerline of Pacific Street to the intersection of a line extending northerly from the eastern property line of 358 Pacific Street, then southerly along the eastern property line of 358 Pacific Street, then westerly along the southern property line of 358 Pacific Street, northerly along the western property line of 358 Pacific Street to the southern curbline of Pacific Street, then westerly to the intersection of a line extending southerly from the western property line of 351 Pacific Street, following the western property line of 351 Pacific Street to the southern property line of 368 Atlantic Avenue, then westerly along the southern property line of 368 Atlantic Avenue to the eastern curbline of Hoyt Street, then northerly along the western property line of 348 Atlantic Avenue to the intersection of the southern curbline of Atlantic Avenue, then westerly along the southern curbline of Atlantic Avenue to the intersection of a line extending southerly from the western property line of 365 Atlantic Avenue, then northerly along the western property line of 365 Atlantic Avenue, then westerly along the northern property line of 365 Atlantic Avenue, northerly along a portion of the western property line of 367 Atlantic Avenue then easterly along the northern property line of 367 Atlantic Avenue, then southerly along a portion of the eastern property line of 367 Atlantic Avenue, then easterly along the northern property line of 369 Atlantic Avenue to 389 Atlantic Ave, southerly along the eastern property line of 389 Atlantic Avenue to the southern curbline of Atlantic Avenue easterly to the point of beginning.

Accessibility questions: Lorraine Roach-Steele (212) 669-7815 lroach-steele@lpc.nyc.gov, by: Thursday, April 26, 2018, 4:00 P.M. ð

a24-m7

MAYOR'S OFFICE OF CONTRACT SERVICES

■ MEETING

On Tuesday, May 1, 2018, at 2:00 P.M., the New York City Procurement Policy Board, will hold a meeting in the Rockaway Conference Room, of 253 Broadway, 9th Floor, in the Borough of Manhattan. For more information, please contact the Mayor's Office of Contract Services ("MOCS") at (212) 788-0010. If you wish to observe this meeting and require the services of a sign language interpreter, please call the number listed above or contact MOCS via email, at Michael.Smilowitz@ mocs.nyc.gov, no later than April 27, 2018. Accessibility questions: michael.smilowitz@mocs.nyc.gov, by: Friday, April 27, 2018, 1:00 P.M.

X 69

a24-m1

BOARD OF STANDARDS AND APPEALS

PUBLIC HEARINGS

May 22, 2018, 10:00 A.M.

NOTICE IS HEREBY GIVEN of a public hearing, Tuesday morning, May 22, 2018, 10:00 A.M., in Spector Hall, 22 Reade Street, New York, NY 10007, on the following matters:

SPECIAL ORDER CALENDAR

545-56-BZ APPLICANT - Eric Palatnik, P.C., for Williamsbridge Road Realty Corp., owner.

SUBJECT – Application June 27, 2017 – Amendment of a previously approved variance which permitted the operation of an Automotive Service Station (UG 16B). The amendment seeks to convert the existing automotive service bay to an accessory convenience store; Extension of Time to Obtain a Certificate of Occupancy which expired on July 28, 2016; Waiver of the Board's rules. C2-4/R5D zoning district. PREMISES AFFECTED – 2001 Williamsbridge Road aka 1131 Neil Avenue, Block 4306, Lot 20, Borough of Bronx. COMMUNITY BOARD #11BX

60-82-BZ

APPLICANT - Eric Palatnik, P.C., for BP Products North America, owner

SUBJECT - Application July 20, 2016 - Extension of Term (§11-411) of a previously granted variance permitting the operation of an Automotive Service Station (UG 16B) which expired on July 7, 2016.

22-3/R7X zoning district. PREMISES AFFECTED - 60-11 Queens Boulevard, Block 1338, Lot 1,

Borough of Queens. **COMMUNITY BOARD #2Q**

APPEALS CALENDAR

2017-282-A

APPLICANT - Law Office of Steven Simicich, for Lera Property Holdings, LLC, owner.

SUBJECT – Application May 22, 2018 – Proposed construction of three, two family detached buildings where one of the houses will not be fronting on a mapped street contrary to General City Law 36. R3X Special South Richmond District.

PREMISES AFFECTED – 148 Sprague Avenue, Block 7867, Lot 52, Borough of Staten Island.

COMMUNITY BOARD #3SI

2017-323-A

APPLICANT – Marianne Russo, for Kadri Capri, owner. SUBJECT – Application December 20, 2017 – Proposed development of a one-family dwelling not fronting on a mapped street, contrary to General City Law §36. R1-2 zoning district. PREMISES AFFECTED – 108 Croak Avenue, Block 692, Lot 217,

Borough of Staten Island. COMMUNITY BOARD #2SI

May 22, 2018, 1:00 P.M.

NOTICE IS HEREBY GIVEN of a public hearing, Tuesday afternoon, May 22, 2018, 1:00 P.M., in Spector Hall, 22 Reade Street, New York, NY 10007, on the following matters:

ZONING CALENDAR

190-15-BZ

APPLICANT – Francis R. Angelino, Esq., for Carmine Limited, owner. SUBJECT – Application August 19, 2015 – Variance (§72-21) to propose a new six-story and bulkhead mixed building with ground floor commercial use and residential use on the upper floors, located partially within a R6 zoning district and a C2-6 zoning district. PREMISES AFFECTED – 51-57 Carmine Street, Block 582, Lot 35, Borough of Manhattan. COMMUNITY BOARD #2M

2016-4273-BZ

APPLICANT - Akerman LLP, for S & M Enterprises, owner. SUBJECT – Application October 25, 2016 – Variance (§72-21) to permit the legalization of an existing non-conforming replacement advertising sign based upon good-faith reliance. C1-9 zoning district. PREMISES AFFECTED – 669 Second Avenue, Block 917, Lot(s) 21, 24,

30, 32, 34, Borough of Manhattan. COMMUNITY BOARD #6M

2017-287-BZ

APPLICANT - Eric Palatnik, P.C, for Rudolf Abramov, owner. SUBJECT – Application October 27, 2017 – Special Permit (§73-36) to

TUESDAY, MAY 1, 2018

permit the operation of the Physical Culture Establishment (*Retro Fitness*), to be located within the cellar and first floor levels of an existing building contrary to ZR §32-10. C2-3/R3-2 zoning district. PREMISES AFFECTED – 113-03 – 113-11 Springfield Boulevard, Block 11231, Lot 246, Borough of Queens. COMMUNITY BOARD #13Q

2017-296-BZ

APPLICANT – Laurent Fromigue – Caudalie Washington St LLC, for 817-33 Washington Street, LLC, owner; Caudalie USA LLC, lessee. SUBJECT – Application November 9, 2017 – Special Permit (§73-36) to operate a physical culture establishment (*Caudalie*) within an existing building contrary to ZR §42-10. M1-5 zoning district, Gansevoort Market Historic District.

PREMISES AFFECTED – 817-33 Washington Street, Block 644, Lot 33, Borough of Manhattan.

CÓMMUNITY BOARD #2M

Margery Perlmutter, Chair/Commissioner

Accessibility questions: Mireille Milfort (212) 386-0078, mmilfort@bsa.nyc.gov, by: Friday, May 18, 2018, 4:00 P.M.

ð

🕶 m1-2

COURT NOTICES

SUPREME COURT

BRONX COUNTY

■ NOTICE

I.A.S. PART 21 NOTICE OF ACQUISITION INDEX NUMBER 42104/2018E CONDEMNATION PROCEEDING

IN THE MATTER OF the Application of the CITY OF NEW YORK Relative to Acquiring Permanent Storm Sewer and Water Main Easements in Block 5636, Part of Lot 100, and a Permanent Storm Sewer Easement in Block 5636, Part of Lot 177, located in the Bronx, for the construction of the

CITY ISLAND WATER MAIN AND STORM SEWER OUTFALLS PROJECT,

Located on the land under the waters of Eastchester Bay in the vicinity of Kilroe Street, and both upland and lands under the waters of Eastchester Bay in the vicinity of Minniefored Avenue, in the Borough of the Bronx, City and State of New York.

PLEASE TAKE NOTICE, that by order of the Supreme Court of the State of New York, County of Bronx, IA Part 21 (Hon. Ben R. Barbato, J.S.C.), duly entered in the office of the Clerk of the County of Bronx on March 26, 2018, the application of the CITY OF NEW YORK ("CITY") to acquire certain real property, for the construction of a water main and storm sewer outfall, was granted and the CITY was thereby authorized to file an acquisition map with the Office of the City Register. Said map, showing the property acquired by the CITY, was filed with the City Register on April 6, 2018. Title to the real property vested in the CITY on April 6, 2018.

PLEASE TAKE FURTHER NOTICE, that the CITY has acquired the following parcels of real property in, over, above, through and beneath the lands described herein, for the City's free right to enter into and upon the easements for the purpose of constructing, inspecting, using, operating, maintaining, repairing or replacing the aforesaid sewers and/or water mains, and, pursuant to the Terms of Permanent Easements, delineated below, shall affect the following parcels delineated below and as more particularly described in the annexed Exhibit A:

Damage Parcel	Block	Lot	Property Interest Acquired
1	5636	Part of Lot 100	Permanent Easement
2	5636	Part of 177	Permanent Easement

3	5636	adjacent Lands under water	Permanent Easement *This property is being acquired subject to the interests of the State of New York, if any.
---	------	-------------------------------	--

TERMS OF PERMANENT EASEMENTS

In order to allow the City, its agents, servants, workers or contractors, together with their tools, equipment, vehicles and materials, at all times to install, operate, maintain and reconstruct certain storm sewers and appurtenant structures, and/or water mains, the restrictions described below are placed in perpetuity upon the easement areas:

- a. No permanent structure of any kind shall be erected within, above, or under the easement areas without the prior written approval of the New York City Department of Environmental Protection.
- b. Vehicular access at all times shall be available to the City or its agents, public or private, to construct, reconstruct, lay, relay, maintain, operate and inspect the existing/ proposed sewers and/or water mains within the easements.
- c. No materials or equipment of any kind shall be placed for storage within or over said easements.
- d. No trees or shrubs of any kind shall be planted within or over said easement areas.
- e. All new footings to be constructed for any new structures shall be completely outside of the easements and, located at such elevations so that no loading of any kind is transmitted from the footing to the existing/proposed sewers.
- f. Within the easement areas the condemnee will be permitted to grade, place pavement for use as a parking area and erect any nonpermanent improvement, but if access to the sewers and/or water mains are required for the purpose of constructing, maintaining, repairing or reconstruction of the existing/proposed sewers and/or water mains within the easement areas, the condemnee, his heirs, assigns and successors shall bear the cost of removing and replacing the pavement and nonpermanent improvement installed by the condemnee.

PLEASE TAKE FURTHER NOTICE, that, pursuant to said Order, and to §§503 and 504 of the Eminent Domain Procedure Law of the State of New York, each and every person interested in the real property acquired in the above-referenced proceeding and having any claim or demand on account thereof, shall have a period of one calendar year from the date of service of The Notice of Acquisition for this proceeding, to file a written claim with the Clerk of the Court of Bronx County, and to serve within the same time a copy thereof on the Corporation Counsel of the City of New York, Tax and Bankruptcy Litigation Division, 100 Church Street, New York, NY 10007. Pursuant to EDPL §504, the claim shall include:

- a. the name and post office address of the condemnee;
- b. reasonable identification by reference to the acquisition map, or otherwise, of the property affected by the acquisition, and the condemnee's interest therein;
- c. a general statement of the nature and type of damages claimed, including a schedule of fixture items which comprise part or all of the damages claimed; and,
- d. if represented by an attorney, the name, address and telephone number of the condemnee's attorney.

Pursuant to EDPL 503(C), in the event a claim is made for fixtures or for any interest other than the fee in the real property acquired, a copy of the claim, together with the schedule of fixture items, if applicable, shall also be served upon the fee owner of said real property.

EXHIBIT A

PROPOSED SEWER AND WATER MAIN EASEMENTS IN LOT 100 BLOCK 5636 DAMAGE PARCEL 1 – Part of Lot 100 in Block 5636

All that certain plot, piece or parcel of land, with improvements thereof erected, situate, lying and being in the Borough and County of the Bronx, City and State of New York, as bounded and described as follows:

Beginning at a point on the westerly line of the said City Island Avenue, said point being distant 61.17 feet northwestwardly from the intersection of the southwesterly line of the said City Island Avenue with the northerly line of the said Kilroe Street:

Running thence, southeastwardly and along the southwesterly line of the said City Island Avenue, a distance of 60.00 feet to a point, said point being distant 1.17 feet northwestwardly from the intersection of the southwesterly line of the said City Island Avenue (varied width) with the northerly line of the said Kilroe Street. Thence, eastwardly, forming an interior angle of 257°23'42" with the previous course and through the bed of City Island Avenue, a distance of 40.74 feet to a northwesterly prolongation of a southwesterly line of City Island Avenue (80 feet wide).

Thence, southeastwardly, forming an interior angle of 101°12'06" with the previous course, along the said northwesterly prolongation of the southwesterly line of City Island Avenue (80 feet wide) and through the bed of City Island Avenue, a distance of 35.44 feet to a point on the northerly line of lot 645 as shown on the "Map of Estate of Elizabeth R. B. King", filed as Map No. 53 on May 26, 1883.

Thence, westwardly, forming an interior angle of $79^{\circ}20'06''$ with the previous course and through the beds of City Island Avenue and the said Kilroe Street (westward extent of Kilroe Street not shown on Final Map) and along the said northerly line of lot 645 as shown on the "Map of Estate of Elizabeth R. B. King" and its westerly prolongation, a distance of 355.23 feet to point of the exterior line of the water grant to Benjamin Palmer and others, dated May 27, 1763.

Thence, northwestwardly, forming an interior angle of 98°59'51" with the previous course and along the said exterior line of water grant to Benjamin Palmer and others, dated May 27, 1763, a distance of 350.00 feet to a point.

Thence, southeastwardly, forming an interior angle of $41^{\circ}00'18''$ with the previous course and through tax lot 100 in the Bronx tax block 5636, a distance of 391.77 feet to a point.

Thence, eastwardly, forming an interior angle of $219^{\circ}59'51''$ with the previous course and through tax lot 100 in the Bronx tax block 5636, a distance of 50.00 feet to the point of beginning.

This parcel consists of part of tax lot 100 in the Bronx tax block 5636 and comprises an area of 63,548 square feet or 1.45886 of an acre.

PROPOSED SEWER EASEMENT IN LOT 177 BLOCK 5636 DAMAGE PARCEL 2 - Part of Lot 177 in Block 5636

All that certain plot, piece or parcel of land, with improvements thereof erected, situate, lying and being in the Borough and County of the Bronx, City and State of New York, as bounded and described as follows:

Beginning at a point on the westerly line of Minnieford Avenue (48.10 feet wide) where the same is intersected by the northerly line of lot 629 as shown on the "Map of Estate of Elizabeth R. B. King", filed as Map No. 53 on May 26, 1883, said point being distant 75.70 feet northwardly from the intersection of the westerly line of the said Minnieford Avenue with the northerly line of the said Bridge Street;

Running thence, northwestwardly, forming an angle of 63°26'30" on its northerly side with the westerly line of the said Minnieford Avenue and along the said northerly line of lot 629 as shown on the "Map of Estate of Elizabeth R. B. King", a distance of 179 feet more or less to a point on the mean high water line as shown on the "Map of Estate of Elizabeth R. B. King", filed as Map No. 53 on May 26, 1883.

Thence, northeastwardly, forming an approximate interior angle of $65^{\circ}17'$ with the previous course and along the said mean high water line as shown on the "Map of Estate of Elizabeth R. B. King", filed as Map No. 53 on May 26, 1883, through tax lot 177 in the Bronx tax block 5636, a distance of 28 feet more or less feet to a point on the said mean high water line.

Thence, northeastwardly, forming an approximate interior angle of 190°21' with the previous course and continuing along the said mean high water line as shown on the "Map of Estate of Elizabeth R. B. King", filed as Map No. 53 on May 26, 1883, through tax lot 177 in the Bronx tax block 5636, a distance of 10 feet more or less feet to a point.

Thence, southeastwardly, forming an approximate interior angle of 104°35' with the previous course, and through tax lot 177 in the Bronx tax block 5636, a distance of 147 feet more or less to a point on the westerly line of the said Minnieford Avenue.

Thence, southwardly, forming an interior angle of 116°33'30" with the previous course and along the westerly line of the said Minnieford Avenue, a distance of 39.13 feet to the point of beginning.

This parcel consists of part of tax lot 177 in the Bronx tax block 5636 and comprises an area of approximately 5,687 square feet or 0.13056 of an acre more or less.

DAMAGE PARCEL 3 - Part of Lot 177 in Block 5636 and adjacent lands under water

All that certain plot, piece or parcel of land, with improvements thereof erected, situate, lying and being in the Borough and County of the Bronx, City and State of New York, as bounded and described as follows:

Commencing at a point on the westerly line of Minnieford Avenue (48.10 feet wide) where the same is intersected by the northerly line of lot 629 as shown on the "Map of Estate of Elizabeth R. B. King", filed as Map No. 53 on May 26, 1883, said point being distant 75.70 feet northwardly from the intersection of the westerly line of the said Minnieford Avenue with the northerly line of the said Bridge Street; thence northwestwardly, forming an angle of 63°26'30" on its northerly side with the westerly line of the said Minnieford Avenue and along the said northerly line of lot 629 as shown on the "Map of Estate of Elizabeth R. B. King", a distance of 179 feet more or less to a point on the mean high water line as shown on the "Map of Estate of Elizabeth R. B. King", filed as Map No. 53 on May 26, 1883, said point being the point of beginning;

Running thence, northwestwardly, continuing in the direction of the previous course, a distance of 20 feet more or less to a point on the mean high water line as located by NYC Department of Design and Construction in May 2014.

Thence, northeastwardly, forming an approximate interior angle of 78°23' with the previous course and along the said mean high water line as located by NYC Department of Design and Construction in May 2014, a distance of 35.7 feet to a point on the said mean high water line.

Thence, southeastwardly, forming an approximate interior angle of 101°37' with the previous course, and part of the distance through tax lot 177 in the Bronx tax block 5636, a distance of 27 feet more or less to a point on the mean high water line as shown on the "Map of Estate of Elizabeth R. B. King", filed as Map No. 53 on May 26, 1883.

Thence, southwestwardly, forming an approximate interior angle of 75°25' with the previous course and along the said mean high water line as shown on the "Map of Estate of Elizabeth R. B. King", filed as Map No. 53 on May 26, 1883, through tax lot 177 in the Bronx tax block 5636, a distance of 10 feet more or less feet to a point.

Thence, forming an approximate interior angle of 169°39' with the previous course and continuing along the said mean high water line as shown on the "Map of Estate of Elizabeth R. B. King", filed as Map No. 53 on May 26, 1883, through tax lot 177 in the Bronx tax block 5636, a distance of 28 feet more or less feet to the point of beginning.

This parcel consists of an area between mean high water line as located by NYC Department of Design and Construction in May 2014 and the mean high water line as shown on the "Map of Estate of Elizabeth R. B. King", filed as Map No. 53 on May 26, 1883 partially located within tax lot 177 in the Bronx tax block 5636 and comprises an area of approximately 861 square feet or 0.00198 of an acre more or less. This property is being acquired subject to the interests of the State of New York, if any.

Dated: New York, NY April 23, 2018 ZACHARY W. CARTER Corporation Counsel of the City of New York Attorney for the Condemnor, 100 Church Street New York, NY 10007 (212) 356-2140

a30-m11

PROPERTY DISPOSITION

CITYWIDE ADMINISTRATIVE SERVICES

■ SALE

The City of New York in partnership with PropertyRoom.com posts vehicle and heavy machinery auctions online every week at: https://www.propertyroom.com/s/nyc+fleet

All auctions are open to the public and registration is free.

Vehicles can be viewed in person by appointment at: Kenben Industries Ltd., 1908 Shore Parkway, Brooklyn, NY 11214. Phone: (718) 802-0022

m30-s11

OFFICE OF CITYWIDE PROCUREMENT

■ NOTICE

The Department of Citywide Administrative Services, Office of Citywide Procurement is currently selling surplus assets on the internet. Visit http://www.publicsurplus.com/sms/nycdcas.ny/browse/home

To begin bidding, simply click on 'Register' on the home page.

There are no fees to register. Offerings may include but are not limited to: office supplies/equipment, furniture, building supplies, machine tools, HVAC/plumbing/electrical equipment, lab equipment, marine equipment, and more.

Public access to computer workstations and assistance with placing bids is available at the following locations:

- DCAS Central Storehouse, 66-26 Metropolitan Avenue, Middle Village, NY 11379
- DCAS, Office of Citywide Procurement, 1 Centre Street, 18th Floor, New York, NY 10007

j2-d31

POLICE

■ NOTICE

OWNERS ARE WANTED BY THE PROPERTY CLERK DIVISION OF THE NEW YORK CITY POLICE DEPARTMENT

The following list of properties is in the custody of the Property Clerk Division without claimants:

Motor vehicles, boats, bicycles, business machines, cameras, calculating machines, electrical and optical property, furniture, furs, handbags, hardware, jewelry, photographic equipment, radios, robes, sound systems, surgical and musical instruments, tools, wearing apparel, communications equipment, computers, and other miscellaneous articles.

Items are recovered, lost, abandoned property obtained from prisoners, emotionally disturbed, intoxicated and deceased persons; and property obtained from persons incapable of caring for themselves.

INQUIRIES

Inquiries relating to such property should be made in the Borough concerned, at the following office of the Property Clerk.

FOR MOTOR VEHICLES (All Boroughs):

- Springfield Gardens Auto Pound, 174-20 North Boundary Road, Queens, NY 11430, (718) 553-9555
- Erie Basin Auto Pound, 700 Columbia Street, Brooklyn, NY 11231, (718) 246-2030

FOR ALL OTHER PROPERTY

- Manhattan 1 Police Plaza, New York, NY 10038, (646) 610-5906
- Brooklyn 84th Precinct, 301 Gold Street, Brooklyn, NY 11201, (718) 875-6675
- Bronx Property Clerk 215 East 161 Street, Bronx, NY 10451, (718) 590-2806
- Queens Property Clerk 47-07 Pearson Place, Long Island City, NY 11101, (718) 433-2678
- Staten Island Property Clerk 1 Edgewater Plaza, Staten Island, NY 10301, (718) 876-8484

j2-d31

PROCUREMENT

"Compete To Win" More Contracts!

Thanks to a new City initiative - "Compete To Win" - the NYC Department of Small Business Services offers a new set of FREE services to help create more opportunities for minority and women-owned businesses to compete, connect and grow their business with the City. With NYC Construction Loan, Technical Assistance, NYC Construction Mentorship, Bond Readiness, and NYC Teaming services, the City will be able to help even more small businesses than before.

• Win More Contracts at nyc.gov/competetowin

"The City of New York is committed to achieving excellence in the design and construction of its capital program, and building on the tradition of innovation in architecture and engineering that has contributed to the City's prestige as a global destination. The contracting opportunities for construction/construction services and construction-related services that appear in the individual agency listings below reflect that commitment to excellence."

HHS ACCELERATOR

To respond to human services Requests for Proposals (RFPs), in accordance with Section 3-16 of the Procurement Policy Board Rules of the City of New York ("PPB Rules"), vendors must first complete and submit an electronic prequalification application using the City's Health and Human Services (HHS) Accelerator System. The HHS Accelerator System is a web-based system maintained by the City of New York for use by its human services Agencies to manage procurement. The process removes redundancy by capturing information about boards, filings, policies, and general service experience centrally. As a result, specific proposals for funding are more focused on program design, scope, and budget.

Important information about the new method

- Prequalification applications are required every three years.
- Documents related to annual corporate filings must be submitted on an annual basis to remain eligible to compete.
- Prequalification applications will be reviewed to validate compliance with corporate filings, organizational capacity, and relevant service experience.
- Approved organizations will be eligible to compete and would submit electronic proposals through the system.

The Client and Community Service Catalog, which lists all Prequalification service categories and the NYC Procurement Roadmap, which lists all RFPs to be managed by HHS Accelerator may be viewed at http://www.nyc.gov/html/hhsaccelerator/html/ roadmap/roadmap.shtml. All current and prospective vendors should frequently review information listed on roadmap to take full advantage of upcoming opportunities for funding.

Participating NYC Agencies

HHS Accelerator, led by the Office of the Mayor, is governed by an Executive Steering Committee of Agency Heads who represent the following NYC Agencies:

Administration for Children's Services (ACS) Department for the Aging (DFTA) Department of Consumer Affairs (DCA) Department of Corrections (DOC) Department of Health and Mental Hygiene (DOHMH) Department of Homeless Services (DHS) Department of Probation (DOP) Department of Small Business Services (SBS) Department of Youth and Community Development (DYCD) Housing and Preservation Department (HPD) Human Resources Administration (HRA) Office of the Criminal Justice Coordinator (CJC)

To sign up for training on the new system, and for additional information about HHS Accelerator, including background materials, user guides and video tutorials, please visit www.nyc.gov/hhsaccelerator

CITYWIDE ADMINISTRATIVE SERVICES

■ SOLICITATION

Goods

GRP: SEAGRAVE FIRE APPARATUS - Competitive Sealed Bids - PIN#8571800289 - Due 5-30-18 at 10:30 A.M.

A copy of the bid can be downloaded from the City Record Online site at www.nyc.gov/cityrecord. Enrollment is free. Vendors may also request the bid by contacting Vendor Relations via email at dcasdmssbids@dcas.nyc.gov, by telephone at (212) 386-0044 or by fax at (212) 669-7603.

Use the following address unless otherwise specified in notice, to secure, examine or submit bid/proposal documents, vendor prequalification and other forms; specifications/blueprints; other information; and for opening and reading of bids at date and time specified above.

Ĉitywide Administrative Services, 1 Centre Street, 18th Floor, New York, NY 10007-1602. Anne-Sherley Almonor (212) 386-0419; aalmonor@dcas.nyc.gov

OFFICE OF CITYWIDE PROCUREMENT

AWARD

Goods

NON-GENUINE STARTER, ALTERNATOR AND GENERATOR PARTS - Competitive Sealed Bids - PIN#8571700288 - AMT: \$1,000,000.00 - TO: Mondial Automotive Inc., P O Box 560248, 114-14 14th Road, College Point, NY 11356-0248.

• m1

DESIGN AND CONSTRUCTION

AGENCY CHIEF CONTRACTING OFFICER

SOLICITATION

Construction / Construction Services

BRONX RIVER GREENWAY: STARLIGHT PARK-BOROUGH OF BRONX - Competitive Sealed Bids - PIN#85017B0106 - Due 5-31-18 at 11:00 A.M.

PROJECT NO. P-1STARLP/DDC PIN: 8502017HW0048C

Bid Document Deposit-\$35.00 per set-Company Check or Money Order Only-No Cash Accepted-Late Bids will not be accepted Special Experience Requirements

Bid documents are available at: http://ddcbiddocuments.nyc.gov/inet/ html/contrbid.asp

THIS PROJECT IS SUBJECT TO Hire NYC

As of August 2017, the New York City Mayor's Office of Contract Services (MOCS) has launched the Procurement and Sourcing Solutions Portal (PASSPort), a new procurement system that will replace the paper – VENDEX process. All organizations intending to do business with the City of New York should complete an online disclosure process to be considered for a contract.

Since you have submitted a bid to NYC Deptartment of Design and Construction, we are requesting that you create an account and enroll in PASSPort and file all disclosure information. Paper submissions, including Certifications of No Change to existing VENDEX packages will not be accepted in lieu of complete online filings. You can access PASSPort from the following link: http://www.nyc.gov/passport

This Project is Federally aided, and is subject to the provision of Title 23, U.S. code, as amended, and applicable New York State Statutes. In compliance with these provisions, the minimum wages to be paid laborers and mechanics are included in wage schedules that are set forth in the bid documents.

Disadvantaged Business Enterprises (DBE) will be afforded full opportunity to submit bids and the City of New York, hereby notifies all bidders that it will affirmatively insure that any contract entered into, pursuant to this advertisement, will be awarded to the lowest responsible bidder without discrimination on the basis of race, color, sex, sexual orientation, national origin, age or place of residence. Prospective bidder's attention is directed to the TIGER/FHWA Funding requirements which are located in Volume 3, pages TF-1 thru TF-K2 of the contract. DBE soals can be found in Volume 3, page SA-2 of the Schedule A. The DBE Schedule of Utilization and the Debarment History Certification forms are to be submitted with the bid as per Volume 1, Page 2 of the bid documents "Special Notice to Bidders". A copy of the DBE Schedule of Utilization can be found in Volume 1; the Debarment History Certification forms can be found in Volume 3, pages TF-J1 thru TFJ6.

DBE Goals: 14 percent

Agency Contact Person – Lorraine Holley (718) 391-2601 NOTE: Bid Documents are available for downloading at: http://ddcbiddocuments.nyc.gov/inet/html/contrbid.asp

Use the following address unless otherwise specified in notice, to secure, examine or submit bid/proposal documents, vendor prequalification and other forms; specifications/blueprints; other information; and for opening and reading of bids at date and time specified above.

Design and Construction, 30-30 Thomson Avenue, Long Island City, NY 11101. Brenda Barreiro (718) 391-1041; csb_projectinquiries@ddc.nyc.gov

Accessibility questions: Disability Services Facilitator (718) 391-2815, or DDCEEO@ddc.nyc.gov, by: Wednesday, May 23, 2018, 5:00 P.M.

<u>ð</u>		

CONTRACTS

AWARD

Construction / Construction Services

QED1022, RESIDENT ENGINEERING INSPECTION SERVICES FOR THE REPLACEMENT OF WATER MAINS IN VARIOUS LOCATIONS (JWS), BOROUGH OF QUEENS - Competitive Sealed

Proposals - Judgment required in evaluating proposals PIN#8502017WM0019P - AMT: \$4,358,185.60 - TO: Stantec Consulting Services, Inc., 475 Fifth Avenue, 12th Floor, New York, NY 10017.
 SE848, RESIDENT ENGINEERING INSPECTION SERVICES FOR THE CONSTRUCTION OF STORM AND SANITARY

SEWERS, WATER MAIN AND WORK IN BAISLEY BLVD.,

BOROUGH OF QUEENS - Competitive Sealed Proposals - Judgment required in evaluating proposals - PIN#8502017SE0041P - AMT: \$6,279,096.00 - TO: Tectonic Engineering and Surveying Consultants, P.C., 118-35 Queens Boulevard, Floor 10, Suite 1000, Forest Hills, NY 11375.

• m1

ENVIRONMENTAL PROTECTION

WASTEWATER TREATMENT

■ SOLICITATION

Construction Related Services

REPLACEMENT OF MAIN HYDRAULIC SYSTEM AT THE NORTH RIVER WWTP - Competitive Sealed Bids - PIN#82618B0064 - Due 5-24-18 at 11:30 A.M.

Contract Number: NR-131, Document Fee: \$80, Project Manager: Zaccaeus Akinleye, ZAkinleye@dep.nyc.gov, Engineer's Estimate: \$4,177,509 - \$5,651,925.

There will be a Pre-Bid Meeting to be held, on 5/8/18, located at North River WWTP, 725 West 135th Street, New York, NY 10031, at 10:00 A.M. Temporary Access Form is required, email to Agency Contact. Last day for questions 5/14/18, email Agency Contact.

Please be advised that IDENTIFICATION OF SUBCONTRACTOR is required, please submit in a separate envelope with your bid.

Bidders are hereby advised that this contract is subject to the Project Labor Agreement ("PLA") entered into between the City and the Building and Construction Trades Council of Greater New York ("BCTG") affiliated local unions. Please refer to the bid documents for further information.

Drawings are not uploaded. To purchase a full set, please send a company check/money order payable to NYC DEP, along with a FEDEX/UPS account so that we ship the documents to you.

Use the following address unless otherwise specified in notice, to secure, examine or submit bid/proposal documents, vendor prequalification and other forms; specifications/blueprints; other information; and for opening and reading of bids at date and time specified above.

Énvironmental Protection, 59-17 Junction Boulevard, 17th Floor, Bid Room, Flushing, NY 11373. Fabian Heras (718) 595-3265; fheras@dep.nyc.gov

Ä

• m1

• m1

HEALTH AND MENTAL HYGIENE

AGENCY CHIEF CONTRACTING OFFICER

■ INTENT TO AWARD

Services (other than human services)

VIDEO INTERACTION PROJECT (VIP) - Sole Source - Available only from a single source - PIN# 19PH008701R0X00 - Due 5-17-18 at 10:00 A.M.

DOHMH intends to enter a Sole Source agreement with New York University (NYU) for the Video Interaction Project (VIP), which will be conducted at Elmhurst Hospital in New York City. VIP is a parent education program that utilizes pediatric primary care to decrease education program that utilizes pediatric primary care to decrease poverty-related achievement gaps in child development and school readiness through promotion of positive parenting activities. VIP was developed to support the Division of Family Child Health's Early Childhood Health and Development Unit, which is geared toward promoting the health and development of children from birth to age five. DOHMH determined that NYU is the sole provider of these corrigence at the VID was developed by and is convided by services as the VIP was developed by and is copyrighted by Pediatricians and Pediatrician Researchers at NYU. In addition, NYU is the only entity with the expertise and experience to implement and support the development and implementation of new VIP sites.

Any vendor that believes they can also provide these services are welcome to submit an expression of interest via email to bnedd@health. nyc.gov, no later than 5/17/2018, by 10:00 A.M. All questions and concerns regarding this sole source should also be submitted via email.

Use the following address unless otherwise specified in notice, to secure, examine or submit bid/proposal documents, vendor prequalification and other forms; specifications/blueprints; other information; and for opening and reading of bids at date and time specified above.

THE CITY RECORD

Health and Mental Hygiene, Gotham Center, 42-09 28th Street, CN 30A, Long Island City, NY 11101. Brianna Nedd (347) 396-6799; Fax: (347) 396-6758; bnedd@heath.nyc.gov

• m1-7

HOMELESS SERVICES

AWARD

Human Services / Client Services

EMERGENCY SHELTER SOCIAL SERVICES IN COMMERCIAL HOTELS FOR HOMELESS FAMILIES AND ADULTS - Negotiated Acquisition - Judgment required in evaluating proposals -PIN#07117N0005002 - AMT: \$17,030,826.00 - TO: Urban Resource Institute, 75 Broad Street, New York, NY 10004. Contract Term: 7/1/2017 - 6/30/2020 PROVISION OF EMERGENCY SHELTER COMMERCIAL

HOTELS FOR FAMILIES WITH CHILDREN - Negotiated Acquisition - Judgment required in evaluating proposals -PIN#07117N0005001 - AMT: \$442,961,796.00 - TO: Acacia Network Housing, Inc., 300 East 175th Street, Bronx, NY 10457. Contract Term: 7/1/2017- 6/30/2020

PROVISION OF EMERGENCY SHELTER SOCIAL SERVICES IN COMMERCIAL HOTELS FOR HOMELESS SINGLE ADULTS - Negotiated Acquisition - Judgment required in evaluating proposals - PIN#07117N0005006 - AMT: \$37,554,806.00 -TO: African American Planning Commission, 668 Lafayette Avenue, Brooklyn, NY 11216. Contract Term: 7/1/2017 - 6/30/2020 ● PROVISION OF EMERGENCY SHELLTER SOCIAL SERVICES IN COMMERCIAL HOTELS FOR HOMELESS SINCLE ADULTS. Newticted Accurition

SINGLE ADULTS - Negotiated Acquisition - Judgment required in evaluating proposals - PIN#07117N0005008 - AMT: \$4,789,550.70 -TO: Children's Community Services Inc, 700 Rockaway Turnpike, Suite 205, Lawrence, NY 11559. Contract Term: 7/1/2017 - 6/30/2020

• PROVISION OF EMERGENCY SHELTER SOCIAL SERVICES IN COMMERCIAL HOTELS FOR HOMELESS SINGLE ADULTS - Negotiated Acquisition - Judgment required in evaluating proposals - PIN#07117N0005004 - AMT: \$60,925,020.00 -TO: Core Services Group, Inc., 45 Main Street, Brooklyn, NY 11201. Contract Term: 7/1/2017 - 6/30/2020 PROVISION OF EMERGENCY SHELTER SOCIAL

SERVICES IN COMMERCIAL HOTELS FOR HOMELESS **SINGLE ADULTS** - Negotiated Acquisition - Judgment required in evaluating proposals - PIN#07117N0005005 - AMT: \$57,276,861.00 - TO: Black Veterans for Social Justice, 665 Willoughby Avenue,

 Froklyn, NY 11206. Contract Term: 7/1/2017 - 6/30/2020
 CCS CLUSTER- VARIOUS BRONX AND BROOKLYN SITES
 Competitive Sealed Proposals - Judgment required in evaluating proposals - PIN#07110P002086 - AMT: \$5,209,900.00 - TO: Children's Community Services, Inc., 700 Rockaway Turnpike, Suite 205, Lawrence, NY 11559. Contract Term: 12/1/2017 - 6/30/2022

• m1

OPEN-ENDED RFP - CCS ADVANCEMENT CENTER AT 1851 PHELAN PLACE BRONX, NY 10453 - Competitive Sealed Proposals - Judgment required in evaluating proposals - PIN#07110P0002206 -AMT: \$3,852,050.00 - TO: Children Community Services, Inc, 91-12 175th Street, Unit 2B, Jamaica, NY 11432. Contract Term: 12/1/17 to 6/30/22.

• m1

HOUSING AUTHORITY

PROCUREMENT

SOLICITATION

Goods and Services

BOILER AND HOT WATER HEATER MAINTENANCE AND REPAIR SERVICES - Request for Proposals - PIN#67005 -Due 6-29-18 at 2:00 P.M.

Including, but not limited to, monthly preventive maintenance and annual overhauls, as detailed more fully within Section II of this RFP.

A non-mandatory Proposers' Conference, will be held on May 21, 2018, at 2:30 P.M., in Board Room, located on the 12th Floor, at 250 Broadway, New York, NY 10007. Although attendance is not mandatory at the Proposers' Conference, it is strongly recommended that all interested Proposers attend. Those attending must notify Theresa Hunter, at Theresa.hunter@nycha.nyc.gov, and cc: Meddy Ghabaee at meddy.ghabaee@nycha.nyc.gov, by 12:00 P.M., May 17, 2018.

NYCHA additionally recommends that Proposers submit, via facsimile

or email, written questions in advance of the Proposers' Conference, to NYCHA's Coordinator Meddy Ghabaee, at meddy.ghabaee@nycha.nyc. gov, and copy Jacques Barbot, at jacques.barbot@nycha.nyc.gov, by no later than 2:00 P.M., on May 15, 2018. Questions submitted in writing must include the firm name and the name, title, address, telephone number, fax number and email address of the individual to whom responses to the Proposer's questions should be given. All questions and answers will be posted on NYCHA's online system iSupplier.

Interested firms are invited to obtain a copy on NYCHA's website. To conduct a search for the RFP number; vendors are instructed to open the link: http://www1.nyc.gov/site/nycha/business/isupplier-vendorregistration.page. Once on that page, please make a selection from the first three links highlighted in red: New suppliers for those who have never registered with iSupplier, current NYCHA suppliers and vendors for those who have supplied goods or services to NYCHA in the past but never requested a login ID for iSupplier, and Login for registered suppliers if you already have an iSupplier ID and password. Once you are logged into iSupplier, select "Sourcing Supplier," then "Sourcing" followed by "Sourcing Homepage" and then reference the applicable DED DIV(selections complete RFP PIN/solicitation number.

Proposer shall electronically upload a single .pdf containing its Proposel, which may not exceed 4G, into iSupplier Instructions for registering for iSupplier can be found at http://www1.nyc.gov/site/ nycha/business/isupplier-vendor-registration.page. After Proposer registers for iSupplier, it typically takes 24 to 72 hours for Proposer's iSupplier profile to be approved. It is Proposer's sole responsibility to leave ample time to complete iSupplier registration and submit its Proposal through iSupplier before the Proposal Submission Deadline. NYCHA is not responsible for delays caused by technical difficulty or caused by any other occurrence. NYCHA will not accept Proposals via email or facsimile. The submission of attachments containing embedded documents or proprietary file extensions is prohibited.

In addition to submitting the Proposal through iSupplier as described above, Proposer shall submit: (i) one (1) signed original hardcopy of its Proposal package labeled as "Original" and signed by a principal or officer of the Proposer who is duly authorized to commit the Proposer to fulfilling the Proposal, and (ii) six (6) hardcopies of its Proposal package. If there are any differences between the signed original hardcopy and any of the other hardcopies (or the electronic copy of the Proposal), the material in the signed original hardcopy will prevail.

Use the following address unless otherwise specified in notice, to secure, examine or submit bid/proposal documents, vendor pre-qualification and other forms; specifications/blueprints; other information; and for opening and reading of bids at date and time specified above. Housing Authority, 90 Church Street, New York, NY 10007. Meddy Ghabaee (212) 306-4539; meddy.ghabaee@nycha.nyc.gov

Accessibility questions: Theresa Callahan-Hunter (212) 306-4531. theresa.hunter@nycha.nyc.gov, by: Friday, May 18, 2018, 12:00 P.M.

ð

HUMAN RESOURCES ADMINISTRATION

AWARD

Human Services / Client Services

COMMUNITY BASED SERVICES FOR NON-RESIDENTIAL

 COMMUNITY BASED SERVICES FOR NON-RESIDENTIAL
 DOMESTIC VIOLENCE SERVICES - Renewal PIN#09610P0017009R001 - AMT: \$1,577,986.56 - TO: NYC Gay and
 Lesbian Anti-Violence Project, 116 Nassau Street, 3rd Floor, New York,
 NY 10038. Contract Term: 4/1/2018 to 3/31/2021
 PROVISION TO SUPPORT LEGAL REPRESENTATION
 FOR NEW YORK IMMIGRANTS DETAINED AND FACING
 DEPORTATION - BP/City Council Discretionary - PIN#09618L0090001
 AMT: \$3 333 333 00 - TO: Brony Defenders 360 East 161st Street AMT: \$3,333,333.00 - TO: Bronx Defenders, 360 East 161st Street, Bronx, NY 10451. Contract Term: 7/1/2017 to 6/30/2018
 PROVISION OF DIRECT CLIENT ASSISTANCE, HOTLINE AND OUTREACH TO LGBTQ AND HIV-AFFECTED VICTIME DOUTREACH TO LGBTQ AND HIV-AFFECTED VICTIME

OF VIOLENCE - BP/City Council Discretionary - PIN#09618L0066001 - AMT: \$142,000.00 - TO: NYC Gay and Lesbian Anti-Violence Project, 116 Nassau Street, 3rd Floor, New York, NY 10038. Contract Term: 7/1/2017 to 6/30/2018

• m1

Services (other than human services)

IT CONSULTING SERVICES CITYWIDE - Intergovernmental Purchase - Judgment required in evaluating proposals -PIN#09617G0040001 - AMT: \$2,148,138.75 - TO: Prutech Solutions, Inc., 555 U.S Highway One South, Suite 230, Iselin, NJ 08830. Contract Term: 4/1/17 - 12/31/19

IT CONSULTING SERVICES AT 15 METROTECH CENTER, BROOKLYN - Intergovernmental Purchase - Judgment required in evaluating proposals - PIN#09617G0041001 - AMT: \$717,360.00 - TO: SVAM International Inc., 233 East Shore Road, Suite 201, Great Neck, NY 11023. Contract Term: 5/1/17 - 12/31/19

OFFICE OF CONTRACTS

AWARD

Human Services / Client Services

NYCHA BROADBAND SERVICE EXPANSION

IMPLEMENTATION STUDY - Other - PIN#06910H071700A-3 - AMT: \$136,348.00 - TO: ABT Associates, Inc., 55 Wheeler Street, Cambridge, MA 02138. Contract Term: 2/15/2017 - 1/31/2018

🕈 m1

MAYOR'S FUND TO ADVANCE NEW YORK CITY

PROGRAMS AND POLICY

■ SOLICITATION

Human Services / Client Services

EMPOWEREDNYC FINANCIAL COUNSELING PILOT - Request for Proposals - PIN#MF201807 - Due 5-11-18 at 5:00 P.M.

The Mayor's Fund to Advance New York City, with the assistance of the New York City Department of Consumer Affairs Office of Financial Empowerment, seeks a financial counseling provider to collaborate with the EmpoweredNYC initiative, to bring enhanced financial counseling and coaching services to New Yorkers with disabilities and their families.

Use the following address unless otherwise specified in notice, to secure, examine or submit bid/proposal documents, vendor prequalification and other forms; specifications/blueprints; other information; and for opening and reading of bids at date and time specified above.

Mayor's Fund to Advance New York City, 253 Broadway, 6th Floor, New York, NY 10007. Leah Prestamo (212) 748-0831; lprestamo@cityhall.nyc.gov

🖝 m1

PARKS AND RECREATION

■ VENDOR LIST

Construction Related Services

PREQUALIFIED VENDOR LIST: GENERAL CONSTRUCTION, NON-COMPLEX GENERAL CONSTRUCTION SITE WORK ASSOCIATED WITH NEW YORK CITY DEPARTMENT OF PARKS AND RECREATION ("DPR" AND/OR "PARKS") PARKS AND PLAYGROUNDS CONSTRUCTION AND RECONSTRUCTION PROJECTS.

DPR is seeking to evaluate and pre-qualify a list of general contractors (a "PQL") exclusively to conduct non-complex general construction site work involving the construction and reconstruction of DPR parks and playgrounds projects not exceeding \$3 million per contract ("General Construction").

By establishing contractor's qualification and experience in advance, DPR will have a pool of competent contractors from which it can draw to promptly and effectively reconstruct and construct its parks, playgrounds, beaches, gardens and green-streets. DPR will select contractors from the General Construction PQL for non-complex general construction site work of up to \$3,000,000.00 per contract, through the use of a Competitive Sealed Bid solicited from the PQL generated from this RFQ.

The vendors selected for inclusion in the General Construction PQL will be invited to participate in the NYC Construction Mentorship. NYC Construction Mentorship focuses on increasing the use of small NYC contracts, and winning larger contracts with larger values. Firms participating in NYC Construction Mentorship will have the opportunity to take management classes and receive on-the-job training provided by a construction management firm.

DPR will only consider applications for this General Construction PQL from contractors who meet any one of the following criteria:

- 1) The submitting entity must be a Certified Minority/Woman Business enterprise (M/WBE)*;
- 2) The submitting entity must be a registered joint venture or have a valid legal agreement as a joint venture, with at least one of the entities in the joint venture being a certified M/WBE*;

3) The submitting entity must indicate a commitment to sub-contract no less than 50 percent of any awarded job to a certified M/WBE for every work order awarded.

* Firms that are in the process of becoming a New York City-Certified M/WBE, may submit a PQL application and submit a M/WBE Acknowledgement Letter, which states the Department of Small Business Services has begun the Certification process.

Application documents may also be obtained online at: http://a856-internet.nyc.gov/nycvendoronline/home.asap.; or http:www.nycgovparks.org/opportunities/business.

Use the following address unless otherwise specified in notice, to secure, examine or submit bid/proposal documents, vendor prequalification and other forms; specifications/blueprints; other information; and for opening and reading of bids at date and time specified above.

Parks and Recreation, Olmsted Center Annex, Flushing Meadows– Corona Park, Flushing, NY 11368. Alicia H. Williams (718) 760-6925; Fax: (718) 760-6885; dmwbe.capital@parks.nyc.gov

j2-d31

■ SOLICITATION

Construction / Construction Services

RECONSTRUCTION OF PLAYGROUND 134 - Competitive Sealed Bids - PIN#X138-117M - Due 5-23-18 at 10:30 A.M.

Bounded by East 133rd and 134th Streets, St. Ann's Place and Cypress Avenue, Borough of the Bronx. EPIN#: 84618B0132.

This procurement is subject to New York State M/WBE Goals.

This Contract is Subject to Apprenticeship Requirements.

Grant-Funded DASNY.

Bid Security: Bid Deposit in the amount of 5 percent of Bid Amount or Bid Bond in the amount of 10 percent of Bid Amount.

The Cost Estimate Range is: \$3,000,000.00 - \$5,000,000.00

To Request the Plan Holder's List, please call the Blue Print Room, at $(718)\ 760\text{-}6576.$

Bid documents are available for a fee of \$25.00 in the Blueprint Room, Room #64, Olmsted Center, from 8:00 A.M. to 3:00 P.M. The fee is payable by company check or money order to the City of New York, Parks and Recreation. A separate check/money order is required for each project. The company name, address and telephone number as well as the project contract number must appear on the check/money order. Bidders should ensure that the correct company name, address, telephone and fax numbers are submitted by your company/messenger service when picking up bid documents.

Use the following address unless otherwise specified in notice, to secure, examine or submit bid/proposal documents, vendor prequalification and other forms; specifications/blueprints; other information; and for opening and reading of bids at date and time specified above.

Parks and Recreation, Olmsted Center Annex, Flushing Meadows-Corona Park, Flushing, NY 11368. Susana Hersh (718) 760-6855; susana.hersh@parks.nyc.gov

• m1

CONTRACT AWARD HEARINGS

NOTE: INDIVIDUALS REQUESTING SIGN LANGUAGE INTERPRETERS/TRANSLATORS SHOULD CONTACT THE MAYOR'S OFFICE OF CONTRACT SERVICES, PUBLIC HEARINGS UNIT, 253 BROADWAY, 9TH FLOOR, NEW YORK, NY 10007, (212) 788-7490, NO LATER THAN TEN (10) BUSINESS DAYS PRIOR TO THE PUBLIC HEARING. TDD USERS SHOULD CALL VERIZON RELAY SERVICES.

ADMINISTRATION FOR CHILDREN'S SERVICES

PUBLIC HEARINGS

CORRECTED NOTICE

NOTICE IS HEREBY GIVEN that a Public Hearing will be held, at the Administration for Children's Services of the City of New York, located at 150 William Street, 9th Floor, Room 9C1, Borough of

Manhattan, on Monday, May 7, 2018, commencing at 10:00 A.M. on the following:

IN THE MATTER OF a proposed contract between the Administration for Children's Services and Abbott House, with offices, at 100 North Broadway, Irvington, NY 10533, for the provision of Non-Secure Detention services. ACS will use the Negotiated Acquisition Extension (NAE) process to extend the subject contract's terms, to ensure continuity of mandated services. The term of this non-secure detention contract, is projected to be extended for six (6) months from April 1, 2018 through September 30, 2018. Abbott House currently operates two Non-Secure Detention facilities, located at 25-23 99th Street, East Elmhurst, NY 11369, and at 132-04 107th Avenue, Queens, NY 11419. The maximum value of this contract extension is \$1,254,147.00. The EPIN for this procurement is 13011N0001001N001.

The proposed contractor has been selected by means of the Negotiated Acquisition Extension (NAE) Method, pursuant to Section 3-04(b)(2) (iii) of the Procurement Policy Board Rules.

A copy of the draft contract is available for public inspection, at the New York City Administration for Children's Services, Office of Procurement, 150 William Street, 9th Floor, Borough of Manhattan, from Monday, April 23, 2018 through Monday, May 7, 2018, between the hours of 10:00 A.M. and 4:00 P.M. To arrange a viewing of the draft contract, please contact Peter Pabon, Contracting Officer, at Peter.Pabon@acs.nyc.gov.

🖝 m1

SPECIAL MATERIALS

CITY PLANNING

■ NOTICE

NOTICE OF COMPLETION DRAFT ENVIRONMENTAL IMPACT STATEMENT

M1 Hotel Text Amendment

Project Identification CEQR No. 18DCP042Y ULURP No. N 180349 ZRY SEQRA Classification: Type I Lead Agency City Planning Commission 120 Broadway, 31st Floor New York, NY 10271

Contact Person

Olga Abinader, Deputy Director (212) 720-3493 Environmental Assessment and Review Division New York City Department of City Planning

Pursuant to City Environmental Quality Review (CEQR), Mayoral Executive Order No. 91 of 1977, CEQR Rules of Procedure of 1991 and the regulations of Article 8 of the State Environmental Conservation tate Environmental Quality Review Act (SEQRA) as found in 6 Law. S NYCRR Part 617, a Draft Environmental Impact Statement (DEIS) has been prepared for the action described below. The proposal involve an action by the City Planning Commission and Council of the City of New York that is subject to review under Section 200 of the City Charter and the City Environmental Quality review (CEQR) process Copies of the DEIS are available for public inspection at the office of the undersigned as well as available online at www.nyc.gov/planning. A public hearing on the DEIS, will be held at a later date to be announced, in conjunction with the City Planning Commission's Citywide public hearing, pursuant to Section 200 of the City Charter. Advance notice will be given of the time and place of the hearing. Written comments on the DEIS are requested and would be received and considered by the Lead Agency until the 10th calendar day following the close of the public hearing.

The Department of City Planning (DCP) is proposing a zoning text amendment to establish a City Planning Commission special permit (the CPC special permit) for new hotel development in M1 districts Citywide. The CPC special permit would be required for transient accommodations including hotels, motels and boatels. By introducing a CPC special permit, DCP proposes a case-by-case, site-specific review process to ensure that hotel development occurs only on appropriate sites, based on reasonable considerations regarding opportunities for the future siting of a permitted use on the site and the achievement of a balanced mix of uses and jobs in the area. This would allow for more balanced neighborhood growth and prevent conflicts with viable industrial businesses in core industrial areas, while supporting the growth of other kinds of commercial uses and, in limited instances, residential uses in other light manufacturing districts (the proposed action).

The proposed zoning text amendment encompasses a discretionary action that is subject to review under Section 200 of the City Charter and the City Environmental Quality review (CEQR) process.

The zoning text amendment, as proposed by DCP, would require a CPC special permit for new hotels, motels, tourist cabins and boatels in M1 districts Citywide. The proposed CPC special permit would apply to all M1 districts, excluding MX or paired M1/R districts, except for:

- M1 districts that include airport property and areas adjacent to airports that are predominantly non-residential. These M1 districts have a unique economic function in the City and provide essential airport services, and options for accommodations are among those necessary services.
- M1 districts with existing hotel special permit provisions, since appropriate controls for hotel development have already been implemented for these areas.

By introducing a CPC special permit, DCP proposes a case-by-case, site-specific review process to ensure that hotel development occurs only on appropriate sites, based on reasonable considerations regarding opportunities for the future siting of a permitted use on the site and the achievement of a balanced mix of uses and jobs in the area.

The principal effect of the proposed action is to affect the location, but not the amount or type, of future hotel development. Because the proposed zoning text amendment introduces a discretionary approval process via a CPC special permit for new hotels within M1 districts, DCP expects fewer hotels in M1 districts in the foreseeable future. Generally, it is projected that the proposed action would restrain the development of some of the hotel rooms slated for M1 districts that are currently in the pre-construction process, and would result in a shift of hotel development to areas where hotel development could still occur as-of-right, in commercial and mixed-use districts within the same geographic submarket.

DCP cannot predict with certainty where hotels will locate in the future. Hotels and the zoning districts that permit them are relatively dispersed throughout the City, and the siting of hotels is demanddriven. As such, this is a generic, citywide action and the potential impacts of hotel development in the future No-Action and With-Action conditions will be analyzed by means of a prototypical analysis based on existing trends and reasonable projections for the future. This prototypical analysis utilizes an analysis year of 2028.

To establish a Reasonable Worst-Case Development Scenario (RWCDS) for the proposed action's prototypical analysis, DCP completed an analysis to determine the locations where a shift in hotel development from M1 to commercial or mixed-use districts is most likely. The siting analysis took into account the actual reduction in land where hotels could potentially locate as-of-right. Overall, such a shift would amount to approximately 1,150 hotel rooms: these are the number of rooms in the pre-construction pipeline slated for M1 districts that would not be developed in M1 districts due to the proposed action, and is subsequently the number that could be expected to be developed in as-of-right areas instead. Since geographic location plays an important role in driving hotel development, it is expected that any shift in development that would occur from M1 to other zoning districts would occur within the same geographic submarket.

The prototypical sites are assessed to describe the possible effects of this shift in hotel development and disclose the differences between one use (such as a residential or different commercial use) in the No-Action condition and a commercial hotel use in the With-Action condition. Since the proposed action would not change any rules regulating as-of-right development outside of M1 districts, such effects or differences would not be evaluated as or considered to be significant adverse impacts under CEQR.

In addition, as the proposed action would create a new special permit to allow new hotels within M1 districts, a conceptual analysis was conducted to understand how the new special permit could be utilized and to generically assess the potential environmental impacts that could result from a hotel development in a M1 district, pursuant to the special permit.

A socioeconomic conditions assessment was conducted of the proposed action to determine if it would adversely affect the hotel industry within the City. The hotel market is believed to be approaching a saturation point with growth expected to slow as the current hotel development pipeline of projects exceeds projected future demand through 2028. That demand, however, is not spread evenly throughout the City. Certain submarkets are expected to drive more demand for hotels than others.

Absent the proposed action, it is expected that much of the residual hotel demand will be met in M1 districts with strong demand drivers. Since future projects may be discouraged by the time and costs

associated with the public approval process, it is therefore expected that there will be less hotel construction in M1 districts as a result of the proposed action, particularly in sub-markets with strong demand drivers. It is expected that some of this development may shift to nearby commercial or mixed use districts to meet residual demand for hotel rooms. The action could potentially result in less hotel development in certain submarkets or a shift in the production of certain hotel products, potentially affecting the availability and cost of accommodations in certain submarkets. Because large areas of the City will continue to be available for hotel development on an as-of-right basis, it is expected that new hotels will continue to be developed and that the City will be able to accommodate the demand of visitors. Given the robust pipeline for development, the continued opportunities for redevelopment throughout the City, and the substantial increase and diversification of the hotel market in the City in recent years, the proposed action is not expected to significantly and adversely affect business conditions, impair the economic viability, or substantially reduce employment in the hotel industry in the City.

The conceptual analysis identified the potential for significant adverse impact could occur at the conceptual development site for historic resources, hazardous materials, and air quality. Mitigation measures to address the potential historic resources impacts cannot be identified at this time as the measures are dependent on site-specific conditions. Hazardous materials and air quality impacts could be avoided by the adoption of an E-designation at the time the hotel special permit was approved. No significant adverse impacts related to land use, zoning and public policy or urban design and visual resources could be realized as a new hotel development seeking a special permit to operate in an M1 district under the proposed action would need to be to meet the findings of this special permit. Although the conceptual analysis did not identify a potential for a significant adverse impact in the other impact categories, the potential for impacts in those categories cannot be ruled out for a new hotel development at another location within M1 districts. As such, any application for a special permit hotel development would need to assess and, if warranted, disclose significant adverse impacts and possible mitigation measures would be considered, pursuant to a separate environmental review.

The DEIS considered three alternatives — a No Action Alternative, a M1-6 Exemption Alternative, and an Airport Areas Inclusion Alternative. The No Action Alternative examines future conditions, but assumes the proposed action is not adopted. The M1-6 Exemption Alternative considers modifications to the geographic applicability of the proposed action that would continue to allow new hotel developments to be built as-of-right in M1-6 districts. The Airport Areas Inclusion Alternative considers modifications to the geographic applicability of the proposed action that would include the M1 districts immediately surrounding John F. Kennedy (JFK) and LaGuardia Airports

Copies of the DEIS may be obtained from the Environmental Assessment and Review Division, New York City Department of City Planning, 120 Broadway, 31st Floor, New York, NY 10271, Robert Dobruskin, Director (212) 720-3423; or from the Mayor's Office of Environmental Coordination, 253 Broadway, 14th Floor, New York, NY 10007, Hilary Semel, Director (212) 676-3290; and on the New York City Department of City Planning's website, located at http://www1. nyc.gov/site/planning/applicants/eis-documents.page.

• m1

OFFICE OF COLLECTIVE BARGAINING

■ NOTICE

April 24, 2018 NOTICE OF PROPOSED RECOGNITION

The New York City Office of Collective Bargaining has received the notification described below. The proposed voluntary recognition will become effective if no objection is filed within 20 days of publication of this notice in the City Record on May 1, 2018.

1			
DATE:	April 19, 2018	DOCKET #:	VR-1651-18
FILED:	Notice of Voluntary	Recognition	
DESCRIPTION:	NYC Health + Hos recognize District (as the bargaining r title, which it seeks bargaining unit, Ce	Council 37, AFS epresentative o to add to the H	CME, AFL-CIO f the following lealth Services
TITLE:	Mental Health Co (Title Code Nos. 30		
EMPLOYER:	NYC Health + Hos 55 Water Street - 2 New York, NY 1004	6th Floor	

BARGAINING REPRESENTATIVE:

District Council 37, AFSCME, AFL-CIO 125 Barclay Street, 5th Floor New York, NY 10007

• m1

OFFICE OF MANAGEMENT AND BUDGET

■ NOTICE

DEPARTMENT OF CITY PLANNING MAYOR'S OFFICE OF MANAGEMENT AND BUDGET COMMUNITY DEVELOPMENT BLOCK GRANT PROGRAM NOTICE OF PROPOSED PROGRAM CHANGES TO THE 2018 CONSOLIDATED PLAN

NOTICE OF AVAILABILITY OF THE PROPOSED CITY FISCAL YEAR 2019

COMMUNITY DEVELOPMENT PROGRAM DESCRIPTIONS & BUDGET

TO ALL AGENCIES, COMMUNITY BOARDS, GROUPS, AND PERSONS:

Modification to the Community Development Block Grant Program (CD)

Pursuant to Section 91.105(c) of the Department of Housing and Urban Development's (HUD) Consolidated Plan Regulations, the City proposes changes in the 2018 Consolidated Plan/Forty-Fourth Community Development Program Year (CD 44), effective July 1, 2018. The proposed changes are identified in the "Proposed City Fiscal Year 2019 Community Development Program." This document contains the Proposed City Fiscal Year 2019 budget, the Proposed Revised CD Year 44 budget (which will be incorporated into the Amended 2018 Consolidated Plan) and the Proposed CD 45 budget. This document is not related to Community Development Block Grant-Disaster Recovery funding

Beginning Friday, April 27, 2018, the "Proposed City Fiscal Year 2019 Community Development Program" document will be available, one copy per person or organization, at the following locations and times:

The Department of City Planning The Book Store 120 Broadway, 31st Floor New York, NY 10271

Monday: 9:30 A.M. to 11:30 A.M.

Closed: Thursday & Friday

Tuesday: 9:30 A.M. to 11:30 A.M. Wednesday: 1:00 P.M. to 3:00 P.M.

Mayor's Office of Management and Budget 255 Greenwich Street, 8th Floor Reception Area New York, NY 10007

Monday-Friday: 10:00 A.M. to 5:00 P.M.

The Proposed City Fiscal Year 2019 Community Development Program document will also be made available for downloading in Adobe PDF format through the internet via the Department of City Planning's website at **www.nyc.gov/planning**.

Written comments on the proposed changes should be directed to Charles V. Sorrentino, Consolidated Plan Coordinator, Department of City Planning, 120 Broadway, 31st Floor, New York, NY 10271, (email: Con-PlanNYC@planning.nyc.gov) by close of business May 29, 2018.

City of New York: Marisa Lago, Director, Department of City Planning Melanie Hartzog, Director, Mayor's Office of Management and Budget April 27, 2018

Date:

a27-m3

MAYOR'S OFFICE OF CONTRACT SERVICES

■ NOTICE

Notice of Intent to Issue New Solicitation(s) Not Included in FY 2018 Annual Contracting Plan and Schedule

NOTICE IS HEREBY GIVEN that the Mayor will be issuing the following solicitation(s) not included in the FY 2018 Annual Contracting Plan and Schedule that is published, pursuant to New York City Charter § 312(a):

Agency: HRA FMS Čontract #: 857 20185400556 Vendor: Carahsoft, Technology Corporation Description of services: Purchase of Service Cloud Software licenses and maintenance and professional support service

Award method of original contract: Intergovernmental – GSA FMS Contract type: IT Consulting Services End date of original contract: 5/31/2018

Method of renewal/extension the agency intends to utilize: RCAM Time & Money

New start date of the proposed renewed/extended contract: 6/1/2018 New end date of the proposed renewed/extended contract: 5/31/2019 Modifications sought to the nature of services performed under the contract: Continuation of Software Licenses for Service Cloud and Maintenance Support.

Reason(s) the agency intends to renew/extend the contract: Intend to extend the term while a new award process is developed.

Personnel in substantially similar titles within agency: None Headcount of personnel in substantially similar titles within agency: 0

🖝 m1

<u>Notice of Intent to Issue New Solicitation(s) Not Included in FY 2018</u> <u>Annual Contracting Plan and Schedule</u>

NOTICE IS HEREBY GIVEN that the Mayor will be issuing the following solicitation(s) not included in the FY 2018 Annual Contracting Plan and Schedule that is published, pursuant to New York City Charter § 312(a):

Agency: HRA/DSS

Vendor: Avaya, Inc.

Description of services: IVRS Staff Augmentation

Award method of original contract: Intergovernmental Method of renewal/extension the agency intends to utilize: RCAM Time

& Money

End date of original contract: 3/31/2018

New start date of the proposed renewed/extended contract: 4/1/2018 New end date of the proposed renewed/extended contract: 12/31/2018 Amount: \$165,375

Modifications sought to the nature of services performed under the contract: None

Reason(s) the agency intends to renew/extend the contract: To continue critical works and to accommodate time for the continuation of service Personnel in substantially similar titles within agency: None Headcount of personnel in substantially similar titles within agency: 0

• m1

TRANSPORTATION

■ NOTICE

PUBLIC NOTICE OF A CONCESSION OPPORTUNITY FOR THE OPERATION, MANAGEMENT AND MAINTENANCE OF A PEDESTRIAN PLAZA, LOCATED AT PARK AVENUE (WEST) AND PERSHING SQUARE EAST BETWEEN EAST 41^{sr} STREET AND EAST 42^{ND} STREET. IN THE BOROUGH OF MANHATTAN

Pursuant to the Concession Rules of the City of New York, the Department of Transportation ("DOT"), intends to enter into a concession for the operation, management, and maintenance of a pedestrian plaza located at Park Avenue (West) and Pershing Square East between East 41st Street and East 42nd Street, in the borough of Manhattan ("Licensed Plaza"), including through DOT-approved events, sponsorships, and subconcessions, including but not limited to providing for the sale of any of the following: prepared food, flowers, locally grown produce or locally manufactured products, merchandise (such as souvenirs or T-shirts) that promotes the neighborhood or the concessionaire, or other similar merchandise within the Licensed Plaza.

Subconcessions would be awarded based on solicitations issued by the concessionaire in the basic form of Request for Proposals or Request for Bids, subject to DOT's prior written approval of both solicitation and award.

DOT has identified the Grand Central District Management Association, Inc. as a potential concessionaire, but DOT will consider additional expressions of interest from other potential concessionaires for the operation, management, and maintenance of the Licensed Plaza. In order to qualify, interested organizations should be active in the neighborhood of the Licensed Plaza and have demonstrated experience in the management, operation and maintenance of publicly-accessible facilities, including but not limited to programming/ events management and concession or retail operation/management.

Organizations may express interest in the proposed concession by contacting Emily Weidenhof, Director of Public Space by email at plazas@dot.nyc.gov, or in writing at, 55 Water Street, 6th Floor, New York, NY 10041, by May 7, 2018. Ms. Weidenhof may also be contacted with any questions relating to the proposed concession by email or by telephone at (212) 839-4325. Please note that the New York City Comptroller is charged with the audit of concession agreements in New York City. Any person or entity that believes that there has been unfairness, favoritism or impropriety in the concession process should inform the Comptroller, Office of Contract Administration, 1 Centre Street, New York, NY 10007, telephone number (212) 669-2323.

a25-m8

PUBLIC NOTICE OF A CONCESSION OPPORTUNITY FOR THE OPERATION, MANAGEMENT AND MAINTENANCE OF A PEDESTRIAN PLAZA, LOCATED AT THIRD AVENUE, EAST $149^{\rm TH}$ STREET, WILLIS AVENUE AND EAST $148^{\rm TH}$ STREET, IN THE BOROUGH OF THE BRONX

Pursuant to the Concession Rules of the City of New York, the Department of Transportation ("DOT") intends to enter into a concession for the operation, management, and maintenance of a pedestrian plaza located at Third Avenue, East 149th Street, Willis Avenue and East 148th Street, in the borough of the Bronx ("Licensed Plaza"), including through DOT-approved events, sponsorships, and subconcessions, including but not limited to providing for the sale of any of the following: prepared food, flowers, locally grown produce or locally manufactured products, merchandise (such as souvenirs or T-shirts) that promotes the neighborhood or the concessionaire, or other similar merchandise within the Licensed Plaza.

Subconcessions would be awarded based on solicitations issued by the concessionaire in the basic form of Request for Proposals or Request for Bids, subject to DOT's prior written approval of both solicitation and award.

It should be noted that the Licensed Plaza previously received FCRC Step 1 approval on September 8, 2010 to enter into negotiations with the South Bronx Overall Economic Development Corporation ("SoBRO"). However, in recent years as this Licensed Plaza has been developed and constructed, SoBRO has indicated to DOT that it is no longer interested nor has the capacity to undertake the overall management of the Licensed Plaza.

DOT has now identified the HUB-Third Avenue Merchants District Management Association, Inc. as a potential concessionaire, but DOT will consider additional expressions of interest from other potential concessionaires for the operation, management, and maintenance of the Licensed Plaza. In order to qualify, interested organizations should be active in the neighborhood of the Licensed Plaza and have demonstrated experience in the management, operation and maintenance of publicly-accessible facilities, including but not limited to programming/events management and concession or retail operation/management.

Organizations may express interest in the proposed concession by contacting Emily Weidenhof, Director of Public Space by email at plazas@dot.nyc.gov, or in writing at, 55 Water Street, 6th Floor, New York, NY 10041 by May 7, 2018. Ms. Weidenhof may also be contacted with any questions relating to the proposed concession by email or by telephone at (212) 839-4325.

Please note that the New York City Comptroller, is charged with the audit of concession agreements in New York City. Any person or entity that believes that there has been unfairness, favoritism or impropriety in the concession process should inform the Comptroller, Office of Contract Administration, 1 Centre Street, New York, NY 10007, telephone number (212) 669-2323.

a25-m8

CHANGES IN PERSONNEL

				OF ELECTION		1		
				PERIOD ENDIN	IG 04/06/18			
			TITLE					
NAME			NUM	SALARY	ACTION	PROV		AGENCY
VOLPE	ELEANOR	М	9POLL	\$1.0000	APPOINTED	YES	03/07/18	300
WAGNER	LISA	М	9POLL	\$1.0000	APPOINTED	YES	01/01/18	300
WALKER	KELLY	G	9POLL	\$1.0000	APPOINTED	YES	01/01/18	300
WALKO	MARK	J	9POLL	\$1.0000	APPOINTED	YES	01/01/18	300
WALLACE	LATOYA		9POLL	\$1.0000	APPOINTED	YES	01/01/18	300
WANG	HUI PING		9POLL	\$1.0000	APPOINTED	YES	01/01/18	300
WARD	DENEIKA	М	9POLL	\$1.0000	APPOINTED	YES	01/01/18	300
WATSON	RENEE	С	9POLL	\$1.0000	APPOINTED	YES	01/01/18	300
WELLS	HOLLIE	в	9POLL	\$1.0000	APPOINTED	YES	01/01/18	300
WHEELER	MIRIAM		9POLL	\$1.0000	APPOINTED	YES	01/01/18	300
WHITE	ERIKA		9POLL	\$1.0000	APPOINTED	YES	01/01/18	300
WHITE	JOSEPH	Ρ	9POLL	\$1.0000	APPOINTED	YES	03/20/18	300
WIDIJANTO	FERRY		9POLL	\$1.0000	APPOINTED	YES	01/01/18	300
WILLIAMS	MICHAEL	т	9POLL	\$1.0000	APPOINTED	YES	01/01/18	300
WILSON	J	J	9POLL	\$1.0000	APPOINTED	YES	01/01/18	300
WILSON	OCTAVIA	С	9POLL	\$1.0000	APPOINTED	YES	01/01/18	300
WINCKLER	LAUREN	в	9POLL	\$1.0000	APPOINTED	YES	01/01/18	300
WINTER	LEXIS	м	9POLL	\$1.0000	APPOINTED	YES	01/01/18	300
WONG	ALICE	н	9POLL	\$1.0000	APPOINTED	YES	01/01/18	300
							,, -0	

2206

THE CITY RECORD

WOOD WU	SHERYL A YUPING	9POLL 9POLL	\$1.0000 Z \$1.0000 Z	APPOINTED APPOINTED	YES YES	01/01/18 01/01/18	300 300	WHITE YE WANG	DARREN RUI		04861 10102	\$29279.0000 \$13.5000	RESIGNED RESIGNED	YES YES	03/14/18 01/10/18	464 464
WYNN	ANTHONY	9POLL		APPOINTED	YES	01/01/18	300	YE WANG	RUI		10102	\$19.0100	RESIGNED	YES	01/10/18	464
Y00	RICHARD	9POLL		APPOINTED	YES	01/01/18	300									
YOUNG YOUSEYN	TRANEA J GULBYIE F	9POLL 9POLL		APPOINTED APPOINTED	YES YES	01/01/18 01/01/18	300 300					MUNITY COLLEGN R PERIOD ENDIN)		
YURMAN	DAVID	9POLL	•	APPOINTED	YES	01/01/18	300				TITLE	K FERIOD ENDI	NG 04/00/10			
ZAKARIA	ABUKAWSA M	9POLL		APPOINTED	YES	01/01/18	300	NAME			NUM	SALARY	ACTION		EFF DATE	
ZAMBRANO ZANGMO	JOYCE PEMA	9POLL 9POLL	•	APPOINTED APPOINTED	YES YES	01/01/18 01/01/18	300 300	ABEL ALLEN-HARRISON	CHRISTOP MELANIE	s	04601 10101	\$28.2800 \$13.5000	APPOINTED APPOINTED	YES YES	03/02/18 02/26/18	465 465
ZHENG	JING	9POLL		APPOINTED	YES	01/01/18	300	AMATO	MONICA	R	04689	\$42.9500	APPOINTED	YES	01/30/18	465
ZHOU	HUI LIN	9POLL	•	APPOINTED	YES	01/01/18	300	ARAWUMI	OLUWATOB	A	10101	\$13.0000	APPOINTED	YES	03/02/18	465
ZIBIT	BENJAMIN S	9POLL	\$1.0000 #	APPOINTED	YES	01/01/18	300	ARDASHNIKOVA	LILIYA		10101	\$13.0000	APPOINTED	YES	03/10/18	465
		c	UTTMAN COMMUNITY	COLLEGE				AVIT BARROW	ELAINA TANISHA	M K	04689 04601	\$42.9500 \$40.8600	APPOINTED APPOINTED	YES YES	01/30/18 03/02/18	465 465
			R PERIOD ENDING					CARDONA	YVETTE		04861	\$14.0300	RESIGNED	YES	03/25/18	465
		TITLE						CELIK	RORY	L	04601	\$40.8600	APPOINTED	YES	03/02/18	465
NAME BRITO CORONA	ENMANUEL J	NUM 10102		ACTION APPOINTED	PROV YES	EFF DATE 03/26/18	AGENCY 462	CHANG COAKLEY	SHIKIRA CHRISTIN	R	04689	\$42.9500	APPOINTED APPOINTED	YES YES	01/30/18	465 465
PEMBERTON	DEVON A	10102		APPOINTED	YES	03/23/18	462	DE JOHN	DEBORAH	ц	04689 04689	\$42.9500 \$42.9500	APPOINTED	YES	01/30/18 01/30/18	465
RAMOS	ELVIN T	04687	•	APPOINTED	YES	03/26/18	462	DE MARCO TEIXEI			04612	\$34.8700	APPOINTED	YES	03/19/18	465
				_ /				DELGADO	FREDDY		04626	\$36.6400	APPOINTED	YES	03/26/18	465
			COMMUNITY COLLEGE OR PERIOD ENDING					DESIR DIXON	CLAUDE JOVIAN	D	10102 10101	\$13.5000 \$13.0000	RESIGNED APPOINTED	YES YES	03/11/18 03/02/18	465 465
		TITLE	K FERIOD ENDING	04/00/10				DIXON	MICHAEL	J	04625	\$50.0000	APPOINTED	YES	03/02/18	465
NAME		NUM		ACTION		EFF DATE		EL GADA	KENZA		10101	\$13.0000	APPOINTED	YES	03/10/18	465
ACEVEDO	VICTORIA	10102		RESIGNED	YES	03/15/18	463	ELIDRISSI	AYA	Y	10101	\$13.0000	APPOINTED	YES	03/02/18	465
AGYEMANG ALVAREZ	MAXWELL NANCY	04294 04688		APPOINTED APPOINTED	YES YES	03/02/18 02/08/18	463 463	FERATOVIC FORMAN	ERKANDA MATTHEW	А	04689 04689	\$42.9500 \$42.9500	APPOINTED APPOINTED	YES YES	01/30/18 01/30/18	465 465
ANGLIN	DONNA	04688	•	APPOINTED	YES	01/27/18	463	GAREY	PAUL	~	04689	\$34.8700	APPOINTED	YES	02/25/18	465
AWWAD	MUTASEM	04293	\$96.3800 #	APPOINTED	YES	02/25/18	463	GERPE	ANGELIQU	L	04601	\$40.8600	APPOINTED	YES	03/02/18	465
BAHABRY	RUDHAB R	04293	•	APPOINTED	YES	03/01/18	463	GOLDSTEIN	MICHELLE		04096	\$61972.0000	APPOINTED	YES	02/01/18	465
BALDE BOCANEGRA	BOUBACAR MARICELA	04294 10102		APPOINTED APPOINTED	YES YES	01/31/18 02/26/18	463 463	GONZALEZ DUNCAN HAFNER	ZURI DEREK		10101 04689	\$13.0000 \$42.9500	APPOINTED APPOINTED	YES YES	03/10/18 01/30/18	465 465
BORTOLAMI	JENNIFER J	10102		APPOINTED	YES	02/28/18	463	HAFNER HILAIRE	DEREK PATRICE		04689	\$42.9500 \$40.8600	APPOINTED	YES	01/30/18	465 465
CADET	JEAN MAR	04294	\$71.5900 #	APPOINTED	YES	02/06/18	463	INOA	HUSSEINA		10102	\$13.5000	APPOINTED	YES	03/27/18	
CISSE	ALMAMY	04294		APPOINTED	YES	02/06/18	463	JOHNSON	JEANNE-M		10101	\$13.0000	APPOINTED	YES	03/18/18	465
CONNEALY CRUGNOLA	NATHAN T CHARLES	04688 04294		APPOINTED APPOINTED	YES YES	02/04/18	463 463	JONES	ANGELA TATYANA		10102	\$13.5000	RESIGNED APPOINTED	YES	03/25/18 03/07/18	465
CULKIN	KATHERIN L	04294		APPOINTED	YES	06/05/17	463	KAMENSKAYA KLOPOT JR	MICHAEL	т.	10102 12200	\$13.5000 \$29851.0000	TERMINATED	YES NO	03/07/18	465 465
DEPAY	EMMANUEL	04841		RESIGNED	YES	02/25/18	463	LAMIA	CHRISTOP	-	10101	\$13.0000	APPOINTED	YES	03/02/18	465
DONGOMALE	PAULIN J	10102	•	APPOINTED	YES	03/15/18	463	LESLIE	RANDOLPH	A	10102	\$13.5000	APPOINTED	YES	03/29/18	465
EVANS EVANS	TYEESE J TYEESE J	10102 04802		RESIGNED APPOINTED	YES NO	03/23/18 03/25/18	463 463	MAYBAR	KIMBERLY	-	04689	\$44.6600	APPOINTED	YES	03/19/18	465
FERRARI	ROBERT	04294		APPOINTED	YES	03/02/18	463	NAANOS ORINKAWITZ	CRISTELI LESLEY	D	04689 04689	\$42.9500 \$42.9500	APPOINTED APPOINTED	YES YES	01/30/18 01/30/18	465 465
GUARDIA	OLGA	04688	•	APPOINTED	YES	03/12/18	463	PEREZ	BRIANNA	D	04601	\$40.8600	APPOINTED	YES	03/02/18	465
HARRIS	RONALD L	10102		APPOINTED	YES	03/18/18	463	PETERSON	WILLIAM	D	80561	\$53631.0000	APPOINTED	YES	03/25/18	465
JURS KAK	JESSICA M ALLISON	10102 04870		APPOINTED APPOINTED	YES NO	02/20/18 03/25/18	463 463	PETRYSSYN	KATHERYN	L	04099	\$63617.0000	INCREASE	YES	03/04/18	465
LUND	SHANNON	04870		INCREASE	YES	03/12/18	463	POLANCO POLYAKOV	KAREN STANLEY		04294 10101	\$53.6925 \$13.0000	APPOINTED APPOINTED	YES YES	03/04/18 03/02/18	465 465
MARENECK	ELLEN	04607		APPOINTED	YES	03/01/18	463	RAHMAN	SHARIAR		10101	\$13.5000	APPOINTED	YES	03/28/18	465
MUNOZ	FRANCISC	04072		INCREASE	YES	02/20/18	463	RYAN	MARGARET	М	04008	\$78477.0000	APPOINTED	YES	03/20/18	465
OKAI	GLORIA F MARITZA	10102 10102		APPOINTED APPOINTED	YES	03/04/18	463	SCALA	JOSEPHIN		04689	\$42.9500	APPOINTED	YES	01/30/18	465
ORTIZ-MEDINA RAMIREZ	MARITZA NICKY A	10102		APPOINTED	YES YES	03/20/18 02/28/18	463 463	SCHOENFELD SCHWARTZ	SARI ERIC		10102 04096	\$13.5000 \$61972.0000	RESIGNED APPOINTED	YES YES	03/11/18 02/21/18	465 465
ROSAS	YVONNE E	04625	•	APPOINTED	YES	02/01/18	463	SCONZO	BRITTANY	s	04689	\$42.9500	APPOINTED	YES	01/30/18	465
SMALEC	THERESA	04607		APPOINTED	YES	03/05/18	463	SLOWINSKI	ADRIAN		10102	\$13.5000	APPOINTED	YES	03/20/18	465
SUERO SANTOS	MARIA	04870		RESIGNED	YES YES	03/25/18	463	STOEBLING	CRAIG	R	04689	\$42.9500	APPOINTED	YES	01/30/18	465
SUERO SANTOS TELEMAQUE	MARIA MAC A	04071 10102		APPOINTED APPOINTED	YES	03/25/18 03/11/18	463 463	STOHLMAN	MARGARET		10102	\$21.3400	RESIGNED	YES	03/25/18	465
VEGA	DESTINY	10102		APPOINTED	YES	03/04/18	463				COMM	UNITY COLLEGE	(KINGSBORO)			
WILSON	TALIMA	10102		APPOINTED	YES	03/05/18	463					R PERIOD ENDIN				
ZAPATA	ANTHONY	10102	\$13.5000 #	APPOINTED	YES	03/18/18	463				TITLE					
		COM	UNITY COLLEGE (DUEENSBORO)			NAME SUEN	LEIGHTON	Ţ	NUM 04689	SALARY \$42.9500	ACTION APPOINTED	PROV YES	EFF DATE 01/30/18	
			R PERIOD ENDING					TOWNSEND	DAVID	-	90702	\$268.5600	DECREASE	YES	04/19/15	
		TITLE						UMANSKAYA	ANNA		04689	\$42.9500	APPOINTED	YES	01/30/18	
NAME ANSCHLOWAR	KURT W	NUM 04625		ACTION APPOINTED	PROV YES	EFF DATE 03/06/18	AGENCY 464	VINGELLI	DANIELE	М	04689	\$42.9500	APPOINTED	YES	01/30/18	
AVEROS	CARLOS A	10102		RESIGNED	YES	03/06/18		WASHINGTON WHITE	CLARICE EDITH		04689 04802	\$42.9500 \$29497.0000	APPOINTED APPOINTED	YES NO	01/30/18 03/18/18	
AXELRUD	ROCHELLE	04625	\$45.0000 #	APPOINTED	YES	03/05/18	464	ZALESKI	JOSEPH	F	04602	\$42.9500	APPOINTED	YES	01/30/18	
BOKA	MITCHELL V	10102		RESIGNED	YES	01/01/18		ZEREGA	DIANE		04689	\$42.9500		YES	01/30/18	
BOKA CANTOR	MITCHELL V DIANE S	10102 10102		RESIGNED RESIGNED	YES YES	12/21/17 03/16/18										
CANTOR	DIANE S	04017	•	APPOINTED	YES	03/16/18										
DECEMBER	EMILY	10102	\$13.5000 F	RESIGNED	YES	03/08/18	464									
DYE-BROWN		10102		APPOINTED	YES	03/28/18										
FAN FITZPATRICK	XIAOBIN DENNIS	10102 04625		RESIGNED APPOINTED	YES YES	02/25/18 03/21/18		LATE	NOT		CIF					
FRUCHTER	DANIEL S	04823		RESIGNED	YES	03/16/18										
HENSCHEL	MARY T	10102	\$23.5700 #	APPOINTED	YES	03/12/18	464									
JARAMILLO	JENNIFER	10102		RESIGNED	YES	03/02/18										
JONES KAUR	TYRA M SIMRANJE	10102 10102		RESIGNED RESIGNED	YES YES	12/09/17 01/01/18										
KAZI	HASSAN H	10102		RESIGNED	YES	01/01/18										
LI	DANNY XI	04601		RESIGNED	YES	01/26/18										
	JUNHUI	10102		RESIGNED	YES	01/01/18										
LI		10102		RESIGNED RESIGNED	YES YES	01/01/18 02/05/18										
LI	JUNHUI		9T2'2000 F	RESIGNED	YES	02/05/18		CITY CLI	LNN							
TI TI	YULIN	10102 10102	\$13.5000 1			01/01/18		■ NOTICE								
LI		10102		RESIGNED	YES	01/01/10										
LI LIU LIU MANDES MISHAILOV	YULIN YULIN NATHANIE A RAHMIN	10102 10102 04601	\$13.5000 F \$28.2800 F	RESIGNED APPOINTED	YES	03/19/18	464									
LI LIU LIU MANDES MISHAILOV MOON	YULIN YULIN NATHANIE A RAHMIN JONG GU	10102 10102 04601 04625	\$13.5000 F \$28.2800 F \$36.6400 F	RESIGNED APPOINTED APPOINTED	YES YES	03/19/18 01/29/18	464 464		C L D L	D -				1.00**	•	
LI LIU LIU MANDES MISHAILOV MOON MORAN	YULIN YULIN NATHANIE A RAHMIN JONG GU WILFREDO	10102 10102 04601 04625 04608	\$13.5000 F \$28.2800 F \$36.6400 F \$71.5900 F	RESIGNED APPOINTED APPOINTED APPOINTED	YES YES YES	03/19/18 01/29/18 03/28/18	464 464 464		САРА	RF	GUL	ATORY AG	ENDA FY	7 201	9	
LI LIU LIU MANDES MISHAILOV MOON	YULIN YULIN NATHANIE A RAHMIN JONG GU	10102 10102 04601 04625	\$13.5000 F \$28.2800 F \$36.6400 F \$71.5900 F \$128485.0000 F	RESIGNED APPOINTED APPOINTED	YES YES	03/19/18 01/29/18	464 464 464 464	Pursuant to S								erk.
LI LIU MANDES MISHAILOV MOON MORAN MUCHITA PELNER PHILANTROPE	YULIN YULIN NATHANIE A RAHMIN JONG GU WILFREDO GEORGE A LINDA E DANNY	10102 10102 04601 04625 04608 04097 04802 10102	\$13.5000 F \$28.2800 Z \$36.6400 Z \$71.5900 Z \$128485.0000 F \$41064.0000 F \$13.5000 F	RESIGNED APPOINTED APPOINTED RETIRED RETIRED RESIGNED	YES YES YES YES NO YES	03/19/18 01/29/18 03/28/18 04/05/18 03/27/18 01/01/18	464 464 464 464 464 464	Pursuant to sets forth bel	Section	104	2 of th	ne Charter, f	the Office	of the	e City Cl	
LI LIU MANDES MISHAILOV MOON MUCHITA PELNER PHILANTROPE PODOS	YULIN YULIN NATHANIE A RAHMIN JONG GU WILFREDO GEORGE A LINDA E DANNY ARLENE D	10102 10102 04601 04625 04608 04097 04802 10102 04108	\$13.5000 F \$28.2800 Z \$36.6400 Z \$71.5900 Z \$128485.0000 F \$41064.0000 F \$13.5000 F \$128485.0000 F	RESIGNED APPOINTED APPOINTED RETIRED RETIRED RESIGNED DECEASED	YES YES YES NO YES YES	03/19/18 01/29/18 03/28/18 04/05/18 03/27/18 01/01/18 03/16/18	464 464 464 464 464 464 464	sets forth bel	Section low its r	104 egu	2 of th latory	ne Charter, f agenda for	the Office	of the	e City Cl	
LI LIU MANDES MISHAILOV MORAN MUCHITA PELNER PHILANTROPE PODOS RAMNAUTH	YULIN YULIN NATHANIE A RAHMIN JONG GU WILFREDO GEORGE A LINDA E DANNY ARLENE D CHABENAU	10102 10102 04601 04625 04608 04097 04802 10102 04108 04601	\$13.5000 F \$28.2800 Z \$36.6400 Z \$71.5900 Z \$128485.0000 F \$128485.0000 F \$13.5000 F \$13.5000 F \$128485.0000 F \$128485.000 F	RESIGNED APPOINTED APPOINTED RETIRED RETIRED RESIGNED DECEASED APPOINTED	YES YES YES NO YES YES YES	03/19/18 01/29/18 03/28/18 03/27/18 03/27/18 01/01/18 03/16/18 03/19/18	464 464 464 464 464 464 464 464 464		Section low its r	104 egu	2 of th latory	ne Charter, f agenda for	the Office	of the	e City Cl	
LI LIU MANDES MISHAILOV MOON MUCHITA PELNER PHILANTROPE PODOS	YULIN YULIN NATHANIE A RAHMIN JONG GU WILFREDO GEORGE A LINDA E DANNY ARLENE D	10102 10102 04601 04625 04608 04097 04802 10102 04108	\$13.5000 F \$28.2800 Z \$36.6400 Z \$71.5900 Z \$128485.0000 F \$13.5000 F \$128485.0000 F \$128485.0000 F \$28.2800 Z \$42.9500 Z	RESIGNED APPOINTED APPOINTED RETIRED RETIRED RESIGNED DECEASED	YES YES YES NO YES YES	03/19/18 01/29/18 03/28/18 04/05/18 03/27/18 01/01/18 03/16/18	464 464 464 464 464 464 464 464 464 464	sets forth bel SUBJE A. <u>Rea</u>	Section low its r CT : NY <u>ason</u> : To	104 egu C I cla	2 of th latory obbyin rify ce	ne Charter, f agenda for ng ertain exclus	the Office the City's sions from	of the fisca the c	e City Cl l year of lefinition	2019: n of
LI LIU MANDES MISHAILOV MOON MOCAN MOCHITA PELNER PHILANTROPE PODOS RAMNAUTH STANLEY	YULIN YULIN NATHANIE A RAHMIN JONG GU WILFREDO GEORGE A LINDA E DANNY ARLENE D CHABENAU DARLA F	10102 10102 04601 04625 04608 04097 04802 10102 04108 04601 04601	\$13.5000 F \$28.2800 Z \$36.6400 Z \$71.5900 Z \$128485.0000 F \$13.5000 F \$128485.0000 F \$128485.0000 F \$28.2800 Z \$42.9500 Z \$64.3700 Z	RESIGNED APPOINTED APPOINTED RETIRED RETIRED RESIGNED DECEASED APPOINTED APPOINTED	YES YES YES NO YES YES YES YES	03/19/18 01/29/18 03/28/18 04/05/18 03/27/18 01/01/18 03/16/18 03/19/18 01/30/18	464 464 464 464 464 464 464 464 464 464	sets forth bel SUBJE A. <u>Rea</u>	Section low its r CT : NY <u>ason</u> : To	104 egu C I cla	2 of th latory obbyin rify ce	ne Charter, f agenda for ng	the Office the City's sions from	of the fisca the c	e City Cl l year of lefinition	2019: n of

York City Administrative Code, Sections 3-211-223 (the "Lobbying Law"), specifically designating authorizations and decisions as "minor" based on the factors outlined in Local Law 129 of 2013.

- B. Anticipated contents: Not available.
- <u>Objectives:</u> To comply with Local Law 129 of 2013 and provide guidance for architects and engineers. С.
- D. Legal basis: Local Law 129 of 2013.
- Ε. Types of individuals and entities likely to be affected: Architects and engineers.
- E Other relevant laws: Lobbying Law (as defined above).
- G Approximate schedule: Second quarter of FY 2019.

Agency Contact: Jaime Chirichella (212) 669-8171

• m1

CONFLICTS OF INTEREST BOARD

■ NOTICE

REGULATORY AGENDA, FISCAL YEAR 2019

Part 1: Summary of Overall Regulatory Agenda

Please provide a summary of your agency's overall Regulatory Agenda for the next fiscal year, including the following information, to the extent known:

- General overview regarding subject matter and purpose of
- whether the proposed regulations; Whether the proposed regulations are consistent with the policy objectives of the Administration, including equity related initiatives;
- Whether the proposed rules have been identified through the City's Retrospective Rules Review.

The Conflicts of Interest Board (the "Board") is considering amendments to its gift rules, specifically, Board Rules Section 1-01, which defines "valuable gifts," and Section 1-16, which regulates gifts from lobbyists. The Board anticipates that its amendments will preserve the trust placed in the public servants of the City, promote public confidence in government, protect the integrity of government decisionmaking, and enhance government efficiency. See Charter Section 2600.

Part 2: Anticipated Rules to be Included in Agency's Regulatory <u>Agenda</u>

Please answer the following questions for each proposed rule that you anticipate may be promulgated by your office in the next fiscal year.

Provide a brief description of the subject area(s) of the 1. proposed rule

Valuable Gifts; Prohibited Gifts from Lobbyists and **Exceptions Thereto.**

2. State the reasons why action by the agency is being considered.

In light of its experiences in advising on and enforcing its gift rules, the Board is considering a revision of Board Rules Section 1-01, which defines valuable gifts, and Section 1-16, which regulates gifts from lobbyists. The anticipated revisions will be technical corrections and classifications.

3. Provide a summary of the anticipated contents of the proposed rule (if known).

The Board anticipates that the contents of its rulemaking will be the subjects contained in Board Rules Sections 1-01 and 1-16. The anticipated revisions are not anticipated to introduce new subjects.

Provide a summary of the objectives of the proposed rule.

These anticipated revisions will preserve the trust placed in the public servants of the City, promote public confidence in government, protect the integrity of government decisionmaking, and enhance government efficiency.

Provide a summary of the legal basis for the proposed rule. 5.

Charter Section 2603(a) provides the Board with rulemaking authority. Charter Section 2604(b)(5) "valuable gift." Administrative Code Section 3-228

provides the Board with rulemaking authority with respect to the Lobbyist Gift Law

Provide all relevant federal, state, and local laws and rules, including those which may duplicate, overlap or conflict with 6. the proposed rule:

Charter Section 2604(b)(5); Administrative Code Sections 3-224 to 3-228; Rules of the City of New York, Title 53, Sections 1-01 and 1-16.

Provide a description of the types of individuals and entities 7. likely to be subject to the proposed rule:

c servants, elected officials, registered lobbyists.

Provide the approximate schedule for adopting the proposed rule (e.g. first quarter of FY 20_): 8. End of FY 2019.

9 Agency Contact for Rulemaking: Chris Hammer - Legal Advice (212) 437-0721 hammer@coib.nyc.gov

• m1

FINANCIAL INFORMATION SERVICES AGENCY

PROCUREMENT SERVICES

AWARD

Goods and Services

AIRWATCH RENEWAL - Innovative Procurement - Other -PIN# 127FY1800034 - AMT: \$74,405.63 - TO: Compulink Technologies Inc., 260 West 39th Street, Suite 302, New York, NY 10018. (M/WBE) • **PRECISE RENEWAL** - Innovative Procurement - Other -PIN#127FY1800036 - AMT: \$46,253.76 - TO: SHI International Corp., 290 Davidson Avenue, Somerset, NY 08873. (M/WBE)

• m1

RECORDS & INFORMATION SERVICES

■ NOTICE

CAPA REGULATORY AGENDA FY 2019

Pursuant to Section 1042 of the Charter, the New York City Department of Records & Information Services (DORIS), sets forth below its regulatory agenda for the City's fiscal year of 2019.

<u>UBJECT</u>: Rules regarding public access to Municipal Library and Archives research materials, and fees for research, copying, and licensing services

- A. Reason: The amended rules will address the use of new technologies by researchers, e.g. digital photography and apply consistent rules pertaining to research at the Municipal Library and Archives.
- B. Anticipated contents: Title 49, Chapter 2, Fee Schedule, will be updated to reflect the use of new technology, and Title 49, Chapter 3, Access Rules, will be updated to provide consistent rules for access to Municipal Library and Archives materials, in general, and guidelines for access to special collections.
- C. **Objectives:** To update and provide consistent rules and fees regarding access to and services for Library and Archival materials.
- D. Legal basis: Charter Chapter 72, Section 3008.
- <u>Types of individuals and entities likely to be affected</u>: Patrons of the Municipal Library and Archives. E.
- E Approximate schedule: First Quarter of FY 2019.
- Agency Contact: Kenneth Cobb

(212) 788-8604

• m1

SANITATION

■ NOTICE

CITYWIDE ADMINISTRATIVE PROCEDURE ACT **REGULATORY AGENDA FY 2019**

PURSUANT TO SECTION 1042 OF THE NEW YORK CITY CHARTER, THE NEW YORK CITY DEPARTMENT OF SANITATION, SETS FORTH BELOW ITS REGULATORY AGENDA FOR THE CITY'S FISCAL YEAR OF 2019, COMMENCING JULY 1, 2018 THROUGH JUNE 30, 2019:

SUBJECT AREA: REFUSE AND RECYCLING COLLECTION FROM RESIDENTIAL PROPERTIES ON PRIVATELY OWNED STREETS AND ALLEYS.

REASONS FOR RULE:

Pursuant to Section 753 of the New York City Charter, the Commissioner may adopt rules governing the manner in which such refuse shall be arranged or sorted, the time when it will be collected and the place at which it shall be deposited for collection.

SUMMARY OF ANTICIPATED CONTENT:

The Department currently enters privately owned property, such as private streets, alleys and parking lots, in order to provide refuse and recycling collection services from residential properties, provided that the Department has first obtained a signed written agreement that indemnifies the City together with insurance. The agreement only covers the collection and removal of refuse and recyclable materials and does not obligate the Department to provide snow removal services to these privately owned areas. Failure to sign an indemnity agreement and provide the requisite insurance for potential hazardous conditions that can impact worker safety and equipment results in the Department requiring that residents of these private areas set out all their refuse and recyclable materials in an accessible public area for collection.

SUMMARY OF OBJECTIVES: The Department will amend Section 1-02 to Title 16 of the Rules of the City of New York to incorporate this practice regarding the provision of collection service in these areas.

RELEVANT FEDERAL, STATE AND LOCAL LAWS AND RULES APPLICABLE TO PROPOSED RULE:

- (a) Title 16 of the Rules of the City of New York;
 (b) Section 753 of the New York City Charter; and
 (c) <u>City Administrative Procedure Act</u>: Section 1043 of the New York City Charter.

INDIVIDUALS AND ENTITIES LIKELY TO BE AFFECTED BY PROPOSED RULE:

Owners and/or managing agents of residential premises that currently or might request that the Department provide collection service on privately owned property.

SCHEDULE FOR ADOPTION: Fiscal Year 2019.

AGENCY CONTACT:

New York City Department of Sanitation Bureau of Legal Affairs Robert Orlin, Deputy Commissioner (646) 885-5006 rorlin@dsny.nyc.gov

SUBJECT AREA: RECYCLING - RULES GOVERNING THE DISPOSAL OF REFUSE AND RECYCLABLES GENERATED AT STREET EVENTS.

REASONS FOR RULE:

In 2009 the Mayor signed into law Local Law No. 13 in relation to the collection and removal of solid waste and recyclable materials at street events. The Department will amend Chapter 14 of Title 16 of the Rules of the City of New York to ensure its rules are consistent with Local Law No. 13, together with any other procedural changes to improve sanitation responsibilities before, during, and after any street events as necessary.

<u>SUMMARY OF ANTICIPATED CONTENT:</u> The Department will amend its rule by clarifying the responsibilities of sponsors, producers and event managers of street events relating to the disposal of refuse and recyclable materials generated at street events, as well as street activities that occupy no more than one block for not more than one day, such as resident block parties, where no licensed vendor participates consistent with Local Law No. 13, in addition to any other procedural changes to improve sanitation responsibilities before, during, and after any street events as necessary.

SUMMARY OF OBJECTIVES:

The Department will amend Chapter 14 of Title 16 of the Rules of the City of New York to ensure its rules are consistent with Local Law No. 13, together with any other procedural changes to improve sanitation responsibilities before, during, and after any street events as necessary.

RELEVANT FEDERAL, STATE AND LOCAL LAWS AND RULES APPLICABLE TO PROPOSED RULE:

- (a) Section 16-326 et seq. of the Administrative Code of the City of New York;
- (b) Chapter 14 of Title 16 of the Rules of the City of New York; and
- City Administrative Procedure Act: New York City Charter Section 1043. (c)

INDIVIDUALS AND ENTITIES LIKELY TO BE AFFECTED BY PROPOSED RULE: Sponsors, producers and event managers of street events.

AGENCY CONTACT:

New York City Department of Sanitation Bureau of Legal Affairs Robert Orlin, Deputy Commissioner (646) 885-5006 rorlin@dsny.nyc.gov

SUBJECT AREA: ENFORCEMENT — PENALTY SCHEDULE FOR VIOLATIONS RETURNABLE TO THE OFFICE OF ADMINISTRATIVE TRIALS AND HEARINGS, ENVIRONMENTAL CONTROL BOARD.

REASONS FOR RULE:

The Office of Administrative Trials and Hearings, Environmental Control Board ("OATH ECB"), is in the process of repealing all penalty schedules in its rules so they can be relocated to the rules of the enforcement agencies with primary rulemaking and policymaking jurisdiction over the laws that underlie these penalties.

SUMMARY OF ANTICIPATED CONTENT:

The Department will amend its rule to include certain provisions of its existing penalty schedule, which is currently found in Title 48 of the Rules of the City of New York, by moving those provisions into Title 16 of the Rules of the City of New York. In conjunction with this rule, OATH ECB will remove the existing agency penalty schedule from its rule.

SUMMARY OF OBJECTIVES:

Working with the City's rulemaking agencies, the Law Department, OMB, and the Office of Operations conducted a retrospective rules review of the City's existing rules, identifying those rules that will be repealed or modified to reduce regulatory burdens, increase equity, support small businesses, and simplify and update content to help support public understanding and compliance. This proposed rule meets the criteria for this initiative.

RELEVANT FEDERAL, STATE AND LOCAL LAWS AND RULES APPLICABLE TO PROPOSED RULE:

- (a) Title 16 of the Administrative Code of the City of New York;
- (b) Title 16 of the Rules of the City of New York;
- (c) Section 753 of the New York City Charter; and
- City Administrative Procedure Act: New York City Charter (d) Section 1043

INDIVIDUALS AND ENTITIES LIKELY TO BE AFFECTED BY **PROPOSED RULE:** Individuals and businesses.

SCHEDULE FOR ADOPTION: Fiscal Year 2019.

AGENCY CONTACT:

New York City Department of Sanitation Bureau of Legal Affairs Robert Orlin, Deputy Commissioner (646) 885-5006 rorlin@dsny.nyc.gov

SUBJECT AREA: VARIOUS - PLAIN LANGUAGE AMENDMENTS.

REASONS FOR RULE:

Working with the City's rulemaking agencies, the Law Department, OMB, and the Office of Operations conducted a review of the City's existing rules, identifying those rules that should be repealed or modified to reduce regulatory burdens, increase equity, support small businesses, and simplify and update content to help support public understanding and compliance. This proposed rule meets the criteria for this initiative.

SUMMARY OF ANTICIPATED CONTENT:

The Department will modify its rules to incorporate plain language changes that were identified during the retrospective rules review conducted by the City.

SUMMARY OF OBJECTIVES:

Modification of such rules will help to reduce regulatory burdens, increase equity, support small businesses, and simplify and update content to help support public understanding and compliance.

RELEVANT FEDERAL, STATE AND LOCAL LAWS AND RULES APPLICABLE TO PROPOSED RULE:

- (a) Title 16 of the Administrative Code of the City of New York;
- (b) Title 16 of the Rules of the City of New York;
- (c) Section 753 of the New York City Charter; and
- (d) City Administrative Procedure Act: New York City Charter Section 1043

INDIVIDUALS AND ENTITIES LIKELY TO BE AFFECTED BY PROPOSED RULE: Individuals and businesses.

SCHEDULE FOR ADOPTION: Fiscal Year 2019.

AGENCY CONTACT:

New York City Department of Sanitation Bureau of Legal Affairs Robert Orlin, Deputy Commissioner (646) 885-5006 rorlin@dsny.nyc.gov