

THE CITY RECO

Official Journal of The City of New York

THE CITY RECORD U.S.P.S. 0114-660
Printed on paper containing 30% post-concentrations

Price: \$4.00

VOLUME CXLIV NUMBER 128

Agency Chief Contracting Officer 3960

WEDNESDAY, JULY 5, 2017

	Facilities Planning, Construction and
TA DI E OE CONTRENIOS	Management3961
TABLE OF CONTENTS	Citywide Administrative Services 3961
PUBLIC HEARINGS AND MEETINGS Borough President - Bronx	Office of Citywide Procurement
Borough President - Brooklyn 3940	Education
City Planning Commission	Health and Mental Hygiene
Board of Correction	Housing Authority
Franchise and Concession Review	<i>Procurement</i>
Committee	NYC Health + Hospitals3962
Landmarks Preservation Commission3958	Parks and Recreation
PROPERTY DISPOSITION	Revenue
Citywide Administrative Services 3959	CONTRACT AWARD HEARINGS
Office of Citywide Procurement 3960	Administration for Children's Services 3964
Police	SPECIAL MATERIALS
PROCUREMENT	Health and Mental Hygiene
CI : CM I: 1E : 0000	Changes in Personnel

LATE NOTICE

THE CITY RECORD BILL DE BLASIO

Mayor

LISETTE CAMILO

Commissioner, Department of Citywide Administrative Services

ELI BLACHMAN

Editor, The City Record

Published Monday through Friday except legal holidays by the New York City Department of Citywide Administrative Services under Authority of Section 1066 of the New York City Charter.

Subscription \$500 a year, \$4.00 daily (\$5.00 by mail). Periodicals Postage Paid at New York, N.Y. POSTMASTER: Send address changes to THE CITY RECORD, 1 Centre Street, 17th Floor, New York, N.Y. 10007-1602

Editorial Office/Subscription Changes: The City Record, 1 Centre Street, 17th Floor, New York, N.Y. 10007-1602 (212) 386-0055

Visit The New City Record Online (CROL) at www.nyc.gov/cityrecord for a searchable database of all notices published in the City Record.

PUBLIC HEARINGS AND MEETINGS

See Also: Procurement; Agency Rules

BOROUGH PRESIDENT - BRONX

■ PUBLIC HEARINGS

A PUBLIC HEARING IS BEING CALLED by the President of the Borough of The Bronx, Honorable Ruben Diaz Jr. The hearing will be held on Thursday, July 6, 2017, commencing at 11:00 A.M. The hearing will take place in the office of the Borough President, 851 Grand Concourse, Room 206, The Bronx, NY 10451. The following matters will be heard:

CD# 10 & 11: ULURP APPLICATION NO: C 160253 MMX: WESTCHESTER AVENUE BRIDGE CITY MAP GRADE CHANGE: IN THE MATTER OF an application submitted by the New York City Department of Transportation, Division of Bridges, pursuant to Sections 197-c and 199 of the New York City Charter for an amendment to the City Map involving:

The modification of legal grades on Westchester Avenue between Waters Place and Hutchinson River Parkway East Service Road;

In Community Districts 10 and 11, Borough of The Bronx, in accordance with map No. 13139 dated March 2, 2017 and signed by the Borough President.

CD #9: ULURP APPLICATION NO: C 170377 ZMX: 1675 WESTCHESTER AVENUE REZONING:

IN THE MATTER OF an application submitted by 1675 JV Associates LLC, pursuant to Sections 197-c and 201 of the New York City Charter for the amendment of the Zoning Map, Section No. 3d:

- Changing from an R6 District to an R8A District property, bounded by a line 200 feet northerly of Westchester Avenue, a line midway between Fteley Avenue and Metcalf Avenue, a line 100 feet northerly of Westchester Avenue, Fteley Avenue, Westchester Avenue, and Metcalf Avenue; and
- Establishing within the proposed R8A District a C2-4 District, bounded by a line 100 feet northerly of Westchester Avenue, Fteley Avenue, Westchester Avenue and Metcalf Avenue;

Borough of The Bronx, Community District 9, as shown on a diagram (for illustrative purposes only) dated May 22, 2017, and subject to the conditions of CEQR Declaration E-425.

ANYONE WISHING TO SPEAK MAY REGISTER AT THE HEARING. PLEASE DIRECT ANY QUESTIONS CONCERNING THESE MATTER TO THE OFFICE OF THE BOROUGH PRESIDENT, (718) 590-6124.

Accessibility questions: Sam Goodman, (718) 590-6124, by: Wednesday, July 5, 2017, 5:00 P.M.

BOROUGH PRESIDENT - BROOKLYN

■ PUBLIC HEARINGS

NOTICE IS HEREBY GIVEN that, pursuant to Sections 197-c and 201 of the New York City Charter, Brooklyn Borough President Eric L. Adams will hold a public hearing on the following matters in the Community Room of Brooklyn Borough Hall, 209 Joralemon Street, Brooklyn, NY 11201, commencing at 6:00 P.M., on Monday, July 10, 2017.

Calendar Item 1 — Emergency Management Warehouse (170352 PQK)

An application submitted by the New York City Office of Emergency Management (OEM) and the New York City Department of Citywide Administrative Services (DCAS), pursuant to Section 197-c of the New York City Charter, seeks approval for site selection and acquisition of property, located at 930 Flushing Avenue in the Bushwick neighborhood of Brooklyn Community District 4 (CD 4). Such actions would facilitate the continued use of the property as an emergency management warehouse and extension of such use to additional floor space.

Calendar Item 2 — Bedford Union Armory (170416 ZMK, 170417

ZRK, 170418 ZSK, 170419 ZSK, 170420 PPK)
Applications submitted by the New York City Economic Development Corporation (EDC), pursuant to Sections 197-c and 201 of the New York City Charter, seeking: a zoning map amendment to change an existing R6 district to an R7-2 district with a C2-4 commercial overlay; a zoning text amendment to establish a Mandatory Inclusionary Housing (MIH) area; a special permit to modify the height and setback requirements, and a special permit to reduce the number of required accessory, off-street, residential parking spaces from 129 to 118. Additionally, the New York City Department of Citywide Administration (DCAS) seeks the disposition of City-Owned property, at 1555 Bedford Avenue in the Crown Heights neighborhood of CD 9. Such actions would facilitate the redevelopment of the Bedford Union Armory into mixed-use development. The armory shed and head house would contain 57,700 square feet of recreational facilities, 25,000 square feet of commercial office space, and 25,000 square feet of community facility space. Additionally, the proposed actions would facilitate two new residential buildings, a condominium building along President Street in place of the horse stables that would contain 60 dwelling units, with 20 percent of the units set aside as affordable homeownership residences, and a through-block, multi-family, mixed-income rental building on the site of existing garage building, containing 330 dwelling units, with 50 percent of the units affordable to households earning on average 80 percent of area median income (AMI).

Calendar Item 3 - Pfizer Sites Rezoning (150277 ZRK and 150278 ZMK)

Applications submitted by Harrison Realty LLC, pursuant to Sections 197-c and 201 of the New York City Charter, seek a zoning map amendment to change the existing M3-1 district to a combination of R7A, R7D, and R8A zoning districts, all with C2-4 commercial overlays, and a zoning text amendment to establish an MIH area of two blocks in the South Williamsburg neighborhood of CD 1. Such actions would facilitate the development of eight mixed-use, residential and commercial buildings varying in height from five to 14 stories. The buildings would contain 62,800 square feet of commercial retail space and 1,146 dwelling units, 25 percent of which would be set aside for median rents based on households earning 60 percent of AMI. Ten percent of the housing units would be prioritized for households earning up to 40 percent of AMI. The development will include 404 accessory self-parking spaces below grade and on the first floor.

Note: To request a sign language interpreter, or to request Telecommunication Device for the Deaf (TDD) services, contact Land Use Director Richard Bearak at (718) 802-4057 or rbearak@brooklynbp.nyc.gov prior to the hearing.

Accessibility questions: Richard Bearak, (718) 802-4057, rbearak@brooklynbp.nyc.gov, by: Monday, July 10, 2017, 4:00 P.M.

jy3-10

CITY PLANNING COMMISSION

■ PUBLIC HEARINGS

NOTICE IS HEREBY GIVEN that resolutions have been adopted by the City Planning Commission, scheduling public hearings on the following matters to be held at Spector Hall, 22 Reade Street, New York, NY, on Wednesday, July 12, 2017 at 10:00 A.M.

BOROUGH OF MANHATTAN No. 1 SPECIAL WEST CHELSEA DISTRICT TEXT AMENDMENT N 170389 ZRM

CD 4 N 170389 2 IN THE MATTER OF an application submitted by Friends of the High Line and Department of Parks and Recreation, pursuant to Section 201 of the New York City Charter, for an amendment of the Zoning Resolution of the City of New York, modifying special regulations for zoning lots adjacent to the High Line in Article IX, Chapter 8 (Special West Chelsea District).

Matter underlined is new, to be added;

Matter struck out is to be deleted; Matter within # # is defined in Sections 12-10 or 98-01;

* indicates where unchanged text appears in the Zoning Resolution

ARTICLE IX - SPECIAL PURPOSE DISTRICTS

Chapter 8 Special West Chelsea District

GENERAL PURPOSES

The "Special West Chelsea District" established in this Resolution, is designed to promote and protect public health, safety, general welfare and amenity. These general goals include among others, the following

- to encourage and guide the development of West Chelsea as a dynamic mixed use neighborhood;
- to encourage the development of residential uses along appropriate avenues and streets;
- to encourage and support the growth of arts-related uses in West (c) Chelsea:
- to facilitate the restoration and reuse of the High Line elevated rail line as an accessible, public open space through special height and setback regulations, High Line improvement bonuses and the transfer of development rights from the High Line Transfer Corridor:
- to ensure that the form and use of new buildings relates to and enhances neighborhood character and the High Line open space;
- (f) to create and provide a transition to the lower-scale Chelsea Historic District to the east;
- to create and provide a transition to the Hudson Yards area to the (g) north; and
- to promote the most desirable use of land in the area and thus to conserve the value of land and buildings, and thereby protect the City's tax revenues, consistent with the foregoing purposes.

98-01 **Definitions**

Definitions specifically applicable to this Chapter are set forth in this Section. The definitions of other defined terms are as set forth in Section 12-10 (DEFINITIONS).

High Line

The "High Line" shall, for the purposes of this Resolution, refer to the elevated rail line structure and associated elevated easement located between Gansevoort Street and West 30th Street.

High Line bed

The "High Line bed" is the highest level of the horizontal surface (platform) of the #High Line# elevated rail line structure as of June 23, 2005, as shown in Diagram 7 in Appendix C of this Chapter. For the purposes of this Chapter, the level of the #High Line bed# is the average level of the #High Line bed# on a #zoning lot# over which the #High Line# passes.

High Line frontage

"High Line frontage" is that portion of a #building# that faces and is located within 15 feet of the west side and 25 feet of the east side of the #High Line#.

High Line Transfer Corridor

The "High Line Transfer Corridor" is an area within which the #High Line# is located, as specified in Appendix B of this Chapter, where development rights may be transferred to receiving sites in certain subareas in the #Special West Chelsea District#, pursuant to the provisions of Section 98-30 (HIGH LINE TRANSFER CORRIDOR), inclusive.

High Line Improvement Bonus

For #zoning lots# located between West 15th and West 19th Streets over which the #High Line# passes, the applicable basic maximum #floor area ratio# of the #zoning lot# may be increased up to the amount specified in Section 98-22 (Maximum Floor Area Ratio and Lot Coverage in Subareas), provided that:

- (a) Prior to issuing a building permit for any #development# or #enlargement# on such #zoning lot# that would increase the applicable basic maximum #floor area ratio# by up to an amount specified in Section 98-22, or within Subarea J would cause the #floor area ratio# of a #zoning lot# to exceed the #floor area ratio# of such #zoning lot# on November 13, 2012, the Department of Buildings shall be furnished with a certification by the Chairperson of the City Planning Commission that:
 - a contribution has been deposited into an escrow account or similar fund established by the City (the #High Line# Improvement Fund), or such contribution is secured by a letter of credit or other cash equivalent instrument in a form acceptable to the City. For subareas other than Subarea J, such contribution shall be used at the direction of the Chairperson solely for improvements to the #High Line# within the #High Line# improvement area applicable to such #zoning lot#, with such contribution being first used for improvements within that portion of the #High Line# improvement area on such #zoning lot#. For #developments# or #enlargements# within Subarea J, such contribution shall be used for any use with respect to the improvement, maintenance and operation of the #High Line# or the #High Line# Support Easement Volumes provided for under Appendix F of this Chapter, at the Chairperson's direction, provided that, in lieu of a deposit to the #High Line# Improvement Fund, the contribution for the first 80,000 square feet of #floor area# shall be deposited to the Affordable Housing Fund established under Section 98-262 (Floor area increase), paragraph (c), for use in accordance with the provisions of that Section. Such contribution shall be made in accordance with the provisions of Appendix D, E or F of this Chapter, as applicable;
 - (2) a declaration of restrictions executed by all "parties in interest" to the #zoning lot#, as defined in paragraph (f)(4) of the definition of #zoning lot# in Section 12-10 (DEFINITIONS), including and incorporating such other instruments as are necessary to assure that the City's interest in the restoration and reuse of the #High Line# as an accessible public open space is protected, as determined by the Department of City Planning in consultation with the Office of the Corporation Counsel, is filed and recorded in the Office of the Register of the City of New York; and
 - all additional requirements of Appendix D, E or F, as applicable with respect to issuance of a building permit, have been met. For #zoning lots# located between West 18th and West 19th Streets over which the #High Line# passes, in the event that a certification is initially made by the Chairperson on the basis that the requirements of paragraph (a)(1) of Appendix E with respect to Stairway and Elevator Access Work have been met, and the Commissioner of Parks and Recreation later elects to require #High Line# Service Facility Work in accordance with the provisions of paragraph (b)(4) of Appendix E, such initial certification shall no longer be effective. In lieu thereof, a certification by the Chairperson that the requirements of paragraph (a)(1) of Appendix E with respect to #High Line# Service Facility Work have been met shall be required. Notwithstanding the foregoing, the Department of Buildings may continue to issue a building permit pursuant to the initial certification made for Stairway and Elevator Access Work, all building permits issued pursuant to the initial certification made for Stairway and Elevator Access Work shall remain in effect, and construction may continue pursuant to such permits, provided that the provisions of paragraph (c)(4)(ii) of this Section shall apply with respect to the issuance of any temporary or permanent certificates of occupancy for the #development# or #enlargement# authorized by such permits under the provisions of paragraph (c)(4).
- (b) Prior to issuing a certificate of occupancy for any portion of a #development# or #enlargement# on a #zoning lot# located between West 17th and West 18th Streets over which the #High Line# passes that would increase the applicable basic maximum #floor area ratio# by up to an amount specified in Section 98-22, the Department of Buildings shall be furnished a certification by the Chairperson of the City Planning Commission that:
 - (1) if required pursuant to agreement with the City under Appendix D, #High Line# improvements within the #High Line# improvement area, as shown in Appendix C of this Chapter, for such #zoning lot#, have been performed in accordance with such agreement;
 - (2) if elected by the owner, structural and remediation work has been performed on the #High Line# within the #High Line# improvement area for such #zoning lot#, in accordance with Appendix D;
 - (3) At-Grade Plaza Work has been performed on such #zoning

- lot# in the area shown in Diagram 3 of Appendix C of this Chapter, except as otherwise provided in agreements and other instruments that provide for City construction of some or all of the At-Grade Plaza Work, in accordance with Appendix D;
- (4) Stairway and Elevator Access Work has been performed on such #zoning lot# in the At-Grade Plaza area shown in Diagram 3 of Appendix C, or that an additional contribution to the #High Line# Improvement Fund to fund performance of such work has been made, except as otherwise provided in agreements and other instruments that provide for City construction of some or all of the Stairway and Elevator Access Work in the At-Grade Plaza, in accordance with Appendix D; and
- all other applicable requirements of Appendix D have been met.

For temporary certificates of occupancy, certification with respect to performance of work required of owner shall be of substantial completion of the work as determined by the Chairperson. For permanent certificates of occupancy, certification with respect to performance of work required of owner shall be of final completion of the work, as determined by the Chairperson. In the event of a failure to perform work timely or to otherwise satisfy the requirements of this paragraph, (b), no temporary or permanent certificate of occupancy shall be issued for #floor area# above the applicable basic maximum #floor area# for the #zoning lot# specified in Section 98-22, and the City may perform all such work in accordance with the provisions of Appendix D. In the event that the owner has executed agreements and other instruments that provide for City construction of some or all of the At-Grade Plaza Work and for some or all of the Stairway and Elevator Access Work, in accordance with Appendix D, certificates of occupancy shall be issued if owner has substantially or finally completed any aspects of the work required of owner pursuant to such agreements and other instruments, as the case may be, and is otherwise in full compliance with such agreements and instruments, including with respect to payment of all funds required pursuant to the terms thereof and Appendix D.

- (c) Prior to issuing a certificate of occupancy for any portion of a #development# or #enlargement# on a #zoning lot# located between West 16th and 17th Streets or between West 18th and 19th Streets over which the #High Line# passes that incorporates #floor area# that would increase the applicable basic maximum #floor area ratio# by up to an amount specified in Section 98-22, the Department of Buildings shall be furnished a certification by the Chairperson, that:
 - (1) if required pursuant to agreement with the City under Appendix E, #High Line# improvements within the #High Line# improvement area, as shown in Appendix C of this Chapter, for such #zoning lot#, have been performed in accordance with such agreement;
 - (2) if elected by the owner, structural and remediation work has been performed on the #High Line# within the #High Line# improvement area for such #zoning lot#, in accordance with Appendix E;
 - (3) for #zoning lots# located between West 16th and 17th Streets over which the #High Line# passes:
 - (i) Stairway and Elevator Access Work; and
 - (ii) #High Line# Service Facility Work applicable to such #zoning lot# has been performed on such #zoning lot#, in accordance with Appendix E;
 - (4) for #zoning lots# located between West 16th 18th and 17th
 19th Streets over which the #High Line# passes, #High Line#
 Service Facility Work has been performed, in accordance with
 Appendix E; and either:
 - (i) Stairway and Elevator Access Work; or
 - (ii) if elected by the Commissioner of Parks and Recreation, #High Line# Service Facility Work applicable to such #zoning lot#, has been performed on such #zoning lot#, in accordance with Appendix E; and
 - (5) all other applicable requirements of Appendix E have been met.

For temporary certificates of occupancy, certification with respect to performance of work shall be of substantial completion of the work as determined by the Chairperson. For permanent certificates of occupancy, certification with respect to performance of work shall be of final completion of the work, as determined by the Chairperson. In the event of a failure to perform work timely or to otherwise satisfy the requirements of this paragraph, (c), no temporary or permanent certificate of occupancy shall be issued for #floor area# above the applicable basic maximum #floor area# for the #zoning lot# specified in Section 98-22, and the City may perform all such work in accordance with the provisions of Appendix E.

- (d) Prior to issuing a certificate of occupancy for any portion of a #development# or #enlargement# on a #zoning lot# located within Subarea J over which the #High Line# passes that incorporates #floor area# that would cause the #floor area ratio# of a #zoning lot# to exceed the #floor area ratio# of such #zoning lot# on November 13, 2012, the Department of Buildings shall be furnished a certification by the Chairperson, that:
 - #High Line# Support Work has been performed on such #zoning lot#, in accordance with and to the extent required by Appendix F; and
 - (2) all other applicable requirements of Appendix F have been met.

For temporary certificates of occupancy, certification with respect to performance of work shall be of substantial completion of the work as determined by the Chairperson. For permanent certificates of occupancy, certification with respect to performance of work shall be final completion of the work, as determined by the Chairperson.

98-50

SPECIAL HEIGHT AND SETBACK, OPEN AREA AND TRANSPARENCY REGULATIONS FOR ZONING LOTS ADJACENT TO THE HIGH LINE

98-51

Height and Setback Regulations on the East Side of the High Line

(a) Subarea A

At least 60 percent of the aggregate length of the eastern #High Line frontage# of a #building# shall set back at the level of the #High Line bed#. Not more than 40 percent of the aggregate length of such #High Line frontage# may rise above the level of the #High Line bed#. No portion of such #High Line frontage# shall exceed a maximum height of 20 feet above the level of the #High Line bed#, as illustrated in Diagram 2 (Street Wall and High Line Frontage Regulations in Subarea A) in Appendix C of this Chapter.

(b) In C6-3A Districts and in Subareas C, F and G

For #zoning lots# extending less than 115 feet along the eastern side of the #High Line#, no portion of the eastern #High Line frontage# of a #building# shall exceed a height of 3 feet, 6 inches above the level of the #High Line bed#.

For #zoning lots# that extend for at least 115 feet along the eastern side of the #High Line#, no portion of the eastern #High Line frontage# of the #building# shall exceed a height of 3 feet, 6 inches above the level of the #High Line bed#, except that a maximum of 40 percent of such #High Line frontage# may rise without setback above a height of 3 feet, 6 inches above the level of the #High Line bed# provided such portion of the #building# is not located directly between the #High Line# and any #street wall# of a #building# that is subject to a maximum height of 45 feet in accordance with paragraph (c) (Subareas C, F and G) of Section 98-423 (Street wall location, minimum and maximum base heights and maximum building heights).

The portions of #buildings# in which #High Line# Service Facilities are provided in accordance with paragraph (b)(4) of Appendix E shall be considered permitted obstructions to the height and setback regulations of this paragraph (b).

However, the provisions of this paragraph, (b), shall not apply to any #zoning lot# existing on June 23, 2005 where the greatest distance between the eastern side of the #High Line# and a #lot line# east of the #High Line# is 35 feet when measured parallel to the nearest #narrow street line#.

98-53

Required Open Areas on the East Side of the High Line

For any #development# or #enlargement# on a #zoning lot#, or portion thereof, within C6-3A Districts or within Subareas A, C, F or G and over which the #High Line# passes or on a #zoning lot# adjacent to a #zoning lot# over which the #High Line# passes, a landscaped open area shall be provided in an amount equal to at least 20 percent of the #lot area# of the portion of the #zoning lot# that is within C6-3A Districts or within Subareas A, C, F or G, pursuant to the requirements of paragraphs (a) and (b) of this Section. Such open area shall be located directly adjacent to the #High Line# with its longest side adjacent to the #Ihigh Line# and shall be located at an elevation not to exceed a height of three feet, six inches above the level of the #High Line bed# adjacent to the #zoning lot#. At no point shall such open area be located within 50 feet of Tenth Avenue.

(b) Permitted obstructions

Only the following shall be permitted to obstruct a required open area:

- (1) any #High Line# access structure providing pedestrian access to the #High Line# by stairway or elevator;
- (2) the portions of #buildings# in which #High Line# Service Facilities are provided in accordance with paragraph (b)(4) of Appendix E;
- $({\bf 23})$ those items listed in paragraph (a) of Section 37-726 (Permitted obstructions); and
- (34) open air cafes and kiosks, provided that open air cafes may occupy in the aggregate no more than 75 percent of such required open area.

* * *

Appendix E

Special Regulations for Zoning Lots Utilizing the High Line Improvement Bonus and Located Partially Within Subareas D, E, G or I

This Appendix sets forth additional requirements governing #zoning lots# located partially within Subareas D, E and G or within Subarea I between West 16th and 17th Streets over which the #High Line# passes, with respect to a #development# or #enlargement# which involves an increase in the applicable basic maximum #floor area ratio# of the #zoning lot# up to the amount specified in Section 98-22 (Maximum Floor Area Ratio and Lot Coverage in Subareas), with respect to: (1) the issuance of a building permit for such #development# or #enlargement# pursuant to paragraph (a) of Section 98-25 (High Line Improvement Bonus); and (2) the performance or funding of improvements as a condition of issuance of temporary or permanent certificates of occupancy, pursuant to paragraph (c) of Section 98-25, for #floor area# in such #development# or #enlargement# which exceeds the basic maximum #floor area ratio# of the #zoning lot#. The term "parties in interest" as used herein shall mean "parties-in-interest," as defined in paragraph (f)(4) of the definition of #zoning lot# in Section 12-10.

- (a) Requirements for issuance of building permit pursuant to paragraph (a) of Section 98-25
 - (1) As a condition of certification:
 - (i) Owner shall, subject to reduction pursuant to the other provisions of this Appendix, E, deposit into the #High Line# Improvement Fund, or secure by letter of credit or other cash equivalent instrument in a form acceptable to the City, a contribution of \$50.00 per square foot of #floor area# which exceeds the basic maximum #floor area ratio# of the #zoning lot#, up to the amount specified in Section 98-22 (Maximum Floor Area Ratio and Lot Coverage in Subareas); and
 - all parties-in-interest shall execute a restrictive declaration including easements to the City providing for: the location of and public access to and from a stairway and elevator on the #zoning lot# that will provide access the #High Line# and for maintenance and repair by the City of such stairway and elevator; and the potential performance by the City of work under the provisions set forth below. In the case of #zoning lots# between West 16th and 17th Streets, Owner shall also provide the City with easements providing for City access to and from and for public use of the #High Line# Service Facilities on the #zoning lot# and for maintenance and repair by the City of such #High Line# Service Facilities. For #zoning lots# between West 18th and 19th Streets, in the event that the Commissioner of Parks and Recreation requires #High Line# Service Facility Work pursuant to paragraph (b)(4) of this Appendix, no easements shall be required relating to the location of and public access to a #zoning lot# nor from a stairway and elevator on the #zoning lot#. In such event, Owner shall instead provide the City with easements providing for City access to and from and for use of the #High Line# Service Facilities on the #zoning lot# and for maintenance and repair by the City of such #High Line# Service Facilities, as specified in paragraph (b) (4)(ii) of this Appendix, and any restrictive declaration previously executed under this paragraph (a)(1)(ii) in connection with an initial certification pursuant to paragraph (a) of Section 98-25 shall be amended to provide for such easements.
 - (iii) submit plans for Stairway and Elevator Access Facilities and, where applicable, #High Line# Service Facilities that demonstrate compliance with the provisions of this Appendix, E, and are consistent with New York City Department of Parks and Recreation standards and best practices governing materials life cycle and maintenance for review and approval by the Chairperson of the City Planning Commission.

- (2) Upon the request of Owner, the City in its sole discretion, may elect to have Owner perform all #High Line# improvements (i.e., non-structural and non-remediation work) at its own expense within the #High Line# improvement area, as shown in Appendix C of this Chapter, on such #zoning lot # and over #streets# contiguous to such #zoning lot#. In that event, certification under Section 98-25, paragraph (a), shall also be made upon execution of an agreement, approved by the Chairperson of the City Planning Commission, to perform such improvements, the cost of which shall be refunded or credited from the #High Line# Improvement Fund contribution to reflect the cost of such improvements. Such agreement may require Owner to reimburse the City for the costs of a full-time resident engineer to supervise such work.
- (3) The location of #floor area# which would exceed the basic maximum #floor area ratio# and be subject to the provisions of Section 98-25 shall be considered to be the topmost portion of the #development# or #enlargement# unless, at the time of certification pursuant to Section 98-25, paragraph (a), Owner designates, subject to the concurrence of the Chairperson of the City Planning Commission, an alternate location.
- (b) Requirements for issuance of certificates of occupancy pursuant to paragraph (c) of Section 98-25:
 - (1) Structural Remediation Work pursuant to paragraph (c)(2) of Section 98-25
 - Owner may, at its option, elect to perform Structural Remediation Work on the portion of the #High Line# within the #High Line# improvement area, as shown in Appendix C of this Chapter, on such #zoning lot# and over #streets# contiguous thereto in accordance with the provisions of this paragraph. Owner may exercise such option following receipt of the City's specifications for the Structural Remediation Work or upon the City's failure to provide such specifications, as set forth in paragraphs (b)(1)(iv) and (b)(1)(v), (unless such dates are extended by mutual agreement of the City and Owner), but in no event may exercise such option later than 90 days following receipt of a notice by the City of its intent to commence improvements to the #High Line# within the #High Line# improvement area applicable to the #zoning lot# within the next twenty-four months. In that event, the amount of contribution to the #High Line# Improvement Fund shall be reduced by \$21.00 for each square foot of #floor area# which exceeds the basic maximum #floor area ratio# of the #zoning lot# up to the amount specified in Section 98-22 and the City shall refund or credit the Owner, as applicable, for any excess from or against the #High Line# Împrovement Fund. In the event of exercise of such option, certification pursuant to Section 98-25, paragraph (c)(2), with respect to the Structural Remediation Work shall be of substantial completion with respect to issuance of temporary certificates of occupancy, and of final completion with respect to issuance of final certificates of occupancy.
 - (ii) Such Structural Remediation Work shall include work on or under the #High Line# and above, at, and below grade, which shall be of the same quality and performance standards (i.e., with respect to use, useful life, and maintenance requirements) as required for the remainder of the #High Line# (recognizing that there may be different standards for portions of the #High Line# that will be exposed to the public versus those that will not be so exposed) and shall include, but not be limited to, the following:
 - (aa) Removal and disposal of all leadbased products in accordance with specifications provided by the City, and disposal of all waste, all in accordance with the rules and regulations of all appropriate regulatory agencies and disposal facilities;
 - (bb) Repair of all damaged portions of the entire steel structure, including but not limited to railings, columns and footings, in accordance with the specifications provided by the City and all applicable rules, including those pertaining to historic preservation;
 - (cc) Recoating of the entire steel structure with the types of products and numbers of coats specified by the City;
 - (dd) Repairs to damaged concrete; removal, disposal, and replacement of any concrete that is found to contain hazardous materials; and recoating of the entire concrete portion of the #High Line# as specified by the City, all in accordance with the

- rules and regulations of all appropriate regulatory agencies and disposal facilities;
- Removal of any or all portions of the ballast material on the #High Line#, including but limited (ee) to gravel, railroad ties and steel rails, trash, plant material, and any other objectionable materials (including, but not limited to, asbestos and pigeon guano) that are found on or under the #High Line#, as specified by the City, and disposal of all such material in accordance with the rules and regulations of all appropriate regulatory agencies and disposal facilities. In the event that the City directs that any or all ballast material is to remain on the #High Line#, it shall be capped, as necessary, in accordance with the specifications provided by the City and the rules and regulations of all appropriate agencies. Any ballast material that is to remain, but also remain uncapped, shall be cleared and grubbed in accordance with specifications of the City; and
- (ff) Any work required to be performed belowgrade for the anticipated improvements of the #High Line# for reuse as open space.
- (iii) The City shall consult with Owner regarding the drafting of the specifications for the Structural Remediation Work, and then provide Owner with such specifications by January 31, 2006, subject to such delays as are outside the reasonable control of the City (including, without limitation, litigation, but such delays shall not extend more than 180 days), unless such date is extended by mutual agreement between the City and Owner.
- (iv) In the event Owner exercises the option to perform the Structural Remediation Work, Owner shall have 12 months to complete such work following June 23, 2005, or of the date of exercise of such option, whichever is later, unless such date is extended by mutual agreement between the City and Owner, and subject to reasonable extension for any delays beyond Owner's reasonable control.
- (v) In the event that the City does not provide the specifications for the Structural Remediation Work within the timeframe set forth in paragraph (b)(1) (iii) of this Appendix, Owner may exercise the option to perform such work and proceed with the Structural Remediation Work, and shall complete it within 12 months of the exercise of such option, unless such date is extended by mutual agreement between the City and Owner, and subject to reasonable extension for any delays beyond Owner's reasonable control, but may use its own specifications, consistent with the description of the Structural Remediation Work set forth above and sound, high quality engineering, construction and workmanship standards and practices.
- (vi) If Owner exercises the option to perform the Structural Remediation Work, Owner shall reimburse the City for the reasonable cost of hiring or procuring the services of a fulltime resident engineer to supervise the Structural Remediation Work, with associated costs (e.g., trailer, computer, telephone), such reimbursement not to exceed \$115,000.
- (2) Stairway and Elevator Access Work pursuant to paragraph (c)(3) and, except where the provisions of paragraph (b)(4) of this Appendix E apply, paragraph (c)(4) of Section 98-25:
 - (i) Owner shall perform Stairway and Elevator Access Work subject to the provisions of this paragraph, (b) (2). For temporary certificates of occupancy, certification pursuant to Section 98-25, paragraph (c)(3), shall be of substantial completion of the Stairway and Elevator Access Work (i.e., the stairway and elevator could be made open and accessible to the public). For permanent certificates of occupancy, certification shall be of final completion of the work.
 - (ii) The Stairway and Elevator Access Work shall consist of one stairway and one elevator located directly adjacent to or below the #High Line#. Except as approved by the Chairperson of the City Planning Commission pursuant to paragraph (a)(1)(iii) of this Appendix, #curb level# entrances to such access facilities must be located at the #street line#. Such access facilities shall be harmonious with the design of the #High Line# on the #zoning lot# and shall be visible and identifiable as #High Line# access facilities when viewed from Tenth Avenue. Such access facilities may be unenclosed or enclosed.

When such access facilities are enclosed and located at the #street line#, any wall or facade separating the access facility from the #street# shall be substantially glazed and fully transparent from ground level to the full height of the access facility. Any wall or facade separating the access facility from the #High Line# shall be substantially glazed and fully transparent from the level of the #High Line bed# to the full height of the access facility. Stairways shall have a clear path of not less than six feet in width. Such access facilities shall be identified with signage placed at the #High Line# level and at street level that is consistent with guidelines specified in the signage plan as authorized by the City Planning Commission pursuant to the provisions of Section 98-15.

- (iii) The Stairway and Elevator Access Work shall be completed within one year following the later of June 23, 2005, or the Chairperson's review and acceptance of the plans and specifications that demonstrate compliance with the provisions of paragraph (b)(2)(ii) of this Appendix, subject to reasonable extension for any delays beyond Owner's reasonable control, unless such date is extended by mutual agreement between the City and Owner
- (iv) In no event however shall Owner be required to complete the Stairway and Elevator Access Work until the #High Line# improvements in the portion of the #High Line# improvement area, as shown in Appendix C of this Chapter, adjacent to the #zoning lot#, as shown on Diagram 4 or 5 of Appendix C, are substantially complete. Notwithstanding the foregoing, in no event shall Owner be entitled to certification, pursuant to Section 98-25, paragraph (c)(3), until the Chairperson determines that the Stairway and Elevator Access Work is substantially complete.
- (3) #High Line# Service Facility Work pursuant to paragraph (c) (4)(3) of Section 98-25:
 - (i) For #zoning lots# located between West 16th and 17th Streets, Owner shall perform #High Line# Service Facility Work subject to the provisions of this Appendix. For temporary certificates of occupancy, certification pursuant to Section 98-25, paragraph (c)(4)(3), shall be of substantial completion of the work. For permanent certificates of occupancy, certification shall be of final completion of the work.
 - (ii) #High Line# Service Facilities shall consist of satellite maintenance and operations space for the #High Line# open space as well as public restrooms, in accordance with the following standards:
 - (aa) Location

Such facilities shall have a component located at the level of the #High Line bed#, or within five feet of such level (hereinafter referred to as the "upper service facility"). Such facilities shall also have a component located no higher than #curb level# (hereinafter referred to as the "lower service facility"). The upper facility must be located directly above the lower facility to enable placement of a trash chute connecting the upper and lower facilities. Where the upper facility is not located exactly at the level of the #High Line bed#, a fully accessible ramp must connect such level with the level of the upper facility. Where the lower facility is not located exactly at #curb level#, a means acceptable to the City of connecting the lower service facility to a #street# frontage shall be provided.

- (bb) Program and dimensions
- (1) Lower service facilities

Lower service facilities shall contain a room which is accessible from #street# level and is no less than 50 square feet in area. Such facility shall contain the outlet of a trash chute from the upper service facility and shall also have a minimum of one electrical outlet furnishing a wattage consistent with its intended use within a maintenance and operations facility.

(2) Upper service facilities

Upper service facilities shall be no less than 350 square feet in area and shall contain, at a minimum, one public restroom not less than 250 square feet in area with separate restroom spaces for each gender, one storage room not less than 70 square feet in area, and one waste disposal room not less

than 30 square feet in area and containing a trash chute to the lower service facility

Each room within such upper service facilities shall have a minimum of one electrical outlet furnishing wattage consistent with its intended use within a maintenance and operations facility.

- (iii) The #High Line# Facility Work shall be completed within one year following the later of June 23, 2005, or the Chairperson's review and acceptance of the plans and specifications that demonstrate compliance with the standards of paragraph (b)(3)(ii) of this Appendix, subject to reasonable extension for any delays beyond Owner's reasonable control, unless such date is extended by mutual agreement between the City and Owner.
- (iv) In no event, however, shall Owner be required to complete the #High Line# Facility Work until the #High Line# improvements in the portion of the #High Line# improvement area, as shown in Appendix C of this Chapter, adjacent to the #zoning lot#, as shown on Diagram 5 of Appendix C, are substantially complete. Notwithstanding the foregoing, in no event shall Owner be entitled to certification pursuant to Section 98-25, paragraph (c)(4)(3), until the Chairperson determines that the Stairway and Elevator Access Work is substantially complete.
- (v) The cost to Owner of the #High Line# Facilities Work shall not exceed \$1,150,000. The amount of contribution to the #High Line# Improvement Fund under paragraph (a)(1) of this Appendix, E, made for purposes of Section 98-25, paragraph (a), shall be reduced by such at the time it is made.
- (4) #High Line# Service Facility Work pursuant to paragraph (c) (4) of Section 98-25:
 - (i) For #zoning lots# located between West 18th and 19th Streets, in the event the Commissioner of Parks and Recreation elects to require improvements under this paragraph by providing Owner written notice thereof no later than 30 days following [effective date], Owner shall perform #High Line# Service Facility Work subject to the provisions of this paragraph (b)(4). For temporary certificates of occupancy, certification pursuant to Section 98-25, paragraph (c)(4), shall be of substantial completion of the work. For permanent certificates of occupancy, certification shall be of final completion of the work.
 - (ii) #High Line# Service Facilities under this paragraph (b) (4) shall consist of facilities that the Commissioner of Parks and Recreation determines will provide significant support services to the #High Line# in accordance with the following minimum standards:
 - (aa) Components, Size and Location

The #High Line# Service Facilities shall consist of: a space on one or more levels, with no less than 1,900 square feet of such space at a floor level at, or within three vertical feet of, the level of the #High Line bed#; a walkway connecting such space to the #High Line# of sufficient width and with sufficient load bearing capacity to accommodate the movement of service equipment to and from the #High Line# and which satisfies the additional obligations of the Americans for Disabilities Act of 1990; and a stairway with a clear path of not less than 44 inches in width providing access from the #street# to the portion of the #High Line# Service Facilities located above.

(bb) Other Features

The #High Line# Service Facilities shall include plumbing, electrical and utility infrastructure, including HVAC, as reasonably necessary to perform the service functions identified by the Commissioner of Parks and Recreation. Portions of any wall separating the #High Line# Service Facilities from the #High Line# and extending from the level of the #High Line bed# to the full height of the #High Line# Service Facilities shall comply with the transparency requirements of Section 98-54.

(iii) The #High Line# Service Facility Work shall be completed within one year following the later of [effective date], or the review and acceptance by the Chairperson of the City Planning Commission of the

plans and specifications that demonstrate compliance with the standards of paragraph (b)(4)(ii) of this Appendix, subject to reasonable extensions for any delays beyond Owner's reasonable control, unless such date is extended by mutual agreement between the City and Owner. Notwithstanding the foregoing, in the event that, prior to an election by the Commissioner of Parks and Recreation under paragraph (b)(4)(i) of this Appendix, the City and Owner have agreed to an extension pursuant to paragraph (b)(2)(iii) of this Appendix, in connection with Stairway and Elevator Access Work, the #High Line# Facility Work shall be completed by such date, unless further extended by mutual agreement pursuant to this paragraph (b)(4)(iii).

(c) City performance in the event of failure to perform

$\begin{array}{c} \textbf{No. 2} \\ \textbf{NYPD 107}^{\text{TH}} \ \textbf{STREET PARKING FACILITY} \end{array}$

C 170066 PCM **CD 11 IN THE MATTER OF** an application submitted by the New York City Police Department and Department of Citywide Administrative Services, pursuant to Section 197-c of the New York City Charter, for the site selection and acquisition of property, located at 127 East 107th Street (Block 1635, Lot 17) for use as a police parking facility.

BOROUGH OF STATEN ISLAND Nos. 3 & 4 EAST SHORE SPECIAL COASTAL RISK No. 3

C 170373 ZMR IN THE MATTER OF an application submitted by NYC Department of City Planning, pursuant to Sections 197-c and 201 of the New York City Charter for the amendment of the Zoning Map, Section Nos. 27b, 27d, and 34a:

- eliminating from within an existing R3-2 District a C1-1 District, bounded by Quincy Avenue, Slater Boulevard, Father Capodanno Boulevard, and Graham Boulevard;
- establishing within an existing R3-2 District a C1-3 District, bounded by a line 210 feet southeasterly of Quincy Avenue, a line 60 feet southwesterly of Sioux Street, a line 240 feet southeasterly of Quincy Avenue, Iona Street, a line 270 feet southeasterly of Quincy Avenue, Slater Boulevard, Father Capodanno Boulevard, and Graham Boulevard; and
- establishing a Special Coastal Risk District bounded by:
 - Olympia Boulevard, Slater Boulevard, a line 370 feet southeasterly of Patterson Avenue, Naughton Avenue, a line 200 feet northwesterly of Quincy Avenue, Dongan Hills Avenue, Quincy Avenue, a line 100 feet southwesterly of Liberty Avenue, a line 40 feet northwesterly of Quincy Avenue, Liberty Avenue, a line 90 feet northwesterly of Quincy Avenue, Seaview Avenue and its southeasterly centerline prolongation, the northwesterly boundary line of a park, Slater Boulevard and its southeasterly centerline prolongation, a line 270 feet southeasterly of Quincy Avenue, Iona Street, a line 240 feet southeasterly of Quincy Avenue, a line 60 feet southwesterly of Sioux Street, a line 210 feet southeasterly of Quincy Avenue, Graham Boulevard, Father Capodanno Boulevard, a line 40 feet southwesterly of Jefferson Avenue, a line 105 feet southeasterly of Jay Street, a line 180 feet southwesterly of Jefferson Avenue, Father Capodanno Boulevard, a line 140 feet northeasterly of Hunter Avenue, Jay Street, a line 175 feet northeasterly of Hunter Avenue, Baden Place, and Jefferson Avenue; and
 - Riga Street, Dugdale Street, a line 100 feet northwesterly of Riga Street, a line 250 feet southwesterly of Aviston Street, Amherst Avenue, a line 100 feet southwesterly of Aviston Street, Riga Street, Aviston Street, Mill Road, Old Mill Road, a line 85 feet northeasterly of Kissam Avenue and its southeasterly prolongation, the northwesterly, southwesterly, southwesterly protongation, the northwesterly, southwesterly, northwesterly and northeasterly boundary lines of Great Kills Park, the northeasterly prolongation of a northwesterly boundary line of Great Kills Park, Emmet Avenue, Cedar Grove Avenue, the southwesterly and southerly street line of Delwit Avenue, the southeasterly terminus of Emmet Avenue and its northeasterly prolongation, and Emmet Avenue;

as shown on a diagram (for illustrative purposes only) dated April 24, 2017, and subject to the conditions of CEQR Declaration E-423.

No. 4
EAST SHORE SPECIAL COASTAL RISK DISTRICT CDs 2, 3 N 170374 ZRR

IN THE MATTER OF an application submitted by NYC Department of City Planning, pursuant to Section 201 of the New York City Charter, for an amendment of the Zoning Resolution of the City of New York,

relating to Article XIII, Chapter 7 (Special Coastal Risk District) to establish the Special Coastal Risk District.

Matter <u>underlined</u> is new, to be added;

Matter struck out is to be deleted; Matter within # # is defined in Section 12-10;

indicates where unchanged text appears in the Zoning Resolution

ARTICLE I GENERAL PROVISIONS

Chapter 1

Title, Establishment of Controls and Interpretation of Regulations

11-122

Districts established

In order to carry out the purposes and provisions of this Resolution, the following districts are hereby established:

Special Purpose Districts

Establishment of the Special Clinton District

In order to carry out the special purposes of this Resolution as set forth in Article IX, Chapter 6, the #Special Clinton District# is hereby established.

Establishment of the Special Coastal Risk District

In order to carry out the special purposes of this Resolution as set forth in Article XIII, Chapter 7, the #Special Coastal Risk District# is hereby <u>established.</u>

Establishment of the Special College Point District

Chapter 2 Construction of Language and Definitions

12-10

DEFINITIONS

Special Clinton District

The "Special Clinton District" is a Special Purpose District designated by the letters "CL" in which special regulations set forth in Article IX, Chapter 6, apply.

Special Coastal Risk District

The "Special Coastal Risk District" is a Special Purpose District designated by the letters "CR" in which special regulations set forth in Article XIII, Chapter 7, apply.

Special College Point District

SPECIAL REGULATIONS APPLICABLE TO CERTAIN AREAS

Special Regulations Applying in Flood Hazard Areas

* * *

Appendix A

Special Regulations for Neighborhood Recovery

64-A83

Neighborhood Recovery Areas in Staten Island

In Staten Island, any areas designated by New York State as part of the NYS Enhanced Buyout Area Program located within #Special Coastal Risk District# 1, as established in the Appendix to Article XIII, Chapter 7, are excluded from a Neighborhood Recovery Area.

ARTICLE XIII

SPECIAL PURPOSE DISTRICTS

Chapter 7 Special Coastal Risk District

137-00

GENERAL PURPOSES

The "Special Coastal Risk District" established in this Resolution is designed to promote and protect public health, safety and general welfare in coastal areas that are currently at exceptional risk from

flooding, and may face greater risk in the future. These general goals include, among others, the following specific purposes:

- (a) limit the population in areas that are vulnerable to frequent flooding, including those areas exceptionally at risk from projected future tidal flooding;
- (b) reduce the potential for property damage and disruption from regular flood events and support the City's capacity to provide infrastructure and services;
- (c) promote consistency with planned improvements, neighborhood plans, and other measures to promote drainage, coastal protection, open space and other public purposes;
- (d) provide sound planning in areas that have historically been occupied by wetlands and, where plans exist, for such areas to be maintained as open space; and
- (e) promote the most desirable use of land and thus conserve the value of land and buildings, and thereby protect the City's tax revenue.

137-10 GENERAL PROVISIONS

The provisions of this Chapter shall apply within the #Special Coastal Risk District#. The regulations of all other Chapters of this Resolution are applicable, except as superseded, supplemented, or modified by the provisions of this Chapter. In the event of a conflict between the provisions of this Chapter and other regulations of this Resolution, including the provisions of Article VI, Chapter 4 (Special Regulations Applying in Flood Hazard Areas) the provisions of this Chapter shall control.

137-11 District Plan and Map

The District Map is located within the Appendix to this Chapter and is hereby incorporated and made part of this Resolution. It is incorporated for the purpose of specifying location where special regulations and requirements set forth in this Chapter apply.

The following #Special Coastal Risk Districts# are shown on the Maps in the Appendix to this Chapter:

- Map 1 #Special Coastal Risk District# 1 (CR-1), encompassing
 New York State Enhanced Buyout Areas in Graham Beach
 and Ocean Breeze, Community District 2, Borough of
 Staten Island
- Map 2 #Special Coastal Risk District# 1 (CR-1), encompassing
 New York State Enhanced Buyout Areas in Oakwood
 Beach, Community District 3, Borough of Staten Island

137-12 Applicability of Special Regulations

The special #use# and #bulk# regulations of this Chapter shall apply in the #Special Coastal Risk District# as set forth in the following table.

Special Regulations for the #Special Coastal Risk District#

#Special Coastal Risk District#	#Residential <u>Use#</u> (137-21)	#Community Facility Use# (137-22)	Modifications to Article V (137-41)	Special Requirements (137-51)
CR-1 (buyout areas, Staten Island)	<u>X</u>	<u>X</u>	<u>X</u>	X

137-20 SPECIAL USE REGULATIONS

The special #use# regulations of this Section, inclusive, shall apply in the #Special Coastal Risk District# as set forth in the table in Section 137-12 (Applicability of Special Regulations).

137-21 Residential Use

In #Special Coastal Risk District# 1, #residential uses# shall be limited to #single-family detached residences# and #accessory uses# as set forth in Section 22-11 (Use Group 1).

137-22

Community Facility Use

In the #Special Coastal Risk District#, #community facility uses# with sleeping accommodations shall not be permitted.

In #lower density growth management areas# in #Special Coastal Risk District# 1, the regulations for #community facility uses# of the underlying districts shall be modified as follows:

- (a) ambulatory diagnostic or treatment health care facilities shall be limited on any #zoning lot# to 1,500 square feet of #floor area#, including #cellar# space; and
- (b) all #community facility uses# shall be subject to the maximum #floor area ratio#, and special #floor area# limitations, applicable to R3-2 Districts set forth in Section 24-162 (Maximum floor area ratios and special floor area limitations for zoning lots containing residential and community facility uses in certain districts).

137-40 SPECIAL APPLICABILITY OF ARTICLE V

In #Special Coastal Risk District# 1, the provisions of Article V, Chapter 2 (Non-conforming Uses) shall be modified as set forth in this Section.

#Non-conforming uses# may not be #enlarged# or #extended#.
Furthermore, should 50 percent or more of the #floor area# of a #building# containing a #non-conforming use# be damaged or destroyed after [date of adoption], the #building# may be repaired, #incidentally altered# or reconstructed only for a #conforming use#.

However, the provisions of this Section shall not apply to any #building# that was damaged to the extent of 50 percent or more due to the effects of #Hurricane Sandy#, as that term is defined in Article VI, Chapter 4 (Special Regulations Applying in Flood Hazard Areas). The special regulations for #non-conforming buildings# of Section 64-70 shall apply to such #buildings#.

137-50 SPECIAL REQUIREMENTS FOR DEVELOPMENTS AND ENLARGEMENTS

In #Special Coastal Risk District# 1, no #development# or horizontal #enlargement# shall occur, except where authorized by the City Planning Commission pursuant to Sections 137-51 (Authorization for Development of Single Buildings and Enlargements) or 137-52 (Authorization for Development of Multiple Buildings), as applicable.

For the purposes of determining which authorization shall be applicable, the #zoning lot# upon which the #development# shall occur shall be considered to be a tract of land that existed under separate ownership from all adjoining tracts of land on [date of referral].

For the purposes of such authorizations, the alteration of any existing #building# resulting in the removal of more than 75 percent of the #floor area# and more than 25 percent of the perimeter walls of such existing #building#, and the replacement of any amount of #floor area#, shall be considered a #development#.

The provisions of this Section, inclusive, shall not apply to the reconstruction of any #building# that was damaged to the extent of 50 percent or more due to the effects of #Hurricane Sandy#, as that term is defined in Article VI, Chapter 4 (Special Regulations Applying in Flood Hazard Areas), or to the reconstruction of a garage #accessory# to a #single-family residence# or #two-family residence#.

The provisions of Section 64-92 (Special Permit for Modification of Certain Zoning Regulations) shall be inapplicable to a #building# that is #developed# pursuant to this Section, inclusive.

137-51 Authorization for Development of Single Buildings and Enlargements

The City Planning Commission may authorize a horizontal #enlargement#, or a #development# consisting of no more than one #building# containing a non-#accessory# use, on one or more #zoning lots#, and may modify the #bulk# regulations of the underlying district, except #floor area ratio# regulations, provided that:

- (a) the site plan, to the extent practicable, minimizes the need for new paving and impervious surfaces upon the #zoning lot#;
- (b) the site plan provides access to the new or #enlarged building# using #streets# that were improved and open to traffic on the date of application for an authorization, and which serve other occupied #buildings#;
- (c) the site plan, to the extent practicable, minimizes adverse effects on wetlands, planned open space, drainage, or other functions in the surrounding area;
- (d) the resulting #building# and other site improvements would not impair the essential ecological character of the surrounding area for its future use as open space;
- (e) the site plan and resulting #building# incorporate such measures as are reasonable to minimize risks to public safety from natural hazards such as flooding and wildfires; and
- (f) where the Commission is modifying #bulk# regulations, such modifications are the minimum necessary to protect, or provide buffering from, wetlands or wetland-adjacent areas.

The Commission may prescribe additional conditions and safeguards to minimize adverse effects on the character of the surrounding area.

Authorization for Development of Multiple Buildings

The City Planning Commission may authorize a #development# consisting of more than one #building# on one or more #zoning lots#, and may modify the #bulk# regulations of the underlying district, except #floor area ratio# regulations, provided that:

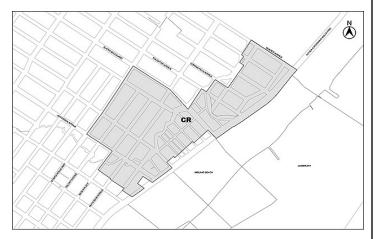
- all #zoning lots# comprising such #development# together provide a minimum of 9,500 square feet of #lot area# per #building#, where no portion of such #lot area# shall contain delineated wetland on a wetland survey reviewed by the New York State Department of Environmental Conservation (NYSDEC). Such review by the NYSDEC shall have occurred no more than two years prior to the data of environmental conservation (NYSDEC). date of application for this authorization;
- the #development# satisfies the findings of paragraphs (a) through (e) of Section 137-51 (Authorization for Development of Single (b) Buildings and Enlargements);
- (c) where the Commission is modifying #bulk# regulations, such modifications shall:
 - facilitate the configuration of #buildings# in order to protect, or provide buffering from, adjacent wetlands, open space and
 - facilitate, to the extent practicable, the configuration of #buildings# in proximity to the location of existing #buildings# within the area;
 - limit the need for new paving and impermeable surfaces; and
 - are consistent with the scale and character of the surrounding <u>(4)</u>

The Commission may prescribe additional conditions and safeguards to minimize adverse effects on the character of the surrounding area.

APPENDIX

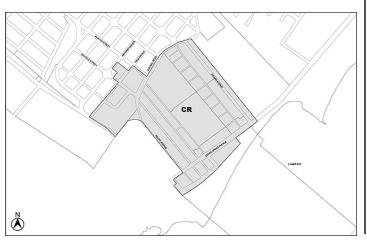
Special Coastal Risk District Plan

Map 1. #Special Coastal Risk District# 1 (CR-1), encompassing New York State Enhanced Buyout Areas in Graham Beach and Ocean Breeze, Community District 2, Borough of Staten Island



[new text map to be added; draft]

#Special Coastal Risk District# 1 (CR-1), encompassing New York State Enhanced Buyout Areas in Oakwood Beach, Community District 3, Borough of Staten Island



[new text map to be added; draft]

BOROUGH OF THE BRONX No. 5 MORRIS PARK BID

CD 11

N 170440 BDX

IN THE MATTER OF an application submitted by the Department of Small Business Services on behalf of the Morris Park Business Improvement District Steering Committee, pursuant to Section 25 405(a) of Chapter 4 of Title 25 of the Administrative Code of the City of New York, as amended, concerning the establishment of the Morris Park Business Improvement District.

Nos. 6-9 LOWER CONCOURSE NORTH REZONING No. 6

 ${\bf CD~4}$ ${\bf C~170311~ZMX}$ IN THE MATTER OF an application submitted by NYC Economic

Development Corporation, pursuant to Section 197-c and 201 of the New York City Charter for the amendment of the Zoning Map, Section

- changing a M2-1 District to an R7-2 District property bounded by the U.S. Pierhead and Bulkhead line, a line 600 feet northerly of East 149th Street, a line 145 feet westerly of Major Deegan Expressway, the northerly street line of former East 150th Street, Major Deegan Expressway, and East 149th Street;
- establishing within the proposed R7-2 District a C2-5 District bounded by the U.S. Pierhead and Bulkhead line, a line 600 feet northerly of East 149th Street, a line 145 feet westerly of Major Deegan Expressway, the northerly street line of former East 150th Street, Major Deegan Expressway, and East 149th Street; and
- establishing a Special Harlem River Waterfront District bounded by the U.S. Pierhead and Bulkhead line, a line 600 feet northerly of East 149th Street, a line 145 feet westerly of Major Deegan Expressway, the northerly street line of former East 150th Street, Major Deegan Expressway, and East 149th Street;

No. 7

N 170312 ZRX

IN THE MATTER OF an application submitted by New York City Economic Development Corporation, pursuant to Section 201 of the New York City Charter, for an amendment of the Zoning Resolution of the City of New York, modifying Article VIII, Chapter 7, for the purpose of establishing two subdistricts within the Special Harlem River Waterfront District and modifying Appendix F for the purpose of establishing a Mandatory Inclusionary Housing area.

Matter <u>underlined</u> is new, to be added;

Matter struck out is to be deleted; Matter within # # is defined in Section 12-10;

indicates where unchanged text appears in the Zoning Resolution

RESIDENCE DISTRICT REGULATIONS

Residential Bulk Regulations in Residence Districts

APPLICABILITY AND GENERAL PURPOSES

Applicability of This Chapter

23-011

Quality Housing Program

R6 R7 R8 R9 R10

- In the districts indicated without a letter suffix, the optional Quality Housing #bulk# regulations permitted as an alternative pursuant to paragraph (b) of this Section, shall not apply to:
 - Article VII, Chapter 8 (Special Regulations Applying to Large Scale Residential Developments);
 - (2)Special Purpose Districts

However, such optional Quality Housing #bulk# regulations are permitted as an alternative to apply in the following Special Purpose Districts:

#Special Grand Concourse Preservation District#;

#Special Harlem River Waterfront District#;

#Special Limited Commercial District#;

* * *

23-10 OPEN SPACE AND FLOOR AREA REGULATIONS

R1 R2 R3 R4 R5 R6 R7 R8 R9 R10

* *

99 15

Open Space and Floor Area Regulations in R6 Through R10 Districts R6 R7 R8 R9 R10

* * *

23-154

Inclusionary Housing

* * *

(d) Special #floor area# provisions for #zoning lots# in #Mandatory Inclusionary Housing areas#

(2) Maximum #floor area ratio#

The maximum #floor area ratio# for the applicable zoning district in #Inclusionary Housing designated areas# set forth in paragraph (b) of this Section shall apply to any #MIH development#. However, the maximum #floor area ratio# for any #MIH development# in R7-1 and R7-2 Districts without a letter suffix shall be 4.6, and in an R7-3 or R7X District, the maximum #floor area ratio# shall be 6.0 for any #MIH development#, except that the maximum #floor area ratio# for an R7-2 District in a #Mandatory Inclusionary Housing area# in Community District 5, Borough of Brooklyn, mapped on or before April 20, 2016, shall be as set forth in paragraph (b) of this Section.

Article VI SPECIAL REGULATIONS APPLICABLE TO CERTAIN AREAS

* * *

Chapter 2

Special Regulations Applying in the Waterfront Area

* * *

62-30

SPECIAL BULK REGULATIONS

* *

62-32

Maximum Floor Area Ratio and Lot Coverage on Waterfront Blocks

* * *

62-322

Residential uses in R1, R2, R6, R7, R8, R9 and R10 Districts

For #residential buildings# or #residential# portions of #buildings# in R1, R2, R6, R7, R8, R9 and R10 Districts, the applicable regulations of Section 23-14 (Open Space and Floor Area Regulations in R1 through R5 Districts) or Section 23-15 (Open Space and Floor Area Regulations in R6 through R10 Districts), inclusive, shall not apply. In lieu thereof, the maximum #floor area ratio# and #lot coverage# on a #zoning lot# shall be as specified in the table below, except as provided for in Sections 23-154 (Inclusionary Housing), 62-323 (Affordable independent residences for seniors) and 62-35 (Special Bulk Regulations in Certain Areas Within Community District 1, Brooklyn):

MAXIMUM FLOOR AREA RATIO AND MAXIMUM LOT COVERAGE FOR RESIDENTIAL BUILDINGS OR RESIDENTIAL PORTIONS OF BUILDINGS

District	Maximum #Floor Area Ratio# ¹	Maximum #Lot Coverage# (in percent)
R1 R2	.50	35
R6B	2.00	60
R6	2.43	65
R6A R7B	3.00	65
R7-1 R7-2	3.44	65
R7A R8B	4.00	70

In #Inclusionary Housing designated areas# and in #Mandatory

Inclusionary Housing areas#, the #floor area ratio# has been modified, pursuant to Section 23-154 or Section 62-35, inclusive

62-90

WATERFRONT ACCESS PLANS

* * *

62-92

Borough of The Bronx

The following Waterfront Access Plans are hereby established within the Borough of The Bronx. All applicable provisions of Article VI, Chapter 2, remain in effect within the areas delineated by such plans, except as expressly set forth otherwise in the plans:

BX-1: Harlem River, in the #Special Harlem River Waterfront District#, as set forth in Section 87-60-70 (HARLEM RIVER WATERFRONT ACCESS PLAN).

* * *

ARTICLE VIII SPECIAL PURPOSE DISTRICTS

Chapter 7 Special Harlem River Waterfront District

87-00

GENERAL PURPOSES

* * *

87-01 Definitions

For purposes of this Chapter, matter in italics is defined in Sections 12-10, 62-11 or 64-11, or within this Section.

[The definition of "ground floor level" moved from 87-10 (SPECIAL USE REGULATIONS) and amended]

Ground floor level

As used in this Section, Tthe "ground floor level" shall mean the finished floor level of the first #story# that is within five feet of an adjacent public sidewalk or any other #publicly accessible open area#, or the finished floor level of the #lowest occupiable floor# pursuant to the provisions of Section 64-21 (Ground Floor Use), whichever is lower.

Parcel 1 building line

The "Parcel 1 building line" shall be:

(a) in the event that the portion of the Major Deegan Expressway traversing Parcel 1, as shown on Map 1 in the Appendix of this Chapter, has been widened after June 30, 2009, a line 22 feet west of and parallel to the as-built western edge of such Expressway structure: or

* * *

87-02 General Provisions

In harmony with the general purpose and intent of this Resolution and the general purposes of the #Special Harlem River Waterfront District#, the regulations of the #Special Harlem River Waterfront District# shall apply. The regulations of all other Chapters of this Resolution are applicable, except as superseded, supplemented or modified by the provisions of this Chapter. In the event of a conflict between the provisions of this Chapter and other regulations of this Resolution, the provisions of this Chapter shall control. However, in #flood zones#, in the event of a conflict between the provisions of this Chapter and the provisions of Article VI, Chapter 4 (Special Regulations Applying in Flood Hazard Areas), the provisions of Article VI, Chapter 4, shall control.

[Latter portion of this Section has been moved to Section 87-043]

87-03

District Plan and Maps

The regulations of this Chapter are designed to implement the #Special Harlem River Waterfront District# Plan as set forth in the Appendix to this Chapter. The plan area has been divided into two-subdistricts composed of parcels which consisting of tax blocks and lots-as established on June 30, 2009, as follows:

Core Subdistrict - tax blocks and lots existing on June 30, 2009

Parcel 1: Block 2349, Lot 112

Parcel 2: Block 2349, Lot 100

(that portion not mapped as parkland*)

Parcel 3: Block 2349, Lots 46, 47, 146

Parcel 4: Block 2349, Lot 38 Parcel 5 Block 2349, Lots 15, 20 Parcel 6: Block 2349, Lots 3, 4

Block 2323, Lot 43 Parcel 7: Parcel 8: Block 2323, Lot 28 Parcel 9: Block 2323, Lots 5, 13, 18

North Subdistrict - tax blocks and lots existing on [date of adoption]

Block 2539, Lot 1, portion of Lots 2, 3 Parcel 10:

Block 2356, Lots 2, 72 and tentative Lot 102 (existing on [date])

The District Plan includes the following maps:

Map 1. (Special Harlem River Waterfront District, Subdistricts and Parcels)

Map 2. (Waterfront Access Plan: Public Access Elements).

in accordance with Alteration Map No. 13124, dated January 29, 2009, in the Office of the Bronx Borough President

Applicability of District Regulations Article VI, Chapter 2

[Existing Section 87-04 provision moved to 87-042; portion of existing 87-02 moved to 87-043]

87-041

Applicability of the Quality Housing Program

In the #Special Harlem River Waterfront District#, #buildings# containing #residences# shall be #developed# or #enlarged# in accordance with the Quality Housing Program. The #bulk# regulations of this Chapter shall be considered the applicable #bulk# regulations for #Quality Housing buildings#.

Applicability of Article VI, Chapter 2

The provisions of Article VI, Chapter 2 (Special Regulations Applying in the Waterfront Area) shall apply in all #waterfront areas#, except as modified by the provisions of this Chapter.

[Existing waterfront zoning lot provision moved from Section 87-04]

For the purpose of applying such provisions, Parcels 1, 2, 3 and 4, within the Core Subdistrict as shown on Map 1 (Special Harlem River District, Subdistricts and Parcels) in the Appendix to this Chapter, shall be considered #waterfront zoning lots#, notwithstanding the mapping of any #streets# on such parcels after June 30, 2009.

87-043

Applicability of Article VI, Chapter 4

Notwithstanding the provisions of Section 87-02 (General Provisions) However, in #flood zones#, in the event of a conflict between the provisions of this Chapter and the provisions of Article VI, Chapter 4 (Special Regulations Applying in Flood Hazard Areas), the provisions of Article VI, Chapter 4, shall control.

Applicability of the Inclusionary Housing Program

For the purposes of applying the Inclusionary Housing Program set forth in Section 23-90 (INCLUSIONARY HOUSING), the Core Subdistrict, as shown on Map 1, shall be an #Inclusionary Housing designated area#, and the North Subdistrict, as shown on Map 1 in the Appendix to this Chapter, shall be a #Mandatory Inclusionary Housing area#.

87-10 SPECIAL USE REGULATIONS

The #use# regulations of the underlying districts and of Article VI, Chapter 2 (Special Regulations Applying in the Waterfront Area) are modified in Sections 87-11 through 87-24, by the provisions of this Section inclusive.

As used in this Section, "ground floor level" shall mean the finished floor level of a #story# that is within five feet of an adjacent public sidewalk or any other #publicly accessible open area#

[Definition of "ground floor level," moved to 87-01 and amended]

87-11

Vehicle Storage Establishments

Use Regulations in the Core Subdistrict

[Existing 87-11 provisions moved to 87-111]

The special #use# provisions of this Section, inclusive, shall apply to #zoning lots# within the Core Subdistrict, as shown on Map 1 in the Appendix to this Chapter.

Vehicle storage establishments

[Existing provisions, moved from 87-11]

Commercial or public utility vehicle storage, open or enclosed, including #accessory# motor fuel pumps as listed in Use Group 16C shall be a permitted #use# on Parcel 5, as shown on Map 1 in the Appendix to this Chapter, provided that:

- such #use# is the primary #use# on the parcel;
- (b) no more than 10,000 square feet of #floor area# shall be provided on Parcel 5: and
- (c) a #shore public walkway# is provided as set forth in paragraph (a) of Section 87-6171 (Special Public Access Provisions by Parcel).

The streetscape provisions of Section 87-1340, inclusive, the maximum width of establishment provisions of Section 87-23213 and the special height and setback regulations of Section 87-30, inclusive, shall not apply to such #use#.

Location of Commercial Space

[Existing provisions, moved from 87-12]

The provisions of Section 32-422 (Location of floors occupied by commercial uses) are modified to permit #residential uses# on the same #story# as a #commercial use#, provided no access exists between such #uses# at any level containing #residences# and provided any #commercial uses# are not located directly over any #residential use#. However, such #commercial uses# may be located over a #residential use# by authorization of the City Planning Commission upon a finding that sufficient separation of #residential uses# from #commercial uses# exists within the #building#.

 $\frac{87\text{-}14}{\text{Location of }} \frac{87\text{-}113}{\text{Uunderground }} \frac{\text{Uu}}{\text{uses}}$

[Existing provisions, moved from 87-14]

Notwithstanding the provisions of Section 62-332 (Rear yards and waterfront yards), underground #uses#, such as parking garages, shall not be allowed in #waterfront yards#.

Location of Commercial Space <u>Use Regulations in the North Subdistrict</u>

[Existing 87-12 provisions moved to 87-112]

The special #use# provisions of this Section, inclusive, shall apply to #zoning lots# within the North Subdistrict, as shown on Map 1 in the Appendix to this Chapter.

Modification of supplementary commercial use regulations

In the North Subdistrict, the supplementary #commercial use# regulations of Section 32-421 (Limitation on floors occupied by commercial uses) shall be modified to permit #commercial uses# to be on any #story#, provided no access exists between such #commercial# and #residential uses# at any level containing #residences#, and provided that such #commercial uses# are not located directly over any #residential use#.

Streetscape Regulations

[Existing Section 87-13 provisions moved to 87-40 and modified per subdistrict]

Location of Underground Uses

[Existing Section 87-14 provisions moved to 87-113]

SPECIAL FLOOR AREA REGULATIONS

[Existing Section 87-20 provisions moved to 87-21]

The #floor area# regulations of the underlying districts and of Article VI, Chapter 2 (Special Regulations Applying in the Waterfront Area) are modified by the provisions of this Section, inclusive.

Special Residential Floor Area Regulations Floor Area Regulations in the Core Subdistrict

[Existing 87-21 provisions moved to 87-211; below: existing provisions, moved from 87-20]

The #Special Harlem River Waterfront District# Core Subdistrict, as shown on Map 1 in the Appendix to this Chapter, shall be an #Inclusionary Housing designated area#, pursuant to Section 12-10 (DEFINITIONS), for the purpose of making the Inclusionary Housing Program regulations of Section 23-90 (INCLUSIONARY HOUSING), inclusive, applicable as modified within the Special District.

87-211

Special Residential Ffloor Agrea Regulations

[Existing provisions, moved from 87-21]

The base #floor area ratio# for any #zoning lot# containing #residences# shall be 3.0. Such base #floor area ratio# may be increased to a maximum of 4.0 through the provision of #affordable housing# pursuant to the provisions for #Inclusionary Housing designated areas# in paragraph (b) of Section 23-90154 (INCLUSIONARY HOUSING Inclusionary Housing), except that the height and setback regulations of Sections 23-951 (Height and setback for compensated developments in Inclusionary Housing designated areas) and 23-664 (Modified height and setback regulations for certain Inclusionary Housing buildings or affordable independent residences for seniors) shall not apply. In lieu thereof, the height and setback regulations of this Chapter shall apply.

87-212

Special Rretail Ffloor Aarea Rrequirement

[Existing provisions, moved from 87-22]

(a) For each square foot of #commercial floor area# in a #building# occupied by the #uses# listed in paragraph (a)(1) of this Section, an equal or greater amount of #residential#, #community facility# or #commercial floor area# shall be provided from #uses# listed in paragraph (a)(2) of this Section.

* * *

87-213

Maximum Wwidth of Eestablishments

[Existing provisions, moved from 87-23]

On Parcels 5 and 6, as shown on Map 1 in the Appendix to this Chapter, the width of any ground floor level #commercial# or #community facility# establishments facing a #shore public walkway# or #upland connection#, shall be limited to 60 feet for each #street wall# facing such #shore public walkway# or #upland connection#.

87 - 214

Location of Bbuilding Eentrances

[Existing provisions, moved from 87-24]

On Parcels 1, 2, 3 and 4, as shown on Map 1 in the Appendix to this Chapter, the main front entrance of at least one #building#, as the term "main front entrance" is used in the New York City Fire Code, Section 502.1 (FRONTAGE SPACE), or its successor, shall be located facing the #shore public walkway#. Such main front entrance of a #building# shall be:

- (a) on Parcel 1, located no less than 120 feet from 149th Street;
- (b) on Parcel 2, located no less than 95 feet from a mapped parkland; and
- (c) on Parcels 3 and 4, located no less than 45 feet from an #upland connection#.

87-22

Special Retail Floor Area Requirement

Floor Area Regulations in the North Subdistrict

[Existing 87-22 provisions moved to 87-212]

Within the North Subdistrict, as shown on Map 1 in the Appendix to this Chapter, for all permitted #uses#, the #floor area# provisions of Article VI, Chapter 2 (Special Regulations Applying in the Waterfront Area) shall apply. However, in no event shall the maximum #floor area ratio# for any #zoning lot# exceed 4.6.

87-23

Maximum Width of Establishments

[Existing provisions moved to 87-213]

87-24

Location of Building Entrances

[Existing provisions moved to 87-214]

87-30

SPECIAL HEIGHT AND SETBACK, LEGAL WINDOW AND COURT REGULATIONS

In the Core Subdistrict, as shown on Map 1 in the Appendix to this <u>Chapter, Tt</u>he underlying height and setback regulations shall not apply. In lieu thereof, the special height and setback regulations of this Section, inclusive, shall apply.

In the North Subdistrict, as shown on Map 1 in the Appendix to this Chapter, the underlying height and setback regulations shall apply, except as modified by the provisions of this Section, inclusive, as applicable. The height and setback regulations of Section 62-34 (Height and Setback Regulations on Waterfront Blocks) shall not apply, except as specifically made applicable in this Section, inclusive.

For the purposes of applying such regulations:

- (a) a #shore public walkway#, mapped parkland, an #upland connection# or fire apparatus access road, as required by the New York City Fire Code, shall be considered a #street# and its boundary shall be considered a #street line#. However, the following shall not be considered #streets# for the purposes of applying the #street wall# location provisions of paragraph (a) of Section 87-32:
 - (1) Exterior Street; and
 - (2) that portion of any other #street#, mapped parkland, #upland connection# or fire apparatus access road that is located east of the #Parcel 1 building line#; and
- (b) In all Subdistricts, the height of all #buildings or other structures# shall be measured from the #base plane#.

[Existing street line applicability provisions in paragraph (a) moved to Section 87-32]

87-31

Permitted Obstructions

In the Core and North Subdistricts, \mp the provisions of Section 33-42 (Permitted Obstructions) shall apply to all #buildings#. In addition, dormers may penetrate a maximum base height in accordance with the provisions of paragraph (c)(1) of Section 23-621 (Permitted obstructions in certain districts).

87-32

Street Wall Location and Building Base Special Height and Setback in the Core Subdistrict

[Existing 87-32 provisions moved to 87-321; below: some existing provisions moved from 87-30]

<u>In the Core Subdistrict</u>, <u>Ffor</u> the purposes of applying such regulations of this Section, inclusive:

- (a) a #shore public walkway#, mapped parkland, an #upland connection# or fire apparatus access road, as required by the New York City Fire Code, shall be considered a #street# and its boundary shall be considered a #street line#. However, the following shall not be considered #streets# for the purposes of applying the #street wall# location provisions of paragraph (a) of Section 87-321:
 - (1) Exterior Street; and
 - (2) that portion of any other #street#, mapped parkland, #upland connection# or fire apparatus access road that is located east of the #Parcel 1 building line#; and
- (b) the height of all #buildings or other structures# shall be measured from the #base plane#.

87-321

Street Wwall Llocation and Bbuilding Bbase

[Existing provisions of paragraphs (a), (b) and (c), moved from 87-32]

(a) #Street wall# location

* * *

(b) Minimum and maximum base heights

* *

(c) Transition heights

* * *

87-322 Towers

[Existing provisions, moved from 87-33]

All #stories# of a #building# located partially or wholly above the applicable transition height set forth in paragraph (c) of Section 87-321 (Street wall location and building base) shall be considered a "tower" and shall comply with the provisions of this Section. For #zoning lots# with less than 130,000 square feet of #lot area#, only one tower shall be permitted. For #zoning lots# with 130,000 square feet of #lot area# or more, not more than two towers shall be permitted.

87-33

Towers

Special Height and Setback, Legal Windows, and Courts in the North Subdistrict

[Existing 87-33 provisions moved to 87-322]

In the North Subdistrict, as shown on Map 1 in the Appendix to this Chapter, the provisions of this Section, inclusive, shall apply.

For the purposes of applying the underlying height and setback, distance between #legally required windows# and #lot lines#, and #court# regulations, as modified by the provisions of this Section, inclusive, the following provisions shall apply: a #shore public

walkway#, #visual corridor#, #upland connection# or #supplemental public access area# shall be considered a #street# and its boundary shall be treated as a #street line#. Any #visual corridor# or #upland connection# that measures at least 75 feet in width, or any #shore public walkway# or #supplemental public access area#, shall be considered a #wide street#. Any other #visual corridor# or #upland connection# shall be considered a #narrow street#.

87-331

Maximum height of buildings and setback regulations

In the North Subdistrict, #buildings or other structures#, or portions thereof, within 30 feet of a #shore public walkway#, shall not exceed the maximum base height provisions set forth in paragraph (a) of this Section. #Buildings or other structures#, or portions thereof, within 10 feet of all other #wide streets#, or within 15 feet of #narrow streets#, shall not exceed the maximum base height provisions set forth in paragraph (b) of this Section. Except as otherwise set forth in paragraph (a) or (b) of this Section, as applicable, such maximum heights may be exceeded only in accordance with Section 87-31 (Permitted Obstructions).

(a) Height allowances along the #shore public walkway#:

The maximum height of #buildings or other structures#, or portions thereof, located within 30 feet of a #shore public walkway# shall be as follows:

- (1) such #buildings or other structures#, or portions thereof, shall not exceed 65 feet, except that 80 percent of the #street wall# of such #building or other structure#, or portion thereof, may rise to a maximum height of 85 feet; and
- (2) no dormers, pursuant to the provisions of Section 87-31 (Permitted Obstructions), shall be permitted.
- (b) Height allowances along all other frontages

The maximum height of #buildings or other structures#, or portions thereof, located within 10 feet of all other #wide streets#, or within 15 feet of #narrow streets#, shall not exceed a maximum height of 85 feet.

Beyond 30 feet of a #shore public walkway#, or beyond 10 feet of all other #wide streets#, or 15 feet of #narrow streets#, the maximum height of #buildings or other structures# shall be as set forth in Section 87-332 (Towers).

<u>87-332</u>

Towers

In the North Subdistrict, the maximum height of #buildings or other structures#, or portions thereof, beyond 30 feet of a #shore public walkway#, or beyond 10 feet of all other #wide streets#, or 15 feet of #narrow streets#, shall be 85 feet.

Such maximum #building# height may be exceeded by "towers" permitted in Location A or Location B. Such #towers# shall be provided in accordance with paragraphs (a) or (b) of this Section, as applicable. For the purpose of applying the provisions of this Section, all #stories# of a #building# located partially or wholly above 85 feet shall be considered a "tower" and shall comply with the provisions of this Section. Two or more #abutting towers# shall be considered one #tower#. In addition, for the purposes of applying the provisions of this Section, Location A shall be the portion of the North Subdistrict located within 100 feet of the northerly boundary of East 149th Street, and Location B shall be the remaining portion of the North Subdistrict.

(a) Tower in Location A

One #tower# shall be permitted, subject to the following provisions:

- (1) the maximum width of any #story# of a #tower# facing a #shoreline# shall not exceed 100 feet, except that any permitted dormers need not be included in such maximum width;
- (2) each #residential story# of such #tower#, partially or fully above the height of the base height, shall not exceed 10,000 square feet, except that any permitted dormers need not be included in such gross area;
- (3) such #tower# shall not exceed a maximum #building# height of 400 feet;

- (4) a #tower# that exceeds a height of 260 feet shall provide articulation in accordance with the following provisions:
 - (i) For #towers# less than 300 feet in height, the uppermost three #stories#, or as many #stories# as are located entirely above a height of 260 feet, whichever is less, shall have a #lot coverage# not exceeding 90 percent of the #lot coverage# of the #story# immediately below such #stories#; and
 - (ii) For #towers# 300 feet or more in height, the uppermost four #stories# shall have a #lot coverage# not exceeding 90 percent of the #lot coverage# of the #story# immediately below such #stories#.

(b) Towers in Location B

#Towers# shall be permitted, subject to the following provisions:

- (1) no #tower# shall be located within 60 feet of a #tower# within Location A;
- (2) the aggregate width of #towers# that face a #shoreline#, and are located within 100 feet of a #shore public walkway#, shall not exceed 185 feet, where such aggregate width is measured in accordance with paragraph (c)(5) of Section 62-341 (Development on land and platforms);
- (3) the #aggregate width of street walls# of #towers# located along the southerly boundary of the required #visual corridor# as specified in paragraph (d) of Section 87-71, shall not exceed 150 feet.
- (4) such #towers# shall not exceed a maximum #building# height of 260 feet; and
- (5) any #tower# that exceeds a height of 200 feet shall provide articulation in accordance with the following provisions: the uppermost three #stories#, or as many #stories# as are located entirely above a height of 200 feet, whichever is less, shall have a #lot coverage# not exceeding 80 percent of the #lot coverage# of the #story# immediately below such #stories#.

87-40

SPECIAL REQUIREMENTS FOR CERTAIN ROADS AND SIDEWALKS

STREETSCAPE REGULATIONS

[All existing 87-40 text moved to 87-50]

The provisions set forth in this Section, inclusive, shall apply to #ground floor levels# within the #Special Harlem River Waterfront District#, as applicable.

87-41

Fire Apparatus Access Roads

Streetscape Requirements in the Core Subdistrict

[Existing 87-41 provisions moved to 87-51]

In the Core Subdistrict, as shown on Map 1 in the Appendix to this Chapter, the ground floor and streetscape provisions of this Section, inclusive, shall apply.

87-411

Ground floor uses within the Core Subdistrict

[Existing provisions, moved from 87-13 (a)]

Within the Core Subdistrict, all-All #ground floor level uses# facing a #shore public walkway#, mapped parkland or an #upland connection# shall comply with the minimum depth requirements of 37-32 (Ground Floor Depth Requirements for Certain Uses). For the purposes of applying such provisions, #shore public walkways#, mapped parkland or an #upland connection# shall be considered designated retail #streets#. Lobbies and entrances shall comply with the provisions for Type 1 lobbies set forth in Section 37-33 (Maximum Width of Certain Uses). The level of the finished ground floor shall be located not higher than two feet above nor lower than two feet below the as-built level of the adjacent public sidewalk or other publicly accessible area.

For #buildings# on Parcels 1 through 6, as shown on Map 1 in the Appendix to this Chapter, that face a #shore public walkway#, mapped parkland or #upland connection#, not less than 20 percent of the ground floor level #floor area# of such portions of #buildings# shall consist of #uses# from Use Groups 6A, 6C, 6F, 8A, 8B and 10A, as set forth in Article III, Chapter 2.

37-412

Parking wrap and screening requirements within the Core Subdistrict

[Existing provisions, moved from paragraphs (c) through (e) of 87-50]

The following provisions shall apply to all parking facilities in the Core Subdistrict:

(e)(a) Location requirements for parking facilities

No parking facility, open or enclosed, shall front upon or be visible from:

- (1) a #shore public walkway#, except as provided for in paragraph (e) (c) of this Section for Parcel 5;
- (2) any #upland connection# or mapped parkland, or portion thereof, that is located west of the #Parcel 1 building line#.
- (d)(b) Design requirements for enclosed off-street parking facilities

All enclosed off-street parking facilities shall be located either entirely below the level of any #street# or open area accessible to the public upon which such facility fronts or, when located above grade, in compliance with the following provisions:

(1) The provisions of this paragraph, (d)(b)(1), shall apply to facilities facing a #shore public walkway#, an #upland connection#, mapped parkland, or the northern #street line# of 138th Street.

At every level above grade, off-street parking facilities shall be wrapped by #floor area# in accordance with the provisions of paragraph (a) of Section 37-35 (Parking Wrap and Screening Requirements). For the purposes of applying such provisions, #shore public walkways#, an #upland connection# or mapped parkland and East 138th Street shall be considered designated retail streets. All such parking facilities shall be exempt from the definition of #floor area#.

On Parcel 6, as shown on Map 1 in the Appendix to this Chapter, the ground floor of a #building# within 60 feet of the intersection of Exterior Street and East 138th Street shall be wrapped by #floor area# in accordance with the provisions of paragraph (a) of Section 37-35 so that no portion of a parking facility is visible from such portion of Exterior Street or East 138th Street.

(2) The provisions of this paragraph, (d)(b)(2), shall apply to facilities not facing a #shore public walkway#, or that portion of an #upland connection# or mapped parkland located west of the #Parcel 1 building line#, or the northern #street line# of East 138th Street.

Such facilities shall be screened in accordance with the provisions set forth in paragraphs (b)(1) through (b)(3) of Section 37-35.

(e)(c) Open parking lots

The requirements of Section 37-90 (PARKING LOTS) and screening requirements for open parking lots of Article VI, Chapter 2 (Special Regulations Applying in the Waterfront Area), are modified as set forth in this paragraph, (e).

For the purposes of applying the requirements of Section 37-90, a fire apparatus access road shall be considered a #street#.

On Parcel 1, for parking lots or portions thereof located east of the #Parcel 1 building line#, no landscaping shall be required. Such parking lots shall be screened from #streets# and any other publicly accessible areas by ornamental fencing, excluding chain link fencing, with a surface area at least 50 percent open and not more than four feet in height. However, along that portion of Exterior Street located between East 149th Street and a sewer easement, a seven foot wide strip, densely planted with evergreen shrubs maintained at a height of three feet shall be provided.

On Parcel 5, as shown on Map 1 in the Appendix to this Chapter, if a commercial or public utility vehicle storage #use#, as listed in Use Group 16C, is #developed# or #enlarged# as the primary #use# on the parcel, the screening requirements applicable to open parking lots set forth in Article VI, Chapter 2, shall not apply. In lieu thereof, such open parking lot shall be screened from the adjacent #shore public walkway# and #upland connection# with a wall or fence, other than a chain link fence, not more than 50 percent opaque, and at least five feet in height, but not more than six feet in height.

87-41

<u>Transparency requirements within the Core Subdistrict</u>

[Existing provisions, moved from 87-13 (b)]

In the Core Subdistrict, any Any #building# wall containing #ground floor level commercial# or #community facility uses# that faces a #shore public walkway#, mapped parkland or an #upland connection#, shall be glazed in accordance with the transparency requirements set forth in Section 37-34 (Minimum Transparency Requirements). For the purposes of applying such provisions, #shore public walkways#, mapped parkland or an #upland connection# shall be considered designated retail streets.

87-42

Sidewalks

Streetscape Requirements in the North Subdistrict

[Existing 87-42 provisions moved to 87-52]

In the North Subdistrict, as shown on Map 1 in the Appendix to this Chapter, the provisions of this Section, inclusive, shall apply.

For the purposes of applying the provisions of Section 37-30 (SPECIAL GROUND FLOOR RETAIL PROVISIONS FOR CERTAIN AREAS), inclusive, to this Section, inclusive, in locations where non-#residential floor area# is provided along public access areas in accordance with the provisions of Section 87-421 (Ground floor uses in the North Subdistrict), such portions of #shore public walkways#, mapped parkland, #upland connections# or #streets# shall constitute a designated retail street.

87-421

Ground floor uses in the North Subdistrict

For #building# walls more than 50 feet in width that face a #street#, #shore public walkway#, #public park# or #upland connection#, at least 30 percent of the width of such #building# walls shall be occupied by non-#residential floor area# on the #ground floor level#. Such non-#residential floor area# shall comply with the minimum depth provisions of Section 37-32 (Ground Floor Depth Requirements for Certain Uses).

87-422

Transparency

Along designated retail streets, any #building# wall shall be glazed in accordance with the transparency requirements set forth in Section 37-34 (Minimum Transparency Requirements).

<u>87-423</u>

Parking wrap and screening requirements in the North Subdistrict

Along designated retail streets, any off-street parking spaces shall be wrapped by #floor area# in accordance with the provisions of paragraph (a) of Section 37-35 (Parking Wrap and Screening Requirements).

In other locations, any #accessory# off-street parking space provided on the #ground floor level# of a #building# shall be wrapped by #floor area# or screened in accordance with the provisions of paragraph (b) of Section 37-35.

87-50

SPECIAL PARKING REGULATIONS SPECIAL REQUIREMENTS FOR CERTAIN ROADS AND SIDEWALKS

[Existing 87-50 provisions moved to 87-40 and 87-60]

87-51

Curb Cut Restrictions Fire Apparatus Access Roads

[Existing 87-51 provisions moved to 87-611; below: existing text, moved from 87-41]

Where a fire apparatus access road is provided as required by the New York City Fire Code, such road shall comply with the following requirements provisions of this Section, as applicable:

- (a) In the Core Subdistrict, as shown on Map 1 in the Appendix to this Chapter, such fire apparatus access road shall comply with the following provisions:
 - (a)(1) the width of a paved road bed shall be 34 feet, constructed to minimum Department of Transportation standards for public #streets#, including curbs and curb drops;
 - (b)(2) curbs shall be provided along each side of the entire length of such road;

- (e)(3) a minimum 13 foot paved sidewalk shall be provided adjacent to and along the entire length of the required curb;
- (d)(4) for the purposes of making the #street# tree requirements of Section 26-41 applicable to fire apparatus access roads, a fire apparatus access road shall be considered a #street#; and
- (e)(5) all such roads shall be constructed with lighting, signage, materials and crosswalks to minimum Department of Transportation standards for public #streets#.
- (b) In the North Subdistrict, as shown on Map 1 in the Appendix to this Chapter, in the event that such fire apparatus access road is provided within 50 feet of a #shore public walkway#, the road, or portion thereof, and any area between such road and the #shore public walkway#, shall comply with the following provisions:
 - (1) If access to such road is limited to emergency and maintenance vehicles, such road, and any area between the road and the #shore public walkway#, shall be flushto-grade with the upland boundary of the #shore public walkway# and shall be accessible to persons with physical disabilities in accordance with the Americans with Disabilities Act and the American National Standards Institute design guidelines. To facilitate pedestrian access between such road and the #shore public walkway#, at least 50 percent of the area between the road and the #shore public walkway# shall be free of obstructions.

In addition, the road, and any area between such road and the #shore public walkway#, shall be accessible to the public during the hours of operation set forth in the maintenance and operation agreement required for the #shore public walkway# pursuant to the provisions of Section 62-74 (Requirements for Recordation).

(2) If the road is configured to be accessible to private passenger vehicles, such road shall be improved at least to the minimum standards of the Department of Transportation for public #streets#, including sidewalks, curbs and curb drops. In addition, any area between the sidewalk and the #shore public walkway# shall be configured in accordance with paragraph (b)(1) of this Section.

87-52 Sidewalks

 $[Existing\ provisions, moved\ from\ 87-42]$

In the event that Parcel 1, as shown on Map 1 in the Appendix to this Chapter, is #developed# with #mixed use buildings#, as defined in Section 123-11, sidewalks shall be provided on Parcel 1, as follows:

87-60

HARLEM RIVER WATERFRONTACCESS PLAN SPECIAL PARKING REGULATIONS

[All existing 87-60 text moved to 87-70]

The parking and loading regulations of underlying districts and of Article VI, Chapter 2 (Special Regulations in the Waterfront Area) shall apply, except as modified by the provisions of this Section, inclusive.

87-61

Special Public Access Provisions Special Parking Regulations in the Core Subdistrict

[Existing 87-61 provisions moved to 87-71; below: existing provisions moved from 87-50]

The following provisions shall apply to all parking facilities in the Core Subdistrict, as shown on Map 1 in the Appendix to this Chapter:

(a) Use of parking facilities

All #accessory# off-street parking spaces may be made available for public use; any such space, however, shall be made available to the occupant of a #residence# to which it is #accessory# within 30 days after written request therefor is made to the landlord.

(b) Off-site parking

The off-site parking location provisions of Sections 36-42 and 36-43 shall not apply. In lieu thereof, all permitted or required off-street parking spaces may be provided on a #zoning lot# other than the same #zoning lot# to which such spaces are #accessory#, provided the lot to be used for parking is within the #Special Harlem River Waterfront District#.

[Existing text in paragraphs (c) through (e) of 87-50 moved to Section 87-412]

(f)(c) Roof parking

Any roof of a facility containing off-street parking spaces, not otherwise covered by a #building#, that is larger than 400 square feet, shall be landscaped. Up to five percent of such roof area may be used for mechanical equipment, provided that such mechanical equipment is screened from view by a fence which is at least 75 percent opaque or by at least three feet of dense planting. Up to 25 percent of such roof area may be accessible solely from an adjacent #dwelling unit# and the remaining roof area shall be accessible for the recreational use of the occupants of the #building# in which it is located. Hard surfaced areas shall not cover more than 60 percent of such roof area.

87-611 Curb Cut Restrictions

[Existing provisions, moved from 87-51]

On Parcels 1, 2, 3 and 4, as shown on Map 1 in the Appendix to this Chapter, no curb cuts shall be provided facing a #shore public walkway#, and further, on Parcel 2, no curb cuts shall be provided facing mapped parkland.

97.6

Certification to Waive Supplemental Public Access Area Requirement

[Existing 87-62 provisions moved to 87-72]

87-69

Certification to Allow Fire Apparatus Road Turnaround in Shore Public Walkways

[Existing 87-63 provisions moved to 87-73]

87-64

Declaration of Restrictions

[Existing 87-64 provisions moved to 87-74]

87-65

Applicability of Waterfront Regulations

[Existing 87-65 provisions moved to 87-75]

87-66

Connection with Adjacent Zoning Lots

[Existing 87-66 provisions moved to 87-76]

<u>87-70</u>

HARLEM RIVER WATERFRONT ACCESS PLAN

[Existing provisions, moved from 87-60]

Map 2 (Waterfront Access Plan: Public Access Elements) in the Appendix to this Chapter shows the boundaries of the area comprising the Harlem River Waterfront Access Plan and the location of certain features mandated or permitted by the Plan.

<u>87-71</u>

Special Public Access Provisions

[Existing provisions, moved from 87-61]

The provisions of 62-50 (GENERAL REQUIREMENTS FOR VISUAL CORRIDORS AND WATERFRONT PUBLIC ACCESS AREAS) shall apply to #developments#, #enlargements#, alterations or changes of #use#, as follows:

- (a) #Shore public walkways#
 - (1) In the Core Subdistrict, as shown on Map 1 in the Appendix to this Chapter, Tthe #shore public walkway# shall be constructed at an elevation of two feet above the highest level of the Oak Point Rail Link, except that:
 - (i) on Parcels 6 and 7, no such elevation requirement shall apply;
 - (ii) on Parcel 5, if commercial or public utility vehicle storage, as listed in Use Group 16C, is #developed# or #enlarged# as the primary #use# on the #zoning lots#, such elevation requirement shall not apply. However, for any other #use#, such elevation requirement shall only apply along the westernmost section of the #shore public walkway# to a depth of 40 feet; and
 - (iii) on all #zoning lots#, a #shore public walkway# shall be required to meet the grade of an existing adjacent #street#, which may include deviating from such elevation requirement where necessary.
 - (2) In the Core Subdistrict, Aa dead-end fire apparatus access road turnaround, as defined in the New York City Fire Code, Section 503.2.5 (Dead-ends), or its successor, may by certification extend into a designated #shore public walkway# as set forth in Section 87-73 (Certification to Allow Fire Apparatus Access Road Turnaround in Shore Public Walkways).

* * *

(b) #Upland connections#

#Upland connections# shall be located on Parcels 3, 4, and 6; and 10 as designated on Map 2 in the Appendix to this Chapter.

<u>In the Core Subdistrict, Tthe</u> provisions of Sections 62-50 are modified, as follows:

- Parcel 3 may provide the #upland connection# at either of the two optional locations indicated on Map 2.
- (2) The required width for an #upland connection# on Parcel 6 is reduced to 12 feet. Such #upland connection# shall be subject only to the applicable pedestrian path provisions.
- (c) #Supplemental public access areas#

In the Core Subdistrict, #Ssupplemental public access areas#, pursuant to this Plan, shall be provided on Parcels 1 and 2, as indicated on Map 2 in the Appendix to this Chapter. However, the requirement may be waived by certification by the Chairperson of the City Planning Commission as set forth in Section 87-62 72 (Certification to Waive Supplemental Public Access Area Requirement).

In the North Subdistrict, a #supplemental public access area# shall be provided on Parcel 10, as indicated on Map 2.

(d) #Visual Corridors#

#Visual corridors# shall be located within Parcels 1, and 4 and 10, and mapped parkland, as indicated on Map 2 in the Appendix to this Chapter.

87-72

<u>Certification to Waive Supplemental Public Access Area</u> Requirement

[Existing provisions, moved from 87-62]

<u>In the Core Subdistrict, Ffor</u> Parcels 1 and 2, the requirement to provide a designated #supplemental public access area#, as indicated on Map 2 in the Appendix to this Chapter, may be waived by the Chairperson of the City Planning Commission, provided that:

- (a) the site plan includes a vehicular connection through the #zoning lot# pursuant to the design guidelines set forth in Section 87-41
 51 (Fire Apparatus Access Roads);
- (b) a declaration of restrictions has been provided, pursuant to Section 87-64 74;
- (c) the design meets all applicable connection requirements set forth in Section 87-66 76 (Connection with Adjacent Zoning Lots in the Core Subdistrict); and
- (d) such a vehicular connection, either:
 - on Parcel 1, provides access between East 149th Street and Exterior Street, serving all #buildings# along the #shore public walkway# and mapped parkland; or
 - (2) on Parcel 2, provides a bi-directional connection between Exterior Street at its intersection with East 144th Street and the southernmost #lot line#.

87-73

<u>Certification to Allow Fire Apparatus Access Road Turnaround in Shore Public Walkways</u>

[Existing provisions, moved from 87-63]

<u>In the Core Subdistrict, On for Parcels 2, 3 and 4, a dead-end fire apparatus access road turnaround, as defined in the New York City Fire Code, Section 503.2.5 (Dead-ends) may, by certification, extend into the designated #shore public walkway#, provided that:</u>

(a) a declaration of restrictions has been provided, pursuant to Section 87-64 74;

87-74

Declaration of Restrictions

[Existing provisions, moved from 87-64]

In the Core Subdistrict, Ffor any fire apparatus access road proposed for certification pursuant to Sections 87-62 72 or 87-63 73, a declaration of restrictions shall be provided to guarantee the construction, improvement, operation, maintenance and repair of such road, to guarantee that such road remains open, unobstructed and accessible to all members of the public, except as necessary to avoid public dedication, and to ensure compliance with all applicable provisions. Such declaration of restrictions shall be prepared in a form acceptable to the Department of City Planning, shall be filed

and duly recorded in the Borough Office of the Register of the City of New York and indexed against the property. Filing and recording of the declaration of restrictions shall be a precondition for the Chairperson's certification under Sections 87-62 72 and 87-63 73, where applicable.

For certifications proposed pursuant to Section 87-63 73, at the time a declaration of restrictions has been provided by the adjacent #development#, #enlargement#, alteration or change of #use#, pursuant to this Section, permitting vehicular connection between #zoning lots#, the #zoning lot# containing a previously constructed fire apparatus access turnaround shall be responsible for the following actions on the portion of the connection on such #zoning lot#:

- (a) deconstructing the fire apparatus access road turnaround;
- (b) re-landscaping the area that had extended into the #shore public walkway#, so as to create the conditions of the immediately surrounding #shore public walkway#, which may include any combination of tree planting, laying sod, removing pavers, or any other required landscaping action;
- (c) extending all required sidewalks that had remained short of the #lot line# to the shared #lot line# to connect to the required adjacent sidewalks and enable pedestrian movement across parcels; and
- (d) complying with all applicable waterfront rules, #street# regulations and the New York City Fire Code.

<u>87-75</u>

Applicability of Waterfront Regulations

[Existing provisions, moved from 87-65]

<u>In the Core Subdistrict, Fin</u> the event that #streets# are mapped on Parcels 1, 2, 3 and 4 after June 30, 2009, the area within such #streets# may continue to be considered part of the #zoning lot# for the purposes of applying all waterfront regulations of the Zoning Resolution.

<u>87-76</u>

Connection with Adjacent Zoning Lots in the Core Subdistrict

[Existing provisions, moved from 87-66]

<u>In the Core Subdistrict, Tthe</u> following provisions apply to #developments#, #enlargements#, alterations or changes of #use#, pursuing certification, pursuant to either Section 87-62 72 (Certification to Waive Supplemental Public Access Area Requirement) or 87-63 73 (Certification to Allow Fire Apparatus Access Road Turnaround in Shore Public Walkways).

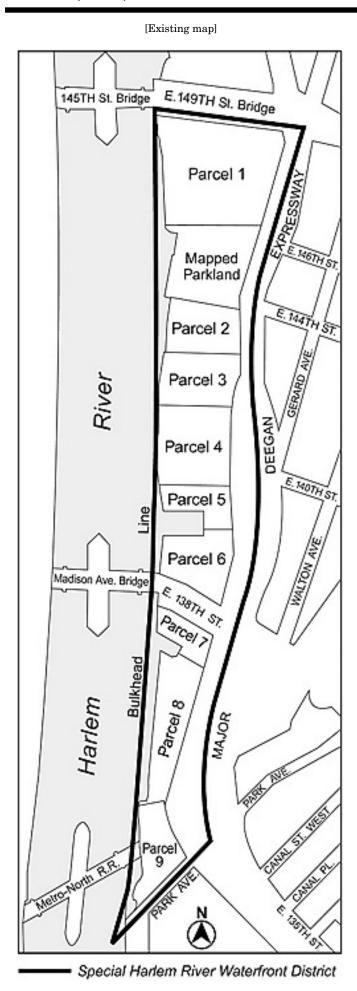
On each of Parcels 2, 3 and 4, and only among Parcels 2, 3 and 4, a #development#, #enlargement#, alteration or change of #use#, shall provide a connection for bi-directional vehicular travel at an adjacent #zoning lot line# if such adjacent #zoning lot# has previously constructed a connection that terminates at the shared #lot line#. Any connection of fire apparatus access roads across a shared #zoning lot line# must meet the grade of, and maintain the street width of, the existing adjacent private street. In addition to such physical shared #lot line# connection, a #private road# declaration shall be provided pursuant to the provisions of Section 87-64 74. A connection need not be opened unless and until such declaration of restrictions, in accordance with Section 87-64 74, has been recorded against the adjacent #zoning lot#.

When no connection for vehicular travel terminating at the opposite side of a shared #lot line# exists, a dead-end fire apparatus access road turnaround may be constructed, pursuant to Section 87-63 73, which may extend into the designated #shore public walkway#. Such certification is also contingent upon providing a declaration of restrictions, in accordance with Section 87-64 74.

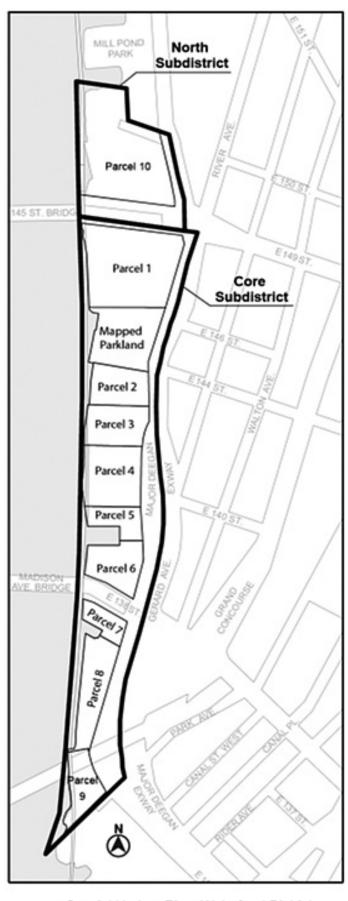
Appendix

Special Harlem River Waterfront District Plan

Map 1. Special Harlem River Waterfront District, <u>Subdistricts</u> and Parcels



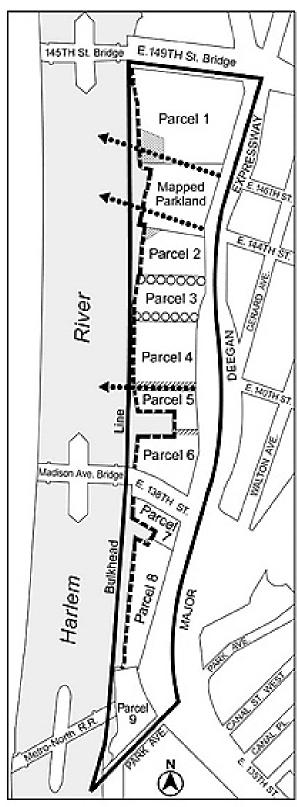
[Proposed map]



Special Harlem River Waterfront District

Map 2. Waterfront Access Plan: Public Access Elements

[Existing map]



Special Harlem River Waterfront District

---- Shore Public Walkway/ Waterfront Yard

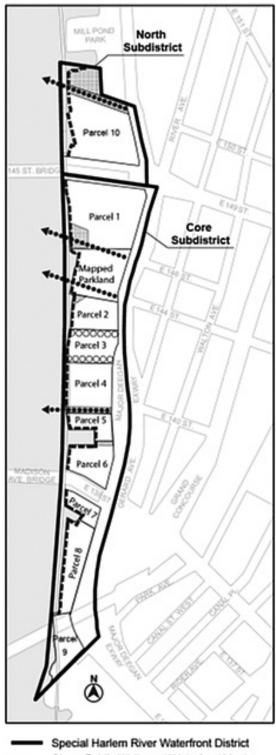
◀●●● Visual Corridor (Designated Location)

OOOO Upland Connection (Variable Location)

Upland Connection (Designated Location)

Supplemental Public Access Area (Designated Location)

[Proposed map]



Special Hariem River Waterfront District
Shore Public Walkway/ Waterfront Yard
Visual Corridor (Designated Location)
Upland Connection (Variable Location)
Upland Connection (Designated Location)

Supplemental Public Access Area (Designated Location)

APPENDIX F

INCLUSIONARY HOUSING DESIGNATED AREAS AND MANDATORY INCLUSIONARY HOUSING AREAS

* * *

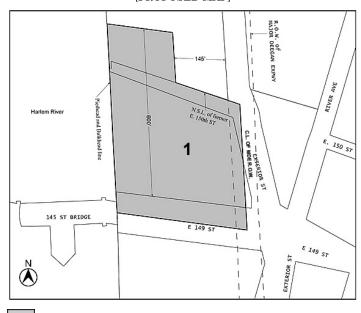
The Bronx

The Bronx Community District 4

In portions of the #Special Grand Concourse Preservation District# and in the R7A, R7D, R8, R8A and R9D Districts within the areas shown on the following Map 1 and 2:

Map 2 - [date of adoption]

[PROPOSED MAP]



Mandatory Inclusionary Housing area see Section 23-154(d)(3)

Area 1 [date of adoption] - MIH Program Option 1 and Option 2

Portion of Community District 4, The Bronx

No. 8

CD 4 C 170314 PPX

IN THE MATTER OF an application submitted by the NYC Department of Citywide Administrative Services (DCAS), Division of Real Estate Services, pursuant to Section 197-c of New York City Charter, for the disposition of five City-Owned properties, located on Block 2356, Lots 2 and 72; Block 2539, Lots 1 and a p/o lots 2 and 3 and the demapped portion of the former East 150th Street between Exterior Street and the pierhead and bulkhead line, pursuant to zoning.

No. 9

CD 4 C 170315 ZSX IN THE MATTER OF an application submitted by NYC Economic Development Corporation, pursuant to Section 197-c and 201 of the New York City Charter for the grant of a special permit, pursuant to Section 74-533 of the Zoning Resolution to allow a waiver of the required number of accessory off-street parking spaces for dwelling units in a development within a Transit Zone, that includes at least 20 percent of all dwelling units as income-restricted housing units, on property located on the westerly side of Gateway Center Boulevard, northerly of East 149th Street (Block 2356, Lots 2 & 72, Block 2539, Lot 1 & p/o Lot 2, and the bed of demapped East 150th Street), in an R7-2 District, with the Special Harlem River Waterfront District.

NOTICE

On Wednesday, July 12, 2017, at 10:00 A.M., in Spector Hall, at 22 Reade Street, in Lower Manhattan, a public hearing is being held by the City Planning Commission to receive comments related to a Draft Generic Environmental Impact Statement (DGEIS) concerning an application by the New York City (NYC) Economic Development Corporation (EDC), on behalf of the City of New York, proposing a series of land use actions to activate a City-Owned site along the Harlem River waterfront, referred to as the Lower Concourse North site or the "project site," with new affordable and market-rate housing, commercial and community facility uses, and public open space (the "proposed project"). The project site consists of Block 2356, Lots 2 and 72; Block 2539, Lot 1 and portions of Lots 2 and 3; and the demapped portion of the former East 150th Street between Exterior Street and the Harlem River. The project site is bounded by Mill Pond Park to the north,

Exterior Street and the elevated Major Deegan Expressway to the east, East 149th Street to the south, and the Harlem River to the west, and is located in Community District 4 in the Bronx. The project site is entirely vacant and currently under the jurisdiction of the New York City Department of Parks and Recreation, but is not mapped as or considered to be parkland.

EDC issued a Request for Expression of Interest (RFEI) on July 13, 2016 for a developer (or developers) to redevelop the project site with a new mixed-use, mixed-income development with new housing, ground-floor retail space, office space, and community facility space, as well as publically-accessible open space. In parallel, EDC has prepared a land use application with a series of land use actions that would facilitate this development. Thus, while the proposed actions have been defined, the development program and some design specifics under those actions are dependent on the RFEI responses. In order to address the potential range of responses, the EIS analyzes a generic Reasonable Worst-Case Development Scenario (RWCDS) that considers the worst-case development potential for environmental effects in each technical area. Thus, pursuant to City Environmental Quality Review (CEQR), a generic environmental impact statement (GEIS) will be prepared.

The DGEIS prepared for the proposal assumes that the project site would be redeveloped with up to 1,045 residential dwelling units, comprising a total residential floor area of 835,937 gross square feet (gsf); 50,000 gross square feet gsf of retail space; 25,000 gsf of food store space; 25,000 gsf of medical office space; and 50,000 gsf of office space. The Lower Concourse North project would have a range of affordability from a minimum of MIH requirements, up to 100 percent affordable. Retail would be located at the ground floor along Exterior Street, approximately 25,000 gsf would be local retail space and approximately 25,000 gsf would be local retail space and approximately 25,000 gsf would be destination retail space. Roughly three acres of open space comprising waterfront open space, an extension of Mill Pond Park, and a new plaza fronting along Exterior Street would be created as part of the proposed

Written comments on the DGEIS are requested and will be received and considered by the Office of the Deputy Mayor for Housing and Economic Development, the Lead Agency, until Monday, July 24, 2017, at 5:00 P.M.

This hearing is being held, pursuant to the State Environmental Quality Review Act (SEQRA) and City Environmental Quality Review (CEQR), CEQR No. 16DME012X.

YVETTE V. GRUEL, Calendar Officer City Planning Commission 120 Broadway, 31st Floor, New York, NY 10271 Telephone (212) 720-3370



j27-jy12

CONSUMER AFFAIRS

■ PUBLIC HEARINGS

NOTICE IS HEREBY GIVEN, pursuant to law, that the New York City Department of Consumer Affairs will hold a Public Hearing on Wednesday, July 12, 2017, at 2:00 P.M., at 42 Broadway, 5th Floor, in the Borough of Manhattan, on the following petitions for sidewalk café revocable consent:

- 163 Hope Street LLC 163 Hope Street in the Borough of Brooklyn (To establish, maintain, and operate an unenclosed sidewalk café for a term of two years.)
- Vlc Columbus & 86th LLC 532 Columbus Avenue in the Borough of Manhattan (To establish, maintain, and operate an unenclosed sidewalk café for a term of two years.)
- Crc Hospitality Group LLC 200 East 27th Street in the Borough of Manhattan (To establish, maintain, and operate an unenclosed sidewalk café for a term of two years.)
- Bacon & Bagels, LLC 1496 2nd Avenue in the Borough of Manhattan (To establish, maintain, and operate an unenclosed sidewalk café for a term of two years.)
- 5) Sonny Lou Inc. 195 10th Avenue in the Borough of Manhattan (To establish, maintain, and operate an unenclosed sidewalk café for a term of two years.)

Brown Sugar Bar and Restaurant Inc 5060 Broadway in the Borough of Manhattan (To establish, maintain, and operate an unenclosed sidewalk café for a term of two years.)

Accessibility questions: Johanna Hernandez, (212) 436-0177, jhernandez@dca.nyc.gov, by: Wednesday, July 12, 2017, 12:00 P.M.



≠ jy5

BOARD OF CORRECTION

■ NOTICE

Please take note that the next meeting of the Board of Correction will be held on July 11th, 2017, at 9:00 A.M. The location of the meeting will be 125 Worth Street, New York, NY 10013, in the Auditorium on the 2nd Floor.

At that time there will be a discussion of various issues concerning New York City's correctional system.

≠ jy5-11

FRANCHISE AND CONCESSION REVIEW COMMITTEE

■ MEETING

PUBLIC NOTICE IS HEREBY GIVEN that the Franchise and Concession Review Committee, will hold a public meeting on Wednesday, July 12, 2017, at 2:30 P.M., at 2 Lafayette Street, 14th Floor Conference Room, Borough of Manhattan.

NOTE: Individuals requesting Sign Language Interpreters should contact the Mayor's Office of Contract Services, 253 Broadway, 9th Floor, New York, NY 10007 (212-788-0010), no later than **SEVEN** (7) **BUSINESS DAYS PRIOR TO THE PUBLIC MEETING.**

j30-jy12

LANDMARKS PRESERVATION COMMISSION

■ PUBLIC HEARINGS

NOTICE IS HEREBY GIVEN that pursuant to the provisions of Title 25, Chapter 3 of the Administrative Code of the City of New York (Sections 25-303, 25-307, 25-308, 25-309, 25-313, 25-318, 25-320) on Tuesday, July 18, 2017, a public hearing will be held, at 1 Centre Street, 9th Floor, Borough of Manhattan with respect to the following properties and then followed by a public meeting. The final order and estimated times for each application will be posted on the Landmarks Preservation Commission website, the Friday before the hearing. Any person requiring reasonable accommodation in order to participate in the hearing or attend the meeting should contact the Landmarks Commission no later than five (5) business days before the hearing or

233 Arleigh Road - Douglaston Historic District LPC-19-10530 - Block 8047 - Lot 50 - Zoning: R1-2 CERTIFICATE OF APPROPRIATENESS

A Ranch house built in 1961. Application is to demolish the building and construct a new building.

60-83 68th Avenue - Central Ridgewood Historic District LPC-19-09157 - Block 3532 - Lot 35 - Zoning: R5B CERTIFICATE OF APPROPRIATENESS

A Renaissance Revival style house built in 1909. Application is to legalize reconstructing the front stoop without Landmarks Preservation Commission permit(s).

Prospect Park - Scenic Landmark LPC-19-6260 - Block 1117 - Lot 1 - Zoning: Park ADVISORY REPORT

A maintenance yard within an English-Romantic-style public park designed in 1865 by Frederick Law Olmsted and Calvert Vaux. Application is to construct a new building.

27 Monroe Place - Brooklyn Heights Historic District LPC-19-11443 - Block 237 - Lot 57 - Zoning: R7-1 CERTIFICATE OF APPROPRIATENESS

A Greek Revival style rowhouse built in 1844. Application is to alter

113 Congress Street - Cobble Hill Historic District LPC-19-4081 - Block 295 - Lot 38 - Zoning: R6

CERTIFICATE OF APPROPRIATENESS

An Italianate style rowhouse built in 1862. Application is to construct rooftop and rear yard additions, replace windows and install Juliet balconies and an areaway railing.

92 Park Place - Park Slope Historic District LPC-19-1484 - Block 942 - Lot 12 - Zoning: R6B CERTIFICATE OF APPROPRIATENESS

A Neo-Grec style rowhouse built in 1881. Application is to construct a rear yard addition.

455 East 19th Street - Ditmas Park Historic District LPC-19-8492 - Block 5183 - Lot 70 - Zoning: R1-2 CERTIFICATE OF APPROPRIATENESS

A Colonial Revival style house designed by Wilder & White and built in 1906. Application is to install solar panel arrays.

408-410 Avenue of the Americas - Greenwich Village Historic

District
LPC-19-7528 - Block 572 - Lot 4, 5 - Zoning: C4-5
CERTIFICATE OF APPROPRIATENESS
Two altered rowhouses built in 1839. Application is to legalize the installation of rooftop mechanical equipment without Landmarks Preservation Commission permit(s).

50 Hudson Street - Tribeca West Historic District LPC-19-10665 - Block 144 - Lot 7504 - Zoning: C6-2A CERTIFICATE OF APPROPRIATENESS

An early 20th century Commercial style factory building designed by William F. Hemstreet and built in 1925. Application is to construct rooftop additions, enlarge window openings, and install a garage door and curb cut.

540 and 544 Hudson Street - Greenwich Village Historic District LPC-19-09729 - Block 621 - Lot 1,4 - Zoning: C1-6CERTIFICATE OF APPROPRIATENESS

A Utilitarian style gasoline filling station and open lot and a garage building extensively remodeled in 1934-36. Application is to demolish the buildings and construct a new building.

915 Broadway - Ladies' Mile Historic District LPC-19-13268 - Block 849 - Lot 70 - Zoning: M1-5M; C6-4M CERTIFICATE OF APPROPRIATENESS

A Modern Eclectic style store, loft, and office building, designed by Joseph Martine, and built in 1925-26. Application is to legalize the installation of windows without Landmarks Preservation Commission

109-111 East 15th Street - Individual Landmark LPC-19-13478 - Block 871 - Lot 10 - Zoning: C6-2A CERTIFICATE OF APPROPRIATENESS

A Neo-Grec style clubhouse designed by Gambrill & Richardson and built in 1896. Application is to alter the façade and replace entrance

109-111 East 15th Street - Individual Landmark LPC-19-11169 - Block 871 - Lot 10 - Zoning: C6-2A MODIFICATION OF USE AND BULK

A Neo-Grec style clubhouse designed by Gambrill & Richardson and built in 1896. Application is to request that the Landmarks Preservation Commission issue a favorable report to the City Planning Commission relating to an application for a special permit for bulk waivers, pursuant to Section 74-711 of the Zoning Resolution.

162 Fifth Avenue - Ladies' Mile Historic District LPC-19-13131 - Block 823 - Lot 37 - Zoning: C6-4M/C6-4A CERTIFICATE OF APPROPRIATENESS

A Beaux-Arts style store and loft building designed by Buchman & Fox and built in 1903. Application is to construct a rooftop addition.

51 West 52nd Street - Individual Landmark LPC-19-13263 - Block 1268 - Lot 1 - **Zoning:** C5-3, C5-2.5 CERTIFICATE OF APPROPRIATENESS

An office tower designed by Eero Saarinen & Associates, completed by Kevin Roche & John Dinkeloo, and built in 1961-64. Application is to install a barrier-free access ramp.

169 West 85th Street - Upper West Side/Central Park West

Historic District
LPC-19-6659 - Block 1216 - Lot 4 - Zoning: C2-7A
CERTIFICATE OF APPROPRIATENESS
A Romanesque Revival style rowhouse designed by John G. Prague and built in 1889-90. Application is to construct a rear yard addition, excavate the rear yard, and alter the façade.

23 West 69th Street - Upper West Side/Central Park West Historic District LPC-19-09902 - Block 1122 - Lot 21 - Zoning: R8B CERTIFICATE OF APPROPRIATENESS

A Renaissance Revival style rowhouse designed by Gilbert A. Schellenger and built in 1892. Application is to replace windows, construct rooftop and rear yard additions, and alter the rear façade.

464 West 145th Street - Hamilton Heights Historic District Extension

LPC-19-11035 - Block 2059 - Lot 56 - Zoning: R6A CERTIFICATE OF APPROPRIATENESS

A Renaissance Revival style rowhouse designed by Francis J. Schnugg and built in 1897. Application is to install an awning.

≠ jy5-18

NOTICE IS HEREBY GIVEN that pursuant to the provisions of Title 25, Chapter 3 of the Administrative Code of the City of New York (Sections 25-303, 25-307, 25-308, 25-309, 25-313, 25-318, 25-320) on Tuesday, July 11, 2017, a public hearing will be held at 1 Centre Street, 9th Floor, Borough of Manhattan with respect to the following properties and then followed by a public meeting. The final order and estimated times for each application will be posted on the Landmarks Preservation Commission website the Friday before the hearing. Any person requiring reasonable accommodation in order to participate in the hearing or attend the meeting should contact the Landmarks Commission no later than five (5) business days before the hearing or meeting.

604 Shore Road - Douglaston Historic District LPC-19-10407 - Block 8025 - Lot 1 - **Zoning:** R1-1 **CERTIFICATE OF APPROPRIATENESS**

A Colonial Revival style house designed by J.H. Cornell and built in 1919. Application is to legalize the installation of mechanical equipment without Landmarks Preservation Commission permits.

127 Willoughby Avenue - Clinton Hill Historic District LPC-19-08969 - Block 1903 - Lot 57 - Zoning: R6B CERTIFICATE OF APPROPRIATENESS

An Italianate style rowhouse built c. 1868. Application is to construct a rooftop bulkhead, raise a chimney, and install mechanical equipment and railings.

536 1st Street - Park Slope Historic District LPC-19-10514 - Block 1077 - Lot 13 - Zoning: 16D CERTIFICATE OF APPROPRIATENESS

A Neo-Renaissance style rowhouse designed by Eisenla and Carlson and built in 1909. Application is to construct a rooftop addition.

96 6th Avenue - Park Slope Historic District Extension II LPC-19-11291 - Block 935 - Lot 47 - Zoning: CERTIFICATE OF APPROPRIATENESS

An Italianate style rowhouse built in 1860-69. Application is to demolish a garage, construct additions, reconstruct an areaway wall and modify windows.

872 St. John's Place - Crown Heights North Historic District II LPC-19-11833 - Block 1255 - Lot 17 - Zoning: R6 CERTIFICATE OF APPROPRIATENESS

A Romanesque Revival style rowhouse designed by Frederick L. Hine and built c. 1897. Application is to construct rooftop and rear additions, and excavate the rear yard.

1901 Emmons Avenue - Individual Landmark LPC-19-12240 - Block 8775 - Lot 41 - Zoning: R5 CERTIFICATE OF APPROPRIATENESS

A Spanish Colonial Revival style restaurant building designed by Bloch & Hesse and built in 1934. Application is to install awnings, light fixtures, and signage.

1100 Grand Concourse - Grand Concourse Historic District LPC-19-6401 - Block 2462 - Lot 33 - Zoning: R8 CERTIFICATE OF APPROPRIATENESS

A Renaissance Revival style apartment building designed by Gronenberg and Leuchtag and built in 1927-28. Application is to reconstruct walls and planters and install lighting.

1 Bond Street - NoHo Historic District LPC-19-4834 - Block 529 - Lot 7504 - Zoning: M1-5B CERTIFICATE OF APPROPRIATENESS

A French Second Empire style commercial building designed by Stephen Decatur Hatch and built in 1879-80. Application is to replace mechanical equipment installed without Landmarks Preservation Commission Permits.

379-381 West Broadway - SoHo-Cast Iron Historic District LPC-19-10616 - Block 487 - Lot 10 - Zoning: M1-5A CERTIFICATE OF APPROPRIATENESS

A Neo-Grec style factory building designed by J.B. Snook and built in 1867. Application is to install a barrier-free access lift.

60 Norfolk Street - Individual Landmark LPC-19-13310 - Block 346 - Lot 37 - Zoning: R8 CERTIFICATE OF APPROPRIATENESS

A modified Gothic Revival style synagogue built in 1850 and altered in 1885. Application is to demolish the building.

104 East 10th Street - St. Mark's Historic District Extension LPC-18-3643 - Block 465 - Lot 109 - Zoning: R8B C6-2A CERTIFICATE OF APPROPRIATENESS

A Neo-Grec style rowhouse built in 1879. Application is to construct a rooftop addition.

$6\ \mathrm{West}\ 95\mathrm{th}\ \mathrm{Street}$ - Upper West Side/Central Park West Historic District

LPC-19-6159 - Block 1208 - Lot 137 - Zoning: R10A CERTIFICATE OF APPROPRIATENESS

A Renaissance Revival style rowhouse with Churrigueresque style elements designed by Horace Edgar Hartwell and built in 1893-1894. Application is to construct a rear yard addition, install windows, and install rooftop HVAC units.

122 West 73rd Street - Upper West Side/Central Park West Historic District

LPC-18-1970 - Block 1144 - Lot 141 - Zoning: R8B CERTIFICATE OF APPROPRIATENESS

A Neo-Grec style rowhouse designed by Thom & Wilson and built in 1881-82. Application is to construct rooftop and rear yard additions..

j27-jy11

NOTICE IS HEREBY GIVEN that pursuant to the provisions of Title 25, Chapter 3 of the Administrative Code of the City of New York (Sections 25-303, 25-307, 25-308, 25-309, 25-313, 25-318, 25-320) on Tuesday, July 18, 2017, at 9:30 A.M., a public hearing will be held at 1 Centre Street, 9th Floor, Borough of Manhattan with respect to the following properties, and then followed by a public meeting. The final order and estimated times for each application will be posted on the Landmarks Preservation Commission website, the Friday before the hearing. Please note that the order and estimated times are subject to change. Any person requiring reasonable accommodation in order to participate in the hearing or attend the meeting should contact the Landmarks Commission no later than five (5) business days before the hearing or meeting.

ITEMS FOR PUBLIC HEARING

Item No. 1 LP-2592

NEW YORK PUBLIC LIBRARY (STEPHEN A. SCHWARZMAN BUILDING) INTERIORS, MAIN READING ROOM AND CATALOG ROOM (NOW ROSE MAIN READING ROOM AND BILL BLASS PUBLIC CATALOG ROOM)

Landmark Site: Borough of Manhattan Tax Map Block 1257, Lot 1.

≠ jy5-18

PROPERTY DISPOSITION

CITYWIDE ADMINISTRATIVE SERVICES

■ SALE

The City of New York in partnership with PropertyRoom.com posts vehicle and heavy machinery auctions online every week at: https://www.propertyroom.com/s/nyc+fleet

All auctions are open to the public and registration is free.

Vehicles can be viewed in person by appointment at: Kenben Industries Ltd., 1908 Shore Parkway, Brooklyn, NY 11214. Phone: (718) 802-0022

o11-m29

OFFICE OF CITYWIDE PROCUREMENT

■ NOTICE

The Department of Citywide Administrative Services, Office of Citywide Procurement is currently selling surplus assets on the internet. Visit http://www.publicsurplus.com/sms/nycdcas.ny/browse/home

To begin bidding, simply click on 'Register' on the home page.

There are no fees to register. Offerings may include but are not limited to: office supplies/equipment, furniture, building supplies, machine tools, HVAC/plumbing/electrical equipment, lab equipment, marine

- DCAS Central Storehouse, 66-26 Metropolitan Avenue, Middle Village, NY 11379
- DCAS, Office of Citywide Procurement, 1 Centre Street, 18th Floor, New York, NY 10007

j3-d29

POLICE

■ NOTICE

OWNERS ARE WANTED BY THE PROPERTY CLERK DIVISION OF THE NEW YORK CITY POLICE DEPARTMENT

The following listed property is in the custody of the Property Clerk Division without claimants:

Motor vehicles, boats, bicycles, business machines, cameras, calculating machines, electrical and optical property, furniture, furs, handbags, hardware, jewelry, photographic equipment, radios, robes, sound systems, surgical and musical instruments, tools, wearing apparel, communications equipment, computers, and other miscellaneous articles.

Items are recovered, lost, abandoned property obtained from prisoners, emotionally disturbed, intoxicated and deceased persons; and property obtained from persons incapable of caring for themselves.

Inquiries relating to such property should be made in the Borough concerned, at the following office of the Property Clerk.

FOR MOTOR VEHICLES (All Boroughs):

- Springfield Gardens Auto Pound, 174-20 North Boundary Road, Queens, NY 11430, (718) 553-9555
- Erie Basin Auto Pound, 700 Columbia Street, Brooklyn, NY 11231, (718) 246-2030

FOR ALL OTHER PROPERTY

- Manhattan 1 Police Plaza, New York, NY 10038, (646) 610-5906
- Brooklyn 84th Precinct, 301 Gold Street, Brooklyn, NY 11201, (718) 875-6675
- Bronx Property Clerk 215 East 161 Street, Bronx, NY 10451, $(718)\ 590-2806$
- Queens Property Clerk 47-07 Pearson Place, Long Island City, NY 11101, $(718)\,433\text{-}2678$
- Staten Island Property Clerk 1 Edgewater Plaza, Staten Island, NY 10301, (718) 876-8484

j3-d29

PROCUREMENT

"Compete To Win" More Contracts!

Thanks to a new City initiative - "Compete To Win" - the NYC Department of Small Business Services offers a new set of FREE services to help create more opportunities for minority and women-owned businesses to compete, connect and grow their business with the City. With NYC Construction Loan, Technical Assistance, NYC Construction Mentorship, Bond Readiness, and NYC Teaming services, the City will be able to help even more small businesses than before.

● Win More Contracts at nyc.gov/competetowin

"The City of New York is committed to achieving excellence in the design and construction of its capital program, and building on the tradition of innovation in architecture and engineering that has contributed to the City's prestige as a global destination. The contracting opportunities for construction/construction services and construction-related services that appear in the individual agency listings below reflect that commitment to excellence."

HHS ACCELERATOR

To respond to human services Requests for Proposals (RFPs), in accordance with Section 3-16 of the Procurement Policy Board Rules of the City of New York ("PPB Rules"), vendors must first complete and submit an electronic prequalification application using the City's Health and Human Services (HHS) Accelerator System. The HHS Accelerator System is a web-based system maintained by the City of New York for use by its human services Agencies to manage procurement. The process removes redundancy by capturing information about boards, filings, policies, and general service experience centrally. As a result, specific proposals for funding are more focused on program design, scope, and budget.

Important information about the new method

- Prequalification applications are required every three years.
- Documents related to annual corporate filings must be submitted on an annual basis to remain eligible to compete.
- Prequalification applications will be reviewed to validate compliance with corporate filings, organizational capacity, and relevant service experience.
- Approved organizations will be eligible to compete and would submit electronic proposals through the system.

The Client and Community Service Catalog, which lists all Prequalification service categories and the NYC Procurement Roadmap, which lists all RFPs to be managed by HHS Accelerator may be viewed at http://www.nyc.gov/html/hhsaccelerator/html/ roadmap/roadmap.shtml. All current and prospective vendors should frequently review information listed on roadmap to take full advantage of upcoming opportunities for funding.

Participating NYC Agencies

HHS Accelerator, led by the Office of the Mayor, is governed by an Executive Steering Committee of Agency Heads who represent the following NYC Agencies:

Administration for Children's Services (ACS)

Department of Consumer Affairs (DCA)
Department of Consumer Affairs (DCA)
Department of Corrections (DOC)
Department of Health and Mental Hygiene (DOHMH)

Department of Homeless Services (DHS)

Department of Probation (DOP)

Department of Small Business Services (SBS)

Department of Youth and Community Development (DYCD)

Housing and Preservation Department (HPD)

Human Resources Administration (HRA)

Office of the Criminal Justice Coordinator (CJC)

To sign up for training on the new system, and for additional information about HHS Accelerator, including background materials, user guides and video tutorials, please visit www.nyc.gov/hhsaccelerator

CHIEF MEDICAL EXAMINER

AGENCY CHIEF CONTRACTING OFFICER

■ SOLICITATION

Services (other than human services)

FIRE PROTECTION INSPECTION, TESTING, AND MAINTENANCE SERVICES - Competitive Sealed Bids -PIN#81617ME0029 - Due 9-5-17 at 12:00 P.M.

Use the following address unless otherwise specified in notice, to secure, examine or submit bid/proposal documents, vendor prequalification and other forms; specifications/blueprints; other information; and for opening and reading of bids at date and time specified above.

Chief Medical Examiner, 421 East 26th Street, New York, NY 10016. Andrew Dworjan (212) 323-1732; Fax: (646) 500-6719; adworjan@ocme.nyc.gov

≠ jy5

Accessibility questions: Glendon Kirkpatrick, (212) 323-1934, gkirkpatrick@ocme.nyc.gov, by: Monday, August 7, 2017, 12:00 P.M.



CITY UNIVERSITY

FACILITIES PLANNING, CONSTRUCTION AND MANAGEMENT

■ AWARD

Goods and Services

ARCHIBUS SOFTWARE AND CONSULTING SERVICES - Sole Source - Available only from a single source - PIN#CO-CUCF-04-17 - AMT: \$474,844.00 - TO: Robotech CAD Solutions, Two Marineview Plaza, Hoboken, NJ 07030.

The City University of New York (CUNY) intends on purchasing upgraded Archibus software, and consulting services with a single source provider. The CUNY Central Office has begun to replace its current Version 17, with Version 23. The software will be used throughout the CUNY system. The estimated value is in an amount not to exceed \$474,844. This is only a notice of procurement, not a solicitation for bids. Any questions or comments regarding this notice of single-source procurement, should be directed to the agency contact, Michael Feeney, at cunybuilds@cuny.edu.

≠ jy5-11

CITYWIDE ADMINISTRATIVE SERVICES

OFFICE OF CITYWIDE PROCUREMENT

■ AWARD

Goods

SOFTWARE LICENSES- DOHMH - Other - PIN#8571700356 - AMT: \$445,092.00 - TO: Executive Information Systems, LLC, 6901 Rockledge Drive, Suite 600, Bethesda, MD 20817.

NYS GSA #GS-35F 0170K

Suppliers wishing to be considered for a contract with the General Services Administration of the Federal Government are advised to contact the Small Business Utilization Center, Jacob K. Javits Federal Building, 26 Federal Plaza, Room 18-130, New York, NY 10278, or by phone: (212) 264-1234.

≠ jy5

■ SOLICITATION

Goods

TETHERED UNDER WATER COMMUNICATION SYSTEM
- Competitive Sealed Bids - PIN#8571700319 - Due 8-8-17 at 10:30 A.M.

■ MIRACLE BRAND PLAYGROUND EQUIPMENT AND
PARTS- RE AD - Competitive Sealed Bids - PIN#8571700377 Due 8-8-17 at 10:30 A.M.

A copy of these bids can be downloaded from the City Record Online at www.nyc.gov/cityrecord. Enrollment is free. Vendor may also request the bid by contacting Vendor Relations via email at dcasdmssbids@dcas.nyc.gov, by telephone at (212) 386-0044.

Use the following address unless otherwise specified in notice, to secure, examine or submit bid/proposal documents, vendor pre-qualification and other forms; specifications/blueprints; other information; and for opening and reading of bids at date and time specified above. Citywide Administrative Services, I Centre Street, 18th Floor, New York, NY 10007. Nazmije Toci (212) 386-0442; ntoci@dcas.nyc.gov

≠ jy5

DESIGN AND CONSTRUCTION

AGENCY CHIEF CONTRACTING OFFICER

■ AWARD

Construction / Construction Services

REPLACEMENT OF COMBINED SEWER AND WATER MAIN AND APPURTENANCES IN MACE AVENUE, ETC. - BOROUGH OF THE BRONX - Competitive Sealed Bids - PIN#85017B0047 - AMT: \$6,234,652.00 - TO: Inter Continental Corp., 274 Whiteplains Road, Suite 6, Eastchester, NY 10709. PROJECT SEX002263

RECONSTRUCTION OF PUTNAM PLAZA BOUNDED

● RECONSTRUCTION OF PUTNAM PLAZA BOUNDED BY PUTNAM, FULTON ST AND GRAND AVE-BOROUGH OF BROOKLYN - Competitive Sealed Bids - PIN#85017B0023 - AMT: $\$2,\!226,\!348.50$ - TO: NY Asphalt Inc., 366 Industrial Loop, Staten Island, NY 10309. PROJECT HWKP2029

- NSTALLATION OF COMPLEX PEDESTRIANS RAMPS
 BOROUGH OF BROOKLYN Competitive Sealed Bids PIN#85017B0072 AMT: \$1,749,383.50 TO: Jlj Iv Enterprises Inc.,
 213-19 99th Avenue, Queens Village, NY 11429. PROJECT HWP16KC
 RECONSTRUCTION OF ROCKAWAY BEACH BOULEVARD
- BETWEEN BEACH 88TH ST AND BEACH 73RD ST-BOROUGH
 OF QUEENS Competitive Sealed Bids PIN#85016B0020 AMT:
 \$24,843,800.00 TO: Perfetto Contracting Co. Inc., 152 41st Street,
 Brooklyn, NY 11232. PROJECT SANDHW13

≠ jy5

EDUCATION

■ SOLICITATION

Goods and Services

REQUIREMENTS CONTRACT FOR REPAIR AND REPLACEMENT OF AREAWAY GRATINGS - Competitive Sealed Bids - PIN# B3110040 - Due 8-28-17 at 4:00 P.M.

To download, please go to http://schools.nyc.gov/Offices/DCP/Vendor/RequestsforBids/Default.htm. If you cannot download, send an email to vendorhotline@schools.nyc.gov, with the RFB number, and title in the subject line.

For all questions related to this RFB, please email krodrig7@schools. nyc.gov, with the RFB number, and title in the subject line of your email.

Description: The Contractor shall provide all labor, material and supervision required, and necessary to repair, replace, and maintain areaway gratings, and perform nonstructural repairs to curbs.

There will be a Pre-Bid Conference on Tuesday, July 18, 2017, at 2:00 P.M., at 65 Court Street, 12th Floor, Conference Room 1201, Brooklyn, NY 11201.

Bid Opens on August 29, 2017, at 11:00 A.M.

The New York City Department of Education (DOE) strives to give all businesses, including Minority and Women-Owned Business Enterprises (MWBEs), an equal opportunity to compete for DOE procurements. The DOE's mission is to provide equal access to procurement opportunities for all qualified vendors, including MWBEs, from all segments of the community. The DOE works to enhance the ability of MWBEs to compete for contracts. DOE is committed to ensuring that MWBEs fully participate in the procurement process.

Use the following address unless otherwise specified in notice, to secure, examine or submit bid/proposal documents, vendor pre-qualification and other forms; specifications/blueprints; other information; and for opening and reading of bids at date and time specified above. Education, 65 Court Street, Room 1201, Brooklyn, NY 11201. Vendor Hotline (718) 935-2300; vendorhotline@schools.nyc.gov

≠ jy5

HEALTH AND MENTAL HYGIENE

■ AWARD

 $Human\ Services / Client\ Services$

COURT INVOLVED YOUTH MENTAL HEALTH BEHAVIORAL HEALTH NEEDS - BP/City Council Discretionary - PIN# 17AO028601R0X00 - AMT: \$150,000.00 - TO: Jewish Child Care Association of New York, 858 East 29 Street, Brooklyn, NY 11210.

- MENTAL HEALTH SERVICES BP/City Council Discretionary PIN#17MR029401R0X00 AMT: \$140,548.00 TO: Lifespire, Inc., 1 Whitehall Street, New York, NY 10004.
- MENTAL HÉALTH SÉRVICES BP/City Council Discretionary PIN#17AZ036001R0X00 AMT: \$273,103.00 TO: Sunset Park Health Council, Inc., 150 55th Street, Brooklyn, NY 11220.
- PCÁP ACCESS HEALTH SEŘVÍCES BP/City Council Discretionary PIN# 17HN037301R0X00 AMT: \$117,187.00 TO: Federation of Protestant Welfare Agencies, Inc., 281 Park Avenue South, New York, NY 10010.
- MENTAL HYGIENE SERVICES Request for Proposals PIN#08P0076340R2X00 AMT: \$360,234.00 TO: Geel Community Services, Inc., 2516 Grand Avenue, Bronx, NY 10468.
- MENTAL HYGIENE SERVICES Required Method (including Preferred Source) PIN#14AZ005601R2X00 AMT: \$1,119,276.00 TO: Columba Services, Inc., 209 East 118 Street, New York, NY 10035.

 \bullet **MENTAL HYGIENE SERVICES** - Required Method (including Preferred Source) - PIN#12AZ013301R2X00 - AMT: \$1,807,872.00 -TO: Geel Community Service, 2516 Grand Avenue, Bronx, NY 10468.

≠ jy5

AGENCY CHIEF CONTRACTING OFFICER

■ INTENT TO AWARD

Goods

PURCHASE OF QUIDEL TESTING PRODUCTS - Sole Source - Available only from a single source - PIN#18LB009201R0X00 -Due 7-18-17 at 11:00 A.M.

DOHMH intends to enter into a Sole Source contract with Quidel Corporation, to procure D3, Ultra, Duet and Fastpoint L-DFA product lines (including service and maintenance).

These testing equipments and reagents, will be used in the NYC Public Health Laboratory for the detection of several different viruses including Influenza, Parainfluenzas, Herpes, VZV, and CMV.

DOHMH has determined that Quidel Corporation is a sole source vendor for D3, Ultra, Duet, and Fastpoint L-DFA product lines as they are the sole manufacturer, and sole provider of these products.

Any vendor who believes they can provide these products are welcome to submit an expression of interest via email, no later than July 18, 2017, by 11:00 A.M. to cminer@health.nyc.gov. All questions and concerns regarding this sole source should also be submitted via email.

Use the following address unless otherwise specified in notice, to secure, examine or submit bid/proposal documents, vendor prequalification and other forms; specifications/blueprints; other information; and for opening and reading of bids at date and time specified above.

Health and Mental Hygiene, 42-09 28th Street, 17th Floor, Long Island City, NY 11101. Chassid Miner (347) 396-6754; Fax: (347) 396-6758; cminer@health.nyc.gov

≠ jy5-11

Human Services / Client Services

RECREATIONAL AND SOCIALIZATION SERVICES FOR INDIVIDUALS WITH AUTISM SPECTRUM DISORDERS - Negotiated Acquisition - Other - PIN# 18MR8600R0X00 - Due 7-17-17

at 2:00 P.M.

Pursuant to Section 3-04 of the Procurement Policy Board Rules, the New York City Department of Health and Mental Hygiene intends to enter into Negotiated Acquisitions with the vendors listed below, to provide recreational and socialization services within New York City for individuals with Autism Spectrum Disorder. The vendors are as follows:

Vendor Name PIN

Young Adult Institute Inc. 18MR008601R0X00 New Alternatives for Children Inc. 18MR008602R0X00

City Access New York 18MR008603R0X00

Birch Family Services Inc. 18MR008604R0X00

Edith and Carl Marks Jewish Community House of Bensonhurst Inc. 18MR008605R0X00

Giving Alternative Learners Uplifting Opportunities Inc.

18MR008606R0X00

Jewish Community Center of Staten Island Inc. 18MR008607R0X00 Montefiore Medical Center 18MR008608R0X00

Mosholu-Montefiore Community Center Inc. 18MR008609R0X00 NYSARC Inc. - New York City Chapter (AHRC) 18MR008610R0X00 On Your Mark Inc. 18MR008611R0X00

QSAC, Inc. 18MR008612R0X00

Samuel Field YM and YWHA Inc. 18MR008613R0X00

Shorefront YM-YWHA of Brighton Manhattan Beach Inc.

18MR008614R0X00

Sinergia Incorporated 18MR008615R0X00

Grace Foundation of New York 18MR008616R0X00
Hebrew Educational Society 18MR008617R0X00
Jewish Center 18MR008618R0X00
United Cerebral Palsy of New York 18MR008619R0X00
VM YWM Acf Weshington Height and Invest Inc. 18M

YM YWHA of Washington Heights and Inwood Inc. 18MR008620R0X00

DOHMH anticipates that contracts will begin no earlier than December 1, 2017, and will terminate on June 30, 2019.

Limited Pool: Agency has determined that only vendors previously awarded contracts through competitive process conducted by DOHMH's Master Administrator are eligible for award.

Use the following address unless otherwise specified in notice, to secure, examine or submit bid/proposal documents, vendor prequalification and other forms; specifications/blueprints; other information; and for opening and reading of bids at date and time specified above.

Health and Mental Hygiene, Gotham Center, 42-09 28th Street, CN 30A, Long Island City, NY 11101. Simone Smith (347) 396-6614; Fax: (347) 396-6758; ssmith 18@heath.nyc.gov

j30-jy7

HOUSING AUTHORITY

PROCUREMENT

■ SOLICITATION

Goods

SMD HYDRAULIC LIQUID: HYDRAULIC FLUID, OIL AW32 AND SILOGRAM # AW68, 20W - Competitive Sealed Bids - PIN#65542 - Due 7-24-17 at 10:30 P.M.

Interested firms are invited to obtain a copy on NYCHA's website. To conduct a search for the RFQ number; vendors are instructed to open the link: http://www1.nyc.gov/site/nycha/business/isupplier-vendorthe lnk: http://www1.nyc.gov/site/nycha/business/isupplier-vendor-registration.page. Once on that page, make a selection from the first three links highlighted in red: New suppliers for those who have never registered with iSupplier, current NYCHA suppliers and vendors for those who have supplied goods or services to NYCHA in the past, but never requested a login ID for iSupplier, and Login for registered suppliers if you already have an iSupplier ID and password. Once you are logged into iSupplier, select "Sourcing Supplier," then "Sourcing Homepage" and then reference the applicable RFQ PIN/solicitation number. number

Suppliers electing to obtain a non-electronic paper document will be subject to a \$25 non-refundable fee; payable to NYCHA by USPS-Money Order/Certified Check only for each set of RFQ documents requested. Remit payment to NYCHA Finance Department, at 90 Church Street, 6th Floor; obtain receipt and present it to the Supply Management Procurement Group; RFQ package will be generated at the time of request. the time of request.

Use the following address unless otherwise specified in notice, to secure, examine or submit bid/proposal documents, vendor prequalification and other forms; specifications/blueprints; other information; and for opening and reading of bids at date and time specified above.

Housing Authority, 90 Church Street, 6th Floor, New York, NY 10007. Ornette Proctor (212) 306-4529; ornette.proctor@nycha.nyc.gov



≠ jy5

NYC HEALTH + HOSPITALS

■ SOLICITATION

Human Services/Client Services

FINANCIAL ADVISORY SERVICES - Request for Proposals -PIN#37-0036 - Due 7-31-17 at 12:00 P.M.

Use the following address unless otherwise specified in notice, to secure, examine or submit bid/proposal documents, vendor prequalification and other forms; specifications/blueprints; other information; and for opening and reading of bids at date and time

NYC Health + Hospitals, 160 Water Street, 13th Floor, New York, NY 10038. David Larish (212) 442-3869; larishd@nychhc.org

ず jy5

PARKS AND RECREATION

■ VENDOR LIST

Construction / Construction Services

PREQUALIFIED VENDOR LIST: GENERAL CONSTRUCTION - NON-COMPLEX GENERAL CONSTRUCTION
- NON-COMPLEX GENERAL CONSTRUCTION SITE WORK
ASSOCIATED WITH NEW YORK CITY DEPARTMENT OF
PARKS AND RECREATION ("DPR" AND/OR "PARKS") PARKS
AND PLAYGROUNDS CONSTRUCTION AND
RECONSTRUCTION PROJECTS

DPR is seeking to evaluate and pre-qualify a list of general contractors (a "PQL") exclusively to conduct non-complex general construction site work involving the construction and reconstruction of DPR parks and playgrounds projects not exceeding \$3 million per contract ("General Construction").

By establishing contractor's qualification and experience in advance, DPR will have a pool of competent contractors from which it can draw to promptly and effectively reconstruct and construction its parks, playgrounds, beaches, gardens and green-streets. DPR will select contractors from the General Construction PQL for non-complex general construction site work of up to \$3,000,000.00 per contract, through the use of a Competitive Sealed Bid solicited from the PQL generated from this RFQ.

The vendors selected for inclusion in the General Construction PQL will be invited to participate in the NYC Construction Mentorship. NYC Construction Mentorship focuses on increasing the use of small NYC contracts, and winning larger contracts with larger values. Firms participating in NYC Construction Mentorship will have the opportunity to take management classes and receive on-the-job training provided by a construction management firm.

DPR will only consider applications for this General Construction PQL from contractors who meet any one of the following criteria:

- 1) The submitting entity must be a Certified Minority/Woman Business Enterprise (M/WBE)*;
- 2) The submitting entity must be a registered joint venture or have a valid legal agreement as a joint venture, with at least one of the entities in the joint venture being a certified M/WBE*;
- The submitting entity must indicate a commitment to sub-contract no less than 50 percent of any awarded job to a certified M/WBE for every work order awarded.

*Firms that are in the process of becoming a New York City-certified M/WBE, may submit a PQL application and submit a M/WBE Acknowledgement Letter, which states the Department of Small Business Services has begun the Certification process.

Application documents may also be obtained on-line at: http://a856-internet.nyc.gov/nycvendoronline/home.asap.; or http://www.nycgovparks.org/opportunities/business.

Use the following address unless otherwise specified in notice, to secure, examine or submit bid/proposal documents, vendor prequalification and other forms; specifications/blueprints; other information; and for opening and reading of bids at date and time specified above.

Parks and Recreation, Olmsted Center, Annex, Flushing Meadows-Corona Park, Flushing, NY 11368. Alicia H. Williams (718) 760-6925; Fax: (718) 760-6885; dmwbe.capital@parks.nyc.gov

j3-d29

■ SOLICITATION

Goods and Services

PARKS REQUEST PROPOSALS FOR MOBILE T-SHIRT CONCESSIONS AT CENTRAL PARK - Competitive Sealed Proposals - Judgment required in evaluating proposals - PIN#M10-M53-TS.. - Due 8-2-17 at 3:00 P.M.

In accordance with Section 1-13 of the Concession Rules of the City of New York, the New York City Department of Parks and Recreation ("Parks"), has issued as of the date of this notice, a Request for Proposals ("RFP") for the operation of mobile T-Shirt, and related merchandise concessions at Central Park and Theodore Roosevelt Park, Manhattan.

Hard copies of the RFP can be obtained, at no cost, commencing Thursday, June 1, 2017 through Wednesday, August 2, 2017, at 3:00 P.M. between the hours of 9:00 A.M. and 5:00 P.M., excluding weekends and holidays, at the Revenue Division of the New York City Department of Parks and Recreation, which is located at 830 Fifth Avenue, Room 407, New York, NY 10065. The deadline for all Proposals submitted in response to this RFP has been extended. All proposals must be submitted by no later than Wednesday, August 2, 2017, at 3:00 P.M.

The RFP is also available for download, Thursday, June 1, 2017 through Wednesday, August 2, 2017 at 3:00 P.M., on Parks' website. To download the RFP, visit www.nyc.gov/parks/businessopportunities, click on the link for "Concessions Opportunities at Parks" and, after logging in, click on the "download" link that appears adjacent to the RFP's description.

For more information related to the RFP, contact Glenn Kaalund, at (212) 360-1397, or via email: glenn.kaalund@parks.nyc.gov.

TELECOMMUNICATION DEVICE FOR THE DEAF (TDD) (212) 504-4115

Use the following address unless otherwise specified in notice, to secure, examine or submit bid/proposal documents, vendor pre-qualification and other forms; specifications/blueprints; other information; and for opening and reading of bids at date and time specified above. Parks and Recreation, The Arsenal, 830 Fifth Avenue, Room 407, New York, NY 10065. Glenn Kaalund (212) 360-1397; Fax: (212) 360-3434; glenn.kaalund@parks.nyc.gov

Accessibility questions: Glenn A. Kaalund, (212) 360-1397, Email: Glenn.Kaalund@parks.nyc.gov, by: Monday, July 31, 2017, 3:00 P.M.

③ 【[®] j30-jy14

OPERATION OF OUTDOOR CAFE AT MANNAHATTA PARK- Competitive Sealed Proposals - Judgment required in evaluating

proposals - PIN#M168-O - Due 7-21-17

In accordance with Section 1-13 of the Concession Rules of the City of New York, the Alliance for Downtown New York (ADNY), has issued a Request for Proposals ("RFP"), for the operation of an outdoor cafe at Mannahatta Park, Wall Street, off of Water Street in Lower Manhattan. The concession requires the operation of a mobile food unit

for the sale of food and beverages at Mannahatta Park, Manhattan.

Hard copies of the RFP can be obtained, at no cost, commencing June 26, 2017 through July 10, 2017, during the hours of 9:00 A.M. and 1:00 P.M., excluding weekends and holidays, at the ADNY office, located at 120 Broadway, Suite 3340, New York, NY 10271. Please call ahead at (212) 566-6700, to arrange building security access. Photo I.D. is required to enter the building. All proposals submitted in response to this RFP must be submitted by no later than Friday, July 21, 2017, at 3:00 PM

The RFP is also available for download commencing June 26, 2017 through July 21, 2017, on the Alliance for Downtown New York's website. To download the RFP, visit, http://www.downtownny.com/request-for-proposals.

For more information related to the RFP contact Daniel Giacomazza, at (212) 566-6700, or via email: dgiacomazza@downtownny.com.

TELECOMMUNICATION DEVICE FOR THE DEAF (TDD) (212) 504-4115.

Use the following address unless otherwise specified in notice, to secure, examine or submit bid/proposal documents, vendor pre-qualification and other forms; specifications/blueprints; other information; and for opening and reading of bids at date and time specified above. Parks and Recreation, The Arsenal, 830 Fifth Avenue, Room 407, New York, NY 10065. Glenn Kaalund (212) 360-1397; Fax: (212) 360-3434; glenn.kaalund@parks.nyc.gov

Accessibility questions: Daniel Giacommozza Office: (212) 566-6700 Email: dgiacomazza@downtownny.com, by: Wednesday, July 19, 2017, 3:00 P.M.

3 69

j26-jy10

REVENUE

■ SOLICITATION

Services (other than human services)

REQUEST FOR PROPOSALS FOR FERRY SERVICE AT RANDALL'S ISLAND PARK - Competitive Sealed Proposals - Judgment required in evaluating proposals - PIN#M104-B-M - Due 8-3-17 at 3:00 P.M.

In accordance with Section 1-13 of the Concession Rules of the City of New York, the New York City Department of Parks and Recreation ("Parks") is issuing, as of the date of this notice, a non-significant Request for Proposals ("RFP") for the operation and maintenance of a ferry service, Randall's Island Park, Manhattan.

There will be a recommended site visit on July 12, 2017, at 12:00 P.M. We will be meeting at the entrance to Ichan Stadium, at the concession site, which is located at Randall's Island Park, Manhattan. If you are considering responding to this RFP, please make every effort to attend this recommended site visit. All proposals submitted in response to this RFP must be submitted no later than August 3, 2017, at 3:00 P.M.

Hard copies of the RFP can be obtained, at no cost, commencing on June 23, 2017 through August 3, 2017, between the hours of 9:00 A.M. and 5:00 P.M., excluding weekends and holidays, at the Revenue Division of the New York City Department of Parks and Recreation, which is located at 830 Fifth Avenue, Room 407, New York, NY 10065.

The RFP is also available for download, commencing on June 23, 2017 through August 3, 2017, on Parks' website. To download the RFP, visit www.nyc.gov/parks/businessopportunities, click on the link for "Concessions Opportunities at Parks" and, after logging in, click on the "download" link that appears adjacent to the RFP's description.

For more information or to request to receive a copy of the RFP by mail, prospective proposers may contact Alison Canavan, Program Manager, at (212) 360-3454 or at alison.canavan@parks.nyc.gov.

TELECOMMUNICATION DEVICE FOR THE DEAF (TDD) (212) 504-4115.

Use the following address unless otherwise specified in notice, to secure, examine or submit bid/proposal documents, vendor prequalification and other forms; specifications/blueprints; other

information; and for opening and reading of bids at date and time specified above.

Parks and Recreation, The Arsenal, Central Park, 830 Fifth Avenue, Room 407, New York, NY 10065. Alison Canavan (212) 360-3454; Fax: (917) 849-6642; alison.canavan@parks.nyc.gov

j23-jy′

DRIVING RANGE AT RANDALL'S ISLAND PARK - Competitive Sealed Proposals - Judgment required in evaluating proposals - PIN#M104-DR - Due 8-3-17 at 3:00 P.M.

In accordance with Section 1-13 of the Concession Rules of the City of New York, the New York City Department of Parks and Recreation ("Parks") is issuing, as of the date of this notice, a significant Request for Proposals ("RFP") for the renovation, operation and maintenance of a golf driving range and miniature golf course, sports clubhouse and ancillary facilities, at Randall's Island Park, Manhattan.

There will be a recommended site visit on July 12, 2017, at 2:00 P.M. We will be meeting in front of the clubhouse, at the concession site, which is located at Randall's Island Park, Manhattan. If you are considering responding to this RFP, please make every effort to attend this recommended site visit. All proposals submitted in response to this RFP must be submitted no later than August 3, 2017, at 3:00 P.M.

Hard copies of the RFP can be obtained, at no cost, commencing on June 23, 2017 through August 3, 2017, between the hours of 9:00 A.M. and 5:00 P.M., excluding weekends and holidays, at the Revenue Division of the New York City Department of Parks and Recreation, which is located at 830 Fifth Avenue, Room 407, New York, NY 10065.

The RFP is also available for download, commencing on June 23, 2017 through August 3, 2017, on Parks' website. To download the RFP, visit www.nyc.gov/parks/businessopportunities, click on the link for "Concessions Opportunities at Parks" and, after logging in, click on the "download" link that appears adjacent to the RFP's description.

For more information or to request to receive a copy of the RFP by mail, prospective proposers may contact Alison Canavan, Program Manager, at (212) 360-3454 or at alison.canavan@parks.nyc.gov.

TELECOMMUNICATION DEVICE FOR THE DEAF (TDD) (212) 504-4115

Use the following address unless otherwise specified in notice, to secure, examine or submit bid/proposal documents, vendor prequalification and other forms; specifications/blueprints; other information; and for opening and reading of bids at date and time specified above.

Parks and Recreation, The Arsenal, Central Park, 830 Fifth Avenue, Room 407, New York, NY 10065. Alison Canavan (212) 360-3454; Fax: (917) 849-6642; alison.canavan@parks.nyc.gov

j23-jy7

CONTRACT AWARD HEARINGS

NOTE: INDIVIDUALS REQUESTING SIGN LANGUAGE INTERPRETERS SHOULD CONTACT THE MAYOR'S OFFICE OF CONTRACT SERVICES, PUBLIC HEARINGS UNIT, 253 BROADWAY, 9TH FLOOR, NEW YORK, N.Y. 10007, (212) 788-7490, NO LATER THAN SEVEN (7) BUSINESS DAYS PRIOR TO THE PUBLIC HEARING. TDD USERS SHOULD CALL VERIZON RELAY SERVICES.

ADMINISTRATION FOR CHILDREN'S SERVICES

■ PUBLIC HEARINGS

NOTICE IS HEREBY GIVEN that a Public Hearing will be held, at the Administration for Children's Services of the City of New York, located at 150 William Street, 9th Floor, Room 9C1, Borough of Manhattan, on Monday, July 17, 2017, commencing at 10:00 A.M., on the following:

IN THE MATTER OF a proposed contract between the Administration for Children's Services and Lutheran Social Services of Metropolitan New York, located at 475 Riverside Drive, Suite 1244, New York, NY 10115, for the provision of Non-Secure Detention services. The non-secure detention facility, is located at 521 Clinton Avenue, Brooklyn, NY 11238. ACS intends to use the Negotiated Acquisition extension process, to extend the subject contract's terms to ensure continuity of mandated services. The term of the contract for Lutheran Social Services of Metropolitan New York, is projected to be extended one (1) year, from July 1, 2017 through June 30, 2018. The maximum contract value of this extension is \$1,252,051.42. The EPIN is 13010N0001CNVN002.

The proposed contractor has been selected by means of the Negotiated Acquisition Method, pursuant to Section 3-04(b)(2)(iii) of the Procurement Policy Board Rules.

A copy of the draft contract is available for public inspection, at the New York City Administration for Children's Services, Office of Procurement, 150 William Street, 9th Floor, Borough of Manhattan, from Wednesday, July 5, 2017 through Monday, July 17, 2017, between the hours of 10:00 A.M. and 4:00 P.M. Please contact Peter Pabon, at (212) 341-3450 in advance, to arrange a viewing of the draft contract.

≠ jy5

SPECIAL MATERIALS

HEALTH AND MENTAL HYGIENE

■ NOTICE

Notice of Concept Paper

The Department of Health and Mental Hygiene (DOHMH) intends to issue an RFP to provide Intensive Mobile Treatment (IMT) to adults (18+) with recent and frequent contact with the mental health, substance use, criminal justice, and homeless services systems. IMT is a mobile, flexible and interdisciplinary treatment and engagement team that is designed to provide easy access, sustained engagement, and continuity of care to people with a high degree of transience and complex cross-systems involvement. In advance of the release of the RFP, the agency has developed a Concept Paper that outlines the agency's goals and approach.

The Concept Paper will be posted on the DOHMH website, www.nyc. gov/health, from June 30, 2017 through August 14, 2017. Comments in response to the Concept Paper should be submitted in writing to rfp@health.nyc.gov by August 14, 2017.

j30-jy7

CHANGES IN PERSONNEL

DEPT OF PARKS & RECREATION FOR PERIOD ENDING 06/02/17

			TITLE					
NAME			NUM	SALARY	ACTION	PROV	EFF DATE	AGENCY
DONOVAN	NOLAN	K	90641	\$15.4800	APPOINTED	YES	05/18/17	846
DUESBURY	AYANNA	M	91406	\$15.4800	INCREASE	YES	05/14/17	846
DUPRES	ABEL		71205	\$18.1200	RESIGNED	YES	04/30/17	846
DURANTE JR	LARRY	A	90641	\$15.4800	APPOINTED	YES	05/15/17	846
EDWARDS	TAWNNY	A	90641	\$15.4800	APPOINTED	YES	05/07/17	846
ELLIOTT	AMY	C	56058	\$29.0400	APPOINTED	YES	05/09/17	846
ELVY	MAKELA	J	60422	\$54973.0000	INCREASE	YES	05/14/17	846
ESTEVEZ	CRYSTAL		90641	\$15.4800	APPOINTED	YES	05/16/17	846
EVANS	SHORN		90641	\$15.4800	APPOINTED	YES	05/07/17	846
FAJARDO	HAYDEE	M	60422	\$54973.0000	INCREASE	YES	05/14/17	846
FARDAN	ALIA		80633	\$12.1400	RESIGNED	YES	05/13/17	846
FASASI	IYABODE	М	60422	\$54973.0000	INCREASE	YES	05/14/17	846
FELICIANO	ANTHONY	A	90641	\$15.4800	APPOINTED	YES	05/14/17	846
FERGUSON	SHYANN	D	90641	\$15.4800	INCREASE	YES	05/15/17	846
FERRANTE	CARMINE		90641	\$37164.0000	RETIRED	YES	05/17/17	846
FIELDS	SCOTT	Α	90641	\$15.4800	APPOINTED	YES	05/07/17	846
FIGUEROA	KATHRYNE	N	90641	\$15.4800	APPOINTED	YES	05/23/17	846
FIGUEROA	TAILENE		90641	\$15.4800	APPOINTED	YES	05/20/17	846
FLEMING	LERAY	M	90641	\$15.4800	APPOINTED	YES	05/12/17	846
FOLKS	CLIFFORD		81106	\$42292.0000	INCREASE	YES	05/14/17	846
FOLKS	CLIFFORD		90641	\$32317.0000	APPOINTED	YES	05/14/17	846
FONT	GEORGE	D	90641	\$15.4800	APPOINTED	YES	05/15/17	846
FORBES MARABLE	SHARON		90641	\$15.4800	INCREASE	YES	05/18/17	846
FORREST	DERVAN	C	90641	\$15.4800	APPOINTED	YES	05/17/17	846
FRANCIS	DONALD	H	90641	\$15.4800	APPOINTED	YES	05/14/17	846

DEPT OF PARKS & RECREATION FOR PERIOD ENDING 06/02/17

			TITLE					
NAME			NUM	SALARY	ACTION	PROV	EFF DATE	AGENCY
FRANCOIS	REGINALD	P	90641	\$15.4800	APPOINTED	YES	05/17/17	846
FRANKLIN	NYKIA	Т	90641	\$15.4800	INCREASE	YES	05/14/17	846
FRASCA	TOMMASO	D	56057	\$49440.0000	RESIGNED	YES	04/13/17	846
FRASER	DOMINIQU		90641	\$15.4800	APPOINTED	YES	05/14/17	846
FREDERICK	LEON	C	91406	\$16.5300	INCREASE	YES	05/01/17	846
FRINK	LAGEANA	U	90641	\$15.4800	INCREASE	YES	05/15/17	846
GADSON	ELANDER		90641	\$15.4800	APPOINTED	YES	05/14/17	846

GAITHER	ERENA S	90641	\$15.4800	APPOINTED	YES	05/16/17	846	l		D	EPT OF PARKS &	RECREATION			
GALIMI	RICHARD B	90641	\$15.4800 \$68000.0000	APPOINTED	YES	05/16/17 05/15/17	846			F TITLE	OR PERIOD ENDIN	IG 06/02/17			
GALLAGHER GALLEGOS	ELIZABET M DAWN P	56058 81111	\$67664.0000	INCREASE	YES YES	05/15/17	846 846	NAME		NUM	SALARY	ACTION	PROV	EFF DATE	AGENCY
GALLEGOS	DAWN P	81106	\$48636.0000	APPOINTED	NO	05/14/17	846	LAWRENCE FRANCI	KAREEN A	90641	\$15.4800	APPOINTED	YES	05/07/17	846
GALLOWAY	JOHNATHA J	90641	\$15.4800	APPOINTED	YES	05/17/17	846	LAWTON SR LAYNE	BENJAMIN D ARCHIE E	90641 90641	\$15.4800	INCREASE APPOINTED	YES YES	05/15/17 05/15/17	846 846
GARCIA GARDNER	HYACINTH R LAWRENCE	90641 81106	\$15.4800 \$23.2900	APPOINTED INCREASE	YES	05/14/17 05/14/17	846 846	LEBERT	ALICIA P	90641	\$15.4800 \$15.4800	APPOINTED	YES	05/15/17	846
GARNER	CAESARE	90641	\$15.4800	INCREASE	YES	05/18/17	846	LEDWON	JAROSLAW D	81303	\$64319.0000	APPOINTED	NO	05/14/17	846
GARNER	RAVEN C	90641	\$15.4800	APPOINTED	YES	05/07/17	846	LESANE LETT	KINDLE N MICHAEL L	90641 81106	\$15.4800 \$48636.0000	APPOINTED INCREASE	YES	05/12/17 05/21/17	846 846
GARVEY GARVIN	MARCUS M PHILIP T	90641 90641	\$15.4800 \$15.4800	APPOINTED APPOINTED	YES	05/14/17 05/15/17	846 846	LEVINA	YULIYA	13652	\$87731.0000	INCREASE	NO	05/21/17	846
GATLIN	CYNTHIA D	81111	\$67664.0000	INCREASE	YES	05/01/17	846	LEWIS	JAMEL M	91406	\$12.2700	APPOINTED	YES	05/06/17	846
GEORGE-WITHERSE		90641	\$15.4800	APPOINTED	YES	05/07/17	846	LILLEY	DENNIS P CHRISTOP D	90641 90641	\$15.4800 \$15.4800	APPOINTED APPOINTED	YES	05/08/17 05/07/17	846 846
GIGLIO GILKES JR	PETER EDWARD J	92575 91406	\$49.0800 \$15.4800	APPOINTED INCREASE	YES	03/26/17 05/12/17	846 846	LOOMIS	AMYRE	56057	\$19.5309	APPOINTED	YES	05/10/17	846
GILLIAM	SHAWN T	90641	\$15.4800	APPOINTED	YES	05/17/17	846	LOPEZ	CRUZ A	90641	\$15.4800	APPOINTED	YES	05/17/17	846
GITTENS	TERRENCE T	06664	\$16.4400	APPOINTED	YES	05/15/17	846	LOPEZ	MARIA D PEDRO M	90641 90641	\$15.4800 \$37164.0000	APPOINTED APPOINTED	YES	05/14/17 04/28/17	846 846
GOMEZ GONZALEZ	JOSE A BENNY E	90641 90641	\$37164.0000 \$15.4800	APPOINTED APPOINTED	YES	05/16/17 05/14/17	846 846	LORD	CECIL C	90641	\$15.4800	APPOINTED	YES	05/12/17	846
GONZALEZ	HENRY J	81111	\$67664.0000	INCREASE	YES	05/14/17	846	MAESTRE OLIVELL		90641 90641	\$15.4800	APPOINTED	YES	05/20/17	846 846
GONZALEZ	JOHN R	90641	\$15.4800	APPOINTED	YES	05/19/17	846	MAISONET MALDONADO	ALICIA A FABIAN	90641	\$15.4800 \$15.4800	APPOINTED APPOINTED	YES YES	05/20/17 05/16/17	846
GOODWIN GORDON	DOMINIQU S CHARLENE A	90641 90641	\$15.4800 \$15.4800	APPOINTED APPOINTED	YES	05/14/17 05/14/17	846 846	MANLEY	TIMOTHY J	90641	\$15.4800	APPOINTED	YES	05/14/17	846
GORDON	FELICIA	80633	\$12.1400	RESIGNED	YES	05/05/17	846	MANTLE MARIN	NATASHA A PAMELA J	56057 81106	\$26.9800 \$20.2500	INCREASE INCREASE	YES	05/14/17 05/07/17	846 846
GRAHAM	SHARDA	60421	\$41242.0000	RESIGNED	YES	05/04/17	846	MARSHALL	MICHELE A	13652	\$87731.0000	INCREASE	NO	05/21/17	846
GRANT GRAVES JR	TARVIS LAWRENCE	90641 06664	\$15.4800 \$16.4400	APPOINTED RESIGNED	YES	05/17/17 05/11/17	846 846	MARTIN	TRAVIS M	91406	\$15.4800	INCREASE	YES	05/12/17	846
GREEN	JASMINE F	80633	\$12.1400	RESIGNED	YES	04/10/17	846	MARTINEZ MARTINEZ	DONTEK D NICHOLAS S	91406 90641	\$15.4800 \$15.4800	INCREASE APPOINTED	YES YES	05/14/17 05/07/17	846 846
GREEN	JOHNATHA C	90641	\$15.4800	APPOINTED	YES	05/14/17	846	MATHIEU	REGINALD J	34202	\$59018.0000	TRANSFER	NO	04/30/17	846
GRIFFITHS GUZMAN	HORACE FRANKIE	91406 81106	\$12.2700 \$42292.0000	INCREASE	YES	05/19/17 05/14/17	846 846	MATHURIN	DESLIE D	90641	\$15.4800	APPOINTED	YES	05/11/17	846
GUZMAN	FRANKIE	90641	\$32317.0000	APPOINTED	YES	05/14/17	846	MATIAS MCDANIEL	JOSEPH J JACKIE	90641 81106	\$15.4800 \$48636.0000	APPOINTED INCREASE	YES	05/14/17 05/14/17	846 846
HAND	AMANDA	90641	\$15.4800	APPOINTED	YES	05/17/17	846	MCDONAGH	JAMES M	92210	\$44.6700	APPOINTED	YES	05/14/17	846
HARPER HARRIS	RAMIK T JONATHAN W	91406 80633	\$15.4800 \$12.1400	INCREASE RESIGNED	YES	05/12/17 05/13/17	846 846	MCDONALD	FELICE C	90641	\$15.4800	APPOINTED	YES	05/07/17	846
HARRIS	WILLIAM	90641	\$15.4800	APPOINTED	YES	05/07/17	846	MCDOWELL MCKIE	RAYMOND A TROY	90641 90641	\$15.4800 \$15.4800	APPOINTED APPOINTED	YES YES	05/15/17 05/17/17	846 846
HARTWELL	TERRENCE	13652	\$87731.0000	INCREASE	NO	05/21/17	846	MEANS	ERIC J	90641	\$15.4800	APPOINTED	YES	05/07/17	846
HAWLEY HAWTHORNE	JUHLISA L LOUIS	90641 90641	\$15.4800 \$15.4800	APPOINTED APPOINTED	YES	05/24/17 05/08/17	846 846	MENDEZ	JAMES	90641	\$15.4800	APPOINTED	YES	05/07/17	846
HAYNES	RICHARD K	90641	\$15.4800	APPOINTED	YES	05/06/17	846	MENDIETA MERCADO	GALO R DANIEL L	60422 06364	\$54973.0000 \$114000.0000	INCREASE INCREASE	YES YES	05/15/17 04/09/17	846 846
HENDERSON	NOVELLE M	90641	\$15.4800	APPOINTED	YES	05/12/17	846	MERCADO	JAQUAN A	90641	\$15.4800	APPOINTED	YES	05/14/17	846
HENDLEY HENRY	SHANTEL ROMAN A	90641 60422	\$15.4800 \$54973.0000	APPOINTED INCREASE	YES	05/22/17 05/14/17	846 846	MERCADO VEGA	SANDRA	90641	\$15.4800	APPOINTED	YES	05/14/17	846
пыкі	ROMAN A	00422	\$34973.0000	INCREASE	CAI	03/14/17	010	MERCER MILES	EURAINA V STEVEN L	90641 81106	\$15.4800 \$48636.0000	APPOINTED INCREASE	YES YES	05/14/17 05/14/17	846 846
			EPT OF PARKS &					MILLER	JOEL S	90641	\$15.4800	APPOINTED	YES	05/12/17	846
		TITLE	OR PERIOD ENDIN	NG 06/02/17				MILLER MILLER	LINDA D SAYODA K	90641 90641	\$15.4800 \$15.4800	APPOINTED INCREASE	YES	05/07/17 05/20/17	846 846
NAME		NUM	SALARY	ACTION	PROV	EFF DATE	AGENCY	MINTER	KHASHALA	90641	\$15.4800	APPOINTED	YES	05/20/17	846
HICKS	TUSHUAN	90641	\$15.4800	APPOINTED	YES	05/14/17	846	MOLINA	LESLY	90641	\$15.0300	APPOINTED	YES	05/07/17	846
HIGGINS	KENNETH							1							
UTII		91406	\$15.4800	INCREASE	YES	05/12/17	846	MONTALVO	CATHERIN	56057	\$19.5309	APPOINTED	YES	05/22/17	846
HILL HILL	JEMELL K	91406 90641 90641	\$15.4800 \$15.4800 \$15.4800	INCREASE APPOINTED APPOINTED	YES YES YES	05/12/17 05/14/17 05/17/17	846 846 846	MONTALVO MOORE MORALES	CATHERIN PAULET E ANGEL	56057 90641 90641	\$19.5309 \$15.4800 \$15.4800	APPOINTED APPOINTED APPOINTED		05/22/17 05/12/17 05/17/17	846 846 846
HILL HINDS	JEMELL K RICHARD E ANDREW I	90641 90641 90641	\$15.4800 \$15.4800 \$15.4800	APPOINTED APPOINTED APPOINTED	YES YES YES	05/14/17 05/17/17 05/07/17	846 846 846	MOORE	PAULET E	90641	\$15.4800	APPOINTED	YES YES	05/12/17	846
HILL HINDS HODGES	JEMELL K RICHARD E ANDREW I ERNEST L	90641 90641 90641 90641	\$15.4800 \$15.4800 \$15.4800 \$15.4800	APPOINTED APPOINTED APPOINTED	YES YES YES YES	05/14/17 05/17/17 05/07/17 05/14/17	846 846 846 846	MOORE MORALES	PAULET E ANGEL	90641 90641 81106	\$15.4800 \$15.4800 \$48636.0000	APPOINTED APPOINTED INCREASE	YES YES YES	05/12/17 05/17/17	846 846
HILL HINDS	JEMELL K RICHARD E ANDREW I	90641 90641 90641	\$15.4800 \$15.4800 \$15.4800	APPOINTED APPOINTED APPOINTED	YES YES YES	05/14/17 05/17/17 05/07/17	846 846 846	MOORE MORALES	PAULET E ANGEL	90641 90641 81106	\$15.4800 \$15.4800	APPOINTED APPOINTED INCREASE RECREATION	YES YES YES	05/12/17 05/17/17	846 846
HILL HINDS HODGES HODGES HOLMQUIST HOPKINS	JEMELL K RICHARD E ANDREW I ERNEST L SANAVYA K KATIE E JADIAH	90641 90641 90641 90641 90641 21315 90641	\$15.4800 \$15.4800 \$15.4800 \$15.4800 \$15.4800 \$15.4800 \$86238.0000 \$15.4800	APPOINTED APPOINTED APPOINTED APPOINTED APPOINTED INCREASE APPOINTED	YES YES YES YES YES YES YES	05/14/17 05/17/17 05/07/17 05/14/17 05/14/17 04/30/17 05/17/17	846 846 846 846 846 846 846	MOORE MORALES MORALES	PAULET E ANGEL	90641 90641 81106 D F TITLE	\$15.4800 \$15.4800 \$48636.0000 EPT OF PARKS & OR PERIOD ENDIN	APPOINTED APPOINTED INCREASE RECREATION IG 06/02/17	YES YES YES YES	05/12/17 05/17/17 04/23/17	846 846 846
HILL HINDS HODGES HODGES HOLMQUIST HOPKINS HORNE	JEMELL K RICHARD E ANDREW I ERNEST L SANAVYA K KATIE E JADIAH MICHAEL	90641 90641 90641 90641 90641 21315 90641 81111	\$15.4800 \$15.4800 \$15.4800 \$15.4800 \$15.4800 \$86238.0000 \$15.4800 \$67664.0000	APPOINTED APPOINTED APPOINTED APPOINTED APPOINTED INCREASE APPOINTED INCREASE	YES YES YES YES YES YES YES YES YES	05/14/17 05/17/17 05/07/17 05/14/17 05/14/17 04/30/17 05/17/17 05/14/17	846 846 846 846 846 846 846	MOORE MORALES	PAULET E ANGEL	90641 90641 81106 D	\$15.4800 \$15.4800 \$48636.0000 EPT OF PARKS &	APPOINTED APPOINTED INCREASE RECREATION	YES YES YES YES	05/12/17 05/17/17	846 846
HILL HINDS HODGES HODGES HOLMQUIST HOPKINS	JEMELL K RICHARD E ANDREW I ERNEST L SANAVYA K KATIE E JADIAH	90641 90641 90641 90641 90641 21315 90641	\$15.4800 \$15.4800 \$15.4800 \$15.4800 \$15.4800 \$15.4800 \$86238.0000 \$15.4800	APPOINTED APPOINTED APPOINTED APPOINTED APPOINTED INCREASE APPOINTED	YES YES YES YES YES YES YES	05/14/17 05/17/17 05/07/17 05/14/17 05/14/17 04/30/17 05/17/17	846 846 846 846 846 846 846	MOORE MORALES MORALES NAME	PAULET E ANGEL HARRY	90641 90641 81106 D F TITLE NUM	\$15.4800 \$15.4800 \$48636.0000 EPT OF PARKS & OR PERIOD ENDIN	APPOINTED APPOINTED INCREASE RECREATION IG 06/02/17 ACTION	YES YES YES YES	05/12/17 05/17/17 04/23/17 EFF DATE	846 846 846 AGENCY
HILL HINDS HODGES HODGES HOLMQUIST HOPKINS HORNE HOWARD HUDSON HUERTAS	JEMELL K RICHARD E ANNREW I ERNEST L SANAVYA K KATIE E JADIAH MICHAEL GAIL S JERRY JOSE M	90641 90641 90641 90641 21315 90641 81111 90641 90641	\$15.4800 \$15.4800 \$15.4800 \$15.4800 \$15.4800 \$86238.0000 \$15.4800 \$57664.0000 \$15.4800 \$15.4800	APPOINTED APPOINTED APPOINTED APPOINTED INCREASE APPOINTED INCREASE APPOINTED APPOINTED APPOINTED APPOINTED	YES	05/14/17 05/17/17 05/07/17 05/14/17 05/14/17 05/14/17 05/17/17 05/14/17 05/17/17 05/14/17	846 846 846 846 846 846 846 846 846	MOORE MORALES MORALES NAME MORALES MORALES MORALES	PAULET E ANGEL HARRY HARRY NINA SIGFRIDO	90641 90641 81106 D F TITLE NUM 90641 60421 90641	\$15.4800 \$15.4800 \$48636.0000 EPT OF PARKS & OR PERIOD ENDIN SALARY \$37164.0000 \$41242.0000 \$15.4800	APPOINTED APPOINTED INCREASE RECREATION IG 06/02/17 ACTION APPOINTED APPOINTED INCREASE	YES YES YES YES YES YES	05/12/17 05/17/17 04/23/17 EFF DATE 04/23/17 05/21/17 05/15/17	846 846 846 AGENCY 846 846 846
HILL HINDS HODGES HODGES HOLMQUIST HOPKINS HORNE HOWARD HUDSON HUERTAS HUGHES	JEMELL K RICHARD E ANDREW I ERNEST L SANAVYA K KATIE E JADIAH MICHAEL GAIL S JERRY JOSE M JASON L	90641 90641 90641 90641 21315 90641 81111 90641 90641 90641	\$15.4800 \$15.4800 \$15.4800 \$15.4800 \$15.4800 \$15.4800 \$15.4800 \$15.4800 \$15.4800 \$15.4800 \$15.4800 \$15.4800	APPOINTED APPOINTED APPOINTED APPOINTED INCREASE APPOINTED INCREASE APPOINTED APPOINTED APPOINTED INCREASE	YES	05/14/17 05/17/17 05/07/17 05/14/17 05/14/17 05/17/17 05/14/17 05/17/17 05/17/17 05/14/17 05/14/17 05/15/17	846 846 846 846 846 846 846 846 846 846	MOORE MORALES MORALES NAME MORALES MORALES	PAULET E ANGEL HARRY HARRY NINA	90641 90641 81106 DF TITLE NUM 90641 60421 90641 56057	\$15.4800 \$15.4800 \$48636.0000 EPT OF PARKS & OR PERIOD ENDIN SALARY \$37164.0000 \$41242.0000	APPOINTED APPOINTED INCREASE RECREATION IG 06/02/17 ACTION APPOINTED APPOINTED	YES YES YES YES YES YES	05/12/17 05/17/17 04/23/17 04/23/17 EFF DATE 04/23/17 05/21/17	846 846 846 AGENCY 846 846
HILL HINDS HODGES HODGES HOLMQUIST HOPKINS HORNE HOWARD HUDSON HUERTAS	JEMELL K RICHARD E ANNREW I ERNEST L SANAVYA K KATIE E JADIAH MICHAEL GAIL S JERRY JOSE M	90641 90641 90641 90641 21315 90641 81111 90641 90641	\$15.4800 \$15.4800 \$15.4800 \$15.4800 \$15.4800 \$86238.0000 \$15.4800 \$57664.0000 \$15.4800 \$15.4800	APPOINTED APPOINTED APPOINTED APPOINTED INCREASE APPOINTED INCREASE APPOINTED APPOINTED APPOINTED APPOINTED	YES	05/14/17 05/17/17 05/07/17 05/14/17 05/14/17 05/14/17 05/17/17 05/14/17 05/17/17 05/14/17	846 846 846 846 846 846 846 846 846	MOORE MORALES MORALES NAME MORALES MORALES MORALES MORALES MORALES MOROCHO MOROCHO MOROIS	PAULET E ANGEL HARRY HARRY NINA SIGFRIDO RICHARD ERCHARD EUGENE L	90641 90641 81106 D F TITLE NUM 90641 60421 90641 56057 90641 90641	\$15.4800 \$15.4800 \$48636.0000 EPT OF PARKS & OR PERIOD ENDIN SALARY \$37164.0000 \$15.4800 \$26.9800 \$15.4800 \$15.4800	APPOINTED APPOINTED INCREASE RECREATION IG 06/02/17 ACTION APPOINTED INCREASE APPOINTED APPOINTED APPOINTED APPOINTED APPOINTED APPOINTED APPOINTED	YES YES YES YES YES PROV YES YES YES YES YES YES YES	05/12/17 05/17/17 04/23/17 04/23/17 05/21/17 05/15/17 05/15/17 05/07/17 05/17/17	846 846 846 846 846 846 846 846 846
HILL HINDS HODGES HODGES HOLMQUIST HOPKINS HORNE HOWARD HUBSON HUERTAS HUGHES HUGHES HUMT HUNTER	JEMELL K RICHARD E	90641 90641 90641 90641 21315 90641 81111 90641 90641 13652 56057 90641	\$15.4800 \$15.4800 \$15.4800 \$15.4800 \$15.4800 \$15.4800 \$15.4800 \$15.4800 \$15.4800 \$15.4800 \$15.4800 \$15.4800 \$15.4800 \$15.4800 \$15.4800	APPOINTED APPOINTED APPOINTED APPOINTED INCREASE APPOINTED INCREASE APPOINTED APPOINTED INCREASE INCREASE INCREASE INCREASE INCREASE APPOINTED APPOINTED	YES	05/14/17 05/17/17 05/07/17 05/14/17 05/14/17 04/30/17 05/17/17 05/17/17 05/17/17 05/15/17 05/15/17 05/15/17 05/15/17 05/15/17	846 846 846 846 846 846 846 846 846 846	MOORE MORALES MORALES NAME MORALES MORALES MORALES MORALES MORENO MOROCHO MORRIS MUCHA	PAULET ANGEL HARRY HARRY HARRY SIGFRIDO RICHARD BRIAN A BUGENE L MARIA J	90641 90641 81106 DF TITLE NUM 90641 60421 90641 56057 90641 90641	\$15.4800 \$48636.0000 \$48636.0000 EPT OF PARKS & OR PERIOD ENDIN SALARY \$37164.0000 \$41242.0000 \$15.4800 \$15.4800 \$15.4800 \$15.4800	APPOINTED APPOINTED INCREASE RECREATION IG 06/02/17 ACTION APPOINTED	YES YES YES YES YES PROV YES YES YES YES YES YES YES YES YES	05/12/17 05/17/17 04/23/17 04/23/17 05/21/17 05/15/17 05/15/17 05/07/17 05/17/17 05/14/17	846 846 846 846 846 846 846 846 846 846
HILL HINDS HODGES HODGES HOLMQUIST HOPKINS HORNE HOWARD HUDSON HUERTAS HUGHES HUGHES HUNT HUNTER HUTCHINSON	JEMELL K RICHARD E ANDREW I SANAVYA K KATIE E JADIAH MICHAEL GAIL S JERRY JOSE M JASON L KEVIN W TAMIA N DARREN L HAROLD	90641 90641 90641 90641 21315 90641 81111 90641 90641 13652 56057 90641 81111	\$15.4800 \$15.4800 \$15.4800 \$15.4800 \$15.4800 \$15.4800 \$15.4800 \$15.4800 \$15.4800 \$15.4800 \$15.4800 \$15.4800 \$15.4800 \$15.4800 \$15.4800 \$67664.0000	APPOINTED APPOINTED APPOINTED APPOINTED INCREASE APPOINTED APPOINTED INCREASE APPOINTED INCREASE INCREASE INCREASE APPOINTED INCREASE	YES	05/14/17 05/17/17 05/07/17 05/14/17 05/14/17 05/17/17 05/17/17 05/17/17 05/14/17 05/14/17 05/14/17 05/14/17 05/14/17 05/14/17 05/15/17 05/14/17	846 846 846 846 846 846 846 846 846 846	MOORE MORALES MORALES NAME MORALES MORALES MORALES MORALES MORALES MOROCHO MOROCHO MOROIS	PAULET E ANGEL HARRY HARRY NINA SIGFRIDO RICHARD ERCHARD EUGENE L	90641 90641 81106 D F TITLE NUM 90641 60421 90641 56057 90641 90641	\$15.4800 \$15.4800 \$48636.0000 EPT OF PARKS & OR PERIOD ENDIN SALARY \$37164.0000 \$15.4800 \$26.9800 \$15.4800 \$15.4800	APPOINTED APPOINTED INCREASE RECREATION IG 06/02/17 ACTION APPOINTED INCREASE APPOINTED APPOINTED APPOINTED APPOINTED APPOINTED APPOINTED APPOINTED	YES YES YES YES YES PROV YES YES YES YES YES YES YES	05/12/17 05/17/17 04/23/17 04/23/17 05/21/17 05/15/17 05/15/17 05/07/17 05/17/17	846 846 846 846 846 846 846 846 846
HILL HINDS HODGES HODGES HOLMQUIST HOPKINS HORNE HOWARD HUBSON HUERTAS HUGHES HUGHES HUMT HUNTER	JEMELL K RICHARD E	90641 90641 90641 90641 21315 90641 81111 90641 90641 13652 56057 90641	\$15.4800 \$15.4800 \$15.4800 \$15.4800 \$15.4800 \$15.4800 \$15.4800 \$15.4800 \$15.4800 \$15.4800 \$15.4800 \$15.4800 \$15.4800 \$15.4800 \$15.4800	APPOINTED APPOINTED APPOINTED APPOINTED INCREASE APPOINTED INCREASE APPOINTED APPOINTED INCREASE INCREASE INCREASE INCREASE INCREASE APPOINTED APPOINTED	YES	05/14/17 05/17/17 05/07/17 05/14/17 05/14/17 04/30/17 05/17/17 05/17/17 05/17/17 05/15/17 05/15/17 05/15/17 05/15/17 05/15/17	846 846 846 846 846 846 846 846 846 846	MOORE MORALES MORALES NAME MORALES MORALES MORALES MORENO MOROCHO MOROCHO MORNIS MUCHA MULERO HERRERA MUNROCE NADAL	PAULET ANGEL HARRY HARRY NINA SIGFRIDO RICHARD BRIAN A EUGENE L MARIA J EDGARDO SHAKEE A WENCY M	90641 90641 81106 D F TITLE NUM 90641 60421 90641 90641 90641 81106	\$15.4800 \$48636.0000 \$48636.0000 EPT OF PARKS & OR PERIOD ENDIN SALARY \$37164.0000 \$15.4800 \$15.4800 \$15.4800 \$15.4800 \$15.4800 \$41222.0000 \$45.4800 \$45.4800 \$45.4800	APPOINTED APPOINTED INCREASE RECREATION IG 06/02/17 ACTION APPOINTED INCREASE APPOINTED APPOINTED APPOINTED APPOINTED INCREASE INCREASE INCREASE INCREASE	YES YES YES YES PROV YES	05/12/17 05/17/17 04/23/17 04/23/17 04/23/17 05/21/17 05/15/17 05/15/17 05/07/17 05/14/17 05/14/17 05/14/17 05/14/17	846 846 846 846 846 846 846 846 846 846
HILL HINDS HODGES HODGES HOLMQUIST HOPKINS HORNE HOWARD HUDSON HUERTAS HUGHES HUGHES HUHT HUNTER HUTCHINSON INGRAM INGRAM INMAN	JEMELL K RICHARD E	90641 90641 90641 90641 21315 90641 81111 90641 90641 13652 56057 90641 81111 81106 81641 80633	\$15.4800 \$15.4800 \$15.4800 \$15.4800 \$15.4800 \$15.4800 \$15.4800 \$15.4800 \$15.4800 \$15.4800 \$15.4800 \$15.4800 \$26.9800 \$26.9800 \$37164.0000 \$37164.0000	APPOINTED APPOINTED APPOINTED APPOINTED INCREASE APPOINTED INCREASE APPOINTED INCREASE INCREASE INCREASE APPOINTED INCREASE	YES	05/14/17 05/17/17 05/07/17 05/07/17 05/14/17 05/14/17 05/17/17 05/17/17 05/17/17 05/15/17 05/15/17 05/15/17 05/15/17 05/15/17 05/15/17 05/15/17 05/14/17 05/14/17 05/14/17	846 846 846 846 846 846 846 846 846 846	MOORE MORALES MORALES MORALES MORALES MORALES MORALES MORENO MOROCHO MOROCHO MORRIS MUCHA MULERO HERRERA MUNROE NADAL NARCHET	PAULET ANGEL HARRY NINA SIGFRIDO RICHARD BRIAN A EUGENE L MARIA JEDGARDO SHAKEE A WENCY MAVA E	90641 90641 81106 DF TITLE NUM 90641 60421 90641 90641 81106 90641 81106 90641	\$15.4800 \$15.4800 \$48636.0000 EPT OF PARKS & OR PERIOD ENDIN \$37164.0000 \$15.4800 \$15.4800 \$15.4800 \$15.4800 \$42292.0000 \$15.4800 \$4636.0000 \$48636.0000	APPOINTED APPOINTED INCREASE RECREATION IG 06/02/17 ACTION APPOINTED APPOINTED APPOINTED APPOINTED APPOINTED APPOINTED APPOINTED APPOINTED INCREASE INCREASE INCREASE INCREASE APPOINTED	PROV YES	05/12/17 05/17/17 04/23/17 04/23/17 05/21/17 05/15/17 05/15/17 05/15/17 05/14/17 05/14/17 05/14/17 05/14/17 05/14/17	846 846 846 846 846 846 846 846 846 846
HILL HINDS HODGES HODGES HOLMQUIST HOPKINS HOWARD HUDSON HUERTAS HUGHES HUGHES HUNT HUNTER HUTCHINSON INGRAM INGRAM INGRAM INMAN IRIZARRY	JEMELL K RICHARD E RICHARD E RENEST L SANAVYA K KATIE E JADIAH MICHAEL GAIL S JERRY JOSE M JASON L KEVIN W TAMIA N DARREN L HAROLD YOLANDA YOLANDA SHANEKA Q EBELINDA	90641 90641 90641 90641 21315 90641 81111 90641 90641 13652 90641 81111 81106 90641 80633 90641	\$15.4800 \$15.4800 \$15.4800 \$15.4800 \$15.4800 \$15.4800 \$15.4800 \$15.4800 \$15.4800 \$15.4800 \$15.4800 \$25.4800 \$35.4800 \$373.000 \$373.000 \$373.4000 \$3714.0000 \$37164.0000 \$15.4800	APPOINTED APPOINTED APPOINTED APPOINTED INCREASE APPOINTED INCREASE APPOINTED INCREASE APPOINTED INCREASE APPOINTED INCREASE INCREASE APPOINTED	YES	05/14/17 05/17/17 05/07/17 05/07/17 05/14/17 05/14/17 04/30/17 05/17/17 05/14/17 05/15/17 05/15/17 05/12/17 05/14/17 05/15/17 05/14/17 05/14/17 05/14/17 05/14/17 05/14/17 05/14/17 05/14/17 05/16/17	846 846 846 846 846 846 846 846 846 846	MOORE MORALES MORALES MORALES MORALES MORALES MORALES MORENO MOROCHO MOROCHO MORNIS MUCHA MULERO HERRERA MUNROE NADAL NARCHET NAVARRO NEALE	HARRY HARRY NINA SIGFRIDO RICHARD BRIAN A EUGENE L MARIA J EDGARDO SHAKES A WENCY M AVA E EDDIE M SHAKISHA N	90641 90641 81106 PF TITLE NUM 90641 90641 90641 90641 81106 90641 81106 90641 90641 90641	\$15.4800 \$48636.0000 \$48636.0000 EPT OF PARKS & OR PERIOD ENDIN SALARY \$37164.0000 \$15.4800 \$15.4800 \$15.4800 \$412292.0000 \$42292.0000 \$15.4800 \$48636.0000 \$15.4800 \$15.4800	APPOINTED APPOINTED INCREASE RECREATION IG 06/02/17 ACTION APPOINTED INCREASE APPOINTED APPOINTED APPOINTED INCREASE INCREASE INCREASE APPOINTED INCREASE INCREASE APPOINTED INCREASE APPOINTED INCREASE APPOINTED INCREASE	PROV YES YES YES YES YES YES YES YES YES YES	05/12/17 05/17/17 04/23/17 04/23/17 04/23/17 05/21/17 05/15/17 05/15/17 05/14/17 05/14/17 05/14/17 05/14/17 05/14/17 05/14/17 05/14/17 05/14/17 05/14/17	846 846 846 846 846 846 846 846 846 846
HILL HINDS HODGES HODGES HOLMQUIST HOPKINS HORNE HOWARD HUDSON HUERTAS HUGHES HUGHES HUNT HUNTER HUTCHINSON INGRAM INGRAM INMAN	JEMELL K RICHARD E	90641 90641 90641 90641 21315 90641 81111 90641 90641 13652 56057 90641 81111 81106 80633 90641 80641 81106	\$15.4800 \$15.4800 \$15.4800 \$15.4800 \$15.4800 \$15.4800 \$15.4800 \$15.4800 \$15.4800 \$15.4800 \$15.4800 \$15.4800 \$26.9800 \$26.9800 \$15.4800 \$26.9800 \$15.4800 \$48636.0000 \$37164.0000 \$15.4800 \$48636.0000	APPOINTED APPOINTED APPOINTED APPOINTED INCREASE APPOINTED INCREASE APPOINTED INCREASE APPOINTED RESIGNED APPOINTED INCREASE APPOINTED INCREASE	YES	05/14/17 05/17/17 05/07/17 05/07/17 05/14/17 05/14/17 05/14/17 05/17/17 05/17/17 05/15/17 05/15/17 05/15/17 05/14/17 05/14/17 05/14/17 05/14/17 05/14/17 05/02/17 05/02/17 05/14/17	846 846 846 846 846 846 846 846 846 846	MOORE MORALES MORALES MORALES MORALES MORALES MORALES MOROCHO MOROCHO MOROCHO MUCHA MULERO HERRERA MUNROE NADAL NARCHET NAVARRO NEALE NEGRON	HARRY HARRY NINA SIGFRIDO RICHARD BRIAN BRIAN BUGGNE L MARIA EUGGARDO SHAKEE A WENCY AVA EDDIE M SHAKISHA N FRANK	90641 90641 81106 PF TITLE NUM 90641 56057 90641 90641 81106 90641 81106 90641 90641 90641 90641	\$15.4800 \$48636.0000 \$48636.0000 EPT OF PARKS & OR PERIOD ENDIN SALARY \$37164.0000 \$15.4800 \$15.4800 \$15.4800 \$15.4800 \$15.4800 \$15.4800 \$15.4800 \$15.4800 \$15.4800 \$15.4800 \$15.4800 \$15.4800 \$15.4800 \$15.4800	APPOINTED APPOINTED INCREASE RICREATION G 06/02/17 ACTION APPOINTED APPOINTED APPOINTED APPOINTED INCREASE INCREASE INCREASE APPOINTED APPOINTED INCREASE INCREASE APPOINTED APPOINTED INCREASE APPOINTED INCREASE APPOINTED	PROV YES YES YES YES YES YES YES YES YES YES	05/12/17 05/17/17 04/23/17 04/23/17 04/23/17 05/21/17 05/15/17 05/15/17 05/15/17 05/14/17 05/14/17 05/14/17 05/14/17 05/14/17 05/14/17 05/14/17 05/15/17	846 846 846 846 846 846 846 846 846 846
HILL HINDS HODGES HODGES HOLMQUIST HOPRINS HORNE HOWARD HUDSON HUERTAS HUGHES HUGHES HUHT HUNTER HUTCHINSON INGRAM INGRAM INGRAM INMAN IRIZARRY IRVING JACK JACKSON	JEMELL K RICHARD E RICHARD E RENEST L SANAVYA K KATIE E JADIAH MICHAEL GAIL S JERRY JOSE M JASON W TAMIA N DARREN L HAROLD YOLANDA SHANEKA Q EBELINDA BILLY FRANK J LEQUAN W	90641 90641 90641 90641 90641 81111 90641 90641 90641 13652 56054 81111 81106 90641 80643 90641 90641 90641	\$15.4800 \$15.4800 \$15.4800 \$15.4800 \$15.4800 \$15.4800 \$15.4800 \$15.4800 \$15.4800 \$15.4800 \$15.4800 \$315.4800 \$315.4800 \$315.4800 \$315.4800 \$315.4800 \$315.4800 \$315.4800 \$315.4800 \$315.4800 \$315.4800 \$315.4800 \$315.4800 \$315.4800 \$315.4800 \$315.4800	APPOINTED APPOINTED APPOINTED APPOINTED INCREASE APPOINTED INCREASE APPOINTED INCREASE APPOINTED INCREASE APPOINTED APPOINTED INCREASE APPOINTED INCREASE APPOINTED	YES	05/14/17 05/17/17 05/07/17 05/07/17 05/14/17 05/14/17 05/14/17 05/11/17 05/11/17 05/14/17 05/14/17 05/12/17 05/14/17 05/14/17 05/14/17 05/14/17 05/14/17 05/14/17 05/14/17 05/07/17 05/07/17	846 846 846 846 846 846 846 846 846 846	MOORE MORALES MORALES MORALES MORALES MORALES MORALES MORENO MOROCHO MOROCHO MORNIS MUCHA MULERO HERRERA MUNROE NADAL NARCHET NAVARRO NEALE	HARRY HARRY HARRY NINA SIGFRIDO RICHARD BRIAN A EUGENE L MARIA JEDGARD SHAKEE A WENCY MENCY M	90641 90641 81106 PF TITLE NUM 90641 90641 90641 90641 81106 90641 81106 90641 90641 90641	\$15.4800 \$48636.0000 \$48636.0000 EPT OF PARKS & OR PERIOD ENDIN SALARY \$37164.0000 \$15.4800 \$15.4800 \$15.4800 \$15.4800 \$15.4800 \$15.4800 \$15.4800 \$15.4800 \$15.4800 \$15.4800 \$15.4800 \$15.4800 \$15.4800 \$15.4800 \$15.4800 \$15.4800	APPOINTED APPOINTED INCREASE RECREATION IG 06/02/17 ACTION APPOINTED INCREASE APPOINTED APPOINTED APPOINTED INCREASE APPOINTED	PROV YES YES YES YES YES YES YES YES YES YES	05/12/17 05/17/17 04/23/17 04/23/17 04/23/17 05/21/17 05/15/17 05/15/17 05/14/17 05/14/17 05/14/17 05/14/17 05/14/17 05/14/17 05/14/17 05/14/17 05/14/17	846 846 846 846 846 846 846 846 846 846
HILL HINDS HODGES HODGES HOLMQUIST HOPKINS HORNE HOWARD HUDSON HUERTAS HUGHES HUGHES HUNT HUNTER HUTCHINSON INGRAM INGRAM INMAN INIZARY IRVING JACK JACKSON JACOBS	JEMELL K KICHARD E ANDREW L ERNEST L SANAVYA K KATIE E JADIAH MICHAEL JOSE M JASON L KEVIN M DARREN L HAROLD YOLANDA YOLANDA YOLANDA SHANEA Q EBELLIND BILLY FRANK J LEQUAN CHARLENE	90641 90641 90641 90641 21315 90641 81111 90641 90641 13652 56057 90641 81111 8106 90641 8106 90641 81106	\$15.4800 \$15.4800 \$15.4800 \$15.4800 \$15.4800 \$15.4800 \$15.4800 \$15.4800 \$15.4800 \$15.4800 \$15.4800 \$15.4800 \$26.9800 \$15.4800 \$21.4800 \$15.4800 \$15.4800 \$15.4800 \$15.4800 \$15.4800 \$15.4800 \$15.4800 \$15.4800 \$15.4800 \$15.4800	APPOINTED APPOINTED APPOINTED APPOINTED INCREASE APPOINTED INCREASE APPOINTED INCREASE APPOINTED INCREASE INCREASE APPOINTED INCREASE APPOINTED INCREASE APPOINTED APPOINTED INCREASE APPOINTED INCREASE APPOINTED INCREASE APPOINTED INCREASE APPOINTED	YES	05/14/17 05/17/17 05/17/17 05/14/17	846 846 846 846 846 846 846 846 846 846	MOORE MORALES MORALES MORALES MORALES MORALES MORALES MORALES MOROCHO MOROCHO MOROCHO MUCHA MULERO HERRERA MUNROE NADAL NARCHET NAVARRO NEALE NEGRON NELSON NEWTON NG	HARRY NINA SIGFRIDO RICHARD BRIAN BRIAN BUGGENE L MARIA BEDGARDO SHAKEE A WENCY AVA EDDIE SHAKISH NFRANK HASON S KEVIN J YEUK CHU	90641 90641 81106 DF TITLE NUM 90641 90641 90641 81106 90641 81106 90641 90641 90641 90641 90641 90641 90641 90641	\$15.4800 \$48636.0000 \$48636.0000 EPT OF PARKS & OR PERIOD ENDIN SALARY \$37164.0000 \$15.4800	APPOINTED APPOINTED INCREASE RICCEATION G 06/02/17 ACTION APPOINTED APPOINTED APPOINTED APPOINTED INCREASE INCREASE INCREASE APPOINTED APPOINTED INCREASE APPOINTED APPOINTED INCREASE APPOINTED APPOINTED INCREASE APPOINTED INCREASE APPOINTED INCREASE INCREASE INCREASE INCREASE INCREASE INCREASE INCREASE INCREASE INCREASE	PROV YES YES YES YES YES YES YES YES YES YES	05/12/17 05/17/17 05/17/17 04/23/17 04/23/17 05/21/17 05/15/17 05/15/17 05/15/17 05/14/17 05/14/17 05/14/17 05/15/17 05/14/17 05/15/17 05/15/17 05/15/17 05/15/17 05/15/17 05/15/17 05/15/17 05/15/17 05/15/17 05/15/17 05/15/17	846 846 846 846 846 846 846 846 846 846
HILL HINDS HODGES HODGES HOLMQUIST HOPKINS HORNE HOWARD HUDSON HUERTAS HUGHES HUGHES HUHT HUNT HUNTER HUTCHINSON INGRAM I	JEMELL K RICHARD E RICHARD E RENEST L SANAVYA K KATIE E JADIAH MICHAEL GAIL S JERRY JOSE M JASON W TAMIA N DARREN L HAROLD YOLANDA SHANEKA Q EBELINDA BILLY FRANK J LEQUAN W	90641 90641 90641 90641 90641 81111 90641 90641 90641 13652 56054 81111 81106 90641 80643 90641 90641 90641	\$15.4800 \$15.4800 \$15.4800 \$15.4800 \$15.4800 \$15.4800 \$15.4800 \$15.4800 \$15.4800 \$15.4800 \$15.4800 \$315.4800 \$315.4800 \$315.4800 \$315.4800 \$315.4800 \$315.4800 \$315.4800 \$315.4800 \$315.4800 \$315.4800 \$315.4800 \$315.4800 \$315.4800 \$315.4800 \$315.4800	APPOINTED APPOINTED APPOINTED APPOINTED INCREASE APPOINTED INCREASE APPOINTED INCREASE APPOINTED INCREASE APPOINTED APPOINTED INCREASE APPOINTED INCREASE APPOINTED	YES	05/14/17 05/17/17 05/07/17 05/07/17 05/14/17 05/14/17 05/14/17 05/11/17 05/11/17 05/14/17 05/14/17 05/12/17 05/14/17 05/14/17 05/14/17 05/14/17 05/14/17 05/14/17 05/14/17 05/07/17 05/07/17	846 846 846 846 846 846 846 846 846 846	MOORE MORALES MORALES MORALES MORALES MORALES MORALES MORENO MOROCHO MOROCHO MORRIS MULERO HERRERA MUNROE NADAL NARCHET NAVARRO NEALE NEGRON NELSON NEWTON NG NICCOLI	HARRY HARRY NINA SIGFRIDO RICHARD BRIAN AEUGENE L MARIA JEUGENE L MARIA AVA EDDIE MONTHER EDDIE MONTHER HASON KEVIN JYEUK CHU DANIEL KARGE KEVIN JANIEL KARGE KEVIN JEUK CHU DANIEL KARGE KEVIN JEUK CHU DANIEL KARGE	90641 90641 81106 F TITLE NUM 90641 90641 90641 90641 81106 90641 90641 90641 90641 90641 90641 90641 90641	\$15.4800 \$48636.0000 \$48636.0000 EPT OF PARKS & OR PERIOD ENDIN SALARY \$37164.0000 \$41242.0000 \$15.4800 \$15.4800 \$15.4800 \$15.4800 \$15.4800 \$15.4800 \$15.4800 \$15.4800 \$15.4800 \$15.4800 \$15.4800 \$15.4800 \$15.4800 \$15.4800 \$15.4800	APPOINTED APPOINTED INCREASE RECREATION IG 06/02/17 ACTION APPOINTED INCREASE APPOINTED APPOINTED APPOINTED APPOINTED INCREASE APPOINTED	YES YES YES PROV YES	05/12/17 05/17/17 05/17/17 04/23/17 04/23/17 05/21/17 05/15/17 05/15/17 05/15/17 05/15/17 05/14/17 05/14/17 05/14/17 05/14/17 05/14/17 05/14/17 05/14/17 05/15/17 05/15/17 05/15/17 05/15/17	846 846 846 846 846 846 846 846 846 846
HILL HINDS HODGES HODGES HODGES HOLMQUIST HOPKINS HORNE HOWARD HUDSON HUERTAS HUGHES HUGHES HUNT HUNTER HUTCHINSON INGRAM	JEMELL K KICHARD E ANDREW E ERNEST L SANAYYA K KATIE E JADIAH MICHAEL JOSE M JASON L KEVIN W TAMIA N DARREN L HAROLD YOLANDA YOLANDA YOLANDA SHANEN C EBELLINDA BILLY FRANK J CHARLENE CHRISTOP TASHAWND TONY	90641 90641 90641 90641 21315 90641 81111 90641 90641 81111 8106 90641 81106 90641 81106 90641 81106 90641 81106 90641 90641 90641 90641 90641 90641	\$15.4800 \$15.4800 \$15.4800 \$15.4800 \$15.4800 \$15.4800 \$15.4800 \$15.4800 \$15.4800 \$15.4800 \$15.4800 \$15.4800 \$26.9800 \$15.4800	APPOINTED APPOINTED APPOINTED APPOINTED INCREASE APPOINTED INCREASE APPOINTED INCREASE APPOINTED INCREASE APPOINTED INCREASE APPOINTED INCREASE APPOINTED APPOINTED INCREASE APPOINTED INCREASE APPOINTED APPOINTED INCREASE APPOINTED APPOINTED INCREASE APPOINTED INCREASE APPOINTED INCREASE APPOINTED INCREASE APPOINTED INCREASE	YES	05/14/17 05/17/17 05/07/17 05/07/17 05/14/17 05/14/17 05/14/17 05/14/17 05/15/17 05/14/17 05/15/17 05/15/17 05/14/17 05/14/17 05/14/17 05/14/17 05/14/17 05/07/17 05/14/17 05/14/17 05/14/17 05/14/17 05/14/17 05/14/17 05/14/17	846 846 846 846 846 846 846 846 846 846	MOORE MORALES MORALES MORALES MORALES MORALES MORALES MORALES MOROCHO MOROCHO MOROCHO MUCHA MULERO HERRERA MUNROE NADAL NARCHET NAVARRO NEALE NEGRON NELSON NEWTON NG	HARRY NINA SIGFRIDO RICHARD BRIAN A EUGENE L MARIA J EDGARDO SHAKEE A WENCY M AVA EDDIA E EDDIE M SHAKISHA N FRANK HASON S KEVIN J YEUK CHU DANIEL K KEITH L	90641 90641 81106 DF TITLE NUM 90641 90641 90641 81106 90641 81106 90641 90641 90641 90641 90641 90641 90641 90641	\$15.4800 \$48636.0000 \$48636.0000 EPT OF PARKS & OR PERIOD ENDIN SALARY \$37164.0000 \$41242.0000 \$15.4800	APPOINTED APPOINTED INCREASE RECREATION IG 06/02/17 ACTION APPOINTED INCREASE APPOINTED APPOINTED APPOINTED APPOINTED INCREASE APPOINTED INCREASE APPOINTED	PROV YES YES YES YES YES YES YES YES YES YES	05/12/17 05/17/17 04/23/17 EFF DATE 04/23/17 05/15/17 05/15/17 05/15/17 05/15/17 05/14/17 05/14/17 05/14/17 05/14/17 05/14/17 05/14/17 05/15/17 05/15/17 05/15/17 05/15/17 05/15/17 05/15/17 05/15/17 05/15/17	846 846 846 846 846 846 846 846 846 846
HILL HINDS HODGES HODGES HOLMQUIST HOPKINS HORNE HOWARD HUBSON HUERTAS HUGHES HUGHES HUNT HUNTER HUTCHINSON INGRAM INMAN INIZARY IRVING JACK JACKSON JACOBS JAMES JAMES JAMES JATIVA	JEMELL K RICHARD E	90641 90641 90641 90641 21315 90641 81111 90641 90641 13652 56057 90641 81111 80633 90641 81106 90641 81106 90641 81111 90641 90641 90641 90641 90641	\$15.4800 \$15.4800 \$15.4800 \$15.4800 \$15.4800 \$15.4800 \$15.4800 \$15.4800 \$15.4800 \$15.4800 \$15.4800 \$15.4800 \$15.4800 \$26.9800 \$15.4800	APPOINTED APPOINTED APPOINTED APPOINTED INCREASE APPOINTED INCREASE APPOINTED INCREASE APPOINTED INCREASE INCREASE INCREASE APPOINTED	YES	05/14/17 05/17/17 05/17/17 05/17/17 05/14/17 05/14/17 05/14/17 05/14/17 05/14/17 05/14/17 05/14/17 05/14/17 05/14/17 05/14/17 05/14/17 05/14/17 05/07/17 05/14/17 05/14/17 05/14/17 05/14/17 05/14/17 05/14/17 05/14/17 05/14/17 05/14/17 05/14/17 05/14/17 05/14/17 05/14/17 05/14/17 05/14/17 05/14/17 05/14/17 05/14/17 05/14/17	846 846 846 846 846 846 846 846 846 846	MOORE MORALES MORALES MORALES MORALES MORALES MORALES MORENO MOROCHO MOROCHO MOROCHO MORRIS MULERO HERRERA MUNROE NADAL NARCHET NAVARRO NEALE NEGRON NELSON NEWTON NG NICCOLI NICHOLSON NIKITIN NOLLEZ	HARRY NINA SIGFRIDO RICHARN BRIAN BR	90641 90641 81106 PTITLE NUM 90641 90641 90641 90641 90641 90641 90641 90641 90641 90641 90641 90641 90641 13652 90641 81106	\$15.4800 \$48636.0000 EPT OF PARKS & DR PERIOD ENDIN SALARY \$37164.0000 \$41242.0000 \$15.4800	APPOINTED APPOINTED INCREASE RECREATION IG 06/02/17 ACTION APPOINTED INCREASE APPOINTED APPOINTED APPOINTED APPOINTED INCREASE INCREASE INCREASE INCREASE INCREASE INCREASE APPOINTED APPOINTED INCREASE INCREASE INCREASE APPOINTED INCREASE APPOINTED INCREASE APPOINTED INCREASE APPOINTED INCREASE APPOINTED INCREASE INCREASE	YES	05/12/17 05/17/17 04/23/17 04/23/17 04/23/17 05/21/17 05/15/17 05/15/17 05/15/17 05/14/17 05/14/17 05/14/17 05/14/17 05/14/17 05/14/17 05/15/17 05/15/17 05/15/17 05/15/17 05/15/17 05/15/17 05/15/17 05/15/17 05/15/17 05/15/17 05/15/17 05/15/17	846 846 846 846 846 846 846 846 846 846
HILL HINDS HODGES HODGES HODGES HOLMQUIST HOPKINS HORNE HOWARD HUDSON HUERTAS HUGHES HUGHES HUNT HUNTER HUTCHINSON INGRAM	JEMELL K KICHARD E ANDREW E ERNEST L SANAYYA K KATIE E JADIAH MICHAEL JOSE M JASON L KEVIN W TAMIA N DARREN L HAROLD YOLANDA YOLANDA YOLANDA SHANEN C EBELLINDA BILLY FRANK J CHARLENE CHRISTOP TASHAWND TONY	90641 90641 90641 90641 90641 81111 90641 90641 13652 56057 90641 81106 80641 81064 90641 8106 90641 90641 90641 90641 90641 90641 90641 90641	\$15.4800 \$15.4800 \$15.4800 \$15.4800 \$15.4800 \$15.4800 \$15.4800 \$15.4800 \$15.4800 \$15.4800 \$15.4800 \$15.4800 \$26.9800 \$15.4800	APPOINTED APPOINTED APPOINTED APPOINTED INCREASE APPOINTED INCREASE APPOINTED INCREASE APPOINTED INCREASE APPOINTED INCREASE APPOINTED INCREASE APPOINTED APPOINTED INCREASE APPOINTED INCREASE APPOINTED APPOINTED INCREASE APPOINTED APPOINTED INCREASE APPOINTED INCREASE APPOINTED INCREASE APPOINTED INCREASE APPOINTED INCREASE	YES	05/14/17 05/17/17 05/07/17 05/07/17 05/14/17 05/14/17 05/14/17 05/14/17 05/15/17 05/14/17 05/15/17 05/15/17 05/14/17 05/14/17 05/14/17 05/14/17 05/14/17 05/07/17 05/14/17 05/14/17 05/14/17 05/14/17 05/14/17 05/14/17 05/14/17	846 846 846 846 846 846 846 846 846 846	MOORE MORALES MORALES MORALES MORALES MORALES MORALES MORALES MORALES MORENO MOROCHO MORIS MUCHA MULERO HERRERA MUNEO NADAL NARCHET NAVARRO NEALE NEGRON NELSON NEWTON NG NICCOLI NICHOLSON NIKITIN NOLLEZ NWAJEI	HARRY NINA SIGFRIDO RICHARD BRIAN BRIAN BRIAN BRIAN BRIAN BRIAN BUGENE L MARIA BUGENE AVA EUGENE AVA EUGHE BUGARDO SHAKEE AVA ENGARDO SHAKE MENCY MAVA EUDIE MARIA N FRANK HASON SKEVIN J YEUK CHU JONIEL KEITH L IGOR VINCENT D LAYVETTE	90641 90641 81106 F TITLE NUM 90641 90641 90641 90641 81106 90641 90641 90641 90641 90641 90641 90641 90641 90641 90641 90641 90641 90641 90641 90641	\$15.4800 \$48636.0000 EPT OF PARKS & OR PERIOD ENDIN SALARY \$37164.0000 \$41242.0000 \$15.4800	APPOINTED APPOINTED INCREASE RECREATION IG 06/02/17 ACTION APPOINTED INCREASE APPOINTED APPOINTED APPOINTED APPOINTED INCREASE APPOINTED INCREASE INCREASE APPOINTED INCREASE	YES	05/12/17 05/17/17 05/17/17 04/23/17 EFF DATE 04/23/17 05/15/17 05/15/17 05/15/17 05/14/17 05/14/17 05/14/17 05/14/17 05/14/17 05/14/17 05/14/17 05/15/17	846 846 846 846 846 846 846 846 846 846
HILL HINDS HODGES HODGES HOLMQUIST HOPKINS HORNE HOWARD HUBSON HUERTAS HUGHES HUGHES HUNT HUNTER HUTCHINSON INGRAM INMAN IRIZARRY IRVING JACK JACKSON JACOBS JAMES JAMES JAMES JAMES JATIVA JENNINGS JOHN JOHNSON	JEMELL K KICHARD E	90641 90641 90641 90641 21315 90641 81111 90641 90641 13652 56057 90641 81111 80633 90641 81106 90641 81111 90641 81111 90641 81111 90641 81111 90641 81111 90641 81111 91406 60421 90641 81111	\$15.4800 \$15.4800 \$15.4800 \$15.4800 \$15.4800 \$15.4800 \$15.4800 \$15.4800 \$15.4800 \$15.4800 \$15.4800 \$15.4800 \$26.9800 \$15.4800 \$26.9800 \$15.4800 \$48636.0000 \$15.4800	APPOINTED APPOINTED APPOINTED APPOINTED INCREASE INCREASE INCREASE	YES	05/14/17 05/17/17 05/17/17 05/17/17 05/14/17 05/14/17 05/14/17 05/14/17 05/14/17 05/15/17 05/14/17 05/15/17 05/14/17 05/14/17 05/14/17 05/14/17 05/07/17 05/14/17 05/14/17 05/14/17 05/14/17 05/14/17 05/14/17 05/14/17 05/14/17 05/14/17 05/14/17 05/14/17 05/14/17 05/14/17 05/14/17 05/14/17 05/14/17 05/14/17 05/14/17 05/14/17	846 846 846 846 846 846 846 846 846 846	MOORE MORALES MORALES MORALES MORALES MORALES MORALES MORENO MOROCHO MOROCHO MOROCHO MORRIS MULERO HERRERA MUNROE NADAL NARCHET NAVARRO NEALE NEGRON NELSON NEWTON NG NICCOLI NICHOLSON NIKITIN NOLLEZ	HARRY NINA SIGFRIDO RICHARN BRIAN BR	90641 90641 81106 PTITLE NUM 90641 90641 90641 90641 90641 90641 90641 90641 90641 90641 90641 90641 90641 13652 90641 81106	\$15.4800 \$48636.0000 EPT OF PARKS & DR PERIOD ENDIN SALARY \$37164.0000 \$41242.0000 \$15.4800	APPOINTED APPOINTED INCREASE RECREATION IG 06/02/17 ACTION APPOINTED INCREASE APPOINTED APPOINTED APPOINTED APPOINTED INCREASE INCREASE INCREASE INCREASE INCREASE INCREASE APPOINTED APPOINTED INCREASE INCREASE INCREASE APPOINTED INCREASE APPOINTED INCREASE APPOINTED INCREASE APPOINTED INCREASE APPOINTED INCREASE INCREASE	YES	05/12/17 05/17/17 04/23/17 04/23/17 04/23/17 05/21/17 05/15/17 05/15/17 05/15/17 05/14/17 05/14/17 05/14/17 05/14/17 05/14/17 05/14/17 05/15/17 05/15/17 05/15/17 05/15/17 05/15/17 05/15/17 05/15/17 05/15/17 05/15/17 05/15/17 05/15/17 05/15/17	846 846 846 846 846 846 846 846 846 846
HILL HINDS HODGES HODGES HOLMQUIST HOPKINS HORNE HOWARD HUDSON HUERTAS HUGHES HUGHES HUGHES HUT HUNTER HUTCHINSON INGRAM INMAN IRIZARRY IRVING JACKSON JOHNSON JOHNSON	JEMELL K KICHARD E	90641 90641 90641 90641 81111 90641 81111 90641 90641 81106 80641 81106 90641 81106 90641 81101 90641 81101 90641 81101 90641 90641 90641 910641 910641	\$15.4800 \$15.4800 \$15.4800 \$15.4800 \$15.4800 \$15.4800 \$15.4800 \$15.4800 \$15.4800 \$15.4800 \$15.4800 \$15.4800 \$15.4800 \$26.9800 \$15.4800 \$48636.0000 \$15.4800	APPOINTED APPOINTED APPOINTED APPOINTED INCREASE APPOINTED INCREASE APPOINTED INCREASE INCREASE INCREASE INCREASE INCREASE APPOINTED INCREASE INCREASE INCREASE APPOINTED INCREASE INCREASE APPOINTED INCREASE INCREASE INCREASE INCREASE	YES	05/14/17 05/17/17 05/17/17 05/17/17 05/14/17 05/14/17 05/14/17 05/11/17 05/11/17 05/11/17 05/11/17 05/11/17 05/11/17 05/14/17	846 846 846 846 846 846 846 846 846 846	MOORE MORALES MORALE MORATS MULERO HERRERA MUNROE NADAL NARCHET NAVARRO NEALE NEGRON NELSON NEWTON NG NICCOLI NICHOLSON NIKITIIN NOLLEZ NWAJEI OATMAN OATS ODONNELL	HARRY HARRY NINA SIGFRIDO RICHARD BRIAN BRIAN BRIAN BRIAN BEUGENE L MARIA BEDGARDO SHAKEE A WENCY M AVA EDDIE BGARDO SHAKISHA N FRANK HASON SKEVIN J YEUK CHU DANIEL KEITH L IGOR VINCENT L LAYVETTE WILLIAM F WILLIAM F WILLIAM F WILLIAM L THERSSA L	90641 90641 81106 F TITLE NUM 90641 90641 90641 90641 81106 90641 90641 90641 90641 90641 90641 90641 90641 20641 90641 90641 90641 90641 90641 90641 90641 90641 90641	\$15.4800 \$48636.0000 \$48636.0000 EPT OF PARKS & OR PERIOD ENDIN SALARY \$37164.0000 \$41242.0000 \$15.4800	APPOINTED APPOINTED INCREASE RECREATION IG 06/02/17 ACTION APPOINTED INCREASE APPOINTED APPOINTED APPOINTED APPOINTED APPOINTED INCREASE APPOINTED INCREASE INCREASE INCREASE APPOINTED INCREASE INCREASE INCREASE APPOINTED	YES	05/12/17 05/17/17 05/17/17 04/23/17 04/23/17 05/21/17 05/15/17 05/15/17 05/15/17 05/15/17 05/15/17 05/14/17 05/14/17 05/14/17 05/14/17 05/15/17	846 846 846 846 846 846 846 846 846 846
HILL HINDS HODGES HODGES HOLMQUIST HOPKINS HORNE HOWARD HUBSON HUERTAS HUGHES HUGHES HUNT HUNTER HUTCHINSON INGRAM INMAN IRIZARRY IRVING JACK JACKSON JACOBS JAMES JAMES JAMES JAMES JATIVA JENNINGS JOHN JOHNSON	JEMELL K KICHARD E	90641 90641 90641 90641 21315 90641 81111 90641 90641 13652 56057 90641 81111 80633 90641 81106 90641 81111 90641 81111 90641 81111 90641 81111 90641 81111 90641 81111 91406 60421 90641 81111	\$15.4800 \$15.4800 \$15.4800 \$15.4800 \$15.4800 \$15.4800 \$15.4800 \$15.4800 \$15.4800 \$15.4800 \$15.4800 \$15.4800 \$26.9800 \$15.4800 \$26.9800 \$15.4800 \$48636.0000 \$15.4800	APPOINTED APPOINTED APPOINTED APPOINTED INCREASE INCREASE INCREASE	YES	05/14/17 05/17/17 05/17/17 05/17/17 05/14/17 05/14/17 05/14/17 05/14/17 05/14/17 05/15/17 05/14/17 05/15/17 05/14/17 05/14/17 05/14/17 05/14/17 05/07/17 05/14/17 05/14/17 05/14/17 05/14/17 05/14/17 05/14/17 05/14/17 05/14/17 05/14/17 05/14/17 05/14/17 05/14/17 05/14/17 05/14/17 05/14/17 05/14/17 05/14/17 05/14/17 05/14/17	846 846 846 846 846 846 846 846 846 846	MOORE MORALES MORALES MORALES MORALES MORALES MORALES MORALES MORENO MOROCHO MOROCHO MORRIS MUCHA MULERO HERRERA MUNROE NADAL NARCHET NAVARRO NEALE NEGRON NELSON NEWTON NG NICCOLI NICHOLSON NIKITIN NOLLEZ NWAJEI OATMAN OATS ODONNELL OLIPHANT	HARRY NINA SIGFRIDO RICHARD BRIAN EUGEME L MARIA BRIAN EUGARD SHAKEE A WENCY AVA EDDIE M SHAKISH HASON FRANK HASON FRANK HASON FRANK L HASON F	90641 90641 81106 DF TITLE NUM 90641 90641 90641 81106 90641 81106 90641 90641 90641 90641 90641 30652 90641 81106 13652 90641 81106 13652 90641 90641 90641 90641 90641	\$15.4800 \$48636.0000 \$48636.0000 \$48636.0000 EPT OF PARKS & OR PERIOD ENDIN \$37164.0000 \$15.4800	APPOINTED APPOINTED INCREASE RECREATION G 06/02/17 ACTION APPOINTED APPOINTED INCREASE APPOINTED INCREASE INCREASE INCREASE INCREASE APPOINTED APPOINTED INCREASE INCREASE INCREASE INCREASE APPOINTED APPOINTED APPOINTED APPOINTED APPOINTED INCREASE INCREASE INCREASE APPOINTED INCREASE INCREASE APPOINTED INCREASE APPOINTED A	YES	05/12/17 05/17/17 04/23/17 04/23/17 04/23/17 05/21/17 05/21/17 05/15/17 05/15/17 05/15/17 05/14/17 05/14/17 05/15/17 05/14/17 05/15/17	846 846 846 846 846 846 846 846 846 846
HILL HINDS HODGES HODGES HOLMQUIST HOPKINS HORNE HOWARD HUDSON HUERTAS HUGHES HUGHES HUNT HUNTER HUTCHINSON INGRAM INMAN IRIZARRY IRVING JACK JACKSON JACNOS JAMES JAMES JAMES JAMES JAMES JAMES JAMES JATIVA JENNINGS JOHNSON JOHNSON JOHNSON	JEMELL K RICHARD E ANDREW I ERNEST L SANAVYA K KATIE J JADIAH I MICHAEL GAIL S JERRY J JOSE M JASON L KEVIN M TAMIA N DARREN L HAROLD YOLANDA S HANEKA Q EBLINDA B BILLY FRANK J LEQUAN E CHRISTOP TASHAWND TONY JAIRO A JASIYAH A RICHE L ERIC ERIC E ERIC E ERIC E ERIC E ERIC L LATOYA M RICHARL I ERIC L ERIC L ERIC L ERIC L LATOYA M I ANDREW I ERIC L ERIC L LATOYA M I ANDREW I EN C M I I I I I I I I I I I I I I I I I I I	90641 90641 90641 90641 81111 90641 90641 90641 13652 90641 81111 80633 90641 81106 90641 81111 90641 81111 90641 81111 90641 81111 90641 81111 90641 81111 90641 81111 90641 90641 90641 90641 90641 91406 91406 91406	\$15.4800 \$15.4800 \$15.4800 \$15.4800 \$15.4800 \$15.4800 \$15.4800 \$15.4800 \$15.4800 \$15.4800 \$15.4800 \$15.4800 \$15.4800 \$26.9800 \$15.4800 \$26.9800 \$15.4800	APPOINTED APPOINTED APPOINTED APPOINTED INCREASE APPOINTED INCREASE APPOINTED INCREASE INCREASE INCREASE INCREASE APPOINTED INCREASE INCREASE APPOINTED INCREASE INCREASE INCREASE INCREASE INCREASE INCREASE INCREASE INCREASE INCREASE	YES	05/14/17 05/17/17 05/17/17 05/17/17 05/14/17 05/14/17 05/14/17 05/14/17 05/11/17 05/11/17 05/15/17 05/15/17 05/14/17	846 846 846 846 846 846 846 846 846 846	MOORE MORALES MORALE MORATS MULERO HERRERA MUNROE NADAL NARCHET NAVARRO NEALE NEGRON NELSON NEWTON NG NICCOLI NICHOLSON NIKITIIN NOLLEZ NWAJEI OATMAN OATS ODONNELL	HARRY HARRY NINA SIGFRIDO RICHARD BRIAN BRIAN BRIAN BRIAN BEUGENE L MARIA BEDGARDO SHAKEE A WENCY M AVA EDDIE BGARDO SHAKISHA N FRANK HASON SKEVIN J YEUK CHU DANIEL KEITH L IGOR VINCENT L LAYVETTE WILLIAM F WILLIAM F WILLIAM F WILLIAM L THERSSA L	90641 90641 81106 PITITLE NUM 90641	\$15.4800 \$48636.0000 \$48636.0000 EPT OF PARKS & OR PERIOD ENDIN SALARY \$37164.0000 \$41242.0000 \$15.4800	APPOINTED APPOINTED INCREASE RECREATION IG 06/02/17 ACTION APPOINTED INCREASE APPOINTED APPOINTED APPOINTED APPOINTED APPOINTED INCREASE APPOINTED INCREASE INCREASE INCREASE APPOINTED INCREASE INCREASE INCREASE APPOINTED	YES	05/12/17 05/17/17 05/17/17 04/23/17 04/23/17 05/21/17 05/15/17 05/15/17 05/15/17 05/15/17 05/14/17 05/14/17 05/14/17 05/14/17 05/14/17 05/15/17	846 846 846 846 846 846 846 846 846 846
HILL HINDS HODGES HODGES HOLMQUIST HOPKINS HORNE HOWARD HUDSON HUERTAS HUGHES HUGHES HUGHES HUNT HUNTER HUTCHINSON INGRAM INGRAM INMAN IRIZARRY IRVING JACK JACKSON JACOBS JAMES JAMES JAMES JAMES JAMES JAMES JAMES JAHINGS JOHN JOHNSON JOHNSON JOHNSON JOHNSON JOHNSON	JEMELL K RICHARD E RICHARD E RANDERS' I ERNEST I SANAVYA K KATIE E GAIL S JADIAH MICHAEL G JERRY JOSE M JASON I EVEVIN W TAMIA N DARREN I HAROLD YOLANDA SHANEKA Q EBELINDA BILLY FRANK J FRANK J FRANK J FRANK J FRANK J ANGEN I TASHAWND TASHAWND TASHAWND TONY JAIRO A RICHIE L ERIC EVELIN I FATIMA L LATOYA D SHAWN S SHAWN S	90641 90641 90641 21315 90641 81111 90641 90641 13652 56057 90641 81101 81064 90641 90641 90641 90641 91406 60421 90641 90641 90641 90641 90641 90641 90641 90641 90641 90641	\$15.4800 \$15.4800 \$15.4800 \$15.4800 \$15.4800 \$15.4800 \$15.4800 \$15.4800 \$15.4800 \$15.4800 \$15.4800 \$15.4800 \$26.9800 \$37164.0000 \$215.4800 \$15.4800	APPOINTED APPOINTED APPOINTED APPOINTED INCREASE APPOINTED INCREASE APPOINTED INCREASE APPOINTED INCREASE APPOINTED INCREASE APPOINTED INCREASE INCREASE APPOINTED APPOINTED APPOINTED APPOINTED APPOINTED INCREASE APPOINTED INCREASE APPOINTED INCREASE APPOINTED INCREASE APPOINTED INCREASE APPOINTED INCREASE	YES	05/14/17 05/17/17 05/17/17 05/14/17 05/14/17 05/14/17 05/14/17 05/14/17 05/15/17 05/14/17 05/15/17 05/15/17 05/14/17 05/15/17 05/14/17 05/15/17 05/14/17 05/15/17 05/15/17 05/15/17 05/15/17 05/15/17	846 846 846 846 846 846 846 846 846 846	MOORE MORALES MORALES MORALES MORALES MORALES MORALES MORALES MORALES MOROCHO MOROCHO MOROCHO MOROLES MUCHA MULERO HERRERA MUNROE NADAL NARCHET NAVARRO NEALE NEGRON NELSON NEWTON NG NICCOLI NICHOLSON NIKITIN NOLLEZ NWAJEI OATMAN OATS ODONNELL OLIPHANT ORTIZ ORTIZ ORTIZ	HARRY NINA SIGFRIDO RICHARD BRIAN EUGEME L MARIA BRIAN EUGHE BRIAN EUGHE BRIAN EUGHE BRIAN EUGHE BRIAN EUGHE BRIAN EUGHE EDDIE M AVA EDDIE M SHAKISH EVIN EVIN EVIN EVIN EVIN EVIN EVIN EVIN	90641 90641 81106 F TITLE NUM 90641	\$15.4800 \$48636.0000 \$48636.0000 \$48636.0000 EPT OF PARKS & OR PERIOD ENDIN SALARY \$37164.0000 \$15.4800	APPOINTED APPOINTED INCREASE RECREATION G 06/02/17 ACTION APPOINTED APPOINTED INCREASE APPOINTED INCREASE INCREASE INCREASE INCREASE INCREASE APPOINTED APPOINTED APPOINTED APPOINTED INCREASE APPOINTED APPOINTED INCREASE INCREASE APPOINTED INCREASE INCREASE APPOINTED APPOINTED INCREASE INCREASE APPOINTED INCREASE APPOINTED INCREASE APPOINTED	PROV YES	05/12/17 05/17/17 04/23/17 04/23/17 04/23/17 05/21/17 05/21/17 05/15/17 05/15/17 05/15/17 05/14/17 05/14/17 05/15/17 05/14/17 05/15/17	846 846 846 846 846 846 846 846 846 846
HILL HINDS HODGES HODGES HOLMQUIST HOPKINS HORNE HOWARD HUDSON HUERTAS HUGHES HUGHES HUNT HUNTER HUTCHINSON INGRAM INMAN IRIZARRY IRVING JACK JACKSON JACNOS JAMES JAMES JAMES JAMES JAMES JAMES JAMES JATIVA JENNINGS JOHNSON JOHNSON JOHNSON	JEMELL K RICHARD E ANDREW I ERNEST L SANAVYA K KATIE J JADIAH I MICHAEL GAIL S JERRY J JOSE M JASON L KEVIN M TAMIA N DARREN L HAROLD YOLANDA S HANEKA Q EBLINDA B BILLY FRANK J LEQUAN E CHRISTOP TASHAWND TONY JAIRO A JASIYAH A RICHE L ERIC ERIC E ERIC E ERIC E ERIC E ERIC L LATOYA M RICHARL I ERIC L ERIC L ERIC L ERIC L LATOYA M I ANDREW I ERIC L ERIC L LATOYA M I ANDREW I EN C M I I I I I I I I I I I I I I I I I I I	90641 90641 90641 90641 21315 90641 90641 90641 13652 56057 90641 81111 90641 81106 90641 81106 90641 81101 90641 81111 90641 81106 90641 81106 90641 81106 90641 81106 90641 81106 90641 81106 91406 91406 91406 91406 91406 91406	\$15.4800 \$15.4800 \$15.4800 \$15.4800 \$15.4800 \$15.4800 \$15.4800 \$15.4800 \$15.4800 \$15.4800 \$15.4800 \$15.4800 \$15.4800 \$26.9800 \$15.4800 \$26.9800 \$15.4800	APPOINTED APPOINTED APPOINTED APPOINTED INCREASE APPOINTED INCREASE APPOINTED INCREASE INCREASE INCREASE INCREASE APPOINTED INCREASE INCREASE APPOINTED INCREASE INCREASE INCREASE INCREASE INCREASE INCREASE INCREASE INCREASE INCREASE	YES	05/14/17 05/17/17 05/17/17 05/17/17 05/14/17 05/14/17 05/14/17 05/14/17 05/11/17 05/11/17 05/15/17 05/15/17 05/14/17	846 846 846 846 846 846 846 846 846 846	MOORE MORALES MORALES MORALES MORALES MORALES MORALES MORALES MORENO MOROCHO MORCHO MORRIS MULERO HERRERA MUNERO HERRERA MUNERO NADAL NARCHET NAVARRO NEALE NEGRON NEWTON NG NICCOLI NICHOLSON NIKITIN NOLLEZ NWAJEI OATMAN OATS ODONNELL OLIPHANT ORTIZ ORTIZ	HARRY NINA SIGFRIDO BRIAN RICHARN BRIAN BR	90641 90641 81106 PITITLE NUM 90641	\$15.4800 \$48636.0000 EPT OF PARKS & DR PERIOD ENDIN SALLAW \$37164.0000 \$41242.0000 \$15.4800	APPOINTED APPOINTED INCREASE RECREATION IG 06/02/17 ACTION ACTION APPOINTED INCREASE INCREASE INCREASE APPOINTED APPOINTED INCREASE APPOINTED	YES	05/12/17 05/17/17 05/17/17 04/23/17 04/23/17 05/21/17 05/21/17 05/15/17 05/15/17 05/15/17 05/14/17 05/14/17 05/14/17 05/14/17 05/14/17 05/15/17	846 846 846 846 846 846 846 846 846 846
HILL HINDS HODGES HODGES HOLMQUIST HOPKINS HORNE HOWARD HUDSON HUERTAS HUGHES HUGHES HUGHES HUTCHINSON INGRAM INMAN IRIZARRY IRZARRY IRZARY JACKSON JOHNSON JO	JEMELL K RICHARD E RICHARD E RANDERS' E JADIAH MICHAEL G JADIAH MICHAEL G JERRY JOSE M JASON L KEVIN W TAMIA N DARREN L HAROLD YOLANDA SHANEKA Q EBELINDA BILLY FRANK J LEQUAN C CHRISTOP TASHAWN JASIVAH A RICHIE L ERIC EVELIN A RICHIE L ERIC EVELIN H FATIMA LATOYA D SHAKEMA J JAMELL D JAMELL D	90641 90641 90641 90641 21315 90641 81111 90641 90641 13652 56057 90641 81111 81106 90641	\$15.4800 \$15.4800 \$15.4800 \$15.4800 \$15.4800 \$15.4800 \$15.4800 \$15.4800 \$15.4800 \$15.4800 \$15.4800 \$15.4800 \$26.9800 \$37164.0000 \$215.4800 \$15.4800	APPOINTED APPOINTED APPOINTED APPOINTED INCREASE APPOINTED INCREASE APPOINTED INCREASE APPOINTED INCREASE INCREASE APPOINTED APPOINTED APPOINTED INCREASE INCREASE APPOINTED APPOINTED APPOINTED APPOINTED INCREASE APPOINTED INCREASE APPOINTED INCREASE APPOINTED INCREASE APPOINTED INCREASE APPOINTED RESIGNED APPOINTED	YES	05/14/17 05/17/17 05/17/17 05/14/17 05/14/17 05/14/17 05/14/17 05/14/17 05/14/17 05/14/17 05/15/17 05/14/17 05/15/17 05/14/17 05/15/17 05/15/17 05/15/17 05/15/17 05/15/17	846 846 846 846 846 846 846 846 846 846	MOORE MORALES MORALES MORALES MORALES MORALES MORALES MORALES MORALES MOROCHO MOROCHO MOROCHO MOROCHO MOROLES MUCHA MULERO HERRERA MUNROE NADAL NARCHET NAVARRO NEALE NEGRON NELSON NEWTON NG NICCOLI NICHOLSON NIKITIN NOLLEZ NWAJEI OATMAN OATS ODONNELL OLIPHANT ORTIZ ORTIZ ORTIZ OTTEN PADGETT PALMER PALMER PALMER	HARRY NINA SIGFRIDO BRIAN EUGEME BRIAN EUGEME BRIAN EUGHE BRIAN EUGHE BRIAN EUGHE BRIAN EUGHE BRIAN EUGHE BRIAN EUGHE EDDIE M AVA EDDIE M SHAKISH ENOY EVINCENT L IGOR VINCENT L IGOR VINC	90641 90641 81106 F TITLE NUM 90641	\$15.4800 \$48636.0000 \$48636.0000 EPT OF PARKS & OR PERIOD ENDIN SALARY \$37164.0000 \$41242.0000 \$15.4800	APPOINTED APPOINTED INCREASE RECREATION G 06/02/17 ACTION APPOINTED APPOINTED INCREASE APPOINTED INCREASE INCREASE INCREASE INCREASE APPOINTED APPOINTED INCREASE INCREASE INCREASE INCREASE APPOINTED APPOINTED INCREASE INCREASE APPOINTED INCREASE INCREASE APPOINTED INCREASE INCREASE APPOINTED INCREASE INCREASE APPOINTED INCREASE APPOINTED INCREASE APPOINTED INCREASE APPOINTED APPOINTED INCREASE APPOINTED	YES	05/12/17 05/17/17 04/23/17 04/23/17 04/23/17 05/21/17 05/15/17 05/15/17 05/15/17 05/15/17 05/14/17 05/14/17 05/15/17 05/14/17 05/15/17	846 846 846 846 846 846 846 846 846 846
HILL HINDS HODGES HODGES HODGES HOLDS HOPMINS HOPMINS HORNE HOWARD HUDSON HUERTAS HUGHES HUGHES HUNT HUNTER HUTCHINSON INGRAM IN	JEMELL K K K K K K K K K	90641 90641 90641 90641 21315 90641 90641 90641 13652 56057 90641 81111 90641 90641 90641 90641 90641 91406 60421 90641 91406 60421 90641 91406 60421 90641 91406 60421 90641 81106 91406	\$15.4800 \$15	APPOINTED APPOINTED APPOINTED APPOINTED INCREASE APPOINTED INCREASE APPOINTED INCREASE APPOINTED INCREASE APPOINTED INCREASE APPOINTED INCREASE APPOINTED APPOINTED INCREASE APPOINTED INCREASE APPOINTED INCREASE APPOINTED INCREASE APPOINTED INCREASE INCREA	YES	05/14/17 05/17/17 05/17/17 05/07/17 05/14/17 05/14/17 05/14/17 05/14/17 05/15/17 05/15/17 05/15/17 05/15/17 05/15/17 05/14/17 05/15/17 05/15/17 05/15/17 05/15/17 05/15/17	846 846 846 846 846 846 846 846 846 846	MOORE MORALES MORALES MORALES MORALES MORALES MORALES MORENO MOROCHO MOROCHO MOROCHO MORRIS MUCHA MULERO HERRERA MUNIROE NADAL NARCHET NAVARRO NEALE NEGRON NELSON NEWTON NG NICCOLI NICHOLSON NIKITIN NOLLEZ NWAJEI OATMAN OATS ODONNELL OLIPHANT ORTIZ ORTIZ OTTEN PADGETT PALMER PALMER PARRER	HARRY NINA SIGFRIDO RICHARD RICHARD BRIAN EUGENE L MARIA BEDGARDO SHAKEE A WENCY EDDIE M AVA EEDDIE M AVA EEDDIE M AVA EEDLE ENAMISHA FRANK HASON SAKEVIN DANIEL KEITH L LAYVETTE VINCENT LAYVETTE WILLIAM FRELVIN LAYVETTE WILLIAM CARLOS LUIS CKEITH L ROXANN CKENNET L ROXANN RAPHAEL GSHANICKU	90641 90641 81106 PTITLE NUM 90641	\$15.4800 \$15.4800 \$48636.0000 EPT OF PARKS & DR PERIOD ENDIN SALARY \$37164.0000 \$41242.0000 \$15.4800 \$15.48000 \$15.48000 \$15.48000 \$15.48000 \$15.48000 \$15.48000 \$15.48000 \$15.48000 \$15.48000 \$15.48000 \$15.48000 \$15.48000 \$15.48000 \$15.48000 \$15.48000 \$15.48000 \$15.48000 \$15.48000 \$15.4800	APPOINTED APPOINTED INCREASE RECREATION IG 06/02/17 ACTION ACTION APPOINTED INCREASE INCREASE INCREASE APPOINTED APPOINTED INCREASE APPOINTED INCREASE APPOINTED INCREASE APPOINTED INCREASE	PROV YES	05/12/17 05/17/17 04/23/17 04/23/17 04/23/17 05/21/17 05/15/17 05/15/17 05/15/17 05/15/17 05/14/17 05/14/17 05/14/17 05/14/17 05/15/17	846 846 846 846 846 846 846 846 846 846
HILL HINDS HODGES HODGES HOLMQUIST HOPKINS HORNE HOWARD HUDSON HUERTAS HUGHES HUGHES HUGHES HUTCHINSON INGRAM INMAN IRIZARRY IRZARRY IRZARY JACKSON JOHNSON JO	JEMELL K K K K K K K K K	90641 90641 90641 90641 21315 90641 81111 90641 90641 13652 56057 90641 81111 81106 90641	\$15.4800 \$15.4800 \$15.4800 \$15.4800 \$15.4800 \$15.4800 \$15.4800 \$15.4800 \$15.4800 \$15.4800 \$15.4800 \$15.4800 \$26.9800 \$37164.0000 \$215.4800 \$15.4800	APPOINTED APPOINTED APPOINTED APPOINTED INCREASE APPOINTED INCREASE APPOINTED INCREASE APPOINTED INCREASE INCREASE APPOINTED APPOINTED APPOINTED INCREASE INCREASE APPOINTED APPOINTED APPOINTED APPOINTED INCREASE APPOINTED INCREASE APPOINTED INCREASE APPOINTED INCREASE APPOINTED INCREASE APPOINTED RESIGNED APPOINTED	YES	05/14/17 05/17/17 05/17/17 05/14/17 05/14/17 05/14/17 05/14/17 05/14/17 05/14/17 05/14/17 05/15/17 05/14/17 05/15/17 05/14/17 05/15/17 05/15/17 05/15/17 05/15/17 05/15/17	846 846 846 846 846 846 846 846 846 846	MOORE MORALES MORALE MORACHO MORCHO MORCHO MORCHO MORCHO MORCHO MORALE NACHET NAVARRO NEALE NEGRON NELSON NEWTON NG NICCOLI NICHOLSON NIKITIN NOLLEZ NWAJEI OATMAN OATS ODONNELL OLIPHANT ORTIZ ORTIZ ORTIZ ORTIZ ORTIZ ORTIZ OTTEN PADGETT PALMER PALMER PARRER PARRILLA	HARRY NINA SIGFRIDO RICHARN BRIAN BR	90641 90641 81106 PTITLE NUM 90641	\$15.4800 \$48636.0000 EPT OF PARKS & OR PERIOD ENDIN SALARY \$37164.0000 \$41242.0000 \$415.4800 \$15.4800	APPOINTED APPOINTED INCREASE RECREATION IG 06/02/17 ACTION APPOINTED INCREASE APPOINTED APPOINTED APPOINTED INCREASE INCREASE INCREASE INCREASE INCREASE INCREASE INCREASE INCREASE APPOINTED APPOINTED INCREASE APPOINTED INCREASE APPOINTED INCREASE APPOINTED INCREASE APPOINTED APPOINTED INCREASE APPOINTED INCREASE APPOINTED INCREASE APPOINTED INCREASE APPOINTED	PROV YES	05/12/17 05/17/17 04/23/17 04/23/17 04/23/17 05/15/17 05/15/17 05/15/17 05/15/17 05/15/17 05/15/17 05/14/17 05/15/17 05/14/17 05/15/17	846 846 846 846 846 846 846 846 846 846
HILL HINDS HODGES HODGES HODGES HOLOGES HOLOGES HOLOGES HOLOGES HOPALINS HOPALINS HOPALINS HOPALINS HOWARD HUDSON HUERTAS HUGHES HUGHES HUNT HUNTER HUTCHINSON INGRAM INGR	SIMELL K K K K K K K K K	90641 90641 90641 90641 21315 90641 90641 90641 90641 81101 90641 80631 90641 90641 91406 60421 90641 91406 60421 90641 91406 60421 90641 90641 90641 90641 90641 90641 90641 90641 90641 90641 90641 90641 90641 90641 90641	\$15.4800 \$15.4800 \$15.4800 \$15.4800 \$15.4800 \$15.4800 \$15.4800 \$15.4800 \$15.4800 \$15.4800 \$15.4800 \$26.9800 \$15.4800 \$26.9800 \$15.4800 \$15	APPOINTED APPOINTED APPOINTED APPOINTED APPOINTED INCREASE APPOINTED INCREASE APPOINTED INCREASE APPOINTED INCREASE APPOINTED INCREASE INCREASE APPOINTED APPOINTED APPOINTED INCREASE APPOINTED APPOINTED INCREASE APPOINTED INCREASE APPOINTED INCREASE INCRE	YES	05/14/17 05/17/17 05/17/17 05/14/17 05/14/17 05/14/17 05/14/17 05/14/17 05/15/17 05/15/17 05/15/17 05/15/17 05/15/17 05/15/17 05/14/17 05/15/17 05/15/17 05/15/17 05/15/17 05/15/17 05/15/17 05/15/17 05/15/17 05/15/17 05/15/17 05/15/17 05/15/17 05/15/17 05/15/17 05/15/17	846 846 846 846 846 846 846 846 846 846	MOORE MORALES MORALES MORALES MORALES MORALES MORALES MORALES MORCHO MOR	HARRY NINA SIGFRIDO RICHARD BRIAN EUGENE BRIAN AVA EDDICE BOANNEE ANSANEE ANSA	90641 90641 81106 PTITLE NUM 90641	\$15.4800 \$15.4800 \$48636.0000 EPT OF PARKS & DR PERIOD ENDIN SALARY \$37164.0000 \$41242.0000 \$15.4800 \$15.48000	APPOINTED APPOINTED INCREASE RECREATION IG 06/02/17 ACTION ACTION APPOINTED APPOINTED APPOINTED APPOINTED APPOINTED APPOINTED APPOINTED APPOINTED APPOINTED INCREASE INCREASE INCREASE APPOINTED APPOINTED INCREASE APPOINTED INCREASE APPOINTED INCREASE APPOINTED INCREASE APPOINTED INCREASE APPOINTED A	PROV YES	05/12/17 05/17/17 04/23/17 04/23/17 04/23/17 05/15/17 05/15/17 05/15/17 05/15/17 05/15/17 05/14/17 05/14/17 05/14/17 05/14/17 05/15/17	846 846 846 846 846 846 846 846 846 846
HILL HINDS HODGES HODGES HOLMQUIST HOPKINS HORNE HOWARD HUBSON HUERTAS HUGHES HUGHES HUNT HUNTER HUTCHINSON INGRAM INMAN IRIZARRY IRVING JACKSON JACKSON JACKSON JACKSON JACKSON JACKSON JACKSON JACKSON JOHNSON JOHNS	JAMELL KICHARD E	90641 90641 90641 90641 21315 81111 90641 90641 90641 81110 90641 81106 90641 81106 90641 81106 90641 81106 90641 81106 90641 81106 90641 90641 90641 90641 90641 90641 90641 90641 90641 90641 90641 90641 90641 90641 90641 90641 90641 90641 90641	\$15.4800 \$15.4800	APPOINTED APPOINTED APPOINTED APPOINTED INCREASE APPOINTED APPOINTED INCREASE APPOINTED INCREASE APPOINTED INCREASE APPOINTED INCREASE APPOINTED INCREASE APPOINTED INCREASE INCR	YES	05/14/17 05/17/17 05/17/17 05/14/17 05/14/17 05/14/17 05/14/17 05/14/17 05/14/17 05/15/17 05/15/17 05/15/17 05/14/17 05/15/17	846 846 846 846 846 846 846 846 846 846	MOORE MORALES MORALES MORALES MORALES MORALES MORALES MORALES MORALES MORENO MOROCHO MORCHO M	HARRY NINA SIGFRIDO RICHARN BRIAN BR	90641 90641 81106 PIFE NUM 90641	\$15.4800 \$48636.0000 EPT OF PARKS & DR PERIOD ENDIN SALARY \$37164.0000 \$41242.0000 \$415.4800 \$15.4800	APPOINTED APPOINTED INCREASE RECREATION G 06/02/17 ACTION APPOINTED INCREASE APPOINTED APPOINTED APPOINTED APPOINTED INCREASE INCREASE INCREASE INCREASE INCREASE APPOINTED APPOINTED APPOINTED INCREASE APPOINTED INCREASE APPOINTED APPOINTED INCREASE APPOINTED INCREASE APPOINTED APPOINTED APPOINTED INCREASE APPOINTED	PROV YES	05/12/17 05/17/17 04/23/17 04/23/17 04/23/17 04/23/17 05/15/17 05/15/17 05/15/17 05/15/17 05/15/17 05/15/17 05/14/17 05/15/	846 846 846 846 846 846 846 846 846 846
HILL HINDS HODGES HODGES HODGES HOLMQUIST HOPKINS HORNE HOWARD HUDSON HUERTAS HUGHES HUGHES HUNT HUNTER HUTCHINSON INGRAM	SIMELL K K K K K K K K K	90641 90641 90641 90641 81111 90641 90641 90641 13652 90641 81106 90641 81106 90641 81111 90641 90641 90641 91406	\$15.4800 \$15.4800 \$15.4800 \$15.4800 \$15.4800 \$15.4800 \$15.4800 \$15.4800 \$15.4800 \$15.4800 \$15.4800 \$26.9800 \$15.4800 \$26.9800 \$15.4800 \$15	APPOINTED APPOINTED APPOINTED APPOINTED APPOINTED INCREASE APPOINTED INCREASE APPOINTED INCREASE APPOINTED INCREASE APPOINTED INCREASE INCREASE APPOINTED APPOINTED APPOINTED INCREASE APPOINTED APPOINTED INCREASE APPOINTED INCREASE APPOINTED INCREASE INCRE	YES	05/14/17 05/17/17 05/17/17 05/14/17 05/14/17 05/14/17 05/14/17 05/14/17 05/15/17 05/15/17 05/15/17 05/15/17 05/15/17 05/15/17 05/14/17 05/15/17	846 846 846 846 846 846 846 846 846 846	MOORE MORALES MORALES MORALES MORALES MORALES MORALES MORALES MORCHO MOR	HARRY NINA SIGFRIDO RICHARD BRIAN EUGENE BRIAN AVA EDDICE BOANNEE ANSANEE ANSA	90641 90641 81106 PTITLE NUM 90641	\$15.4800 \$15.4800 \$48636.0000 EPT OF PARKS & DR PERIOD ENDIN SALARY \$37164.0000 \$41242.0000 \$15.4800 \$15.48000	APPOINTED APPOINTED INCREASE RECREATION IG 06/02/17 ACTION ACTION APPOINTED APPOINTED APPOINTED APPOINTED APPOINTED APPOINTED APPOINTED APPOINTED APPOINTED INCREASE INCREASE INCREASE APPOINTED APPOINTED INCREASE APPOINTED INCREASE APPOINTED INCREASE APPOINTED INCREASE APPOINTED INCREASE APPOINTED A	PROV YES	05/12/17 05/17/17 04/23/17 04/23/17 04/23/17 05/15/17 05/15/17 05/15/17 05/15/17 05/15/17 05/14/17 05/14/17 05/14/17 05/14/17 05/15/17	846 846 846 846 846 846 846 846 846 846
HILL HINDS HODGES HODGES HOLMQUIST HOPKINS HORNE HOWARD HUBSON HUERTAS HUGHES HUGHES HUNT HUNTER HUTCHINSON INGRAM INMAN INIZARY IRVING JACK JACKSON JACOBS JAMES JAMES JAMES JAMES JAMES JAHUS JAMES JAHIVA JENNINGS JOHNSON JO	SIMELL	90641 90641 90641 90641 21315 90641 81111 90641 90641 13652 56057 90641 81106 90641 81106 90641 81106 90641 81106 90641 81106 90641 90641 90641 90641 90641 90641 90641 90641 90641 90641 90641 90641 90641 90641 90641 90641 90641 90641 90641	\$15.4800 \$15.4800	APPOINTED APPOINTED APPOINTED APPOINTED APPOINTED INCREASE APPOINTED INCREASE APPOINTED INCREASE APPOINTED INCREASE APPOINTED INCREASE APPOINTED APPOINTED INCREASE APPOINTED APPOINTED APPOINTED APPOINTED INCREASE APPOINTED INCREASE APPOINTED INCREASE APPOINTED INCREASE APPOINTED INCREASE IN	YES	05/14/17 05/17/17 05/17/17 05/14/17 05/14/17 05/14/17 05/14/17 05/14/17 05/15/17 05/15/17 05/15/17 05/15/17 05/15/17 05/14/17 05/15/17	846 846 846 846 846 846 846 846 846 846	MOORE MORALES MORALES MORALES MORALES MORALES MORALES MORALES MORENO MOROCHO MOROCHO MOROCHO MORRIS MULERO HERRERA MUNROE NADAL NARCHET NAVARRO NEALE NEGRON NELSON NEWTON NG NICCOLI NICHOLSON NIKITIN NOLLEZ NWAJEI OATMAN OATS ODONNELL OLIPHANT ORTIZ OR	HARRY NINA SIGFRIDO RICHARRY NINA SIGFRIDO RICHAR REGENE L MARIA EUGENE L MARIA EDDIE MARIA EDDIE MARIA EDDIE MARIA EDDIE MARIA ELUGENE L VENCHU L MARIA L EDDIE MARIA L EDRICH MARIA L EDRICH MARIA L EDWARD ABRARA NAILE E EDWARD ABRARA MERILL G EBARBARA NAILE E EBARBARA NAILE E EBARBARA R ERITIL G EBARBARA R EBRARA R EBRABRA	90641 90641 81106 PTITLE NUM 90641	\$15.4800 \$48636.0000 EPT OF PARKS & DR PERIOD ENDIN SALARY \$37164.0000 \$415.4800 \$15.4800	APPOINTED APPOINTED INCREASE RECREATION G 06/02/17 ACTION APPOINTED INCREASE APPOINTED APPOINTED APPOINTED APPOINTED INCREASE INCREASE INCREASE INCREASE APPOINTED APPOINTED APPOINTED INCREASE APPOINTED APPOINTED INCREASE APPOINTED APPOINTED INCREASE APPOINTED INCREASE APPOINTED INCREASE APPOINTED INCREASE APPOINTED APPOINTED INCREASE APPOINTED	PROV PES	05/12/17 05/12/17 05/17/17 04/23/17 04/23/17 05/21/17 05/21/17 05/15/17 05/15/17 05/15/17 05/14/17 05/14/17 05/15/17 05/16/17	846 846 846 846 846 846 846 846 846 846
HILL HINDS HODGES HODGES HOLMQUIST HOPKINS HORNE HOWARD HUDSON HUERTAS HUGHES HUGHES HUGHES HUTCHINSON INGRAM INMAN IRIZARRY IRVING JACK JACKSON JACOBS JAMES JOHN JOHNSON	SIMELL KICHARD E	90641 90641 90641 90641 21315 90641 81111 90641 90641 13652 56057 90641 81106 90641 81106 90641 81106 90641 81106 90641 81106 90641 90641 90641 90641 90641 90641 90641 90641 90641 90641 90641 90641 90641 90641 90641 90641 90641 90641 90641	\$15.4800 \$15.4800 \$15.4800 \$15.4800 \$15.4800 \$15.4800 \$15.4800 \$15.4800 \$15.4800 \$15.4800 \$15.4800 \$15.4800 \$15.4800 \$15.4800 \$15.4800 \$26.9800 \$15.4800 \$21.400 \$15.4800	APPOINTED APPOINTED APPOINTED APPOINTED APPOINTED INCREASE APPOINTED INCREASE APPOINTED INCREASE APPOINTED INCREASE APPOINTED INCREASE INCREASE APPOINTED APPOINTED INCREASE APPOINTED APPOINTED INCREASE APPOINTED INCREASE APPOINTED INCREASE APPOINTED INCREASE INCRE	YES	05/14/17 05/11/17 05/11/17 05/14/17 05/14/17 05/14/17 05/14/17 05/14/17 05/15/17 05/15/17 05/15/17 05/15/17 05/15/17 05/15/17 05/14/17 05/15/17	846 846 846 846 846 846 846 846 846 846	MOORE MORALES MORALES MORALES MORALES MORALES MORALES MORALES MORCHO MORCHO MORCHO MORCHO MORCHO MORCHO MORCHO MORCHO MORCHO MOREIS MUCHA MULERO HERRERA MUNROE NADAL NARCHET NAVARRO NELES NEGRON NEWTON NG NICCOLI NICHOLSON NIKITIN NOLLEZ NWAJEI OATMAN OATS ODONNELL OLIPHANT ORTIZ ORTIZ ORTIZ OTTEN PADGETT PALMER PARRILLA PATTERSON PAWAR PEARSON PENALVER PERRIRA ROMERO	HARRY NINA SIGFRIDO RICHARD BRIAN EUGENE BRIAN AVA EDDIA AVA EDDIA AVA ENHEL ANSAN AVA EDDIA BRIAN BRI	90641 90641 81106 PITITLE NUM 90641	\$15.4800 \$15.4800 \$48636.0000 EPT OF PARKS & OR PERIOD ENDIN SALIARY \$37164.0000 \$41242.0000 \$15.48000	APPOINTED APPOINTED INCREASE RECREATION IG 06/02/17 ACTION APPOINTED INCREASE INCREASE INCREASE APPOINTED INCREASE APPOINTED INCREASE APPOINTED APPOINTED INCREASE APPOINTED INCREASE APPOINTED APPOINTED APPOINTED INCREASE APPOINTED APPOINTED INCREASE APPOINTED APPOINTED INCREASE APPOINTED APPOINTED INCREASE APPOINTED	PROV YES	05/12/17 05/17/17 04/23/17 04/23/17 04/23/17 05/21/17 05/15/17 05/15/17 05/15/17 05/15/17 05/14/17 05/14/17 05/14/17 05/14/17 05/15/17	846 846 846 846 846 846 846 846 846 846

3966							THE	CIT
PHILOGENE	MICHAEL	0	90641	\$20.2500	APPOINTED	YES	05/16/17	846
PINET	KELVIN		90641	\$15.4800	APPOINTED	YES	05/14/17	846
POMPEY	COURTNEY		90641	\$48636.0000	APPOINTED	YES	04/23/17	846
POPP	WILLIAM	Н	91915	\$51.6400	APPOINTED	YES	05/15/17	846
POULSON POWELL	EUGENE		90641 90641	\$15.4800 \$15.4800	APPOINTED APPOINTED	YES	05/14/17 05/07/17	846 846
PREISS	CHRISTOP	s	90641	\$15.4800	APPOINTED	YES	05/15/17	846
PRIMO	SHERILLA		90641	\$15.4800	APPOINTED	YES	05/11/17	846
PRITCHETT	RAY		81106	\$48636.0000	INCREASE	YES	05/11/17	846
			FOR	F OF PARKS & 1 PERIOD ENDING				
NAME			TITLE NUM	SALARY	ACTION	PROV	EFF DATE	AGENCY
PRITCHETT	RAY		90641	\$37164.0000	APPOINTED	YES	05/11/17	846
PRITCHETT	RAYKWON		90641	\$15.4800	APPOINTED	YES	05/14/17	846
PUENTES	ALBERT	М	90641 81105	\$15.4800 \$37957.0000	APPOINTED RETIRED	YES NO	05/15/17 05/20/17	846 846
QUINONES QUINTERO	RAFAEL ALEX		90641	\$15.4800	APPOINTED	YES	05/20/17	846
RAGIN	TINIFFIA		90641	\$15.4800	APPOINTED	YES	05/10/17	846
RAJCOOMAR	DISHAN	N	90641	\$15.4800	APPOINTED	YES	05/22/17	846
RAMOS JR	MARCOS	A	91406	\$12.2700	INCREASE	YES	05/18/17	846
RANDOLPH	BRYANT		91406	\$15.4800	INCREASE	YES	05/14/17	846
RASIN RAY	CHRISTOP	D	90641 90641	\$15.4800 \$15.4800	APPOINTED INCREASE	YES	05/07/17 05/14/17	846 846
RAY	WILLIAM	ע	81111	\$67664.0000	INCREASE	YES	05/14/17	846
REECE	SHAWN		22427	\$71000.0000	APPOINTED	NO	05/21/17	846
REMBERT	NICOLE	S	90641	\$15.4800	APPOINTED	YES	05/07/17	846
RIGGINS	TANEEKA	L	91406	\$12.2700	APPOINTED	YES	05/18/17	846
RIOS	ALEX		81106	\$48636.0000	INCREASE	YES	04/23/17	846
RIOS	ALEX	v	90641	\$37164.0000	APPOINTED	YES	04/23/17	846
RIOS RIVERA	TNEKA	М	90641 90641	\$15.4800 \$15.4800	APPOINTED	YES	05/13/17 05/14/17	846 846
ROBINSON	JENNIFER		80633	\$12.1400	RESIGNED	YES	03/14/17	846
ROBINSON	TRACIAN		91406	\$12.2700	INCREASE	YES	05/14/17	846
RODRIGUEZ	FELIX		81111	\$76801.0000	INCREASE	NO	05/14/17	846
RODRIGUEZ	JUAN		90641	\$15.4800	APPOINTED	YES	05/17/17	846
ROGERS	ARACELIS		91406	\$12.2700	INCREASE	YES	05/16/17	846
ROLAND ROMAN	CHERYL	L	80633 90641	\$7.5000 \$15.4800	RESIGNED APPOINTED	YES	09/11/04 05/12/17	846 846
ROMAN	MARITZA		90641	\$37164.0000	APPOINTED	YES	05/12/17	846
ROSA TORRES	HOMMY		81106	\$48636.0000	INCREASE	YES	05/14/17	846
ROSA TORRES	HOMMY		90641	\$37164.0000	APPOINTED	YES	05/14/17	846
ROUSE	RONALD	E	91406	\$16.5300	DECREASE	YES	05/14/17	846
ROWLAND	TAKEIA	_	90641	\$15.4800	APPOINTED	YES	05/12/17	846
RUE RUTH	CONNIE TIFFANY	F J	90641 90641	\$15.4800 \$15.4800	APPOINTED APPOINTED	YES	05/21/17 05/12/17	846 846
SALAZAR	HAMILTON	U	90641	\$15.4800	APPOINTED	YES	05/12/17	846
SAMPSON	RAYMOND		90641	\$15.4800	APPOINTED	YES	05/19/17	846
SANCHEZ	ANDREW	D	60422	\$54973.0000	INCREASE	YES	05/14/17	846
SANTIAGO	YOLANDA		90641	\$15.4800	APPOINTED	YES	05/14/17	846
SANTOS SASS	JAVIER DION	F	90641 81106	\$15.4800 \$20.2500	APPOINTED INCREASE	YES	05/16/17 05/14/17	846 846
SELLERS	STEFANIE		80633	\$12.1400	RESIGNED	YES	05/14/17	846
SHABAZZ	TANIA	_	90641	\$15.4800	APPOINTED	YES	05/24/17	846
SHAPIRO	MENACHEM	G	13652	\$87731.0000	INCREASE	NO	05/21/17	846
SIMMONS	ROBERT	L	90641	\$15.4800	APPOINTED	YES	05/14/17	846
SKRINE SMITH	MICHAEL DARYL	A A	90641 90641	\$15.4800 \$15.4800	INCREASE APPOINTED	YES	05/12/17 05/14/17	846 846
SMITH	GLENDA	S	90641	\$15.4800	APPOINTED	YES	05/14/17	846
SMITH	GREGORY	_	90641	\$15.4800	APPOINTED	YES	05/14/17	846
SMITH	REGELAND	L	90641	\$15.4800	APPOINTED	YES	05/15/17	846
SOWA	MICHAEL	C	90641	\$15.4800	APPOINTED	YES	05/18/17	846
SPENCER	DWAYNE	M	81310	\$59742.0000	INCREASE	YES	05/11/17	846
SPINELLI	STEVEN	Т	90641	\$15.4800	APPOINTED	YES	05/12/17	846
			FOR	F OF PARKS & 1 PERIOD ENDING				
NAME			TITLE	SALARY	ACTION	PROV	EFF DATE	AGENCY
SPOTO	ALEXANDR	М	90641	\$15.4800	RESIGNED	YES	05/21/17	846
SPOTO	JAMES	P	81106	\$42292.0000	INCREASE	YES	05/11/17	846
SPOTO	JAMES	P	90641	\$32317.0000	APPOINTED	YES	05/11/17	846
ST LOUIS	CHARLES	S	56058	\$68000.0000	INCREASE	YES	05/15/17	846
STEPHENS STEPHENS	KENNETH KENNETH		81106 90641	\$42292.0000 \$32317.0000	INCREASE APPOINTED	YES	05/14/17 05/14/17	846 846
STEPHENS STEPHENS	YVONNE		90641	\$15.4800	APPOINTED	YES	05/14/17	846
STERLING	ANDRE	D	22427	\$72535.0000	INCREASE	NO	05/21/17	846
STEYERT	ERIC	W	60422	\$54973.0000	INCREASE	YES	05/15/17	846
STOKES	PRECIOUS		90641	\$15.4800	APPOINTED	YES	05/12/17	846
STRIDIRON	KENT	_	90641	\$37477.0000	APPOINTED	YES	05/14/17	846
STRINGER-AKESSO		J	81113	\$67664.0000	INCREASE	YES	05/07/17	846
STUMPO SUDDLER	FRANK CARLTON		90641 90641	\$15.4800 \$15.4800	APPOINTED APPOINTED	YES YES	05/15/17 05/14/17	846 846
SWINEA	SEAN	т	90641	\$15.4800	APPOINTED	YES	05/14/17	846
TAYLOR	DAWN	Y	90641	\$15.4800	APPOINTED	YES	05/07/17	846
TAYLOR	DEREK	S	81106	\$48636.0000	INCREASE	YES	05/14/17	846
TAYLOR	DEREK	S	90641	\$37164.0000	APPOINTED	YES	05/14/17	846
TAYLOR	MCDONALD		90641	\$15.4800	APPOINTED	YES	05/17/17	846
TAYLOR	PHILLIP		90641	\$15.4800	APPOINTED	YES	05/22/17	846
TAYLOR TEJADA	SHAWN JESENIA	A	90641 80633	\$15.4800 \$12.1400	APPOINTED RESIGNED	YES	05/12/17 04/22/17	846 846
rejada relesford	CYRENA	n	90641	\$12.1400	APPOINTED	YES	04/22/17	846
THIGPEN	KIRBY		90641	\$15.4800	APPOINTED	YES	05/07/17	846
THOMAS	MARK	A	90641	\$15.4800	APPOINTED	YES	05/14/17	846
TORRES	CESAREO		81106	\$48719.0000	RETIRED	NO	05/24/17	846
TORRES	ZORAIDA		81111	\$67664.0000	INCREASE	YES	05/01/17	846
TOWNSEND	RAHEIM	S	90641	\$15.4800	APPOINTED	YES	05/14/17	846
TRITTO	MAUREEN	С	81111	\$67664.0000	INCREASE	YES	05/01/17	846

TRUESDALE

90641

KINTA

\$15.4800 APPOINTED YES 05/23/17 846

TURNER	DARON		91406	\$15.4800	DECREASE	YES	05/12/17	846
TYLER	KEISHEEN	E	90641	\$15.4800	APPOINTED	YES	05/14/17	846
UNDERWOOD	PARIS	H	06070	\$20.1000	APPOINTED	YES	05/19/17	846
VARGAS	ANTHONY		90641	\$15.4800	APPOINTED	YES	05/15/17	846
VASQUEZ	ASHLEY	N	90641	\$15.4800	APPOINTED	YES	05/15/17	846
VEHAP	CHRYSTAL	M	90641	\$15.4800	APPOINTED	YES	05/15/17	846
VELASCO	LAURA	E	81106	\$48636.0000	INCREASE	YES	05/14/17	846
VELASQUEZ	SAUL		90641	\$15.4800	APPOINTED	YES	05/14/17	846
VELLONAKIS	GEORGE		05146	\$95000.0000	DECREASE	YES	05/14/17	846
VIDOT	MARCOS	L	90641	\$15.4800	APPOINTED	YES	05/16/17	846
VISCIANO	MICHAEL	٧	90641	\$15.4800	APPOINTED	YES	05/15/17	846
VONO	JOSEPH	J	60422	\$54973.0000	INCREASE	YES	05/14/17	846
WALKER	DANNIELL		81106	\$48636.0000	INCREASE	YES	05/14/17	846
WALKER	DANNIELL		90641	\$37164.0000	APPOINTED	YES	05/14/17	846
WASHINGTON	DONALD	J	90641	\$15.4800	APPOINTED	YES	05/15/17	846
WASHINGTON	SHYQUEEN		90641	\$15.4800	APPOINTED	YES	05/14/17	846
WATKINS	TASHANI		90641	\$15.4800	APPOINTED	YES	05/07/17	846
WATSON	TERRELL		80633	\$12.1400	RESIGNED	YES	05/10/17	846
WHITE	IGNACIO	R	90641	\$15.4800	APPOINTED	YES	05/07/17	846
WHITE	JAMEL	Α	90641	\$15.4800	APPOINTED	YES	05/15/17	846
WILLIAMS	ANTOINE	L	81106	\$42292.0000	INCREASE	YES	05/14/17	846

DEPT OF PARKS & RECREATION FOR PERIOD ENDING 06/02/17

			TITLE					
NAME			NUM	SALARY	ACTION	PROV	EFF DATE	AGENCY
WILLIAMS	CRYSTAL		90641	\$15.4800	APPOINTED	YES	05/10/17	846
WILLIAMS	KENNIE		90641	\$15.4800	APPOINTED	YES	05/07/17	846
WILLIAMS	LORENZO		90641	\$15.4800	APPOINTED	YES	05/15/17	846
WILLIAMS	PATRICIA	Α	90641	\$15.4800	INCREASE	YES	05/15/17	846
WILLIAMS	PATRICIA	Α	80633	\$12.1400	RESIGNED	YES	05/11/17	846
WILLIAMS	REGIS	Α	90641	\$15.4800	APPOINTED	YES	05/12/17	846
WILLIAMS	RONALD	J	90641	\$15.4800	APPOINTED	YES	05/16/17	846
WILLIAMS	SHAQUEEN	E	90641	\$15.4800	INCREASE	YES	05/07/17	846
WILLIAMS	TANYA	Т	90641	\$15.4800	INCREASE	YES	05/17/17	846
WILLIAMS	TODIYAH	В	80633	\$12.1400	RESIGNED	YES	05/03/17	846
WILLIAMSON	KIM		90641	\$15.4800	APPOINTED	YES	05/12/17	846
WILLIAMSON	SHARIF		81106	\$20.2500	INCREASE	YES	05/14/17	846
WILSON	DARRYL	S	81111	\$67664.0000	INCREASE	YES	05/01/17	846
WILSON	JULIUS		90641	\$17.8000	APPOINTED	YES	05/07/17	846
WORTHY	SAMAIYA	K	90641	\$15.4800	APPOINTED	YES	05/17/17	846
WORTHY	SEBASTIA		91406	\$12.2700	INCREASE	YES	05/14/17	846
WYNTER	DAWN		90641	\$15.4800	APPOINTED	YES	05/14/17	846
YANCEY	HARRY	L	90641	\$15.4800	INCREASE	YES	05/17/17	846
YOON	NAMSHIK		05387	\$136133.0000	RETIRED	YES	03/01/17	846
YOON	NAMSHIK		10072	\$83487.0000	RETIRED	NO	03/01/17	846
YOUNG	PAULA		81106	\$48636.0000	INCREASE	YES	05/14/17	846
YOUNG	PAULA		90641	\$37164.0000	APPOINTED	YES	05/14/17	846

DEPT. OF DESIGN & CONSTRUCTION

FUR	PERIOD	FINDING	00/02/1/
אודדי			

			TITLE					
NAME			NUM	SALARY	ACTION	PROV	EFF DATE	AGENCY
ALAM	MUNNA		40502	\$59964.0000	INCREASE	NO	03/20/17	850
BATRA	JAGDISH	C	20415	\$101247.0000	RETIRED	NO	05/17/17	850
BAUER	MARK	P	20202	\$57958.0000	RESIGNED	NO	05/24/17	850
CHOCKALINGAM	VEERAPPA		20215	\$78117.0000	DECEASED	NO	05/13/17	850
CONTRADA	JOELLE		40610	\$54857.0000	RESIGNED	YES	06/19/13	850
DABROWSKI	PAWEL		21015	\$53134.0000	INCREASE	YES	12/25/16	850
DAVIES	MICHAEL	K	20210	\$72535.0000	TRANSFER	NO	05/21/17	850
EKEZIE	PAUL	U	21915	\$55345.0000	DECREASE	NO	09/03/16	850
FERGUSON	LEONARD	S	10251	\$42839.0000	APPOINTED	YES	04/30/17	850
FU	DANIEL	P	13652	\$87731.0000	INCREASE	NO	05/21/17	850
GHAJARI	FATEMEH	N	34202	\$75466.0000	RETIRED	NO	05/23/17	850
GOMES	AMEERA		12749	\$54000.0000	APPOINTED	NO	05/14/17	850
HAEFELI	DANIEL	W	20210	\$61104.0000	RESIGNED	NO	04/26/17	850
LEYBOVICH	FELIKS		34202	\$73145.0000	APPOINTED	NO	12/11/16	850
MESIAS	CESAR	R	22425	\$47974.0000	RESIGNED	YES	05/21/17	850
O'LEARY	JOHN	D	22427	\$72535.0000	APPOINTED	YES	12/11/16	850
OLMEDO	RUBEN	E	34202	\$81740.0000	RETIRED	NO	05/23/17	850
PODESTA	JANENE M		30087	\$72247.0000	INCREASE	YES	03/22/15	850
RAMADHIN	DAVID	R	21015	\$53134.0000	INCREASE	YES	12/25/16	850

LATE NOTICE

FINANCIAL INFORMATION SERVICES AGENCY

■ AWARD

 $Services\ (other\ than\ human\ services)$

MAINTENANCE SERVICES FOR CANON VARIOSRTEAM VS7550 PRINTER MAINTENANCE AND USAGE FEE AGREEMENT - Renewal - PIN#127FY18CANONREN - AMT: \$88,536.24 - TO: Canon Solutions America, Inc. - 1800 Bruning Drive West, Itasca, IL 60143.