THE CITY RECO THE CITY RECORD U.S.P.S. 0114-660 Official Journal of The City of New York

VOLUME CXLIII NUMBER 80

WEDNESDAY, APRIL 26, 2016

Price: \$4.00

	<i>Procurement</i>
	Housing Preservation and Development2472
TABLE OF CONTENTS	<i>Maintenance</i>
	Property Management
PUBLIC HEARINGS AND MEETINGS	Human Resources Administration2472
Borough President - Queens	<i>Contracts</i>
City Council	Information Technology and
City Planning Commission	Telecommunications
Community Boards	Contracts and Procurement
Housing Authority	Office of the Mayor
Landmarks Preservation Commission	Mayor's Office of Criminal Justice
Board of Standards and Appeals	<i>Contracts</i>
TransportatioN	Parks and Recreation
PROPERTY DISPOSITION	Contracts
	Revenue
Citywide Administrative Services	Transportation
Office of Citywide Procurement	Triborough Bridge and Tunnel Authority 2475
	CONTRACT AWARD HEARINGS
PROCUREMENT	Campaign Finance Board
Aging	Probation
Contract Procurement and Support	AGENCY RULES
Services	Campaign Finance Board
City Council	Finance
	SPECIAL MATERIALS
Citywide Administrative Services2471 Office of Citywide Procurement2471	Comptroller
Comptroller	Mayor's Office of Contract Services2479
Asset Management	Changes in Personnel
Finance	LATE NOTICE
Housing Authority	Health and Mental Hygiene
	Ficulti and mental hyperic

THE CITY RECORD **BILL DE BLASIO**

Mayor

LISETTE CAMILO Commissioner. Department of Citywide Administrative Services

> **ELI BLACHMAN** Editor, The City Record

Published Monday through Friday except legal holidays by the New York City Department of Citywide Administrative Services under Authority of Section 1066 of the New York City Charter.

Subscription \$500 a year, \$4.00 daily (\$5.00 by mail). Periodicals Postage Paid at New York, N.Y. POSTMASTER: Send address changes to THE CITY RECORD, 1 Centre Street, 17th Floor, New York, N.Y. 10007-1602

Editorial Office/Subscription Changes: The City Record, 1 Centre Street, 17th Floor, New York, N.Y. 10007-1602 (212) 386-0055

Visit The New City Record Online (CROL) at www.nyc.gov/cityrecord for a searchable database of all notices published in the City Record.

PUBLIC HEARINGS AND MEETINGS

See Also: Procurement; Agency Rules

BOROUGH PRESIDENT - QUEENS

PUBLIC HEARINGS

NOTICE IS HEREBY GIVEN that a Public Hearing, will be held by the Borough President of Queens, Melinda Katz, on Thursday, April 27, 2017, at 10:30 A.M., in the Borough President's Conference Room, located at 120-55 Queens Boulevard, Kew Gardens, NY 11424, on the following items:

CD Q10 – ULURP #170255 ZMQ

IN THE MATTER OF an application filed by the NYC Department of City Planning, pursuant to Sections 197-c and 201 of the NYC Charter for the amendment of the Zoning Map, Section No. 18b:

- eliminating from an existing R3-1 District, a C1-2 District, bounded by 159th Avenue, Coleman Square, 159th Boad, a line 150 feet easterly of 102nd Street, 160th Avenue, a line midway between 101st Street and 102nd Street, a line 338 feet easterly of 160th Avenue, and 102nd Street;
- changing from an R3-1 District, to an R3A district, bounded by a line 120 feet northerly of 160th Avenue, the westerly boundary line of the NYCA Railroad Right-of-Way (Rockaway 2 Beach Division), 160th Avenue and its easterly centerline prolongation, 104th Street, the westerly street line of 104th Street and its southerly prolongation, the easterly centerline prolongation of 104th Street cul-de-sac, the westerly boundary line of the NYCTA Railroad Right-Of-Way (Rockaway Beach Division), the northerly boundary line of a park, the U.S. Pierhead and Bulkhead Line (easterly portion), the easterly prolongation of the U.S. Pierhead and Bulkhead Line (northerly portion), and 102nd Street;
- establishing within an existing R3-1 District, a C1-3 District, 3. bounded by 159th Avenue, Coleman Square, 159th Road and its easterly centerline prolongation, the westerly boundary line of the NYCTA Railroad Right-Of-Way (Rockaway Beach Division), a line 100 feet southerly of 159th Road, line 150 feet easterly of 102nd Street, a line 120 feet northerly of 160th Avenue 102nd Street, 160th Avenue, a line midway between 101st Street and 102nd Street, a line 370 feet northerly of 160th Avenue, and 102nd Street;
- establishing within a proposed R3A District, a C1-3 District, 4. bounded by a line 120 feet northerly of 160th Avenue, a line 150 feet easterly of 102nd Street; and
- 5. establishing a Special Coastal Risk District, bounded by a line 120 feet northerly of 160th Avenue, the westerly boundary line of the NYCTA Railroad Right-Of-Way (Rockaway Beach Division), 160th Avenue and its easterly centerline

prolongation, $104^{\rm th}$ Street, the westerly street line of $104^{\rm th}$ Street and its southerly prolongation, the easterly centerline prolongation of 104th Street cul-de-sac, the westerly boundary line of the NYCTA Railroad Right-Of-Way (Rockaway Beach Division), the northerly prolongation of the U.S. Pierhead and Bulkhead line (northerly portion), and 102nd Street;

Borough of Queens, Community District 10, as shown on a diagram (for application: ULURP #170267 ZRQ)

CD Q10 – ULURP #170267 ZRQ IN THE MATTER OF an application filed by the NYC Department of City Planning, pursuant to Section 200 of the NYC Charter, for a zoning text amendment, establishing Special Coastal Risk Districts and designation of Special Coastal Risk District #1 in Hamilton Beach, Community District 10, to promote and protect public health, safety and general welfare in coastal areas that are currently at exceptional risk from flooding and may face greater risk in the future. (Related application: ULURP #170255 ZMQ)

CD Q14 – ULURP #170256 ZMQ IN THE MATTER OF an application filed by the NYC Department of City Planning, pursuant to Sections 197-c and 201 of the NYC Charter, for an amendment of the Zoning Map, Section Nos. 24b, 24d, 30a and 30c:

- eliminating from within an existing R3-2 District, a C1-2 1. District bounded by:
 - 196th Avenue, Cross Bay Boulevard, 197th Avenue, and a. 99th Street; and
 - $195^{\rm th}$ Avenue, a line 150 feet easterly of Cross Bay Boulevard, $197^{\rm th}$ Avenue, Cross Bay Boulevard, the b. southerly and easterly boundary line of a playground and its westerly and northerly prolongation, 196th Street, and Cross Bay Boulevard:
- changing from an R3-2 District to an R3A District, property 2 bounded by a southerly boundary line of a park and its easterly prolongation, a southerly and westerly boundary line of a park, 195th Avenue and its easterly centerline prolongation, 102^{nd} Street, 196th Avenue, 101^{st} Street, 197th Avenue, and a line midway between Cross Bay Boulevard and 100th Place, 207th Avenue, Cross Bay Boulevard and its southerly centerline prolongation, Cross Bay Parkway, and a northerly boundary line, easterly boundary line, southeasterly boundary line, and easterly boundary line of a park and its northeasterly prolongation;
- changing from an R3-2 District to a C3A District, property bounded by 195th Avenue and it easterly centerline prolongation, a westerly boundary line of a park, a westerly 3. boundary line of a park and its northerly prolongation, a northwesterly boundary line of a park and its prolongation, Cross Bay Parkway, Cross Bay Boulevard and its southerly centerline prolongation, 207th Avenue, a line midway between Cross Bay Boulevard, and 100th Place, 197th Avenue, 101st Street, 196th Avenue and 102nd Street;
- establishing within a proposed R3A District, a C1-3 District 4. bounded by:
 - 196th Avenue, Cross Bay Boulevard, 197th Avenue and a. $99^{\rm th}$ Street; and
 - b. 195th Avenue, a line 150 feet easterly of Cross Bay Boulevard, 197th Avenue, cross Bay Boulevard, the southerly and easterly boundary lines of a playground and its westerly and northerly prolongation, 196th Avenue, and Cross Bay Boulevard; and
- establishing a Special Coastal Risk District, bounded by a 5.southerly boundary line of a park and its easterly prolongation, a southerly boundary line and a westerly boundary line of a park, a westerly boundary line of a park and its northerly prolongation, a northwesterly boundary line, a northerly boundary line, an easterly boundary line, and an easterly boundary line of a park and its northeasterly prolongation:

Borough of Queens, Community District 14, as shown on a diagram (for illustrative purposes only) dated February 21, 2017, and subject to the conditions of CEQR Declaration E-417. (Related application: ULURP #170257 ZRQ)

CD Q14 – ULURP #170257 ZRQ

IN THE MATTER OF an application filed by the NYC Department of City Planning, pursuant to Section 200 of the NYC Charter, for a zoning text amendment establishing Special Coastal Risk Districts and designation of Special Coastal Risk District #1 in Broad Channel, Community District 14 to promote and protect public health, safety and general welfare in coastal areas that are currently at exceptional risk from flooding and may face greater risk in the future. (Related application: ULURP #170256 ZMQ)

CD Q14 – ULURP #170243 ZMQ IN THE MATTER OF an application filed by the NYC Economic Development Corporation, pursuant to Sections 197-c and 201-c of the NYC Charter, to rezone an approximately 22-block of the Far Rockaway area generally bounded by Cornaga Avenue, Beach Channel Drive, Central Avenue, and Nameoke Avenue from existing R5, R5/C1-2, R5/ C2-2, C4-2, C8-1 and M1-1 Districts to R5, R5/C2-4, R6, R6/C2-4, AND R7-1/C2-4 Districts and establish the Special Downtown Far Rockaway District, Zoning Map Nos. 25b and 31a, Far Rockaway, Borough of Queens (Related applications ULURP #170244 ZRQ, #170245 HGQ, #170246 HUQ, #170247 HDQ, #170248 PPQ)

CD Q14 - ULURP #170244 ZRQ

IN THE MATTER OF an application filed by the NYC Economic Development Corporation and the Department of Housing Preservation and Development, pursuant to Section 200 of the NYC Charter, for a zoning text amendment establishing the Special Downtown Far Rockaway District, Community District 14 to promote and protect the public health, safety and general welfare of the Downtown Far Rockaway community and establishing a Mandatory Inclusionary Housing Area 2 in portions of the Special Downtown Far Rockaway District. (Related applications ULURP #170243 ZMQ, #170245 HGQ, #170246 HUQ, #170247 HDQ, #170248 PPQ)

CD Q14 - ULURP #170245 HGQ

IN THE MATTER OF an application filed by the Department of Housing Preservation and Development, pursuant to Section 504 of Article 15 of the General Municipal (Urban Renewal) Law of New York State, to designate the Downtown Far Rockaway Urban Renewal Area and the Downtown Far Rockaway Urban Renewal Plan. Borough of Queens, Community District 14. (Related applications ULURP #170243) ŽMQ, #170244 ZRQ, #170246 HUQ, #170247 HDQ, #170248 PPQ)

CD Q14 - ULURP #170246 HUQ

IN THE MATTER OF an application filed by the Department of Housing Preservation and Development, pursuant to Section 505 of Article 15 of the General Municipal (Urban Renewal) Law of New York State and Section 197-c of the NYC Charter, for the Downtown Far Rockaway Urban Renewal Plan, for the Downtown Far Rockaway Urban Renewal Area, Borough of Queens, Community District 14. (Related applications ULURP #170243 ZMQ, #170244 ZRQ, #170245 HGQ, #170247 HDQ, #170248 PPQ)

CD Q14 - ULURP #170247 HDQ

IN THE MATTER OF an application filed by the Department of Housing Preservation and Development, pursuant to Section 197-c of the NYC Charter, for the disposition of City-Owned property (Block 15529, Lots 9 and 10; Block 15537, p/o 1, 5, p/o 40, 46, 50, 51, 53, 54, 55, 56, 57, 58, 59, 60, 63, 65, 71, 79, 89, 92, 94, 99, 100, 112, 128, and 130), within the Downtown Far Rockaway Urban Renewal Area, Borough of Queens, Community District 14. (Related applications ULURP #170243 ZMQ, #170244 ZRQ, #170245 HGQ, #170246 HUQ, #170248 PPQ)

CD Q14 - ULURP #170248 PPQ

IN THE MATTER OF an application filed by the Department of Citywide Administrative Services, pursuant to Section 197-c of the NYC Charter, for the disposition of two City-Owned properties, located on Beach 21st Street, south of Mott Avenue (Block 15705, Lots 59 and 69) and on the northwest corner of Augustina and Nameoke Avenues (Block 15534, Lot 70), pursuant to zoning. Borough of Queens, Community District 14, as shown on a diagram (for illustrative purposes only) dated January 30, 2017, and subject to the conditions of CEQR Declaration E-415. (Related applications ULURP #170243 ZMQ, #170244 ZRQ, #170245 HGQ, #170246 HUQ, #170247 HDQ)

NOTE: Individuals requesting Sign Language Interpreters should contact the Borough President's Office, (718) 286-2860, or email planning@queensbp.org no later than <u>FIVE BUSINESS DAYS PRIOR</u> TO THE PUBLIC HEARING.

Accessibility questions: Jeong-ah Choi, (718) 286-2860, jchoi@queensbp.org, by: Tuesday, April 25, 2017, 1:00 P.M.

3i 69

a21-27

CITY COUNCIL

■ PUBLIC HEARINGS

NOTICE IS HEREBY GIVEN that the Council has scheduled the following public hearings on the matters indicated below:

The Subcommittee on Zoning and Franchises will hold a public hearing on the following matters, in the Council Committee Room, 16th Floor, 250 Broadway, New York City, NY 10007, commencing at 9:30 A.M., on Tuesday, May 2, 2017:

600 EAST 156TH STREET

BRONX CB - 1 C 170140 ZMX Application submitted by 600 Associates, LLC, pursuant to Sections 197-c and 201 of the New York City Charter for an amendment of the Zoning Map, Section No. 6c, changing from an M1-1 District to an R8A District, property bounded by Eagle Avenue, 156th Street, Cauldwell Avenue, and a line 100 feet southwesterly of 156th Street, Borough of the Bronx, Community District 1, as shown on a diagram (for illustrative purposes only) dated November 14, 2016.

600 EAST 156TH STREET

N 170141 ZRX

Application submitted by 600 Associates, LLC, pursuant to Section 201 of the New York City Charter, for an amendment of the Zoning Resolution of the City of New York, modifying Appendix F for the purpose of establishing a Mandatory Housing Inclusionary area, in Community District 1, Borough of the Bronx.

Matter <u>underlined</u> is new, to be added;

Matter struck out is to be deleted;

Matter within # # is defined in Section 12-10;

* indicates where unchanged text appears in the Zoning Resolution *

APPENDIX F

BRONX CB - 1

Inclusionary Housing Designated Areas and Mandatory Inclusionary Housing Areas

*

THE BRONX

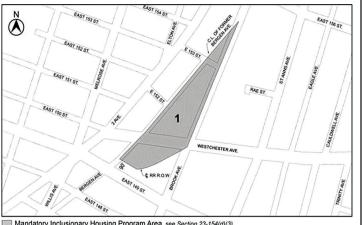
The Bronx Community District 1

In the #Special Harlem River Waterfront District# (see Section 87-20) and in the R7A, R7X, R8 and R8A Districts within the areas shown on the following Maps 1, 2 and 3:

*

Map 2 - [date of adoption]

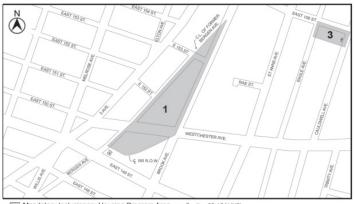
[EXISTING MAP]



Mandatory Inclusionary Housing Program Area see Section 23-154(d)(3) Area 1-9/14/16 MIH Program Option 1 and Option 2

Portion of Community District 1, The Bronx





Mandatory Inclusionary Housing Program Area see Section 23-154(d)(3) Area 1 - 9/14/16 MIH Program Option 1 and Option 2 Area 3 -[date of adoption] MIH Program Option 1

Portion of Community District 1, The Bronx * * *

WESTCHESTER MEWS

C 160326 ZMX

BRONX CB - 9 Application submitted by Westchester Mews, LLC, pursuant to Section 197-c and 201 of the New York City Charter for the amendment of the Zoning Map, Section No. 4b:

- eliminating from within an existing R5 District, a C2-2 District, bounded by Westchester Avenue, Olmstead Avenue, a line midway between Westchester Avenue and Newbold Avenue, and a line 450 feet easterly of Pugsley Avenue;
- changing from an R5 District to an R6 District, property 2 Avenue, Pugsley Avenue, a line midway between Westchester Avenue and Newbold Avenue, and a line 450 feet easterly of Pugsley Avenue; and
- 3 establishing within the proposed R6 District, a C2-4 District, bounded by Westchester Avenue, Olmstead Avenue, a line midway between Westchester Avenue and Newbold Avenue and a line 450 feet easterly of Pugsley Avenue.

Borough of the Bronx, Community District 9, as shown on a diagram (for illustrative purposes only), dated December 12, 2016, and subject to the conditions of CEQR Declaration E- 406.

WESTCHESTER MEWS

BRONX CB - 9 N 160327(A) ZRX Application submitted by Westchester Mews, LLC, pursuant to Section 201 of the New York City Charter, for an amendment of the Zoning Resolution of the City of New York, modifying Article II, Chapter 3 relating to bulk regulations in Mandatory Inclusionary Housing areas, and modifying Appendix F for the purpose of establishing a Mandatory Inclusionary Housing area in Community District 9, Borough of the Bronx.

Matter <u>underlined</u> is new, to be added;

Matter struck out is to be deleted;

Matter within # # is defined in Section 12-10; * indicates where unchanged text appears in the Zoning Resolution

Article II **RESIDENCE DISTRICT REGULATIONS**

Chapter 3

Residential Bulk Regulations in Residence Districts *

OPEN SPACE AND FLOOR AREA REGULATIONS R1 R2 R3 R4 R5 R6 R7 R8 R9 R10

23 - 15

Open Space and Floor Area Regulations in R6 through R10 Districts R6 R7 R8 R9 R10

23-153 For Quality Housing buildings

R6 R7 R8 R9 R10

In the districts indicated, for #Quality Housing buildings#, the maximum #floor area ratio# and maximum #residential lot coverage# for #interior lots# or #through lots# shall be as set forth in the table in this Section. The maximum #residential lot coverage# for a #corner lot# shall be 100 percent.

The maximums for #zoning lots#, or portions thereof, located within 100 feet of a #wide street# in R6, R7 or R8 Districts without a letter suffix outside the #Manhattan Core#, shall be as designated by the same district with an asterisk. In an R6 District inside the #Manhattan Core# located within 100 feet of a #wide street#, themaximums shall be indicated by the same district with a double asterisk

MAXIMUM LOT COVERAGE AND FLOOR AREA RATIO FOR QUALITY HOUSING BUILDINGS

District	Maximum #Lot Coverage# for an #Interior Lot# or #Through Lot# (in percent)	Maximum #Floor Area Ratio#
R6	60	2.20
$R6^{**2}$	60	2.43
R6* ^{1.3} R6A R7B	65	3.00
R6B	60	2.00

R7				65	3.44
$ m R7^{*1} m R7A$				65	4.00
	*	*	*		
$R8^{*1}$				70	7.20
	*	*	*		

- for #zoning lots#, or portions thereof, located within 100 feet of a #wide street# in R6, R7 or R8 Districts without a letter suffix 1 outside the #Manhattan Core#
- 2 for #zoning lots# in an R6 District inside the #Manhattan Core# located within 100 feet of a #wide street#
- <u>3</u> the maximum #lot coverage# for #zoning lots# in an R6 District utilizing the height and setback provisions of paragraph (c) of Section 23-664

23-154

Inclusionary Housing

Special #floor area# provisions for #zoning lots# in #Mandatory (d) Inclusionary Housing areas#

For #zoning lots# in #Mandatory Inclusionary Housing areas#, the following provisions shall apply:

Maximum #floor area ratio# (2)

> The maximum #floor area ratio# for the applicable zoning district in #Inclusionary Housing designated areas# set forth in paragraph (b) of this Section shall apply to any #MIH development#. However, the maximum #floor area a letter suffix shall be 3.6, and in an R-3 or R7X District, the maximum #floor area ratio# shall be 6.0 for any #MIH development#.

APPENDIX F

Inclusionary Housing Designated Areas and Mandatory Inclusionary Housing Areas

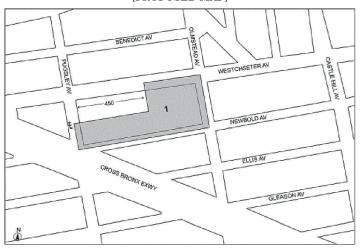
* *

The Bronx

The Bronx Community District 9

In the R6 District within the areas shown on the following Map 1: Map 1 - [date of adoption]

[PROPOSED MAP]



Mandatory Inclusionary Housing area see Section 23-154(d)(3) Area 1 (date of adoption) - MIH Program Option 1 and Option 2 Portion of Community District 9, The Bronx * *

C 170142 ZMK

BROOKLYN CB - 16 Application submitted by Atlantic East Affiliates, LLC, pursuant to Sections 197-c and 201 of the New York City Charter for the amendment of the Zoning Map, Section No. 17c:

- eliminating from within an existing R6 District, a C2-3 District, bounded by the southerly boundary line of the Long Island Ŕail Road Right-Of-Way (Átlantic Division), Eastern Parkway, a line midway between Atlantic Avenue and Pacific Street, and a line 100 feet westerly of Eastern Parkway;
- $\mathbf{2}$. changing from an R6 District, to an R8A District, property bounded by the southerly boundary line of the Long Island Rail Road Right-Of-Way (Atlantic Division) and its easterly prolongation, a line 100 feet easterly of Eastern Parkway, a line midway between Atlantic Avenue and Pacific Street, and a line 100 feet westerly of Eastern Parkway; and
- establishing within the proposed R8A District, a C2-4 3 District, bounded by the southerly boundary line of the Long Island Rail Road Right-Of-Way (Atlantic Division) and its easterly prolongation, a line 100 feet easterly of Eastern Parkway, a line midway between Atlantic Avenue and Pacific Street, and a line 100 feet westerly of Eastern Parkway;

Borough of Brooklyn, Community District 16, as shown on a diagram (for illustrative purposes only) dated November 28, 2016, and subject to the conditions of CEQR Declaration E-400.

1860 EASTERN PARKWAY

BROOKLYN CB - 16 N 170143 ZRK Application submitted by Atlantic East Affiliates, LLC, pursuant to Section 201 of the New York City Charter, for an amendment of the Zoning Resolution of the City of New York, modifying Appendix F for the purpose of establishing a Mandatory Inclusionary Housing area in Community District 16, Borough of Brooklyn.

Matter <u>underlined</u> is new, to be added;

Matter struck out is to be deleted;

Matter within # # is defined in Section 12-10; indicates where unchanged text appears in the Zoning Resolution

APPENDIX F

Inclusionary Housing Designated Areas and Mandatory Housing Designated Areas

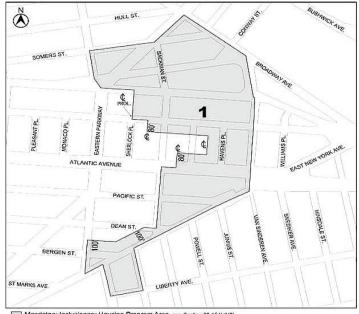
Brooklyn

Brooklyn Community District 16

In the R6A, R6B, R7A, and R7D and R8A Districts within the areas shown on the following Map 1:

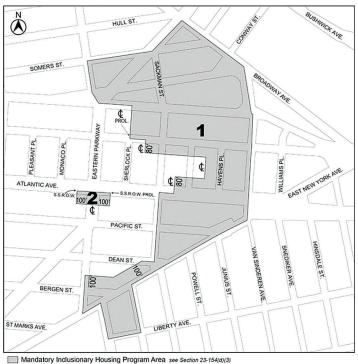
Map 1 – [date of adoption]





Mandatory Inclusionary Housing Program Area see Section 23-154(d)(3 Area 1 - 4/20/16 MIH Program Option 1 and Deep Affordability Option

[PROPOSED MAP]



Area 1 – 4/20/16 MIH Program Option 1 and Deep Affordability Option Area 2 – [date of adoption] MIH Program Option 1 and Option 2

Portion of Community District 16, Brooklyn

The Subcommittee on Landmarks, Public Siting and Maritime Uses, will hold a public hearing on the following matters, in the Council Committee Room, 16th Floor, 250 Broadway, New York City, NY 10007, commencing at 11:00 A.M., on Tuesday, May 2, 2017:

PEOPLE'S TRUST COMPANY BUILDING BROOKLYN CB - 2 20175219 HKK (N 170265 HKK)

The proposed designation by the Landmarks Preservation Commission [DL-494/LP-2586], pursuant to Section 3020 of the New York City Charter of the People's Trust Company Building, located at 181 Montague Street aka 181-183 Montague Street (Block 244, Lot 15), as an historic landmark.

NATIONAL TITLE GUARANTY COMPANY BUILDING BROOKLYN CB - 2 20175220 HKK (N 170266 HKK)

The proposed designation by the Landmarks Preservation Commission [DL-494/LP-2587], pursuant to Section 3020 of the New York City Charter of the National Title Guaranty Company Building, located at 185 Montague Street (Block 244, Lot 13), as an historic landmark.

MORNINGSIDE HEIGHTS HISTORIC DISTRICT MANHATTAN CBs - 7 and 9 20175270 HKM (N 170298 HKM)

The proposed designation by the Landmarks Preservation Commission [DL-495/LP-2584], pursuant to Section 3020 of the New York City Charter of the Morningside Heights Historic District, as an historic district.

THE MORNINGSIDE HEIGHTS HISTORIC DISTRICT BOUNDARIES ARE AS FOLLOWS:

The Morningside Heights Historic District consists of the property bounded by a line beginning on the eastern curbline of Riverside Drive at a point on a line extending westerly from the southern property line of 362 Riverside Drive (aka 362-366 Riverside Drive; 318 West 109th Street), extending northerly along the eastern curbline of Riverside Drive to the southern curbline of West 119th Street, easterly along the southern curbline of West 119th Street to the western curbline of Claremont Avenue, southerly along the western curbline of Claremont Avenue continuing southerly to the southern curbline of West 116th Street, easterly along the southern curbline of West 116th Street, easterly along the southern curbline of West 116th Street, easterly along the southern curbline of West 116th Street, easterly along the southern curbline of West 116th Street (aka 2951-2959 Broadway), westerly along said line and the southern property lines of 600 West 116th Street (aka 2951-2959 Broadway), 606 West 116th Street (aka 602-606 West 116th Street), 610 West 116th Street (aka 608-610 West 116th Street), 612 West 116th Street and part of the southern property

line of 616 West 116th Street (aka 614-618 West 116th Street), southerly along the eastern property line of 617 West 115th Street and a line extending southerly from the eastern property line of 617 West 115th Street to the southern curbline of West 115th Street, easterly along the southern curbline of West 115th Street to a point on a line extending northerly from the eastern property line of 608 West 115th Street (aka 608-610 West 115th Street) southerly along said line and the eastern property line of 608 West 115th Street (aka 608-610 West 115th Street) to a point on the northern property line of 609 West 114th Street (aka 605-609 West 114th Street), easterly along the northern property line of 609 West 114th Street (aka 605-609 West 114th Street) and part of the northern property line of 601 West 114th Street (aka 601-603 West 114th Street; 2921-2927 Broadway), northerly along the western property line of 600 West 115th Street (aka 2931-2939 Broadway) to the southern curbline of West 115th Street, easterly Broadway) to the southern curbine of West 115th Street, easterny along the southern curbline of West 115th Street to the western curbline of Broadway, southerly along the western curbline of Broadway to the northern curbline of West 114th Street, westerly along the northern curbline of West 114th Street to a point on a line extending northerly from the eastern property line of 604 West 114th Street, southerly along said line and the eastern property line of 604 West 114th Street, to the southern property line of 604 West 114th Street, westerly along the southern property lines of 604 to 618 West 114th Street, southerly along the eastern property line of 615 West 113th Street (aka 615-617 West 113th Street) and a line extending southerly from the eastern property line of 615 West 113th Street (aka 615-617 West 113th Street) to the southern curbline of West 113th Street, easterly along the southern curbline of West 113th Street and across Broadway to a point on a line extending northerly from the eastern property line of 562 West 113th Street (aka 562-568 West 113th Street; 2890-2898 Broadway), southerly along said line and the eastern property line of 562 West 113th Street (aka 562-568 West 113th Street; 2890-2898 Broadway), westerly along part of the southern property line of 562 West 113th Street (aka 562-568 West 113th Street; 2890-2898 Broadway), southerly along the eastern property line of 545 West 112th Street (aka 2880-2888 Broadway) and a line extending southerly from the eastern property line of 545 West 112th Street (aka 2880-2888 Broadway) to the southern curbline of West 112th Street, easterly along the southern curbline of West 112th Street to point on a line extending northerly from the eastern property line of 542 West 112th Street (aka 542-548 West 112th Street, 2868-2878A Broadway), southerly along said line and the eastern property line of 542 West 112th Street (aka 542-548 West 112th Street, 2868-2878A Broadway) to a point on the northern property line of 545 West 111th Street (aka 2858-2866 Broadway), easterly along part of the northern property line of 545 West 111th Street (aka 2858-2866 Broadway) and the northern property lines of 535 West 111th Street (aka 533-537 West 111th Street) to 503 West 111th Street (aka 503-505 West 111th Street) (aka 503-505 West 111th Street) and southerly along a line extending southerly from the eastern property line of 503 West 111th Street (aka from from the eastern property line of 503 West 111th Street (aka 503-505 West 111th Street) to the southern curbline of West 111th Street, easterly along the southern curbline of West 111th Street to the western curbline of Amsterdam Avenue, southerly along the western curbline of Amsterdam Avenue continuing in a straight line across Cathedral Parkway to a point on a line extending easterly from the southern property line of 500 Cathedral Parkway (aka 1002A-1018 Amsterdam Ävenue), westerly along said line and the southern property lines of 500 Cathedral Parkway (aka 1002A-1018 Amsterdam Avenue) to 550 Cathedral Parkway (aka 548-550 Cathedral Parkway), northerly along the western property line of 550 Cathedral Parkway (aka 548-550 Cathedral Parkway) to the southern curbline of Cathedral Parkway, easterly along the southern curbline of Cathedral Parkway to a point on a line extending southerly from the western property line of 535 Cathedral Parkway (aka 529-541 Cathedral Parkway), northerly along said line and the western property line of 535 Cathedral Parkway (aka 529-541 Cathedral Parkway), to a point on the southern property line of 536 West 111th Street (aka 536-538 West 111th Street), westerly along part of the southern property line of 536 West 111th Street (aka 536-538 West 111th Street), northerly along the western property line of 536 West 111th Street (aka 536-538 West 111th Street) and a line extending northerly from the western property line of 536 West 111th Street (aka 536-538 West 111th Street) to the northern curbline of West 111th Street, westerly along the northern curbline of West 111th Street to the eastern curbline of Broadway, northerly along the eastern curbline of Broadway to the northern curbline of West 112th Street, westerly across Broadway and along the northern curbline of West 112th Street to a point on a line extending northerly from the eastern property line of 395 Riverside Drive (aka 393-397 Riverside Drive; 620-628 West 112th Street), southerly along said line and the eastern property line of 395 Riverside Drive (aka 393-397 Riverside Drive; 620-628 West 112th Street), (aka 609-611 West 111th Street), 605 West 111th Street (aka 605-607 West 111th Street), and 603 West 111th Street, southerly along the eastern property line of 603 West 111th Street and a line extending southerly from the eastern property line of 603 West 111th Street to the southern curbline of West 111th Street, easterly along the southern curbline of West 111th Street to the western curbline of Broadway,

southerly along the western curbline of Broadway to the northern curbline of Cathedral Parkway, westerly along the northern curbline of Cathedral Parkway to a point on a line extending northerly from the eastern property line of 610 Cathedral Parkway (aka 608-614 Cathedral Parkway) southerly along said line and the eastern property line of 610 Cathedral Parkway (aka 608-614 Cathedral Parkway), westerly along the southern property line of 610 Cathedral Parkway (aka 608-614 Cathedral Parkway) and part of the southern property line of 375 Riverside Drive (aka 371-375 Riverside Drive; 616-624 Cathedral Parkway), southerly along the eastern property line of 370 Riverside Drive (aka 317-327 West 109th Street) to the northern curbline of West 109th Street, westerly along the northern curbline of West 109th Street to a point on a line extending northerly from the eastern property line of 362 Riverside Drive (aka 362-366 Riverside Drive; 318 West 109th Street), southerly along said line and the eastern property line of 362 Riverside Drive (aka 362-366 Riverside Drive; 318 West 109th Street), westerly along the southern property line of 362 Riverside Drive (aka 362-366 Riverside Drive; 318 West 109th Street) to the point of beginning.

CATHEDRAL CHURCH OF ST. JOHN THE DIVINE AND THE CATHEDRAL CLOSE MANHATTAN CB - 9 20175271 HKM 20175271 HKM (N 170297 HKM)

The proposed designation by the Landmarks Preservation Commission [DL-495/LP-2585], pursuant to Section 3020 of the New York City Charter of the Cathedral Church of St. John the Divine and the Cathedral Close, located at 1047 Amsterdam Avenue, aka 1021-1061 Amsterdam Avenue, 419 West 110th Street (Cathedral Parkway), (Block 1865, Lots 1, 10, S8010), as an historic landmark.

WALDORF-ASTORIA HOTEL INTERIORS MANHATTAN CB - 5 20175310 HKM (N 170321 HKM)

The proposed designation by the Landmarks Preservation Commission [DL-496/LP-2591], pursuant to Section 3020 of the New York City Charter of the Waldorf-Astoria Hotel Interiors of the ground floor and first through third floors, located at 301 Park Avenue, aka 101-121 East $49^{\rm th}$ Street, 100-120 East $50^{\rm th}$ Street and 538-556Lexington Avenue (Block 1304, Lot 7501), as an historic landmark.

The Subcommittee on Planning, Dispositions and Concessions, will hold a public hearing on the following matters, in the Council Committee Room, 16th Floor, 250 Broadway, New York City, NY 10007, commencing at 1:00 P.M. on Tuesday, May 2, 2017:

CONCOURSE VILLAGE WEST

BRONX CB - 4

20175318 HAX

Application submitted by the New York City Department of Housing Preservation and Development, pursuant to Article XI of the Private Housing Finance Law for the approval of a new real property tax exemption for property, located at Block 2458, Lots 13, 35, and 49, Borough of the Bronx, Community District 4, Council District 17.

SOUTHEASTERN QUEENS VACANT HOMES CLUSTER 1, CD 21

QUEENS CB - 3 Application submitted by the New York City Department of Housing Preservation and Development, pursuant to Article 16 of the General Municipal Law for an amendment to a previously approved

urban development action area project, located at Block 1696, Lot 9, in Community District 3, Council District 21, Borough of Queens. SOUTHEASTERN QUEENS VACANT HOMES CLUSTER 2, CD 23

QUEENS CB - 13

20175320 HAQ

Application submitted by the New York City Department of Housing Preservation and Development, pursuant to Article 16 of the General Municipal Law for an amendment to a previously approved urban development action area project, located at Block 10573, Lot 43, in Community District 13, Council District 23, Borough of Queens.

SOUTHEASTERN QUEENS VACANT HOMES CLUSTER 3, CD 24

QUEENS CB - 8

20175321 HAQ

Application submitted by the New York City Department of Housing Preservation and Development, pursuant to Article 16 of the General Municipal Law for an amendment to a previously approved urban development action area project, located at Block 06856, Lot 59, in Community District 8, Council District 24, Borough of Queens.

SOUTHEASTERN QUEENS VACANT HOMES CLUSTER 4, CD 27

QUEENS CBs - 12 and 13

20175322 HAQ

Application submitted by the New York City Department of Housing Preservation and Development, pursuant to Article 16 of the General Municipal Law for an amendment to a previously approved General Municipal Law for an amendment to a previously approved urban development action area project, located at Block 11206, Lot 67, Block 11026, Lot 379, Block 11069, Lot 198, Block 11033, Lot 69, Block 12634, Lot 24, Block 12654, Lot 7, Block 12605, Lot 39, Block 12438, Lot 142, Block 12462, Lot 12, Block 12469, Lot 137, Block 12375, Lot 85, Block 12370, Lot 16, and Block 12368, Lot 53, in Community Districts 12 and 13, Council District 27, Borough of Queens.

SOUTHEASTERN QUEENS VACANT HOMES CLUSTER 5, CD 31

20175323 HAQ

QUEENS CBs - 12 and 13 Application submitted by the New York City Department of Housing Preservation and Development, pursuant to Article 16 of the General Municipal Law for an amendment to a previously approved urban development action area project, located at Block 15013, Lot 4, Block 12594, Lot 16, and Block 13086, Lot 57, in Community Districts 12 and 13, Council District 31, Borough of Queens.

DREAMYARD NEP/UNIVERSITY AVENUE **BRONX CB - 5** 20175324 HAX

Application submitted by the New York City Department of Housing Preservation and Development for approval of a new real property tax exemption, pursuant to Article XI of the Private Housing Finance Law for properties, located at Block 2861, Lot 11, Block 2867, Lot 58, Block 2868, Lot 127, Block 2876, Lot 170, Block 3196, Lot 10 and Block 3216, Lot 52, Borough of the Bronx, Community District 5, Council District 14.

DREAMYARD NEP/168TH STREET

BRONX CB - 4 20175325 HAX Application submitted by the New York City Department of Housing Preservation and Development for approval of a new real property tax exemption, pursuant to Article XI of the Private Housing Finance Law for properties, located at Block 2425, Lot 16, Block 2427, Lots 1 and 52, Block 2429, Lot 34, Block 2433, Lot 57, and Block 2439, Lot 22, Borough of the Bronx, Community District 4, Council District 16.

287 WEST 150TH STREET

MANHATTAN CB - 10 20175326 HAM Application submitted by the New York City Department of Housing Preservation and Development for the termination of a prior tax exemption and approval of a new real property tax exemption, pursuant to Article XI of the Private Housing Finance Law for property, located at Block 2036, Lot 10, Borough of Manhattan, Community District 10, Council District 9.

Accessibility questions: Land Use Division, (212) 482-5154, by: Friday, April 28, 2017, 4:30 P.M.

🏹 🔊 📾 🕐 🕼 oc 🔊 📟 🕐 💭 cc 🛄 🚥

🕶 a26-m2

CITY PLANNING COMMISSION

PUBLIC HEARINGS

NOTICE IS HEREBY GIVEN that resolutions have been adopted by the City Planning Commission, scheduling public hearings on the following matters to be held, at Spector Hall, 22 Reade Street, New York, NY, on Wednesday, May 10, 2017, at 10:00 A.M.

BOROUGH OF THE BRONX Nos. 1-6 BAYCHESTER SQUARE No. 1

CD 12

C170217 PPX **IN THE MATTER OF** an application submitted by the Department of Citywide Administrative Services (DCAS), pursuant to Section 197-c of New York City Charter, for the disposition of one City-Owned property, located on Block 4804, p/o Lot 100, pursuant to zoning.

No. 2

C 170218 ZMX

CD 12 IN THE MATTER OF an application submitted by Gun Hill Square, LLC pursuant to Sections 197-c and 201 of the New York City Charter for the amendment of the Zoning Map, Section No. 4a, changing from an M1-1 District to a C4-3 District property, bounded by East Gun Hill Road, a line 320 feet southeasterly of Allerton Avenue and its southwesterly prolongation, a line 490 feet southwesterly of Edson Avenue, a line 465 feet southeasterly of Allerton Avenue and its northeasterly prolongation, and Edson Avenue, as shown on a diagram (for illustrative purposes only) dated January 17, 2017.

No. 3

N 170219 ZRX

CD 12 IN THE MATTER OF an application submitted by Gun Hill Square LLC, pursuant to Section 201 of the New York City Charter, for an amendment of the Zoning Resolution of the City of New York, relating to Article VII, Chapter 4 (Special Permits by the City Planning Commission) and related sections to modify use regulations to allow a physical culture or health establishment and modifying Appendix F for the purpose of establishing a Mandatory Inclusionary Housing area.

Matter <u>underlined</u> is new, to be added; Matter struck out is to be deleted; Matter within # # is defined in Section 12-10;

* indicates where unchanged text appears in the Zoning Resolution

20175319 HAQ

ARTICLE VII

ADMINISTRATION

Chapter 4 Special Permits by the City Planning Commission

74-74

Large-Scale General Development

74-744

Modification of use regulations

#Use# modifications (a)

* * *

#Physical culture or health establishments# (4)

Within Community District 12 in the Borough of the Bronx, the Commission may, in conjunction with an application for a #largescale general development#, modify the provisions of Section 32-31 (By the Board of Standards and Appeals), and make Section 73-36 (Physical Culture or Health Establishments) inapplicable, to allow a#physical culture or health establishment#. Prior to obtaining a temporary certificate of occupancy from the Department of Buildings for any #building# containing a #physical culture or health establishment#, the applicant shall demonstrate to the satisfaction of the Commissioner of Buildings that a vibration and noise control plan has been established for such #building#.

Location of #commercial uses# (b)

APPENDIX F

* * *

Inclusionary Housing Designated Areas and Mandatory Inclusionary Housing Areas

* * *

Table of Inclusionary Housing Designated Areas and Mandatory Inclusionary Housing Areas by Zoning Map

Zoning Map	Community District	Maps of Inclusionary Housing Designated Areas	Maps of Mandatory Inclusionary Housing Areas
1d	Bronx CD 7	Map 1	
3b	Bronx CD 4	Map 1	
3c	Bronx CD 6	Maps 1 - 3	
3c	Bronx CD 7	Map 1	
3d	Bronx CD 3	Map 1	
3d	Bronx CD 6	Maps 2 - 5	
<u>4a</u>	Bronx CD 12		<u>Map 1</u>

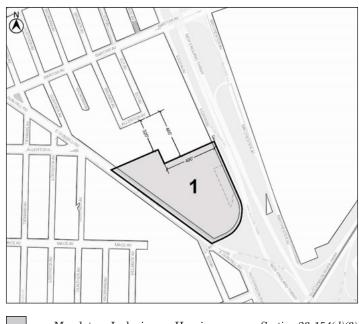
The Bronx

* * *

* * *

The Bronx Community District 12

In the C4-3 District (R6 residential equivalent) within the area shown on the following Map 1:



[PROPOSED MAP]

Mandatory Inclusionary Housing area see Section 23-154(d)(3) Area 1 - [date of adoption] MIH Program Option 2

Portion of Community District 12, The Bronx

*

No. 4

C 170221 ZSX

CD 12 IN THE MATTER OF an application submitted by Gun Hill Square, LLC, pursuant to Sections 197-c and 201 of the New York City Charter for the grant of special permit, pursuant to Section 74-743(a)(2) of the Zoning Resolution to modify the height and setback requirements of Section 23-64 (Basic Height and Setback Requirements) and the rear yard requirements of Sections 23-47 (Minimum Required Rear Yards) and 33-26 (Minimum Required Rear Yards), in connection with a proposed mixed-use development on a property, located at 1769-1771 East Gun Hill Road (Block 4804, part of Lot 100), in a C4-3* District, within a large-scale general development.

* Note: The site is proposed to be rezoned by changing an M1-1 District to a C4-3 District under a concurrent related application for a Zoning Map change (C 170218 ZMX).

Plans for this proposal are on file with the City Planning Commission and may be seen at 120 Broadway, 31st Floor, New York, NY 10271-0001.

No. 5

C 170222 ZSX

CD 12 IN THE MATTER OF an application submitted by Gun Hill Square, LLC, pursuant to Sections 197-c and 201 of the New York City Charter for the grant of a special permit, pursuant to Section 74-744(c) of the Zoning Resolution to modify the signage regulations of Section 32-641 (Total Surface Area of Signs), 32-642 (Non-Illuminated Signs), 32-644 (Illuminated or flashing signs in C4, C5-4, C6 or C7 Districts), 32-655 (Height of signs in all other Commercial Districts), 32-656 (Height of signs above roof) and 32-657 (Roof signs), in connection with a proposed mixed-use development on a property, located at 1769-1771 East Gun Hill Road (Block 4804, part of Lot 100), in a C4-3* District, within a large-scale general development.

Note: The site is proposed to be rezoned by changing an M1-1 District to a C4-3 District, under a concurrent related application for a Zoning Map change (C 170218 ZMX).

Plans for this proposal are on file with the City Planning Commission and may be seen at 120 Broadway, 31st Floor, New York, NY 10271-0001.

No. 6

C 170223 ZSX

CD 12 IN THE MATTER OF an application submitted by Gun Hill Square, LLC, pursuant to Sections 197-c and 201 of the New York City Charter for the grant of a special permit, pursuant to Section 74-531 of the Zoning Resolution to modify the requirements of:

- Section 36-12 (Maximum Size of Accessory Group Parking Facilities) to allow an accessory group parking facility with a maximum capacity of 1169 spaces; and
- 2Section 36-11 (General Provisions) to allow some of such offstreet parking spaces to be located on the roof of a building;

in connection with a proposed mixed-use development on a property; located at 1769-1771 East Gun Hill Road (Block 4804, part of Lot 100), in a C4-3* District, within a large-scale general development.

Note: The site is proposed to be rezoned by changing an M1-1 District to a C4-3 District under a concurrent related application for a Zoning Map change (C 170218 ZMX).

Plans for this proposal are on file with the City Planning Commission and may be seen at 120 Broadway, 31st Floor, New York, NY 10271-0001.

NOTICE

On Wednesday, May 10, 2017, at 10:00 A.M., in Spector Hall, located at 22 Reade Street in Lower Manhattan, a public hearing is being held by the City Planning Commission to receive comments related to a Draft Environmental Impact Statement (DEIS) concerning an application by Gun Hill Square, LLC, for approval of several discretionary actions including the disposition of City-Owned property (a surplus property leased to the Metropolitan Transportation Authority (MTA) comprising the southern 550,185 sf portion of Lot 100 on Block 4804), zoning map and text amendments, zoning special permits to establish a Large-Scale General Development (LSGD), and zoning special permits to allow a physical culture establishment within the context of the LSGD and to allow for an accessory group parking facility with more than the prescribed maximum number of parking spaces for a LSGD. Prior to the proposed disposition of City-Owned property to the applicant, approval is required from the MTA's Board for surrender of its leasehold interest in the subject property. These actions would facilitate the development of a mixeduse commercial and residential development consisting of a new pedestrian-oriented open-air urban shopping complex and a single residential building containing affordable senior housing for persons aged 55 and older on a currently vacant and underutilized City-Owned property (Block 4804, southern 550,185 sf portion of Lot 100), in the Baychester neighborhood of the Bronx, Community District 12. Written comments on the DEIS are requested and will be received and considered by the Office of the Deputy Mayor for Housing and Economic Development, the Lead Agency, until Monday, May 22, 2017, at 5:00 P.M.

This hearing is being held pursuant to the State Environmental Quality Review Act (SEQRA) and City Environmental Quality Review (CEQR), CEQR No. 14DME010X.

ð

NOTICE IS HEREBY GIVEN that resolutions have been adopted by the City Planning Commission, scheduling public hearings on the following matters to be held, at Spector Hall, 22 Reade Street, New York, NY, on Wednesday, May 10, 2017, at 10:00 A.M.

BOROUGH OF THE BRONX Nos. 1 & 2 WHITLOCK AND 165TH STREET REZONING No. 1

CD 2

N 170088 ZRX

CD 11

IN THE MATTER OF an application submitted by The Ader Group, LLC, pursuant to Section 201 of the New York City Charter, for an amendment of the Zoning Resolution of the City of New York, modifying Appendix F for the purpose of establishing a Mandatory Inclusionary Housing area.

Matter <u>underlined</u> is new, to be added; Matter struck out is to be deleted;

Matter within # # is defined in Section 12-10;

* indicates where unchanged text appears in the Zoning Resolution

*

*

APPENDIX F

Inclusionary Housing Designated Areas and Mandatory Inclusionary Housing Areas

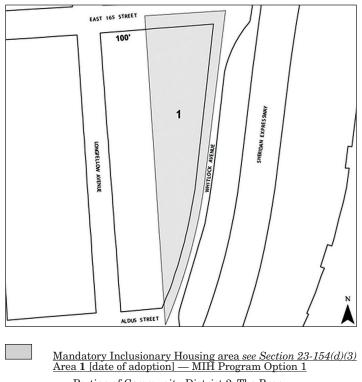
*

The Bronx

The Bronx Community District 2

In the R8A District within the area shown on the following Map 1: Map 1 - [date of adoption]

WEDNESDAY, APRIL 26, 2017



Portion of Community District 2, The Bronx

*

* * No. 2

C 170087 ZMX

CD 2 IN THE MATTER OF an application submitted by The Ader Group, LLC, pursuant to Sections 197-c and 201 of the New York City Charter for an amendment to the Zoning Map, Section No. 6c:

- changing from an M1-1 District to an R8A District, property bounded by East 165th Street, Whitlock Avenue, and a line 100 feet easterly of Longfellow Avenue; and
- establishing within the proposed R8A District, a C2-4 District, bounded by East 165th Street, Whitlock Avenue, and a line $100\,$ 2. feet easterly of Longfellow Avenue;

as shown on a diagram (for illustrative purposes only) dated January 30, 2017, and subject to the conditions of CEQR Declaration E-413.

BOROUGH OF MANHATTAN Nos. 3-6 ECF EAST 96TH STREET No. 3

C 170226 ZMM

IN THE MATTER OF an application submitted by the NYC Educational Construction Fund and AvalonBay Communities, Inc. pursuant to Sections 197-c and 201 of the New York City Charter for the amendment of the Zoning Map, Section No. 6b:

- changing from an R7-2 District to a C2-8 District, property bounded by Second Avenue, East $97^{\rm th}$ Street, a line 100 feet 1. easterly of Second Avenue, and a line midway between East 97th Street and East 96th Street;
- 2. changing from an R7-2 District to an R10 District, property bounded by a line 100 feet easterly of Second Avenue, East 97th Street, First Avenue, and a line midway between East 97th Street and East 96th Street;
- changing from an R10A District to a C2-8 District, property 3. bounded by Second Avenue, a line midway between East 97th Street and East 96th Street, a line 100 feet easterly of Second Avenue, and East 96th Street; and
- changing from an R10A District to an R10 District, property 4. bounded by a line 100 feet easterly of Second Avenue, a line midway between East $97^{\rm th}$ Street and East $96^{\rm th}$ Street, First Avenue, and East 96th Street;

as shown on a diagram (for illustrative purposes only) dated January 17, 2017.

No. 4

N 170227 ZRM

IN THE MATTER OF an application submitted by New York City Department of Housing Preservation and Development, pursuant

to Section 201 of the New York City Charter, for an amendment of the Zoning Resolution of the City of New York, modifying Article VII, Chapter 4 (Special Permits by the City Planning Commission) and modifying Appendix F for the purpose of establishing a Mandatory Inclusionary Housing area.

Matter <u>underlined</u> is new, to be added; Matter struck out is to be deleted;

Matter within # # is defined in Section 12-10; * indicates where unchanged text appears in the Zoning Resolution

ARTICLE VII **ADMINISTRATION**

Chapter 4

74-75

Special Permits by the City Planning Commission * *

Educational Construction Fund Projects

In R5, R6, R7, R8, R9 or R10 Districts, in C1 or C2 Districts mapped within such #Residence Districts#, or in C1-6, C1-7, C1-8, C1-9, C2-6, C2-7, C2-8, C4, C5, C6 or C7 Districts, for combined #school# and tresidences# including air rights over #schools# built on a #zoning lot# owned by the New York City Educational Construction Fund, the City Planning Commission may permit utilization of air rights; modify the requirements that open area be accessible to and usable by all bersons occupying a #dwelling unit# or #rooming unit# on the #zoning lot# in order to qualify as #open space#; permit ownership, control of access and maintenance of portions of the #open space# to be vested in the New York City Educational Construction Fund or City agency successor in title; permit modification of #yard# regulations and height and setback regulations; permit the distribution of #lot coverage# without regard for #zoning lot lines# for a #zoning lot# containing the Co-op Tech High School in Manhattan Community District 11; authorize the total #floor area#, #open space#, #dwelling units# or #rooming units# permitted by the applicable district regulations on such site to be distributed without regard for district boundaries; and authorize an increase of 25 percent in the number of #dwelling units# or #rooming units# permissible under the applicable district regulations. For the purposes of this Section, a #20ning lot# owned by the New York City Educational Construction Fund may also include a tract of land under single fee ownership or alternate ownership arrangements according to the #zoning lot# definition in Section 12-10, when such tract of land includes a parcel which was the site of a public school listed in the following table.

APPENDIX F **Inclusionary Housing Designated Areas and Mandatory Inclusionary Housing Areas**

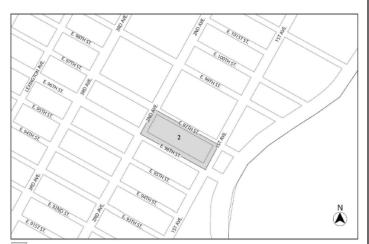
Manhattan

Manhattan Community District 11

In the R10 and C2-8 Districts within the areas shown on the following Map 2:

Map 2 - [date of adoption]

[PROPOSED MAP]





Portion of Community District 11, Borough of Manhattan *

*

No. 5

*

C 170228 ZSM

CD 11 IN THE MATTER OF an application submitted by the NYC Educational Construction Fund and AvalonBay Communities, Inc., pursuant to Section 197-c and 201 of the New York City Charter for the grant of a special permit, pursuant to Section 74-75* of the Zoning Resolution to modify the height and setback requirements of Sections 23-64 (Basic Height and Setback Requirements), 23-65 (Tower Regulations), 23-651 (Tower-On-A-Base) and 24-50 (Height and Setback Regulations), and to modify the requirements of Section 24-11 (Maximum Floor Area and Percentage of Lot Coverage), in connection with a proposed mixed-use development, on property bounded by East 97th Street, First Avenue, East 96th Street and Second Avenue (Block 1668, Lot 1), in R10** and C2-8** Districts.

- Note: A zoning text amendment is proposed to modify Section 74-75 of the Zoning Resolution under a concurrent related application N 170227 ZRM.
- Note: The site is proposed to be rezoned by changing R7-2 and R10A Districts to R10 and C2-8 Districts, under a concurrent related application for a Zoning Map change (C 170226 ZMM).

Plans for this proposal are on file with the City Planning Commission and may be seen at 120 Broadway, 31^{st} Floor, New York, NY 10271-0001.

No. 6

C 170229 ZSM

IN THE MATTER OF an application submitted by the NYC Educational Construction Fund and AvalonBay Communities, Inc., pursuant to Sections 197-c and 201 of the New York City Charter for the grant of a special permit, pursuant to Section 74-533 of the Zoning Resolution to waive all required accessory off-street parking spaces for dwelling units in a development within a Transit Zone, that includes at least 20 percent of all dwelling units as income-restricted housing units, in connection with a proposed mixed-use development, on property, bounded by East 97th Street, First Avenue, East 96th Street and Second Avenue (Block 1668, Lot 1), in R10^{**} and C2-8^{**} Districts.

Note: The site is proposed to be rezoned by changing R7-2 and R10A application for a Zoning Map change (C 170226 ZMM).

Plans for this proposal are on file with the City Planning Commission and may be seen at 120 Broadway, 31^{st} Floor, New York, NY 10271-0001.

On Wednesday, May 10, 2017, at 10:00 A.M., in Spector Hall, located at 22 Reade Street in Lower Manhattan, a public hearing is being held by the City Planning Commission to receive comments related to a Draft Environmental Impact Statement (DEIS) concerning an application by the New York City Educational Construction Fund (ECF) together with AvalonBay Communities, for approval of several discretionary actions including, zoning map and text amendments, and special permits to develop an Educational Construction Fund Project. These actions will facilitate the construction of three new High Schools, permanent affordable housing, local retail services and the reconstruction of a jointly-operated playground on a currently underutilized City-Owned property comprising an entire city block (Block 1668, Lot 1), generally bounded by East 96th Street, Second Avenue, East 97th Street and First Avenue, in the East Harlem neighborhood of Manhattan, Community District 11. Written comments on the DEIS are requested and will be received and considered by ECF, the Lead Agency, until Monday, May 22, 2017.

This hearing is being held pursuant to the State Environmental Quality Review Act (SEQRA) and City Environmental Quality Review (CEQR), CEQR No. 16ECF001M.



CD 1 IN THE MATTER OF an application submitted by Lightstone Acquisitions X, LLC pursuant to Section 201 of the New York City Charter, for an amendment of the Zoning Resolution of the City of New York, concerning Article IX, Chapter 1 (Špecial Lower Manhattan District) relating to regulations allowing a floor area bonus for public plazas.

Matter <u>underlined</u> is new, to be added;

Matter struck out is to be deleted;

Matter within # # is defined in Section 12-10;

indicates where unchanged text appears in the Zoning Resolution ARTICLE III

COMMERCIAL DISTRICT REGULATIONS

Chapter 7 **Special Urban Design Regulations**

37-713

Locational restrictions

No #public plaza#, or portion thereof, shall be located within 175 feet of an existing #publicly accessible open area# or #public park# as measured along the #street line# on which the existing amenity fronts if the #public plaza# is to be located on the same side of the #street#, or as measured along the directly opposite #street line# if the #public plaza# is to be located on the other side of the #street#. Such distance shall include the width of any #street# that intersects the #street# on which the amenity fronts. However, such location restriction may be waived if the #public plaza# is located directly across the #street# from the existing #publicly accessible open area# or #public park# and if the Chairperson of the City Planning Commission finds that the location of the #rublic algor# at each location would areate or contribute to a of the #public plaza# at such location would create or contribute to a pedestrian circulation network connecting the two or more open areas.

Additional provisions regarding the location of a #public plaza# are set forth in the #Special Midtown District#, the #Special Lower Manhattan District#, and the #Special Downtown Brooklyn District#.

*

*

*

*

ARTICLE IX SPECIAL PURPOSE DISTRICTS Chapter 1

Special Lower Manhattan District

91-24

Floor Area Bonus for Public Plazas

The maximum permitted #floor area# on a #zoning lot# may be increased, in accordance with the following regulations, where a #public plaza# is provided that meets the requirements of Section 37-70 (PUBLIC PLAZAS):

- A #floor area# bonus for a #public plaza# shall not only be (a) permitted for any <u>a</u> #development# or #enlargement# that is located within:
 - outside the Historic and Commercial Core; (1)
 - (2)outside the South Street Seaport Subdistrict; or
 - beyond 50 feet of a #street line# of a designated #street#, (3)except in C6-4 Districts, on which:
 - retail continuity is required, pursuant to Section 91-41 (Regulations for Designated Retail Streets); or (i)
 - (ii) #street wall# continuity is required, pursuant to the regulations for Type 1 or Type 2A #street walls# pursuant to Section 91-31 (Street Wall Regulations).
- Within a C6-4 District, paragraph (a)(3) of this Section shall not apply to the location of a #development# or #enlargement#; however, a #floor area# bonus for a #public plaza# shall be permitted, provided that such #public plaza# is located beyond 50 feet of the designated #streets# referenced in paragraph (a) (b) (3) of this Section.
- For each square foot of a #public plaza#, the basic maximum #floor area# permitted by Section 91-22 (Floor Area Increase (b)(c) Regulations) may be increased, in C6-4 Districts, by six square feet, to a maximum #floor area# ratio of 12.0 and, in C5-3, C5-5 and C6-9 Districts, by ten square feet, to a maximum #floor area# ratio of 18.0.
- (c)(d) When a #public plaza# that meets the requirements for a #floor area# bonus is located on a #zoning lot# divided by a district boundary, the bonusable #floor area# may be credited to either portion of the #zoning lot#, notwithstanding the location of the #zoning lot#. The amount of bonusable #floor area# permitted on either portion of the #zoning lot# shall not exceed the maximum amount of #floor area# permitted on such portion if it were a separate #zoning lot# subject to all other provisions of Article VII, Chapter 7.

*

*

YVETTE V. GRUEL, Calendar Officer City Planning Commission 120 Broadway, 31st Floor, New York, NY 10271 Telephone (212) 720-3370

ð

CD 5

NOTICE IS HEREBY GIVEN that resolutions have been adopted by the City Planning Commission, scheduling public hearings on the following matters to be held at Spector Hall, 22 Reade Street, New York, NY, on Wednesday, April 26, 2017, at 10:00 A.M.

BOROUGH OF QUEENS Nos. 1 & 2 74-04 NORTHERN BOULEVARD REZONING No. 1

C 170162 ZMQ

CD 3 IN THE MATTER OF an application submitted by H&M, LLC pursuant to Sections 197-c, and 201 of the New York City Charter for an amendment of the Zoning Map, Section No. 9d, changing from a C8-1 District to a C4-3 District property bounded by Northern Boulevard, 75th Street, a line 100 feet southerly of Northern Boulevard, and 74th Street, as shown on a diagram (for illustrative purposes only) dated January 3, 2017.

No. 2

N 170163 ZRQ

CD 3 IN THE MATTER OF an application submitted by H&M, LLC, pursuant to Section 201 of the New York City Charter, for an amendment of the Zoning Resolution of the City of New York, modifying Appendix F for the purpose of establishing a Mandatory Inclusionary Housing area.

Matter <u>underlined</u> is new, to be added;

Matter struck out is to be deleted; Matter within # # is defined in Section 12-10;

* * * indicates where unchanged text appears in the Zoning Resolution. APPENDIX F

Inclusionary Housing Designated Areas and Mandatory **Inclusionary Housing Areas** * * *

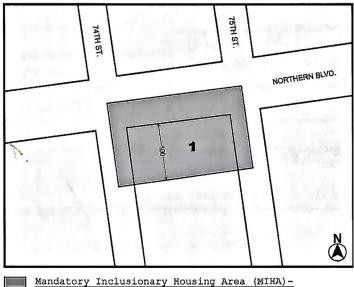
Queens

Queens Community District 3

In the C4-3 District (R6 equivalent) within the area shown on the following Map 1:

Map 1. [date of adoption]

[PROPOSED MAP]



see Section 23-154(d)(3)

1 Area 1 - [date of adoption] - MIH Program Option 1 and Option 2

> Portion of Community District 3, Queens * * *

> > **BOROUGH OF MANHATTAN**

No. 3 242 WEST 53RD STREET PARKING GARAGE C 170112 ZMM

IN THE MATTER OF an application submitted by Roseland Development Associates LLC pursuant to Sections 197-c and 201 of the New York City Charter for the grant of a special permit pursuant to Section 13-45 (Special Permits for Additional Parking Spaces) and Section 13-451 (Additional parking spaces for residential growth) of the Zoning Resolution to allow an attended public parking garage with a maximum capacity of 184 spaces on portions of the ground floor, cellar, and subcellar levels of a proposed mixed-use building on property, located at 242 West 53rd Street (Block 1024, Lots 52 and 7), in C6-5 and C6-7 Districts, within the Special Midtown District (Theater Subdistrict).

Plans for this proposal are on file with the City Planning Commission

and may be seen at 120 Broadway, 31st Floor, New York, NY 10271.

No. 4 SECTION 93-122 TEXT AMENDMENT

N 170251 ZRM **CD 4** IN THE MATTER OF an application submitted by 517 West 35th LLC, pursuant to Section 201 of the New York City Charter, for an amendment of the Zoning Resolution of the City of New York, modifying Article IX, Chapter 3 (Special Hudson Yards District).

Matter <u>underlined</u> is new, to be added; Matter struck out is to be deleted; Matter within # # is defined in Section 12-10; indicates where unchanged text appears in the Zoning Resolution

ARTICLE IX

SPECIAL PURPOSE DISTRICTS

Chapter 3 Special Hudson Yards District * * *

93-10 USE REGULATIONS

93-122

Certification for residential use in Subdistricts A, B and E

Within the Large-Scale Plan Subdistrict A, Subareas B1 and B2 of the Farley Corridor Subdistrict B, and the South of Port Authority Subdistrict E, #residential use# shall be permitted only upon certification of the Chairperson of the City Planning Commission that the #zoning lot# on which such #residential use# is located contains the minimum amount of #commercial floor area# required before #residential use# is allowed, as specified in Section 93-21 (Floor Area Regulations in the Large-Scale Plan Subdistrict A) or 93-22 (Floor Area Regulations in Subdistricts B, C, D, E and F), as applicable, and that for #zoning lots# in Subareas A2 through A5 of the Large-Scale Plan Subdistrict A, a certification pursuant to Section 93-34 (Distribution of Floor Area in the Large-Scale Plan Subdistrict A) has been made.

However, special regulations shall apply to #zoning lots# with phased development, as follows:

- (a) Except as provided in Paragraph (c) of this Section, for For #zoning lots# with less than 69,000 square feet of #lot area#, the Chairperson shall allow for phased development, upon certification that a plan has been submitted whereby the ratio of #commercial floor area# to #residential floor area#, in buildings in each phase, is no smaller than the ratio of the minimum amount of #commercial floor area# required on the #zoning lot# before #residential use# is allowed, to the maximum #residential floor area# permitted on the #zoning lot# as specified in Section 93-21 or 93-22, as applicable, and;
- For #zoning lots# with at least 69,000 square feet of #lot area#, (b) the Chairperson shall allow for one or more #buildings# containing #residences# to be #developed# or #enlarged# without the minimum amount of #commercial floor area# required before #residential use# is allowed, as specified in Section 93-21 or 93-22, as applicable, upon certification that a plan has been submitted whereby one or more regularly-shaped portions of the #zoning lot# with a minimum area of 50,000 square feet are reserved for future development of not more than two million square feet of #commercial floor area# on each such portion, and that, upon full development of such #zoning lot#, the ratio of #commercial floor area# to #residential floor area# shall be no smaller than the ratio of the minimum amount of #commercial floor area# required on the #zoning lot# before #residential use# is allowed, to the maximum #residential floor area# permitted on the #zoning lot#, as specified in Section 93-21 or 93-22, as applicable.; and
- For #zoning lots# with at least 55,000 square feet but less than (c)69,000 square feet of #lot area# within Subarea A3 of the Large Scale Subdistrict A, the Chairperson shall allow for one or more #buildings# containing #residences# to be #developed# or #enlarged# without the minimum amount of #commercial floor area# required before #residential use# is allowed, as specified in Paragraph (a) of Section 93-21, upon certification that a plan has been submitted whereby one or more regularly shaped portions of the #zoning lot# with a minimum area of 35,000 square feet are reserved for future development, and that, upon full development of such #zoning lot#, the ratio of #commercial floor area# to #residential floor area# shall be no smaller than the ratio of the minimum amount of #commercial floor area# required on the #zoning lot# before #residential use# is allowed, to the maximum #residential floor area# permitted on the #zoning lot#, as specified in Section 93-21.

All #developments# or #enlargements# so certified shall be permitted only in accordance with the provisions of this Chapter.

* * *

Nos. 5, 6 & 7 GREATER EAST MIDTOWN No. 5

2419

C 170187 ZMM

CD 6 IN THE MATTER OF an application submitted by NYC Department of City Planning pursuant to Section 197-c and 201 of the New York City Charter for the amendment of the Zoning Map, Section No. 8d:

- changing from a C5-2 District to a C5-3 District property, bounded 1. by East 43rd Street, Second Avenue, East Forty-Second Street, and a line 200 feet easterly of the Third Avenue; and
- establishing a Special Midtown District (MiD), bounded by East 43^{rd} Street, Second Avenue, East Forty-Second Street, and a line 200 feet easterly of the Third Avenue, as shown on a diagram (for 2. illustrative purposes only) dated January 3, 2017.

No. 6

N 170186 ZRM

CD 5, 6, 8 N 170186 ZRM IN THE MATTER OF an application submitted by the Department of City Planning pursuant to Section 201 of the New York City Charter, for an amendment to Article VIII, Chapter 1 (Special Midtown District) of the Zoning Resolution of the City of New York, concerning the establishment of the East Midtown Subdistrict.

Matter <u>underlined</u> is new, to be added; Matter struck out is to be deleted;

Matter within # # is defined in Section 12-10 or 81-613:

indicates where unchanged text appears in the Zoning Resolution Table of Contents - Special Midtown District

* * *

SPECIAL REGULATIONS FOR THE GRAND CENTRAL SUBDISTRICT
General Provisions 81-61 Special Bulk and Urban Design Requirements 81-62 Transfer of Development Rights from Landmark Sites 81-63
SPECIAL REGULATIONS FOR THE EAST MIDTOWN SUBDISTRICT
General Provisions
Special Use Provisions Sites
Special Floor Area Provisions for the Vanderbilt Corridor
Subarea
Subarea 81-63 Special Floor Area Provisions for Qualifying Sites 81-64
Special Floor Area Provisions for All Other Sites
Special Height and Setback Requirements
Special Mandatory District Plan Element Requirements
Additional Provisions for Qualifying Sites

* * *

Chapter 1 **Special Midtown District** 81-00

GENERAL PURPOSES

The "Special Midtown District" established in this Resolution is designed to promote and protect public health, safety and general welfare. These general goals include, among others, the following specific purposes:

- to strengthen the business core of Midtown Manhattan by (a) improving the working and living environments;
- (b) to stabilize development in Midtown Manhattan and provide direction and incentives for further growth where appropriate;
- to control the impact of buildings on the access of light and air to (c) the streets and avenues of Midtown;
- (d) to link future Midtown growth and development to improved pedestrian circulation, improved pedestrian access to rapid transit facilities, and avoidance of conflicts with vehicular traffic;
- to preserve the historic architectural character of development (e) along certain streets and avenues and the pedestrian orientation of ground floor uses, and thus safeguard the quality that makes Midtown vital;
- (f) to continue the historic pattern of relatively low building bulk in midblock locations compared to avenue frontages;
- to improve the quality of new development in Midtown by (g) fostering the provision of specified public amenities in appropriate locations;
- (h) to preserve, protect and enhance the character of the Theater Subdistrict as the location of the world's foremost concentration of legitimate theaters and an area of diverse uses of a primarily entertainment and entertainment-related nature;
- (i) to strengthen and enhance the character of the Eighth Avenue

Corridor and its relationship with the rest of the Theater Subdistrict and with the Special Clinton District;

- (j) to create and provide a transition between the Theater Subdistrict and the lower-scale Clinton community to the west;
- (k) to preserve, protect and enhance the scale and character of Times Square, the heart of New York City's entertainment district, and the Core of the Theater Subdistrict, which are characterized by a unique combination of building scale, large illuminated signs and entertainment and entertainment-related uses;
- (l) to preserve, protect and enhance the character of Fifth Avenue as the showcase of New York and national retail shopping;
- (m) to preserve the midblock area north of the Museum of Modern Art for its special contribution to the historic continuity, function and ambience of Midtown;
- (n) to protect and strengthen the economic vitality and competitiveness of the <u>East Midtown</u> Grand Central Subdistrict by facilitating the development of exceptional and sustainable buildings within the Vanderbilt Corridor and enabling improvements to the pedestrian and mass transit circulation network;
- to ensure that development within the <u>Vanderbilt Corridor East</u> <u>Midtown Subdistrict</u> occurs on sites that meet sound site planning criteria and therefore can accommodate additional density as appropriate;
- (p) to protect and strengthen the role of landmark buildings as important features of the East Midtown Subdistrict;
- (q)(p) to protect and enhance the role of Grand Central Terminal as a major transportation hub within the City, to expand and enhance the pedestrian and mass transit circulation network connecting Grand Central Terminal to surrounding development, to minimize pedestrian congestion and to protect the surrounding area's special character;
- (<u>r</u>)(q) to expand the retail, entertainment and commercial character of the area around Pennsylvania Station and to enhance its role as a major transportation hub in the City;
- (s)(r) to provide freedom of architectural design within limits established to assure adequate access of light and air to the street, and thus to encourage more attractive and economic building forms without the need for special development permissions or "negotiated zoning"; and
- $\underline{(t)}$ (s) to promote the most desirable use of land and building development in accordance with the District Plan for Midtown and thus conserve the value of land and buildings and thereby protect the City's tax revenues.

81-01 Definitions

For purposes of this Chapter, matter in italics is defined in Sections 12-10, 81-261<u>.or</u>-81-271 or Section 81-613 (Definitions).

* * *

81-03

District Plan

The regulations of this Chapter are designed to implement the #Special Midtown District# Plan.

The District Plan includes the following four three maps:

- Map 1 Special Midtown District and Subdistricts
- Map 2 Retail and Street Wall Continuity
- Map 3 Subway Station and Rail Mass Transit Facility Improvement Areas
- <u>Map 4</u> East Midtown Subdistrict and Subareas

The maps are located in Appendix A of this Chapter and are hereby incorporated and made a part of this Resolution. They are incorporated for the purpose of specifying locations where special regulations and requirements set forth in the text of this Chapter apply.

81-04

Subdistricts and Subareas

In order to carry out the purposes and provisions of this Chapter, five special Subdistricts are established within the #Special Midtown District#. In each of these Subdistricts certain special regulations apply which do not apply in the remainder of the #Special Midtown District#. The Subdistricts are outlined on Map 1 (Special Midtown District and Subdistricts) in Appendix A.

The Subdistricts, together with the Sections of this Chapter specially applying to each, are as follows:

Subdistricts	Sections HavingSpecial Application
Penn Center Subdistrict	81-50
<u>East Midtown-Grand Central</u> Subdistrict	81-60
Theater Subdistrict	81-70
Fifth Avenue Subdistrict	81-80
Preservation Subdistrict	81-90

The Subdistricts are also subject to all other regulations of the #Special Midtown District# and, where applicable pursuant to Section 81-023, the #Special Clinton District# and the underlying districts, except as otherwise specifically provided in the Subdistrict regulations themselves.

Within the East Midtown Subdistrict, certain special regulations apply to Subareas, which do not apply within the remainder of the Subdistrict. Such Subareas are established, as follows:

Grand Central Transit Improvement Zone Subarea

Park Avenue Subarea

Other Transit Improvement Zone Subarea

Southern Subarea

Northern Subarea

Vanderbilt Corridor Subarea

<u>The combination of the Vanderbilt Corridor Subarea, the Grand</u> <u>Central Transit Improvement Zone Subarea and the portions of the</u> <u>Other Transit Improvement Zone Subarea south of East 48th Street,</u> <u>are hereinafter referred to as the Grand Central Core Area.</u>

These Subareas, as well as the boundary of the Grand Central Core Area, are shown on Map 4 (East Midtown Subdistrict and Subareas) in Appendix A of this Chapter.

Modification of provisions for minimum base height and street wall location in Historic Districts

Within the Special Midtown District, for any #zoning lot# located in a Historic District designated by the Landmarks Preservation Commission, any applicable provisions relating to minimum base height and #street wall# location requirements as modified in Sections 81-43 (Street Wall Continuity Along Designated Streets), <u>81-671 (Special street wall requirements)</u> 81-621 (Special street wall requirements) pertaining to the <u>East Midtown Grand Central</u> Subdistrict, 81-75 (Special Street Wall and Setback Requirements) pertaining to the Theater Subdistrict, 81-83 (Special Street Wall Requirements) pertaining to the Fifth Avenue Subdistrict, and 81-90 (SPECIAL REGULATIONS FOR PRESERVATION SUBDISTRICT) pertaining to mandatory #street walls# may be modified pursuant to Sections 23-633 (Street wall location and height and setback regulations in certain districts) and 35-24 (Special Street Wall Location and Height and Setback Regulations in Certain Districts).

* * *

81-10 USE REGULATIONS

81-11

81-067

Modifications of Use Regulations in Subdistricts

The #use# regulations of the underlying districts are modified in <u>the</u> <u>East Midtown Subdistrict in accordance with the provisions of Section</u> <u>81-62 (Special Use Provisions), inclusive, are modified in</u> the Theater Subdistrict in accordance with the provisions of Sections 81-72 (Use Regulations Modified) and 81-73 (Special Sign and Frontage Regulations) and are modified in the Fifth Avenue Subdistrict in accordance with the provisions of Section 81-82 (Special Regulations on Permitted and Required Uses).

* * *

81-20 BULK REGULATIONS 81-21

Floor Area Ratio Regulations

The #floor area ratio# regulations of the underlying districts are modified in accordance with the provisions of this Section or Section 81-241 (Maximum floor area ratios for a residential building or the residential portion of a mixed building). <u>However, the provisions of this</u> <u>Section, inclusive, shall not apply to #non-residential buildings# or</u> #mixed buildings# in the East Midtown Subdistrict, where the special

Maximum floor area ratio for non-residential or mixed buildings

- (a) For #non-residential buildings# or #mixed buildings#, the basic maximum #floor area ratios# of the underlying districts shall apply as set forth in this Section.
- (b) In the #Special Midtown District#, the basic maximum #floor area ratio# on any #zoning lot# may be increased by bonuses or other #floor area# allowances only in accordance with the provisions of this Chapter, and the maximum #floor area ratio# with such additional #floor area# allowances shall in no event exceed the amount set forth for each underlying district in the following table:

MAXIMUM FLOOR AREA ALLOWANCES FOR SPECIFIED FEATURES

AND MAXIMUM FLOOR AREA RATIOS BY DISTRICTS

[REMOVE GRAND CENTRAL SUBDISTRICT FROM CHART. PROVISIONS REPLACED BY THOSE IN SECTION 81-60]

Means for Achieving	Maximum #Floor Area Ratio# (FAR)						
Permit- Outsi		de the G i strict	rand Cer	Grand Central Subdistrict			
a #Zoning Lot#	C5P	C6-4 C6-5 M1-6	C5-2.5 C6-4.5 C6-5.5 C6- 6.5	C6-7T	C5-3 C6-6 C6-7	C5-2.5	C5-3 C6-6
A. Basic	Maxin	num FAF	ł				
	8.0	10.0	12.0	14.0	15.0	12.0	15.0
Maximum Incentives)					ces:(Dis	strict-wide	
		$1.0^{1,2}$	1.01,3		1.02		
Maximum '	Total F	AR with	As-of-Rig	ght Incent	ives		
	8.0	11.0 ^{1,2,<u>7</u>8}	$13.0^{1,3}$	14.0	16.0	12.0	15.0
Maximum Incentives)							ide
		2.0 ^{1,<u>6</u>7}	2.4^{1}		3.0	2.4	3.0
Maximum '	Total F	AR with	District-	wide and .	As-of-R	light Incen	tives
	8.0	12.0	14.4	14.0	18.0	14.4	18.0
	r Subdi					nces in Per ovement (S	
		2.0			3.0		
		tal FAR istrict In		of-Right, I	District	-wide and	Penn
		12.0			18.0		
H. Maxin Subdis		s-of-Righ	t #Floor A	Area# Allo	wances	s in Theate	er
Develo	opment	rights (l	FAR) of a	"granting	g site" (Section 81	-744)
		10.0	12.0	14.0	15.0		
from "	Maximum amount of transferable development rights (FAR) from "granting sites" that may be utilized on a "receiving site" (Section 81-744(a))					AR) site"	
		2.0	2.4	2.8	3.0		
Inclus	ionary	Housing	(Section	s 23-90 ar	d 81-2	2)	
		2.0^{4}					
I. Maxin in The	num To ater Sı	tal FAR ubdistric	with As-o t	of-Right #	Floor A	rea# Allow	vances
		12.0	14.4	16.8	18.0		
J. Maxin Avenu	J. Maximum #Floor Area# Allowances by Authorization in Eighth Avenue Corridor (Section 81-744(b))						

			2.4					
K.	Maxin Autho			with As-	of-Right a	nd Thea	ter Subdi	strict
			14.4	14.4	16.8	18.0		
L.	Maxin Subdis		Special Pe	rmit #Flo	or Area# .	Allowan	ces in The	eater
Re	habilitat	tion of	f"listed th	neaters" (S	Section 81	-745)		
			4.4	2.4	2.8	3.0		
M.			otal FAR ight Incer		ater Subd	listrict, I	District-w	ide
		8.0	14.4	14.4	16.8	18.0		
N.	Maxin	num F	FAR of Lo	ts Involvi	ng Landr	arks:		
			AR of a lo 711 or as		ning non-b	onusabl	e landma	rk
		8.0	10.0	12.0	14.0	15.0	12.0	15.0
			nt rights (ection 74-		landmar	k lot for	transfer	
		8.0	10.0	13.0^{5}	14.0	16.0	12.0	15.0
					able devel at may be			AR)
	(a) —a	n "adj	acent lot"	'(Section	74-79)			
		1.6	2.0	2.4	No Limit	No Limit	2.4	No Limi
	(b) a	"rece	i ving lot"	(Section 8	31-634)			
							1.0	1.0
	(c) a	"rece	i ving lot"	(Section 8	31-635)			
							9.6	6.6
	(d) a 81-63		iving lot"	located ir	i the Vand	lerbilt C	orridor (S	ection
								15.0
0.					ances by S ment Bon			
								15.0
<u>O.</u>	Rights	s from	Landma	rk #Zonin	with Tran g Lot#, Tl tives and	neater S	ubdistrict	5
		0.0	14.4	14.4	No	No	01.0	No ⁶ -
		9.6	14.4	14.4	Limit	Limit	21.6	Limi
2	Subdist Not ava	rict C ailable	ore within tl	he Eighth	ocated wh Avenue (Corridor		
					a #wide s tion of the			
	located	withi	n the #Sp	ecial Clir	ton Distr	ict#		
	12.0 in Core	portic	on of C6-5	.5 Distric	t within t	he Theat	er Subdi	strict
	635 in t a #zonii	he Gr ng lot	and Cent # located	ral Subdi within th	ving lot" p strict, and e Vandert Grand Ce	l limited silt Corri	to 30.0 F dor, purs	AR or
_7-	Not ava Avenue			side of Ei	ghth Aver	ue with	in the Eig	ghth
8	Avenue	and f	rontage o	n West 34	#block# fr 4 th Street, oonus for j	pursuan	t to Secti	on

Special provisions for transfer of development rights from

The provisions of Section 74-79 (Transfer of Development Rights from

amenities)

landmark sites

81-212

Landmark Sites) shall apply in the #Special Midtown District#, subject to the modification set forth in this Section and Sections 81-254, 81-266 and 81-277 pertaining to special permits for height and setback modifications, Section 81-747 (Transfer of development rights from landmark theaters) and Section 81-85 (Transfer of Development Rights from Landmark Sites).

The provisions of Section 74-79 pertaining to the meaning of the term "adjacent lot" in the case of lots, located in C5-3, C5-5, C6-6, C6-7 or C6-9 Districts are modified to apply in the #Special Midtown District# where the "adjacent lot" is in a C5-3, C6-6, C6-7, C6-5.5, C6-6.5 or C6-7T District.

The provisions of Paragraph (c) of Section 74-792 as applied in the #Special Midtown District# shall be subject to the restrictions set forth in the table in Section 81-211 on the development rights (FAR) of a landmark "granting lot" for transfer purposes.

Wherever there is an inconsistency between any provision in Section 74-79 and the table in Section 81-211, the table in Section 81-211 shall apply.

[EXISTING TEXT MOVED TO SECTION 81-63]

Within the Grand Central Subdistrict, any transfer of development rights from a landmark site may be made pursuant to either Section 74-79, or Section 81-63 (Transfer of Development Rights from Landmark Sites), but not both.

For #developments# or #enlargements# in C5-3, C6-6, C6-7 and C6-7T Districts, the City Planning Commission may also modify or waive the requirements of Section 23-86 (Minimum Distance Between Legally Required Windows and Walls or Lot Lines) and requirements governing the minimum dimensions of a #court#, where:

- the required minimum distance as set forth in Section 23-86 is (a)provided between the #legally required windows# in the Hevelopment# or #enlargement# and a wall or #lot line# on an adjacent #zoning lot# occupied by the landmark; and
- such required minimum distance is provided by a light and air (b) easement on the #zoning lot# occupied by the landmark #building Department of City Planning and recorded in the County Clerk's office of the county in which such tracts of land are located.

For #developments# or #enlargements#, on #zoning lots# located in C5-3, C6-6, C6-7 and C6-7T Districts and with frontage on #streets# on which curb cuts are restricted, pursuant to Section 81-44, the Commission may also modify or waive the number of loading berths required pursuant to Section 36-62. In granting such special permit, the Commission shall find that:

- a loading berth permitted by Commission authorization, pursuant (1)to Section 81-44, would have an adverse impact on the landmark #building or other structure# that is the subject of the special permit:
- because of existing #buildings# on the #zoning lot#, there is no (2)other feasible location for the required loading berths; and
- the modification or waiver will not create or contribute to serious (3)traffic congestion or unduly inhibit vehicular and pedestrian movement. For #developments# or #enlargements#, on #zoning lots# located in C5-3, C6-6, C6-7 and C6-7T Districts, the Commission may also modify the dimensions and minimum clear height required for pedestrian circulation space, pursuant to Sections 37-50 and 81-45. In granting such special permit, the Commission shall find that the modification will result in a distribution of #bulk# and arrangement of #uses# on the #zoning lot# that relate more harmoniously with the landmark #building or other structure# that is the subject of the special permit.

81-214 Special provisions within the Vanderbilt Corridor in the Grand Central Subdistrict

* * *

[EXISTING TEXT MOVED TO SECTION 81-63]

For #developments# or #enlargements# on #zoning lots# located within the Vanderbilt Corridor, as shown on Map 1 (Special Midtown District and Subdistricts) of Appendix A of this Chapter, additional #floor area# may be permitted by the City Planning Commission pursuant to Section 81-635 (Transfer of development rights by special permit) or Section 81-64 (Special Permit for Grand Central Public Realm Improvement Bonus), or any combination thereof, up to the maximum permitted #floor area# set forth in the table in Section 81-211 (Maximum floor area ratio for non-residential or mixed buildings), respectively. In no event shall the total #floor area ratio# of the #zoning lot# resulting from such proposed #development# or #enlargement# exceed 30.0.

* * *

Floor Area Bonus for Public Plazas

81-23

Within the #Special Midtown District#, for each square foot of #public plaza# provided on a #zoning lot#, the basic maximum #floor area# permitted on that #zoning lot under the provisions of Section 81-211 (Maximum floor area ratio for non-residential or mixed buildings) may be increased by six square feet, provided that in no case shall such bonus #floor area# exceed a #floor area ratio# of 1.0.

This Section shall be applicable in all underlying districts throughout the #Special Midtown District#, except that there shall be no #floor area# bonus for a #public plaza# that is:

- on #zoning lots# in the C5P District within the Preservation (a) Subdistrict;
- within 50 feet of a #street line# of a designated #street# on which (b) retail or #street wall# continuity is required, pursuant to Sections 81-42 (Retail Continuity Along Designated Streets) or 81-43 (Street Wall Continuity Along Designated Streets);
- (c) on a #zoning lot#, any portion of which is within the Theater Subdistrict Core, as defined in Section 81-71 (General Provisions); and
- (d) on #zoning lots#, any portion of which is in the Grand Central Core Area, as shown on Map 4 (East Midtown Subdistrict and Subareas) in Appendix A of this Chapter, or on #qualifying sites#, as defined in Section 81-613, in any other subarea of the East Midtown Subdistrict the Grand Central Subdistrict.

All #public plazas# provided within the #Special Midtown District# shall comply with the requirements for #public plazas# set forth in Section 37-70, inclusive.

A major portion of a #public plaza# may overlap with a sidewalk widening which may be provided to fulfill the minimum pedestrian circulation space requirements set forth in Section 81-45 (Pedestrian Circulation Space), provided that the overlapping portion of the #public plaza# also conforms to the design standards of Section 37-50 (REQUIREMENTS FOR PEDESTRIAN CIRCULATION SPACE) for a sidewalk widening. Such sidewalk widening may be included in the major portion of a #public plaza# for purposes of calculating the proportional restrictions set forth in Section 37-715.

81-24

Floor Area, Lot Coverage and Building Spacing Regulations for **Residential Uses**

Maximum floor area ratios for a residential building or the residential portion of a mixed building * * *

81-25

General Provisions Relating to Height and Setback of Buildings * * *

81-253

Special provisions for the East Midtown Grand Central, Theater, Fifth Avenue, Penn Center and Preservation Subdistricts

The provisions of Sections 81-26 (Height and Setback Regulations) and 81-27 (Alternate Height and Setback Regulations) are supplemented and modified by special provisions applying in the Fifth Avenue Subdistrict, as set forth in Sections 81-81 (General Provisions) and 81-83 (Special Street Wall Requirements) or in the Theater Subdistrict as set forth in Sections 81-71 (General Provisions) and 81-75 (Special Street Wall and Setback Requirements) or in the East Midtown Grand-Central Subdistrict as set forth in Sections 81-61 (General Provisions), 81-66 (Special Height and Setback Regulations), inclusive, or Section 81-671 (Special street wall requirements 81-621 (Special street wall requirements) and 81-622 (Special height and setback requirements).

The provisions of Sections 81-26 and 81-27 are not applicable in the Preservation Subdistrict, where height and setback is regulated by the provisions of Section 81-90 (SPECIAL REGULATIONS FOR PRESERVATION SUBDISTRICT), or in the Penn Center Subdistrict as set forth in Section 81-532 (Special street wall requirements).

81 - 254Special permit for height and setback modifications

In the #Special Midtown District#, the City Planning Commission may modify the special height and setback regulations set forth in this Chapter only in accordance with the following provisions:

Section 74-711	(Landmark preservation in all districts) as modified by the provisions of Sections 81-266 or 81-277 (Special permit for height and setback modifications)
Section 74-79	(Transfer of Development Rights from Landmark Sites) where development rights are transferred from a landmark site to an adjacent lot in a C5-3, C6-6 or C6-7 District, as modified by Section 81-212, and the total

THE CITY RECORD

	#floor area# on the adjacent lot resulting from such transfer exceeds the basic maximum #floor area ratio# by more than 20 percent. In such cases, the granting of a special permit by the Commission for height and setback modifications shall be in accordance with the provisions of Sections 81-266 or 81-277
Section 81-066	(Special permit modifications of Section 81-254, Section 81-40 and certain Sections of Article VII, Chapter 7)
Section 81-632	(Special Permit for transfer of development rights from landmarks to the Vanderbilt Corridor Subarea)
Section 81-64 81-633	(Special Permit for-Grand Central <u>public</u> <u>realm improvements Public Realm</u> <u>Improvement Bonus</u>)
Section 81-685	(Special Permit to modify Qualifying Site provisions)
Section 81-635	(Transfer of development rights by special permit).
	* * *
77	

Alternative Height and Setback Regulations - Daylight **Evaluation** 81-271

Definitions

81-27

Daylight Evaluation Chart (DEC)

A graphic tool which permits objective measurements of portions of sky blocked by a #building# when it is viewed from a #vantage point#. There are three #daylight evaluation charts# for use with #street# widths of 60 feet, 75 to 80 feet and 100 feet and over, respectively. All #buildings# are drawn on the appropriate #daylight evaluation chart# to evaluate their compliance with the regulations of Section 81-27 (Alternate Height and Setback Regulations). The three #daylight evaluation charts# are presented in Appendix B Appendix A of this Chapter. A fourth chart, also presented in Appendix B, is available for use for #qualifying sites# in the East Midtown Subdistrict, as defined in Section 81-613, with frontage along Park Avenue.

* * *

* * *

81-41 **General Provisions**

The provisions of Section 81-40 (MANDATORY DISTRICT PLAN ELEMENTS) specify mandatory planning and urban design features. Requirements which apply generally or with minor specified exceptions throughout the #Special Midtown District# are fully set forth in the provisions of Section 81-40. For requirements which are not generally applicable but tied to specific locations within the District, the locations where these requirements apply are shown on Map 2 (Retail and Street Wall Continuity) or Map 3 (Subway Station and Rail Mass Transit Facility Improvement Areas) in Appendix A of this Chapter.

The provisions of Section 81-40 are all primarily oriented toward the accommodation and well-being of pedestrians. The requirements pertain to a number of elements which are interrelated and complement one another but are set forth in different sections because they can be treated separately. Sections 81-42 (Retail Continuity along Designated Streets), 81-43 (Street Wall Continuity along Designated Streets) and 81-44 (Curb Cut Restrictions) are a group of sections with closely related purposes concerned with amenity and the well-being and safety of pedestrians. Sections 81-45 to 81-48, inclusive, are all concerned primarily with pedestrian traffic circulation. Major #building# entrances are focal points of heavy pedestrian traffic, so that controls on the locations of these entrances, as set forth in Section 81-48, are closely related to the pedestrian circulation space requirements.

Special district plan requirements for the Penn Center Subdistrict are set forth in Section 81-50 (SPECIAL REGULATIONS FOR THE PENN CENTER SUBDISTRICT), for the <u>East Midtown Grand Central</u> Subdistrict are set forth in Section 81-60 (SPECIAL REGULATIONS FOR THE <u>EAST MIDTOWN GRAND CENTRAL</u> SUBDISTRICT), for the Theater Subdistrict are set forth in Section 81-70 (SPECIAL REGULATIONS FOR THEATER SUBDISTRICT), for the Fifth Avenue Subdistrict are set forth in Section 81-80 (SPECIAL REGULATIONS FOR FIFTH AVENUE SUBDISTRICT) and for the Preservation Subdistrict are set forth in Section 81-90 (SPECIAL REGULATIONS FOR PRESERVATION SUBDISTRICT).

* * *

81-42 **Retail Continuity along Designated Streets**

For #buildings developed# or #enlarged# after May 13, 1982, where

the ground floor level of such #development# or #enlarged# portion of the #building# fronts upon a designated retail #street# (see Appendix A, Map 2), #uses# within #stories# on the ground floor or with a floor level within five feet of #curb level# shall be limited to retail, personal service or amusement #uses# permitted by the underlying zoning district regulations but not including #uses# in Use Groups 6B, 6E, 7C, 7D, 8C, 8D, 9B, 10B, 11 and 12D or automobile showrooms or plumbing, heating or ventilating equipment showrooms. Museums and libraries shall be permitted. A #building's street# frontage shall be allocated exclusively to such #uses#, except for:

Special #use# regulations apply along designated retail #streets# located within the boundaries of the Penn Center Subdistrict, the East Midtown Subdistrict, the Theater Subdistrict or the Fifth Avenue Subdistrict and #uses# along such designated #streets# shall be subject to the respective subdistrict retail requirements in Sections 81-531, 81-674, 81-72 and 81-82.

Special ground level and entertainment-related #use# regulations apply to #zoning lots# located within the Theater Subdistrict Core, as defined in Section 81-71 (General Provisions), and such #zoning lots# shall meet the ground level and entertainment-related #use# requirements of Section 81-72 (Use Regulations Modified).

* * *

81-60 SPECIAL REGULATIONS FOR THE EAST MIDTOWN GRAND-CENTRAL SUBDISTRICT

81-61

General Provisions

Special regulations are set forth in this Section in order to protect and strengthen the economic vitality and competitiveness of East Midtown by facilitating the development of exceptional modern and sustainable office towers; enabling improvements to the above- and below-grade pedestrian circulation network; protecting and strengthening the role of landmark buildings as important features of East Midtown, protecting and enhancing the role of Grand Central Terminal as a major transportation hub within East Midtown and the city; expanding and enhancing the pedestrian circulation network connecting the Terminal to surrounding development and minimizing pedestrian congestion; and protecting the surrounding area's iconic character. Such regulations establish special provisions governing maximum floor area, sustainability, urban design and streetscape enhancements, the transfer of development rights from landmarks, and the improvement of the surface and subsurface pedestrian circulation network in the East Midtown Subdistrict.

In order to preserve and protect the character of the Grand Central-Subdistrict, as well as to expand and enhance the Subdistrict's extensive pedestrian and mass transit circulation network, and to facilitate the development of exceptional and sustainable buildings within the Vanderbilt Corridor, special regulations are set forth in Section 81-60 (SPECIAL REGULATIONS FOR THE GRAND CENTRAL SUBDISTRICT), inclusive, governing urban design and streetscape relationships, the transfer of development rights from landmarks, and the improvement of the pedestrian and mass transit circulation network

The regulations of Sections 81-60 (SPECIAL REGULATIONS FOR THE EAST MIDTOWN SUBDISTRICT), inclusive, are applicable only in the East Midtown Grand Central Subdistrict, the boundaries of which are shown on Map 1 (Special Midtown District and Subdistricts) and Map 4 (East Midtown Subdistrict and Subareas) in Appendix A of this Charter These regulations cumplement on medify the provisions of <u>this Chapter</u>. These regulations supplement or modify the provisions of this Chapter applying generally to the #Special Midtown District#, of which this Subdistrict is a part.

As set forth in Section 81-212 (Special provisions for transfer of development rights from landmark sites), transfer of development rights from landmark sites may be allowed pursuant to Section 81-63.

The provisions of Section 81-23 (Floor Area Bonus for Public Plazas) are inapplicable to any #zoning lot#, any portion of which is located within the Grand Central Subdistrict.

Where the #lot line# of a #zoning lot# coincides with the boundary of the public place located at the southerly prolongation of Vanderbilt Avenue between East 42nd Street and East 43nd Street, such #lot line# shall be considered to be a #street line# for the purposes of applying the #use#, #bulk# and urban design regulations of this Chapter.

81-611

Applicability of regulations Special use provisions

The provisions of Section 81-60, inclusive, shall apply in the East Midtown Subdistrict as follows:

Section 81-61, inclusive, sets forth general provisions, applicability and definitions for the East Midtown Subdistrict; (a)

- (b) Section 81-62, inclusive, sets forth special use provisions;
- (c) <u>Section 81-63, inclusive, sets forth special #floor area# provisions</u> for the Vanderbilt Corridor Subarea;
- (d) Section 81-64, inclusive, sets forth special #floor area# provisions for #qualifying sites#;
- (e) Section 81-65, inclusive, sets forth special #floor area# provisions for all other #zoning lots#;
- (f) Section 81-66, inclusive, sets forth certain height and setback modifications to the provisions of Sections 81-26 and 81-27;
- (g) Section 81-67, inclusive, sets forth certain modifications to the mandatory district plan elements of Section 81-40, inclusive; and
- (h) Section 81-68, inclusive, sets forth additional provisions pertaining to #qualifying sites#.
- [EXISTING TEXT REPLACED BY TEXT IN SECTION 81-621]
- (a) Except as provided in Paragraph (b) of this Section, within the Vanderbilt Corridor, as shown in on Map 1 (Special Midtown-District and Subdistricts) in Appendix A of this Chapter, the #development# of a #building# containing a #transient hotel#, as listed in Use Group 5, or the #conversion# or change of #use# within an existing #building# to a #transient hotel#, shall only be allowed by special permit of the City Planning Commission, pursuant to Section 81-65.
- (b) In the event a casualty damages or destroys a #building# within the Vanderbilt Corridor, that was used as a #transient hotel# as of May 27, 2015, to an extent greater than the limits set forth in Section 52-53 (Buildings or Other Structures in All Districts), such #building# may be reconstructed and used as a #transient hotel# without obtaining a special permit, provided the #floor area# of such reconstructed #building# does not exceed the underlyingdistrict #floor area ratio# regulations.

81-612

Applicability along district boundaries

In addition to the requirements set forth in Sections 81-25 (General Provisions Relating to Height and Setback of Buildings) and 81-40 (MANDATORY DISTRICT PLAN ELEMENTS), the provisions of Section 81-60, inclusive, shall apply to a #zoning lot# having 50 percent or more of its #lot area# within the East Midtown Subdistrict. For the purposes of Section 81-60, inclusive, all such #zoning lots# shall be deemed to be entirely within the Subdistrict. If any of the provisions of Sections 81-25, 81-40 and 81-60, inclusive, are in conflict, the regulations of Section 81-60, inclusive, shall govern.

In addition, #zoning lots# with #landmark buildings or other structures# with more than 50 percent of their #lot area# in the Special Midtown District which #abut# the East Midtown Subdistrict boundary, may be considered as part of the Subdistrict for the purposes of transferring development rights pursuant to the applicable provisions of Sections 81-642 or 81-653. However, the maximum amount of #floor area# that may be transferred from a #granting lot#, or portion thereof, located outside the Special Midtown District shall be the maximum #floor area ratio# permitted under the applicable underlying zoning district. For #zoning lots# divided by Subarea boundaries, the provisions of Article 7, Chapter 7 shall apply.

81-613 Definitions

Adjacent lot

For the purposes of Section 81-60, inclusive, an "adjacent lot" is:

- (a) a #zoning lot# that is contiguous to the lot occupied by the designated #landmark building or other structure# or one that is across a #street# and opposite to the lot occupied by such designated #landmark building or other structure#, or, in the case of a #corner lot#, one that fronts on the same #street# intersection as the lot occupied by such #landmark building or other structure#; and
- (b) in C5-3 or C6-6 Districts, a lot contiguous to, or across a #street# and opposite to another lot or series of lots that, except for the intervention of #streets# or #street# intersections, extend to the lot occupied by such designated #landmark building or other structure#. All such lots shall be in the same ownership (fee ownership or ownership as defined under #zoning lot# in Section 12-10 (DEFINITIONS).

Granting lot

For the purposes of Section 81-60, inclusive, a "granting lot" shall mean a #zoning lot# that contains a #landmark building or other structure#. Such granting lot may transfer development rights pursuant to Sections 81-632 (Special Permit for transfer of development rights from landmarks to the Vanderbilt Corridor Subarea), 81-642 (Transfer of development rights from landmarks to qualifying sites), or 81-653 (Special Permit for transfer of development rights from landmarks to non-qualifying sites).

Landmark #building or other structure#

For the purposes of Section 81-60, inclusive, a "landmark #building or other structure#" shall include any structure designated as a landmark by the Landmarks Preservation Commission pursuant to the New York City Charter and Administrative Code, but shall not include those portions of #zoning lots# used for cemetery purposes, statues, monuments or bridges. No transfer of development rights is permitted pursuant to this Section from those portions of #zoning lots# used for cemetery purposes, or any structures within historic districts, statues, monuments or bridges.

Non-qualifying site

For the purposes of Section 81-60, inclusive, a "non-qualifying site" shall refer to a #zoning lot# that does not meet the criteria for a #qualifying site# and is located in a Subarea other than the Vanderbilt Corridor Subarea.

Qualifying Site

For the purposes of Section 81-60, inclusive, a "qualifying site" shall refer to a #zoning lot#:

- (a) that is not located in the Vanderbilt Corridor Subarea;
- (b) that has frontage along a #wide street#;
- (c) where, at the time of #development#, there are no existing #buildings or other structures# to remain along such #wide street# frontage, or a portion thereof;
- (d) where a #building# is #developed# in accordance with the #floor area# provisions of Section 81-64 (Special Floor Area Provisions for Qualifying Sites);
- (e) where a maximum of 20 percent of the #floor area# permitted on such #zoning lot# is allocated to #residential uses#; and
- (f) where such #building# being #developed# complies with the performance requirements of Section 81-681 (Building Performance Requirements for Qualifying Sites).

Public Realm Improvement Fund

For the purposes of Section 81-60, inclusive, the "Public Realm Improvement Fund" (the "Fund") shall be a separate account established for the deposit of contributions made when #developments# on #qualifying sites# in the East Midtown Subdistrict are planned to exceed the basic maximum #floor area ratio# set forth in Section 81-64 (Special Floor Area Provisions for Qualifying Sites) by utilizing the provisions of either Sections 81-642 (Transfer of development rights from landmarks to Qualifying Sites) or Section 81-643 (Special provisions for retaining non-complying floor area). The Fund shall be utilized, at the discretion of the #Public Realm Improvements to the East Midtown Subdistrict, and in its immediate vicinity.

Public Realm Improvement Fund Floor Price

For the purposes of Section 81-60, inclusive, the "Public Realm Improvement Fund Floor Price" ("Floor Price") shall be a value per square foot of transferrable development rights in the East Midtown Subdistrict, which shall provide a basis for establishing a minimum contribution to the #Public Realm Improvement Fund#. As of (date of enactment) the "Floor Price" shall be set at \$393.00 per square foot.

When proposing an adjustment to the Floor Price, the Department of City Planning shall undertake a transferrable development rights valuation study conducted by qualified professionals utilizing industry best practices. The City Planning Commission shall, by rule, review and adjust the Floor Price pursuant to the City Administrative Procedures Act not more than once every three years and not less than once every five years. When proposing an adjustment to the Floor Price, the Department of City Planning shall undertake a transferrable development rights valuation study conducted by qualified professionals utilizing industry best practices.

An applicant, upon written request to the City Planning Commission, may request a transferrable development rights valuation study to determine any recent changes in market conditions within the Subdistrict. The study must be paid for by the applicant and completed within a one-year timeframe. The Department of City Planning shall initiate the study, to be conducted by qualified professionals utilizing industry best practices and the City Planning Commission shall, by rule, review and adjust the Floor Prince pursuant to the City Administrative Procedures Act.

Public Realm Improvement Fund Governing Group

For the purposes of Section 81-60, inclusive, the "Public Realm Improvement Fund Governing Group" (the "Governing Group") shall be established to administer the #Public Realm Improvement Fund#, and shall consist of nine members: five members shall be representatives of City agencies, appointed by and serving at the pleasure of the Mayor; one member shall be a representative of the Office of the Manhattan Borough President; one member shall be a representative of the New York City Council member representing the City Council district encompassing the largest portion of the East Midtown Subdistrict; one member shall be a representative of Manhattan Community Board 5; and one member shall be a representative of Manhattan Community Board 6.

The Governing Group's purpose shall be to bolster and enhance East Midtown's status as a premier central business district with a highquality public realm, by allocating funds from the #Public Realm Improvement Fund# to implement above-grade or below-grade public realm improvement projects. The Governing Group shall establish and maintain a Public Realm Improvement Concept Plan ("Concept Plan"), for the purpose of creating a list of priority improvements, and shall have the authority to amend such Concept Plan, and associated list of improvements, as necessary. All priority improvements in the Concept Plan shall meet the criteria set forth in Section 81-683 (Criteria for Improvements in the Public Realm Improvement Concept Plan).

The Governing Group shall adopt procedures for the conduct of its activities, which shall be consistent with the goals of the Subdistrict. All meetings of the Governing Group shall be open to the public with advance notice of all meetings and public hearings provided.

<u>Receiving lot</u>

For the purposes of Section 81-60, inclusive, a "receiving lot" shall mean a #zoning lot# to which development rights of a #granting lot# are transferred. Such receiving lot may receive a transfer of development rights pursuant to Sections 81-632 (Special Permit for transfer of development rights from landmarks to the Vanderbilt Corridor Subarea), 81-642 (Transfer of development rights from landmarks to qualifying sites), or 81-653 (Special Permit for transfer of development rights from landmarks to non-qualifying sites).

81-62

Special <u>Use Provisions</u> Bulk and Urban Design Requirements

[EXISTING TEXT REPLACED BY TEXT IN SECTION 81-611]

In addition to the requirements set forth in Sections 81-25 (General Provisions Relating to Height and Setback of Buildings) and 81-40-(MANDATORY DISTRICT PLAN ELEMENTS), the provisions of this Section shall apply to a #zoning lot# having 50 percent or more of its #lot area# within the Grand Central Subdistrict. For the purposes of this Section, all such #zoning lots# shall be deemed to be entirelywithin the Subdistrict. If any of the provisions of Sections 81-25, 81-40 and 81-62 are in conflict, the regulations of this Section shall govern.

81-62

<u>Special provisions for transient hotels</u> <u>Special street wall requirements</u>

Within the East Midtown Subdistrict, as shown in on Map 1 (Special Midtown District and Subdistricts) in Appendix A of this Chapter, the #development# of a #building# containing a #transient hotel#, as listed in Use Group 5, or the #conversion# or change of #use# within an existing #building# to a #transient hotel#, shall only be allowed by special permit of the City Planning Commission.

However, in the event a casualty damages or destroys a #building# within the East Midtown Subdistrict that was used as a #transient hotel# as of May 27, 2015 in the Vanderbilt Corridor Subarea or [date of enactment] in other Subareas, and the extent of such damage or destruction is greater than the limits set forth in Section 52-53 (Buildings or Other Structures in All Districts), such #building# may be reconstructed and used as a #transient hotel# without obtaining a special permit, provided the #floor area# of such reconstructed #building# does not exceed the applicable basic maximum #floor area ratio# set forth in Section 81-60, inclusive.

In order to permit such a #transient hotel#, the Commission shall find that such #transient hotel# will:

- (a) <u>be appropriate to the needs of businesses in the vicinity of the</u> East Midtown area; and
- (b) provide on-site amenities and services that will support the area's role as an office district. Such business-oriented amenities and services shall be proportionate to the scale of the #transient hotel# being proposed, and shall include, but shall not be limited to, conference and meeting facilities, and telecommunication services.

The Commission may prescribe additional conditions and safeguards to minimize adverse effects on the character of the surrounding area.

[EXISTING TEXT REPLACED BY SECTION 81-671]

The requirements of Section 81-43 (Street Wall Continuity Along-Designated Streets) shall be applicable within the Subdistrict, except as modified in this Section.

#Buildings# with frontage on Park, Lexington, Madison and Vanderbilt Avenues, or Depew Place, shall have a **#street** wall**#** within 10 feet of the **#street** line**#** of such **#streets#**.

On 42nd Street, the #street wall# shall be at the #street line#. The width of the required #street wall# shall be at least 80 percent of the length of the #front lot line#. The minimum height of such #street

walls# without any setback shall be 120 feet above #curb level# or the height of the #building#, whichever is less, and the maximumheight shall not exceed 150 feet above #curb level#. Where a #zoninglot# is bounded by the intersection of Park, Lexington, Madisonand Vanderbilt Avenues, 42nd Street or Depew Place and any other #street#, these #street wall# height regulations shall apply along the full length of the #zoning lot# along the other #street# or to a distanceof 125 feet from the intersection, whichever is less:

Beyond 125 feet from the intersection, the maximum height of the #street wall# above #curb level# shall not exceed 120 feet. For such #building#, the provisions of Section 81-262 (Maximum height of front wall at the street line) shall not be applicable.

However, the ten foot setback requirement of Section 81-263, Paragraph (a), shall apply only to those portions of the #building#above this height.

81-622

Location of uses in mixed buildings Special height and setback requirements

For #mixed buildings developed# on #qualifying sites#, the provisions of Section 32-422 (Location of floors occupied by commercial uses) are modified to permit the following #uses#, subject to the underlying_ zoning district regulations, on the same #story# as, or at any #story# above, #residential uses#, provided that no access exists between such #uses# at any level above the ground floor:

open or enclosed observation decks;

open or enclosed publicly-accessible spaces;

eating or drinking establishments, as listed in Use Groups 6C, 10A and 12A;

bowling alleys, as listed in Use Group 8A and 12A;

theaters, as listed in Use Group 8A; commercial art galleries, as listed in Use Group 8B;

gymnasiums, used exclusively for basketball, handball, paddleball, racketball, squash and tennis, as listed in Use Group 9A;

wedding chapels and banquet halls, as listed in Use Group 9A;

enclosed skating rinks, as listed in Use Group 12A;

swimming pools and gymnasium #uses# which are #accessory# to any other #use# located within the #building#; and

<u>#physical culture or health establishments</u># permitted pursuant to Section 73-36.

[EXISTING TEXT REPLACED BY SECTION 81-661]

Within the Subdistrict, the provisions of Sections 81-26 (Height and Setback Regulations-Daylight Compensation) or 81-27 (Alternate-Height and Setback Regulations-Daylight Evaluation) shall apply to all #buildings# on a #zoning lot#, except that:

- (a) where such #buildings# are governed by Section 81-26, no #compensating recess# shall be required for the #encroachment# of that portion of the #building# below 150 feet above #curb level#; or
- (b) where such #buildings# are governed by Section 81-27, the computation of daylight evaluation shall not include any daylight blockage, daylight credit, profile daylight blockage or available daylight for that portion of the #building# below 150 feet above #curb level#. However, the passing score required pursuant to Paragraph (i) of Section 81-274 shall apply.

81-623

Building lobby entrance requirements

[EXISTING TEXT REPLACED BY PARAGRAPH (B) OF SECTION 81-674]

For #buildings developed# or #enlarged# on the ground floor after-August 26, 1992, #building# lobby entrances shall be required on each #street# frontage of the #zoning lot# where such #street# frontageis greater than 75 feet in length, except that if a #zoning lot# hasfrontage on more than two #streets#, #building# entrances shall berequired only on two #street# frontages. Each required #building#entrance shall lead directly to the #building# lobby. #Buildingsdeveloped# from May 13, 1982, to August 25, 1992, shall be subject tothe provisions of Section 81-47 (Major Building Entrances).

Required #building# entrances on opposite #street# frontages shall be connected directly to the #building# lobby by providing a through #block# connection in accordance with Paragraph (h) of Section 37-53 (Design Standards for Pedestrian Circulation Spaces), except that such through #block# connection shall be located at least 50 feet from the nearest north/south #wide street#.

Each required #building# entrance shall include a #building# entrance recess area, as defined in Paragraph (b) of Section 37-53, except that for #developments# or #enlargements# with frontage on Madison or Lexington Avenues or 42nd Street, the width of a #building# entrance recess area shall not be greater than 40 feet parallel to the #street line# and there may be only one #building# entrance recess area on each such #street# frontage.

81-624

Curb cut restrictions and loading berth requirements

[EXISTING TEXT REPLACED BY SECTION 81-675]

In addition to the provisions of Section 81-44 (Curb Cut Restrictions), for a #through lot#, the required loading berth shall be arranged so as to permit head-in and head-out truck movements to and from the #zoning lot#.

The maximum width of any curb cut (including splays) shall be 15 feet for one-way traffic and 25 feet for two-way traffic. Curb cuts shall not be permitted on 47th Street between Park and Madison Avenues or on 45th Street between Depew Place and Madison Avenue.

81-625

Pedestrian circulation space requirements

[EXISTING TEXT REPLACED BY SECTION 81-676]

Any #development# or #enlargement# within the Grand Central Subdistrict shall be subject to the provisions of Sections 81-45-(Pedestrian Circulation Space), 81-46 (Off-street Relocation or Renovation of a Subway Stair) and 81-48 (Off-street Improvement of Access to Rail Mass Transit Facility), except that:

(a) no arcade shall be allowed within the Subdistrict;

- (b) within the Subdistrict, a sidewalk widening may be provided only for a #building# occupying an Avenue frontage, provided that such sidewalk widening extends for the length of the full #block# front; and
- (c) for #developments# or #enlargements# on #zoning lots# located within the Vanderbilt Corridor, as shown on Map 1 (Special Midtown District and Subdistricts) in Appendix A of this Chapter, up to a maximum of 3,000 square feet of on-site improvements to the public realm provided in accordance with a special permit pursuant to Section 81-635 (Transfer of development rights by special permit) or Section 81-64 (Special Permit for Grand Central Public Realm Improvement Bonus) may be applied toward the pedestrian circulation space requirement.

81-626

Retail continuity requirements

[EXISTING TEXT REPLACED BY PARAGRAPH (a) OF SECTION 81-674]

For #developments# or #enlargements# on #zoning lots# located within the Vanderbilt Corridor, as shown on Map 1 (Special Midtown District and Subdistricts) in Appendix A of this Chapter, where a #building# fronts upon a designated retail #street#, as shown on Map 2 (Retail and & Street Wall Continuity), any portion of such #building's# ground floor level frontage along such designated retail #street# allocated to above- or below-grade public realm improvements provided in accordance with a special permit pursuant to Section 81-635 (Transferof development rights by special permit) or Section 81-64 (Special Permit for Grand Central Public Realm Improvement Bonus) shall be excluded from the retail continuity requirements of Section 81-42-(Retail Continuity along Designated Streets).

81-63

Special Floor Area Regulations for the Vanderbilt Corridor Subarea

Transfer of Development Rights from Landmark Sites

For #non-residential buildings# or #mixed buildings# in the Vanderbilt Corridor Subarea of the East Midtown Subdistrict, as shown on Map. 4 (East Midtown Subdistrict and Subareas) in Appendix A of this Chapter, the basic maximum #floor area ratios# of the underlyingdistricts shall apply as set forth in this Section. Such basic maximum #floor area ratio# on any #zoning lot# may be increased by bonuses or other #floor area# allowances only in accordance with the provisions of this Chapter, and the maximum #floor area ratio# with such additional #floor area# allowances shall in no event exceed the amount set forth for each underlying district in the following table:

	<u>Means for Achieving Permitted FAR</u> <u>Levels on a #Zoning Lot# for #qualifying</u> <u>sites#</u>	<u>Maximum</u> #Floor Area <u>Ratio#</u> (FAR)
A	Basic Maximum FAR	<u>15</u>
B	Maximum Special Permit #Floor Area# Allowances: (District-wide Incentives), Subway station improvements (Section 74-634)	<u>3.0</u>
<u>C</u>	Maximum FAR of Lots Involving Landmarks:	

	Maximum FAR of a lot containing non-bonusable landmark (Section 74-711 or as-of-right)	<u>15.0</u>
	Development rights (FAR) of a landmark lot for transfer purposes (Section 74-79)	<u>15.0</u>
	Maximum amount of transferable development rights (FAR) from a landmark #zoning lot# that may be utilized on:	
	(a) <u>an #adjacent lot# (Section 74-79)</u>	<u>No Limit</u>
	(b) <u>a #receiving lot# (Section 81-632)</u>	<u>15.0</u>
E	Maximum #Floor Area# Allowances by Special Permit for Grand Central public realm improvements (Section 81-633)	<u>15.0</u>
F	Maximum Total FAR of a Lot with Transferred Development Rights from Landmark #Zoning Lot# and District-wide Incentives	<u>No Limit</u>

Any transfer of development rights from a landmark site may be made pursuant to either Section 74-79 or Section 81-632 (Special Permit for transfer of development rights from landmarks to the Vanderbilt Corridor Subarea), but not both.

Additional #floor area# may be permitted by the City Planning_ Commission pursuant to Section 81-632 or Section 81-633 (Special Permit for Grand Central public realm improvements), or any combination thereof, up to the maximum permitted #floor area# set forth in the table above, respectively. In no event shall the total #floor area ratio# of the #zoning lot# resulting from such proposed #development# or #enlargement# exceed 30.0.

[EXISTING TEXT REPLACED BY DEFINITIONS IN SECTION 81-613]

For the purposes of the Grand Central Subdistrict:

A "landmark #building or other structure#" shall include any structure designated as a landmark pursuant to the New York City Charter, but shall not include those portions of #zoning lots# used for cemeterypurposes, statues, monuments or bridges. No transfer of development rights is permitted pursuant to this Section from those portions of #zoning lots# used for cemetery purposes, or any structures within historic districts, statues, monuments or bridges.

A "granting lot" shall mean a #zoning lot# which contains a landmark #building or other structure#. Such "granting lot" may transferdevelopment rights pursuant to Sections 81-634 or 81-635 provided that 50 percent or more of the "granting lot" is within the boundaries of the Grand Central Subdistrict.

A "receiving lot" shall mean a #zoning lot# to which development rights of a "granting lot" are transferred. Such "receiving lot" may receive a transfer of development rights pursuant to Sections 81-634 or 81-635provided that 50 percent or more of the "receiving lot" is within the boundaries of the Grand Central Subdistrict and provided that the "receiving lot" occupies frontage on Madison or Lexington Avenues or 42nd Street, if such "receiving lot" is west of Madison Avenue or east of Lexington Avenue.

81-631

<u>Special provisions for transfers of development rights</u> Requirements for application

All applications for transfers of development rights pursuant to the special permit by the City Planning Commission in Section 81-632 (Special Permit for transfer of development rights from landmarks to the Vanderbilt Corridor Subarea) shall additionally comply with the regulations of this Section.

(a) <u>Requirements for applications</u>

In addition to the land use review application requirements, an application filed with the City Planning Commission for certification pursuant to Section 81-634 (Transfer of development rights by certification) or special permit pursuant to Section 81-632 (Special Permit for transfer of development rights from landmarks to the Vanderbilt Corridor Subarea) Section 81-635 (Transfer of development rights by special permit) shall be made jointly by the owners of the <u>#granting lot# and #receiving lot#</u> "granting lot" and "receiving lot" and shall include:

- (a) (1) site plan and zoning calculations for the <u>#granting lot# and</u> <u>#receiving lot# "granting lot" and "receiving lot";</u>
- (b)(2) a program for the continuing maintenance of the landmark;
- (c)(3) a report from the Landmarks Preservation Commission concerning the continuing maintenance program of the landmark and, for those "receiving" sites in the immediate vicinity of the landmark, a report concerning the harmonious relationship of the #development# or #enlargement# to the

landmark;

- (d) (<u>4</u>) for #developments# or #enlargements# pursuant to Section 81-635, a plan of any required pedestrian network improvement; and
- (e)(5) any such other information as may be required by the Commission.

A separate application shall be filed for each transfer of development rights to an independent <u>#receiving lot</u>" pursuant to Section <u>81-632</u> 81-63 (Special Permit for transfer of development rights from landmarks Transfer of Development Rights from Landmark Sites).

(b) Conditions and limitations

[INSERT THE FOLLOWING EXISTING TEXT FROM SECTION 81-632]

The transfer of development rights from a <u>#granting lot# to a</u> <u>#receiving lot#, "granting lot" to a "receiving lot,"</u> pursuant to <u>Section 81-632</u> <u>Section 81-63</u>, shall be subject to the following conditions and limitations:

- (a)(1) the maximum amount of #floor area# that may be transferred from a <u>#granting lot# "granting lot</u>" shall be the maximum #floor area# allowed by Section 33-12 for #commercial buildings# on such landmark #zoning lot#, as if it were undeveloped, less the total #floor area# of all existing #buildings# on the landmark #zoning lot#;
- (b) (2) for each <u>#receiving lot</u>, <u>"receiving lot</u>," the #floor area# allowed by the transfer of development rights under Section 81-632 shall be in addition to the maximum #floor area# allowed by the district regulations applicable to the <u>#receiving lot</u>, <u>"receiving lot</u>," as shown in <u>the table</u> in Section 81-63 (Special Floor Area Provisions for the Vanderbilt Corridor Subarea) Section 81-211; and
- (c)(3) each transfer, once completed, shall irrevocably reduce the amount of #floor area# that may be #developed# or #enlarged# on the <u>#granting lot#</u> "granting lot" by the amount of #floor area# transferred. If the landmark designation is removed, the <u>#landmark #building or other</u> <u>structure</u># is destroyed or #enlarged#, or the <u>#zoning lot#</u> with the <u>#landmark building or other structure#</u> "landmark lot" is redeveloped, the <u>#granting lot#</u> "granting lot" may only be <u>#developed# or #enlarged#</u> up to the amount of permitted #floor area# as reduced by each transfer.

(c) Transfer instruments and notice of restrictions

[INSERT THE FOLLOWING EXISTING TEXT FROM SECTION 81-633]

The owners of the <u>#granting lot</u> <u>"granting lot</u>" and the <u>#receiving lot</u>" freeeving lot shall submit to the City Planning Commission a copy of the transfer instrument legally sufficient in both form and content to effect such a transfer. Notice of the restrictions upon further #development# or #enlargement# of the <u>#granting lot</u> <u>"granting lot</u>" and the <u>#receiving lot</u> <u>"receiving lot</u>" shall be filed by the owners of the respective lots in the Office of the Register of the City of New York (County of New York), a certified copy of which shall be submitted to the City Planning Commission.

Both the instrument of transfer and the notice of restrictions shall specify the total amount of #floor area# transferred and shall specify, by lot and block numbers, the lots from which and the lots to which such transfer is made.

81-632

Special Permit for transfer of development rights from landmarks to the Vanderbilt Corridor Subarea Conditions and limitations

[INSERT THE FOLLOWING EXISTING TEXT FROM 81-635]

Within the <u>Vanderbilt Corridor Subarea</u> Grand Central Subdistrict Core, as shown on <u>Map 4 (East Midtown Subdistrict and Subareas)</u> Map 1 (Special Midtown District and Subdistricts) in Appendix A of this Chapter, the City Planning Commission may permit the transfer of development rights from a <u>#granting lot# in the Grand Central Core</u> <u>Area, as shown on Map 4 (East Midtown Subdistricts and Subareas)</u> in <u>Appendix A of this Chapter, to a <u>#receiving lot# "granting lot" to a</u> <u>"receiving lot"</u>, and, in conjunction with such transfer, the Commission may permit modifications to <u>#bulk# regulations</u>, mandatory plan elements, and provisions regarding <u>#zoning lots# divided</u> by district boundaries, as set forth in Paragraph (a) of this Section, provided that the Commission determines that the <u>#development# or #enlargement#</u> complies with the conditions of Paragraph (b), the findings of Paragraph (c) and the additional requirements of Paragraph (d) of this Section.</u>

- (a) The Commission may permit:
 - (1) a transfer of development rights from a <u>#granting lot# to a</u> <u>#receiving lot#</u><u>"granting lot" to a "receiving lot" provided</u> that:
 - (i) for #zoning lots# located within the Vanderbilt Corridor, as shown on Map 1 in Appendix A of this Chapter, the resultant #floor area ratio# on the <u>#receiving lot#</u> <u>"receiving lot"</u> does not exceed 30.0; and
 - (ii) for #zoning lots# outside the Vanderbilt Corridor, the resultant #floor area ratio# on the "receiving lot" does not exceed 21.6;
 - (2) modifications of the provisions of Sections 77-02 (Zoning Lots not Existing Prior to Effective Date or Amendment of Resolution), 77-21 (General Provisions), 77-22 (Floor Area Ratio) and 77-25 (Density Requirements) for any #zoning lot#, whether or not it existed on December 15, 1961, or any applicable subsequent amendment thereto, #floor area# or #dwelling units# permitted by the district regulations which allow a greater #floor area ratio# may be located within a district that allows a lesser #floor area ratio#;
 - (3) in the case of an #enlargement# to an existing #building# utilizing the transfer of development rights from a designated landmark, modifications of the provisions of Sections <u>81-66</u> (Special Height and Setback Requirements), <u>81-671</u> <u>81-621</u> (Special street wall requirements), <u>81-672</u> (Special height and setback requirements), <u>81-674</u> (Ground floor use provisions) <u>81-623</u> (Building lobby entrance requirements), <u>81-675</u> <u>81-624</u> (Curb cut restrictions and loading berth requirements), <u>81-676</u> <u>81-625</u> (Pedestrian circulation space requirements), and Sections 81-25 (General Provisions Relating to Height and Setback of Buildings), <u>81-</u> 26 (Height and Setback Regulations-Daylight Compensation) and 81-27 (Alternate Height and Setback Regulations-Daylight Evaluation) in order to accommodate existing structures and conditions;
 - (4) for #zoning lots# of more than 40,000 square feet of #lot area# that occupy an entire #block#, modifications of #bulk# regulations, except #floor area ratio# regulations; and
 - (5) for #zoning lots# located within the Vanderbilt Corridor, modifications, whether singly or in any combination, to:
 - the #street wall# regulations of Sections 81-43 (Street Wall Continuity Along Designated Streets), or <u>81-671</u> 81-621 (Special street wall requirements), inclusive;
 - (ii) the height and setback regulations of Sections 81-26 (Height and Setback Regulations-Daylight Compensation), inclusive, 81-27 (Alternative Height and Setback Regulations-Daylight Evaluation), inclusive, or 81-622 (Special height and setback requirements); or
 - (iii) the mandatory district plan elements of Sections 81-42
 (Retail Continuity along Designated Streets), 81-44
 (Curb Cut Restrictions), 81-45 (Pedestrian Circulation Space), 81-46 (Off-street Relocation or Renovation of a Subway Stair), 81-47 (Major Building Entrances), 81-48
 (Off-street Improvement of Access to Rail Mass Transit Facility), <u>81-674 (Ground floor use provisions)</u> 81-623
 (Building lobby entrance requirements), <u>81-675</u> <u>81-624</u>
 (Curb cut restrictions and loading berth requirements), <u>81-676</u> 81-625 (Pedestrian circulation space requirements) or 37-50 (REQUIREMENTS FOR PEDESTRIAN CIRCULATION SPACE), inclusive, except that no modifications to the required amount of pedestrian circulation space set forth in Section 37-51 shall be permitted.
- (b) Conditions

As a condition for granting a special permit pursuant to this Section, the design of the #development# or #enlargement# shall include a major improvement of the above- or below-grade, pedestrian or mass transit circulation network in the Grand Central Core Area Subdistrict. However, in the case of #developments# or #enlargements# on #zoning lots# located within the Vanderbilt Corridor, this condition may be waived by the Commission, where appropriate, or may be deemed to have been met by utilization of the provisions of Section 81-634 81-64 (Special Permit for Grand Central Public Realm Improvement Bonus). The improvement shall increase the general accessibility and security of the network, reduce points of pedestrian congestion and improve the general network environment through connections into planned expansions of the network. The improvement may include, but is not limited to, widening, straightening or expansion of the existing pedestrian network, reconfiguration of circulation routes to provide more direct pedestrian connections between the #development# or #enlargement# and Grand Central Terminal, and provision for

direct daylight access, retail in new and existing passages, and improvements to air quality, lighting, finishes and signage.

The special permit application to the Commission shall include information and justification sufficient to provide the Commission with a basis for evaluating the benefits to the general public from the proposed improvement. As part of the special permit application, the applicant shall submit schematic or concept plans of the proposed improvement to the Department of City Planning, as well as evidence of such submission to the Metropolitan Transportation Authority (MTA) and any other entities that retain control and responsibility for the area of the proposed improvement. Prior to ULURP certification of the special permit application, the MTA and any other entities that retain control and responsibility for the area of the proposed improvement shall each provide a letter to the Commission containing a conceptual approval of the improvement including a statement of any considerations regarding the construction and operation of the improvement.

(c) Findings

In order to grant a special permit for the transfer of development rights to a <u>#receiving lot#,</u> <u>"receiving lot,"</u> the Commission shall find that:

- (1) a program for the continuing maintenance of the landmark has been established;
- (2) for any proposed improvement required pursuant to this Section:
 - the improvement to the above- or below-grade pedestrian or mass transit circulation network provided by the #development# or #enlargement# increases public accessibility to and from Grand Central Terminal;
 - (ii) the streetscape, the site design and the location of #building# entrances contribute to the overall improvement of pedestrian circulation within the <u>surrounding area Subdistrict</u> and minimize congestion on surrounding #streets#; and
 - (iii) a program is established to identify solutions to problems relating to vehicular and pedestrian circulation problems and the pedestrian environment within the <u>surrounding area Subdistrict</u>;
- (3) where appropriate, for #developments# or #enlargements# on #zoning lots# located within the Vanderbilt Corridor, the design of the #development# or #enlargement# includes provisions for public amenities including, but not limited to, publicly accessible open spaces, and subsurface pedestrian passageways leading to subway or rail mass transit facilities;
- (4) for #developments# or #enlargements# with a proposed #floor area ratio# in excess of 21.6 on #zoning lots# located within the Vanderbilt Corridor, the #building# has met the ground floor level, building design, sustainable design measures and, for #zoning lots# not located on two #wide streets#, the site characteristic considerations set forth in the applicable conditions and findings of Section 81-633 (Special Permit for Grand Central public realm improvements) Section 81-641 (Additional floor area for the provision of public realm improvements);
- (5) where the modification of #bulk# regulations is proposed:
 - any proposed modification of regulations governing #zoning lots# divided by district boundaries or the permitted transfer of #floor area# will not unduly increase the #bulk# of any #development# or #enlargement# on the "receiving lot," density of population or intensity of #use# on any #block# to the detriment of the occupants of #buildings# on the #block# or the surrounding area;
 - (ii) for #enlargements# to existing #buildings#, any proposed modifications of height and setback requirements and the requirements of Section <u>81-66</u>.
 81-62 are necessary because of the inherent constraints or conditions of the existing #building#, that the modifications are limited to the minimum needed, and that the proposal for modifications of height and setback requirements demonstrates to the satisfaction of the Commission that an integrated design is not feasible for the proposed #enlargement# which accommodates the transfer of development rights due to the conditions imposed by the existing #building# or configuration of the site; and
 - (iii) for #developments# or #enlargements# on #zoning lots# of more than 40,000 square feet of #lot area# that occupy an entire #block#, any proposed modifications of #bulk# regulations are necessary because of inherent site

constraints and that the modifications are limited to the minimum needed; or

- (6) for #developments# or #enlargements# on #zoning lots# located within the Vanderbilt Corridor, any proposed modifications to #street walls#, height and setback regulations and mandatory plan elements meet the applicable application requirements and findings set forth in Section <u>81-634</u> 81-642 (Permitted modifications in conjunction with additional floor area).
- (d) Additional requirements

Prior to the grant of a special permit, the applicant shall obtain approvals of plans from the MTA and any other entities that retain control and responsibility for the area of the proposed improvement, and, if appropriate, the applicant shall sign a legally enforceable instrument running with the land, setting forth the obligations of the owner and developer, their successors and assigns, to construct and maintain the improvement and shall establish a construction schedule, a program for maintenance and a schedule of hours of public operation and shall provide a performance bond for completion of the improvement.

The written declaration of restrictions and any instrument creating an easement on privately owned property shall be recorded against such private property in the Office of the Register of the City of New York (County of New York) and a certified copy of the instrument shall be submitted to the City Planning Commission.

No temporary certification of occupancy for any #floor area# of the #development# or #enlargement# on a <u>#receiving lot#</u> "receiving lot" shall be granted by the Department of Buildings until all required improvements have been substantially completed as determined by the Chairperson of the City Planning Commission and the area is usable by the public. Prior to the issuance of a permanent certificate of occupancy for the #development# or #enlargement#, all improvements shall be 100 percent complete in accordance with the approved plans and such completion shall have been certified by letter from the Metropolitan Transportation Authority.

The Commission may prescribe appropriate conditions and safeguards to minimize adverse effects on the character of the surrounding area.

[MOVE EXISTING TEXT TO SECTION 81-631 (b)]

81-633

<u>Special Permit for Grand Central public realm improvements</u> Transfer instruments and notice of restrictions

[INSERT THE FOLLOWING EXISTING TEXT FROM 81-641]

For #developments# and #enlargements# on #zoning lots# located within the Vanderbilt Corridor <u>Subarea</u>, as shown on <u>Map 4 (East</u><u>Midtown Subdistrict and Subareas</u>) <u>Map 1 (Special Midtown District and Subdistricts) in Appendix A of this Chapter, the City Planning Commission may allow, by special permit, #floor area# in excess of the basic maximum #floor area ratio# established in the table in <u>Section</u> <u>81-63 (Special Floor Area Provisions for the Vanderbilt Corridor</u> <u>Subarea</u>) <u>Section 81-211 (Maximum floor area ratio for non-residentialor mixed buildings</u>), up to the maximum #floor area# set forth in the table, in accordance with the provisions of this Section.</u>

All applications for a special permit for additional #floor area# pursuant to this Section shall include on-site or off-site, aboveor below-grade improvements to the pedestrian or mass transit circulation network, or a combination thereof, in the <u>Grand Central</u> <u>Core Area, as shown on Map 4 (East Midtown Subdistricts and Subareas) in Appendix A of this Chapter Grand Central Subdistrict.</u> In addition, requirements pertaining to the ground floor level, building design and sustainable design measures are set forth in this Section in order to ensure that any #development# or #enlargement# receiving additional #floor area# constitutes an exceptional addition to the #Special Midtown District#.

In order for the City Planning Commission to approve a special permit application for additional #floor area#, the Commission shall determine that such #development# or #enlargement# complies with the conditions and application requirements of Paragraph (a), the findings of Paragraph (b) and the additional requirements of Paragraph (c) of this Section.

(a) Conditions and application requirements

All applications for a special permit for additional #floor area# pursuant to this Section shall include the following:

(1) Above- or below-grade improvements to the pedestrian or mass transit circulation network.

In order to ensure that the proposed #development# or #enlargement# contributes to the improvement of pedestrian and mass transit circulation in the <u>Grand Central Core Area</u> Grand Central Subdistrict, especially in the vicinity of Grand Central Terminal, any #development# or #enlargement# proposed under the provisions of this Section shall include above- or below-grade public realm improvements.

(i) Where a #development# or #enlargement# proposes the inclusion of above-grade public realm improvements, such improvements may consist of on-site or off-site improvements to the pedestrian circulation network, or a combination thereof.

On-site, above-grade public realm improvements shall consist of open or enclosed publicly accessible spaces, of ample size, provided for public use and enjoyment. Such publicly accessible spaces shall include amenities characteristic of #public plazas# or public atriums, as applicable, and include amenities for the comfort and convenience of the public.

Off-site, above-grade public realm improvements shall consist of major improvements to the public right-ofway that support pedestrian circulation in the areas surrounding Grand Central Terminal. Where the area of such improvements is to be established as a pedestrian plaza, such improvements shall be characteristic of best practices in plaza design, as set forth by the Department of Transportation. Where the area of such improvements is along a #street# accommodating both vehicular and pedestrian access, such improvements shall be characteristic of current best practices in #street# design, as set forth by the Department of Transportation, and include improvements to the rightof-way such as pedestrian amenities, or streetscape, sidewalk, crosswalk and median enhancements.

Where a #development# or #enlargement# proposes the (ii) inclusion of below-grade public realm improvements, such improvements shall consist of on-site or off-site enhancements to the below-grade pedestrian and mass transit circulation network. Such improvements shall be characteristic of current best practice in mass-transit network design, and shall include improvements such as on-site or off-site widening, straightening, expanding or otherwise enhancing the existing below-grade pedestrian circulation network, additional vertical circulation, reconfiguring circulation routes to provide more direct pedestrian connections to subway or rail mass transit facilities, or providing daylight access, retail #uses#, or enhancements to noise abatement, air quality, lighting, finishes or rider orientation in new or existing passageways.

Applications shall include information and justification sufficient to provide the Commission with the basis for evaluating the benefits to the general public; determining the appropriate amount of bonus #floor area# to grant; and determining whether the applicable findings set forth in Paragraph (b) of this Section have been met. Such application materials shall also include initial plans for the maintenance of the proposed improvements.

Where the Metropolitan Transportation Authority or any other City or State agency has control and responsibility for the area of a proposed improvement, the applicant shall submit concept plans for the proposed improvement to such agency and the Commission. At the time of certification of the application, any such agency with control and responsibility for the area of the proposed improvement shall each provide a letter to the Commission containing a conceptual approval of the improvement, including a statement of any considerations regarding the construction and operation of the improvement.

(2) Ground floor level

In order to ensure that the proposed #development# or #enlargement# contributes to the improvement of the pedestrian circulation network in the <u>surrounding area</u> Grand Central Subdistrict, especially in the vicinity of Grand Central Terminal, any #development# or #enlargement# proposed under the provisions of this Section shall provide enhancements to the ground floor level of the #building#, including, but not limited to, sidewalk widenings, streetscape amenities or enhancements to required pedestrian circulation spaces.

Where a #development# or #enlargement# includes #street# frontage along Madison Avenue or a #narrow street# between East 43rd Street and East 47th Street, sidewalk widenings shall be provided as follows:

 where a #development# or #enlargement# is on a #zoning lot# which occupies the entire #block# frontage along Madison Avenue, a sidewalk widening shall be provided along Madison Avenue, to the extent necessary, so that a minimum sidewalk width of 20 feet is achieved, including portions within and beyond the #zoning lot#. However, no sidewalk widening need exceed 10 feet, as measured perpendicular to the #street line#;

- (ii) where a #development# or #enlargement# is on a #zoning lot# that does not occupy the entire #block# frontage along Madison Avenue, a sidewalk widening shall be provided along Madison Avenue where all existing #buildings# on the #block# frontage have provided such a widening. Such required widening shall match the amount of widened sidewalk provided on adjacent #zoning lots#, provided that no sidewalk widening need exceed 10 feet, as measured perpendicular to the #street line#; or
- (iii) where a #development# or #enlargement# with frontage on a #narrow street# between East 43rd Street and East 47th Street is on a #zoning lot# with a #lot width# of 100 feet or more, as measured along the #narrow street line#, a sidewalk widening shall be provided along such #narrow street#, to the extent necessary, so that a minimum sidewalk width of 15 feet is achieved, including portions within and beyond the #zoning lot#. However, no sidewalk widening need exceed 10 feet, as measured perpendicular to the #street line#.

Applications shall contain a ground floor level site plan, and other supporting documents of sufficient scope and detail to enable the Commission to determine the type of proposed #uses# on the ground floor level, the location of proposed #building# entrances, the size and location of proposed circulation spaces, the manner in which such spaces will connect to the overall pedestrian circulation network and the above- or below-grade public realm improvements required pursuant to this Section and any other details necessary for the Commission to determine whether the applicable findings set forth in Paragraph (b) of this Section have been met.

(3) Building design

In order to ensure that the proposed #development# or #enlargement# contributes to its immediate surroundings, with particular emphasis on Grand Central Terminal, any #development# or #enlargement# proposed under the provisions of this Section shall demonstrate particular attention to the building design, including, but not limited to, the proposed #uses#, massing, articulation and relationship to #buildings# in close proximity and within the Midtown Manhattan skyline.

Applications shall contain materials of sufficient scope and detail to enable the Commission to determine the proposed #uses# within the #building#, as well as the proposed #building bulk# and architectural design of the #building#, and to evaluate the proposed #building# in the context of adjacent #buildings# and the Midtown Manhattan skyline. Such materials shall include a description of the proposed #uses# within the #building#; measured elevation drawings, axonometric views, and perspective views showing such proposed #building# within the Midtown Manhattan skyline; and any other materials necessary for the Commission to determine whether the applicable findings set forth in Paragraph (b) of this Section have been met.

For those <u>#receiving lots</u>[#] <u>"receiving lots</u>" that are contiguous to a lot occupied by Grand Central Terminal or a lot that is across a #street# and opposite the lot occupied by Grand Central Terminal, or, in the case of a #corner lot#, one that fronts on the same #street# intersection as the lot occupied by Grand Central Terminal, applications shall contain a report from the Landmarks Preservation Commission concerning the harmonious relationship of the #development# or #enlargement# to Grand Central Terminal.

(4) Sustainable design measures

In order to foster the development of sustainable #buildings# in the <u>Vanderbilt Corridor Subarea Grand Central</u> Subdistrict, any #development# or #enlargement# proposed under the provisions of this Section shall include sustainable design measures, including, but not limited to, enhancements to the energy performance, enhanced water efficiency, utilization of sustainable or locally sourced materials and attention to indoor environmental air quality of the #building#.

Applications shall contain materials of sufficient scope and detail to enable the Commission to determine whether the applicable findings in Paragraph (b) of this Section have been met. In addition, any application shall include materials demonstrating the sustainable design measures of the #building#, including its anticipated energy performance, and the degree to which such performance exceeds either the New York City Energy Conservation Code (NYCECC) or the Building Performance Rating method of the applicable version and edition of American Society of Heating, Refrigerating and Air Conditioning Engineers, Inc., Standard 90.1 (ASHRAE 90.1), as referenced within the NYCECC.

(b) Findings

The Commission shall find that:

- (1) for a #development# or #enlargement# not located on two #wide streets#, the amount of additional #floor area# being granted is appropriate based on the extent to which any or all of the following physical factors are present in the #development# or #enlargement#:
 - (i) direct access to subway stations and other rail mass transit facilities;
 - (ii) the size of the #zoning lot#;
 - (iii) the amount of wide #street# frontage; and
 - (iv) adjacency to the open area above Grand Central Terminal;
- (2) for above-grade improvements to the pedestrian circulation network that are located:
 - (i) on-site, the proposed improvements will, to the extent practicable, consist of a prominent space of generous proportions and quality design that is inviting to the public; improve pedestrian circulation and provide suitable amenities for the occupants; front upon a #street# or a pedestrian circulation space in close proximity to and within view of and accessible from an adjoining sidewalk; provide or be surrounded by active #uses#; be surrounded by transparent materials; provide connections to pedestrian circulation spaces in the immediate vicinity; and be designed in a manner that combines the separate elements within such space into a cohesive and harmonious site plan, resulting in a highquality public space; or
 - (ii) off-site, the proposed improvements to the public rightof-way, to the extent practicable, will consist of significant street and sidewalk designs that improve pedestrian circulation in the surrounding area; provide comfortable places for walking and resting, opportunities for planting and improvements to pedestrian safety; and create a better overall user experience of the abovegrade pedestrian circulation network that supports the <u>surrounding area Grand Central Subdistrict</u> as a highdensity business district. Where the area of such improvement is to be established into a pedestrian plaza that will undergo a public design and review process through the Department of Transportation subsequent to the approval of this special permit, the Commission may waive this finding;
- 3) for below-grade improvements to the pedestrian or mass transit circulation network, the proposed improvements will provide:
 - significant and generous connections from the abovegrade pedestrian circulation network and surrounding #streets# to the below-grade pedestrian circulation network;
 - (ii) major improvements to public accessibility in the belowgrade pedestrian circulation network between and within subway stations and other rail mass transit facilities in and around Grand Central Terminal through the provision of new connections, or the addition to or reconfiguration of existing connections; or
 - (iii) significant enhancements to the environment of subway stations and other rail mass transit facilities including daylight access, noise abatement, air quality improvement, lighting, finishes, way-finding or rider orientation, where practicable;
- (4) the public benefit derived from the proposed above- or belowgrade improvements to the pedestrian or mass transit circulation network merits the amount of additional #floor area# being granted to the proposed #development# or #enlargement# pursuant to this special permit;
- (5) the design of the ground floor level of the #building#:
 - (i) contributes to a lively streetscape through a combination of retail #uses# that enliven the pedestrian experience, ample amounts of transparency and pedestrian connections that facilitate fluid movement between the #building# and adjoining public spaces; and demonstrates consideration for the location of

pedestrian circulation space, #building# entrances, and the types of #uses# fronting upon the #street# or adjoining public spaces;

- (ii) will substantially improve the accessibility of the overall pedestrian circulation network, reduce points of pedestrian congestion and, where applicable, establish more direct and generous pedestrian connections to Grand Central Terminal; and
- (iii) will be well-integrated with on-site, above or belowgrade improvements required by this Section, where applicable and practicable;
- (6) the design of the proposed #building#:
 - ensures light and air to the surrounding #streets# and public spaces through the use of setbacks, recesses and other forms of articulation, and the tower top produces a distinctive addition to the Midtown Manhattan skyline which is well-integrated with the remainder of the #building#;
 - (ii) demonstrates an integrated and well-designed facade, taking into account factors such as #street wall# articulation and fenestration, that creates a prominent and distinctive #building# which complements the character of the surrounding area, especially Grand Central Terminal; and
 - (iii) involves a program that includes an intensity and mix of #uses# that are harmonious with the type of #uses# in the surrounding area;
- (7) the proposed #development# or #enlargement# comprehensively integrates sustainable measures into the #building# and site design that:
 - (i) meet or exceed best practices in sustainable design; and
 - (ii) will substantially reduce energy usage for the #building#, as compared to comparable #buildings#; and
- (8) in addition:
 - the increase in #floor area# being proposed in the #development# or #enlargement# will not unduly increase the #bulk#, density of population or intensity of #uses# to the detriment of the surrounding area; and
 - (ii) all of the separate elements within the proposed #development# or #enlargement#, including above- or below-grade improvements, the ground floor level, #building# design, and sustainable design measures, are well-integrated and will advance the applicable goals of the #Special Midtown District# described in Section 81-00 (GENERAL PURPOSES).
- (c) Additional requirements

Prior to the grant of a special permit pursuant to this Section, and to the extent required by the Metropolitan Transportation Authority (MTA) or any other City or State agencies with control and responsibility for the area in which a proposed improvement is to be located, the applicant shall execute an agreement, setting forth the obligations of the owner, its successors and assigns, to establish a process for design development and a preliminary construction schedule for the proposed improvement; construct the proposed improvement; where applicable, establish a program for maintenance; and, where applicable, establish a schedule of hours of public access for the proposed improvement. Where the MTA, or any other City or State agencies with control and responsibility for the area of a proposed improvement, deems necessary, such executed agreement shall set forth obligations of the applicant to provide a performance bond or other security for completion of the improvement in a form acceptable to the MTA

Where the proposed #development# or #enlargement# proposes an off-site improvement located in an area to be acquired by a City or State agency, the applicant may propose a phasing plan to sequence the construction of such off-site improvement. To determine if such phasing plan is reasonable, the Commission may consult with the City or State agency that intends to acquire the area of the proposed improvement.

Prior to obtaining a foundation permit or building permit from the Department of Buildings, a written declaration of restrictions, in a form acceptable to the Chairperson of the City Planning Commission, setting forth the obligations of the owner to construct, and, where applicable, maintain and provide public access to public improvements provided pursuant to this Section, shall be recorded against such property in the Office of the Register of the City of New York (County of New York). Proof of recordation of the declaration of restrictions shall be submitted in a form acceptable to the Department of City Planning. Except where a phasing plan is approved by the City Planning Commission, no temporary certificate of occupancy shall be granted by the Department of Buildings for the portion of the #building# utilizing bonus #floor area# granted pursuant to the provisions of Section 81-633 (Special Permit for Grand Central public realm improvements) Section 81-64 (Special Permit for Grand Central Public Realm Improvement Bonus) until the required improvements have been substantially completed, as determined by the Chairperson of the City Planning Commission, acting in consultation with the MTA, or any other City or State agencies with control and responsibility for the area where a proposed improvement is to be located, where applicable, and such improvements are usable by the public. Such portion of the #building# utilizing bonus #floor area# shall be designated by the Commission in drawings included in the declaration of restrictions filed pursuant to this paragraph.

No permanent certificate of occupancy shall be granted by the Department of Buildings for the portion of the #building# utilizing bonus #floor area# until all improvements have been completed in accordance with the approved plans, as determined by the Chairperson, acting in consultation with the MTA, or any other City or State agencies with control and responsibility for the area where a proposed improvement is to be located, where applicable.

The Commission may prescribe appropriate conditions and safeguards to minimize adverse effects on the character of the surrounding area.

[MOVE EXISTING TEXT TO SECTION 81-631 (c)]

81-634

Permitted modifications in conjunction with additional floor area

Transfer of development rights by certification

[INSERT THE FOLLOWING EXISTING TEXT FROM 81-642]

In conjunction with the grant of a special permit pursuant to <u>Section</u> <u>81-633 (Special Permit for Grand Central public realm improvements)</u> <u>Section 81-641 (Additional floor area for the provision of publicrealm improvements)</u>, the City Planning Commission may permit modifications to #street walls#, height and setback regulations and mandatory plan elements, as set forth in Paragraph (a) of this Section, provided that the Commission determines that the application requirements set forth in Paragraph (b) and the findings set forth in Paragraph (c) of this Section are met.

- (a) The Commission may modify the following, whether singly or in any combination:
 - the #street wall# regulations of Sections 81-43 (Street Wall Continuity Along Designated Streets) or <u>81-671</u> <u>81-621</u> (Special street wall requirements), inclusive;
 - (2) the height and setback regulations of Sections 81-26 (Height and Setback Regulations-Daylight Compensation), inclusive, 81-27 (Alternative Height and Setback Regulations-Daylight Evaluation), inclusive, or <u>81-66</u> 81-622 (Special height and setback requirements); or
 - (3) the mandatory district plan elements of Sections 81-42 (Retail Continuity along Designated Streets), 81-44 (Curb Cut Restrictions), 81-45 (Pedestrian Circulation Space), 81-46 (Off-street Relocation or Renovation of a Subway Stair), 81-47 (Major Building Entrances), 81-48 (Off-street Improvement of Access to Rail Mass Transit Facility), <u>81-674 (Ground floor use provisions)</u> 81-623 (Building lobby entrance requirements), <u>81-675</u> 81-624 (Curb cut restrictions and loading berth requirements), <u>81-676</u> 81-625 (Pedestrian circulation space requirements) or 37-50 (REQUIREMENTS FOR PEDESTRIAN CIRCULATION SPACE), inclusive, except that no modifications to the required amount of pedestrian circulation space set forth in Section 37-51 shall be permitted.
- (b) Application requirements

Applications for a special permit for modifications pursuant to this Section shall contain materials, of sufficient scope and detail, to enable the Commission to determine the extent of the proposed modifications. In addition, where modifications to #street wall# or height and setback regulations are proposed, any application shall contain the following materials, at a minimum:

 drawings, including but not limited to, plan views and axonometric views, that illustrate how the proposed #building# will not comply with the #street wall# regulations of Section 81-43 (Street Wall Continuity Along Designated) Streets), or as such provisions are modified pursuant to Section <u>81-671</u> <u>81-621</u> (Special street wall requirements), as applicable, and that illustrate how the proposed #building# will not comply with the height and setback regulations of Sections 81-26 (Height and Setback Regulations – Daylight Compensation) or 81-27 (Alternate Height and Setback Regulations – Daylight Evaluation), or as such provisions are modified pursuant to Section <u>81-66</u> 81-622 (Special height and setback requirements), as applicable;

- (2) where applicable, formulas showing the degree to which such proposed #building# will not comply with the length and height rules of Section 81-26, or as such provisions are modified pursuant to Section <u>81-66</u> 81-622; and
- (3) where applicable, #daylight evaluation charts# and the resulting daylight evaluation score showing the degree to which such proposed #building# will not comply with the provisions of Section 81-27 or as such provisions are modified pursuant to Section <u>81-66</u> <u>81-622</u>.

(c) Findings

- The Commission shall find that such proposed modifications:
- (1) to the mandatory district plan elements will result in a better site plan for the proposed #development# or #enlargement# that is harmonious with the mandatory district plan element strategy of the #Special Midtown District#, as set forth in Section 81-41 (General Provisions); and
- (2) to the #street wall# or height and setback regulations will result in an improved distribution of #bulk# on the #zoning lot# that is harmonious with the height and setback goals of the #Special Midtown District# set forth in Section 81-251 (Purpose of height and setback regulations).

The Commission may prescribe appropriate conditions and safeguards to minimize adverse effects on the character of the surrounding area.

[EXISTING TEXT DELETED]

Within the Grand Central Subdistrict, the City Planning Commission may allow by certification:

- (a) a transfer of development rights from a "granting lot" to a "receiving lot" in an amount not to exceed a #floor area ratio# of 1.0 above the basic maximum #floor area ratio# allowed by the applicable district regulations on the "receiving lot," provided that a program for the continuing maintenance of the landmarkapproved by the Landmarks Preservation Commission has beenestablished; and
- (b) in conjunction with such transfer of development rights, modification of the provisions of Sections 77-02 (Zoning Lots not Existing Prior to Effective Date or Amendment of Resolution), 77-21 (General Provisions), 77-22 (Floor Area Ratio) and 77-25 (Density Requirements), as follows:

For any "receiving lot," whether or not it existed on December 15, 1961, or any applicable subsequent amendment thereto, #floor area# or #dwelling units# permitted by the applicable district regulations which allow a greater #floor area ratio# may be located on a portion of such "receiving lot" within a district which allows a lesser #floor area ratio#, provided that the amount of such #floor area# or #dwelling units# to be located on the side of the district boundary permitting the lesser #floor area ratio# shall not exceed 20 percent of the basic maximum #floor area ratio# or number of #dwelling units# of the district in which such #bulk# is to be located.

81-635

Transfer of development rights by special permit

[EXISTING TEXT MOVED TO SECTION 81-632]

81-64

<u>Special Floor Area Provisions for Qualifying Sites</u> <u>Special Permit for Grand Central Public Realm Improvement</u> <u>Bonus</u>

For #non-residential buildings# or #mixed buildings# on #qualifying sites# in the East Midtown Subdistrict, the basic maximum #floor area ratios# of the underlying-districts shall apply as set forth in this Section. Such basic maximum #floor area ratio# on any #zoning lot# may be increased by bonuses or other #floor area# allowances only in accordance with the provisions of this Chapter, and the maximum #floor area ratio# with such additional #floor area# allowances shall in no event exceed the amount set forth for each underlying district in the following table:

THE CITY RECORD

	Means for Achieving Permitted FAR Levels on a #Zoning Lot# for #qualifying sites#	Grand C Transit Improve Zone Su	ement	<u>Park Av</u> Subarea		Other Tr Improve Zone Su	ement	Souther Subarea		<u>Norther</u> Subarea	
		<u>C5-2.5</u>	<u>C5-3</u>	<u>C5-2.5</u>	<u>C5-3</u>	<u>C5-2.5</u> <u>C6-4.5</u>	<u>C5-3</u> <u>C6-6</u>	$\frac{\underline{C5-2.5}}{\underline{C6-4.5}}$	<u>C5-3</u> <u>C6-6</u>	$\frac{\underline{\text{C5-2.5}}}{\underline{\text{C6-4.5}}}$	<u>C5-3</u> <u>C6-6</u>
A	Basic Maximum FAR				1	-			•	1	1
		12	<u>15</u>	12	<u>15</u>	12	<u>15</u>	12	<u>15</u>	12	<u>15</u>
<u>B</u>	Minimum #Floor Area# All	owances thr	ough ident	ified transi	t improven	nents (Section	on 81-641) i	f exceeding	<u>g base max</u>	<u>timum FAR</u>	1
		2.7	2.7	=	-	2.3	2.3	=	=	=	=
<u>C</u>	Maximum #Floor Area# All	owances th	rough ident	tified transi	t improver	nents (Secti	on 81-641)				
		<u>5.4</u>	<u>5.4</u>	=	=	<u>4.6</u>	<u>4.6</u>	=	=	=	=
D	<u>Maximum amount of trans</u> (Section 81-642)	ferable deve	elopment ri	ghts (FAR)	from landr	<u>nark #zonin</u>	n <u>g lots# tha</u> t	<u>t may be ut</u>	ilized on a	ı #qualifyin	<u>g site#</u>
		12.3	<u>9.3</u>	11	10	8.7	5.7	<u>9.6</u>	<u>6.6</u>	<u>6</u>	3
E	Maximum as-of-right #Floo	or Area Rati	o# on #qual	lifying sites	<u>#_</u>						
		27	27	23	<u>25</u>	23	23	21.6	21.6	18	<u>18</u>
<u>F</u>	Maximum FAR for transit	improvemer	nt special pe	ermit (Secti	on 81-644)		-		1		1
		<u>3</u>	3	=	=	3	3	=	=	=	=
<u>G</u>	Maximum FAR for public concourse special permit (Section 81-645)										
		<u>3</u>	3	3	<u>3</u>	3	3	<u>3</u>	<u>3</u>	<u>3</u>	3
H	Maximum Total FAR on a #	tqualifying	site#						-		
		<u>30</u>	<u>30</u>	26	<u>28</u>	26	26	24.6	24.6	21	21
EXIS	- TING TEXT DELETED]				L the b	sic #floor a	rea ratio# s	et forth in	Row A of t	he table in	Section

In order to facilitate the development of exceptional and sustainable #buildings# within the Vanderbilt Corridor as well as improvements to the pedestrian and mass transit circulation network in the vicinity of Grand Central Terminal, for #developments# and #enlargements# on #zoning lots# located within the Vanderbilt Corridor, as shown in

on #zoning lots# located within the vanderbilt Corridor, as shown in on Map 1 (Special Midtown District and Subdistricts) in Appendix A of this Chapter, the City Planning Commission may permit:

- (a) additional #floor area# for the provision of on-site or offsite, aboveor below-grade improvements to the pedestrian or mass transit circulation network in the Grand Central Subdistrict, in accordance with the provisions of Section 81-641 (Additional floorarea for the provision of public realm improvements); and
- (b) in conjunction with additional #floor area# granted pursuant to Section 81-641, modifications to #street wall# regulations, heightand setback regulations and mandatory district plan elements, provided such modifications are in accordance with the provisions of Section 81-642 (Permitted modifications in conjunction with additional floor area).

81-641

Additional floor area for Transit Improvements on Qualifying Sites

Additional floor area for the provision of public realm improvements

<u>All #developments# on #qualifying sites# located within the Grand</u> <u>Central Transit Improvement Zone Subarea, or the Other Transit</u> <u>Improvement Zone Subarea, as shown on Map 4 (East Midtown</u> <u>Subdistrict and Subareas) in Appendix A of this Chapter, that exceed</u> the basic #floor area ratio# set forth in Row A of the table in Section 81-64 (Special Floor Area Provisions for Qualifying Sites) shall comply with the provisions of this Section.

The Chairperson of the City Planning Commission shall allow, by certification, #floor area# on a #qualifying site# to be increased above the applicable basic maximum #floor area ratio# provided that such resulting increase in #floor area ratio# is not less than the minimum specified in Row B of Section 81-64, nor more than the maximum specified in Row C of such table, as applicable, and further provided that a public realm improvement, or a combination of public realm improvements, will be constructed in the Grand Central Transit Improvement Zone Subarea, or the Other Transit Improvement Zone Subarea, in accordance with the provisions of this Section.

- (a) The following requirements shall be completed prior to application for certification by the Chairperson:
 - The applicant shall select a public realm transit improvement project that has been identified on the Priority Improvement List in Section 81-682 (Priority Improvement List for Qualifying Sites) and is commensurate with the minimum #floor area# required, and results in a #floor area ratio# increase not exceeding the maximum #floor area ratio# permitted to be achieved through the provisions of this Section. The process for such selection is also set forth in Section 81-682;
 - (2) The applicant shall submit concept plans for the proposed transit improvement to the Chairperson and any applicable City or State agencies with jurisdiction over and control of the proposed improvement;

- (3) The applicant shall obtain and provide to the Chairperson a conceptual approval of the improvement from any applicable City or State agencies with jurisdiction over and control of the proposed improvement in letter form, wherein such agencies state that such improvements meet the technical requirements set forth in Section 81-682; and
- (4) the applicant shall execute agreements and legally enforceable instruments running with the land, setting forth the obligations of the owner and developer, their successors and assigns, to design and construct the improvement in accordance with the requirements of the applicable City or State agencies with jurisdiction over and control of the proposed improvement. A certified copy of such legal instruments shall be sent to the Chairperson.
- (b) The following items shall be submitted to the Chairperson as part of an application for certification:
 - (1) zoning calculations for the proposed #development# on the #qualifying site# showing the additional #floor area# associated with the completion of such transit improvement; and
 - (2) drawings, including but not limited to plans, sections, elevations, three-dimensional projections or other drawings deemed necessary or relevant by the Chairperson for the transit improvement.

The Chairperson shall allow, by certification, a reduction in, or waiver of, the minimum #floor area ratio# required pursuant to Row B of Section 81-64, where there are an insufficient number of available projects on the Priority Improvement List in Section 81-682. The Chairperson shall also allow, by certification, the maximum #floor area ratio# for a #qualifying site# to be increased beyond the limit set forth in Row C in the Table of Section 81-64, where the Metropolitan Transportation Authority requires improvements to the 5th Avenue and East 53rd Street Station to be combined in order to adequately phase improvements and avoid practical difficulties in operating the station.

When an applicant has submitted materials to the Chairperson that satisfy the requirements of paragraphs (a) and (b) of this Section, the Chairperson shall certify to the Department of Buildings that a #development# on a #qualifying site# is in compliance with the provisions of this Section. Such certification shall be a precondition to the issuance of any foundation permit or new building permit by the Department of Buildings allowing a #development# on a #qualifying site# in the Grand Central Transit Improvement Zone Subarea, or the Other Transit Improvement Zone Subarea.

No temporary certificate of occupancy shall be granted by the Department of Buildings for the portion of the #building# identified as utilizing the additional #floor area# granted pursuant to the provisions of this Section until the Chairperson of the City Planning Commission, acting in consultation with the applicable City or State agencies having jurisdiction over and control of the proposed improvement, has certified that the improvements are substantially complete and usable by the public. Such portion of the #building# shall be designated by the applicant in drawings included in the instruments filed pursuant to Paragraph (b) of this Section.

No permanent certificate of occupancy shall be granted by the Department of Buildings for the portion of the #building# utilizing such additional #floor area# until the improvements have finally been completed in accordance with the approved plans and such final completion has been approved by the Chairperson, acting in consultation with the applicable City or State agencies having jurisdiction over and control of the proposed improvement.

[EXISTING TEXT MOVED TO 81-633]

81-642

Transfer of development rights from landmarks to Qualifying Sites

Permitted modifications in conjunction with additional floorarea

The Chairperson of the City Planning Commission shall allow, by certification, a transfer of development rights from #zoning lots# occupied by #landmark buildings or other structures# within the East Midtown Subdistrict to a #qualifying site#, provided that the provisions of this Section are met.

- (a) The transfer of development rights shall be subject to the following conditions:
 - (1) For #qualifying sites# in the Grand Central Transit Improvement Zone Subarea, or the Other Transit Improvement Zone Subarea, as shown on Map 4 (East Midtown Subdistrict and Subareas), the applicant shall comply with the provisions of Section 81-641 (Additional floor area for Transit Improvements) prior to, or in conjunction with, meeting the requirements of this Section.
 - (2) The maximum amount of #floor area# that may be

transferred from a #granting lot# shall be the applicable basic maximum #floor area# set forth in Section 81-64 (Special Floor Area Provisions for Qualifying Sites), less the total #floor area# of all existing #buildings# on the landmark. #zoning lot#, and any previously transferred #floor area#. In no event shall a #granting lot# transfer any previously granted bonus #floor area# received for subway station improvements, #publicly accessible open areas# or the provision of district improvements pursuant to the provisions of this Chapter, or any preceding regulations.

- (3) For each #receiving lot#, the increased #floor area# allowed by the transfer of development rights pursuant to this Section shall not exceed the amount resulting in the maximum #floor area ratio# set forth in Row D of the table in Section 81-64.
- (4) Each transfer, once completed, shall irrevocably reduce the amount of #floor area# that may be #developed# or #enlarged# on the #granting lot# by the amount of #floor area# transferred. If the landmark designation is removed from the #landmark building or other structure#, the #landmark building or other structure# is destroyed or #enlarged#, or the #zoning lot# with the #landmark building or structure# is redeveloped, the #granting lot# may only be #developed# or #enlarged# up to the amount of permitted #floor area# as reduced by each transfer.
- (5) The owners of the #granting lot# and the #receiving lot# shall submit to the Chairperson a copy of the transfer instrument legally sufficient in both form and content to effect such a transfer. Notice of the restrictions upon further #development# or #enlargement# of the #granting lot# and the #receiving lot# shall be filed by the owners of the respective lots in the Office of the Register of the City of New York (County of New York), a certified copy of which shall be submitted to the Chairperson.

Both the transfer instrument and the notices of restrictions shall specify the total amount of #floor area# transferred and shall specify, by lot and block numbers, the #granting lot# and the #receiving lot# that are a party to such transfer.

- (6) A contribution shall be deposited by the applicant into the #Public Realm Improvement Fund#. Such contribution shall be equal to the greater of:
 - (i) <u>20 percent of the sales price of the transferred #floor</u> <u>area#; or</u>
 - (ii) an amount equal to 20 percent of the #Public Realm Improvement Fund Floor Price# multiplied by the amount of transferred #floor area#.
- (b) An application filed with the Chairperson for certification pursuant to this Section shall be made jointly by the owners of the #granting lot# and #receiving lot#. The following items shall be submitted to the Chairperson as part of an application for certification:
 - (1) For #qualifying sites# in the Grand Central Transit Improvement Zone Subarea, or the Other Transit Improvement Zone Subarea, materials that are sufficient to demonstrate compliance with the provisions of Section 81-641 (Additional floor area for transit improvements on qualifying sites);
 - (2) site plans and zoning calculations for the #granting lot# and #receiving lot#;
 - (3) materials to demonstrate the establishment of a program for the continuing maintenance of the #landmark building or other structure#;
 - (4) a report from the Landmarks Preservation Commission concerning the continuing maintenance program of the #landmark building or other structure#; and
 - (5) for those #receiving lots# that are contiguous to a lot occupied by Grand Central Terminal or a lot that is across a #street# and opposite the lot occupied by Grand Central Terminal, or, in the case of a #corner lot#, one that fronts on the same #street# intersection as the lot occupied by Grand Central Terminal, a report from the Landmarks Preservation Commission concerning the harmonious relationship of the #development# to Grand Central Terminal.

When an applicant has submitted materials to the Chairperson that satisfy the requirements of paragraphs (a) and (b) of this Section, the Chairperson shall certify to the Department of Buildings that a #development# on a #qualifying site# is in compliance with the provisions of this Section.

The execution and recording of such instruments and the payment of such non-refundable contribution shall be a precondition to the filing for or issuing of any building permit allowing more than the basic maximum #floor area ratio# for such #development# on a #qualifying site#.

A separate application shall be filed for each transfer of development rights to an independent #receiving lot# pursuant to this Section.

[EXISTING TEXT MOVED TO SECTION 81-634]

<u>81-643</u>

Special provisions for retaining non-complying floor area

A #non-complying commercial building# with #non-complying floor area# constructed prior to December 15, 1961 may be demolished and reconstructed on a #qualifying site# to retain the amount of preexisting #non-complying floor area# in accordance with the applicable district #bulk# regulations of this Chapter, upon certification by the Chairperson of the City Planning Commission to the Department of Buildings first, that prior to demolition, such #non-complying commercial building# complies with the provisions of Paragraph (a) of this Section, as applicable, and, subsequently, prior to reconstruction, the proposed #development# complies with the applicable provisions of Paragraph (b) of this Section.

 (a) A #non-complying commercial building# may be demolished to reconstruct pre-existing #non-complying floor area# pursuant to the provisions of Paragraph (b) of this Section, provided that calculations of the amount of #non-complying floor area# in such existing #non-complying commercial building# to be replaced in such reconstructed #building# shall be submitted to the Chairperson. Such calculations shall be shown on either the #building's# construction documents previously submitted for approval to the Department of Buildings at the time of such #building's# construction, #enlargement#, or subsequent_ alterations, as applicable; or on an as-built drawing set completed by a licensed architect prior to such #building's# demolition.

For the purpose of calculating the amount of #non-complying_floor area# to be retained on #zoning lots# with multiple existing #buildings# at the time of application, the maximum amount of #non-complying floor area# that is able to be reconstructed shall be equivalent to the #floor area# of the #zoning lot# at the time of application, less the total #floor area# of all existing #buildings# to remain.

Certification pursuant to the provisions of Paragraph (a) of this Section shall be a precondition to the issuance of any demolition permit by the Department of Buildings for a #zoning lot# reconstructing #non-complying floor area#. Such certification shall set forth the calculation of the amount of #non-complying floor area# which may be reconstructed pursuant to Paragraph (b) of this Section, as determined by the Chairperson.

- (b) Upon certification pursuant to Paragraph (a) of this Section, a #building# may reconstruct the amount of pre-existing #noncomplying floor area# calculated pursuant to such certification, provided that:
 - (1) All requirements for #qualifying sites# set forth in the definition in Section 81-613 (Definitions), inclusive are met; and
 - (2) A contribution shall be deposited by the applicant into the #Public Realm Improvement Fund#. Such contribution shall be an amount equal to 20 percent of the #Public Realm Improvement Fund Floor Price# multiplied by the amount of such pre-existing #non-complying floor area#.

The payment of the non-refundable contribution to the #East Midtown District Improvement Fund# pursuant to the provisions of Paragraph (b) of this Section, shall be a precondition to the issuance of any foundation permit or new building permit by the Department of Buildings allowing a #development# on a #qualifying site# or other site.

Any proposed #floor area# in the reconstructed #building# beyond the amount contained in the pre-existing #non-complying building# shall be obtained by utilizing the applicable provisions of Section 81-64 (Special Floor Area Provisions for Qualifying Sites). For the purposes of applying the provisions of such Section, the reconstructed #floor area ratio# shall be considered the basic maximum #floor area ratio#.

<u>81-644</u>

Special Permit for Transit Improvements

For #qualifying sites# located in the Grand Central Transit Improvement Zone Subarea, or the Other Transit Improvement Zone Subarea, as shown on Map 4 (East Midtown Subdistrict and Subareas) in Appendix A of this Chapter, the City Planning Commission may permit an increase in the amount of #floor area ratio# permitted on such #zoning lots#, up to the amount specified in Row F of the table in Section 81-64 (Special Floor Area Provisions for Qualifying Sites), as applicable, where subway station improvements are made in accordance with the provisions of Sections 81-292 (Subway station improvements) and Section 74-634 (Subway station improvements in Downtown Brooklyn and in Commercial Districts of 10 FAR and above in Manhattan). As a pre-condition to applying for such special permit, an applicant shall demonstrate that the maximum as-of-right #floor area ratio# set forth in Row E of the table in Section 81-64 has been achieved prior to, or in conjunction with the special permit application.

<u>81-645</u> <u>Special Permit for a Public Concourse</u>

For #qualifying sites#, the City Planning Commission may permit an increase in the amount of #floor area ratio# permitted on such #zoning lots#, up to the amount specified in Row G of the table in Section 81-64 (Special Floor Area Provisions for Qualifying Sites), as applicable, where an above-grade public concourse, in the form of an open or enclosed, publicly accessible space for public use and enjoyment, is provided on the #qualifying site#. Such publicly accessible spaces shall include amenities that are characteristic of #public plazas# or public atriums, as applicable, for the comfort and convenience of the public.

<u>As a pre-condition to applying for such special permit, an applicant</u> <u>shall demonstrate that the maximum as-of-right #floor area ratio# set</u> <u>forth in Row E of the table in Section 81-64 has been achieved prior to,</u> <u>or in conjunction with the special permit application.</u>

In order for the City Planning Commission to approve a special permit application for additional #floor area#, the Commission shall determine that such #development# complies with the conditions and application requirements of Paragraph (a), the findings of Paragraph (b) and the additional requirements of Paragraph (c) of this Section.

- (a) Applications shall include information and justification sufficient to provide the Commission with the basis for: evaluating the benefits to the general public; determining the appropriate amount of increased #floor area# to grant; and determining whether the applicable findings set forth in Paragraph (b) of this Section have been met. Such application materials shall also include initial plans for the maintenance of the proposed improvements.
- (b) The Commission shall find that:
 - (1) to the extent practicable, the open or enclosed public concourse will: consist of a prominent space of generous proportions and quality design that is inviting to the public; improve pedestrian circulation and provide suitable amenities for the occupants; front upon a #street# or a pedestrian circulation space in close proximity to and within view of, and accessible from, an adjoining sidewalk; provide or be surrounded by active #uses#; be surrounded by transparent materials; provide connections to pedestrian circulation spaces in the immediate vicinity; and be designed in a manner that combines the separate elements within such space into a cohesive and harmonious site plan, resulting in a high-quality public space; and
 - (2) the public benefit derived from the proposed public concourse merits the amount of additional #floor area# being granted to the proposed #development# pursuant to this special permit;
- (c) Prior to obtaining a foundation permit or building permit from the Department of Buildings, a written declaration of restrictions, in a form acceptable to the Chairperson of the City Planning Commission, setting forth the obligations of the owner to construct, and, where applicable, maintain and provide public access to public improvements provided pursuant to this Section, shall be recorded against such property in the Office of the Register of the City of New York (County of New York). Proof of recordation of the declaration of restrictions shall be submitted in a form acceptable to the Department of City Planning.

No temporary certificate of occupancy shall be granted by the Department of Buildings for the portion of the #building# utilizing increased #floor area# granted pursuant to the provisions of this Section until the required improvements have been substantially completed, as determined by the Chairperson of the City Planning Commission, and such improvements are usable by the public. Such portion of the #building# utilizing increased #floor area# shall be designated by the Commission in drawings included in the declaration of restrictions filed pursuant to this paragraph.

No permanent certificate of occupancy shall be granted by the Department of Buildings for the portion of the #building# utilizing increased #floor area# until all improvements have been completed in accordance with the approved plans, as determined by the Chairperson.

81-65

Special Floor Area Provisions for All Other Sites Special Permit for Transient Hotels

For #non-residential buildings# or #mixed buildings# on #nonqualifying sites# in the East Midtown Subdistrict, the basic maximum #floor area ratios# of the underlying-districts shall apply as set forth in this Section. Such basic maximum #floor area ratio# on any #zoning lot# may be increased by bonuses or other #floor area# allowances only in accordance with the provisions of this Chapter, and the maximum #floor area ratio# with such additional #floor area# allowances shall in no event exceed the amount set forth for each underlying district in the following table:

Row	Means for achieving permitted FAR on a #zoning lot# for all other sites	Grand Core Ar	<u>Central</u> rea	Any other Areas		
	other sites	<u>C5-3</u> <u>C6-6</u>	<u>C5-2.5</u> <u>C6-4.5</u>	<u>C5-3</u> <u>C6-6</u>	$\frac{\underline{\text{C5-2.5}}}{\underline{\text{C6-4.5}}}$	
A	Basic Maximum FAR	<u>15</u>	<u>12</u>	<u>15</u>	<u>12</u>	
B	Additional FAR for provision of a #public plaza# (Section 81-651)	=	=	1	1	
C	Total as-of-right FAR	<u>15</u>	<u>12</u>	<u>16</u>	<u>13</u>	
D	Additional FAR for subway station improvements through special permit (Section 81-652)	<u>3</u>	2.4	<u>3</u>	2.4	
E	Maximum FAR of a #landmark or other structure# for transfer purposes (Section 74-79)	<u>15</u>	<u>12</u>	<u>16</u>	<u>13</u>	
F	Maximum amount of transferable development rights from a landmark #zoning lot# that may be utilized on an #adjacent lot# (Section 74-79)	<u>No</u> limit	<u>2.4</u>	<u>No</u> limit	<u>2.4</u>	
G	<u>Maximum FAR</u> permitted on an #adjacent lot#	<u>No</u> limit	<u>14.4</u>	<u>No</u> limit	<u>14.4</u>	

[EXISTING TEXT REPLACED BY TEXT IN SECTION 81-621

Within the Vanderbilt Corridor, as shown on Map 1 (Special Midtown District and Subdistricts) in Appendix A of this Chapter, the City-Planning Commission may permit the #development# of a #building#containing a #transient hotel#, as listed in Use Group 5, or may permit the #conversion# or change of #use# within an existing #building# to a #transient hotel#, provided the Commission finds that the proposed #transient hotel# will:

- (<u>a</u>) be appropriate to the needs of businesses in the vicinity of Grand-Central Terminal; and
- (b) provide on-site amenities and services that will support the area's role as an office district. Such business-oriented amenities and services shall be proportionate to the scale of the #transient hotel# being proposed, and shall include, but shall not be limited to, conference and meeting facilities, and telecommunication services.

The Commission may prescribe additional conditions and safeguards to minimize adverse effects on the character of the surrounding area.

<u>81-651</u>

Floor area bonus for public plazas

For #non-qualifying sites# in Subareas outside the Grand Central Core Area, as shown on Map 4 (East Midtown Subdistrict and Subareas) in Appendix A of this Chapter, the basic maximum #floor area ratio# permitted on such #zoning lots# shall be increased, up to the amount specified in Row B of the table in Section 81-65 (Special Floor Area Provisions for All Other Sites), where a #public plaza# is provided in accordance with the provisions of Section 81-23 (Floor Area Bonus for Public Plazas).

<u>81-652</u>

Floor area bonus for subway station improvements

For #non-qualifying sites#, the City Planning Commission may permit an increase in the amount of #floor area ratio# permitted on such #zoning lots#, up to the amount specified in Row D of the table in Section 81-65 (Special Floor Area Provisions for All Other Sites), as applicable, where subway station improvements are made in accordance with the provisions of Sections 81-292 (Subway station improvements) and Section 74-634 (Subway station improvements in Downtown Brooklyn and in Commercial Districts of 10 FAR and above in Manhattan).

81-653

Special Permit for transfer of development rights from landmarks to non-qualifying sites

For #non-qualifying sites#, the City Planning Commission may permit the transfer of development rights from a #granting lot# to a #receiving lot#, pursuant to the provisions of Section 74-79 (Transfer of Development Rights from Landmark Sites), provided that:

- (a) the maximum amount of #floor area# that may be transferred from a #granting lot# shall be the applicable basic maximum #floor area# set forth in Section 81-65 (Special Floor Area Provisions for All Other Sites), less the total #floor area# of all existing #buildings# on the landmark #zoning lot#, and any previously transferred #floor area#. In no event shall a #granting lot# transfer any previously granted bonus #floor area# received for subway station improvements, #publicly accessible open areas# or the provision of district improvements pursuant to the provisions of this Chapter, or any preceding regulations;
- (b) for each #receiving lot#, the increased #floor area# allowed by the transfer of development rights pursuant to this Section shall not exceed the amount resulting in the maximum #floor area ratio# set forth in Row F of the table in Section 81-65; and
- (c) each transfer, once completed, shall irrevocably reduce the amount of #floor area# that may be #developed# or #enlarged# on the #granting lot# by the amount of #floor area# transferred.

<u>81-66</u>

Special Height and Setback Requirements

For #buildings# which are #developed# or #enlarged# within the East Midtown Subdistrict, the applicable height and setback regulations of Sections 81-26 (Height and Setback Regulations – Daylight Compensation), inclusive, and 81-27 (Alternative Height and Setback Regulations – Daylight Evaluation), inclusive, are modified by the provisions of this Section, inclusive.

81-661

Height and setback modifications for buildings in the Grand Central Core Area

[RELOCATED TEXT FROM SECTION 81-622]

Within the Grand Central Core Area, as shown on Map 4 (East Midtown Subdistricts and Subareas) in Appendix A of this Chapter, the provisions of Sections 81-26 (Height and Setback Regulations-Daylight Compensation) or 81-27 (Alternate Height and Setback Regulations-Daylight Evaluation) shall apply to all #buildings# on a #zoning lot#, except that:

- (a) where such #buildings# are governed by Section 81-26, no #compensating recess# shall be required for the #encroachment# of that portion of the #building# below 150 feet above #curb level#; or
- (b) where such #buildings# are governed by Section 81-27, the computation of daylight evaluation shall not include any daylight blockage, daylight credit, profile daylight blockage or available daylight for that portion of the #building# below 150 feet above #curb level#. However, the passing score required pursuant to Paragraph (i) of Section 81-274 shall apply.

<u>81-662</u>

Daylight Compensation modifications for qualifying sites

#Buildings# on #qualifying sites# in the East Midtown Subdistrict using the daylight compensation method of height and setback regulations may modify the provisions of Section 81-26 (Height and Setback Regulations-Daylight Compensation) as follows:

- (a) for the purposes of determining permitted #encroachments# and #compensating recesses# pursuant to Section 81-264 (Encroachments and compensating recesses):
 - (1) no #compensating recess# shall be required where #encroachments#, or portions thereof, are provided on the portion of the #building# below a height of 150 feet, as measured from #curb level#;
 - (2) #compensating recesses# provided for #encroachments#, or portions thereof, above a height of 400 feet, as measured from #curb level#, need not comply with the provisions of Paragraph (c)(1) of Section 81-264. In lieu thereof, for any portion of the #building# located above a height of 400 feet, the amount of #compensating recess# required for any particular level of the #building# shall be equal to the amount of #encroachment# provided at such level. The remaining provisions of Paragraph (c) of Section 81-264 shall continue to apply to such #compensating recess#; and
 - (3) For #buildings# on #qualifying sites# with frontage along Vanderbilt Avenue, a portion of Vanderbilt Avenue may be

considered part of the #zoning lot# for the purposes of determining permitted #encroachments# and #compensating recesses#. Such modified #zoning lot# shall be constructed by shifting the westerly boundary of the #zoning lot# to the westerly #street line# of Vanderbilt Avenue, and by prolonging the #narrow street lines# to such new westerly boundary. The Vanderbilt Avenue portion of such modified #zoning lot# may be considered a #compensating recess# for encroachments along such #building's narrow street frontage zone#, provided that any portion of the #building# fronting along Vanderbilt Avenue above a height of 100 feet, as measured from #curb level#, is setback a minimum 15 feet from the Vanderbilt Avenue #street line#, and further provided that the #street frontage zone# calculation along Park Avenue shall not include Vanderbilt Avenue;

- (b) for the purposes of determining the permitted length of #encroachments# pursuant to Section 81-265 (Encroachment limitations by length and height rules) the minimum length of recess required by Formula 2 in Paragraph (c) shall be modified to 20 percent of the length of the #front lot line#; and
- (c) for #buildings# on #qualifying sites# with frontage along Park Avenue, as an alternative to the setback requirements of Table A, B, or C in Paragraph (b) of Section 81-263 (Standard setback requirements), the Park Avenue wall of such #building# shall be set back behind the applicable #setback line# to the depth of the #setback line# required at that particular height, in accordance with the applicable requirements of Table D of this Section.

<u>Table D</u>

SETBACK REQUIREMENTS ON STREETS AT LEAST 140 WIDE Depth of #Setback Line# from #Street Line# at Stated Heights above #Curb Level#.

Height	<u>Depth of</u> #Setback Line#	<u>Height</u>	<u>Depth of</u> #Setback Line#
210	0.00	<u>470</u>	29.75
<u>220</u>	<u>1.00</u>	<u>480</u>	<u>30.50</u>
<u>230</u>	<u>2.50</u>	<u>490</u>	<u>31.50</u>
<u>240</u>	<u>4.25</u>	<u>500</u>	<u>32.00</u>
<u>250</u>	<u>5.50</u>	<u>510</u>	<u>33.00</u>
<u>260</u>	<u>7.00</u>	<u>520</u>	<u>33.50</u>
<u>270</u>	<u>8.75</u>	<u>530</u>	<u>34.50</u>
<u>280</u>	<u>10.00</u>	<u>540</u>	<u>35.00</u>
<u>290</u>	<u>11.25</u>	<u>550</u>	<u>35.50</u>
<u>300</u>	<u>12.75</u>	<u>560</u>	<u>36.00</u>
<u>310</u>	<u>14.25</u>	<u>570</u>	<u>37.00</u>
<u>320</u>	<u>15.25</u>	<u>580</u>	<u>37.50</u>
<u>330</u>	<u>16.25</u>	<u>590</u>	<u>38.00</u>
<u>340</u>	<u>17.50</u>	<u>600</u>	<u>38.50</u>
<u>350</u>	<u>18.75</u>	<u>610</u>	<u>39.00</u>
<u>360</u>	<u>19.75</u>	<u>620</u>	<u>39.75</u>
<u>370</u>	<u>21.00</u>	<u>630</u>	40.25
<u>380</u>	<u>21.75</u>	<u>640</u>	<u>41.00</u>
<u>390</u>	<u>23.00</u>	<u>650</u>	41.50
<u>400</u>	23.75	<u>660</u>	<u>41.75</u>
<u>410</u>	<u>25.00</u>	<u>670</u>	42.25
<u>420</u>	<u>25.75</u>	<u>680</u>	<u>43.00</u>
<u>430</u>	<u>26.75</u>	<u>690</u>	43.50
<u>440</u>	27.50	<u>700</u>	<u>43.75</u>
<u>450</u>	<u>28.50</u>	<u>710</u>	<u>44.25</u>
<u>460</u>	<u>29.25</u>	<u>Above 710</u>	*

*For every 10 feet of height above 710 feet, the depth shall increase by one foot.

<u>81-663</u> Daylight Evaluation modifications for qualifying sites

#Buildings# on #qualifying sites# in the East Midtown Subdistrict using the daylight evaluation method of height and setback regulations may modify the provisions of Section 81-27 (Alternate Height and Setback Regulations-Daylight Evaluation) as follows:

- (a) for the purposes of calculating the daylight evaluation score pursuant to Section 81-274 (Rules for determining the daylight evaluation score):
 - the computation of daylight evaluation shall not include any daylight blockage or profile daylight blockage for that portion of the #building# above the curved line representing 70 degrees in the applicable Daylight Evaluation Charts, and below a height of 150 feet above #curb level#;
 - (2) the computation of unblocked daylight squares which are below the curved line representing an elevation of 70 degrees, pursuant to Paragraph (c) of Section 81-274, may apply along designated #streets# where #street wall# continuity is required;
 - (3) the profile penalty for #profile encroachment#, set forth in Paragraph (a) of Section 81-274, shall not apply; and
 - (4) the provisions of Paragraph (i) of Section 81-274 shall be modified to require an overall passing score of 66 percent. However for #qualifying sites# with existing #buildings# with #non-complying floor area# to be reconstructed pursuant to the provisions of Section 81-643 (Special provisions for retaining non-complying floor area), the overall passing score of the #zoning lot#, as existing on [date of enactment], may be utilized as the passing score for the proposed #development# on the #qualifying site#;
- (b) for #buildings# on #qualifying sites# with frontage along Vanderbilt Avenue, a portion of Vanderbilt Avenue may be considered part of the #zoning lot# for the purposes of constructing the #daylight evaluation chart# pursuant to Section 81-272 (Features of the Daylight Evaluation Chart). Such modified #zoning lot# shall be constructed by shifting the westerly boundary of the #zoning lot# to the westerly #street line# of Vanderbilt Avenue, and by prolonging the #narrow street lines# to such new westerly boundary. Such modified #zoning lot# may be utilized to create a modified pedestrian view along Vanderbilt Avenue and intersecting #narrow streets# provided that:
 - (1) any portion of the #building# fronting along Vanderbilt Avenue above a height of 100 feet, as measured from #curb level#, is setback a minimum 15 feet from the Vanderbilt Avenue #street line#;
 - (2) #vantage points# along Vanderbilt Avenue are taken 30 feet west of the westerly #street line# instead of the #center line of the street#; and
 - (3) #vantage points# along #narrow streets# are taken from the corner of the modified #zoning lot#; and
- (c) for #buildings# with frontage along Park Avenue:
 - (1) for the purposes of establishing #vantage points# along Park Avenue to construct a #daylight evaluation chart# pursuant to the provisions of Section 81-272 (Features of the Daylight Evaluation Chart), the definition of #centerline of the street#, as set forth in Section 81-271 (Definitions), shall be modified along Park Avenue to be a line 70 feet from, and parallel to, the Park Avenue #street line# of the #zoning lot#; and
 - (2) for the purpose of plotting #buildings# on the #daylight evaluation chart# pursuant to Section 81-273 (Rules for plotting buildings on the daylight evaluation chart), Chart 4 (Daylight Evaluation Diagram – Park Avenue) in Appendix B of this Chapter, shall be utilized in lieu of the chart for #streets# 100 feet or more in width.

<u>81-67</u> Special Mandatory District Plan Element Requirements

For #buildings# which are #developed# or #enlarged# within the East Midtown Subdistrict, the applicable provisions of Section 81-40 (MANDATORY DISTRICT PLAN ELEMENTS) shall be modified in accordance with the provisions of this Section, inclusive.

<u>81-671</u> Special street wall requirements

[RELOCATED TEXT FROM SECTION 81-621]

The requirements of Section 81-43 (Street Wall Continuity Along Designated Streets) shall be applicable within the Subdistrict, except as modified in this Section.

#Buildings# with frontage on Park, Lexington, Madison and Vanderbilt Avenues, or Depew Place in the Grand Central Core Area, as shown on Map 4 (East Midtown Subdistrict and Subareas) in Appendix A of this Chapter, shall have a #street wall# within 10 feet of the #street line# of such #streets#.

On 42nd Street, the #street wall# shall be at the #street line#. The width of the required #street wall# shall be at least 80 percent of the length of the #front lot line#. The minimum height of such #street walls# without any setback shall be 120 feet above #curb level# or the height of the #building#, whichever is less, and the maximum height shall not exceed 150 feet above #curb level#. Where a #zoning lot# is bounded by the intersection of Park, Lexington, Madison and Vanderbilt Avenues, 42nd Street or Depew Place and any other #street#, these #street wall# height regulations shall apply along the full length of the #zoning lot# along the other #street# or to a distance of 125 feet from the intersection, whichever is less.

Beyond 125 feet from the intersection, the maximum height of the #street wall# above #curb level# shall not exceed 120 feet. For such #building#, the provisions of Section 81-262 (Maximum height of front wall at the street line) shall not be applicable.

However, the ten foot setback requirement of Section 81-263, Paragraph (a), shall apply only to those portions of the #building#_ above this height.

<u>81-672</u>

Sidewalk widenings

All sidewalk widenings provided pursuant to the provisions of this Section shall be improved as sidewalks to Department of Transportation standards, shall be at the same level as the adjoining public sidewalks, and shall be accessible to the public at all times. The design provisions set forth in Paragraph (f) of Section 37-53 (Design Standards for Pedestrian Circulations Spaces) shall apply, except as modified in this Section. All sidewalk widenings provided in accordance with the provisions of this Section shall constitute pedestrian circulation space, as required pursuant to Section 81-45 (Pedestrian Circulation Space).

(a) <u>Mandatory sidewalk widenings along Madison and Lexington</u> <u>Avenues</u>

#Developments# on #qualifying sites# with frontage along Madison and Lexington Avenues, shall provide mandatory sidewalk widenings as follows:

- (1) where such #development# is on a #zoning lot# which occupies the entire #block# frontage, a sidewalk widening shall be provided to the extent necessary so that a minimum sidewalk width of 20 feet is achieved, including portions within and beyond the #zoning lot#. However, no sidewalk widening need exceed 10 feet, as measured perpendicular to the #street line#;
- (2) where such #development# is on a #zoning lot# which does not occupy the entire #block# frontage, a sidewalk widening shall be provided where all existing #buildings# on the #block# frontage have provided such a widening. Such required widening shall match the amount of widened sidewalk provided on adjacent #zoning lots#, provided that no sidewalk widening need exceed 10 feet, as measured perpendicular to the #street line#.
- (b) Permitted sidewalk widenings

Sidewalk widenings may be provided, in accordance with the applicable size and design standards established in Section 37-50 (Pedestrian Circulation Space):

- (1) along #narrow streets# in the Grand Central Subarea, as shown on Map 4, for #developments# and #enlargements# on #zoning lots# with a #lot width# of 100 feet or more, as measured along such #narrow street line#; and
- (2) where a #street wall#, or portions thereof, is permitted to be located beyond the #street line# pursuant to the applicable provisions of Section 81-671 (Special Street Wall Requirements), inclusive.
- (c) Permitted obstructions

In the Grand Central Subarea, as shown on Map 4, awnings and canopies shall be permitted obstructions within a sidewalk widening provided that no structural posts or supports are located within any portion of the sidewalk or such widening.

<u>81-673</u>

<u>Mass transit access</u>

For #developments# on #qualifying sites# in the Grand Central Transit Improvement Zone Subarea, or the Other Transit Improvement Zone Subarea, as shown on Map 4 (East Midtown Subdistricts and Subareas) in Appendix A of this Chapter, involving ground level construction shall provide on certain #zoning lots# a transit easement. volume on such #zoning lot# for public access between the #street# and the below-grade subway station or rail mass transit facility.

Prior to filing any applications with the Department of Buildings

for an excavation permit, foundation permit, new building permit or alteration permit for a #development# or #enlargement#, the owner of the #zoning lot# shall file an application with the Metropolitan Transportation Authority (MTA) and the Chairperson of the City Planning Commission requesting a certification as to whether or not a transit easement volume is required on the #zoning lot#.

Within 60 days after receipt of such application, the MTA and the Chairperson shall jointly certify whether or not a transit easement volume is required on the #zoning lot#. Failure to certify within the 60-day period will release the owner from any obligation to provide a transit easement volume on such #zoning lot#.

When the MTA and the Chairperson indicate that a transit easement volume is required, the owner shall submit a site plan showing a proposed location and size of the transit easement volume that would provide access between the #street# and the below-grade subway station or rail mass transit facility and be compatible with the proposed #development# or #enlargement# on the #zoning lot# for joint approval and final certification by the MTA and the Chairperson. The MTA and the Chairperson shall comment on such site plan within 45 days after its receipt and may, within such 45 day period or following its expiration, permit the granting of an excavation permit while the location and size of the transit easement volume is being finalized. Upon joint approval of a site plan by the MTA and the Chairperson, copies of such certification shall be forwarded by the City Planning Commission to the Department of Buildings.

Legal instruments creating a transit easement volume shall be executed and recorded in a form acceptable to the City. The execution and recording of such instruments shall be a precondition to the issuance of any foundation permit, new building permit, or alteration permit by the Department of Buildings allowing a #development# or #enlargement#.

If a transit easement volume is required on the #zoning lot#, pursuant to the provisions of this Section, an off-street subway or rail mass transit access improvement may be constructed and maintained by either the owner of the #development# or #enlargement#, or the MTA, as follows:

- (a) where such mass transit access improvement is constructed and maintained by the owner of the #development# or #enlargement#:
 - (1) each square foot of mass transit access may constitute three square feet of pedestrian circulation space required pursuant to Section 81-45 (Pedestrian Circulation Space), not to exceed 3,000 square feet. Such mass transit access shall be measured in accordance with the provisions of Section 81-48 (Off-street Improvement of Access Rail Mass Transit Facility), and shall comply with the following:
 - (i) such mass transit access shall be improved to the standards set forth in Section 81-48 and shall be approved by the MTA;
 - (ii) where the #building's# lobby abuts such mass transit access, in addition to mass transit access to the #street#, such mass transit access shall provide a direct connection to the #building's# lobby which is open during normal business hours; and
 - (iii) such mass transit access shall provide directional #signs# in accordance with the provisions of Section 81-412 (Directions signs). Such #signs# shall be exempt from the maximum #surface area# of non-illuminated signs permitted by Section 32-642 (Non-illuminated signs); and
 - (2) No temporary certificate of occupancy shall be granted by the Department of Buildings for the #building# until the Chairperson of the City Planning Commission, acting in consultation with the MTA, has certified that the improvements are substantially complete and usable by the public.
- (b) where such mass transit access is constructed and maintained by the MTA:
 - (1) where construction of the transit easement volume by the MTA is not contemporaneous with the construction of the #development#:
 - (i) any underground walls constructed along the #front lot line# of a #zoning lot# shall contain a knockout panel, not less than twelve feet wide, below #curb level# down to the bottom of the easement. The actual location and size of such knockout panel shall be determined through consultation with the MTA; and
 - (ii) temporary construction access shall be granted to the MTÅ on portions of the #zoning lot# outside of the transit easement volume, as necessary, to enable construction within and connection to the transit easement volume; and

(2) in the event that the MTA has approved of obstructions associated with the #development# or #enlargement# within the transit easement volume, such as #building# columns or footings, such construction and maintenance shall exclude any such obstructions within the transit easement volume.

The floor space occupied by any transit easement volume shall not count as #floor area#.

81-674

Ground floor use provisions

(a) <u>Within the Vanderbilt Corridor Subarea</u>

[RELOCATED TEXT FROM SECTION 81-626]

For #developments# or #enlargements# on #zoning lots# located within the Vanderbilt Corridor Subarea, as shown on Map 4 (East Midtown Subdistrict and Subareas) in Appendix A of this Chapter, where a #building# fronts upon a designated retail #street#, as shown on Map 2 (Retail and & Street Wall Continuity), any portion of such #building's# ground floor level frontage along such designated retail #street# allocated to above- or below-grade public realm improvements provided in accordance with a special permit pursuant to Section 81-632 (Special Permit for transfer of development rights from landmarks to the Vanderbilt Corridor Subarea) or Section 81-633 (Special Permit for Grand Central public realm improvements) shall be excluded from the retail continuity requirements of Section 81-42 (Retail Continuity along Designated Streets).

(b) Within the Grand Central Core Area

[RELOCATED TEXT FROM SECTION 81-623]

For #buildings developed# or #enlarged# on the ground floor after August 26, 1992 in the Grand Central Core Area, as shown on Map 4, #building# lobby entrances shall be required on each #street# frontage of the #zoning lot# where such #street# frontage is greater than 75 feet in length, except that if a #zoning lot# has frontage on more than two #streets#, #building# entrances shall be required only on two #street# frontages. Each required #building# entrance shall lead directly to the #building# lobby. #Buildings developed# from May 13, 1982, to August 25, 1992, shall be subject to the provisions of Section 81-47 (Major Building Entrances).

Required #building# entrances on opposite #street# frontages shall be connected directly to the #building# lobby by providing a through #block# connection in accordance with Paragraph (h) of Section 37-53 (Design Standards for Pedestrian Circulation Spaces), except that such through #block# connection shall be located at least 50 feet from the nearest north/south #wide street#.

Each required #building# entrance shall include a #building# entrance recess area, as defined in Paragraph (b) of Section 37-53, except that for #developments# or #enlargements# with frontage on Madison or Lexington Avenues or 42nd Street, the width of a #building# entrance recess area shall not be greater than 40 feet parallel to the #street line# and there may be only one #building# entrance recess area on each such #street# frontage.

(c) <u>Along #narrow streets# of #qualifying sites# in the Grand Central</u> <u>Core Area</u>

For #developments# on #qualifying sites# in the Grand Central Core Area, as shown on Map 4, a minimum of 50 percent of a #building's# ground floor level #street wall# frontage along a #narrow street# shall be limited to retail, personal service or amusement #uses# permitted by the underlying zoning district regulations, but not including #uses# in Use Groups 6B, 6E, 7C, 7D, 8C, 8D, 9B, 10B, 11 and 12D or automobile showrooms or plumbing, heating or ventilating equipment showrooms. Such ground floor level retail, personal services or amusement #uses# shall comply with the transparency provisions of Section 81-42.

<u>81-675</u>

Curb cut restrictions and loading berth requirements

[RELOCATED AND MODIFIED TEXT FROM SECTION 81-624]

For #developments# or #enlargements# within the Grand Central Core Area, as shown on Map 4 (East Midtown Subdistrict and Subareas) in Appendix A of this Chapter, in addition to the provisions of Sections 81-30 (OFF-STREET PARKING AND LOADING REGULATIONS), inclusive, and 81-44 (Curb Cut Restrictions), the following shall apply:

(a) Loading berth provisions

For #through lots#, the required loading berth shall be arranged so as to permit head-in and head-out truck movements to and from the #zoning lot#.

However, the Commissioner of Buildings may waive such head-in and head-out requirements, provided that:

(1) the #zoning lot# has frontage along a #street# where curb

cuts accessing a loading berth are permitted, but there is no access to such #zoning lot# from the #street# due to the presence of:

- (i) <u>a #building# existing on (date of adoption) containing</u> #residences#;
- (ii) <u>a #non-residential building# existing on (date of</u> adoption) that is three or more #stories# in height; or
- (iii) a #building# designated as a landmark or considered a contributing #building# in an Historic District designated by the Landmarks Preservation Commission; or
- (2) there are subsurface conditions, ventilation requirements from below-grade infrastructure or other site planning constraints that would make accommodating such loading berths infeasible.
- (a) Curb cut provisions

The maximum width of any curb cut (including splays) shall be 15 feet for one-way traffic and 25 feet for two-way traffic. Curb cuts shall not be permitted on 47th Street between Park and Madison Avenues or on 45th Street between Depew Place and Madison Avenue.

81-676

Pedestrian circulation space requirements

[EXISTING TEXT FROM SECTION 81-625]

Any #development# or #enlargement# within the <u>Grand Central Core</u> <u>Area, as shown on Map 4 (East Midtown Subdistrict and Subareas) in</u> <u>Appendix A of this Chapter, Grand Central Subdistrict shall be subject</u> to the provisions of Sections 81-45 (Pedestrian Circulation Space), 81-46 (Off-street Relocation or Renovation of a Subway Stair) and 81-48 (Off-street Improvement of Access to Rail Mass Transit Facility), except that:

- (a) no arcade shall be allowed within the Subdistrict;
- (b) within the Subdistrict, a sidewalk widening may be provided only for a #building# occupying an Avenue frontage, provided that such sidewalk widening extends for the length of the full #block# front; and
- (c) for #developments# or #enlargements# on #zoning lots# located within the Vanderbilt Corridor <u>Subarea</u>, as shown on <u>Map 4 (East</u><u>Midtown Subdistrict and Subareas</u><u>)</u> 1 (Special Midtown District and <u>Subdistricts</u>) in Appendix A of this Chapter, up to a maximum of 3,000 square feet of on-site improvements to the public realm provided in accordance with a special permit pursuant to Section 81-635 (Transfer of development rights by special permit) or Section 81-64 (Special Permit for Grand Central Public Realm Improvement Bonus) may be applied toward the pedestrian circulation space requirement.

81-68

Additional Provisions for Qualifying Sites

81-681

Building Performance Requirements for Qualifying Sites

In order to ensure advancement of goals for the reduction of greenhouse gas emissions, #buildings# on #qualifying sites# shall either:

- (a) utilize a district steam system for the #building's# heating and hot water systems; or
- (b) the core and shell of such #building# shall exceed the standards of the chosen commercial building energy-efficiency compliance path within the 2016 New York City Energy Conservation Code (NYCECC), by three percent.

Compliance with the provisions of this Section shall be demonstrated to the Department of Buildings at the time of issuance of a new building permit for a #development# on a #qualifying site#.

<u>The City Planning Commission may, by rule, modify the standards of</u> <u>this Section, as necessary, to ensure that the environmental standards</u> <u>established herein, meet or exceed the current best practices in reducing</u> <u>greenhouse gas emissions.</u>

81-682

Priority Improvement List for Qualifying Sites

In accordance with the provisions of Section 81-641 (Additional floor area for Transit Improvements), any applicant for a #development# on a #qualifying site# in the Grand Central Transit Improvement Zone Subarea, or the Other Transit Improvement Zone Subarea, shall select a transit improvement, or combination thereof, to be completed in accordance with the provisions of this Section.

(a) Selecting an Improvement

An applicant shall select a transit improvement from the Priority Improvement List in Paragraph (b) of this Section based on the #floor area# such improvement generates relative to the minimum #floor area# required and maximum #floor area# permitted for completion of such improvement pursuant to Section 81-641, and based on the following geographical and technical considerations:

- (1) First, the applicant shall select a transit improvement in the same Subarea of the East Midtown Subdistrict as the proposed #development# on a #qualifying site#;
- (2) If none of the transit improvements on the Priority Improvement List meet the criteria of Paragraph (a)(1) of this Section, the applicant shall select a transit improvement on a transit route that passes through, and has stations or other facilities in the same Subarea of the East Midtown Subdistrict as the proposed #development# on a #qualifying site#;
- (3) If none of the transit improvements on the Priority Improvement List meet the criteria of paragraphs (a)(1) or (a)(2) of this Section, the applicant shall select any remaining improvement on the list.

In addition, applicants shall consult with the applicable City or State agencies with jurisdiction over and control of the proposed improvement to ensure that the selected improvement will meet the operational and long-term planning needs of the station or transit route, including any phasing requirements, and compliance with the Americans with Disabilities Act (ADA).

(b) The Priority Improvement List

The Priority Improvements List (the "Improvements List"), set forth in the tables below, details physical improvements to subway stations and other rail mass transit facilities in, or adjacent to, the East Midtown Subdistrict, that an applicant on a #qualifying site# may complete for additional #floor area#.

Three levels of improvements are available for completion, which, accordingly, generate three different amount of additional #floor area#:

- (1) Type 1 Improvements generate 40,000 square feet of #floor area#, and include new or expanded on-street station entrances, new or expanded on-street station entrances, new or expanded accessible routes for persons with physical disabilities between two levels of a station, and four or less new or reconfigured station stairs.
- (2) Type 2 Improvements generate 80,000 square feet of #floor area#, and include new or expanded station escalators, new or expanded accessible routes for persons with physical disabilities between three or more station levels, new or expanded paid areas of a station, including widened platforms or mezzanine levels, and more than four new or reconfigured station stairs.
- (3) Type 3 Improvements generate 120,000 square feet of #floor area#, and include large-scale renovations that significantly improve the environment of stations, and new connections between two or more stations.

In consultation with the Metropolitan Transportation Authority (MTA), the City Planning Commission may, by rule, modify such Improvements List to reflect new improvements needed in the transit network.

TABLE 1 PRIORITY IMPROVEMENT LIST

TYPE 1 IMPROVEMENTS

Location	Type of Improvement	<u>Transit Line</u>		
Lexington/53rd Street station	Replace escalator and stair connecting downtown Lexington platform to station with widened stair	Lexington Avenue Line/53rd Street Line		
Lexington/53rd Street station	<u>Provide new street</u> <u>entrance to uptown</u> <u>Lexington platform from</u> <u>50th Street</u>	Lexington Avenue Line/53rd Street Line		
Bryant Park station	<u>Provide ADA access</u> <u>between Flushing platform</u> <u>and mezzanine level</u>	<u>Flushing Line/</u> <u>Sixth Avenue</u> <u>Line</u>		
Bryant Park station	<u>Provide new street</u> <u>entrance from north side of</u> <u>West 42nd street</u>	<u>Flushing Line/</u> <u>Sixth Avenue</u> <u>Line</u>		
Bryant Park station	Provide ADA access between Sixth Avenue northbound platform and mezzanine level	<u>Flushing Line/</u> <u>Sixth Avenue</u> <u>Line</u>		

Bryant Park station	Provide ADA access between Sixth Avenue southbound platform and mezzanine level	<u>Flushing Line/</u> <u>Sixth Avenue</u> <u>Line</u>
59th Street station	<u>Provide new street</u> entrance from north side of <u>60th Street</u>	Lexington Avenue Line/Broadway- 60th Street Line
59th Street station	<u>Provide ADA access</u> <u>between local southbound</u> <u>platform and street level</u>	Lexington Avenue Line/Broadway- 60th Street Line
59th Street station	Provide ADA access between 60th Street line platform and mezzanine level	Lexington Avenue Line/Broadway- 60th Street Line
59th Street station	Provide new platform stair and widen existing stairs between 60th Street line platform and mezzanine level	Lexington Avenue Line/Broadway- 60th Street Line
5th and 53rd Street station	<u>Provide new street</u> entrance on west side of <u>Madison Avenue</u>	53rd Street Line
<u>Grand</u> <u>Central/42nd</u> <u>Street</u>	<u>Widen platform stairs</u> <u>at east end of Flushing</u> <u>platform</u>	<u>Flushing Line</u>
<u>Grand</u> <u>Central/42nd</u> <u>Street</u>	<u>Widen stairs between</u> Flushing and Lexington platforms	<u>Flushing Line</u>
TYPE 2 IMPROVE	MENTS	
Location	Type of Improvement	Transit Line
Lexington/53rd Street station	Provide widened escalator between 53rd street platform and mezzanine	Lexington Avenue Line/53rd Street Line
59th Street station	Provide ADA access between northbound platforms and 60th Street line mezzanine	<u>Lexington Avenue</u> <u>Line/Broadway-</u> <u>60th Street Line</u>
59th Street station	Provide ADA access between southbound platforms and 60th Street line mezzanine	Lexington Avenue Line/Broadway- 60th Street Line
47th/50th Street station	Provide two platform stairs and widen remaining platform stairs	<u>Sixth Avenue</u> <u>Line</u>
	-	
<u>Fifth and 53rd</u> <u>Street station</u>	<u>Provide new stairs to</u> multiple levels of station	<u>53rd Street Line</u>
		53rd Street Line 53rd Street Line
Street station Fifth and 53rd	<u>multiple levels of station</u> <u>Provide ADA access to</u>	
Street station Fifth and 53rd Street station Fifth and 53rd	multiple levels of station Provide ADA access to multiple levels of station Provide escalators to	53rd Street Line
Street stationFifth and 53rdStreet stationFifth and 53rdStreet stationFifth and 53rdStreet stationFifth and 53rd	Provide ADA access to multiple levels of station Provide escalators to multiple levels of station Provide escalators to multiple levels of station	53rd Street Line
Street stationFifth and 53rdStreet stationFifth and 53rd	multiple levels of station Provide ADA access to multiple levels of station Provide escalators to multiple levels of station Provide new mezzanine area Provide new access core between platforms and	53rd Street Line 53rd Street Line 53rd Street Line
Street stationFifth and 53rdStreet stationGrandCentral/42nd	multiple levels of station Provide ADA access to multiple levels of station Provide escalators to multiple levels of station Provide new mezzanine area Provide new access core between platforms and street level Expand paid area and add new platform stair between Flushing platform and upper mezzanine	53rd Street Line 53rd Street Line 53rd Street Line 53rd Street Line

Location	Type of Improvement	<u>Transit Line</u>
<u>Grand</u> <u>Central/42nd</u>	Renovation of remaining portions of Lexington	Flushing Line/ Lexington Avenue
Street station	mezzanine	Line

<u>81-683</u>

Criteria for Improvements in the Public Realm Improvement Concept Plan The #Public Realm Improvement Fund Governing Group# shall select priority improvements for the Public Realm Improvement Concept Plan (the "Concept Plan") in accordance with the provisions of this Section

<u>All improvements in the Concept Plan, which may be funded through</u> <u>contributions to the #East Midtown Public Realm Improvement</u> <u>Fund#, shall:</u>

- (a) be within the East Midtown Subdistrict, a location immediately adjacent thereto, or in a subway or rail mass transit facility with significant ridership into and out of the Subdistrict;
- (b) have a sponsoring agency a City or State agency as a project sponsor;
- (c) meet the definition of a capital project under Section 210 of the New York City Charter; and
- (d) consist of either:
 - (1) below-grade public realm improvements, including, but not limited to widening, straightening, expanding or otherwise enhancing the existing below-grade pedestrian circulation network, additional vertical circulation, reconfiguring circulation routes to provide more direct pedestrian connections to subway or rail mass transit facilities, or providing daylight access, or enhancements to noise abatement, air quality, lighting, finishes or rider orientation in new or existing passageways, or improved or new disabled access; or
 - (2) above-grade public realm improvements, including, but not limited to, pedestrian plazas that provide opportunities for passive recreation, or improvements along a street accommodating both vehicular and pedestrian access that may include pedestrian amenities, or streetscape, sidewalk, crosswalk and median enhancements.

<u>81-684</u>

Authorization to allow enlargements on qualifying sites

In conjunction with any application that would allow additional #floor area# permitted beyond the basic maximum #floor area# for a #qualifying site# set forth in Section 81-64 (Special Floor Area_ Provisions for Qualifying Sites), the City Planning Commission may authorize modifications to the definition of #qualifying site#_ set forth in Section 81-613, to allow #enlargements# on #qualifying sites#, provided that the Commission finds that such #enlargement# includes significant renovations to the existing #building# that will bring it, to the greatest extent feasible, up to contemporary space standards.

<u>81-685</u>

Special Permit to modify qualifying site provisions

In conjunction with any application that would allow additional #floor area# permitted beyond the basic maximum #floor area# for a #qualifying site# set forth in Section 81-64 (Special Floor Area Provisions for Qualifying Sites), the City Planning Commission may permit modifications to the certain criteria necessary to be considered a #qualifying site#, as well as height and setback regulations and mandatory plan elements, as set forth in Paragraph (a) of this Section, provided that the Commission determines that the application requirements set forth in Paragraph (b) and the findings set forth in Paragraph (c) of this Section are met.

- (a) The Commission may modify the following, whether singly or in any combination:
 - (1) the following #qualifying site# criteria:
 - (i) the requirement for #wide street# frontage, including the requirement that no existing #buildings# will remain on such #wide street# frontage, set forth in paragraphs (b) and (c) of the definition of a #qualifying site# in Section 81-613;
 - (ii) the #building# performance requirements in the Paragraph (f) of the definition of a #qualifying site# and Section 81-681 (Building Performance Requirements for Qualifying Sits); or
 - (iii) the requirement that the additional #floor area# permitted through the provisions of Section 81-64 be achieved exclusively through a #development#;
 - (2) the provisions for #zoning lots# divided by district boundaries set forth in Sections 77-02 Zoning Lots no Existing Prior to Effective Date of Amendment of Resolution), 77-21 (General Provisions) or 77-22 (Floor Area Ratio);
 - (3) the #street wall# regulations of Sections 81-43 (Street Wall Continuity Along Designated Streets) or 81-671 (Special street wall requirements), inclusive;
 - (4) the height and setback regulations of Sections 81-26 (Height

and Setback Regulations-Daylight Compensation), inclusive, 81-27 (Alternative Height and Setback Regulations-Daylight Evaluation), inclusive, or 81-66 (Special height and setback requirements); or

- (5) the mandatory district plan elements of Sections 81-42
 (Retail Continuity along Designated Streets), 81-44 (Curb Cut Restrictions), 81-45 (Pedestrian Circulation Space), 81-46 (Off-street Relocation or Renovation of a Subway Stair), 81-47 (Major Building Entrances), 81-48 (Off-street Improvement of Access to Rail Mass Transit Facility), 81-674 (Ground floor use provisions), 81-675 (Curb cut restrictions and loading berth requirements), 81-676 (Pedestrian circulation space requirements) or 37-50 (REQUIREMENTS FOR PEDESTRIAN CIRCULATION SPACE), inclusive, except that no modifications to the required amount of pedestrian circulation space set forth in Section 37-51 shall be permitted.
- (b) Application requirements

Applications for a special permit for modifications pursuant to this Section shall contain materials, of sufficient scope and detail, to enable the Commission to determine the extent of the proposed modifications. In addition, where modifications to #street wall# or height and setback regulations are proposed, any application shall contain the following materials, at a minimum:

- (1) drawings, including but not limited to, plan views and axonometric views, that illustrate how the proposed #building# will not comply with the #street wall# regulations of Section 81-43 (Street Wall Continuity Along Designated Streets), or as such provisions are modified pursuant to Section 81-671 (Special street wall requirements), as applicable, and that illustrate how the proposed #building# will not comply with the height and setback regulations of Sections 81-26 (Height and Setback Regulations – Daylight Compensation) or 81-27 (Alternate Height and Setback Regulations – Daylight Evaluation), or as such provisions are modified pursuant to Section 81-66 (Special Height and Setback Requirements), as applicable;
- (2) where applicable, formulas showing the degree to which such proposed #building# will not comply with the length and height rules of Section 81-26, or as such provisions are modified pursuant to Section 81-66; and
- (3) where applicable, #daylight evaluation charts# and the resulting daylight evaluation score showing the degree to which such proposed #building# will not comply with the provisions of Section 81-27 or as such provisions are modified pursuant to Section 81-66.

(c) <u>Findings</u>

The Commission shall find that such proposed modifications:

- to the definition of #qualifying site# are the minimum extent necessary, and are harmonious with the Subdistrict objective to protect and strengthen the economic vitality and competitiveness of East Midtown by facilitating the development of exceptional modern and sustainable office towers;
- (2) to the requirement for #wide street# frontage in the definition of #qualifying ground floor# will not unduly concentrate #bulk# towards the middle of the #block# to the detriment of the surrounding area;
- (3) to the #building# performance requirements in the definition of #qualifying ground floor# and Section 81-681:
 - (i) are necessary due to the presence of existing #buildings# on the site; and
 - (ii) will not detract from the incorporation of innovative sustainable design measures;
- (4) to regulations pertaining to #zoning lots# divided by district boundaries will result in better site planning;
- (5) to the mandatory district plan elements:
 - (i) will result in a better site plan for the proposed #development# or #enlargement# that is harmonious with the mandatory district plan element strategy of the #Special Midtown District#, as set forth in Section 81-41 (General Provisions); and
 - (ii) any adverse impact on retail continuity is minimized by a site plan that requires pedestrian-oriented #uses#

along the boundaries of any open or enclosed public areas within the #zoning lot#;

- (6) to the #street wall# or height and setback regulations:
 - (i) are necessary due to constraints or conditions of the #development# or #enlargement# and conditions imposed by the configuration of the site;
 - (ii) will not unduly obstruct the access of light and air to surrounding properties; and
 - (iii) will result in an improved distribution of #bulk# on the #zoning lot# that is harmonious with the height and setback goals of the #Special Midtown District# set forth in Section 81-251 (Purpose of height and setback regulations); and
 - (iv) the overall design of the #building# demonstrates an integrated and well-considered façade, taking into account factors such as #street wall# articulation, and fenestration, that creates a prominent and distinctive #building# which complements the character of the surrounding area; and constitutes a distinctive addition to the Midtown Manhattan skyline.

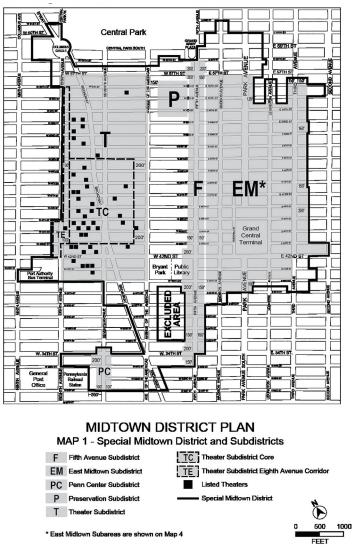
The Commission may prescribe appropriate conditions and safeguards to minimize adverse effects on the character of the surrounding area.

Appendix A

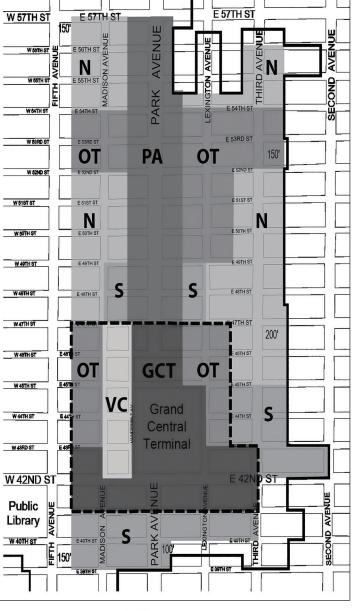
Midtown District Plan Maps

Map 1: Special Midtown District and Subdistricts

[REPLACE EXISTING MAP WITH THIS]



Map 4: East Midtown Subdistrict and Subareas



[NEW MAP TO BE ADDED]

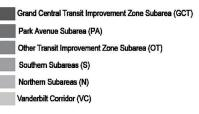
MIDTOWN DISTRICT PLAN

MAP 4 - East Midtown Subdistrict and Subareas

Grand Central Core Area

Special Midtown District

È

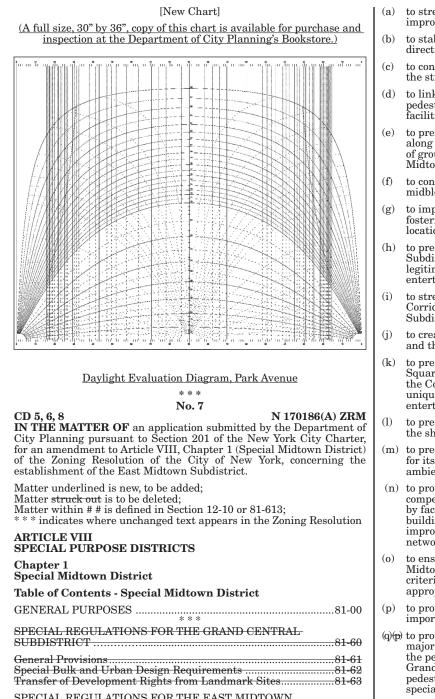


<u>Appendix B</u> Daylight Evaluation Diagrams

[MOVE EXISTING DAYLIGHT EVALUATION CHARTS INTO APPENDIX B]

* *

Chart 4. Daylight Evaluation Diagram – Park Avenue



 SPECIAL REGULATIONS FOR THE EAST MIDTOWN

 SUBDISTRICT
 81-60

 General Provisions
 81-61

 Special Use Provisions for the Vanderbilt Corridor
 81-62

 Special Floor Area Provisions for the Vanderbilt Corridor
 81-63

 Special Floor Area Provisions for Qualifying Sites
 81-64

 Special Floor Area Provisions for All Other Sites
 81-65

 Special Height and Setback Requirements
 81-66

 Special Mandatory District Plan Element Requirements
 81-67

 Additional Provisions for Qualifying Sites
 81-68

Appendix A - Midtown District Plan Maps District Maps (1 to 3 4)

Appendix B - Daylight Evaluation Charts (1 to 3 4)

Chapter 1 Special Midtown District

81-00 GENERAL PURPOSES

The "Special Midtown District" established in this Resolution is designed to promote and protect public health, safety and general welfare. These general goals include, among others, the following specific purposes:

- (a) to strengthen the business core of Midtown Manhattan by improving the working and living environments;
- (b) to stabilize development in Midtown Manhattan and provide direction and incentives for further growth where appropriate;
- (c) to control the impact of buildings on the access of light and air to the streets and avenues of Midtown;
- (d) to link future Midtown growth and development to improved pedestrian circulation, improved pedestrian access to rapid transit facilities, and avoidance of conflicts with vehicular traffic;
- (e) to preserve the historic architectural character of development along certain streets and avenues and the pedestrian orientation of ground floor uses, and thus safeguard the quality that makes Midtown vital;
- (f) to continue the historic pattern of relatively low building bulk in midblock locations compared to avenue frontages;
- (g) to improve the quality of new development in Midtown by fostering the provision of specified public amenities in appropriate locations;
- (h) to preserve, protect and enhance the character of the Theater Subdistrict as the location of the world's foremost concentration of legitimate theaters and an area of diverse uses of a primarily entertainment and entertainment-related nature;
- to strengthen and enhance the character of the Eighth Avenue Corridor and its relationship with the rest of the Theater Subdistrict and with the Special Clinton District;
- (j) to create and provide a transition between the Theater Subdistrict and the lower-scale Clinton community to the west;
- (k) to preserve, protect and enhance the scale and character of Times Square, the heart of New York City's entertainment district, and the Core of the Theater Subdistrict, which are characterized by a unique combination of building scale, large illuminated signs and entertainment and entertainment-related uses;
- (l) to preserve, protect and enhance the character of Fifth Avenue as the showcase of New York and national retail shopping;
- (m) to preserve the midblock area north of the Museum of Modern Art for its special contribution to the historic continuity, function and ambience of Midtown;
- (n) to protect and strengthen the economic vitality and competitiveness of the East Midtown Grand Central Subdistrict by facilitating the development of its exceptional and sustainable buildings within the Vanderbilt Corridor and enabling improvements to the pedestrian and mass transit circulation network;
- to ensure that development within the Vanderbilt Corridor East Midtown Subdistrict occurs on sites that meet sound site planning criteria and therefore can accommodate additional density as appropriate;
- (p) to protect and strengthen the role of landmark buildings as important features of the East Midtown Subdistrict;
- (Q(p) to protect and enhance the role of Grand Central Terminal as a major transportation hub within the City, to expand and enhance the pedestrian and mass transit circulation network connecting Grand Central Terminal to surrounding development, to minimize pedestrian congestion and to protect the surrounding area's special character;
- (r)(q) to expand the retail, entertainment and commercial character of the area around Pennsylvania Station and to enhance its role as a major transportation hub in the city;
- (s)(r) to provide freedom of architectural design within limits established to assure adequate access of light and air to the street, and thus to encourage more attractive and economic building forms without the need for special development permissions or "negotiated zoning"; and
- (t)(s) to promote the most desirable use of land and building development in accordance with the District Plan for Midtown and thus conserve the value of land and buildings and thereby protect the City's tax revenues.

81-01 Definitions

For purposes of this Chapter, matter in italics is defined in Sections 12-10, 81-261, or 81-271 or Section 81-613 (Definitions).

81-02 General Provisions 81-022

Applicability of Special Transit Land Use District regulations

Except as otherwise provided in Paragraphs (a), and (b) or (c) of this Section, wherever the #Special Transit Land Use District# includes an area which also lies within the #Special Midtown District#, as described in Paragraph (c) designated on the #zoning map# by the letters "MiD - TA", the requirements of the #Special Transit Land Use District#, as set forth in Article IX, Chapter 5, shall apply.

- (a) However, the requirements of Article IX, Chapter 5, shall be waived where the City Planning Commission certifies, in the case of a specific #development# otherwise subject to those requirements, that:
 - (1) the developer has agreed in a writing recorded against the property to implement a plan approved by the City Planning Commission and New York City Transit for off-street relocation of a subway stair entrance, in accordance with the requirements of Section 81-46 (Off-Street Relocation or Renovation of a Subway Stair); or
 - (2) the developer has agreed in a writing recorded against the property to implement a plan approved by the Commission and New York City Transit for the provision of a subway station improvement in accordance with the provisions of Section 74-634 (Subway station improvements in Downtown Brooklyn and in Commercial Districts of 10 FAR and above in Manhattan).
- (b) Where the requirements of Article IX, Chapter 5, are not waived, modifications of the underlying district #bulk# regulations as set forth in this Chapter shall prevail over any inconsistent #bulk# regulations in Article IX, Chapter 5.
- (c) In the East Midtown Subdistrict, the provisions of Paragraph (c) of Section 81-673 (Mass transit access) shall supersede the provisions of Section 95-031 (Selection of transit easement) and 95-052 (Special access facilities for persons with disabilities).
- (c) Within the #Special Midtown District#, the #Special Transit Land Use District# includes the area bounded by a line 100 feet west of Third Avenue, a line midway between East 53rd Street and East 54th Street, a line 160 feet east of Third Avenue (the #Special Midtown District# boundary) and a line midway between East 52nd Street and East 53rd Street.

* * *

81-03 District Plan

The regulations of this Chapter are designed to implement the #Special Midtown District# Plan.

The District Plan includes the following four three maps:

- Map 1 Special Midtown District and Subdistricts
- Map 2 Retail and Street Wall Continuity
- Map 3 Subway Station and Rail Mass Transit Facility Improvement Areas
- Map 4 East Midtown Subdistrict and Subareas

The maps are located in Appendix A of this Chapter and are hereby incorporated and made a part of this Resolution. They are incorporated for the purpose of specifying locations where special regulations and requirements set forth in the text of this Chapter apply.

81-04

Subdistricts and Subareas

In order to carry out the purposes and provisions of this Chapter, five special Subdistricts are established within the #Special Midtown District#. In each of these Subdistricts certain special regulations apply which do not apply in the remainder of the #Special Midtown District#. The Subdistricts are outlined on Map 1 (Special Midtown District and Subdistricts) in Appendix A of this Chapter.

The Subdistricts, together with the Sections of this Chapter specially applying to each, are as follows:

Subdistricts	Sections Having Special Application
Penn Center Subdistrict	81-50
East Midtown Grand Central Subdistrict	81-60
Theater Subdistrict	81-70
Fifth Avenue Subdistrict	81-80
Preservation Subdistrict	81-90

The Subdistricts are also subject to all other regulations of the #Special Midtown District# and, where applicable pursuant to Section 81-023, the #Special Clinton District# and the underlying districts, except

as otherwise specifically provided in the Subdistrict regulations themselves.

Within the East Midtown Subdistrict, certain special regulations apply to Subareas, which do not apply within the remainder of the Subdistrict. Such Subareas are established, as follows:

Grand Central Transit Improvement Zone Subarea

Northern Subarea

Other Transit Improvement Zone Subarea

Park Avenue Subarea

Southern Subarea

Vanderbilt Corridor Subarea

The entirety of the Vanderbilt Corridor Subarea and the Grand Central Transit Improvement Zone Subarea as well as the portions of the Other Transit Improvement Zone Subarea south of East 48th Street, are hereinafter referred to as the Grand Central Core Area.

These Subareas, as well as the boundary of the Grand Central Core Area, are shown on Map 4 (East Midtown Subdistrict and Subareas) in Appendix A of this Chapter.

81-067

Modification of provisions for minimum base height and street wall location in Historic Districts

Within the Special Midtown District, for any #zoning lot# located in a Historic District designated by the Landmarks Preservation Commission, any applicable provisions relating to minimum base height and #street wall# location requirements as modified in Sections 81-43 (Street Wall Continuity Along Designated Streets), 81-621 81-671 (Special street wall requirements) pertaining to the East Midtown Grand Central Subdistrict, 81-75 (Special Street Wall and Setback Requirements) pertaining to the Theater Subdistrict, 81-83 (Special Street Wall Requirements) pertaining to the Fifth Avenue Subdistrict, and 81-90 (SPECIAL REGULATIONS FOR PRESERVATION SUBDISTRICT) pertaining to mandatory #street walls# may be modified pursuant to Sections 23-66 and 35-65 (Height and Setback Regulations for Quality Housing Buildings).

* * *

81-10 USE REGULATIONS

81-11

Modifications of Use Regulations in Subdistricts

- The #use# regulations of the underlying districts are modified in:
- (a) the East Midtown Subdistrict in accordance with the provisions of Section 81-62 (Special Use Provisions), inclusive;
- (b) the Theater Subdistrict in accordance with the provisions of Sections 81-72 (Use Regulations Modified) and 81-73 (Special Sign and Frontage Regulations); and are modified in
- (c) the Fifth Avenue Subdistrict in accordance with the provisions of Section 81-82 (Special Regulations on Permitted and Required Uses).

81-20 PULK PECILI ATION

BULK REGULATIONS

81-21 Floor Area Ratio Regulations

The #floor area ratio# regulations of the underlying districts are modified in accordance with the provisions of this Section or Section 81-241 (Maximum floor area ratios for a residential building or the residential portion of a mixed building). However, the provisions of this Section, inclusive, shall not apply to #non-residential buildings# or #mixed buildings# in the East Midtown Subdistrict, where the special #floor area# provisions of Sections 81-62, 81-63, or 81-64 shall apply.

81-211 Maximum floor area ratio for non-residential or mixed buildings

- (a) For #non-residential buildings# or #mixed buildings#, the basic maximum #floor area ratios# of the underlying districts shall apply as set forth in this Section.
- (b) In the #Special Midtown District#, the basic maximum #floor area ratio# on any #zoning lot# may be increased by bonuses or other #floor area# allowances only in accordance with the provisions of this Chapter, and the maximum #floor area ratio# with such additional #floor area# allowances shall in no event exceed the amount set forth for each underlying district in the following table:

MAXIMUM FLOOR AREA ALLOWANCES FOR SPECIFIED FEATURES AND MAXIMUM FLOOR AREA RATIOS BY DISTRICTS

[REMOVE GRAND CENTRAL SUBDISTRICT FROM CHART. PROVISIONS REPLACED BY THOSE IN SECTION 81-60]

Means for Achieving		Maximum #Floor Area Ratio# (FAR)							
Permit- ted FAR Levels o	0	-€)utside th		Central odistrict			Central odistrict	
a #Zonir Lot#		C5P	C6-4 C6-5 M1-6	$\begin{array}{c} \text{C5-2.5} \\ \text{C6-4.5} \\ \text{C6-5.5} \\ \text{C6-} \\ 6.5 \end{array}$	C6-7T	C5-3 C6-6 C6-7	-C5- 2.5	-C5-3 C6-6	
B.	Ba	sic Ma	ximum FA	R					
		8.0	10.0	12.0	14.0	15.0	-12.0	-15.0	
B.	Ma wio	ximun le Ince	n As-of-Rig ntives), #I	ght #Floo Public pla	or Area# azas# (S	Allowan ection 81	ces:(Dis l-23)	strict-	
			1.01,2	1.01,3		1.0 ²			
B.	Ma	ximun	n Total FA	R with A	s-of-Rig	ht Incen	tives		
		8.0	$11.0^{\scriptscriptstyle 1,2,78}$	13.01,3	14.0	16.0	-12.0	-15.0	
С.	(Di	strict-v	n Special I wide Incer '4-634)					nents	
			2.01,67	2.4^{1}		3.0	-2.4	3.0	
D.		ximun	n Total FA s	R with I	District-v	vide and	As-of-R	light	
		8.0	12.0	14.4	14.0	18.0	-14.4	-18.0	
F.	Cer	nter Su	n Special H Ibdistrict: 74-634)						
			2.0			3.0			
G.			n Total FA ter Subdis			ht, Distr	ict-wide	e and	
			12.0			18.0			
H.		Maximum As-of-Right #Floor Area# Allowances in Theater Subdistrict:							
	De	velopm	ent rights	(FAR) of	a "grant	ing site"	(Section	81-744)	
			10.0	12.0	14.0	15.0			
	(FA	Maximum amount of transferable development rights (FAR) from "granting sites" that may be utilized on a "receiving site" (Section 81-744(a))							
			2.0	2.4	2.8	3.0			
	Inc	lusion	ary Housi	ng (Secti	ons 23-9	0 and 81	-22)		
			2.0^{4}						
I.			n Total FA es in Thea			ht #Floo	r Area#	1	
			12.0	14.4	16.8	18.0			
J.			n #Floor A venue Corr				orizatio	n in	
			2.4						
K.			n Total FA ct Authori		s-of-Rig	ht and T	heater		
			14.4	14.4	16.8	18.0			
L.			n Special I Subdistrict		Floor Are	ea# Allow	vances	in	
	Rel	habilit	ation of "li	sted the	aters" (S	ection 8	1-745)		
			4.4	2.4	2.8	3.0			
M.	Ma wio	ximun le and	n Total FA As-of-Rigł	R with T nt Incent	heater S tives	Subdistri	ct, Dist	rict-	

		8.0	14.4	14.4	16.8	18.0			
N.	Ma	ximur	n FAR of L	lots Invo	lving La	ndmarks	3:		
Maximum FAR of a lot containing non-bonusable landmark (Section 74-711 or as-of-right)									
		8.0	10.0	12.0	14.0	15.0	-12.0	-15.0	
Development rights (FAR) of a landmark lot for transfer purposes (Section 74-79)									
		8.0	10.0	13.0^{5}	14.0	16.0	-12.0	-15.0	
Maximum amount of transferable development rights (FAR) from a landmark #zoning lot# that may be utilized on: an "adjacent lot" (Section 74-79)									
	(a) an "adjacent lot" (Section 74-79)								
		1.6	2.0	2.4	No Limit	No Limit	-2.4	- No Limit	
	(b)		a "receivii	ng lot" (S	ection 8	1-634)	1		
							-1.0	-1.0	
	(c)		a "receivii	n g lot" (S	ection 8	1-635)			
-							-9.6	-6.6	
	(d)		a "receivir (Section 8	n g lot" loc 1-635)	eated in	the Vand	lerbilt (Corridor	
								-15.0	
θ.		and Ce	ı #Floor A ı ntral Publ						
								-15.0	
0.1	Dev Sul	velopm odistri	n Total FA lent Rights ct Incentiv entives	s from La	andmarl	x #Zoning	g Lot#, '	Theater As-of-	
		9.6	14.4	14.4	No Limit	No Limit	-21.6	- No⁶- Limit	
				1	L	I	I	11	
1	Not avai Subdistr		or #zoning re	; lots# loo	cated wh	olly with	nin The	ater	
2	Not avai	lable v	vithin the	Eighth A	venue (Corridor			
3			vithin 100						
4	Applicat located v	le only vithin	v within th the #Speci	at porticial Clinto	on of the on Distri	Theater ict#	Subdis	trict also	
5	12.0 in p Core	ortion	of C6-5.5	District	within tl	he Theat	er Subd	listrict	
6	Limited to 21.6 FAR on a "receiving lot" pursuant to Section 81- 635 in the Grand Central Subdistrict, and limited to 30.0 FAR on a #zoning lot# located within the Vanderbilt Corridor, pursuant to Sections 81-635 or 81-64 in the Grand Central Subdistrict								
67-	Not avai Avenue		on west sid or	e of Eigh	nth Aven	ue withi	n the E	ighth	
7 8	Avenue a	and fro Retent	g lots# wit ontage on V ion of floor es)	West 34^{th}	Street,	pursuan	t to Sec	tion	

81 - 212

Special provisions for transfer of development rights from landmark sites

The provisions of Section 74-79 (Transfer of Development Rights from Landmark Sites) shall apply in the #Special Midtown District#, subject to the modification set forth in this Section and Sections 81-254, 81-266 and 81-277 pertaining to special permits for height and setback modifications, Section 81-747 (Transfer of development rights from landmark theaters) and Section 81-85 (Transfer of Development Rights from Landmark Sites).

The provisions of Section 74-79 pertaining to the meaning of the term "adjacent lot" in the case of lots located in C5-3, C5-5, C6-6, C6-7 or C6-9 Districts are modified to apply in the #Special Midtown District# where the "adjacent lot" is in a C5-3, C6-6, C6-7, C6-5.5, C6-6.5 or C6-7T District.

The provisions of Paragraph (c) of Section 74-792 as applied in the #Special Midtown District# shall be subject to the restrictions set forth in the table in Section 81-211 on the development rights (FAR) of a landmark "granting lot" for transfer purposes.

Wherever there is an inconsistency between any provision in Section 74-79 and the table in Section 81-211, the table in Section 81-211 shall apply.

[EXISTING PROVISION MOVED TO SECTION 81-63]

Within the Grand Central Subdistrict, any transfer of development rights from a landmark site may be made pursuant to either Section 74-79, or Section 81-63 (Transfer of Development Rights from Landmark Sites), but not both.

For #developments# or #enlargements# in C5-3, C6-6, C6-7 and C6-7T Districts, the City Planning Commission may also modify or waive the requirements of Section 23-86 (Minimum Distance Between Legally Required Windows and Walls or Lot Lines) and requirements governing the minimum dimensions of a #court#, where:

- (a) the required minimum distance as set forth in Section 23-86 is provided between the #legally required windows# in the #development# or #enlargement# and a wall or #lot line# on an adjacent #zoning lot# occupied by the landmark; and
- (b) such required minimum distance is provided by a light and air easement on the #zoning lot# occupied by the landmark #building or other structure#, and such easement is acceptable to the Department of City Planning and recorded in the County Clerk's office of the county in which such tracts of land are located.

For #developments# or #enlargements#, on #zoning lots# located in C5-3, C6-6, C6-7 and C6-7T Districts and with frontage on #streets# on which curb cuts are restricted, pursuant to Section 81-44, the Commission may also modify or waive the number of loading berths required pursuant to Section 36-62. In granting such special permit, the Commission shall find that:

- a loading berth permitted by Commission authorization, pursuant to Section 81-44, would have an adverse impact on the landmark #building or other structure# that is the subject of the special permit;
- (2) because of existing #buildings# on the #zoning lot#, there is no other feasible location for the required loading berths; and
- (3) the modification or waiver will not create or contribute to serious traffic congestion or unduly inhibit vehicular and pedestrian movement. For #developments# or #enlargements#, on #zoning lots# located in C5-3, C6-6, C6-7 and C6-7T Districts, the Commission may also modify the dimensions and minimum clear height required for pedestrian circulation space, pursuant to Sections 37-50 and 81-45. In granting such special permit, the Commission shall find that the modification will result in a distribution of #bulk# and arrangement of #uses# on the #zoning lot# that relate more harmoniously with the landmark #building or other structure# that is the subject of the special permit.

81-214 Special provisions within the Vanderbilt Corridor in the Grand Central Subdistrict

[EXISTING PROVISION MOVED TO SECTION 81-63]

For #developments# or #enlargements# on #zoning lots# located within the Vanderbilt Corridor, as shown on Map 1 (Special Midtown-District and Subdistricts) of Appendix A of this Chapter, additional #floor area# may be permitted by the City Planning Commission pursuant to Section 81-635 (Transfer of development rights by specialpermit) or Section 81-64 (Special Permit for Grand Central Public-Realm Improvement Bonus), or any combination thereof, up to the maximum permitted #floor area# set forth in the table in Section 81-211 (Maximum floor area ratio for non-residential or mixed buildings), respectively. In no event shall the total #floor area ratio# of the #zoning lot# resulting from such proposed #development# or #enlargement# exceed 30.0.

* * *

81-23

Floor Area Bonus for Public Plazas

Within the #Special Midtown District#, for each square foot of #public plaza# provided on a #zoning lot#, the basic maximum #floor area# permitted on that #zoning lot# under the provisions of Section 81-211 (Maximum floor area ratio for non-residential or mixed buildings) may be increased by six square feet, provided that in no case shall such bonus #floor area# exceed a #floor area ratio# of 1.0.

This Section shall be applicable in all underlying districts throughout the #Special Midtown District#, except that there shall be no #floor area# bonus for a #public plaza# that is:

- (a) on #zoning lots# in the C5P District within the Preservation Subdistrict;
- (b) within 50 feet of a #street line# of a designated #street# on which retail or #street wall# continuity is required, pursuant to Sections 81-42 (Retail Continuity Along Designated Streets) or 81-43 (Street Wall Continuity Along Designated Streets);
- (c) on a #zoning lot#, any portion of which is within the Theater Subdistrict Core, as defined in Section 81-71 (General Provisions); and
- (d) on #zoning lots#, any portion of which is in the Grand Central Subdistrict Core Area, as shown on Map 4 (East Midtown Subdistrict and Subareas) in Appendix A of this Chapter, or on #qualifying sites#, as defined in Section 81-613, in any other subarea of the East Midtown Subdistrict.

All #public plazas# provided within the #Special Midtown District# shall comply with the requirements for #public plazas# set forth in Section 37-70, inclusive.

A major portion of a #public plaza# may overlap with a sidewalk widening which may be provided to fulfill the minimum pedestrian circulation space requirements set forth in Section 81-45 (Pedestrian Circulation Space), provided that the overlapping portion of the #public plaza# also conforms to the design standards of Section 37-50 (REQUIREMENTS FOR PEDESTRIAN CIRCULATION SPACE) for a sidewalk widening. Such sidewalk widening may be included in the major portion of a #public plaza# for purposes of calculating the proportional restrictions set forth in Section 37-715.

81-24

Floor Area, Lot Coverage and Building Spacing Regulations for Residential Uses

* * *

81-241

Maximum floor area ratios for a residential building or the residential portion of a mixed building

81-25

General Provisions Relating to Height and Setback of Buildings

81-253

Special provisions for Grand Central the East Midtown, Theater, Fifth Avenue, Penn Center and Preservation Subdistricts

The provisions of Sections 81-26 (Height and Setback Regulations – Daylight Compensation) and 81-27 (Alternate Height and Setback Regulations – Daylight Evaluation) are supplemented and modified by special provisions applying in the Fifth Avenue Subdistrict, as set forth in Sections 81-81 (General Provisions) and 81-83 (Special Street Wall Requirements) or in the Theater Subdistrict as set forth in Sections 81-71 (General Provisions) and 81-75 (Special Street Wall and Setback Requirements) or in the Grand Central East Midtown Subdistrict as set forth in Sections 81-61 (General Provisions) 81-62 (Special Street Wall requirements) and 81-622 (Special height and setback requirements) 81-66 (Special Height and Setback Regulations), inclusive, or Section 81-671 (Special street wall requirements.

The provisions of Sections 81-26 and 81-27 are not applicable in the Preservation Subdistrict, where height and setback is regulated by the provisions of Section 81-90 (SPECIAL REGULATIONS FOR PRESERVATION SUBDISTRICT), or in the Penn Center Subdistrict as set forth in Section 81-532 (Special street wall requirements). 81-254

Special permit for height and setback modifications

In the #Special Midtown District#, the City Planning Commission may modify the special height and setback regulations set forth in this Chapter only in accordance with the following provisions:

Section 74-711	(Landmark preservation in all districts) as modified by the provisions of Sections 81- 266 or 81-277 (Special permit for height and setback modifications)
Section 74-79	(Transfer of Development Rights from Landmark Sites) where development rights are transferred from a landmark site to an adjacent lot in a C5-3, C6-6 or C6-7 District, as modified by Section 81-212, and the total #floor area# on the adjacent lot resulting from such transfer exceeds the basic maximum #floor area ratio# by more than 20 percent. In

#floor area ratio# by more than 20 percent. In such cases, the granting of a special permit by the Commission for height and setback modifications shall be in accordance with the provisions of Sections 81-266 or 81-277

Section 81-066	(Special permit modifications of Section 81-254, Section 81-40 and certain Sections of Article VII, Chapter 7)
Section 81-632	(Special permit for transfer of development rights from landmarks to the Vanderbilt Corridor Subarea)
Section 81-64 81-633	(Special Permit permit for Grand Central public realm improvements Public Realm Improvement Bonus)
Section 81-685	(Special permit to modify qualifying site provisions)
Section 81-635	(Transfer of development rights by special permit).
	* * *

81-27

Alternative Alternate Height and Setback Regulations - Daylight Evaluation

81-271

Definitions

* * *

Daylight Evaluation Chart (DEC)

A graphic tool which permits objective measurements of portions of sky blocked by a #building# when it is viewed from a #vantage point#. There are three #daylight evaluation charts# for use with #street# widths of 60 feet, 75 to 80 feet and 100 feet and over, respectively. All #buildings# are drawn on the appropriate #daylight evaluation chart# to evaluate their compliance with the regulations of Section 81-27 (Alternate Height and Setback Regulations – Daylight Evaluation). The three #daylight evaluation charts# are presented located in Appendix A B of this Chapter. A fourth chart, also located in Appendix B, is available for use for #qualifying sites# in the East Midtown Subdistrict, as defined in Section 81-613, with frontage along Park Avenue.

* * *

81-40 MANDATORY DISTRICT PLAN ELEMENTS 81-41

General Provisions

The provisions of Section 81-40 (MANDATORY DISTRICT PLAN ELEMENTS) specify mandatory planning and urban design features. Requirements which apply generally or with minor specified exceptions throughout the #Special Midtown District# are fully set forth in the provisions of Section 81-40. For requirements which are not generally applicable but tied to specific locations within the District, the locations where these requirements apply are shown on Map 2 (Retail and Street Wall Continuity) or Map 3 (Subway Station and Rail Mass Transit Facility Improvement Areas) in Appendix A of this Chapter.

The provisions of Section 81-40 are all primarily oriented toward the accommodation and well-being of pedestrians. The requirements pertain to a number of elements which are interrelated and complement one another but are set forth in different sections because they can be treated separately. Sections 81-42 (Retail Continuity along Designated Streets), 81-43 (Street Wall Continuity along Along Designated Streets) and 81-44 (Curb Cut Restrictions) are a group of sections with closely related purposes concerned with amenity and the well-being and safety of pedestrians. Sections 81-45 to 81-48, inclusive, are all concerned primarily with pedestrian traffic circulation. Major #building# entrances are focal points of heavy pedestrian traffic, so that controls on the locations of these entrances, as set forth in Section 81-48, are closely related to the pedestrian circulation space requirements.

Special district plan requirements for the Penn Center Subdistrict are set forth in Section 81-50 (SPECIAL REGULATIONS FOR THE PENN CENTER SUBDISTRICT), for the Grand Central East Midtown Subdistrict are set forth in Section 81-60 (SPECIAL REGULATIONS FOR THE GRAND CENTRAL EAST MIDTOWN SUBDISTRICT), for the Theater Subdistrict are set forth in Section 81-70 (SPECIAL REGULATIONS FOR THEATER SUBDISTRICT), for the Fifth Avenue Subdistrict are set forth in Section 81-80 (SPECIAL REGULATIONS FOR FIFTH AVENUE SUBDISTRICT) and for the Preservation Subdistrict are set forth in Section 81-90 (SPECIAL REGULATIONS FOR PRESERVATION SUBDISTRICT).

* * *

81-412 Directions Directional signs

* * *

81-42 Retail Continuity along Along Designated Streets For #buildings developed# or #enlarged# after May 13, 1982, where the ground floor level of such #development# or #enlarged# portion of the #building# fronts upon a designated retail #street# (see Appendix A, Map 2), #uses# within #stories# on the ground floor or with a floor level within five feet of #curb level# shall be limited to retail, personal service or amusement #uses# permitted by the underlying zoning district regulations but not including #uses# in Use Groups 6B, 6E, 7C, 7D, 8C, 8D, 9B, 10B, 11 and 12D or automobile showrooms or plumbing, heating or ventilating equipment showrooms. Museums and libraries shall be permitted. A #building's street# frontage shall be allocated exclusively to such #uses#, except for:

Special #use# regulations apply along designated retail #streets# located within the boundaries of the Penn Center Subdistrict, the East Midtown Subdistrict, the Theater Subdistrict or the Fifth Avenue Subdistrict and #uses# along such designated #streets# shall be subject to the respective subdistrict retail requirements in Sections 81-531, 81-674, 81-72 and 81-82.

Special ground level and entertainment-related #use# regulations apply to #zoning lots# located within the Theater Subdistrict Core, as defined in Section 81-71 (General Provisions), and such #zoning lots# shall meet the ground level and entertainment-related #use# requirements of Section 81-72 (Use Regulations Modified).

* * *

81-60 SPECIAL REGULATIONS FOR THE EAST MIDTOWN GRAND CENTRAL SUBDISTRICT

81-61 General Provisions

In order to preserve and protect the character of the Grand Central-Subdistrict, as well as to expand and enhance the Subdistrict'sextensive pedestrian and mass transit circulation network, and to facilitate the development of exceptional and sustainable buildings within the Vanderbilt Corridor, special regulations are set forth in Section 81-60 (SPECIAL REGULATIONS FOR THE GRAND-CENTRAL SUBDISTRICT), inclusive, governing urban design and streetscape relationships, the transfer of development rights from landmarks, and the improvement of the pedestrian and mass transit circulation network.

Special regulations are set forth in this Section to protect and strengthen the economic vitality and competitiveness of East Midtown by facilitating the development of exceptional modern and sustainable office towers; enabling improvements to the aboveand below-grade pedestrian circulation network; protecting and strengthening the role of landmark buildings as important features of East Midtown; protecting and enhancing the role of Grand Central Terminal as a major transportation hub within East Midtown and the City; expanding and enhancing the pedestrian circulation network connecting Grand Central Terminal to surrounding development and minimizing pedestrian congestion; and protecting the surrounding area's iconic character. Such regulations establish special provisions governing maximum floor area, sustainability, urban design and streetscape enhancements, the transfer of development rights from landmarks, and the improvement of the surface and subsurface pedestrian circulation network in the East Midtown Subdistrict.

The regulations of Sections 81-60 (SPECIAL REGULATIONS FOR THE EAST MIDTOWN SUBDISTRICT), inclusive, are applicable only in the Grand Central East Midtown Subdistrict, the boundaries of which are shown on Map 1 (Special Midtown District and Subdistricts) and Map 4 (East Midtown Subdistrict and Subareas) in Appendix A of this Chapter. These regulations supplement or modify the provisions of this Chapter applying generally to the #Special Midtown District#, of which this Subdistrict is a part.

As set forth in Section 81-212 (Special provisions for transfer of development rights from landmark sites), transfer of development-rights from landmark sites may be allowed pursuant to Section 81-63.

The provisions of Section 81-23 (Floor Area Bonus for Public Plazas) are inapplicable to any #zoning lot#, any portion of which is located within the Grand Central Subdistrict.

Where the #lot line# of a #zoning lot# coincides with the boundary of the public place located at the southerly prolongation of Vanderbilt Avenue between East 42nd Street and East 43nd Street, such #lot line# shall be considered to be a #street line# for the purposes of applying the #use#, #bulk# and urban design regulations of this Chapter.

81-611 Special use provisions Applicability of regulations

[EXISTING PROVISIONS REPLACED BY TEXT IN SECTION 81-621]

(c) Except as provided in Paragraph (b) of this Section, within the Vanderbilt Corridor, as shown in on Map 1 (Special Midtown District and Subdistricts) in Appendix A of this Chapter, the #development# of a #building# containing a #transient hotel#, aslisted in Use Group 5, or the #conversion# or change of #use#within an existing #building# to a #transient hotel#, shall only beallowed by special permit of the City Planning Commission, pursuant to Section 81-65.

(d) In the event a casualty damages or destroys a #building# within the Vanderbilt Corridor, that was used as a #transient hotel# as of May 27, 2015, to an extent greater than the limits set forth in Section 52-53 (Buildings or Other Structures in All Districts), such #building# may be reconstructed and used as a #transient hotel# without obtaining a special permit, provided the #floor area# of such reconstructed #building# does not exceed the underlyingdistrict #floor area ratio# regulations.

The provisions of Section 81-60, inclusive, shall apply in the East Midtown Subdistrict as follows:

- (i) Section 81-61, inclusive, sets forth general provisions, applicability and definitions for the East Midtown Subdistrict;
- (j) Section 81-62, inclusive, sets forth special use provisions;
- (k) Section 81-63, inclusive, sets forth special #floor area# provisions for the Vanderbilt Corridor Subarea;
- (<u>l</u>) Section 81-64, inclusive, sets forth special #floor area# provisions for #qualifying sites#;
- (<u>m</u>) Section 81-65, inclusive, sets forth special #floor area# provisions for all other #zoning lots#;
- (n) Section 81-66, inclusive, sets forth certain height and setback modifications to the provisions of Sections 81-26 and 81-27;
- (<u>o</u>) Section 81-67, inclusive, sets forth certain modifications to the mandatory district plan elements of Section 81-40, inclusive; and
- (<u>p</u>) Section 81-68, inclusive, sets forth additional provisions pertaining to #qualifying sites#.

81-612

Applicability along district boundaries

For #zoning lots# divided by district boundaries, the underlying provisions shall apply, except as follows.

(a) For #qualifying sites# divided by district boundaries where both districts have the same maximum #floor area ratio# set forth in Rows E and H of the table in Section 81-64 (Special Floor Area Provisions for Qualifying Sites), the provisions of Section 33-16 (Special

Provisions for Zoning Lots Divided by District Boundaries) shall not apply. In lieu thereof, the #floor area# resulting from the provisions of Section 81-64, inclusive, may be located anywhere on the #zoning lot#.

- (b) For #zoning lots# divided by subarea boundaries, the provisions of Article VII, Chapter 7 shall apply.
- (c) For #zoning lots# with #landmark buildings or other structures# where more than 50 percent of the #lot area# is located within the #Special Midtown District#, and which #abut# the East Midtown Subdistrict boundary, such #zoning lot# may be considered as part of the Subdistrict for the purposes of transferring development rights pursuant to the applicable provisions of Sections 81-642 (Transfer of development rights from landmarks to qualifying sites) or 81-653 (Special permit for transfer of development rights from landmarks to non-qualifying sites). However, the maximum amount of #floor area# that may be transferred from a #granting lot#, or portion thereof, located outside the Special Midtown District shall be the maximum #floor area ratio# permitted under the applicable underlying zoning district.

81-613 Definitions

Adjacent lot

For the purposes of Section 81-60, inclusive, an "adjacent lot" is:

- (c) a #zoning lot# that is contiguous to the lot occupied by the designated #landmark building or other structure# or one that is across a #street# and opposite the lot occupied by such designated #landmark building or other structure#, or, in the case of a #corner lot#, one that fronts on the same #street# intersection as the lot occupied by such #landmark building or other structure#; and
- (d) in C5-3 or C6-6 Districts, a #zoning lot# that is contiguous to, or across a #street# and opposite another lot or series of lots that, except for the intervention of #streets# or #street# intersections, extend to the lot occupied by such designated #landmark building or other structure#. All such lots shall be in the same ownership (fee ownership or ownership as defined under #zoning lot# in Section 12-10 (DEFINITIONS)).

Granting lot

For the purposes of Section 81-60, inclusive, a "granting lot" shall mean a #zoning lot# that contains a #landmark building or other structure#. Such #granting lot# may transfer development rights pursuant to Sections 81-632 (Special permit for transfer of development rights from landmarks to the Vanderbilt Corridor Subarea), 81-642 (Transfer of development rights from landmarks to qualifying sites), or 81-653 (Special permit for transfer of development rights from landmarks to non-qualifying sites).

Landmark #building or other structure#

For the purposes of Section 81-60, inclusive, a "landmark #building or other structure" shall include any structure designated as a landmark by the Landmarks Preservation Commission pursuant to the New York City Charter and Administrative Code, but shall not include those portions of #zoning lots# used for cemetery purposes, statues, monuments or bridges. No transfer of development rights is permitted pursuant to this Section from those portions of #zoning lots# used for cemetery purposes, or any structures within historic districts, statues, monuments or bridges.

Non-qualifying site

For the purposes of Section 81-60, inclusive, a "non-qualifying site" shall refer to a #zoning lot# that does not meet the criteria for a #qualifying site# and is located in a subarea other than the Vanderbilt Corridor Subarea.

Public Realm Improvement Fund

For the purposes of Section 81-60, inclusive, the "Public Realm Improvement Fund" (the "Fund") shall be a separate account established for the deposit of contributions made when #developments# on #qualifying sites# in the East Midtown Subdistrict will exceed the basic maximum #floor area ratio# set forth in Section 81-64 (Special Floor Area Provisions for Qualifying Sites) through their utilization of the provisions of either Sections 81-642 (Transfer of development rights from landmarks to qualifying sites) or 81-643 (Special provisions for retaining non-complying floor area). The Fund shall be utilized, at the discretion of the #Public Realm Improvement Fund Governing Group#, to provide funding to implement improvements to the East Midtown Subdistrict, and its immediate vicinity.

Public Realm Improvement Fund Development Rights Valuation

For the purposes of Section 81-60, inclusive, the "Public Realm Improvement Fund Development Rights Valuation" ("Development Rights Valuation") shall be a value per square foot of transferable development rights in the East Midtown Subdistrict, which shall provide a basis for establishing a minimum contribution to the #Public Realm Improvement Fund#. As of [date of enactment] the Development Rights Valuation shall be set at \$393.00 per square foot.

When proposing an adjustment to the Development Rights Valuation, the Department of City Planning shall undertake a transferrable development rights valuation study conducted by qualified professionals utilizing industry best practices. The City Planning Commission shall, by rule, review and adjust the Development Rights Valuation, pursuant to the City Administrative Procedures Act not more than once every three years and not less than once every five years.

An applicant, upon written request to the Commission, may request a transferable development rights valuation study to determine any recent changes in market conditions within the Subdistrict. The study must be paid for by the applicant and completed within a one-year timeframe. The Department of City Planning shall initiate the study, to be conducted by qualified professionals utilizing industry best practices and the Commission shall, by rule, review and adjust the Development Rights Valuation pursuant to the City Administrative Procedures Act.

Public Realm Improvement Fund Governing Group

For the purposes of Section 81-60, inclusive, the "Public Realm Improvement Fund Governing Group" (the "Governing Group") shall be established to administer the #Public Realm Improvement Fund#, and shall consist of nine members: five members shall be representatives of City agencies, appointed by and serving at the pleasure of the Mayor; one member shall be a representative of the Office of the Manhattan Borough President; one member shall be a representative of the New York City Council member representing the City Council district encompassing the largest portion of the East Midtown Subdistrict; one member shall be a representative of Manhattan Community Board 5; and one member shall be a representative of Manhattan Community Board 6.

The Governing Group's purpose shall be to bolster and enhance East Midtown's status as a premier central business district with a highquality public realm, by allocating funds from the #Public Realm Improvement Fund# to implement above-grade or below-grade public realm improvement projects. The Governing Group shall establish and maintain a Public Realm Improvement Concept Plan ("Concept Plan"), for the purpose of creating a list of priority improvements, and shall have the authority to amend such Concept Plan, and associated list of improvements, as necessary. All priority improvements in the Concept Plan shall meet the criteria set forth in Section 81-683 (Criteria for improvements in the Public Realm Improvement Concept Plan).

The Governing Group shall adopt procedures for the conduct of its activities, which shall be consistent with the goals of the Subdistrict. All meetings of the Governing Group shall be open to the public with advance notice provided of all meetings and public hearings.

Qualifying site

For the purposes of Section 81-60, inclusive, a "qualifying site" shall refer to a #zoning lot#:

- (g) that is not located in the Vanderbilt Corridor Subarea;
- (h) that has frontage along a #wide street#;
- (i) where, at the time of #development#, either a portion of such #zoning lot's wide street# frontage is clear of #buildings or other structures#, or, the entire #block# frontage along such #wide street# is occupied by #landmark building or other structures#;
- (j) where a #building# is #developed# in accordance with the #floor area# provisions of Section 81-64 (Special Floor Area Provisions for Qualifying Sites);
- (k) where a maximum of 20 percent of the #floor area# permitted on such #zoning lot# is allocated to #residential uses#; and
- (<u>l</u>) where such #building# being #developed# complies with the performance requirements of Section 81-681 (Building energy design requirements for qualifying sites).

Receiving lot

For the purposes of Section 81-60, inclusive, a "receiving lot" shall mean a #zoning lot# to which development rights of a #granting lot# are transferred. Such #receiving lot# may receive a transfer of development rights pursuant to Sections 81-632 (Special permit for transfer of development rights from landmarks to the Vanderbilt Corridor Subarea), 81-642 (Transfer of development rights from landmarks to qualifying sites), or 81-653 (Special permit for transfer of development rights from landmarks to non-qualifying sites).

81-62

Special Bulk and Urban Design Requirements Use Provisions

[EXISTING PROVISIONS REPLACED BY TEXT IN SECTION 81-611]

In addition to the requirements set forth in Sections 81-25 (General Provisions Relating to Height and Setback of Buildings) and 81-40-(MANDATORY DISTRICT PLAN ELEMENTS), the provisions of this Section shall apply to a #zoning lot# having 50 percent or more of its #lot area# within the Grand Central Subdistrict. For the purposes of this Section, all such #zoning lots# shall be deemed to be entirelywithin the Subdistrict. If any of the provisions of Sections 81-25, 81-40 and 81-62 are in conflict, the regulations of this Section shall govern.

81-621

Special provisions for transient hotels Special street wall requirements

[EXISTING PROVISIONS REPLACED BY TEXT IN SECTION 81-671]

The requirements of Section 81-43 (Street Wall Continuity Along-Designated Streets) shall be applicable within the Subdistrict, except as modified in this Section.

#Buildings# with frontage on Park, Lexington, Madison and Vanderbilt Avenues, or Depew Place, shall have a #street wall# within 10 feet of the #street line# of such #streets#.

On 42nd Street, the #street wall# shall be at the #street line#. The width of the required #street wall# shall be at least 80 percent of the length of the #front lot line#. The minimum height of such #street walls# without any setback shall be 120 feet above #curb level# or the height of the #building#, whichever is less, and the maximum height shall not exceed 150 feet above #curb level#. Where a #zoning lot# is bounded by the intersection of Park, Lexington, Madison and Vanderbilt Avenues, 42nd Street or Depew Place and any other #street#, these #street wall# height regulations shall apply along the full length of the #zoning lot# along the other #street# or to a distance of 125 feet from the intersection, whichever is less:

Beyond 125 feet from the intersection, the maximum height of the #street wall# above #curb level# shall not exceed 120 feet. For such #building#, the provisions of Section 81-262 (Maximum height of frontwall at the street line) shall not be applicable.

However, the ten foot setback requirement of Section 81-263, Paragraph (a), shall apply only to those portions of the #building# above this height.

Within the East Midtown Subdistrict, as shown on Map 1 (Special Midtown District and Subdistricts) in Appendix A of this Chapter, the #development# of a #building# containing a #transient hotel#, as

listed in Use Group 5, or the #conversion# or change of #use# within an existing #building# to a #transient hotel#, shall only be allowed by special permit of the City Planning Commission.

However, in the event a casualty damages or destroys a #building# within the East Midtown Subdistrict that was used as a #transient hotel# as of May 27, 2015 in the Vanderbilt Corridor Subarea or on [date of enactment] in other Subareas, such #building# may be reconstructed and used as a #transient hotel# without obtaining a special permit, provided the #floor area# of such reconstructed #building# does not exceed the applicable basic maximum #floor area ratio# set forth in Section 81-60, inclusive.

To permit such a #transient hotel#, the Commission shall find that such #transient hotel# will:

- (c) be appropriate to the needs of businesses in the vicinity of the East Midtown area; and
- (d) provide on-site amenities and services that will support the area's role as an office district. Such business-oriented amenities and services shall be proportionate to the scale of the #transient hotel# being proposed, and shall include, but shall not be limited to, conference and meeting facilities, and telecommunication services.

The Commission may prescribe additional conditions and safeguards to minimize adverse effects on the character of the surrounding area.

81-622 Location of uses in mixed buildings Special height and setback requirements

EXISTING PROVISIONS REPLACED BY TEXT IN SECTION 81-661]

Within the Subdistrict, the provisions of Sections 81-26 (Height and Setback Regulations-Daylight Compensation) or 81-27 (Alternate-Height and Setback Regulations-Daylight Evaluation) shall apply to all #buildings# on a #zoning lot#, except that:

- (c) where such #buildings# are governed by Section 81-26, no #compensating recess# shall be required for the #encroachment# of that portion of the #building# below 150 feet above #curb level#; or
- (d) where such #buildings# are governed by Section 81-27, the computation of daylight evaluation shall not include any daylight blockage, daylight credit, profile daylight blockage or available daylight for that portion of the #building# below 150 feet above #curb level#. However, the passing score required pursuant to Paragraph (i) of Section 81-274 shall apply.

For #mixed buildings developed# on #qualifying sites#, the provisions of Section 32-422 (Location of floors occupied by commercial uses) are modified to permit the following #uses#, subject to the underlying zoning district regulations, on the same #story# as, or at any #story# above, #residential uses#, provided that no access exists between such #uses# at any level above the ground floor:

open or enclosed observation decks;

open or enclosed publicly-accessible spaces;

eating or drinking establishments, as listed in Use Groups 6A, 6C, 10A and 12A; $\,$

bowling alleys, as listed in Use Group 8A and 12A;

theaters, as listed in Use Group 8A;

commercial art galleries, as listed in Use Group 6C;

gymnasiums, used exclusively for basketball, handball, paddleball, racketball, squash and tennis, as listed in Use Group 9A;

wedding chapels and banquet halls, as listed in Use Group 9A;

enclosed skating rinks, as listed in Use Group 12A;

swimming pools and gymnasium #uses# which are #accessory# to any other #use# located within the #building#; and

#physical culture or health establishments# permitted pursuant to Section 73-36.

For such <code>#uses#</code>, the provisions of Section 32-41 (Enclosure within Buildings) shall not apply.

81-623

Building lobby entrance requirements

[EXISTING PROVISIONS REPLACED BY TEXT IN PARAGRAPH (b) OF SECTION 81-674]

For #buildings developed# or #enlarged# on the ground floor after August 26, 1992, #building# lobby entrances shall be required on each #street# frontage of the #zoning lot# where such #street# frontage is greater than 75 feet in length, except that if a #zoning lot# hasfrontage on more than two #streets#, #building# entrances shall be required only on two #street# frontages. Each required #building#entrance shall lead directly to the #building# lobby. #Buildingsdeveloped# from May 13, 1982, to August 25, 1992, shall be subject to the provisions of Section 81-47 (Major Building Entrances).

Required #building# entrances on opposite #street# frontages shall be connected directly to the #building# lobby by providing a through #block# connection in accordance with Paragraph (h) of Section 37-53 (Design Standards for Pedestrian Circulation Spaces), except that such through #block# connection shall be located at least 50 feet from the nearest north/south #wide street#.

Each required #building# entrance shall include a #building# entrance recess area, as defined in Paragraph (b) of Section 37-53, except that for #developments# or #enlargements# with frontage on Madison or Lexington Avenues or 42nd Street, the width of a #building# entrance recess area shall not be greater than 40 feet parallel to the #street line# and there may be only one #building# entrance recess area on each such #street# frontage.

81-624

Curb cut restrictions and loading berth requirements

[EXISTING PROVISIONS REPLACED BY TEXT IN SECTION 81-675]

In addition to the provisions of Section 81-44 (Curb Cut Restrictions), for a #through lot#, the required loading berth shall be arranged so as to permit head-in and head-out truck movements to and from the #zoning lot#.

The maximum width of any curb cut (including splays) shall be 15 feet for one-way traffic and 25 feet for two-way traffic. Curb cuts shall not be permitted on 47th Street between Park and Madison Avenues or on 45th Street between Depew Place and Madison Avenue.

81-625

Pedestrian circulation space requirements

[EXISTING PROVISIONS REPLACED BY TEXT IN SECTION 81-676]

Any #development# or #enlargement# within the Grand Central Subdistrict shall be subject to the provisions of Sections 81-45 (Pedestrian Circulation Space), 81-46 (Off-street Relocation or Renovation of a Subway Stair) and 81-48 (Off-street Improvement of Access to Rail Mass Transit Facility), except that:

(d) no arcade shall be allowed within the Subdistrict;

- (e) within the Subdistrict, a sidewalk widening may be provided only for a #building# occupying an Avenue frontage, provided that such sidewalk widening extends for the length of the full #block# front; and
- (f) for #developments# or #enlargements# on #zoning lots# located within the Vanderbilt Corridor, as shown on Map 1 (Special Midtown District and Subdistricts) in Appendix A of this Chapter, up to a maximum of 3,000 square feet of on-site improvements to the public realm provided in accordance with a special permit pursuant to Section 81-635 (Transfer of development rights byspecial permit) or Section 81-64 (Special Permit for Grand Central Public Realm Improvement Bonus) may be applied toward the pedestrian circulation space requirement.

81-626

Retail continuity requirements

[EXISTING PROVISIONS REPLACED BY TEXT IN PARAGRPAH (a) OF SECTION 81-674]

For #developments# or #enlargements# on #zoning lots# located within the Vanderbilt Corridor, as shown on Map 1 (Special Midtown Districtand Subdistricts) in Appendix A of this Chapter, where a #building# fronts upon a designated retail #street#, as shown on Map 2 (Retailand & Street Wall Continuity), any portion of such #building's# ground floor level frontage along such designated retail #street# allocated to above- or below-grade public realm improvements provided inaccordance with a special permit pursuant to Section 81-635 (Transferof development rights by special permit) or Section 81-64 (Special Permit for Grand Central Public Realm Improvement Bonus) shall be excluded from the retail continuity requirements of Section 81-42 (Retail Continuity along Designated Streets).

81-63

Transfer of Development Rights from Landmark Sites Special Floor Area Provisions for the Vanderbilt Corridor Subarea

[EXISTING PROVISIONS REPLACED BY TEXT IN DEFINITIONS IN SECTION 81-613]

For the purposes of the Grand Central Subdistrict:

A "landmark #building or other structure#" shall include any structure designated as a landmark pursuant to the New York City Charter, but shall not include those portions of #zoning lots# used for cemeterypurposes, statues, monuments or bridges. No transfer of development rights is permitted pursuant to this Section from those portions of #zoning lots# used for cemetery purposes, or any structures within historic districts, statues, monuments or bridges. A "granting lot" shall mean a #zoning lot# which contains a landmark #building or other structure#. Such "granting lot" may transferdevelopment rights pursuant to Sections 81-634 or 81-635 providedthat 50 percent or more of the "granting lot" is within the boundaries of the Grand Central Subdistrict.

A "receiving lot" shall mean a #zoning lot# to which development rights of a "granting lot" are transferred. Such "receiving lot" may receive a transfer of development rights pursuant to Sections 81-634 or 81-635 provided that 50 percent or more of the "receiving lot" is within the boundaries of the Grand Central Subdistrict and provided that the "receiving lot" occupies frontage on Madison or Lexington Avenues or 42nd Street, if such "receiving lot" is west of Madison Avenue or east of Lexington Avenue.

For #non-residential buildings# or #mixed buildings# in the Vanderbilt Corridor Subarea of the East Midtown Subdistrict, as shown on Map 4 (East Midtown Subdistrict and Subareas) in Appendix A of this Chapter, the basic maximum #floor area ratios# of the underlyingdistricts shall apply as set forth in this Section. Such basic maximum #floor area ratio# on any #zoning lot# may be increased by bonuses or other #floor area# allowances only in accordance with the provisions of this Chapter, and the maximum #floor area ratio# with such additional #floor area# allowances shall in no event exceed the amount set forth for each underlying district in the following table:

	Means for Achieving Permitted FAR Levels on a #Zoning Lot# in the Vanderbilt Corridor Subarea	Maximum #Floor Area Ratio# (FAR)
Α	Basic Maximum FAR	15
В	Maximum Special Permit #Floor Area# Allowances: (District-wide Incentives), Subway station improvements (Section 74-634)	3.0
С	Maximum FAR of Lots Involving Land	dmarks:
	Maximum FAR of a lot containing non-bonusable landmark (Section 74-711 or as-of-right)	15.0
	Development rights (FAR) of a landmark lot for transfer purposes (Section 74-79)	15.0
	Maximum amount of transferable development rights (FAR) from a landmark #zoning lot# that may be utilized on:	
	(c) an #adjacent lot# (Section 74-79)	No Limit
	(d) a #receiving lot# (Section 81-632)	15.0
D	Maximum #Floor Area# Allowances by Special Permit for Grand Central public realm improvements (Section 81-633)	15.0
Е	Maximum Total FAR of a Lot with Transferred Development Rights on #receiving lots# (Section 81-632) or District-wide Incentives (including Section 81-633)	30.0
F	Maximum Total FAR of a Lot with Transferred Development Rights on an #adjacent lot#(Section 74-79) or District-wide Incentives (other than Section 81-633)	No Limit

Any transfer of development rights from a landmark site may be made pursuant to either Section 74-79 or Section 81-632 (Special permit for transfer of development rights from landmarks to the Vanderbilt Corridor Subarea), but not both.

81-631

Requirements for application

Special provisions for transfers of development rights

All applications for transfers of development rights pursuant to the special permit by the City Planning Commission in Section 81-632 (Special permit for transfer of development rights from landmarks to the Vanderbilt Corridor Subarea) shall also comply with the regulations of this Section.

(d) Requirements for applications

In addition to the land use review application requirements, an application filed with the City Planning Commission for certification pursuant to Section 81-634 (Transfer of developmentrights by certification) or special permit pursuant to Section 81-635 (Transfer of development rights by special permit) Section 81-632 shall be made jointly by the owners of the <u>"granting lot" and</u> <u>"receiving lot"</u> #granting lot# and #receiving lot# and shall include:

(a)(1) site plan and zoning calculations for the <u>"granting lot"</u> and <u>"receiving lot"</u> #granting lot# and #receiving lot#;

(b) (2) a program for the continuing maintenance of the landmark;

- (c) (3) a report from the Landmarks Preservation Commission concerning the continuing maintenance program of the landmark and, for those "receiving" sites in the immediate vicinity of the landmark, a report concerning the harmonious relationship of the #development# or #enlargement# to the landmark;
- (d) (4) for #developments# or #enlargements# pursuant to Section 81-635, a plan of any required pedestrian network improvement; and
- (e)(5) any such other information as may be required by the Commission.

A separate application shall be filed for each transfer of development rights to an independent "receiving lot" #receiving lot# pursuant to Section 81-63 Transfer of Development Rights from Landmark Sites) 81-632.

(e) Conditions and limitations

[INSERT THE FOLLOWING EXISTING TEXT FROM SECTION 81-632]

The transfer of development rights from a <u>"granting lot" to a</u> <u>"receiving lot,"</u> #granting lot# to a #receiving lot#, pursuant to <u>Section 81-63</u> Section 81-632, shall be subject to the following conditions and limitations:

- (a) (1) the maximum amount of #floor area# that may be transferred from a "granting lot" #granting lot# shall be the maximum #floor area# allowed by Section 33-12 for #commercial buildings# on such landmark #zoning lot#, as if it were undeveloped, less the total #floor area# of all existing #buildings# on the landmark #zoning lot#;
- (b) (2) for each "receiving lot," #receiving lot#, the #floor area# allowed by the transfer of development rights under Section 81-632 shall be in addition to the maximum #floor area# allowed by the district regulations applicable to the "receiving lot," #receiving lot#, as shown in Section 81-211 the table in Section 81-63 (Special Floor Area Provisions for the Vanderbilt Corridor Subarea); and
- (e)(3) each transfer, once completed, shall irrevocably reduce the amount of #floor area# that may be #developed# or #enlarged# on the "granting lot" #granting lot# by the amount of #floor area# transferred. If the landmark designation is removed, the #landmark #building or other structure# is destroyed or #enlarged#, or the "landmark lot" #zoning lot# with the #landmark building or other structure# is redeveloped, the "granting lot" #granting lot# may only be #developed# or #enlarged# up to the amount of permitted #floor area# as reduced by each transfer.
- (f) Transfer instruments and notice of restrictions

[INSERT THE FOLLOWING EXISTING TEXT FROM SECTION 81-633]

The owners of the "granting lot" #granting lot# and the "receivinglot" #receiving lot# shall submit to the City Planning Commission a copy of the transfer instrument legally sufficient in both form and content to effect such a transfer. Notice of the restrictions upon further #development# or #enlargement# of the "grantinglot" #granting lot# and the "receiving lot" #receiving lot# shall be filed by the owners of the respective lots in the Office of the Register of the City of New York (County of New York), a certified copy of which shall be submitted to the City Planning Commission.

Both the instrument of transfer and the notice of restrictions shall specify the total amount of #floor area# transferred and shall specify, by lot and block numbers, the lots from which and the lots to which such transfer is made.

81-632

Conditions and limitations

Special permit for transfer of development rights from landmarks to the Vanderbilt Corridor Subarea

[INSERT THE FOLLOWING EXISTING TEXT FROM 81-635]

Within the Grand Central Subdistrict Core Vanderbilt Corridor Subarea, as shown on Map 1 (Special Midtown District and Subdistricts) Map 4 (East Midtown Subdistrict and Subareas) in Appendix A of this Chapter, the City Planning Commission may permit the transfer of development rights from a "granting lot" to a "receiving lot" #granting lot# in the Grand Central Core Area, as shown on Map 4, to a #receiving lot#, and, in conjunction with such transfer, the Commission may permit modifications to #bulk# regulations, mandatory plan elements, and provisions regarding #zoning lots# divided by district boundaries, as set forth in Paragraph (a) of this Section, provided that the Commission determines that the #development# or #enlargement# complies with the conditions of Paragraph (b), the findings of Paragraph (c) and the additional requirements of Paragraph (d) of this Section.

- (a) The Commission may permit:
 - (1) a transfer of development rights from a "granting lot" to a "receiving lot" #granting lot# to a #receiving lot# provided that:
 - (i) for #zoning lots# located within the Vanderbilt Corridor, as shown on Map 1 in Appendix A of this Chapter, the resultant #floor area ratio# on the #receiving lot# "receiving lot" does not exceed 30.0; and
 - (ii) for #zoning lots# outside the Vanderbilt Corridor, the resultant #floor area ratio# on the "receiving lot" does not exceed 21.6;
 - (2) modifications of the provisions of Sections 77-02 (Zoning Lots not Existing Prior to Effective Date or Amendment of Resolution), 77-21 (General Provisions), 77-22 (Floor Area Ratio) and 77-25 (Density Requirements) for any #zoning lot#, whether or not it existed on December 15, 1961, or any applicable subsequent amendment thereto, #floor area# or #dwelling units# permitted by the district regulations which allow a greater #floor area ratio# may be located within a district that allows a lesser #floor area ratio#;
 - (3) in the case of an #enlargement# to an existing #building# utilizing the transfer of development rights from a designated landmark, modifications of the provisions of Sections 81-66 (Special Height and Setback Requirements), 81-621 81-671 (Special street wall requirements), 81-622-(Special height and setback requirements), 81-674 (Ground floor use provisions) 81-623 (Building lobby entrancerequirements), 81-624 81-675 (Curb cut restrictions and loading berth requirements), 81-625 81-676 (Pedestrian circulation space requirements), and Sections 81-25 (General Provisions Relating to Height and Setback of Buildings), 81-26 (Height and Setback Regulations – Daylight Compensation) and 81-27 (Alternate Height and Setback Regulations – Daylight Evaluation) in order to accommodate existing structures and conditions;
 - (4) for #zoning lots# of more than 40,000 square feet of #lot area# that occupy an entire #block#, modifications of #bulk# regulations, except #floor area ratio# regulations; and
 - (5) for #zoning lots# located within the Vanderbilt Corridor, modifications, whether singly or in any combination, to:
 - the #street wall# regulations of Sections 81-43 (Street Wall Continuity Along Designated Streets), inclusive, or 81-621 81-671 (Special street wall requirements), inclusive;
 - (ii) the height and setback regulations of Sections 81-26
 (Height and Setback Regulations Daylight Compensation), inclusive, 81-27 (Alternative Height and Setback Regulations-Daylight Evaluation), inclusive, or 81-622 (Special height and setback requirements); or
 - (iii) the mandatory district plan elements of Sections 81-42 (Retail Continuity along Along Designated Streets), 81-44 (Curb Cut Restrictions), 81-45 (Pedestrian Circulation Space), 81-46 (Off-street Relocation or Renovation of a Subway Stair), 81-47 (Major Building Entrances), 81-48 (Off-street Improvement of Access to Rail Mass Transit Facility), 81-623 (Building lobbyentrance requirements) 81-674 (Ground floor use provisions), 81-624 81-675 (Curb cut restrictions and loading berth requirements), 81-625 81-676 (Pedestrian circulation space requirements) or 37-50 (REQUIREMENTS FOR PEDESTRIAN CIRCULATION SPACE), inclusive, except that no modifications to the required amount of pedestrian circulation space set forth in Section 37-51 shall be permitted.
- (b) Conditions

As a condition for granting a special permit pursuant to this Section, the design of the #development# or #enlargement# shall include a major improvement of the above- or below-grade, pedestrian or mass transit circulation network in the Subdistrict Grand Central Core Area. However, in the case of #developments# or #enlargements# on #zoning lots# located within the Vanderbilt Corridor, this condition may be waived by the Commission, where appropriate, or may be deemed to have been met by utilization of the provisions of Section 81-633 81-64 (Special Permit for Grand Central Public Realm Improvement Bonus public realm improvements). The improvement shall increase the general accessibility and security of the network, reduce points of pedestrian congestion and improve the general network environment through connections into planned expansions of the network. The improvement may include, but is not limited to, widening, straightening or expansion of the existing pedestrian network, reconfiguration of circulation routes to provide more direct pedestrian connections between the #development# or #enlargement# and Grand Central Terminal, and provision for direct daylight access, retail in new and existing passages, and improvements to air quality, lighting, finishes and signage.

The special permit application to the Commission shall include information and justification sufficient to provide the Commission with a basis for evaluating the benefits to the general public from the proposed improvement. As part of the special permit application, the applicant shall submit schematic or concept plans of the proposed improvement to the Department of City Planning, as well as evidence of such submission to the Metropolitan Transportation Authority (MTA) and any other entities that retain control and responsibility for the area of the proposed improvement. Prior to ULURP certification of the special permit application, the MTA and any other entities that retain control and responsibility for the area of the proposed improvement shall each provide a letter to the Commission containing a conceptual approval of the improvement including a statement of any considerations regarding the construction and operation of the improvement.

(c) Findings

In order to grant a special permit for the transfer of development rights to a #receiving lot#, "receiving lot," the Commission shall find that:

- (1) a program for the continuing maintenance of the landmark has been established;
- (2) for any proposed improvement required pursuant to this Section:
 - the improvement to the above- or below-grade pedestrian or mass transit circulation network provided by the #development# or #enlargement# increases public accessibility to and from Grand Central Terminal;
 - (ii) the streetscape, the site design and the location of #building# entrances contribute to the overall improvement of pedestrian circulation within the surrounding area Subdistrict and minimize congestion on surrounding #streets#; and
 - (iii) a program is established to identify solutions to problems relating to vehicular and pedestrian circulation problems and the pedestrian environment within the surrounding area Subdistrict;
- (3) where appropriate, for #developments# or #enlargements# on #zoning lots# located within the Vanderbilt Corridor, the design of the #development# or #enlargement# includes provisions for public amenities including, but not limited to, publicly accessible open spaces, and subsurface pedestrian passageways leading to subway or rail mass transit facilities;
- (4) for #developments# or #enlargements# with a proposed #floor area ratio# in excess of 21.6 on #zoning lots# located within the Vanderbilt Corridor, the #building# has met the ground floor level, building design, sustainable design measures and, for #zoning lots# not located on two #wide streets#, the site characteristic considerations set forth in the applicable conditions and findings of Section 81-633 (Special permit for Grand Central public realm improvements) Section 81-641 (Additional floor area for the provision of public realm improvements);
- (5) where the modification of #bulk# regulations is proposed:
 - (i) any proposed modification of regulations governing #zoning lots# divided by district boundaries or the permitted transfer of #floor area# will not unduly increase the #bulk# of any #development# or #enlargement# on the "receiving lot," #receiving lot#, density of population or intensity of #use# on any #block# to the detriment of the occupants of #buildings# on the #block# or the surrounding area;
 - (ii) for #enlargements# to existing #buildings#, any proposed modifications of height and setback requirements and the requirements of Section 81-66 81-62-are necessary because of the inherent constraints or conditions of the existing #building#, that the

modifications are limited to the minimum needed, and that the proposal for modifications of height and setback requirements demonstrates to the satisfaction of the Commission that an integrated design is not feasible for the proposed #enlargement# which accommodates the transfer of development rights due to the conditions imposed by the existing #building# or configuration of the site; and

- (iii) for #developments# or #enlargements# on #zoning lots# of more than 40,000 square feet of #lot area# that occupy an entire #block#, any proposed modifications of #bulk# regulations are necessary because of inherent site constraints and that the modifications are limited to the minimum needed; or
- (6) for #developments# or #enlargements# on #zoning lots# located within the Vanderbilt Corridor, any proposed modifications to #street walls#, height and setback regulations and mandatory plan elements meet the applicable application requirements and findings set forth in Section 81-634 81-642 (Permitted modifications in conjunction with additional floor area).

(d) Additional requirements

Prior to the grant of a special permit, the applicant shall obtain approvals of plans from the MTA and any other entities that retain control and responsibility for the area of the proposed improvement, and, if appropriate, the applicant shall sign a legally enforceable instrument running with the land, setting forth the obligations of the owner and developer, their successors and assigns, to construct and maintain the improvement and shall establish a construction schedule, a program for maintenance and a schedule of hours of public operation and shall provide a performance bond for completion of the improvement.

The written declaration of restrictions and any instrument creating an easement on privately owned property shall be recorded against such private property in the Office of the Register of the City of New York (County of New York) and a certified copy of the instrument shall be submitted to the City Planning Commission.

No temporary certification certificate of occupancy for any #floor area# of the #development# or #enlargement# on a #receiving lot# "receiving lot" shall be granted by the Department of Buildings until all required improvements have been substantially completed as determined by the Chairperson of the City Planning Commission and the area is usable by the public. Prior to the issuance of a permanent certificate of occupancy for the #development# or #enlargement#, all improvements shall be 100 percent complete in accordance with the approved plans and such completion shall have been certified by letter from the Metropolitan Transportation Authority MTA.

The Commission may prescribe appropriate conditions and safeguards to minimize adverse effects on the character of the surrounding area.

[MOVE EXISTING TEXT TO SECTION 81-631 (b)]

81-633

Transfer instruments and notice of restrictions Special permit for Grand Central public realm improvements

[INSERT THE FOLLOWING EXISTING TEXT FROM 81-641]

For #developments# and #enlargements# on #zoning lots# located within the Vanderbilt Corridor Subarea, as shown on Map 1 (Special-Midtown District and Subdistricts) Map 4 (East Midtown Subdistrict and Subareas) in Appendix A of this Chapter, the City Planning Commission may allow, by special permit, #floor area# in excess of the basic maximum #floor area ratio# established in the table in Section 81-211 (Maximum floor area ratio for non-residential ormixed buildings) Section 81-63 (Special Floor Area Provisions for the Vanderbilt Corridor Subarea), up to the maximum #floor area# set forth in the table, in accordance with the provisions of this Section.

All applications for a special permit for additional #floor area# pursuant to this Section shall include on-site or off-site, aboveor below-grade improvements to the pedestrian or mass transit circulation network, or a combination thereof, in the Grand Central Subdistrict Grand Central Core Area, as shown on Map 4. In addition, requirements pertaining to the ground floor level, building design and sustainable design measures are set forth in this Section in order to ensure that any #development# or #enlargement# receiving additional #floor area# constitutes an exceptional addition to the #Special Midtown District#.

In order for the City Planning Commission to To approve a special permit application for additional #floor area#, the Commission shall determine that such #development# or #enlargement# complies with the conditions and application requirements of Paragraph (a),

the findings of Paragraph (b) and the additional requirements of Paragraph (c) of this Section.

(a) Conditions and application requirements

All applications for a special permit for additional #floor area# pursuant to this Section shall include the following:

(1) Above- or below-grade improvements to the pedestrian or mass transit circulation network.

In order to ensure that the proposed #development# or #enlargement# contributes to the improvement of pedestrian and mass transit circulation in the Grand Central Subdistrict Grand Central Core Area, especially in the vicinity of Grand Central Terminal, any #development# or #enlargement# proposed under the provisions of this Section shall include above- or below-grade public realm improvements.

(i) Where a #development# or #enlargement# proposes the inclusion of above-grade public realm improvements, such improvements may consist of on-site or off-site improvements to the pedestrian circulation network, or a combination thereof.

On-site, above-grade public realm improvements shall consist of open or enclosed publicly accessible spaces, of ample size, provided for public use and enjoyment. Such publicly accessible spaces shall include amenities characteristic of #public plazas# or public atriums, as applicable, and include amenities for the comfort and convenience of the public.

Off-site, above-grade public realm improvements shall consist of major improvements to the public right-ofway that support pedestrian circulation in the areas surrounding Grand Central Terminal. Where the area of such improvements is to be established as a pedestrian plaza, such improvements shall be characteristic of best practices in plaza design, as set forth by the Department of Transportation. Where the area of such improvements is along a #street# accommodating both vehicular and pedestrian access, such improvements shall be characteristic of current best practices in #street# design, as set forth by the Department of Transportation, and include improvements to the rightof-way such as pedestrian amenities, or streetscape, sidewalk, crosswalk and median enhancements.

(ii) Where a #development# or #enlargement# proposes the inclusion of below-grade public realm improvements, such improvements shall consist of on-site or off-site enhancements to the below-grade pedestrian and mass transit circulation network. Such improvements shall be characteristic of current best practice in mass-transit network design, and shall include improvements such as on-site or off-site widening, straightening, expanding or otherwise enhancing the existing below-grade pedestrian circulation network, additional vertical circulation, reconfiguring circulation routes to provide more direct pedestrian connections to subway or rail mass transit facilities, or providing daylight access, retail #uses#, or enhancements to noise abatement, air quality, lighting, finishes or rider orientation in new or existing passageways.

Applications shall include information and justification sufficient to provide the Commission with the basis for evaluating the benefits to the general public; determining the appropriate amount of bonus #floor area# to grant; and determining whether the applicable findings set forth in Paragraph (b) of this Section have been met. Such application materials shall also include initial plans for the maintenance of the proposed improvements.

Where the Metropolitan Transportation Authority or any other City or State agency has control and responsibility for the area of a proposed improvement, the applicant shall submit concept plans for the proposed improvement to such agency and the Commission. At the time of certification of the application, any such agency with control and responsibility for the area of the proposed improvement shall each provide a letter to the Commission containing a conceptual approval of the improvement, including a statement of any considerations regarding the construction and operation of the improvement.

(2) Ground floor level

In order to ensure that the proposed #development# or #enlargement# contributes to the improvement of the pedestrian circulation network in the surrounding area Grand Central Subdistrict, especially in the vicinity of Grand Central Terminal, any #development# or #enlargement# proposed under the provisions of this Section shall provide enhancements to the ground floor level of the #building#, including, but not limited to, sidewalk widenings, streetscape amenities or enhancements to required pedestrian circulation spaces.

Where a #development# or #enlargement# includes #street# frontage along Madison Avenue or a #narrow street# between East 43rd Street and East 47th Street, sidewalk widenings shall be provided as follows:

- i) where a #development# or #enlargement# is on a #zoning lot# which occupies the entire #block# frontage along Madison Avenue, a sidewalk widening shall be provided along Madison Avenue, to the extent necessary, so that a minimum sidewalk width of 20 feet is achieved, including portions within and beyond the #zoning lot#. However, no sidewalk widening need exceed 10 feet, as measured perpendicular to the #street line#;
- (ii) where a #development# or #enlargement# is on a #zoning lot# that does not occupy the entire #block# frontage along Madison Avenue, a sidewalk widening shall be provided along Madison Avenue where all existing #buildings# on the #block# frontage have provided such a widening. Such required widening shall match the amount of widened sidewalk provided on adjacent #zoning lots#, provided that no sidewalk widening need exceed 10 feet, as measured perpendicular to the #street line#; or
- (iii) where a #development# or #enlargement# with frontage on a #narrow street# between East 43rd Street and East 47th Street is on a #zoning lot# with a #lot width# of 100 feet or more, as measured along the #narrow street line#, a sidewalk widening shall be provided along such #narrow street#, to the extent necessary, so that a minimum sidewalk width of 15 feet is achieved, including portions within and beyond the #zoning lot#. However, no sidewalk widening need exceed 10 feet, as measured perpendicular to the #street line#.

Applications shall contain a ground floor level site plan, and other supporting documents of sufficient scope and detail to enable the Commission to determine the type of proposed #uses# on the ground floor level, the location of proposed #building# entrances, the size and location of proposed circulation spaces, the manner in which such spaces will connect to the overall pedestrian circulation network and the above- or below-grade public realm improvements required pursuant to this Section and any other details necessary for the Commission to determine whether the applicable findings set forth in Paragraph (b) of this Section have been met.

(3) Building design

In order to ensure that the proposed #development# or #enlargement# contributes to its immediate surroundings, with particular emphasis on Grand Central Terminal, any #development# or #enlargement# proposed under the provisions of this Section shall demonstrate particular attention to the building design, including, but not limited to, the proposed #uses#, massing, articulation and relationship to #buildings# in close proximity and within the Midtown Manhattan skyline.

Applications shall contain materials of sufficient scope and detail to enable the Commission to determine the proposed #uses# within the #building#, as well as the proposed #building bulk# and architectural design of the #building#, and to evaluate the proposed #building# in the context of adjacent #buildings# and the Midtown Manhattan skyline. Such materials shall include a description of the proposed #uses# within the #building#; measured elevation drawings, axonometric views, and perspective views showing such proposed #building# within the Midtown Manhattan skyline; and any other materials necessary for the Commission to determine whether the applicable findings set forth in Paragraph (b) of this Section have been met.

For those "receiving lots" #receiving lots# that are contiguous to a lot occupied by Grand Central Terminal or a lot that is across a #street# and opposite the lot occupied by Grand Central Terminal, or, in the case of a #corner lot#, one that fronts on the same #street# intersection as the lot occupied by Grand Central Terminal, applications shall contain a report from the Landmarks Preservation Commission concerning the harmonious relationship of the #development# or #enlargement# to Grand Central Terminal.

(4) Sustainable design measures

In order to foster the development of sustainable #buildings# in the Grand Central Subdistrict Vanderbilt Corridor Subarea, any #development# or #enlargement# proposed under the provisions of this Section shall include sustainable design measures, including, but not limited to, enhancements to the energy performance, enhanced water efficiency, utilization of sustainable or locally sourced materials and attention to indoor environmental air quality of the #building#.

Applications shall contain materials of sufficient scope and detail to enable the Commission to determine whether the applicable findings in Paragraph (b) of this Section have been met. In addition, any application shall include materials demonstrating the sustainable design measures of the #building#, including its anticipated energy performance, and the degree to which such performance exceeds either the New York City Energy Conservation Code (NYCECC) or the Building Performance Rating method of the applicable version and edition of American Society of Heating, Refrigerating and Air Conditioning Engineers, Inc., Standard 90.1 (ASHRAE 90.1), as referenced within the NYCECC.

- (b) Findings
 - The Commission shall find that:
 - for a #development# or #enlargement# not located on two #wide streets#, the amount of additional #floor area# being granted is appropriate based on the extent to which any or all of the following physical factors are present in the #development# or #enlargement#:
 - (i) direct access to subway stations and other rail mass transit facilities;
 - (ii) the size of the #zoning lot#;
 - (iii) the amount of wide #street# frontage; and
 - (iv) adjacency to the open area above Grand Central Terminal;
 - (2) for above-grade improvements to the pedestrian circulation network that are located:
 - (i) on-site, the proposed improvements will, to the extent practicable, consist of a prominent space of generous proportions and quality design that is inviting to the public; improve pedestrian circulation and provide suitable amenities for the occupants; front upon a #street# or a pedestrian circulation space in close proximity to and within view of and accessible from an adjoining sidewalk; provide or be surrounded by active #uses#; be surrounded by transparent materials; provide connections to pedestrian circulation spaces in the immediate vicinity; and be designed in a manner that combines the separate elements within such space into a cohesive and harmonious site plan, resulting in a highquality public space; or
 - (ii) off-site, the proposed improvements to the public rightof-way, to the extent practicable, will consist of significant street and sidewalk designs that improve pedestrian circulation in the surrounding area; provide comfortable places for walking and resting, opportunities for planting and improvements to pedestrian safety; and create a better overall user experience of the abovegrade pedestrian circulation network that supports the Grand Central Subdistrict surrounding area as a highdensity business district. Where the area of such improvement is to be established into a pedestrian plaza that will undergo a public design and review process through the Department of Transportation subsequent to the approval of this special permit, the Commission may waive this finding;
 - (3) for below-grade improvements to the pedestrian or mass transit circulation network, the proposed improvements will provide:
 - (i) significant and generous connections from the abovegrade pedestrian circulation network and surrounding #streets# to the below-grade pedestrian circulation network;
 - (ii) major improvements to public accessibility in the belowgrade pedestrian circulation network between and within subway stations and other rail mass transit facilities in and around Grand Central Terminal through the provision of new connections, or the addition to or reconfiguration of existing connections; or
 - (iii) significant enhancements to the environment of subway

stations and other rail mass transit facilities including daylight access, noise abatement, air quality improvement, lighting, finishes, way-finding or rider orientation, where practicable;

- (4) the public benefit derived from the proposed above- or belowgrade improvements to the pedestrian or mass transit circulation network merits the amount of additional #floor area# being granted to the proposed #development# or #enlargement# pursuant to this special permit;
- (5) the design of the ground floor level of the #building#:
 - (i) contributes to a lively streetscape through a combination of retail #uses# that enliven the pedestrian experience, ample amounts of transparency and pedestrian connections that facilitate fluid movement between the #building# and adjoining public spaces; and demonstrates consideration for the location of pedestrian circulation space, #building# entrances, and the types of #uses# fronting upon the #street# or adjoining public spaces;
 - (ii) will substantially improve the accessibility of the overall pedestrian circulation network, reduce points of pedestrian congestion and, where applicable, establish more direct and generous pedestrian connections to Grand Central Terminal; and
 - (iii) will be well-integrated with on-site, above or belowgrade improvements required by this Section, where applicable and practicable;
- (6) the design of the proposed #building#:
 - ensures light and air to the surrounding #streets# and public spaces through the use of setbacks, recesses and other forms of articulation, and the tower top produces a distinctive addition to the Midtown Manhattan skyline which is well-integrated with the remainder of the #building#;
 - (ii) demonstrates an integrated and well-designed facade, taking into account factors such as #street wall# articulation and fenestration, that creates a prominent and distinctive #building# which complements the character of the surrounding area, especially Grand Central Terminal; and
 - (iii) involves a program that includes an intensity and mix of #uses# that are harmonious with the type of #uses# in the surrounding area;
- (7) the proposed #development# or #enlargement# comprehensively integrates sustainable measures into the #building# and site design that:
 - (i) meet or exceed best practices in sustainable design; and
 - (ii) will substantially reduce energy usage for the #building#, as compared to comparable #buildings#; and
- (8) in addition:
 - the increase in #floor area# being proposed in the #development# or #enlargement# will not unduly increase the #bulk#, density of population or intensity of #uses# to the detriment of the surrounding area; and
 - (ii) all of the separate elements within the proposed #development# or #enlargement#, including above- or below-grade improvements, the ground floor level, #building# design, and sustainable design measures, are well-integrated and will advance the applicable goals of the #Special Midtown District# described in Section 81-00 (GENERAL PURPOSES).
- (c) Additional requirements

Prior to the grant of a special permit pursuant to this Section, and to the extent required by the Metropolitan Transportation Authority (MTA) or any other City or State agencies with control and responsibility for the area in which a proposed improvement is to be located, the applicant shall execute an agreement, setting forth the obligations of the owner, its successors and assigns, to establish a process for design development and a preliminary construction schedule for the proposed improvement; construct the proposed improvement; where applicable, establish a program for maintenance; and, where applicable, establish a schedule of hours of public access for the proposed improvement. Where the MTA, or any other City or State agencies with control and responsibility for the area of a proposed improvement, deems necessary, such executed agreement shall set forth obligations of the applicant to provide a performance bond or other security for completion of the improvement in a form acceptable to the MTA or any other such agencies. Where the proposed #development# or #enlargement# proposes an off-site improvement located in an area to be acquired by a City or State agency, the applicant may propose a phasing plan to sequence the construction of such off-site improvement. To determine if such phasing plan is reasonable, the Commission may consult with the City or State agency that intends to acquire the area of the proposed improvement.

Prior to obtaining a foundation permit or building permit from the Department of Buildings, a written declaration of restrictions, in a form acceptable to the Chairperson of the City Planning Commission, setting forth the obligations of the owner to construct, and, where applicable, maintain and provide public access to public improvements provided pursuant to this Section, shall be recorded against such property in the Office of the Register of the City of New York (County of New York). Proof of recordation of the declaration of restrictions shall be submitted in a form acceptable to the Department of City Planning.

Except where a phasing plan is approved by the City Planning Commission, no temporary certificate of occupancy shall be granted by the Department of Buildings for the portion of the #building# utilizing bonus #floor area# granted pursuant to the provisions of Section 81-64 (Special Permit for Grand Central Public Realm Improvement Bonus) Section 81-633 (Special permit for Grand Central public realm improvements) until the required improvements have been substantially completed, as determined by the Chairperson of the City Planning Commission, acting in consultation with the MTA, or any other City or State agencies with control and responsibility for the area where a proposed improvement is to be located, where applicable, and such improvements are usable by the public. Such portion of the #building# utilizing bonus #floor area# shall be designated by the Commission in drawings included in the declaration of restrictions filed pursuant to this paragraph.

No permanent certificate of occupancy shall be granted by the Department of Buildings for the portion of the #building# utilizing bonus #floor area# until all improvements have been completed in accordance with the approved plans, as determined by the Chairperson, acting in consultation with the MTA, or any other City or State agencies with control and responsibility for the area where a proposed improvement is to be located, where applicable.

The Commission may prescribe appropriate conditions and safeguards to minimize adverse effects on the character of the surrounding area.

[MOVE EXISTING TEXT TO SECTION 81-631 (c)]

81-634

Transfer of development rights by certification Permitted modifications in conjunction with additional floor

area

[EXISTING TEXT DELETED]

Within the Grand Central Subdistrict, the City Planning Commission may allow by certification:

- (c) a transfer of development rights from a "granting lot" to a "receiving lot" in an amount not to exceed a #floor area ratio# of 1.0 above the basic maximum #floor area ratio# allowed by the applicable district regulations on the "receiving lot," provided that a program for the continuing maintenance of the landmark approved by the Landmarks Preservation Commission has been established; and
- (d) in conjunction with such transfer of development rights, modification of the provisions of Sections 77-02 (Zoning Lots not Existing Prior to Effective Date or Amendment of Resolution), 77-21 (General Provisions), 77-22 (Floor Area Ratio) and 77-25 (Density Requirements), as follows:

For any "receiving lot," whether or not it existed on December 15, 1961, or any applicable subsequent amendment thereto, #floor area# or #dwelling units# permitted by the applicable district regulations which allow a greater #floor area ratio# may be located on a portion of such "receiving lot" within a district which allows a lesser #floor area ratio#, provided that the amount of such #floor area# or #dwelling units# to be located on the side of the district boundary permitting the lesser #floor area ratio# area in the shall not exceed 20 percent of the basic maximum #floor area ratio# or number of #dwelling units# of the district in which such #bulk# is to be located.

[INSERT THE FOLLOWING EXISTING TEXT FROM 81-642]

In conjunction with the grant of a special permit pursuant to Section-81-641 (Additional floor area for the provision of public realm improvements) Section 81-633 (Special permit for Grand Central public realm improvements), the City Planning Commission may permit modifications to #street walls#, height and setback regulations and mandatory plan elements, as set forth in Paragraph (a) of this Section, provided that the Commission determines that the application requirements set forth in Paragraph (b) and the findings set forth in Paragraph (c) of this Section are met.

- (a) The Commission may modify the following, whether singly or in any combination:
 - the #street wall# regulations of Sections 81-43 (Street Wall Continuity Along Designated Streets) or 81-621 81-671 (Special street wall requirements), inclusive;
 - (2) the height and setback regulations of Sections 81-26 (Height and Setback Regulations – Daylight Compensation), inclusive, 81-27 (Alternative Alternate Height and Setback Regulations – Daylight Evaluation), inclusive, or 81-622 81-66 (Special height and setback requirements Height and Setback Requirements); or
 - (3) the mandatory district plan elements of Sections 81-42 (Retail Continuity along Along Designated Streets), 81-44 (Curb Cut Restrictions), 81-45 (Pedestrian Circulation Space), 81-46 (Off-street Relocation or Renovation of a Subway Stair), 81-47 (Major Building Entrances), 81-48 (Offstreet Improvement of Access to Rail Mass Transit Facility), 81-623 (Building lobby entrance requirements) 81-674 (Ground floor use provisions), 81-624 81-675 (Curb cut restrictions and loading berth requirements), 81-625 81-676 (Pedestrian circulation space requirements) or 37-50 (REQUIREMENTS FOR PEDESTRIAN CIRCULATION SPACE), inclusive, except that no modifications to the required amount of pedestrian circulation space set forth in Section 37-51 shall be permitted.
- (b) Application requirements

Applications for a special permit for modifications pursuant to this Section shall contain materials, of sufficient scope and detail, to enable the Commission to determine the extent of the proposed modifications. In addition, where modifications to #street wall# or height and setback regulations are proposed, any application shall contain the following materials, at a minimum:

- drawings, including but not limited to, plan views and axonometric views, that illustrate how the proposed #building# will not comply with the #street wall# regulations of Section 81-43 (Street Wall Continuity Along Designated Streets), or as such provisions are modified pursuant to Section 81-621 81-671 (Special street wall requirements), as applicable, and that illustrate how the proposed #building# will not comply with the height and setback regulations of Sections 81-26 (Height and Setback Regulations – Daylight Compensation) or 81-27 (Alternate Height and Setback Regulations – Daylight Evaluation), or as such provisions are modified pursuant to Section 81-622 81-66 (Special height and setback requirements), as applicable;
- (2) where applicable, formulas showing the degree to which such proposed #building# will not comply with the length and height rules of Section 81-26, or as such provisions are modified pursuant to Section 81-622 81-66; and
- (3) where applicable, #daylight evaluation charts# and the resulting daylight evaluation score showing the degree to which such proposed #building# will not comply with the provisions of Section 81-27 or as such provisions are modified pursuant to Section 81-622 81-66.
- (c) Findings

The Commission shall find that such proposed modifications:

- (1) to the mandatory district plan elements will result in a better site plan for the proposed #development# or #enlargement# that is harmonious with the mandatory district plan element strategy of the #Special Midtown District#, as set forth in Section 81-41 (General Provisions); and
- (2) to the #street wall# or height and setback regulations will result in an improved distribution of #bulk# on the #zoning lot# that is harmonious with the height and setback goals of the #Special Midtown District# set forth in Section 81-251 (Purpose of height and setback regulations).

The Commission may prescribe appropriate conditions and safeguards to minimize adverse effects on the character of the surrounding area.

81-635

Transfer of development rights by special permit

[EXISTING TEXT MOVED TO SECTION 81-632]

81-64

Special Permit for Grand Central Public Realm Improvement Bonus

Special Floor Area Provisions for Qualifying Sites [EXISTING TEXT DELETED]

In order to facilitate the development of exceptional and sustainable

#buildings# within the Vanderbilt Corridor as well as improvementsto the pedestrian and mass transit circulation network in the vicinityof Grand Central Terminal, for #developments# and #enlargements#on #zoning lots# located within the Vanderbilt Corridor, as shown inon Map 1 (Special Midtown District and Subdistricts) in Appendix A of this Chapter, the City Planning Commission may permit:

- (c) additional #floor area# for the provision of on-site or offsite, above or below-grade improvements to the pedestrian or mass transitcirculation network in the Grand Central Subdistrict, in accordance with the provisions of Section 81-641 (Additional floorarea for the provision of public realm improvements); and
- (d) in conjunction with additional #floor area# granted pursuant to Section 81-641, modifications to #street wall# regulations, height and setback regulations and mandatory district plan elements, provided such modifications are in accordance with the provisions of Section 81-642 (Permitted modifications in conjunction with additional floor area).

For #non-residential buildings# or #mixed buildings# on #qualifying sites# in the East Midtown Subdistrict, the basic maximum #floor area ratios# of the underlying-districts shall apply as set forth in this Section. Such basic maximum #floor area ratio# on any #zoning lot# may be increased by bonuses or other #floor area# allowances only in accordance with the provisions of this Chapter, and the maximum #floor area ratio# with such additional #floor area# allowances shall in no event exceed the amount set forth for each underlying district in the following table:

MAXIMUM FLOOR AREA RATIOS AND ALLOWANCES FOR QUALIFYING SITES

	Means for Achieving Permitted FAR Levels on	Grand Central Transit Improve Zone St	ement	Park Aver Suba	iue	Improv	Fransit vement ubarea	Sout Suba		North Subar	
	a #Zoning Lot# for #qualifying sites#	C5- 2.5	C5-3	C5- 2.5	C5-3	C5- 2.5 C6- 4.5	C5-3 C6-6	C5- 2.5 C6- 4.5	C5-3 C6-6	C5- 2.5 C6- 4.5	C5-3 C6-6
Α	Basic Maxim	um FAR									
		12	15	12	15	12	15	12	15	12	15
В	Minimum #F 81-641) if exc					h identif	ied trans	sit imp	rovemer	nts (Sec	tion
		2.7	2.7	-	-	2.3	2.3	-	-	-	-
С	Maximum #I 81-641)	Floor Area	a# Allow	ances	throug	gh identi	fied tran	sit imp	orovemei	nts (Sec	tion
		5.4	5.4	-	-	4.6	4.6	-	-	-	-
D	Maximum ar lots# that ma					0			landma	rk #zon	ing
		12.3	9.3	13	10	8.7	5.7	9.6	6.6	6	3
Е	Maximum as	of-right	#Floor A	area R	atio# o	n #quali	fying site	es#			
		27	27	25	25	23	23	21.6	21.6	18	18
F	Maximum FA	AR for tra	nsit imj	prover	nent sp	ecial per	rmit (Sec	tion 81	L-644)		
		3	3	-	-	3	3	-	-	-	-
G	Maximum FA	AR for pu	blic cond	course	specia	l permit	(Section	81-64	5)		-
		3	3	3	3	3	3	3	3	3	3
н	Maximum To	otal FAR o	on a #qu	alifyi	ng site#	ŧ					
						1			L	1	

81-641

Additional floor area for the provision of public realm improvements

Additional floor area for Transit Improvements on Qualifying Sites

[EXISTING TEXT MOVED TO 81-633]

All #developments# on #qualifying sites# located within the Grand Central Transit Improvement Zone Subarea, or the Other Transit Improvement Zone Subarea, as shown on Map 4 (East Midtown Subdistrict and Subareas) in Appendix A of this Chapter, that exceed the basic maximum #floor area ratio# set forth in Row A of the table in Section 81-64 (Special Floor Area Provisions for Qualifying Sites) shall comply with the provisions of this Section.

The Chairperson of the City Planning Commission shall allow, by certification, #floor area# on a #qualifying site# to be increased above

the applicable basic maximum #floor area ratio# provided that such resulting increase in #floor area ratio# is not less than the minimum specified in Row B of the table in Section 81-64, nor more than the maximum specified in Row C of such table, as applicable, and further provided that a public realm improvement, or a combination of public realm improvements, will be constructed in the Grand Central Transit Improvement Zone Subarea, or the Other Transit Improvement Zone Subarea, in accordance with the provisions of this Section.

- (c) The following requirements shall be completed prior to application for certification by the Chairperson:
 - (5) the applicant shall select a public realm transit improvement project that has been identified on the Priority Improvement List in Section 81-682 (Priority Improvement List for qualifying sites) and is commensurate with the minimum #floor area# required, and results in a #floor area ratio# increase not exceeding the maximum #floor area ratio# permitted to be achieved through the provisions of this Section. The process for such selection is also set forth in Section 81-682;
 - (6) the applicant shall submit concept plans for the proposed transit improvement to the Chairperson and any applicable City or State agencies with jurisdiction over and control of the proposed improvement;
 - (7) the applicant shall obtain and provide to the Chairperson a conceptual approval of the improvement from any applicable City or State agencies with jurisdiction over and control of the proposed improvement in letter form, wherein such agencies state that such improvements meet the technical requirements set forth in Section 81-682; and
 - (8) the applicant shall execute agreements and legally enforceable instruments running with the land, setting forth the obligations of the owner and developer, their successors and assigns, to design and construct the improvement in accordance with the requirements of the applicable City or State agencies with jurisdiction over and control of the proposed improvement. A certified copy of such legal instruments shall be sent to the Chairperson.
- (d) The following items shall be submitted to the Chairperson as part of an application for certification:
 - (3) zoning calculations for the proposed #development# on the #qualifying site# showing the additional #floor area# associated with the completion of such transit improvement; and
 - (4) drawings, including but not limited to plans, sections, elevations, three-dimensional projections or other drawings deemed necessary or relevant by the Chairperson for the transit improvement.

The Chairperson shall allow, by certification, a reduction in, or waiver of, the minimum #floor area ratio# required pursuant to Row B of the table in Section 81-64, where there are an insufficient number of available projects on the Priority Improvement List in Section 81-682. The Chairperson shall also allow, by certification, the maximum #floor area ratio# for a #qualifying site# to be increased beyond the limit set forth in Row C of the table in Section 81-64, where the Metropolitan Transportation Authority requires improvements to the Fifth Avenue and East 53rd Street Station to be combined in order to adequately phase improvements and avoid practical difficulties in operating the station.

When an applicant has submitted materials to the Chairperson that satisfy the requirements of paragraphs (a) and (b) of this Section, the Chairperson shall certify to the Department of Buildings that a #development# on a #qualifying site# is in compliance with the provisions of this Section. Such certification shall be a precondition to the issuance of any foundation permit or new building permit by the Department of Buildings allowing a #development# on a #qualifying site# in the Grand Central Transit Improvement Zone Subarea, or the Other Transit Improvement Zone Subarea,.

No temporary certificate of occupancy shall be granted by the Department of Buildings for the portion of the #building# identified as utilizing the additional #floor area# granted pursuant to the provisions of this Section until the Chairperson, acting in consultation with the applicable City or State agencies having jurisdiction over and control of the proposed improvement, has certified that the improvements are substantially complete and usable by the public. Such portion of the #building# shall be designated by the applicant in drawings included in the instruments filed pursuant to Paragraph (b) of this Section.

No permanent certificate of occupancy shall be granted by the Department of Buildings for the portion of the #building# utilizing such additional #floor area# until the improvements have finally been completed in accordance with the approved plans and such final completion has been approved by the Chairperson, acting in consultation with the applicable City or State agencies having jurisdiction over and control of the proposed improvement.

81-642

Permitted modifications in conjunction with additional floor area

Transfer of development rights from landmarks to qualifying sites

[EXISTING TEXT MOVED TO SECTION 81-634]

The Chairperson of the City Planning Commission shall allow, by certification, a transfer of development rights from #zoning lots# occupied by #landmark buildings or other structures# within the East Midtown Subdistrict to a #qualifying site#, provided that the provisions of this Section are met.

- (a) The transfer of development rights shall be subject to the following conditions:
 - (6) For #qualifying sites# in the Grand Central Transit Improvement Zone Subarea, or the Other Transit Improvement Zone Subarea, as shown on Map 4 (East Midtown Subdistrict and Subareas), the applicant shall comply with the provisions of Section 81-641 (Additional floor area for transit improvements) prior to, or in conjunction with, meeting the requirements of this Section.
 - (7) The maximum amount of #floor area# that may be transferred from a #granting lot# shall be the applicable basic maximum #floor area# set forth in Section 81-64 (Special Floor Area Provisions for Qualifying Sites), less the total #floor area# of all existing #buildings# on the landmark #zoning lot#, and any previously transferred #floor area#. In no event shall a #granting lot# transfer any previously granted bonus #floor area# received for subway station improvements, #publicly accessible open areas# or the provision of district improvements pursuant to the provisions of this Chapter, or any preceding regulations.
 - (8) For each #receiving lot#, the increased #floor area# allowed by the transfer of development rights pursuant to this Section shall not exceed the amount resulting in the maximum #floor area ratio# set forth in Row D of the table in Section 81-64.
 - (9) Each transfer, once completed, shall irrevocably reduce the amount of #floor area# that may be #developed# or #enlarged# on the #granting lot# by the amount of #floor area# transferred. If the landmark designation is removed from the #landmark building or other structure#, the #landmark building or other structure# is destroyed or #enlarged#, or the #zoning lot# with the #landmark building or structure# is redeveloped, the #granting lot# may only be #developed# or #enlarged# up to the amount of permitted #floor area# as reduced by each transfer.
 - (10) The owners of the #granting lot# and the #receiving lot# shall submit to the Chairperson a copy of the transfer instrument legally sufficient in both form and content to effect such a transfer. Notice of the restrictions upon further #development# or #enlargement# of the #granting lot# and the #receiving lot# shall be filed by the owners of the respective lots in the Office of the Register of the City of New York (County of New York), a certified copy of which shall be submitted to the Chairperson.

Both the transfer instrument and the notices of restrictions shall specify the total amount of #floor area# transferred and shall specify, by lot and block numbers, the #granting lot# and the #receiving lot# that are a party to such transfer.

- (7) A contribution shall be deposited by the applicant into the #Public Realm Improvement Fund#. Such contribution shall be equal to the greater of:
 - $\underline{(iii)}\ 20$ percent of the sales price of the transferred #floor area#; or
 - (iv) an amount equal to 20 percent of the #Public Realm Improvement Fund Development Rights Valuation# multiplied by the amount of transferred #floor area#.
- (c) An application filed with the Chairperson for certification pursuant to this Section shall be made jointly by the owners of the #granting lot# and the #receiving lot#. The following items shall be submitted to the Chairperson as part of an application for certification:
 - (6) for #qualifying sites# in the Grand Central Transit Improvement Zone Subarea, or the Other Transit Improvement Zone Subarea, materials that are sufficient to demonstrate compliance with the provisions of Section 81-641 (Additional floor area for transit improvements on qualifying sites);
 - (7) site plans and zoning calculations for the #granting lot# and #receiving lot#;

- (8) materials to demonstrate the establishment of a program for the continuing maintenance of the #landmark building or other structure#;
- (9) a report from the Landmarks Preservation Commission concerning the continuing maintenance program of the #landmark building or other structure#; and
- (10) for those #receiving lots# that are contiguous to a lot occupied by Grand Central Terminal or a lot that is across a #street# and opposite the lot occupied by Grand Central Terminal, or, in the case of a #corner lot#, one that fronts on the same #street# intersection as the lot occupied by Grand Central Terminal, a report from the Landmarks Preservation Commission concerning the harmonious relationship of the #development# to Grand Central Terminal.

When an applicant has submitted materials to the Chairperson that satisfy the requirements of paragraphs (a) and (b) of this Section, the Chairperson shall certify to the Department of Buildings that a #development# on a #qualifying site# is in compliance with the provisions of this Section.

The execution and recording of such instruments and the payment of such non-refundable contribution shall be a precondition to the filing for or issuing of any building permit allowing more than the basic maximum #floor area ratio# for such #development# on a #qualifying site#. Additional provisions are set forth in Section 81-686 for applicants undertaking a sidewalk improvement immediately adjacent to their #qualifying site#.

A separate application shall be filed for each transfer of development rights to an independent #receiving lot# pursuant to this Section. 81-643

Special provisions for retaining non-complying floor area

For #non-complying commercial buildings# existing on December 15, 1961 with #non-complying floor area#, the provisions of Section 54-41 (Permitted Reconstruction) may be modified to allow such #non-complying building# to be demolished or altered, to the extent of 75 percent or more of its total #floor area#, and reconstructed on a #qualifying site# to retain the amount of pre-existing #non-complying floor area# in accordance with the applicable district #bulk# regulations of this Chapter, upon certification by the Chairperson of the City Planning Commission to the Department of Buildings first, that prior to demolition or alteration, the applicant meets the provisions of Paragraph (a) of this Section, as applicable, and, subsequently, prior to reconstruction, the proposed #development# will comply with the applicable provisions of Paragraph (b) of this Section.

- (b) Certification to demolish or alter a #non-complying building#
 - The Chairperson shall certify the amount of #non-complying floor area# existing within a #non-complying building# that may be reconstructed pursuant to the provisions of Paragraph (b) of this Section, based on calculations submitted to the Chairperson. Such calculations shall be based on either the #building's# construction documents previously submitted for approval to the Department of Buildings at the time of such #building's# construction, #enlargement#, or subsequent alterations, as applicable; or on an as-built drawing set completed by a licensed architect.

For the purpose of calculating the amount of #non-complying floor area# to be retained on #zoning lots# with multiple existing #buildings# at the time of application, the maximum amount of #non-complying floor area# that may be reconstructed shall be equivalent to the #floor area# of the #zoning lot# at the time of application, less the total #floor area# of all existing #buildings# to remain.

Certification pursuant to the provisions of Paragraph (a) of this Section shall be a precondition to the issuance of any demolition or alteration permit by the Department of Buildings for a #zoning lot# reconstructing #non-complying floor area#.

(d) Certification to reconstruct #non-complying floor area#

The amount of #non-complying floor area# established pursuant to Paragraph (a) of this Section may be reconstructed, provided that the Chairperson certifies that:

- (3) all requirements for #qualifying sites# set forth in the definition in Section 81-613 (Definitions), inclusive are met; and
- (4) a contribution shall be deposited by the applicant into the #Public Realm Improvement Fund#. Such contribution shall be an amount equal to 20 percent of the #Public Realm Improvement Fund Development Rights Valuation# multiplied by the amount of such pre-existing #non-complying floor area#.

For the purposes of this Chapter, the reconstruction of such #noncomplying floor area# shall be considered a #development#.

The payment of the non-refundable contribution to the #Public Realm Improvement Fund# pursuant to the provisions of

Paragraph (b) of this Section, shall be a precondition to the issuance of any foundation permit or new building or alteration permit by the Department of Buildings allowing a #development# on a #qualifying site#.

Any proposed #floor area# in the reconstructed #building# beyond the amount contained in the pre-existing #non-complying building# may be obtained by utilizing the applicable provisions of Section 81-64 (Special Floor Area Provisions for Qualifying Sites). For the purposes of applying the provisions of such Section, the reconstructed #floor area ratio# shall be considered the basic maximum #floor area ratio#. However, the maximum #floor area ratios# of Row E and Row H shall continue to apply.

81-644

Special permit for transit improvements

For #qualifying sites# located in the Grand Central Transit Improvement Zone Subarea, or the Other Transit Improvement Zone Subarea, as shown on Map 4 (East Midtown Subdistrict and Subareas) in Appendix A of this Chapter, the City Planning Commission may permit an increase in the amount of #floor area ratio# permitted on such #zoning lots#, up to the amount specified in Row F of the table in Section 81-64 (Special Floor Area Provisions for Qualifying Sites), as applicable, where subway station improvements are made in accordance with the provisions of Sections 81-292 (Subway station improvements) and Section 74-634 (Subway station improvements in Downtown Brooklyn and in Commercial Districts of 10 FAR and above in Manhattan).

As a pre-condition to applying for such special permit, an applicant shall demonstrate that the maximum as-of-right #floor area ratio# for #qualifying sites# set forth in Row E of the table in Section 81-64 has been achieved prior to, or in conjunction with, the special permit application.

81-645

Special permit for a Public Concourse

For #qualifying sites#, the City Planning Commission may permit an increase in the amount of #floor area ratio# permitted on such #zoning lots#, up to the amount specified in Row G of the table in Section 81-64 (Special Floor Area Provisions for Qualifying Sites), as applicable, where an above-grade public concourse, in the form of an open or enclosed, publicly accessible space for public use and enjoyment, is provided on the #qualifying site#. Such publicly accessible spaces shall include amenities that are characteristic of #public plazas# or public atriums, as applicable, for the comfort and convenience of the public.

As a pre-condition to applying for such special permit, an applicant shall demonstrate that the maximum as-of-right #floor area ratio# for #qualifying sites# set forth in Row E of the table in Section 81-64 has been achieved prior to, or in conjunction with, the special permit application.

In order for the City Planning Commission to approve a special permit application for additional #floor area#, the Commission shall determine that such #development# complies with the conditions and application requirements of Paragraph (a), the findings of Paragraph (b) and the additional requirements of Paragraph (c) of this Section.

- (d) Applications shall include information and justification sufficient to provide the Commission with the basis for:
 - (1) evaluating the benefits to the general public;
 - (2) determining the appropriate amount of increased #floor area# to grant; and
 - (3) determining whether the applicable findings set forth in Paragraph (b) of this Section have been met. Such application materials shall also include initial plans for the maintenance of the proposed improvements.
- (e) The Commission shall find that:
 - (3) to the extent practicable, the open or enclosed public concourse will:
 - (i) consist of a prominent space of generous proportions and quality design that is inviting to the public;
 - (ii) improve pedestrian circulation and provide suitable amenities for the occupants;
 - (iii) front upon a #street# or a pedestrian circulation space in close proximity to and within view of, and accessible from, an adjoining sidewalk;
 - (iv) provide or be surrounded by active #uses#;
 - $(\underline{\mathbf{v}})$ be surrounded by transparent materials;
 - $\underline{(vi)}$ provide connections to pedestrian circulation spaces in the immediate vicinity; and
 - $\underline{(vii)}$ be designed in a manner that combines the separate elements within such space into a cohesive and

harmonious site plan, resulting in a high-quality public space; and

- (<u>4</u>) the public benefit derived from the proposed public concourse merits the amount of additional #floor area# being granted to the proposed #development# pursuant to this special permit;
- (f) Prior to obtaining a foundation permit or building permit from the Department of Buildings, a written declaration of restrictions, in a form acceptable to the Chairperson of the City Planning Commission, setting forth the obligations of the owner to construct, and, where applicable, maintain and provide public access to public improvements provided pursuant to this Section, shall be recorded against such property in the Office of the Register of the City of New York (County of New York). Proof of recordation of the declaration of restrictions shall be submitted in a form acceptable to the Department of City Planning.

No temporary certificate of occupancy shall be granted by the Department of Buildings for the portion of the #building# utilizing increased #floor area# granted pursuant to the provisions of this Section until the required improvements have been substantially completed, as determined by the Chairperson, and such improvements are usable by the public. Such portion of the #building# utilizing increased #floor area# shall be designated by the Commission in drawings included in the declaration of restrictions filed pursuant to this paragraph.

No permanent certificate of occupancy shall be granted by the Department of Buildings for the portion of the #building# utilizing increased #floor area# until all improvements have been completed in accordance with the approved plans, as determined by the Chairperson.

81-65

Special Permit for Transient Hotels Special Floor Area Provisions for All Other Sites

[EXISTING TEXT REPLACED BY TEXT IN SECTION 81-621

Within the Vanderbilt Corridor, as shown on Map 1 (Special Midtown District and Subdistricts) in Appendix A of this Chapter, the City-Planning Commission may permit the #development# of a #building# containing a #transient hotel#, as listed in Use Group 5, or may permit the #conversion# or change of #use# within an existing #building# to a #transient hotel#, provided the Commission finds that the proposed #transient hotel# will:

- (<u>a</u>) be appropriate to the needs of businesses in the vicinity of Grand-Central Terminal; and
- (b) provide on-site amenities and services that will support the area's role as an office district. Such business-oriented amenities and services shall be proportionate to the scale of the #transient hotel# being proposed, and shall include, but shall not be limited to, conference and meeting facilities, and telecommunication services:

The Commission may prescribe additional conditions and safeguards to minimize adverse effects on the character of the surrounding area.

For #non-residential buildings# or #mixed buildings# on #nonqualifying sites# in the East Midtown Subdistrict, the basic maximum #floor area ratios# of the underlying-districts shall apply as set forth in this Section. Such basic maximum #floor area ratio# on any #zoning lot# may be increased by bonuses or other #floor area# allowances only in accordance with the provisions of this Chapter, and the maximum #floor area ratio# with such additional #floor area# allowances shall in no event exceed the amount set forth for each underlying district in the following table:

Row	Means for achieving permitted FAR on a #zoning lot# for all other sites		Central Area	Any other Areas	
		C5-3 C6-6	C5-2.5 C6-4.5	C5-3 C6-6	C5- 2.5 C6- 4.5
Α	Basic Maximum FAR	15	12	15	12
В	Additional FAR for provision of a #public plaza# (Section 81-651)	-	-	1	1
С	Total as-of-right FAR	15	12	16	13

D	Additional FAR for subway station improvements through special permit (Section 81-652)	3	2.4	3	2.4
Е	Maximum FAR of a #landmark or other structure# for transfer purposes (Section 74-79)	15	12	16	13
F	Maximum amount of transferable development rights from a landmark #zoning lot# that may be utilized on an #adjacent lot# (Sections 74-79)	No limit	2.4	No limit	2.4
G	Maximum FAR permitted on an #adjacent lot#	No limit	14.4	No limit	14.4

81-651

Floor area bonus for public plazas

For #non-qualifying sites# in subareas outside the Grand Central Core Area, as shown on Map 4 (East Midtown Subdistrict and Subareas) in Appendix A of this Chapter, the basic maximum #floor area ratio# permitted on such #zoning lots# shall be increased, up to the amount specified in Row B of the table in Section 81-65 (Special Floor Area Provisions for All Other Sites), where a #public plaza# is provided in accordance with the provisions of Section 81-23 (Floor Area Bonus for Public Plazas).

81-652

Floor area bonus for subway station improvements

For #non-qualifying sites#, the City Planning Commission may permit an increase in the amount of #floor area ratio# permitted on such #zoning lots#, up to the amount specified in Row D of the table in Section 81-65 (Special Floor Area Provisions for All Other Sites), as applicable, where subway station improvements are made in accordance with the provisions of Sections 81-292 (Subway station improvements) and Section 74-634 (Subway station improvements in Downtown Brooklyn and in Commercial Districts of 10 FAR and above in Manhattan).

81-653

Special permit for transfer of development rights from landmarks to non-qualifying sites

For #non-qualifying sites#, the City Planning Commission may permit the transfer of development rights from a #granting lot# to a #receiving lot#, pursuant to the provisions of Section 74-79 (Transfer of Development Rights from Landmark Sites), provided that:

- (d) the maximum amount of #floor area# that may be transferred from a #granting lot# shall be the applicable basic maximum #floor area# set forth in Section 81-65 (Special Floor Area Provisions for All Other Sites), less the total #floor area# of all existing #buildings# on the landmark #zoning lot#, and any previously transferred #floor area#. In no event shall a #granting lot# transfer any previously granted bonus #floor area# received for subway station improvements, #publicly accessible open areas# or the provision of district improvements pursuant to the provisions of this Chapter, or any preceding regulations;
- (e) for each #receiving lot#, the increased #floor area# allowed by the transfer of development rights pursuant to this Section shall not exceed the amount resulting in the maximum #floor area ratio# set forth in Row F of the table in Section 81-65; and
- (f) each transfer, once completed, shall irrevocably reduce the amount of #floor area# that may be #developed# or #enlarged# on the #granting lot# by the amount of #floor area# transferred.

81-66

Special Height and Setback Requirements

For #buildings# which are #developed# or #enlarged# within the East Midtown Subdistrict, the applicable height and setback regulations of Sections 81-26 (Height and Setback Regulations – Daylight Compensation), inclusive, and 81-27 (Alternate Height and Setback Regulations – Daylight Evaluation), inclusive, are modified by the provisions of this Section, inclusive.

81-661

Height and setback modifications for buildings in the Grand Central Core Area

[RELOCATED TEXT FROM SECTION 81-622]

For #buildings# on #non-qualifying sites# within the Grand Central Core Area, as shown on Map 4 (East Midtown Subdistricts and Subareas) in Appendix A of this Chapter, the provisions of Sections 81-26 (Height and Setback Regulations – Daylight Compensation), inclusive, or 81-27 (Alternate Height and Setback Regulations – Daylight Evaluation), inclusive, are modified as follows:

- (c) where such #buildings# are governed by Section 81-26, no #compensating recess# shall be required for the #encroachment# of that portion of the #building# below a height of 150 feet, as measured from #curb level#; or
- (d) where such #buildings# are governed by Section 81-27, the computation of daylight evaluation shall not include any daylight blockage, daylight credit, profile daylight blockage or available daylight for that portion of the #building# below 150 feet above #curb level#. However, the passing score required pursuant to Paragraph (i) of Section 81-274 shall apply.

81-662 Daylight compensation modifications for qualifying sites

For #buildings# on #qualifying sites# in the East Midtown Subdistrict using the daylight compensation method of height and setback regulations, the provisions of Section 81-26 (Height and Setback Regulations – Daylight Compensation) are modified as follows:

- (d) for the purposes of determining permitted #encroachments# and #compensating recesses# pursuant to Section 81-264 (Encroachments and compensating recesses):
 - (<u>4</u>) no #compensating recess# shall be required for the #encroachment# of that portion of the #building# below a height of 150 feet, as measured from #curb level#;
 - (5) #compensating recesses# provided for #encroachments#, or portions thereof, above a height of 400 feet, as measured from #curb level#, need not comply with the provisions of Paragraph (c)(1) of Section 81-264. In lieu thereof, for any portion of the #building# located above a height of 400 feet, the amount of #compensating recess# required for any particular level of the #building# shall be equal to the amount of #encroachment# provided at such level. The remaining provisions of Paragraph (c) of Section 81-264 shall continue to apply to such #compensating recess#; and
 - (6) for #buildings# on #qualifying sites# with frontage along Vanderbilt Avenue, a portion of Vanderbilt Avenue may be considered part of the #zoning lot# for the purposes of determining permitted #encroachments# and #compensating recesses#. Such modified #zoning lot# shall be constructed by shifting the westerly boundary of the #zoning lot# to the westerly #street line# of Vanderbilt Avenue, and by prolonging the #narrow street lines# to such new westerly boundary. The Vanderbilt Avenue portion of such modified #zoning lot# may be considered a #compensating recess# for encroachments along such #building's narrow street frontage zone#, provided that any portion of the #building# fronting along Vanderbilt Avenue above a height of 100 feet, as measured from #curb level#, is setback a minimum 15 feet from the Vanderbilt Avenue #street line#, and further provided that the #street frontage zone# calculation along Park Avenue shall not include Vanderbilt Avenue;
- (e) for the purposes of determining the permitted length of #encroachments# pursuant to Section 81-265 (Encroachment limitations by length and height rules) the minimum length of recess required by Formula 2 in Paragraph (c) shall be modified to 20 percent of the length of the #front lot line#; and
- (f) for #buildings# on #qualifying sites# with frontage along Park Avenue, as an alternative to the setback requirements of Table A, B, or C in Paragraph (b) of Section 81-263 (Standard setback requirements), the Park Avenue wall of such #building# shall be set back behind the applicable #setback line# to the depth of the #setback line# required at that particular height, in accordance with the applicable requirements of Table D of this Section.

Table D

SETBACK REQUIREMENTS ON <code>#STREETS#</code> AT LEAST 140 FEET WIDE

Depth of #Setback Line# from #Street Line# at Stated Heights above #Curb Level#.

Height	Depth of #Setback Line#	Height	#Setback Line#
210	0.00	470	29.75
220	1.00	480	30.50

			- · ·
2.50	490	31.50	
4.25	500	32.00	
5.50	510	33.00	
7.00	520	33.50	
8.75	530	34.50	
10.00	540	35.00	
11.25	550	35.50	_
12.75	560	36.00	_
14.25	570	37.00	_
15.25	580	37.50	_
16.25	590	38.00	_
17.50	600	38.50	_
18.75	610	39.00	
19.75	620	39.75	_
21.00	630	40.25	_
21.75	640	41.00	_
23.00	650	41.50	-
23.75	660	41.75	-
25.00	670	42.25	-
25.75	680	43.00	-
26.75	690	43.50	_ 8
27.50	700	43.75	$- \mathbf{s} $
28.50	710	44.25	F E
29.25	Above 710	*	- [1
	4.25 5.50 7.00 8.75 10.00 11.25 12.75 14.25 15.25 16.25 17.50 18.75 19.75 21.00 23.75 25.00 25.75 26.75 27.50	4.25 500 5.50 510 7.00 520 8.75 530 10.00 540 11.25 550 12.75 560 14.25 570 15.25 580 16.25 590 17.50 600 18.75 610 19.75 620 21.00 630 21.75 640 23.00 650 25.75 680 25.75 690 27.50 700	4.25 500 32.00 5.50 510 33.00 7.00 520 33.50 8.75 530 34.50 10.00 540 35.00 11.25 550 35.50 12.75 560 36.00 14.25 570 37.00 15.25 580 37.50 16.25 590 38.00 17.50 600 38.50 18.75 610 39.00 19.75 620 39.75 21.00 630 40.25 21.75 640 41.00 23.75 660 41.75 25.00 670 42.25 25.75 680 43.00 26.75 690 43.50 27.50 710 44.25

*For every 10 feet of height above 710 feet, the depth shall increase by one foot.

81-663

Daylight evaluation modifications for qualifying sites

For #buildings# on #qualifying sites# in the East Midtown Subdistrict using the daylight evaluation method of height and setback regulations, the provisions of Section 81-27 (Alternate Height and Setback Regulations – Daylight Evaluation) are modified as follows:

- for the purposes of calculating the daylight evaluation score pursuant to Section 81-274 (Rules for determining the daylight (d) evaluation score):
 - the computation of daylight evaluation shall not include any (5)daylight blockage for that portion of the #building# above the curved line representing 70 degrees in the applicable Daylight Evaluation Charts, and below a height of 150 feet, as measured from #curb level#. However, such computation shall include the daylight blockage created by extending the lines representing the outermost edges of the portion of the #building# above a height of 150 feet downwards to such 70 degree line
 - the computation of unblocked daylight squares which are below the curved line representing an elevation of 70 degrees, pursuant to Paragraph (c) of Section 81-274, may apply along designated #streets# where #street wall# continuity is required:
 - the profile penalty for #profile encroachment#, set forth in Paragraph (a) of Section 81-274, shall not apply; and (7)
 - the provisions of Paragraph (i) of Section 81-274 shall be modified to require an overall passing score of 66 percent. However for #qualifying sites# with existing #buildings# with #non-complying floor area# to be reconstructed pursuant to the provisions of Section 81-643 (Special provisions for retaining non-complying floor area), the overall score of the #zoning lot#, as existing on [date of enactment], may be utilized as the passing score for the proposed #development# on the #qualifying site#;
- the reflectivity provisions of Section 81-276 may be utilized to (b) raise both an individual score and the overall score by up to six percentage points;

- for #buildings# on #qualifying sites# with frontage along Vanderbilt Avenue, a portion of Vanderbilt Avenue may be considered part of the #zoning lot# for the purposes of constructing the #daylight evaluation chart# pursuant to Section 81-272 (Features of the Daylight Evaluation Chart). Such modified #zoning lot# shall be constructed by shifting the westerly boundary of the #zoning lot# to the westerly #street line# of Vanderbilt Avenue, and by prolonging the #narrow street lines# to such new westerly boundary. Such modified #zoning lot# may be utilized to create a modified pedestrian view along Vanderbilt Avenue and intersecting #narrow streets# provided that:
- any portion of the #building# fronting along Vanderbilt (1)Avenue above a height of 100 feet, as measured from #curb level#, is setback a minimum of 15 feet from the Vanderbilt Avenue #street line#;
- (2)#vantage points# along Vanderbilt Avenue are taken 30 feet west of the westerly #street line# instead of the #center line of the street#: and
- #vantage points# along #narrow streets# are taken from the (3)corner of the modified #zoning lot#; and
- (d) for #buildings# with frontage along Park Avenue:
 - (3) for the purposes of establishing #vantage points# along Park Avenue to construct a #daylight evaluation chart# pursuant to the provisions of Section 81-272, the definition of #centerline of the street#, as set forth in Section 81-271 (Definitions), shall be modified along Park Avenue to be a line 70 feet from, and parallel to, the Park Avenue #street line# of the #zoning lot#; and
 - (4) for the purpose of plotting #buildings# on the #daylight evaluation chart# pursuant to Section 81-273 (Rules for plotting buildings on the daylight evaluation chart), Chart 4 (Daylight Evaluation Diagram – Park Avenue) in Appendix B of this Chapter, shall be utilized in lieu of the chart for #streets# 100 feet or more in width.

81-67

Special Mandatory District Plan Element Requirements

For #buildings# which are #developed# or #enlarged# within the East Midtown Subdistrict, the applicable provisions of Section 81-40 (MANDATORY DISTRICT PLAN ELEMENTS) shall be modified in accordance with the provisions of this Section, inclusive.

81-671

Special street wall requirements

[RELOCATED TEXT FROM SECTION 81-621]

The requirements of Section 81-43 (Street Wall Continuity Along Designated Streets) shall be applicable within the Subdistrict, except as modified in this Section.

#Buildings# with frontage on Park, Lexington, Madison and Vanderbilt Avenues, or Depew Place in the Grand Central Core Area, as shown on Map 4 (East Midtown Subdistrict and Subareas) in Appendix A of this Chapter, shall have a #street wall# within 10 feet of the #street line# of such #streets#.

On 42nd Street, the #street wall# shall be at the #street line#. The width of the required #street wall# shall be at least 80 percent of the length of the #front lot line#. The minimum height of such #street walls# without any setback shall be 120 feet above #curb level# or the height of the #building#, whichever is less, and the maximum height shall not exceed 150 feet above #curb level#. Where a #zoning lot# is bounded by the intersection of Park Avenue, Lexington Avenue, Madison Avenue, Vanderbilt Avenue, 42nd Street or Depew Place and any other #street#, these #street wall# height regulations shall apply along the full length of the #zoning lot# along the other #street# or to a distance of 125 feet from the intersection, whichever is less.

Beyond 125 feet of the intersection, the maximum height of the #street wall# above #curb level# shall not exceed 120 feet. For such #buildings#, the provisions of Section 81-262 (Maximum height of front wall at the street line) shall not be applicable.

However, the ten-foot setback requirement of Paragraph (a) of Section 81-263 shall apply only to those portions of the #building# above 120 feet

81-672

Sidewalk widenings

All sidewalk widenings provided pursuant to the provisions of this Section shall be improved as sidewalks to Department of Transportation standards, shall be at the same level as the adjoining public sidewalks, and shall be accessible to the public at all times. The design provisions set forth in Paragraph (f) of Section 37-53 (Design Standards for Pedestrian Circulation Spaces) shall apply, except as modified in this Section. All sidewalk widenings provided in accordance with the provisions of this Section shall constitute pedestrian

circulation space, as required pursuant to Section $81\mathchar`-45$ (Pedestrian Circulation Space).

(b) Mandatory sidewalk widenings along Madison and Lexington Avenues

#Developments# or #enlargements# on #qualifying sites# with frontage along Madison and Lexington Avenues, shall provide mandatory sidewalk widenings as follows:

- (3) where such #zoning lot# occupies the entire #block# frontage, a sidewalk widening shall be provided to the extent necessary so that a minimum sidewalk width of 20 feet is achieved, including portions within and beyond the #zoning lot#. However, no sidewalk widening need exceed ten feet, as measured perpendicular to the #street line#;
- (4) where such #zoning lot# does not occupy the entire #block# frontage, a sidewalk widening shall be provided where all existing #buildings# on the #block# frontage have provided such a widening. Such required widening shall match the amount of widened sidewalk provided on adjacent #zoning lots#, provided that no sidewalk widening need exceed ten feet, as measured perpendicular to the #street line#.
- (d) Permitted sidewalk widenings

Sidewalk widenings may be provided, in accordance with the applicable size and design standards established in Section 37-50 (REQUIREMENTS FOR PEDESTRIAN CIRCULATION SPACE), inclusive:

- (1) along #narrow streets# in the Grand Central Subarea, as shown on Map 4 (East Midtown Subdistricts and Subareas) in Appendix A of this Chapter, for #developments# or #enlargements# on #zoning lots# with a #lot width# of 100 feet or more, as measured along such #narrow street line#; and
- (2) where a #street wall#, or portions thereof, is permitted to be located beyond the #street line# pursuant to the applicable provisions of Section 81-671 (Special street wall requirements).
- (e) Permitted obstructions

In the Grand Central Subarea, as shown on Map 4, awnings and canopies shall be permitted obstructions within a sidewalk widening provided that no structural posts or supports are located within any portion of the sidewalk or such widening.

81-673

Mass transit access

(a) On #qualifying sites#

Where a #zoning lot# contains an easement volume for pedestrian access to a subway station or rail mass transit facility and such #zoning lot# is proposed to be #developed# or #enlarged# in accordance with the provisions for #qualifying sites#, such existing easement volume shall be preserved, or reconfigured in accordance with standards and terms approved by the MTA, as part of such #development# or #enlargement#. Any reconfiguration shall be constructed by the owner of the #development# or #enlargement#.

For such #developments# or #enlargements#, the owner shall submit a site plan showing a proposed location and size of the transit easement volume that would provide access between the #street# and the below-grade subway station or rail mass transit facility and be compatible with the proposed #development# or #enlargement# on the #zoning lot# for joint approval and final certification by the MTA and the Chairperson. The MTA and the Chairperson shall comment on such site plan within 45 days of its receipt and may, within such 45-day period or following its expiration, permit the granting of an excavation permit while the location and size of the transit easement volume is being finalized. Upon joint approval of a site plan by the MTA and the Chairperson, copies of such certification shall be forwarded by the Chairperson to the Department of Buildings.

Legal instruments creating a transit easement volume shall be executed and recorded in a form acceptable to the City. The execution and recording of such instruments shall be a precondition to the issuance of any foundation permit, new building permit, or alteration permit by the Department of Buildings allowing such #development# or #enlargement#.

(c) On #qualifying sites# in the Grand Central Transit Improvement Zone Subarea or the Other Transit Improvement Zone Subarea

For #developments# or #enlargements# involving ground floor level construction on #qualifying sites# in the Grand Central Transit Improvement Zone Subarea, or the Other Transit Improvement Zone Subarea, as shown on Map 4 (East Midtown Subdistricts and Subareas) in Appendix A of this Chapter, in addition to the provisions of Paragraph (a) of this Section, as applicable, a transit easement volume may be required on such #zoning lot# for public access between the #street# and a belowgrade subway station or rail mass transit facility.

Prior to filing any applications with the Department of Buildings for an excavation permit, foundation permit, new building permit or alteration permit for a #development# or #enlargement#, the owner of the #zoning lot# shall file an application with the Metropolitan Transportation Authority (MTA) and the Chairperson of the City Planning Commission requesting a certification as to whether or not a transit easement volume is required on the #zoning lot#.

Within 60 days of receipt of such application, the MTA and the Chairperson shall jointly certify whether or not a transit easement volume is required on the #zoning lot#. Failure to certify within the 60-day period will release the owner from any obligation to provide a transit easement volume on such #zoning lot#.

When the MTA and the Chairperson indicate that a transit easement volume is required, the owner shall submit a site plan showing a proposed location and size of the transit easement volume that would provide access between the #street# and the below-grade subway station or rail mass transit facility and be compatible with the proposed #development# or #enlargement# on the #zoning lot# for joint approval and final certification by the MTA and the Chairperson. The MTA and the Chairperson shall comment on such site plan within 45 days of its receipt and may, within such 45 day period or following its expiration, permit the granting of an excavation permit while the location and size of the transit easement volume is being finalized. Upon joint approval of a site plan by the MTA and the Chairperson, copies of such certification shall be forwarded by the Chairperson to the Department of Buildings.

Legal instruments creating a transit easement volume shall be executed and recorded in a form acceptable to the City. The execution and recording of such instruments shall be a precondition to the issuance of any foundation permit, new building permit, or alteration permit by the Department of Buildings allowing such #development# or #enlargement#.

If a transit easement volume is required on the #zoning lot#, pursuant to the provisions of this Section, an off-street subway or rail mass transit access improvement may be constructed and maintained by either the owner of the #development# or #enlargement#, or the MTA, as follows:

- (c) where such mass transit access improvement is constructed and maintained by the owner of the #development# or #enlargement#:
 - (2) Such mass transit access shall be improved to the standards set forth in Section 81-48 and shall be approved by the MTA, and shall comply with the following:
 - (i) where the #building's# lobby abuts such mass transit access, in addition to mass transit access to the #street#, such mass transit access shall provide a direct connection to the #building's# lobby which is open during normal business hours; and
 - (ii) such mass transit access shall provide directional #signs# in accordance with the provisions of Section 81-412 (Directional signs). Such #signs# shall be exempt from the maximum #surface area# of non-illuminated signs permitted by Section 32-642 (Non-illuminated signs); and
 - (3) No temporary certificate of occupancy shall be granted by the Department of Buildings for the #building# until the Chairperson of the City Planning Commission, acting in consultation with the MTA, has certified that the improvements are substantially complete and usable by the public.
- (\underline{d}) where such mass transit access improvement is constructed and maintained by the MTA:
 - (1) where construction of the transit easement volume by the MTA is not contemporaneous with the construction of the #development#:
 - (i) any underground walls constructed along the #front lot line# of a #zoning lot# shall contain a knockout panel, not less than 12 feet wide, below #curb level# down to the bottom of the easement. The actual location and size of such knockout panel shall be determined through consultation with the MTA; and
 - (ii) temporary construction access shall be granted to the MTA on portions of the #zoning lot# outside of the transit easement volume, as necessary, to enable construction within and connection to the transit easement volume; and

(2) in the event that the MTA has approved of obstructions associated with the #development# or #enlargement# within the transit easement volume, such as building columns or footings, such construction and maintenance shall exclude any such obstructions within the transit easement volume.

(c) In other locations

For portions of the #Special Midtown District# within the #Special Transit Land Use District#, where, as part of a #development# or #enlargement# involving ground floor level construction, a transit easement volume is required by the MTA to accommodate, whether singly or in any combination, light wells, stairs, ramps, escalators, elevators, passageways, or ancillary facilities required to support the functioning of subway station or rail mass transit facilities, including, but not limited to, emergency egress or ventilation structures, the MTA shall, in consultation with the owner of the #zoning lot# and the City Planning Commission, determine the appropriate type of transit easement and reasonable dimensions for such transit easement volume.

The floor space occupied by any transit easement volume required pursuant to this Section shall not count as #floor area#. Where access improvements are constructed by the owner of the #zoning lot#, each square foot of mass transit access may constitute three square feet of pedestrian circulation space required pursuant to Section 81-45 (Pedestrian Circulation Space), not to exceed 3,000 square feet.

81-674

Ground floor use provisions

 $(\underline{a}) \quad \text{Within the Vanderbilt Corridor Subarea}$

[RELOCATED TEXT FROM SECTION 81-626]

For #buildings developed# or #enlarged# on the ground floor on #zoning lots# located within the Vanderbilt Corridor Subarea, as shown on Map 4 (East Midtown Subdistrict and Subareas) in Appendix A of this Chapter, where a #building# fronts upon a designated retail #street#, as shown on Map 2 (Retail and Street Wall Continuity), any portion of such #building's# ground floor level frontage along such designated retail #street# allocated to above- or below-grade public realm improvements provided in accordance with a special permit pursuant to Section 81-632 (Special permit for transfer of development rights from landmarks to the Vanderbilt Corridor Subarea) or Section 81-633 (Special permit for Grand Central public realm improvements) shall be excluded from the retail continuity requirements of Section 81-42 (Retail Continuity Along Designated Streets).

(b) Within the Grand Central Core Area

[RELOCATED TEXT FROM SECTION 81-623]

For #buildings developed# or #enlarged# on the ground floor after August 26, 1992 in the Grand Central Core Area, as shown on Map 4, #building# lobby entrances shall be required on each #street# frontage of the #zoning lot# where such #street# frontage is greater than 75 feet in length, except that if a #zoning lot# has frontage on more than two #streets#, #building# entrances shall be required only on two #street# frontages. Each required #building# entrance shall lead directly to the #building# lobby. #Buildings developed# from May 13, 1982, to August 25, 1992, shall be subject to the provisions of Section 81-47 (Major Building Entrances).

Required #building# entrances on opposite #street# frontages shall be connected directly to the #building# lobby by providing a through #block# connection in accordance with Paragraph (h) of Section 37-53 (Design Standards for Pedestrian Circulation Spaces), except that such through #block# connection shall be located at least 50 feet from the nearest north/south #wide street#.

Each required #building# entrance shall include a #building# entrance recess area, as defined in Paragraph (b) of Section 37-53, except that for #developments# or #enlargements# with frontage on Madison Avenue, Lexington Avenue or 42nd Street, the width of a #building# entrance recess area shall not be greater than 40 feet parallel to the #street line# and there may be only one #building# entrance recess area on each such #street# frontage.

(c) Along #narrow streets# of #qualifying sites# in the Grand Central Core Area

For #buildings developed# or #enlarged# on the ground floor on #qualifying sites# in the Grand Central Core Area, as shown on Map 4, a minimum of 50 percent of a #building's# ground floor level #street wall# frontage along a #narrow street# shall be limited to retail, personal service or amusement #uses# permitted by the underlying zoning district regulations, but not including #uses# in Use Groups 6B, 6E, 7C, 7D, 8C, 8D, 9B, 10B, 11 and 12D or automobile showrooms or plumbing, heating or ventilating equipment showrooms. Such ground floor level retail, personal services or amusement #uses# shall comply with the transparency provisions of Section 81-42.

81-675

Curb cut restrictions and loading berth requirements

[RELOCATED AND MODIFIED TEXT FROM SECTION 81-624]

For #developments# or #enlargements# within the Grand Central Core Area, as shown on Map 4 (East Midtown Subdistrict and Subareas) in Appendix A of this Chapter, in addition to the provisions of Sections 81-30 (OFF-STREET PARKING AND OFF-STREET LOADING REGULATIONS), inclusive, and 81-44 (Curb Cut Restrictions), the following shall apply:

(b) Loading berth provisions

For #through lots#, the required loading berth shall be arranged so as to permit head-in and head-out truck movements to and from the #zoning lot#.

However, the Commissioner of Buildings may waive such head-in and head-out requirements, provided that:

- (1) the #zoning lot# has frontage along a #street# where curb cuts accessing a loading berth are permitted, but there is no access to such #zoning lot# from the #street# due to the presence of:
 - $\underline{(iv)}\,$ a #building# existing on (date of adoption) containing #residences#;
 - (v) a #non-residential building# existing on (date of adoption) that is three or more #stories# in height; or
 - (vi) a #building# designated as a landmark or considered a contributing #building# in an Historic District designated by the Landmarks Preservation Commission; or
- (3) there are subsurface conditions, ventilation requirements from below-grade infrastructure or other site planning constraints that would make accommodating such loading berths infeasible.
- (c) Curb cut provisions

The maximum width of any curb cut (including splays) shall be 15 feet for one-way traffic and 25 feet for two-way traffic. Curb cuts shall not be permitted on 47th Street between Park and Madison Avenues or on 45th Street between Depew Place and Madison Avenue.

81-676

Pedestrian circulation space requirements

[EXISTING TEXT FROM SECTION 81-625]

Any #development# or #enlargement# within the Grand Central Core Area, as shown on Map 4 (East Midtown Subdistrict and Subareas) in Appendix A of this Chapter, Grand Central Subdistrict shall be subject to the provisions of Sections 81-45 (Pedestrian Circulation Space), 81-46 (Off-street Relocation or Renovation of a Subway Stair) and 81-48 (Off-street Improvement of Access to Rail Mass Transit Facility), except that:

- (d) no arcade shall be allowed within the Subdistrict;
- (e) within the Subdistrict, a sidewalk widening may be provided only for a #building# occupying an Avenue frontage, provided that such sidewalk widening extends for the length of the full #block# front; and
- (f) for #developments# or #enlargements# on #zoning lots# located within the Vanderbilt Corridor Subarea, as shown on Map 1-4 (Special Midtown District and Subdistricts) in Appendix A of this-Chapter, up to a maximum of 3,000 square feet of on-site improvements to the public realm provided in accordance with a special permit pursuant to Section 81-635 (Transfer of development rights by special permit) or Section 81-64 (Special Permit permit for Grand Central Public Realm Improvement Bonus) may be applied toward the pedestrian circulation space requirement.

81-68

Additional Provisions for Qualifying Sites 81-681

Building energy design requirements for qualifying sites

To ensure advancement of goals for the reduction of greenhouse gas emissions, #buildings# on #qualifying sites# shall either:

- (a) utilize a district steam system for the #building's# heating and hot water systems; or
- (b) the core and shell of such #building# shall exceed the standards of the chosen commercial building energy-efficiency compliance path within the 2016 New York City Energy Conservation Code (NYCECC), by three percent.

Compliance with the provisions of this Section shall be demonstrated to the Department of Buildings at the time of issuance of a new building permit for a #development# or #enlargement# on a #qualifying site#.

The City Planning Commission may, by rule, modify the standards of this Section, as necessary, to ensure that the environmental standards established herein, meet or exceed the current best practices in reducing greenhouse gas emissions.

81-682

Priority Improvement List for qualifying sites

In accordance with the provisions of Section 81-641 (Additional floor area for transit improvements), any applicant for a #development# or #enlargement# on a #qualifying site# in the Grand Central Transit Improvement Zone Subarea, or the Other Transit Improvement Zone Subarea, shall select a transit improvement, or combination thereof, to be completed in accordance with the provisions of this Section.

(b) Selecting an Improvement

An applicant shall select a transit improvement from the Priority Improvement List in Paragraph (b) of this Section based on the #floor area# such improvement generates relative to the minimum #floor area# required and maximum #floor area# permitted for completion of such improvement pursuant to Section 81-641, and based on the following geographical and technical considerations:

- (1) First, the applicant shall select a transit improvement in the same Subarea of the East Midtown Subdistrict as the proposed #development# or #enlargement# on a #qualifying site#;
- (2) If none of the transit improvements on the Priority Improvement List meet the criteria of Paragraph (a)(1) of this Section, the applicant shall select a transit improvement on a transit route that passes through, and has stations or other facilities in the same Subarea of the East Midtown Subdistrict as the proposed #development# or #enlargement# on a #qualifying site#;
- (3) If none of the transit improvements on the Priority Improvement List meet the criteria of paragraphs (a)(1) or (a)(2) of this Section, the applicant shall select from any remaining improvement on the list.

In addition, applicants shall consult with the applicable City or State agencies with jurisdiction over and control of the proposed improvement to ensure that the selected improvement will meet the operational and long-term planning needs of the station or transit route, including any phasing requirements, and compliance with the Americans with Disabilities Act (ADA).

(b) The Priority Improvement List

The Priority Improvement List (the "Improvement List"), set forth in the tables below, details physical improvements to subway stations and other rail mass transit facilities in, or adjacent to, the East Midtown Subdistrict, that an applicant on a #qualifying site# may complete to obtain additional #floor area#.

Three levels of improvements are available for completion, which, accordingly, generate three different amount of additional #floor area#:

- (4) Type 1 Improvements generate 40,000 square feet of #floor area#, and include new or expanded on-street station entrances, new or expanded on-street station entrances, new or expanded accessible routes for persons with physical disabilities between two levels of a station, and four or fewer new or reconfigured station stairs.
- (5) Type 2 Improvements generate 80,000 square feet of #floor area#, and include new or expanded station escalators, new or expanded accessible routes for persons with physical disabilities between three or more station levels, new or expanded paid areas of a station, including widened platforms or mezzanine levels, and more than four new or reconfigured station stairs.
- (6) Type 3 Improvements generate 120,000 square feet of #floor area#, and include large-scale renovations that significantly improve the environment of stations, and new connections between two or more stations.

In consultation with the Metropolitan Transportation Authority (MTA), the City Planning Commission may, by rule, modify such Improvements List to reflect new improvements needed in the transit network.

TABLE 1 PRIORITY IMPROVEMENT LIST

TYPE 1 IMPROVEMENTS

TYPE 1 IMPROVEMENTS					
Location	Type of Improvement	Transit Line			
Lexington Avenue/53rd Street station	Replace escalator and stair connecting downtown Lexington platform to station with widened stair	Lexington Avenue Line/53rd Street Line			
Lexington Avenue/53rd Street station	Provide new street entrance to uptown Lexington platform from 50th Street	Lexington Avenue Line/53rd Street Line			
Bryant Park station	Provide ADA access between Flushing platform and mezzanine level	Flushing Line/6th Avenue Line			
Bryant Park station	Provide new street entrance from north side of West 42nd street	Flushing Line/6th Avenue Line			
Bryant Park station	Provide ADA access between Sixth Avenue northbound platform and mezzanine level	Flushing Line/6th Avenue Line			
Bryant Park station	Provide ADA access between Sixth Avenue southbound platform and mezzanine level	Flushing Line/6th Avenue Line			
59th Street station	Provide new street entrance from north side of 60th Street	Lexington Avenue Line/Broadway- 60th Street Line			
59th Street station	Provide ADA access between local southbound platform and street level	Lexington Avenue Line/Broadway- 60th Street Line			
59th Street station	Provide ADA access between 60th Street line platform and mezzanine level	Lexington Avenue Line/Broadway- 60th Street Line			
59th Street station	Provide new platform stair and widen existing stairs between 60th Street line platform and mezzanine level	Lexington Avenue Line/Broadway- 60th Street Line			
Fifth Avenue and 53rd Street station	Provide new street entrance on west side of Madison Avenue	53rd Street Line			
Grand Central/42nd Street station	Widen platform stairs at east end of Flushing platform	Flushing Line			
Grand Central/42nd Street station	Widen stairs between Flushing and Lexington platforms	Flushing Line			

TYPE 2 IMPROVEMENTS

Location	Type of Improvement	Transit Line
Lexington Avenue/53rd Street station	Provide widened escalator between 53rd street platform and mezzanine	Lexington Avenue Line/53rd Street Line
59th Street station	Provide ADA access between northbound platforms and 60th Street line mezzanine	Lexington Avenue Line/Broadway- 60th Street Line

THE CITY RECORD

59th Street station	Provide ADA access between southbound platforms and 60th Street line mezzanine	Lexington Avenue Line/Broadway- 60th Street Line		
47th/50th Street station	Provide two platform stairs and widen remaining platform stairs	6th Avenue Line		
Fifth and 53rd Street station	Provide new stairs to multiple levels of station	53rd Street Line		
Fifth and 53rd Street station	Provide ADA access to multiple levels of station	53rd Street Line		
Fifth and 53rd Street station	Provide escalators to multiple levels of station	53rd Street Line		
Fifth and 53rd Street station	Provide new mezzanine area	53rd Street Line		
Fifth and 53rd Street station	Provide new access core between platforms and street level	53rd Street Line		
Grand Central/42nd Street station	Expand paid area and add new platform stair between Flushing platform and upper mezzanine	Flushing Line		
TYPE 3 IMPROVEMENTS				

LocationType of ImprovementTransit LineGrand Central/42nd
Street stationRenovation of remaining
portions of LexingtonFlushing Line/
Lexington Avenue

mezzanine

81-683

Criteria for improvements in the Public Realm Improvement Concept Plan

Line

The #Public Realm Improvement Fund Governing Group# shall select priority improvements for the Public Realm Improvement Concept Plan (the "Concept Plan") in accordance with the provisions of this Section.

All improvements in the Concept Plan, which may be funded through contributions to the #East Midtown Public Realm Improvement Fund#, shall:

- (e) be within the East Midtown Subdistrict, a location immediately adjacent thereto, or in a subway or rail mass transit facility with significant ridership into and out of the Subdistrict;
- (f) have a sponsoring City or State agency as a project sponsor;
- (g) meet the definition of a capital project under Section 210 of the New York City Charter; and
- (h) consist of either:
 - (3) below-grade public realm improvements, including, but not limited to widening, straightening, expanding or otherwise enhancing the existing below-grade pedestrian circulation network, additional vertical circulation, reconfiguring circulation routes to provide more direct pedestrian connections to subway or rail mass transit facilities, improved or new disabled access, or providing daylight access, or enhancements to noise abatement, air quality, lighting, finishes or rider orientation in new or existing passageways; or
 - (<u>4</u>) above-grade public realm improvements, including, but not limited to, pedestrian plazas that provide opportunities for passive recreation, or improvements along a street accommodating both vehicular and pedestrian access that may include pedestrian amenities, or streetscape, sidewalk, crosswalk and median enhancements.

81-684

Authorization to allow enlargements on qualifying sites

In conjunction with any application that would allow additional #floor area# permitted beyond the basic maximum #floor area# for a #qualifying site# set forth in Section 81-64 (Special Floor Area Provisions for Qualifying Sites), the City Planning Commission may authorize modifications to the requirement in the definition of #qualifying site# in Section 81-613 that the additional #floor area# permitted through the provisions of Section 81-64 be achieved exclusively through a #development, and may allow #enlargements# on #qualifying sites#, provided that the Commission finds that

such #enlargement# includes significant renovations to the existing #building# that will bring it up to contemporary space standards.

Where the existing #building# includes #non-complying floor area#, a contribution shall be deposited by the applicant into the #Public Realm Improvement Fund#. Such contribution shall be an amount equal to 20 percent of the #Public Realm Improvement Fund Development Rights Valuation# multiplied by the amount of such pre-existing #non-complying floor area#. For the purposes of such calculation, the amount of existing #non-complying floor area# shall not include any bonus #floor area# associated with a #publicly accessible open area# to remain on the #zoning lot#. The payment of the non-refundable contribution to the #Public Realm Improvement Fund#, shall be a precondition to the issuance of any foundation permit or new building permit by the Department of Buildings allowing the #enlargement# on a #qualifying site#.

For such #enlargements# to #buildings# with #non-complying floor area#, the proposed #floor area# beyond the amount contained in the pre-existing #non-complying building# shall be obtained by utilizing the applicable provisions of Section 81-64 (Special Floor Area Provisions for Qualifying Sites). For the purposes of applying the provisions of such Section, the reconstructed #floor area ratio# shall be considered the basic maximum #floor area ratio#. However, the maximum #floor area ratios# of Row E and Row H shall continue to apply.

81-685

Special permit to modify qualifying site provisions

In conjunction with any application that would allow additional #floor area# permitted beyond the basic maximum #floor area# for a #qualifying site# set forth in Section 81-64 (Special Floor Area Provisions for Qualifying Sites), the City Planning Commission may permit modifications to the certain criteria necessary to be considered a #qualifying site#, as well as height and setback regulations and mandatory plan elements, as set forth in Paragraph (a) of this Section, provided that the Commission determines that the application requirements set forth in Paragraph (b) and the findings set forth in Paragraph (c) of this Section are met.

- (c) The Commission may modify the following, whether singly or in any combination:
 - (6) the following #qualifying site# criteria:
 - (iv) the requirement for #wide street# frontage, including the requirement that no existing #buildings# will remain on such #wide street# frontage, set forth in paragraphs (b) and (c) of the definition of a #qualifying site# in Section 81-613;
 - (v) the #building# performance requirements in the Paragraph (f) of the definition of a #qualifying site# and Section 81-681 (Building energy design requirements for qualifying sites); or
 - (vi) the requirement that the additional #floor area# permitted through the provisions of Section 81-64 be achieved exclusively through a #development#;
 - (7) the provisions for #zoning lots# divided by district boundaries set forth in Sections 77-02 (Zoning Lots no Existing Prior to Effective Date or Amendment of Resolution), 77-21 (General Provisions) or 77-22 (Floor Area Ratio), and the provisions of Section 81-612 (Applicability along district boundaries) requiring that #zoning lots# divided by Subarea boundaries utilize the provisions of Article VII, Chapter 7;
 - (8) the #street wall# regulations of Sections 81-43 (Street Wall Continuity Along Designated Streets) or 81-671 (Special street wall requirements), inclusive;
 - (9) the height and setback regulations of Sections 81-26 (Height and Setback Regulations – Daylight Compensation), inclusive, 81-27 (Alternate Height and Setback Regulations –Daylight Evaluation), inclusive, or 81-66 (Special Height and Setback Requirements); or
 - (10) the mandatory district plan elements of Sections 81-42 (Retail Continuity Along Designated Streets), 81-44 (Curb Cut Restrictions), 81-45 (Pedestrian Circulation Space), 81-46 (Off-street Relocation or Renovation of a Subway Stair), 81-47 (Major Building Entrances), 81-48 (Off-street Improvement of Access to Rail Mass Transit Facility), 81-674 (Ground floor use provisions), 81-675 (Curb cut restrictions and loading berth requirements), 81-676 (Pedestrian circulation space requirements) or 37-50 (REQUIREMENTS FOR PEDESTRIAN CIRCULATION SPACE), inclusive, except that no modifications to the required amount of pedestrian circulation space set forth in Section 37-51 shall be permitted.

(d) Application requirements

Applications for a special permit for modifications pursuant to this Section shall contain materials, of sufficient scope and detail, to enable the Commission to determine the extent of the proposed modifications. In addition, where modifications to #street wall# or height and setback regulations are proposed, any application shall contain the following materials, at a minimum:

- (4) drawings, including but not limited to, plan views and axonometric views, that illustrate how the proposed #building# will not comply with the #street wall# regulations of Section 81-43 (Street Wall Continuity Along Designated Streets), or as such provisions are modified pursuant to Section 81-671 (Special street wall requirements), as applicable, and that illustrate how the proposed #building# will not comply with the height and setback regulations of Sections 81-26 (Height and Setback Regulations – Daylight Compensation) or 81-27 (Alternate Height and Setback Regulations – Daylight Evaluation), or as such provisions are modified pursuant to Section 81-66 (Special Height and Setback Requirements), as applicable;
- (5) where applicable, formulas showing the degree to which such proposed #building# will not comply with the length and height rules of Section 81-26, or as such provisions are modified pursuant to Section 81-66; and
- (6) where applicable, #daylight evaluation charts# and the resulting daylight evaluation score showing the degree to which such proposed #building# will not comply with the provisions of Section 81-27 or as such provisions are modified pursuant to Section 81-66.
- (e) Findings

The Commission shall find that such proposed modifications:

- (7) to the definition of #qualifying site# are the minimum extent necessary, and are harmonious with the Subdistrict objective to protect and strengthen the economic vitality and competitiveness of East Midtown by facilitating the development of exceptional modern and sustainable office towers;
- (8) to the requirement for #wide street# frontage in the definition of #qualifying ground floor# will not unduly concentrate #bulk# towards the middle of the #block# to the detriment of the surrounding area;
- (9) to the #building# performance requirements in the definition of #qualifying ground floor# and Section 81-681:
 - (i) are necessary due to the presence of existing #buildings# on the site; and
 - (<u>ii</u>) will not detract from the incorporation of innovative sustainable design measures;
- (10) to regulations pertaining to #zoning lots# divided by district boundaries will result in better site planning;
- (11) to the mandatory district plan elements:
 - (iii) will result in a better site plan for the proposed #development# or #enlargement# that is harmonious with the mandatory district plan element strategy of the #Special Midtown District#, as set forth in Section 81-41 (General Provisions); and
 - (iv) any adverse impact on retail continuity is minimized by a site plan that requires pedestrian-oriented #uses# along the boundaries of any open or enclosed public areas within the #zoning lot#;
- (12) to the #street wall# or height and setback regulations:
 - (v) are necessary due to constraints or conditions of the #development# or #enlargement# and conditions imposed by the configuration of the site;
 - (vi) will not unduly obstruct the access of light and air to surrounding properties; and
 - (vii) will result in an improved distribution of #bulk# on the #zoning lot# that is harmonious with the height and setback goals of the #Special Midtown District# set forth in Section 81-251 (Purpose of height and setback regulations); and
 - (viii) the overall design of the #building# demonstrates an integrated and well-considered facade, taking into account factors such as #street wall# articulation, and fenestration, that creates a prominent and distinctive #building# which complements the character of the surrounding area; and constitutes a distinctive addition to the Midtown Manhattan skyline.

The Commission may prescribe appropriate conditions and safeguards to minimize adverse effects on the character of the surrounding area. **81.686**

Contribution in-kind for certain public realm improvements

The Chairperson of the City Planning Commission shall allow, by certification, the applicant for a #development# or #enlargement# on a #qualifying site# that is immediately adjacent to a sidewalk improvement identified in the Public Realm Improvement Concept Plan to undertake such improvement, and be deducted the cost of such improvement from their contribution to the #Public Realm Improvement Fund#, provided that the provisions of this Section are met.

- (a) The following requirements shall be completed prior to application for certification by the Chairperson:
 - (1) The applicant shall submit concept plans for the proposed improvement to the Chairperson, the Department of Transportation (DOT), and the #Public Realm Improvement Fund Governing Group# (the "Governing Group");
 - (2) DOT shall provide a letter to the Chairperson and the Governing Group containing a conceptual approval of the improvement including a statement of any considerations regarding the construction and operation of the improvement;
 - (3) Construction documents and cost estimates shall be prepared for such improvements by a professional engineer, and submitted to the Chairperson, the DOT and the Governing Group;
 - (<u>4</u>) Upon review, the DOT and the Governing Group shall either approve such construction documents and costs estimates or detail discrepancies to be resolved by the applicant; and
 - (5) Upon approval of the construction documents and cost estimates by the DOT and Governing Group, the applicant shall execute agreements and legally enforceable instruments running with the land, setting forth the obligations of the owner and developer, their successors and assigns, to design and construct the improvement in accordance with the requirements of the DOT. A certified copy of such legal instruments shall be sent to the Chairperson.
- (b) Upon submittal of all the items in Paragraph (a) of this Section, along with drawings indicating the portion of the #building# utilizing transferred #floor area# pursuant to the provisions of Section 81-642 (Transfer of development rights from landmarks to qualifying sites), the Chairperson shall certify that a #development# or #enlargement# on a #qualifying site# may undertake an improvement to an adjoining sidewalk.

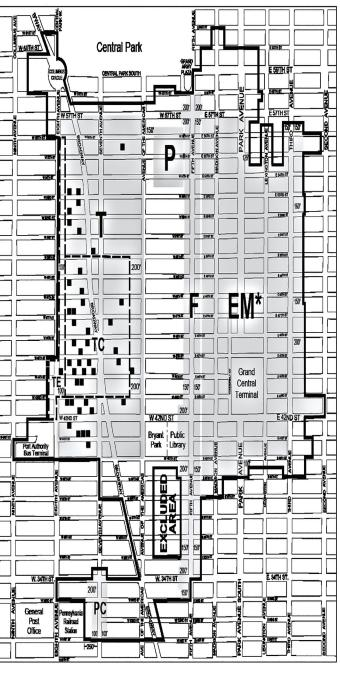
The execution and recording of legal instruments in accordance with Paragraph (a) of this Section shall be a precondition to the issuance of any foundation permit or new building permit by the Department of Buildings allowing a #development# or #enlargement# on a #qualifying site# undertaking a contribution in-kind pursuant to this Section.

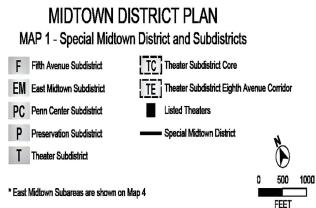
- (c) Upon certification by the Chairperson, monies equal to such agreed upon cost estimate between the applicant, DOT and the Governing Group shall be deposited into an escrow account or similar fund established by the Governing Group from the #Public Realm Improvement Fund# ("the Improvement Fund").
- (d) No temporary certificate of occupancy shall be granted by the Department of Buildings for the portion of the #building# utilizing transferred #floor area# pursuant to Section 81-642 until the Chairperson of the City Planning Commission, acting in consultation with the DOT and the Governing Group, has certified that the improvements are substantially complete and usable by the public. No permanent certificate of occupancy shall be granted by the Department of Buildings until the improvements have finally been completed in accordance with the approved plans and such final completion has been approved by the Chairperson, the DOT and the Governing Group.
- (e) Upon completion of the sidewalk improvement, the monies secured in the escrow account or other similar fund established by the Governing Group shall be released to the applicant.
- (f) In the event that an applicant utilizing the provisions of this Section has not completed the sidewalk improvements within five years of obtaining a new building permit from the Department of Buildings, the Governing Group shall release the monies in the escrow account or other similar fund back to the Improvement Fund.

Appendix A Midtown District Plan Maps

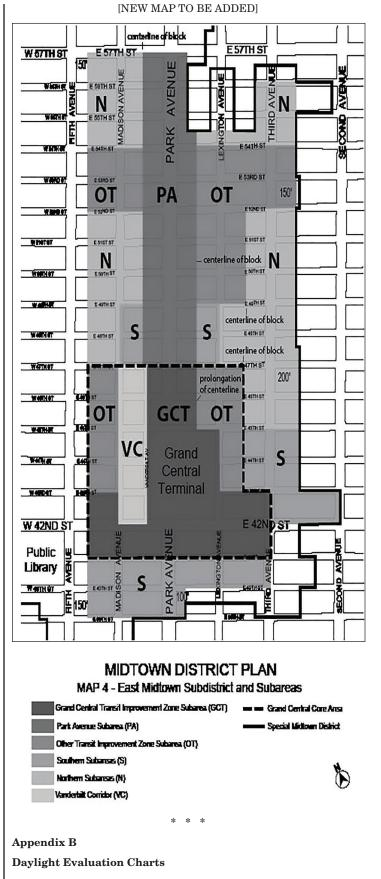
Map 1: Special Midtown District and Subdistricts

[REPLACE EXISTING MAP WITH THIS]









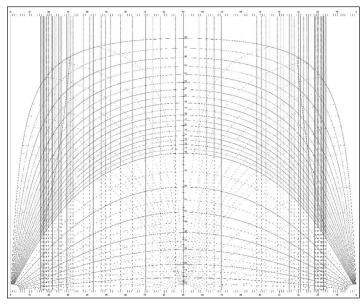
[MOVE EXISTING DAYLIGHT EVALUATION CHARTS INTO APPENDIX B]

*

Chart 4. Daylight Evaluation Diagram - Park Avenue

[NEW CHART]

(A full size, 30" by 36", copy of this chart is available for purchase and inspection at the Department of City Planning's Bookstore.)



Daylight Evaluation Diagram, Park Avenue

* * *

NOTICE

On Wednesday, April 26, 2017, at 10:00 A.M., in Spector Hall, at the Department of City Planning located at 22 Reade Street, New York, NY 10007, a Public Hearing is being held by the City Planning Commission in conjunction with the above ULURP hearing to receive comments related to a Draft Environmental Impact Statement (DEIS) concerning an application by the New York City Department of City Planning (DCP). DCP proposes zoning text and zoning map amendments (collectively, the "Proposed Action") within the East Midtown neighborhood of Manhattan Community Districts 5 and 6. The rezoning area is generally bounded by East 57th Street to the north, East 39th Street to the south, a line generally between 150 and 200 feet easterly of Third Avenue and a line 250 feet westerly of Madison Avenue. Known as the Greater East Midtown Rezoning project, the Proposed Action includes a zoning text amendment to establish the East Midtown Subdistrict within an approximately 78-block area of the Special Midtown District. The proposed Subdistrict would supersede the existing Grand Central Subdistrict, and would allow for increased floor area ratios (FARs) between 18.0 and 27.0. The text amendment would also create four new special permits (ZR Sections 81-621, 81-644, 81-645, and 81-685) and one new authorization (ZR Section 81-684) within the Subdistrict. Under the proposed rezoning, an existing C5-2 district (bounded by East 43rd Street to the north, East 42nd Street to the south, Second Avenue to the east, and a line 200 feet easterly of Third Avenue to the west) would be replaced by a C5-3 district, and would be included in the proposed East Midtown Subdistrict. The Special Midtown District would be extended to encompass the proposed C5-3 district. The Proposed Action is intended to reinforce the area's standing as a premiere Central Business District, support the preservation of landmarked buildings, and provide for public realm improvements. The public hearing will also consider a modification to the zoning text amendment (ULURP No. N 170186 (A) ZRM). Written comments on the DEIS are requested and would be received and considered by the Lead Agency until Monday, May 8, 2017.

This hearing is being held pursuant to the State Environmental Quality Review Act (SEQRA) and City Environmental Quality Review (CEQR), CEQR No. 17DCP001M.

YVETTE V. GRUEL, Calendar Officer City Planning Commission 120 Broadway, 31st Floor, New York, NY 10271 Telephone (212) 720-3370

ð

COMMUNITY BOARDS

PUBLIC HEARINGS

NOTICE IS HEREBY GIVEN that the following matters have been scheduled for public hearing by Community Board:

BOROUGH OF THE BRONX

COMMUNITY BOARD NO. 12 - Thursday, April 27, 2017, 7:00 P.M., Town Hall, 4101 White Plains Road, Bronx, NY.

BSA# 126-93-BZ

IN THE MATTER OF an application submitted by Tasheed Building Consultants LLC, pursuant to Section 11-411 of the Zoning Resolution for the extension of term of variance, and to obtain a new Certificate of Occupancy, both of which expired on January 18, 2015, for an existing gasoline service station and automobile repair facility.

a24-28

CONSUMER AFFAIRS

PUBLIC HEARINGS

NOTICE IS HEREBY GIVEN, pursuant to law, that the New York City Department of Consumer Affairs, will hold a Public Hearing on Wednesday, May 3, 2017, at 2:00 P.M., at 42 Broadway, 5th Floor, in the Borough of Manhattan, on the following petitions for sidewalk café revocable consent:

- 345 Court St Corp 345 Court Street in the Borough of Brooklyn (To establish, maintain, and operate an enclosed sidewalk café for a term of two years.)
- Herm LLC 1479 York Avenue in the Borough of Manhattan (To establish, maintain, and operate an enclosed sidewalk café for a term of two years.)
- Luna Café Inc 601 East 187th Street in the Borough of Bronx (To establish, maintain, and operate an unenclosed sidewalk café for a term of two years.)
- Malaxiangguo Enterprise Inc 2794 Broadway in the Borough of Manhattan (To establish, maintain, and operate an unenclosed sidewalk café for a term of two years.)
- Martina East Village LLC 198 East 11th Street in the Borough of Manhattan (To establish, maintain, and operate an unenclosed sidewalk café for a term of two years.)
- Mexicue 160 8th Avenue LLC 160 8th Avenue in the Borough of Manhattan (To establish, maintain, and operate an unenclosed sidewalk café for a term of two years.)
- 7) Rso Cafe, LLC 2104 Frederick Douglass Boulevard in the Borough of Manhattan (To establish, maintain, and operate an unenclosed sidewalk café for a term of two years.)
- Rue La Rue Inc 4396 Broadway in the Borough of Manhattan (To establish, maintain, and operate an unenclosed sidewalk café for a term of two years.)

Accessibility questions: Johanna Hernandez, (212) 436-0177, jhernandez@dca.nyc.gov, by: Wednesday, April 26, 2017, 2:00 P.M.

🕶 a26

HOUSING AUTHORITY

■ MEETING

ð

The next Board Meeting of the New York City Housing Authority is scheduled for Wednesday, April 26, 2017, at 10:00 A.M., in the Board Room on the 12th Floor of 250 Broadway, New York, NY (unless otherwise noted). Copies of the Calendar are available on NYCHA's website, or can be picked up at the Office of the Corporate Secretary, at 250 Broadway, 12th Floor, New York, NY, no earlier than 24 hours

before the upcoming Board Meeting. Copies of the Minutes are also available on NYCHA's website, or can be picked up at the Office of the Corporate Secretary, no earlier than 3:00 P.M., on the Thursday after the Board Meeting.

Any changes to the schedule will be posted here and on NYCHA's website at http://www1.nyc.gov/site/nycha/about/board-calendar.page to the extent practicable at a reasonable time before the meeting.

The meeting is open to the public. Pre-Registration at least 45 minutes before the scheduled Board Meeting is required by all speakers. Comments are limited to the items on the Calendar. Speaking time will be limited to three minutes. The public comment period will conclude upon all speakers being heard, or at the expiration of 30 minutes allotted by law for public comment, whichever occurs first.

Any person requiring a reasonable accommodation in order to Any person requiring a reasonable accommodation in order to participate in the Board Meeting, should contact the Office of the Corporate Secretary by phone at (212) 306-6088, or by email at corporate.secretary@nycha.nyc.gov, no later than five business days before the Board Meeting.

For additional information, please visit NYCHA's website, or contact (212) 306-6088.

Accessibility questions: Office of the Corporate Secretary by phone, at (212) 306-6088 or by email at corporate.secretary@nycha.nyc.gov, by: Wednesday, April 19, 2017, 5:00 P.M.

ð

a12-26

LANDMARKS PRESERVATION COMMISSION

PUBLIC HEARINGS

NOTICE IS HEREBY GIVEN that pursuant to the provisions of Title 25, Chapter 3 of the Administrative Code of the City of New York (Sections 25-303, 25-307, 25-308, 25-309, 25-313, 25-318, 25-320) on Tuesday, May 9, 2017, a public hearing will be held at 1 Centre Street, 9th Floor, Borough of Manhattan with respect to the following properties and then followed by a public meeting. The final order and estimated times for each application will be posted on the Landmarks Preservation Commission website the Friday before the hearing. Any person requiring reasonable accommodation in order to participate in the hearing or attend the meeting should contact the Landmarks Commission no later than five (5) business days before the hearing or meeting.

120 Warwick Avenue - Douglaston Historic District LPC-18-6649 - Block 8026 - Lot 25 - Zoning: R1-2 **CERTIFICATE OF APPROPRIATENESS**

An English Cottage style house designed by Froehlich and Quackenbush, Inc. and built in 1925. Application is to construct an addition.

108 Milton Street - Greenpoint Historic District LPC-19-8233 - Block 2566 - Lot 19 - Zoning: R6B CERTIFICATE OF APPROPRIATENESS

A three story building that was under construction at time of designation. Application is to alter the façade.

143-149 South 8th Street - Individual Landmark LPC-19-7612 - Block 2132 - Lot 30 - Zoning: R6 CERTIFICATE OF APPROPRIATENESS

A Romanesque Revival style educational building incorporating elements of the Queen Anne, Italianate, and early Romanesque styles, designed by William H. Gaylor and built in 1891-1892. Application is to replace windows.

207 MacDonough Street - Stuyvesant Heights Historic District LPC-16-8705 - Block 1853 - Lot 46 - Zoning: R6B CERTIFICATE OF APPROPRIATENESS

An Italianate style rowhouse built in 1872-1873. Application is to legalize the installation of windows without Landmarks Preservation Commission permit(s).

191 Baltic Street - Cobble Hill Historic District LPC-19-8040 - Block 306 - Lot 36 - Zoning: R6 CERTIFICATE OF APPROPRIATENESS A rowhouse built c. 1841. Application is to legalize the reconstruction of

a portion of the rear façade without Landmarks Preservation Commission permit(s).

4200 7th Avenue - Individual and Interior Landmark LPC-19-09658 - Block 921 - Lot 1 - Zoning: PARK BINDING REPORT

An Art Moderne style pool complex designed by Herbert Magoon, Aymar Embury II, and Henry Ahrens, and built in 1934-36. Application is to install new entrance infill, signage, and rooftop mechanical units, and to modify designated portions of the interior landmark.

476 East 18th Street - Ditmas Park Historic District LPC-19-1719 - Block 5181 - Lot 24 - Zoning: R1-2

CERTIFICATE OF APPROPRIATENESS

A colonial revival free-standing house built in 1901 by A. White Pierce. Application is to alter the façades, install skylights, replace windows, and construct a rear porch.

Governors Island - Governors Island Historic District LPC-19-10524 - Block 1 - Lot 10 - Zoning: R3-2 BINDING REPORT

A Utilitarian Romanesque Revival style storehouse built in 1870-79. Application is to alter the facades.

Governors Island - Governors Island Historic District LPC-19-10309 - Block 1 - Lot 10 - Zoning: R3-2 BINDING REPORT

A Utilitarian Romanesque Revival style storehouse built in 1870-79. Application is to install a barrier-free access ramp and replace areaway railings.

159 John Street - South Street Seaport Historic District LPC-19—09771 - Block 74 - Lot 1 - Zoning: C5-3 BINDING REPORT

A Greek Revival style commercial building built in 1836. Application is to install new entry infill.

415 Broadway - Tribeca East Historic District LPC-19-8593 - Block 210 - Lot 21 - **Zoning:** C6-2A **CERTIFICATE OF APPROPRIATENESS** A Moderne style bank building designed by Walker & Gillette and built in 1927. Application is to legalize removal of entry ironwork without Landmarks Preservation Commission permit(s)

147 Duane Street - Tribeca South Historic District LPC-19-7534 - Block 147 - Lot 10 - Zoning:

CERTIFICATE OF APPROPRIATENESS An Italianate style store and loft building built in 1856. Application is to legalize alterations to the roof deck and elevator bulkhead without Landmarks Preservation Commission permit(s).

121 Chambers Street, aka 103 Reade Street - Tribeca South

Historic District LPC-19-3880 - Block 145 - Lot 10 - Zoning: C6-3A CERTIFICATE OF APPROPRIATENESS An Italianate style store and loft building built in 1860-1861. Application is to construct a 2-story rooftop addition and remove a fire escape at the Reade Street façade.

121 Chambers Street, aka 103 Reade Street - Tribeca South

121 Unampers Street, and Lee Print Technic District Historic District LPC-19-10613 - Block 145 - Lot 10 - Zoning: C6-3A **MODIFICATION OF USE AND BULK** An Italianate style store and loft building built in 1860-1861. Application an Italianate style store and loft building built in 1860-1861. Application is to request that the Landmarks Preservation Commission issue a report to the City Planning Commission relating to an application for a Modification of Use and Bulk, pursuant to Section 74-711 of the Zoning Resolution

416 West 13th Street - Gansevoort Market Historic District LPC-19-7201 - Block 645 - Lot 29 - Zoning: 8B CERTIFICATE OF APPROPRIATENESS A Neo-Classical style factory building designed by Trowbridge & Livingston and built in 1901-1902. Application is to construct a rooftop

addition, elevator bulkheads, and a covered walkway at the roof.

17th Avenue - Greenwich Village Historic District LPC-19-09004 - Block 607 - Lot 7503 - Zoning: R8 CERTIFICATE OF APPROPRIATENESS

A contemporary apartment building constructed c. 2012 designed by FXFowle Architects. Application is to construct a trellis and install glass railings on a 15th Floor Terrace.

318 West 20th Street - Chelsea Historic District LPC-19-8808 - Block 743 - Lot 56 - **Zoning:** R7B **CERTIFICATE OF APPROPRIATENESS** A Greek Revival style rowhouse, built in 1837. Application is to construct a rooftop and a rear addition.

267 Columbus Avenue - Upper West Side/Central Park West **Historic District**

LPC-19-10479 - Block 1125 - Lot 1 - Zoning: C1-5 **CERTIFICATE OF APPROPRIATENESS** A Neo-Grec style flats building designed by Charles Buek and Co. and built in 1888-89. Application is to replace cast iron vault covers.

269 Columbus Avenue - Upper West Side/Central Park West

269 Columbus Avenue - Opper west Side/Central Park west Historic District LPC-18-3856 - Block 1125 - Lot 62 - Zoning: C1-8A CERTIFICATE OF APPROPRIATENESS A Neo-Grec style apartment building designed by Charles Buek, and built in 1888-89. Application is to legalize signage installed without Landmarks Preservation Commission permit(s).

50 West 77th Street - Upper West Side/Central Park West LPC-18-5320 - Block 1129 - Lot 59 - Zoning: 8C CERTIFICATE OF APPROPRIATENESS

A Neo-Renaissance style hotel building designed by George F. Pelham and constructed in 1902-03. Application is to install a barrier-free access lift

17 East 71st Street - Upper East Side Historic District LPC-18-5354 - Block 1386 - Lot 15 - Zoning: C5-1 CERTIFICATE OF APPROPRIATENESS

A Queen Anne style house designed by Thom & Wilson and built in 1889, and altered in the Neo-Federal style by Harry Allan Jacobs in 1918. Application is to install awnings.

• a26-m9

NOTICE IS HEREBY GIVEN that pursuant to the provisions of Title 25, Chapter 3 of the Administrative Code of the City of New York (Sections 25-303, 25-307, 25-308, 25-309, 25-313, 25-318, 25-320) on Tuesday, May 2, 2017, a public hearing will be held, at 1 Centre Street, 9th Floor, Borough of Manhattan, with respect to the following properties and then followed by a public meeting. The final order and estimated times for each application will be posted on the Landmarks Preservation Commission website, the Friday before the hearing. Any person requiring reasonable accommodation in order to participate in the hearing or attend the meeting should contact the Landmarks Commission no later than five (5) business days before the hearing or meeting.

15 Park Row - Individual Landmark LPC-19-8636 - Block 90 - Lot 4 -Zoning: C5-5 CERTIFICATE OF APPROPRIATENESS

An office building with Classical style elements, designed by R.H. Robertson and built in 1896-99. Application is to establish a master plan governing the future installation of windows.

1 Worth Street - Tribeca West Historic District LPC-18-1086 - Block 179 - Lot 11 - Zoning: C6-2A CERTIFICATE OF APPROPRIATENESS

A late-19th Century commercial warehouse with Classical style elements, designed by McKim, Mead, and White, and built in 1896. Application is to replace windows.

440 West 14th Street - Gansevoort Market Historic District LPC-19-6464 - Block 646 - Lot 18 - Zoning: M1-5 CERTIFICATE OF APPROPRIATENESS

A Neo-Grec style French flats building built in 1890, and a Queen Anne style French flats building built in 1887. Application is to legalize the installation of signage without Landmarks Preservation Commission permit(s).

38 West 10th Street - Greenwich Village Historic District LPC-19-8768 - Block 573 - Lot 23 - Zoning: R6 CERTIFICATE OF APPROPRIATENESS

An altered Anglo-Italianate style rowhouse built in 1858. Application is to modify the front façade and rooftop and to install an areaway gate.

769 Greenwich Street - Greenwich Village Historic District LPC-19-8012 - Block 634 - Lot 56 - Zoning: C1-6 CERTIFICATE OF APPROPRIATENESS

A Greek Revival style residence built in 1839. Application is to construct rooftop additions.

36 Commerce Street - Greenwich Village Historic District LPC-18-7184 - Block 584 - Lot 28 - **Zoning:** R6 **CERTIFICATE OF APPROPRIATENESS**

A Greek Revival style rowhouse built in 1841. Application is to modify the roof, raise the height of secondary facades, alter window openings, and excavate the rear yard.

77 Washington Place - Greenwich Village Historic District LPC-19-5554 - Block 552 - Lot 67 - Zoning: R7-2 CERTIFICATE OF APPROPRIATENESS

A Greek Revival style townhouse built in 1844, and altered in 1917. Application is to construct rear yard and rooftop additions; modify Masonry openings at the rear facades; and replace skylights and install railings at the roof.

710 Greenwich Street - Greenwich Village Historic District Extension

LPC-19-7026 - Block 631 - Lot 7501 - Zoning: C1-6A CERTIFICATE OF APPROPRIATENESS

Two Neo-Classical style warehouse buildings designed by Moore & Landsiedel and built in 1909, and later altered with an addition designed by Matthew W. Del Gaudio in 1912. Application is to replace a door.

710 Greenwich Street - Greenwich Village Historic District Extension

LPC-19-6852 - Block 631 - Lot 7501 - Zoning: C1-6A CERTIFICATE OF APPROPRIATENESS Two Neo-Classical style warehouse buildings designed by Moore & Landsiedel and built in 1909, and later altered with an addition designed by Matthew W. Del Gaudio in 1912. Application is to alter the façade, and install storefronts and signage.

Belvedere Castle Paths - Scenic Landmark

LPC-19-09659 - Block 1111 - Lot 1 - Zoning: Parkland ADVISORY REPORT

A Gothic style observation tower designed by Calvert Vaux and built in 1867, and adjacent pathways, within an English Romantic style public park designed in 1856 by Olmsted and Vaux. Application is to construct a pathway and walls for barrier free access.

Belvedere Castle - Scenic Landmark LPC-19-09660 - Block 1111 - Lot 1 - Zoning: Parkland BINDING REPORT

A Gothic style observation tower designed by Calvert Vaux and built in 1867, within an English Romantic style public park, designed in 1856 by Olmsted and Vaux. Application is to replace windows and doors

a19-m2

BOARD OF STANDARDS AND APPEALS

PUBLIC HEARINGS

MAY 23, 2017, 10:00 A.M.

NOTICE IS HEREBY GIVEN of a public hearing, Tuesday morning, May 23, 2017, 10:00 A.M., in Spector Hall, 22 Reade Street, New York, NY 10007, on the following matters:

SPECIAL ORDER CALENDAR

581-56-BZ APPLICANT - Gerald J. Caliendo, RA, AIA, for Salamander Realty Corp., owner.

SUBJECT - Application May 16, 2016 - Amendment (§11-413) of a previously approved variance which permitted the operation of a Storage Warehouse (UG 16). The amendment seeks to change the use to a trade school, meeting hall and offices (Use Groups 6 & 9). R5 zoning district. PREMISES AFFECTED – 24-01 to 24-11 36th Avenue aka 35-45 to **35**-57 24th Street, Block 338, Lot 1, Borough of Queens. **COMMUNITY BOARD #1Q**

58-96-BZ

APPLICANT – Kramer Levin Naftalis & Frankel LLP, for 277 Park Avenue, LLC., owner; Manhattan Athletic Club LLC, lessee. SUBJECT - Application November 28, 2016 - Extension of Term of a of physical culture establishment (*Manhattan Athletic Club*) which expires on December 10, 2016. C5-2A (DB) zoning district. C5-3 & C6-6 (Special Midtown District) zoning district.

REMISES AFFECTED – 277 Park Avenue, Block 1302, Lot 1, Borough of Manhattan **COMMUNITY BOARD # 5M**

7-04-BZ APPLICANT – Eric Palatnik, P.C., for Co-Op City BC, owner. SUBJECT – Application November 7, 2016 – Extension of Time to Complete Construction of a UG4 Church/Community Outreach Center (Co-Op City Baptist Church) which expired August 19, 2011; Waiver of

the Rules. R3A zoning district PREMISES AFFECTED – 2208 Boller Avenue, Block 5135, Lot 1, Borough of the Bronx. COMMUNITY BOARD #10BX

117-07-BZ

APPLICANT - Rothkrug Rothkrug & Spector LLP, for Rosebud Owner SUBJECT – Application December 9, 2016 – Extension of Term of a

previously approved Special Permit (§73-36) which permitted the operation of a physical culture establishment (*Crunch*) in an existing 21-story mixed-use building which expires on July 24, 2017. C1-9A

(TA) zoning district. PREMISES AFFECTED – 222 East 34th Street, Block 914, Lot 36, Borough of Manhattan

COMMUNITY BOARD # 6M

MAY 23, 2017, 1:00 P.M.

NOTICE IS HEREBY GIVEN of a public hearing, Tuesday afternoon, May 23, 2017, 1:00 P.M., in Spector Hall, 22 Reade Street, New York, NY 10007, on the following matters:

ZONING CALENDAR

2016-4176-BZ

APPLICANT - Akerman, LLP, for Islamic Center of Jackson Heights, Inc., owner.

SUBJECT - Application April 20, 2017 - Variance (§72-21) to permit the construction of a new three-story house of worship (UG 4A) building contrary to ZR 24-34 (front yard) and ZR 24-35 (side yard)

requirements. R4 zoning district. PREMISES AFFECTED – 78-04 31st Avenue, Block 1149, Lot 1,

Borough of Queens. COMMUNITY BOARD #3Q

2016-4242-BZ APPLICANT – Eric Palatnik, P.C., for Robert and Judy Weiss, owners. SUBJECT – Application August 25, 2016 – Special Permit (§73-622) for the enlargement of an existing single family home contrary to open (JP 500 140), side words (JP 22 461) and less than the required space (ZR §23-142); side yards (ZR 23-461) and less than the required

rear yard (ZR §23-47). R-32 zoning district. PREMISES AFFECTED – 1671 East 29th Street, Block 6792, Lot 50, Borough of Brooklyn.

COMMUNITY BÖARD #15BK

2016-4251-BZ

APPLICANT – Jesse Masyr, Esq., Fox Rothschild LLP, for Neptune South Commercial LLC, owner.

SUBJECT - Application September 13, 2016 - Special Permit (§73-44) to permit the reduction of required accessory off-street parking spaces for ambulatory diagnostic and treatment health care facility use (UG 4A) and office use (UG 6B). C8-2 (Special Ocean Parkway District) zoning district.

PREMISES AFFECTED - 626 Sheepshead Bay Road, Block 7279, Lot 6, Borough of Brooklyn.

COMMUNITY BOARD #13BK

2016-4262-BZ

APPLICANT - Pryor Cashman LLP, for ZCAM, LLC, owner; Lyons Den Power Yoga, owner.

SUBJECT - Application October 3, 2016 - Special Permit (§73-36) to permit the operation of a physical culture establishment (Lyons Den Power Yoga) on the second and third floors of an existing building. C6-2A (Tribeca East Historic District) zoning district. PREMISES AFFECTED - 279 Church Street, Block 175, Lot 16, Borough of Manhattan

COMMUNITY BOARD #1M

Margery Perlmutter, Chair/Commissioner

Accessibility questions: Mireille Milfort, (212) 386-0078 mmilfort@bsa.nyc.gov, by: Monday, May 22, 2017, 4:00 P.M.

ð

TRANSPORTATION

■ PUBLIC HEARINGS

NOTICE IS HEREBY GIVEN, pursuant to law, that the following proposed revocable consents, have been scheduled for a public hearing by the New York City Department of Transportation. The hearing will be held, at 55 Water Street, 9th Flor, Room 945, commencing at 2:00 P.M., on Wednesday, May 3, 2017. Interested parties can obtain copies of proposed agreements or request sign-language interpreters (with at least seven days prior notice), at 55 Water Street, 9th Floor South West, New York, NY 10041, or by calling (212) 839-6550.

IN THE MATTER OF a proposed revocable consent authorizing 7 Sutton Square LLC, to continue to maintain and use a fenced-in area on the north sidewalk of Sutton Square, west of Riverview Terrace, in the Borough of Manhattan. The proposed revocable consent is for a term of ten years from July 1, 2017 to June 30, 2027 and provides among other terms and conditions for compensation payable to the City according to the following schedule: **R.P. #1611**

For the period July 1, 2017 to June 30, 2027 - \$1,899/per annum

the maintenance of a security deposit in the sum of \$10,000 and the insurance shall be in the amount of Two Million Dollars (\$2,000,000) per occurrence, and Two Million Dollars (\$2,000,000) aggregate.

#2 IN THE MATTER OF a proposed revocable consent authorizing Boro Land Surveying, PC, to continue to maintain and use a flagpole on the east sidewalk of Court Street, between Union and President Streets, in the Borough of Brooklyn. The proposed revocable consent is for a term of ten years from July 1, 2017 to June 30, 2027 and provides among other terms and conditions for compensation payable to the City according to the following schedule: R.P. #1614

For the period July 1, 2017 to June 30, 2027 - \$0.00/per annum

the maintenance of a security deposit in the sum of \$2,000 and the insurance shall be in the amount of Two Million Dollars (\$2,000,000) per occurrence, and Two Million Dollars (\$2,000,000) aggregate.

IN THE MATTER OF a proposed revocable consent authorizing Intellifiber Networks LLC, to continue to maintain and use telecommunications fiber optic cables in the existing conduits of Consolidated Edison company of New York, Inc., in the Boroughs of the Bronx and Manhattan. The proposed revocable consent is for a term of ten years from July 1, 2016 to June 30, 2026 and provides among other terms and conditions for compensation payable to the City according to the following schedule: **R.P. # 1870**

For the period July 1, 2016 to June 30, 2017 - \$354,730 For the period July 1, 2017 to June 30, 2018 - \$362,676

For the period July 1, 2018 to June 30, 2019 - \$370,622
For the period July 1, 2019 to June 30, 2020 - \$378,568
For the period July 1, 2020 to June 30, 2021 - \$386,514
For the period July 1, 2021 to June 30, 2022 - \$394,460
For the period July 1, 2022 to June 30, 2023 - \$402,406
For the period July 1, 2023 to June 30, 2024 - \$410,352
For the period July 1, 2024 to June 30, 2025 - \$418,298
For the period July 1, 2025 to June 30, 2026 - \$426,244

the maintenance of a security deposit in the sum of \$50,000 and the insurance shall be the amount of Two Million Dollars (\$2,000,000) per occurrence, and Two Million Dollars (\$2,000,000) aggregate.

IN THE MATTER OF a proposed revocable consent authorizing Sage 12 Holding Ltd., to construct, maintain and use a fenced-in areas and steps on the south sidewalk of East 68th Street, east of Madison Avenue, in the Borough of Manhattan. The proposed revocable consent is for a term of ten years from Date of Approval by the Mayor and provides among other terms and conditions for compensation payable to the City according to the following schedule: **R.P. #2386**

From the Approval Date to the Expiration Date - \$25/per annum

the maintenance of a security deposit in the sum of \$4,500 and the insurance shall be the amount of Two Million Dollars (\$2,000,000) per occurrence, and Two Million Dollars (\$2,000,000) aggregate.

IN THE MATTER OF a proposed revocable consent authorizing Staten Island University Hospital, to continue to maintain and use a conduit under and across Seguine Avenue, north of Melville Street, in the Borough of Staten Island. The proposed revocable consent is for a term of ten years from July 1, 2017 to June 30, 2026 and provides among other terms and conditions for compensation payable to the City according to the following schedule: **R.P. #531**

For the period July 1, 2016 to June 30, 2017 - \$2,450
For the period July 1, 2017 to June 30, 2018 - \$2,505
For the period July 1, 2018 to June 30, 2019 - \$2,560
For the period July 1, 2019 to June 30, 2020 - \$2,615
For the period July 1, 2020 to June 30, 2021 - \$2,670
For the period July 1, 2021 to June 30, 2022 - \$2,725
For the period July 1, 2022 to June 30, 2023 - \$2,780
For the period July 1, 2023 to June 30, 2024 - \$2,835
For the period July 1, 2024 to June 30, 2025 - \$2,890
For the period July 1, 2025 to June 30, 2026 - \$2,945

the maintenance of a security deposit in the sum of \$3,000 and the insurance shall be the amount of Two Million Dollars (\$2,000,000) per occurrence, and Two Million Dollars (\$2,000,000) aggregate.

IN THE MATTER OF a proposed revocable consent authorizing The Trustees of Columbia University in the City of New York, to install, maintain and use planters on the north sidewalk of West 167th Street, west of Audubon Avenue, on the west sidewalk of Audubon Avenue, between West 167th and 168th Streets, and on the south sidewalk of West 168th Street, west of Audubon Avenue, in the Borough of Manhattan. The proposed revocable consent is for a term of ten years from Date of Approval by the Mayor and provides among other terms and conditions for compensation payable to the City according to the following schedule: **R.P. #2380**

From the Approval Date to the Expiration Date - \$324/per annum

the maintenance of a security deposit in the sum of \$2,000 and the insurance shall be the amount of One Million Dollars (\$1,000,000) per occurrence, and Two Million Dollars (\$2,000,000) aggregate.

IN THE MATTER OF a proposed revocable consent authorizing Yong Im and Young Im, to maintain and use existing retaining wall, together with stair and fence on the top of wall, on the south sidewalk of 43rd Avenue, east of 222rd Street, in the Borough of Queens. The proposed revocable consent is for a term of ten years from Date of Approval by the Mayor and provides among other terms and conditions for compensation payable to the City according to the following schedule: R.P. # 2381

From the Approval Date by the Mayor to June 30, 2017 - \$10,473/annum

For the period July 1, 2017 to June 30, 2018 - \$10,708
For the period July 1, 2018 to June 30, 2019 - \$10,943
For the period July 1, 2019 to June 30, 2020 - \$11,178
For the period July 1, 2020 to June 30, 2021 - \$11,413
For the period July 1, 2021 to June 30, 2022 - \$11,648
For the period July 1, 2022 to June 30, 2023 - \$11,883
For the period July 1, 2023 to June 30, 2024 - \$12,118
For the period July 1, 2024 to June 30, 2025 - \$12,353
For the period July 1, 2025 to June 30, 2026 - \$12,588
For the period July 1, 2026 to June 30, 2027 - \$12,823

the maintenance of a security deposit in the sum of \$12,900 and the insurance shall be the amount of Two Million Dollars (\$2,000,000) per occurrence, and Two Million Dollars (\$2,000,000) aggregate.

IN THE MATTER OF a proposed revocable consent authorizing 50 HYMC Owner LLC, to construct, maintain and use a pedestrian tunnel under and across west 33rd Street, east of Hudson Boulevard, in the Borough of Manhattan. The proposed revocable consent is for a term of ten years from the Approval Date by the Mayor and provides among other terms and conditions for compensation payable to the City according to the following schedule: R.P. #2388

From the Approval Date by the Mayor to June 30, 2017 - \$2,768/annum

For the period July 1, 2017 to June 30, 2018 - \$2,848	
For the period July 1, 2018 to June 30, 2019 - \$2,910	
For the period July 1, 2019 to June 30, 2020 - \$2,973	
For the period July 1, 2020 to June 30, 2021 - \$3,035	
For the period July 1, 2021 to June 30, 2022 - \$3,098	
For the period July 1, 2022 to June 30, 2023 - \$3,160	
For the period July 1, 2023 to June 30, 2024 - \$3,222	
For the period July 1, 2024 to June 30, 2025 - \$3,284	
For the period July 1, 2025 to June 30, 2026 - \$3,347	
For the period July 1, 2026 to June 30, 2027 - \$3,410	

the maintenance of a security deposit in the sum of \$160,000 and the insurance shall be the amount of Five Million Dollars (\$5,000,000) per occurrence, and Two Million Dollars (\$2,000,000) aggregate.

a13-m3

PROPERTY DISPOSITION

CITYWIDE ADMINISTRATIVE SERVICES

SALE

The City of New York in partnership with PropertyRoom.com posts vehicle and heavy machinery auctions online every week at: https://www.propertyroom.com/s/nyc+fleet

All auctions are open to the public and registration is free.

Vehicles can be viewed in person by appointment at: Kenben Industries Ltd., 1908 Shore Parkway, Brooklyn, NY 11214. Phone: (718) 802-0022

o11-m29

OFFICE OF CITYWIDE PROCUREMENT

■ NOTICE

The Department of Citywide Administrative Services, Office of Citywide Procurement is currently selling surplus assets on the internet. Visit http://www.publicsurplus.com/sms/nycdcas.ny/browse/home.

To begin bidding, simply click on 'Register' on the home page.

There are no fees to register. Offerings may include but are not limited to: office supplies/equipment, furniture, building supplies, machine tools, HVAC/plumbing/electrical equipment, lab equipment, marine equipment, and more.

Public access to computer workstations and assistance with placing bids is available at the following locations:

- DCAS Central Storehouse, 66-26 Metropolitan Avenue, Middle Village, NY 11379
- DCAS, Office of Citywide Procurement, 1 Centre Street, 18th Floor, New York, NY 10007

j3-d29

POLICE

■ NOTICE

OWNERS ARE WANTED BY THE PROPERTY CLERK DIVISION OF THE NEW YORK CITY POLICE DEPARTMENT

The following listed property is in the custody of the Property Clerk Division without claimants:

Motor vehicles, boats, bicycles, business machines, cameras, calculating machines, electrical and optical property, furniture, furs, handbags, hardware, jewelry, photographic equipment, radios, robes, sound

systems, surgical and musical instruments, tools, wearing apparel, communications equipment, computers, and other miscellaneous articles.

Items are recovered, lost, abandoned property obtained from prisoners, emotionally disturbed, intoxicated and deceased persons; and property obtained from persons incapable of caring for themselves.

INQUIRIES

Inquiries relating to such property should be made in the Borough concerned, at the following office of the Property Clerk.

- FOR MOTOR VEHICLES (All Boroughs):
 Springfield Gardens Auto Pound, 174-20 North Boundary Road, Queens, NY 11430, (718) 553-9555
 - Erie Basin Auto Pound, 700 Columbia Street, Brooklyn, NY 11231, (718) 246-2030

FOR ALL OTHER PROPERTY

- Manhattan 1 Police Plaza, New York, NY 10038, (646) 610-5906
- Brooklyn 84th Precinct, 301 Gold Street, Brooklyn, NY 11201, (718) 875-6675
- Bronx Property Clerk 215 East 161 Street, Bronx, NY 10451, (718) 590-2806
- Queens Property Clerk 47-07 Pearson Place, Long Island City, NY 11101, (718) 433-2678
- Staten Island Property Clerk 1 Edgewater Plaza, Staten Island, NY 10301, (718) 876-8484

j3-d29

PROCUREMENT

"Compete To Win" More Contracts!

Thanks to a new City initiative - "Compete To Win" - the NYC Department of Small Business Services offers a new set of FREE services to help create more opportunities for minority and women-owned businesses to compete, connect and grow their business with the City. With NYC Construction Loan, Technical Assistance, NYC Construction Mentorship, Bond Readiness, and NYC Teaming services, the City will be able to help even more small businesses than before.

Win More Contracts at nyc.gov/competetowin

"The City of New York is committed to achieving excellence in the design and construction of its capital program, and building on the tradition of innovation in architecture and engineering that has contributed to the City's prestige as a global destination. The contracting opportunities for construction/construction services and construction-related services that appear in the individual agency listings below reflect that commitment to excellence."

HHS ACCELERATOR

To respond to human services Requests for Proposals (RFPs), in To respond to human services Requests for Proposals (RFPS), in accordance with Section 3-16 of the Procurement Policy Board Rules of the City of New York ("PPB Rules"), vendors must first complete and submit an electronic prequalification application using the City's Health and Human Services (HHS) Accelerator System. The HHS Accelerator System is a web-based system maintained by the City of New York for use by its human services Agencies to manage procurement. The process removes redundancy by capturing information about boards, filings, policies, and general service experience centrally. As a result, specific proposals for funding are more focused on program design, scope, and budget.

Important information about the new method

- Prequalification applications are required every three years.
- Documents related to annual corporate filings must be submitted on an annual basis to remain eligible to compete.
- Prequalification applications will be reviewed to validate compliance with corporate filings, organizational capacity, and relevant service experience.
- Approved organizations will be eligible to compete and would submit electronic proposals through the system.

ł

I I The Client and Community Service Catalog, which lists all Prequalification service categories and the NYC Procurement Roadmap, which lists all RFPs to be managed by HHS Accelerator may be viewed at http://www.nyc.gov/html/hhsaccelerator/html/ roadmap/roadmap.shtml. All current and prospective vendors should frequently review information listed on roadmap to take full advantage of upcoming opportunities for funding.

Participating NYC Agencies

HHS Accelerator, led by the Office of the Mayor, is governed by an Executive Steering Committee of Agency Heads who represent the following NYC Agencies:

Administration for Children's Services (ACS) Department for the Aging (DFTA) Department of Consumer Affairs (DCA) Department of Corrections (DOC) Department of Health and Mental Hygiene (DOHMH) Department of Homeless Services (DHS) Department of Probation (DOP) Department of Small Business Services (SBS) Department of Youth and Community Development (DYCD) Housing and Preservation Department (HPD) Human Resources Administration (HRA) Office of the Criminal Justice Coordinator (CJC)

To sign up for training on the new system, and for additional information about HHS Accelerator, including background materials, user guides and video tutorials, please visit www.nyc.gov/hhsaccelerator

AGING

CONTRACT PROCUREMENT AND SUPPORT SERVICES

AWARD

Human Services / Client Services

DISCRETIONARY AWARDS - BP/City Council Discretionary - PIN#12517L0090001

The Department for the Aging has awarded a contract to each of the following organizations for the provision of services to the elderly. The term of each of the contracts is from 7/1/2016 to 6/30/2017.

Queens Jewish Community Council 119-45 Union Turnpike Forest Hills, NY 11375 Amt: \$146,000 PIN: 12517L0090001

Bergen Basin Community Development/ Millenium Development Corporation 2331 Bergen Avenue Brooklyn, NY 11234 Amt: \$250,000 PIN: 12517L0045001

Bergen Basin Community Development/ Millenium Development Corporation 2331 Bergen Avenue Brooklyn, NY 11234 Amt: \$297,950 PIN: 12517L0062001

Bay Ridge Center 411 Ovington Avenue Brooklyn, NY 11209 Amt: \$100,000 PIN: 12517L0037001

Sunnyside Community Services, Inc. 43-31 39th Street Sunnyside, NY 11104 Amt: \$126,760 PIN: 12517L0079001

Jewish Community Council of the Rockaway Peninsula 1525 Central Avenue Far Rockaway, NY 11691 Amt: \$100,000 PIN: 12517L0089001

CITY COUNCIL

ADMINISTRATIVE SERVICES

INTENT TO AWARD

Goods and Services

UPGRADE OF EXISTING BUILDING ACCESS CONTROL SYSTEM - Negotiated Acquisition - Available only from a single source - PIN#1022017042517 - Due 5-2-17 at 1:00 P.M.

NYCC/Administrative Services Division intends to enter into negotiated acquisition negotiations, with Johnson Controls Inc., to obtain software and services for the provision, support, maintenance, and upgrade of the Council's existing P2000 building access control system. The projected contract start and end date is June 1, 2017 to May 31, 2018.

Any firm that believes it can provide this requirement, is invited to do so in a letter to the New York City Council.

Use the following address unless otherwise specified in notice, to secure, examine or submit bid/proposal documents, vendor prequalification and other forms; specifications/blueprints; other information; and for opening and reading of bids at date and time specified above.

Ĉity Council, 250 Broadway, 16th Floor, New York, NY 10007. John Smyth (212) 482-5116; Fax: (212) 227-2665; jsmyth@council.nyc.gov

a25-m1

CITYWIDE ADMINISTRATIVE SERVICES

OFFICE OF CITYWIDE PROCUREMENT

AWARD

Goods

TRUCK, CAR CARRIER, VARIOUS - DEP - Competitive Sealed Bids - PIN# 8571700104 - AMT: \$478,469.00 - TO: Diehl and Sons Inc Dba, New York Freightliner, 129-01 Atlantic Avenue, Richmond Hill, NY 11418.

• a26

COMPTROLLER

ASSET MANAGEMENT

AWARD

Services (other than human services)

SECOND RENEWAL AGREEMENT OF THE INTERNATIONAL EMERGING MARKETS PASSIVE INDEX EQUITY SECURITIES INVESTMENT MANAGEMENT AGREEMENT - Renewal -PIN#015-10813201 QI - AMT: \$8,737,000.00 - TO: Blackrock Institutional Trust Co Na, 40 East 52nd Street, New York, NY 10022-5911.

FIRST RENEWAL AGREEMENT TO THE FOREIGN
 EXCHANGE SERVICES AGREEMENT FOR ASSETS OF THE
 NEW YORK CITY RETIREMENT SYSTEMS AND CERTAIN
 OTHER NEW YORK CITY FUNDS - Renewal PIN# 015-12815302 CA - AMT: \$4,977,000.00 - TO: Russell
 Implementation Services, Inc., 1301 2nd Avenue, 18th Floor, Seattle, WA 98101.

• a26

FINANCE

■ INTENT TO AWARD

Goods and Services

Q-MATIC SOFTWARE AND HARDWARE MAINTENANCE - Sole Source - Available only from a single source - PIN# 83617S0005 -Due 5-8-17 at 10:00 A.M.

Contract is for a three-year term for Q-Matic Care and Care Plus license, software and hardware maintenance and support services.

Use the following address unless otherwise specified in notice, to secure, examine or submit bid/proposal documents, vendor prequalification and other forms; specifications/blueprints; other information; and for opening and reading of bids at date and time specified above.

Finance, 1 Centre Street, 10th Floor, New York, NY 10007. Celloy Williams (212) 602-7006; Fax: (212) 669-4294; williamscelloy@finance.nyc.gov

a24-28

HOUSING AUTHORITY

PROCUREMENT

■ SOLICITATION

Goods and Services

EXECUTIVE PROFESSIONAL DEVELOPMENT SERVICES - Request for Proposals - PIN# 65111 - Due 5-25-17 at 2:00 P.M.

The New York City Housing Authority (NYCHA) Office of Strategic Initiatives ("OSI") is responsible for strategic planning and implementation at NYCHA. NextGeneration NYCHA, NYCHA's current 10-year strategic plan, was released in the spring of 2015. The Authority is currently implementing the NextGen Plan. OSI supports the implementation of the NextGen Plan in four primary ways.

NYCHA, by issuing this RFP, seeks proposals from consulting firms to provide NYCHA with executive professional development services, as detailed more fully within Section II of this RFP.

In the event that a Proposer has questions regarding this RFP, the Proposer must submit, via email, written questions to NYCHA's Coordinator Meddy Ghabaee at meddy.ghabaee@nycha.nyc.gov with a copy to Jacques Barbot at Jacques.Barbot@nycha.nyc.gov by no later than 2:00 P.M., on May 3, 2017. Questions submitted in writing must include the firm name and the name, title, address, telephone number, fax number and email address of the individual to whom responses to the Proposer's questions should be given. All responses to questions will be posted to NYCHA's online system iSupplier.

Interested firms are invited to obtain a copy on NYCHA's website. To conduct a search for the RFP number; vendors are instructed to open the link: http://www1.nyc.gov/site/nycha/business/isupplier-vendorregistration.page. Once on that page, please make a selection from the first three links highlighted in red. New suppliers for those who have never registered with iSupplier, current NYCHA suppliers and vendors for those who have supplied goods or services to NYCHA in the past but never requested a login ID for iSupplier, and Login for registered suppliers if you already have an iSupplier ID and password. Once you are logged into iSupplier, select "Sourcing Supplier," then "Sourcing" followed by "Sourcing Homepage" and then reference the applicable RFP PIN/solicitation number.

Suppliers electing to obtain a non-electronic paper document will be subject to a \$25 non-refundable fee; payable to NYCHA by USPS-Money Order/Certified Check only for each set of RFP documents requested. Remit payment to NYCHA Finance Department, at 90 Church Street, 6th Floor; obtain receipt and present it to the Supply Management Procurement Group; RFP package will be generated at the time of request.

Each Proposer is required to submit one (1) signed original and six (6) copies of its Proposal package. In addition to the paper copies of the Proposal, Proposers shall submit one (1) complete and exact copy of the Proposal on CD-ROM or Flash drive in Microsoft Office (2010 version or later) or Adobe pdf format. The original signed hard-copy must be clearly labeled as such. If there are any differences between the original and any of the copies (or the electronic copy of the Proposal), the material in the hard copy original will prevail.

Use the following address unless otherwise specified in notice, to secure, examine or submit bid/proposal documents, vendor prequalification and other forms; specifications/blueprints; other information; and for opening and reading of bids at date and time specified above.

Housing Authority, 90 Church Street, New York, NY 10007. Meddy Ghabaee (212) 306-4539; meddy.ghabaee@nycha.nyc.gov

SMD-BLENDING VALVE - Competitive Sealed Bids - PIN# 65282 -Due 5-9-17 at 10:30 A.M.

ALL of Supply Chain Operations is Changed to Supply Management Department.

Use the following address unless otherwise specified in notice, to secure, examine or submit bid/proposal documents, vendor prequalification and other forms; specifications/blueprints; other information; and for opening and reading of bids at date and time specified above.

Housing Authority, 90 Church Street, New York, NY 10007. Christina Gencarelli (212) 306-6719; christina.gencarelli@nycha.nyc.gov ð 🄊

HOUSING PRESERVATION AND DEVELOPMENT

MAINTENANCE

AWARD

Construction / Construction Services

EMERGENCY DEMOLITION - Emergency Purchase - Specifications cannot be made sufficiently definite - PIN# 80617E0002001 - AMT: \$229,096.00 - TO: Granite Environmental Services Inc, 847 Shepherd Avenue, Brooklyn NY 11208.

Demolish building and 1 story rear garage, backfill and grade.

🕶 a26

PROPERTY MANAGEMENT

AWARD

Human Services / Client Services

AMERICAN NATIONAL RED CROSS - DISASTER RELIEF SERVICES - Renewal - PIN# 80610P0006CNVA011 - AMT:

\$1,595,408.00 - TO: American National Red Cross, 520 West 49th Street, New York, NY 10019-7143.

🕶 a26

HUMAN RESOURCES ADMINISTRATION

CONTRACTS

AWARD

Human Services / Client Services

DOMESTIC VIOLENCE SHELTER CAPACITY EXPANSION - Negotiated Acquisition - Available only from a single source -PIN# 09616N0011001 - AMT: \$9,686,828.00 - TO: Urban Resource Institute, 75 Broad Street, 5th Floor, New York, NY 10004.

(Urban Resource Institute - 60 Beds)

• a26

INFORMATION TECHNOLOGY AND TELECOMMUNICATIONS

CONTRACTS AND PROCUREMENT

AWARD

Goods

F5 LOAD BALANCER PURCHASE - Intergovernmental Purchase -Other - PIN# 8581700049001 - AMT: \$212,792.50 - TO: ePlus Technology, Inc., One Penn Plaza, 46th Floor, Suite 4600, New York, NY 10119.

Purchasing Agreement for the purchase of F5 Load Balancers. The term of the Agreement is 5/1/2017 - 4/30/2018.

This procurement was competitively awarded to the reseller ePlus Technology, Inc., under F5's OGS Comprehensive Telecommunication Equipment and Solutions Contract.

a26

OFFICE OF THE MAYOR

■ INTENT TO AWARD

Services (other than human services)

CASUALTY/PROPERTY/BROKERAGE SERVICES - Negotiated Acquisition - Available only from a single source -PIN# 00207X0005CNVN007 - Due 5-10-17 at 1:00 P.M.

The Mayor's Office intends to enter into negotiations with Marsh USA to continue to provide the Citywide Central Insurance Program (CIP) with broker insurance services. The office will be utilizing a Negotiation Acquisition Extension for a one year period. This notice is

for informational purposes only. Any firm that believes it can provide these services in the future is invited to send an expression of interest (via email or phone call) to: Office of the Mayor/Fiscal Operations: 100 Gold Street, 2nd Floor, New York, NY 10038. Attention: Marie Delus, Acting Agency Chief Contracting Officer. Email Address: mdelus@cityhall.nyc.gov. Phone #: (212) 788-2680.

Use the following address unless otherwise specified in notice, to secure, examine or submit bid/proposal documents, vendor prequalification and other forms; specifications/blueprints; other information; and for opening and reading of bids at date and time specified above.

Office of the Mayor/Fiscal Operations, 100 Gold Street, 2nd Floor, New York, NY 10038. Marie Delus (212) 788-2680; Fax: (212) 788-2406; mdelus@cityhall.nyc.gov

🕶 a26

MAYOR'S OFFICE OF CRIMINAL JUSTICE

CONTRACTS

■ INTENT TO AWARD

Services (other than human services)

ANTI-GUN VIOLENCE VISIBILITY CAMPAIGN - Demonstration Project - Testing or experimentation is required - PIN# 00217D0002 -Due 5-15-17 at 3:00 P.M.

The Mayor's Office of Criminal Justice (MOCJ) intents to, through a demonstration project, in collaboration with the New York Police Department (NYPD), the NYPD Foundation, Citizens Crime Commission, and other institutions, plans to build upon existing anti-gun violence endeavors by identifying and designing new solutions to combat gun violence in New York City by using behavioral science to: (1) remove a greater numbers of illegal guns from communities, and (2) discourage the carrying and use of illegal guns. MOCJ seeks to enter into negotiations with ideas42 in connection with this demonstration project. The City seeks experts in behavioral design and related consultants to draw on decades of experimental scientific research in behavioral economics to design scalable solutions to combat gun violence in New York City. These experts will also work alongside advertising and marketing specialists to structure, test, and implement a sustained Citywide high visibility campaign to change social norms around gun violence in New York City.

Use the following address unless otherwise specified in notice, to secure, examine or submit bid/proposal documents, vendor prequalification and other forms; specifications/blueprints; other information; and for opening and reading of bids at date and time specified above.

Mayor's Office of Criminal Justice, 1 Centre Street, 10th Floor, Room 1012N, New York, NY 10007. MOCJ Contracts (646) 576-3534; Fax: (212) 788-6815; mocjprocurements@cityhall.nyc.gov

🕶 a26-m2

PARKS AND RECREATION

VENDOR LIST

Construction/Construction Services

PREQUALIFIED VENDOR LIST: GENERAL CONSTRUCTION - NON-COMPLEX GENERAL CONSTRUCTION SITE WORK ASSOCIATED WITH NEW YORK CITY DEPARTMENT OF PARKS AND RECREATION ("DPR" AND/OR "PARKS") PARKS AND PLAYGROUNDS CONSTRUCTION AND RECONSTRUCTION PROJECTS

DPR is seeking to evaluate and pre-qualify a list of general contractors (a "PQL") exclusively to conduct non-complex general construction site work involving the construction and reconstruction of DPR parks and playgrounds projects not exceeding \$3 million per contract ("General Construction").

By establishing contractor's qualification and experience in advance, DPR will have a pool of competent contractors from which it can draw to promptly and effectively reconstruct and construction its parks, playgrounds, beaches, gardens and green-streets. DPR will select contractors from the General Construction PQL for non-complex general construction site work of up to \$3,000,000.00 per contract, through the use of a Competitive Sealed Bid solicited from the PQL generated from this RFQ.

The vendors selected for inclusion in the General Construction PQL will be invited to participate in the NYC Construction Mentorship. NYC Construction Mentorship focuses on increasing the use of small NYC contracts, and winning larger contracts with larger values. Firms participating in NYC Construction Mentorship will have the opportunity to take management classes and receive on-the-job training provided by a construction management firm.

DPR will only consider applications for this General Construction PQL from contractors who meet any one of the following criteria:

- 1) The submitting entity must be a Certified Minority/Woman Business Enterprise (M/WBE)*;
- 2) The submitting entity must be a registered joint venture or have a valid legal agreement as a joint venture, with at least one of the entities in the joint venture being a certified M/WBE*;
- 3) The submitting entity must indicate a commitment to sub-contract no less than 50 percent of any awarded job to a certified M/WBE for every work order awarded.

*Firms that are in the process of becoming a New York City-Certified M/WBE, may submit a PQL application and submit a M/WBE Acknowledgement Letter, which states the Department of Small Business Services has begun the Certification process.

Application documents may also be obtained online at: http://a856-internet.nyc.gov/nycvendoronline/home.asap.; or http:www.nycgovparks.org/opportunities/business.

Use the following address unless otherwise specified in notice, to secure, examine or submit bid/proposal documents, vendor prequalification and other forms; specifications/blueprints; other information; and for opening and reading of bids at date and time specified above.

Parks and Recreation, Olmsted Center, Annex, Flushing Meadows-Corona Park, Flushing, NY 11368. Alicia H. Williams (718) 760-6925; Fax: (718) 760-6885; dmwbe.capital@parks.nyc.gov

j3-d29

■ SOLICITATION

Goods and Services

MOBILE FOOD CONCESSIONS AT CENTRAL PARK,

MANHATTAN - Competitive Sealed Bids - PIN#CWB-2017-B - Due 5-23-17

In accordance with Section 1-12 of the Concession Rules of the City of New York, the New York City Department of Parks and Recreation ("Parks") is issuing, as of the date of this notice, a significant Request for Bids ("RFB") for the sale of food from mobile food units at various locations, at Central Park, Manhattan.

 MOBILE FOOD CONCESSIONS AT VARIOUS PARKS CITYWIDE - Competitive Sealed Bids - PIN# CWB-2017-A -Due 5-23-17

In accordance with Section 1-12 of the Concession Rules of the City of New York, the New York City Department of Parks and Recreation ("Parks") is issuing, as of the date of this notice, a Request for Bids ("RFB") for the sale of food from mobile food units at various park locations Citywide.

For more information related to the RFB, contact Alison Canavan (for Bronx and Staten Island Parks), at (212) 360-1397, or via email: alison. canavan@parks.nyc.gov; Eric Weiss (for Brooklyn Parks) at (212) 360-1397, or via email: eric.weiss@parks.nyc.gov; Darryl Milton (for Queens Parks), at (212) 360-1397, or via email: darryl.milton@ parks.nyc.gov, or Glenn Kaalund (Manhattan Parks) at (212) 360-1397 or via email: glenn.kaalund@parks.nyc.gov.

Hard copies of these RFBs can be obtained, at no cost Tuesday, May 23, 2017, between the hours of 9:00 A.M. and 5:00 P.M., excluding weekends and holidays, at the Revenue Division of the New York City Department of Parks and Recreation, which is located at 830 Fifth Avenue, Room 407, New York, NY 10065. These RFBs are also available for download through Tuesday, May 23, 2017, on Parks' website. To download the RFBs, visit www.nyc.gov/parks/businessopportunities, click on the link for "Concessions Opportunities at Parks" and, after logging in, click on the "download" link that appears adjacent to the RFB's description.

TELECOMMUNICATION DEVICE FOR THE DEAF (TDD) (212) 504-4115.

Use the following address unless otherwise specified in notice, to secure, examine or submit bid/proposal documents, vendor prequalification and other forms; specifications/blueprints; other information; and for opening and reading of bids at date and time specified above.

Parks and Recreation, The Arsenal, 830 Fifth Avenue, Room 407, New York, NY 10065. Glenn Kaalund (212) 360-1397; Fax: (212) 360-3434; glenn.kaalund@parks.nyc.gov Accessibility questions: Glenn Kaalund (212) 360-1397, Email: glenn.kaalund@parks.nyc.gov, by: Thursday, May 18, 2017, 11:00 A.M.

ð (?)

a25-m8

CONTRACTS

■ SOLICITATION

Construction / Construction Services

CONSTRUCTION OF AN ACCESSIBLE ENTRANCE - Competitive Sealed Bids - PIN# 84617B0102 - Due 5-18-17 at 10:30 A.M.

The Construction of an Accessible Entrance and Miscellaneous Site Improvements at Poe Cottage, located at East Kingsbridge Road and the Grand Concourse, in Poe Park, Borough of the Bronx. Contract X040-116M. This procurement is subject to participation goals for MBEs and/or WBEs as required by Local Law 1 of 2013. Bid Deposit: Required 5 percent of Amount of Proposal or Bid Bond 10 percent of Amount of Proposal.

The cost estimate range is under \$500,000.00.

To request the Plan Holder's List, please call the Blue Print Room at (718) 760-6576.

Bid documents are available for a fee of \$25.00 in the Blueprint Room, Room #64, Olmsted Center, from 8:00 A.M. to 3:00 P.M. The fee is payable by company check or money order to the City of New York, Parks and Recreation. A separate check/money order is required for each project. The company name, address and telephone number as well as the project contract number must appear on the check/money order. Bidders should ensure that the correct company name, address, telephone and fax numbers are submitted by your company/messenger service when picking up bid documents.

Use the following address unless otherwise specified in notice, to secure, examine or submit bid/proposal documents, vendor prequalification and other forms; specifications/blueprints; other information; and for opening and reading of bids at date and time specified above.

Parks and Recreation, Olmsted Center, Room 64, Flushing Meadows-Corona Park, Flushing, NY 11368. Susana Hersh (718) 760-6855; susana.hersh@parks.nyc.gov

🕶 a26

PARTIAL RECONSTRUCTION OF PLUMBING SYSTEM AND RECONSTRUCTION OF COMFORT STATIONS - Competitive Sealed Bids - PIN# 84617B0117 - Due 5-24-17 at 10:30 A.M.

The Partial Reconstruction of Plumbing Systems in connection with the Reconstruction of Comfort Stations and Facilities at Various Parks and Recreation locations, Citywide, Contract CNYG-715MA1.

Pre-Bid Meeting, Wednesday, May 10, 2017, at 11:30 A.M. Location: Olmsted Center Annex Bid Room.

This procurement is subject to participation goals for MBEs and/or WBEs as required by Local Law 1 of 2013.

Contract Under Project Labor Agreement.

Bidders are hereby advised that this contract is subject to the Project Labor Agreement (PLA) Covering Specified Renovation and Rehabilitation of City Owned Buildings and Structures entered into between the City and the Building and Construction Trades Council of Greater New York ("BCTC") affiliated local unions. Please refer to the bid documents for further information.

Bid Deposit: Required 5 percent of Amount of Proposal or Bid Bond 10 percent of Amount of Proposal.

The cost estimate range is \$500,000.00 to \$1,000,000.00.

To request the Plan Holder's List, please call the Blue Print Room at $(718)\ 760\text{-}6576.$

Bid documents are available for a fee of \$25.00 in the Blueprint Room, Room #64, Olmsted Center, from 8:00 A.M. to 3:00 P.M. The fee is payable by company check or money order to the City of New York, Parks and Recreation. A separate check/money order is required for each project. The company name, address and telephone number as well as the project contract number must appear on the check/money order. Bidders should ensure that the correct company name, address, telephone and fax numbers are submitted by your company/messenger service when picking up bid documents.

Use the following address unless otherwise specified in notice, to secure, examine or submit bid/proposal documents, vendor prequalification and other forms; specifications/blueprints; other information; and for opening and reading of bids at date and time specified above. Parks and Recreation, Olmsted Center, Room 64, Flushing Meadows-Corona Park, Flushing, NY 11368. Susana Hersh (718) 760-6855; susana.hersh@parks.nyc.gov

🕶 a26

REVENUE

SOLICITATION

Services (other than human services)

DEVELOPMENT, OPERATION, AND MAINTENANCE OF A FOOD SERVICE FACILITY IN WNYC TRANSMITTER PARK, BROOKLYN - Competitive Sealed Proposals - Judgment required in evaluating proposals - PIN#B385-SB-2017 - Due 6-5-17 at 3:00 P.M.

In accordance with Section 1-13 of the Concession Rules of the City of New York, the New York City Department of Parks and Recreation ("Parks") is issuing, as of the date of this notice, a significant Request for Proposals ("RFP") for the development, operation, and maintenance of a food service facility in WNYC Transmitter Park, Brooklyn.

There will be a recommended proposer meeting on Thursday, May 18th, 2017, at 2:00 P.M. We will be meeting at the proposed concession site, at 10 Kent Street, Brooklyn, NY 11222, (Block # 2556 and Lot # 41). If you are considering responding to this RFP, please make every effort to attend this recommended meeting. All proposals submitted in response to this RFP must be submitted no later than Monday, June 5th, 2017, at 3:00 P.M.

Hard copies of the RFP can be obtained, at no cost, commencing on Thursday, April 20th, 2017 through Monday, June 5th, 2017, between the hours of 9:00 A.M. and 5:00 P.M., excluding weekends and holidays, at the Revenue Division of the New York City Department of Parks and Recreation, which is located, at 830 Fifth Avenue, Room 407, New York, NY 10065.

The RFP is also available for download, on Thursday, April 20th, 2017, through Monday, June 5th, 2017, on Parks' website. To download the RFP, visit http://www.nyc.gov/parks/businessopportunities, and click on the "Concessions Opportunities at Parks" link. Once you have logged in, click on the "download" link that appears adjacent to the RFP's description.

TELECOMMUNICATION DEVICE FOR THE DEAF (TDD) (212) 504-4115.

Use the following address unless otherwise specified in notice, to secure, examine or submit bid/proposal documents, vendor prequalification and other forms; specifications/blueprints; other information; and for opening and reading of bids at date and time specified above.

Parks and Recreation, The Arsenal, Central Park, 830 Fifth Avenue, Room 407, New York, NY 10065. Eric Weiss (212) 360-3483; Fax: (212) 360-3434; eric.weiss@parks.nyc.gov

a20-m3

TRANSPORTATION

■ INTENT TO AWARD

Services (other than human services)

COMMVAULT MANAGED SERVICES AND COMMVAULT PREMIER MAINTENANCE SUPPORT SERVICES - Negotiated Acquisition - Available only from a single source - PIN# 84117MBAD113 - Due 5-8-17 at 2:00 P.M.

The New York City Department of Transportation (NYCDOT) intends to enter into a negotiated acquisition agreement with Commvault Systems Inc., to procure CommVault Managed Services and CommVault Premier Maintenance Support Services.

The ACCO's office determined, in accordance with Section 3-04(d) of the Procurement Policy Board Rules, that it is not practicable and/or advantageous to award a contract by competitive sealed bidding or competitive sealed proposals, because there are a limited number of vendors available and able to provide the maintenance support and associated configuration and consulting services.

CommVault Premier Maintenance Support: - DOT utilizes CommVault Simpana as their system backup application. CommVault provides maintenance support for DOT's CommVault Simpana Backup Suite which includes covers upgrades, break/fix issues with the software, remote, phone, and onsite support services, if needed. CommVault Premier Maintenance Support (F43D9) will have a retroactive term of 11/28/2016 to 4/17/2018.

CommVault Managed Services: - DOT utilizes CommVault Managed Services to manage, monitor and report all aspects of the backup process and ensure that all backups are completing successfully and provide expert advice on changes needed to maintain our backup rotation running smoothly and efficiently. Licenses:-CAP-DPE-1T-X, Quantity 44TB; SB-C-DPA-1T, Quantity 26TB; SB-C-DAE-1T/ SB-C-FAE-1T, Quantity 80TB; SB-SOC-1M, Quantity 60M; CN-ADR-OI-10, Quantity 1. CommVault Managed Services will have a retroactive term of 11/28/2016 to 4/17/2018.

Vendors may express interest in providing this service in the future by contacting Nicola Rahman, New York City Department of Transportation, ACCO's Office, 55 Water Street, 8th Floor, New York, NY 10041, nrahman@dot.nyc.gov or (212) 839-8167.

Use the following address unless otherwise specified in notice, to secure, examine or submit bid/proposal documents, vendor pre-qualification and other forms; specifications/blueprints; other information; and for opening and reading of bids at date and time specified above. Transportation, Contract Management Unit, 55 Water Street, Ground Floor, New York, NY 10041. Bid Window (212) 839-9435

a24-28

TRIBOROUGH BRIDGE AND TUNNEL AUTHORITY

SOLICITATION

Services (other than human services)

VIDEO DISPLAY WALL AT OPERATION COMMAND AND CONTROL CENTER (OCCC) - Competitive Sealed Bids -PIN# 170PR2963000 - Due 5-25-17 at 2:00 P.M.

A Pre-Bid Conference is scheduled for 5/9/2017, at 10:30 A.M., reservations must be made by contacting Zulema Robinson, at (646) 252-7349 or ZRobinson@mtabt.org no later than NOON the preceding work day.

Use the following address unless otherwise specified in notice, to secure, examine or submit bid/proposal documents, vendor prequalification and other forms; specifications/blueprints; other information; and for opening and reading of bids at date and time specified above.

Îriborough Bridge and Tunnel Authority, 2 Broadway, New York, NY 10004. Victoria Warren (646) 252-7092; Fax: (646) 252-7077; vprocure@mtabt.org

🕶 a26

CONTRACT AWARD HEARINGS

NOTE: INDIVIDUALS REQUESTING SIGN LANGUAGE INTERPRETERS SHOULD CONTACT THE MAYOR'S OFFICE OF CONTRACT SERVICES, PUBLIC HEARINGS UNIT, 253 BROADWAY, 9TH FLOOR, NEW YORK, N.Y. 10007, (212) 788-7490, NO LATER THAN SEVEN (7) BUSINESS DAYS PRIOR TO THE PUBLIC HEARING. TDD USERS SHOULD CALL VERIZON RELAY SERVICES.

CAMPAIGN FINANCE BOARD

PUBLIC HEARINGS

NOTICE IS HEREBY GIVEN that a Contract Public Hearing will be held at the Campaign Finance Board, 100 Church Street, 12th Floor, New York, NY 10007, on May 8, 2017 commencing at 10:00 A.M. on the following:

IN THE MATTER OF a proposed award resulting from the Legal Services RFP (PIN# 004201700011) between the New York City Campaign Finance Board (CFB) and the contractor listed below, for the provision of legal services to the Board. The term of the contract shall be three years from the date of registration, with the possibility of a two-year renewal.

Contractor/Address	<u>PIN #</u>	Amount
Wilson Elser Moskowitz Edelman & Dicker LLP 150 East 42nd Street New York, NY 10017	004201700011	\$500,000

The proposed contractor has been selected by means of a Request for Proposals (RFP), pursuant to Section 3-03 of the Procurement Policy Board Rules.

A draft copy of the contract is available for inspection at the CFB, 100 Church Street, 12th Floor, New York, NY 10007, on business days (excluding legal holidays) from April 26, 2017 to May 8, 2017, between 9:00 A.M. and 5:00 P.M.

Anyone who wishes to speak at this public hearing should request to do so in writing. The written request must be received by the Campaign Finance Board within five business days after publication of this notice. Written requests should be sent to Biddy Fraga, Campaign Finance Board, 100 Church Street, 12th Floor, New York, NY 10007, or BFraga@nyccfb.info. If the CFB receives no written requests to speak within the prescribed time, the CFB reserves the right not to conduct the public hearing, pursuant to Section 2-11(c)(3) of the Procurement Policy Board Rules. In such case, a notice will be published in The City Record canceling the public hearing.

Accessibility questions: Biddy Fraga, (212) 409-1745, bfraga@nyccfb.info, by: Thursday, May 4, 2017, 5:00 P.M.

3 1 69

🕶 a26

PROBATION

■ NOTICE

NOTICE IS HEREBY GIVEN that a Contract Public Hearing will be held at the Department of Probation, 33 Beaver Street, 21st Floor, Borough of Manhattan, Friday May 5, 2017, commencing at 11:00 A.M. on the following items:

IN THE MATTER OF the proposed contracts between the Department of Probation and the contractors listed below, to provide the Next STEPS program. The term shall be from July 1, 2017 through June 30, 2019, and shall contain an option to renew for up to one additional year.

<u>Contractor</u>	<u>E-PIN #</u>	Amount
Center for Community Alternatives, Inc. 25 Chapel Street Brooklyn, NY 11201	78117I0001001	\$282,706.40
Harlem Commonwealth Council 361 West 126 Street New York, NY 10027	78117I0001002	\$283,040.00

Exodus Transitional Community 78117I0001003 \$283,040.00 2271 Third Avenue New York, NY 10035

IN THE MATTER OF the proposed contracts between the Department of Probation and the contractors listed below, to provide the Next STEPS program. The term shall be from July 1, 2017 through June 30, 2018, and shall contain an option to renew for up to two additional years.

Contractor	<u>E-PIN #</u>	<u>Amount</u>
Fedcap Rehabilitation Services, Inc. 633 Third Avenue New York, NY 10017	78117I0001004	\$141,520.00
The Children's Village One Echo Hills Dobbs Ferry, NY 10522	78117I0001005	\$141,520.00

The proposed contractors have been selected by means of the HHS Accelerator Method, pursuant to Section 3-16 of the Procurement Policy Board Rules.

Summary drafts of the contracts' scope, specifications and terms and conditions will be available for public inspection, at the Department of Probation, 33 Beaver Street, 21st Floor, New York, NY 10004, from April 26, 2017 to May 5, 2017, between the hours of 9:00 A.M. and 5:00 P.M., except holidays.

Anyone who wishes to speak at this public hearing should request to do so in writing. The written request must be received by the Agency within 5 business days after publication of this notice. Written requests to speak should be sent to Ms. Eileen Parfrey-Smith, Agency Chief Contracting Officer, 33 Beaver Street, 21st Floor, New York, NY 10004, **acco@probation.nyc.gov.** If the Department of Probation receives no written requests to speak within the prescribed time, the Department reserves the right not to conduct the public hearing. Accessibility questions: Phyllis DeLisio, (212) 510-3740, pdelisio@probation.nyc.gov, by: Friday, April 28, 2017, 5:00 P.M. 3 69

AGENCY RULES

CAMPAIGN FINANCE BOARD

■ NOTICE

REGULATORY AGENDA FOR FISCAL YEAR 2018

PURSUANT TO SECTION 1042 OF THE NEW YORK CITY CHARTER, the Campaign Finance Board hereby publishes its regulatory agenda:

Part 1. Summary of Overall Regulatory Agenda.

The Campaign Finance Board ("CFB" or "the Board") is a nonpartisan, independent City agency that empowers New Yorkers to make a greater impact in elections. The CFB administers the City's campaign finance system, overseeing and enforcing the regulations related to campaign finance and holding candidates accountable for using public funds responsibly. The CFB publishes detailed public information about money raised and spent in City elections by candidates and independent spenders, and engages and educates voters through community outreach, the Voter Guide, and the Debate Program. The Board's rules support these activities.

Part 2. Anticipated Rules to be Included in Agency's Regulatory <u>Agenda</u>

Provide brief description of the subject area(s) of the (1) proposed rules.

Subject areas for proposed rules may include: simplifying and streamlining disclosure, reporting, and recordkeeping requirements; safeguarding the disbursement of public matching funds; transition and inaugural activities; penalty assessments; contributions by individuals and entities; contributions by persons doing business with the City; ethical guidelines for Board members and Board staff; voter assistance; and the reporting of independent expenditures

State the reasons why action by the agency is being (2)considered.

Reasons why rules may be changed include: technical changes to existing rules, codifying advisory opinions, and responding to amendments of the Campaign Finance Act and the New York City Charter. The Board may also propose amendments to the New York City Campaign Finance Act. Should these amendments be adopted, the Board would anticipate proposing rules in order to implement the amendments.

(3) Provide a summary of the anticipated contents of the proposed rule (if known).

See Part 2(1) above.

- (4) Provide a summary of the objectives of the proposed rule. See Part 2(1) above and (2) above.
- (5) Provide a summary of the legal basis for the proposed rule. See Part 2(2) above.
- (6) Provide all relevant Federal, State, and Local laws and rules, including those which may duplicate, overlap, or conflict with the proposed rule.

The following laws, among others, are relevant to rules promulgated and administered by the Campaign Finance Board:

Local Law No. 8 of 1988 Local Law No. 4 of 1989 Local Law No. 69 of 1990 Local Law No. 68 of 1993 Local Law No. 37 of 1994 Local Law No. 90 of 1996 Local Law No. 27 of 1998 Local Law No. 39 of 1998

Local Law No. 48 of 1998 Local Law No. 21 of 2001 Local Law No. 12 of 2003 Local Law No. 13 of 2003 Local Law No. 33 of 2003 Local Law No. 58 of 2004 Local Law No. 69 of 2004 Local Law No. 60 of 2004 Local Law No. 105 of 2005 Local Law No. 105 of 2005 Local Law No. 17 of 2006 Local Law No. 23 of 2007 Local Law No. 34 of 2007 Local Law No. 67 of 2007 Local Law No. 67 of 2007 Local Law No. 15 of 2013 Local Law No. 16 of 2013 Local Law No. 40 of 2014 Local Law No. 40 of 2014 Local Law No. 43 of 2014 Local Law No. 63 of 2014 Local Law No. 63 of 2014 Local Law No. 63 of 2016 Local Law No. 63 of 2016 Local Law No. 65 of 2016 Local Law No. 166 of 2016 Local Law No. 167 of 2016 Local Law No. 167 of 2016 Local Law No. 167 of 2016 Local Law No. 170 of 2016 Local Law No. 171 of 2016 Local Law No. 173 of 2016 Local Law No. 182 of 2016 Local Law No. 182 of 2016 Local Law No. 183 of 2016 Local Law No. 184 of 2016 Local Law No. 185 of 2016 Local Law No. 186 of 2016 Local Law No. 187 of 2016 Local Law No. 180 of 2016 Local Law No. 190 of 2016 Local Law No. 191 of 2016	
Local Law No. 21 of 2001 Local Law No. 12 of 2003 Local Law No. 13 of 2003 Local Law No. 43 of 2003 Local Law No. 58 of 2004 Local Law No. 59 of 2004 Local Law No. 59 of 2004 Local Law No. 105 of 2005 Local Law No. 105 of 2005 Local Law No. 17 of 2006 Local Law No. 17 of 2007 Local Law No. 13 of 2007 Local Law No. 15 of 2013 Local Law No. 15 of 2013 Local Law No. 16 of 2013 Local Law No. 16 of 2014 Local Law No. 41 of 2014 Local Law No. 43 of 2014 Local Law No. 63 of 2016 Local Law No. 65 of 2016 Local Law No. 166 of 2016 Local Law No. 167 of 2016 Local Law No. 167 of 2016 Local Law No. 168 of 2016 Local Law No. 170 of 2016 Local Law No. 170 of 2016 Local Law No. 171 of 2016 Local Law No. 172 of 2016 Local Law No. 173 of 2016 Local Law No. 183 of 2016 Local Law No. 185 of 2016 Local Law No. 185 of 2016 Local Law No. 185 of 2016 Local Law No. 186 of 2016 Local Law No. 180 of 2016 Local Law No. 190 of 2016	Local Law No. 48 of 1998
Local Law No. 12 of 2003 Local Law No. 13 of 2003 Local Law No. 33 of 2003 Local Law No. 58 of 2004 Local Law No. 59 of 2004 Local Law No. 59 of 2004 Local Law No. 105 of 2005 Local Law No. 105 of 2005 Local Law No. 23 of 2007 Local Law No. 23 of 2007 Local Law No. 23 of 2007 Local Law No. 34 of 2007 Local Law No. 16 of 2013 Local Law No. 16 of 2013 Local Law No. 116 of 2013 Local Law No. 41 of 2014 Local Law No. 41 of 2014 Local Law No. 63 of 2016 Local Law No. 65 of 2016 Local Law No. 166 of 2016 Local Law No. 166 of 2016 Local Law No. 167 of 2016 Local Law No. 167 of 2016 Local Law No. 167 of 2016 Local Law No. 170 of 2016 Local Law No. 170 of 2016 Local Law No. 173 of 2016 Local Law No. 173 of 2016 Local Law No. 173 of 2016 Local Law No. 182 of 2016 Local Law No. 183 of 2016 Local Law No. 185 of 2016 Local Law No. 183 of 2016 Local Law No. 185 of 2016 Local Law No. 185 of 2016 Local Law No. 185 of 2016 Local Law No. 186 of 2016 Local Law No. 188 of 2016 Local Law No. 189 of 2016 Local Law No. 190 of 2016	Local Law No. 21 of 2001
Local Law No. 13 of 2003 Local Law No. 43 of 2003 Local Law No. 43 of 2004 Local Law No. 58 of 2004 Local Law No. 59 of 2004 Local Law No. 59 of 2004 Local Law No. 105 of 2005 Local Law No. 105 of 2007 Local Law No. 23 of 2007 Local Law No. 23 of 2007 Local Law No. 34 of 2007 Local Law No. 15 of 2013 Local Law No. 16 of 2013 Local Law No. 41 of 2014 Local Law No. 41 of 2014 Local Law No. 63 of 2014 Local Law No. 64 of 2016 Local Law No. 166 of 2016 Local Law No. 166 of 2016 Local Law No. 167 of 2016 Local Law No. 170 of 2016 Local Law No. 170 of 2016 Local Law No. 173 of 2016 Local Law No. 173 of 2016 Local Law No. 173 of 2016 Local Law No. 182 of 2016 Local Law No. 183 of 2016 Local Law No. 183 of 2016 Local Law No. 185 of 2016 Local Law No. 185 of 2016 Local Law No. 186 of 2016 Local Law No. 180 of 2016 Local Law No. 190 of 2016	Local Law No. 12 of 2003
Local Law No. 58 of 2004 Local Law No. 59 of 2004 Local Law No. 60 of 2004 Local Law No. 105 of 2005 Local Law No. 17 of 2006 Local Law No. 23 of 2007 Local Law No. 34 of 2007 Local Law No. 67 of 2007 Local Law No. 67 of 2007 Local Law No. 15 of 2013 Local Law No. 16 of 2013 Local Law No. 40 of 2014 Local Law No. 40 of 2014 Local Law No. 41 of 2014 Local Law No. 63 of 2016 Local Law No. 65 of 2016 Local Law No. 166 of 2016 Local Law No. 166 of 2016 Local Law No. 168 of 2016 Local Law No. 170 of 2016 Local Law No. 170 of 2016 Local Law No. 173 of 2016 Local Law No. 173 of 2016 Local Law No. 173 of 2016 Local Law No. 182 of 2016 Local Law No. 185 of 2016 Local Law No. 185 of 2016 Local Law No. 186 of 2016 Local Law No. 189 of 2016 Local Law No. 189 of 2016 Local Law No. 189 of 2016 Local Law No. 190 of 2016	Local Law No. 13 of 2003
Local Law No. 58 of 2004 Local Law No. 59 of 2004 Local Law No. 60 of 2004 Local Law No. 105 of 2005 Local Law No. 17 of 2006 Local Law No. 23 of 2007 Local Law No. 34 of 2007 Local Law No. 67 of 2007 Local Law No. 67 of 2007 Local Law No. 15 of 2013 Local Law No. 16 of 2013 Local Law No. 40 of 2014 Local Law No. 40 of 2014 Local Law No. 41 of 2014 Local Law No. 63 of 2016 Local Law No. 65 of 2016 Local Law No. 166 of 2016 Local Law No. 166 of 2016 Local Law No. 168 of 2016 Local Law No. 170 of 2016 Local Law No. 170 of 2016 Local Law No. 173 of 2016 Local Law No. 173 of 2016 Local Law No. 173 of 2016 Local Law No. 182 of 2016 Local Law No. 185 of 2016 Local Law No. 185 of 2016 Local Law No. 186 of 2016 Local Law No. 189 of 2016 Local Law No. 189 of 2016 Local Law No. 189 of 2016 Local Law No. 190 of 2016	Local Law No 43 of 2003
Local Law No. 59 of 2004 Local Law No. 60 of 2004 Local Law No. 105 of 2005 Local Law No. 17 of 2006 Local Law No. 17 of 2007 Local Law No. 34 of 2007 Local Law No. 34 of 2007 Local Law No. 15 of 2013 Local Law No. 15 of 2013 Local Law No. 16 of 2014 Local Law No. 41 of 2014 Local Law No. 41 of 2014 Local Law No. 61 of 2014 Local Law No. 63 of 2016 Local Law No. 65 of 2016 Local Law No. 166 of 2016 Local Law No. 166 of 2016 Local Law No. 166 of 2016 Local Law No. 168 of 2016 Local Law No. 168 of 2016 Local Law No. 169 of 2016 Local Law No. 170 of 2016 Local Law No. 171 of 2016 Local Law No. 172 of 2016 Local Law No. 173 of 2016 Local Law No. 183 of 2016 Local Law No. 185 of 2016 Local Law No. 186 of 2016 Local Law No. 189 of 2016 Local Law No. 189 of 2016 Local Law No. 189 of 2016 Local Law No. 190 of 2016 Local Law No. 191 of 2016 Local Law No. 191 of 2016 Local Law No. 193 of 2016	Local Law No. 58 of 2004
Local Law No. 60 of 2004 Local Law No. 105 of 2005 Local Law No. 17 of 2006 Local Law No. 23 of 2007 Local Law No. 34 of 2007 Local Law No. 34 of 2007 Local Law No. 36 of 2013 Local Law No. 16 of 2013 Local Law No. 40 of 2014 Local Law No. 41 of 2014 Local Law No. 43 of 2014 Local Law No. 63 of 2016 Local Law No. 64 of 2016 Local Law No. 166 of 2016 Local Law No. 166 of 2016 Local Law No. 167 of 2016 Local Law No. 170 of 2016 Local Law No. 170 of 2016 Local Law No. 173 of 2016 Local Law No. 173 of 2016 Local Law No. 173 of 2016 Local Law No. 182 of 2016 Local Law No. 183 of 2016 Local Law No. 183 of 2016 Local Law No. 185 of 2016 Local Law No. 186 of 2016 Local Law No. 180 of 2016 Local Law No. 180 of 2016 Local Law No. 180 of 2016 Local Law No. 190 of 2016	Local Law No. 59 of 2004
Local Law No. 105 of 2005 Local Law No. 17 of 2006 Local Law No. 23 of 2007 Local Law No. 23 of 2007 Local Law No. 34 of 2007 Local Law No. 67 of 2007 Local Law No. 15 of 2013 Local Law No. 16 of 2013 Local Law No. 40 of 2014 Local Law No. 40 of 2014 Local Law No. 43 of 2014 Local Law No. 63 of 2014 Local Law No. 63 of 2016 Local Law No. 65 of 2016 Local Law No. 166 of 2016 Local Law No. 166 of 2016 Local Law No. 167 of 2016 Local Law No. 171 of 2016 Local Law No. 171 of 2016 Local Law No. 173 of 2016 Local Law No. 173 of 2016 Local Law No. 173 of 2016 Local Law No. 182 of 2016 Local Law No. 183 of 2016 Local Law No. 185 of 2016 Local Law No. 186 of 2016 Local Law No. 186 of 2016 Local Law No. 186 of 2016 Local Law No. 188 of 2016 Local Law No. 188 of 2016 Local Law No. 189 of 2016 Local Law No. 189 of 2016 Local Law No. 189 of 2016 Local Law No. 190 of 2016	Local Law No. 60 of 2004
Local Law No. 17 of 2006 Local Law No. 23 of 2007 Local Law No. 34 of 2007 Local Law No. 34 of 2007 Local Law No. 15 of 2013 Local Law No. 15 of 2013 Local Law No. 16 of 2013 Local Law No. 40 of 2014 Local Law No. 41 of 2014 Local Law No. 43 of 2014 Local Law No. 63 of 2016 Local Law No. 65 of 2016 Local Law No. 166 of 2016 Local Law No. 166 of 2016 Local Law No. 167 of 2016 Local Law No. 168 of 2016 Local Law No. 168 of 2016 Local Law No. 170 of 2016 Local Law No. 171 of 2016 Local Law No. 172 of 2016 Local Law No. 183 of 2016 Local Law No. 185 of 2016 Local Law No. 186 of 2016 Local Law No. 189 of 2016 Local Law No. 189 of 2016 Local Law No. 189 of 2016 Local Law No. 190 of 2016 Local Law No. 191 of 2016 Local Law No. 191 of 2016 Local Law No. 192 of 2016 Local Law No. 192 of 2016 Local Law No. 192 of 2016	
Local Law No. 23 of 2007 Local Law No. 34 of 2007 Local Law No. 15 of 2017 Local Law No. 15 of 2013 Local Law No. 15 of 2013 Local Law No. 16 of 2014 Local Law No. 41 of 2014 Local Law No. 43 of 2014 Local Law No. 63 of 2016 Local Law No. 65 of 2016 Local Law No. 166 of 2016 Local Law No. 166 of 2016 Local Law No. 167 of 2016 Local Law No. 168 of 2016 Local Law No. 169 of 2016 Local Law No. 170 of 2016 Local Law No. 170 of 2016 Local Law No. 171 of 2016 Local Law No. 172 of 2016 Local Law No. 173 of 2016 Local Law No. 183 of 2016 Local Law No. 185 of 2016 Local Law No. 185 of 2016 Local Law No. 186 of 2016 Local Law No. 188 of 2016 Local Law No. 189 of 2016 Local Law No. 189 of 2016 Local Law No. 189 of 2016 Local Law No. 190 of 2016 Local Law No. 191 of 2016 Local Law No. 191 of 2016 Local Law No. 192 of 2016 Local Law No. 192 of 2016 Local Law No. 193 of 2016	
Local Law No. 34 of 2007 Local Law No. 67 of 2007 Local Law No. 15 of 2013 Local Law No. 116 of 2013 Local Law No. 116 of 2014 Local Law No. 41 of 2014 Local Law No. 41 of 2014 Local Law No. 63 of 2016 Local Law No. 65 of 2016 Local Law No. 166 of 2016 Local Law No. 167 of 2016 Local Law No. 170 of 2016 Local Law No. 171 of 2016 Local Law No. 172 of 2016 Local Law No. 183 of 2016 Local Law No. 185 of 2016 Local Law No. 185 of 2016 Local Law No. 186 of 2016 Local Law No. 180 of 2016 Local Law No. 190 of 2016	Local Law No. 17 of 2000
Local Law No. 67 of 2007 Local Law No. 15 of 2013 Local Law No. 116 of 2013 Local Law No. 40 of 2014 Local Law No. 40 of 2014 Local Law No. 43 of 2014 Local Law No. 63 of 2014 Local Law No. 63 of 2014 Local Law No. 63 of 2016 Local Law No. 65 of 2016 Local Law No. 66 of 2016 Local Law No. 166 of 2016 Local Law No. 166 of 2016 Local Law No. 166 of 2016 Local Law No. 167 of 2016 Local Law No. 167 of 2016 Local Law No. 170 of 2016 Local Law No. 171 of 2016 Local Law No. 173 of 2016 Local Law No. 182 of 2016 Local Law No. 182 of 2016 Local Law No. 182 of 2016 Local Law No. 183 of 2016 Local Law No. 186 of 2016 Local Law No. 186 of 2016 Local Law No. 186 of 2016 Local Law No. 188 of 2016 Local Law No. 188 of 2016 Local Law No. 189 of 2016 Local Law No. 189 of 2016 Local Law No. 190 of 2016 Local Law No. 190 of 2016 Local Law No. 191 of 2016 Local Law No. 192 of 2016	
Local Law No. 15 of 2013 Local Law No. 116 of 2013 Local Law No. 40 of 2014 Local Law No. 40 of 2014 Local Law No. 41 of 2014 Local Law No. 43 of 2014 Local Law No. 63 of 2014 Local Law No. 63 of 2014 Local Law No. 63 of 2016 Local Law No. 65 of 2016 Local Law No. 65 of 2016 Local Law No. 166 of 2016 Local Law No. 166 of 2016 Local Law No. 168 of 2016 Local Law No. 169 of 2016 Local Law No. 169 of 2016 Local Law No. 170 of 2016 Local Law No. 170 of 2016 Local Law No. 171 of 2016 Local Law No. 173 of 2016 Local Law No. 173 of 2016 Local Law No. 182 of 2016 Local Law No. 182 of 2016 Local Law No. 185 of 2016 Local Law No. 185 of 2016 Local Law No. 186 of 2016 Local Law No. 186 of 2016 Local Law No. 186 of 2016 Local Law No. 188 of 2016 Local Law No. 189 of 2016 Local Law No. 189 of 2016 Local Law No. 190 of 2016 Local Law No. 190 of 2016 Local Law No. 191 of 2016 Local Law No. 192 of 2016 Local Law No. 192 of 2016 Local Law No. 192 of 2016	
Local Law No. 116 of 2013 Local Law No. 40 of 2014 Local Law No. 41 of 2014 Local Law No. 41 of 2014 Local Law No. 63 of 2014 Local Law No. 63 of 2014 Local Law No. 63 of 2014 Local Law No. 64 of 2016 Local Law No. 65 of 2016 Local Law No. 166 of 2016 Local Law No. 166 of 2016 Local Law No. 167 of 2016 Local Law No. 168 of 2016 Local Law No. 169 of 2016 Local Law No. 169 of 2016 Local Law No. 170 of 2016 Local Law No. 170 of 2016 Local Law No. 170 of 2016 Local Law No. 172 of 2016 Local Law No. 183 of 2016 Local Law No. 183 of 2016 Local Law No. 183 of 2016 Local Law No. 185 of 2016 Local Law No. 185 of 2016 Local Law No. 185 of 2016 Local Law No. 186 of 2016 Local Law No. 189 of 2016 Local Law No. 189 of 2016 Local Law No. 189 of 2016 Local Law No. 190 of 2016 Local Law No. 191 of 2016 Local Law No. 191 of 2016 Local Law No. 192 of 2016 Local Law No. 192 of 2016	Local Law No. 67 of 2007
Local Law No. 40 of 2014 Local Law No. 41 of 2014 Local Law No. 43 of 2014 Local Law No. 63 of 2014 Local Law No. 63 of 2014 Local Law No. 63 of 2014 Local Law No. 62 of 2016 Local Law No. 65 of 2016 Local Law No. 166 of 2016 Local Law No. 167 of 2016 Local Law No. 169 of 2016 Local Law No. 169 of 2016 Local Law No. 170 of 2016 Local Law No. 170 of 2016 Local Law No. 171 of 2016 Local Law No. 172 of 2016 Local Law No. 172 of 2016 Local Law No. 183 of 2016 Local Law No. 183 of 2016 Local Law No. 183 of 2016 Local Law No. 185 of 2016 Local Law No. 185 of 2016 Local Law No. 186 of 2016 Local Law No. 188 of 2016 Local Law No. 189 of 2016 Local Law No. 189 of 2016 Local Law No. 190 of 2016 Local Law No. 191 of 2016 Local Law No. 191 of 2016 Local Law No. 192 of 2016 Local Law No. 192 of 2016	
Local Law No. 41 of 2014 Local Law No. 43 of 2014 Local Law No. 63 of 2014 Local Law No. 61 of 2014 Local Law No. 63 of 2016 Local Law No. 62 of 2016 Local Law No. 65 of 2016 Local Law No. 166 of 2016 Local Law No. 166 of 2016 Local Law No. 167 of 2016 Local Law No. 169 of 2016 Local Law No. 170 of 2016 Local Law No. 170 of 2016 Local Law No. 171 of 2016 Local Law No. 173 of 2016 Local Law No. 173 of 2016 Local Law No. 183 of 2016 Local Law No. 183 of 2016 Local Law No. 183 of 2016 Local Law No. 185 of 2016 Local Law No. 185 of 2016 Local Law No. 186 of 2016 Local Law No. 186 of 2016 Local Law No. 186 of 2016 Local Law No. 187 of 2016 Local Law No. 186 of 2016 Local Law No. 188 of 2016 Local Law No. 189 of 2016 Local Law No. 189 of 2016 Local Law No. 190 of 2016 Local Law No. 191 of 2016 Local Law No. 192 of 2016 Local Law No. 192 of 2016 Local Law No. 192 of 2016	Local Law No. 116 of 2013
Local Law No. 43 of 2014 Local Law No. 61 of 2014 Local Law No. 63 of 2014 Local Law No. 63 of 2016 Local Law No. 62 of 2016 Local Law No. 65 of 2016 Local Law No. 167 of 2016 Local Law No. 167 of 2016 Local Law No. 169 of 2016 Local Law No. 169 of 2016 Local Law No. 170 of 2016 Local Law No. 171 of 2016 Local Law No. 173 of 2016 Local Law No. 173 of 2016 Local Law No. 173 of 2016 Local Law No. 182 of 2016 Local Law No. 183 of 2016 Local Law No. 185 of 2016 Local Law No. 185 of 2016 Local Law No. 186 of 2016 Local Law No. 186 of 2016 Local Law No. 186 of 2016 Local Law No. 188 of 2016 Local Law No. 188 of 2016 Local Law No. 189 of 2016 Local Law No. 190 of 2016 Local Law No. 190 of 2016 Local Law No. 191 of 2016 Local Law No. 192 of 2016 Local Law No. 192 of 2016 Local Law No. 193 of 2016	
Local Law No. $63 \text{ of } 2014$ Local Law No. $62 \text{ of } 2016$ Local Law No. $65 \text{ of } 2016$ Local Law No. $65 \text{ of } 2016$ Local Law No. $166 \text{ of } 2016$ Local Law No. $167 \text{ of } 2016$ Local Law No. $167 \text{ of } 2016$ Local Law No. $169 \text{ of } 2016$ Local Law No. $170 \text{ of } 2016$ Local Law No. $171 \text{ of } 2016$ Local Law No. $172 \text{ of } 2016$ Local Law No. $182 \text{ of } 2016$ Local Law No. $183 \text{ of } 2016$ Local Law No. $183 \text{ of } 2016$ Local Law No. $183 \text{ of } 2016$ Local Law No. $185 \text{ of } 2016$ Local Law No. $185 \text{ of } 2016$ Local Law No. $185 \text{ of } 2016$ Local Law No. $187 \text{ of } 2016$ Local Law No. $187 \text{ of } 2016$ Local Law No. $187 \text{ of } 2016$ Local Law No. $188 \text{ of } 2016$ Local Law No. $189 \text{ of } 2016$ Local Law No. $189 \text{ of } 2016$ Local Law No. $190 \text{ of } 2016$ Local Law No. $191 \text{ of } 2016$ Local Law No. $192 \text{ of } 2016$ Local Law No. $192 \text{ of } 2016$ Local Law No. $193 \text{ of } 2016$	Local Law No. 41 of 2014
Local Law No. $63 \text{ of } 2014$ Local Law No. $62 \text{ of } 2016$ Local Law No. $65 \text{ of } 2016$ Local Law No. $65 \text{ of } 2016$ Local Law No. $166 \text{ of } 2016$ Local Law No. $167 \text{ of } 2016$ Local Law No. $167 \text{ of } 2016$ Local Law No. $169 \text{ of } 2016$ Local Law No. $170 \text{ of } 2016$ Local Law No. $171 \text{ of } 2016$ Local Law No. $172 \text{ of } 2016$ Local Law No. $182 \text{ of } 2016$ Local Law No. $183 \text{ of } 2016$ Local Law No. $183 \text{ of } 2016$ Local Law No. $183 \text{ of } 2016$ Local Law No. $185 \text{ of } 2016$ Local Law No. $185 \text{ of } 2016$ Local Law No. $185 \text{ of } 2016$ Local Law No. $187 \text{ of } 2016$ Local Law No. $187 \text{ of } 2016$ Local Law No. $187 \text{ of } 2016$ Local Law No. $188 \text{ of } 2016$ Local Law No. $189 \text{ of } 2016$ Local Law No. $189 \text{ of } 2016$ Local Law No. $190 \text{ of } 2016$ Local Law No. $191 \text{ of } 2016$ Local Law No. $192 \text{ of } 2016$ Local Law No. $192 \text{ of } 2016$ Local Law No. $193 \text{ of } 2016$	Local Law No. 43 of 2014
Local Law No. $63 \text{ of } 2014$ Local Law No. $62 \text{ of } 2016$ Local Law No. $65 \text{ of } 2016$ Local Law No. $65 \text{ of } 2016$ Local Law No. $166 \text{ of } 2016$ Local Law No. $167 \text{ of } 2016$ Local Law No. $167 \text{ of } 2016$ Local Law No. $169 \text{ of } 2016$ Local Law No. $170 \text{ of } 2016$ Local Law No. $171 \text{ of } 2016$ Local Law No. $172 \text{ of } 2016$ Local Law No. $182 \text{ of } 2016$ Local Law No. $183 \text{ of } 2016$ Local Law No. $183 \text{ of } 2016$ Local Law No. $183 \text{ of } 2016$ Local Law No. $185 \text{ of } 2016$ Local Law No. $185 \text{ of } 2016$ Local Law No. $185 \text{ of } 2016$ Local Law No. $187 \text{ of } 2016$ Local Law No. $187 \text{ of } 2016$ Local Law No. $187 \text{ of } 2016$ Local Law No. $188 \text{ of } 2016$ Local Law No. $189 \text{ of } 2016$ Local Law No. $189 \text{ of } 2016$ Local Law No. $190 \text{ of } 2016$ Local Law No. $191 \text{ of } 2016$ Local Law No. $192 \text{ of } 2016$ Local Law No. $192 \text{ of } 2016$ Local Law No. $193 \text{ of } 2016$	Local Law No. 61 of 2014
Local Law No. 62 of 2016 Local Law No. 64 of 2016 Local Law No. 65 of 2016 Local Law No. 166 of 2016 Local Law No. 166 of 2016 Local Law No. 167 of 2016 Local Law No. 169 of 2016 Local Law No. 170 of 2016 Local Law No. 171 of 2016 Local Law No. 172 of 2016 Local Law No. 173 of 2016 Local Law No. 183 of 2016 Local Law No. 183 of 2016 Local Law No. 183 of 2016 Local Law No. 185 of 2016 Local Law No. 185 of 2016 Local Law No. 185 of 2016 Local Law No. 186 of 2016 Local Law No. 187 of 2016 Local Law No. 187 of 2016 Local Law No. 187 of 2016 Local Law No. 189 of 2016 Local Law No. 189 of 2016 Local Law No. 190 of 2016 Local Law No. 190 of 2016 Local Law No. 192 of 2016 Local Law No. 192 of 2016 Local Law No. 193 of 2016	Local Law No. 63 of 2014
Local Law No. $65 \text{ of } 2016$ Local Law No. $166 \text{ of } 2016$ Local Law No. $167 \text{ of } 2016$ Local Law No. $169 \text{ of } 2016$ Local Law No. $169 \text{ of } 2016$ Local Law No. $170 \text{ of } 2016$ Local Law No. $170 \text{ of } 2016$ Local Law No. $172 \text{ of } 2016$ Local Law No. $173 \text{ of } 2016$ Local Law No. $182 \text{ of } 2016$ Local Law No. $183 \text{ of } 2016$ Local Law No. $183 \text{ of } 2016$ Local Law No. $185 \text{ of } 2016$ Local Law No. $187 \text{ of } 2016$ Local Law No. $187 \text{ of } 2016$ Local Law No. $189 \text{ of } 2016$ Local Law No. $189 \text{ of } 2016$ Local Law No. $190 \text{ of } 2016$ Local Law No. $191 \text{ of } 2016$ Local Law No. $192 \text{ of } 2016$ Local Law No. $192 \text{ of } 2016$ Local Law No. $193 \text{ of } 2016$	Local Law No 62 of 2016
Local Law No. $65 \text{ of } 2016$ Local Law No. $166 \text{ of } 2016$ Local Law No. $167 \text{ of } 2016$ Local Law No. $169 \text{ of } 2016$ Local Law No. $169 \text{ of } 2016$ Local Law No. $170 \text{ of } 2016$ Local Law No. $170 \text{ of } 2016$ Local Law No. $172 \text{ of } 2016$ Local Law No. $173 \text{ of } 2016$ Local Law No. $182 \text{ of } 2016$ Local Law No. $183 \text{ of } 2016$ Local Law No. $183 \text{ of } 2016$ Local Law No. $185 \text{ of } 2016$ Local Law No. $187 \text{ of } 2016$ Local Law No. $187 \text{ of } 2016$ Local Law No. $189 \text{ of } 2016$ Local Law No. $189 \text{ of } 2016$ Local Law No. $190 \text{ of } 2016$ Local Law No. $191 \text{ of } 2016$ Local Law No. $192 \text{ of } 2016$ Local Law No. $192 \text{ of } 2016$ Local Law No. $193 \text{ of } 2016$	Local Law No. 64 of 2016
Local Law No. 166 of 2016 Local Law No. 167 of 2016 Local Law No. 168 of 2016 Local Law No. 169 of 2016 Local Law No. 170 of 2016 Local Law No. 170 of 2016 Local Law No. 171 of 2016 Local Law No. 173 of 2016 Local Law No. 182 of 2016 Local Law No. 183 of 2016 Local Law No. 184 of 2016 Local Law No. 185 of 2016 Local Law No. 185 of 2016 Local Law No. 186 of 2016 Local Law No. 187 of 2016 Local Law No. 187 of 2016 Local Law No. 189 of 2016 Local Law No. 190 of 2016 Local Law No. 191 of 2016 Local Law No. 192 of 2016 Local Law No. 193 of 2016	Local Law No. 65 of 2016
Local Law No. 167 of 2016 Local Law No. 168 of 2016 Local Law No. 169 of 2016 Local Law No. 170 of 2016 Local Law No. 171 of 2016 Local Law No. 172 of 2016 Local Law No. 172 of 2016 Local Law No. 183 of 2016 Local Law No. 183 of 2016 Local Law No. 183 of 2016 Local Law No. 185 of 2016 Local Law No. 185 of 2016 Local Law No. 186 of 2016 Local Law No. 186 of 2016 Local Law No. 186 of 2016 Local Law No. 188 of 2016 Local Law No. 189 of 2016 Local Law No. 189 of 2016 Local Law No. 189 of 2016 Local Law No. 190 of 2016 Local Law No. 191 of 2016 Local Law No. 192 of 2016 Local Law No. 193 of 2016	Local Law No. 166 of 2016
Local Law No. 168 of 2016 Local Law No. 169 of 2016 Local Law No. 170 of 2016 Local Law No. 171 of 2016 Local Law No. 172 of 2016 Local Law No. 173 of 2016 Local Law No. 183 of 2016 Local Law No. 183 of 2016 Local Law No. 185 of 2016 Local Law No. 185 of 2016 Local Law No. 186 of 2016 Local Law No. 186 of 2016 Local Law No. 188 of 2016 Local Law No. 188 of 2016 Local Law No. 189 of 2016 Local Law No. 189 of 2016 Local Law No. 190 of 2016 Local Law No. 190 of 2016 Local Law No. 191 of 2016 Local Law No. 192 of 2016 Local Law No. 193 of 2016	Local Law No. 167 of 2016
Local Law No. 169 of 2016 Local Law No. 170 of 2016 Local Law No. 171 of 2016 Local Law No. 172 of 2016 Local Law No. 173 of 2016 Local Law No. 182 of 2016 Local Law No. 183 of 2016 Local Law No. 184 of 2016 Local Law No. 185 of 2016 Local Law No. 186 of 2016 Local Law No. 188 of 2016 Local Law No. 188 of 2016 Local Law No. 189 of 2016 Local Law No. 189 of 2016 Local Law No. 190 of 2016 Local Law No. 190 of 2016 Local Law No. 191 of 2016 Local Law No. 192 of 2016 Local Law No. 193 of 2016	Local Law No. $167 \text{ of } 2010$
Local Law No. 170 of 2016 Local Law No. 171 of 2016 Local Law No. 172 of 2016 Local Law No. 173 of 2016 Local Law No. 182 of 2016 Local Law No. 183 of 2016 Local Law No. 184 of 2016 Local Law No. 186 of 2016 Local Law No. 186 of 2016 Local Law No. 187 of 2016 Local Law No. 188 of 2016 Local Law No. 189 of 2016 Local Law No. 189 of 2016 Local Law No. 189 of 2016 Local Law No. 190 of 2016 Local Law No. 191 of 2016 Local Law No. 192 of 2016 Local Law No. 192 of 2016 Local Law No. 193 of 2016	Local Law No. 100 of 2010
Local Law No. 171 of 2016 Local Law No. 172 of 2016 Local Law No. 173 of 2016 Local Law No. 182 of 2016 Local Law No. 183 of 2016 Local Law No. 183 of 2016 Local Law No. 186 of 2016 Local Law No. 187 of 2016 Local Law No. 187 of 2016 Local Law No. 189 of 2016 Local Law No. 189 of 2016 Local Law No. 189 of 2016 Local Law No. 190 of 2016 Local Law No. 191 of 2016 Local Law No. 192 of 2016 Local Law No. 192 of 2016 Local Law No. 193 of 2016	Local Law No. 169 01 2016
Local Law No. 173 of 2016 Local Law No. 182 of 2016 Local Law No. 183 of 2016 Local Law No. 184 of 2016 Local Law No. 185 of 2016 Local Law No. 185 of 2016 Local Law No. 188 of 2016 Local Law No. 188 of 2016 Local Law No. 189 of 2016 Local Law No. 190 of 2016 Local Law No. 191 of 2016 Local Law No. 192 of 2016 Local Law No. 192 of 2016 Local Law No. 193 of 2016	Local Law No. 170 of 2016
Local Law No. 173 of 2016 Local Law No. 182 of 2016 Local Law No. 183 of 2016 Local Law No. 184 of 2016 Local Law No. 185 of 2016 Local Law No. 185 of 2016 Local Law No. 188 of 2016 Local Law No. 188 of 2016 Local Law No. 189 of 2016 Local Law No. 190 of 2016 Local Law No. 191 of 2016 Local Law No. 192 of 2016 Local Law No. 192 of 2016 Local Law No. 193 of 2016	Local Law No. 171 of 2016
Local Law No. 182 of 2016 Local Law No. 183 of 2016 Local Law No. 183 of 2016 Local Law No. 185 of 2016 Local Law No. 185 of 2016 Local Law No. 186 of 2016 Local Law No. 187 of 2016 Local Law No. 189 of 2016 Local Law No. 189 of 2016 Local Law No. 190 of 2016 Local Law No. 191 of 2016 Local Law No. 192 of 2016 Local Law No. 193 of 2016	Local Law No. 172 of 2016
Local Law No. 183 of 2016 Local Law No. 184 of 2016 Local Law No. 185 of 2016 Local Law No. 186 of 2016 Local Law No. 187 of 2016 Local Law No. 188 of 2016 Local Law No. 189 of 2016 Local Law No. 190 of 2016 Local Law No. 191 of 2016 Local Law No. 192 of 2016 Local Law No. 193 of 2016	
Local Law No. 184 of 2016 Local Law No. 185 of 2016 Local Law No. 186 of 2016 Local Law No. 187 of 2016 Local Law No. 188 of 2016 Local Law No. 189 of 2016 Local Law No. 190 of 2016 Local Law No. 191 of 2016 Local Law No. 192 of 2016 Local Law No. 193 of 2016	Local Law No. 182 of 2016
Local Law No. 185 of 2016 Local Law No. 186 of 2016 Local Law No. 187 of 2016 Local Law No. 188 of 2016 Local Law No. 188 of 2016 Local Law No. 190 of 2016 Local Law No. 191 of 2016 Local Law No. 192 of 2016 Local Law No. 193 of 2016	
Local Law No. 186 of 2016 Local Law No. 187 of 2016 Local Law No. 188 of 2016 Local Law No. 189 of 2016 Local Law No. 190 of 2016 Local Law No. 191 of 2016 Local Law No. 192 of 2016 Local Law No. 193 of 2016	
Local Law No. 187 of 2016 Local Law No. 188 of 2016 Local Law No. 189 of 2016 Local Law No. 190 of 2016 Local Law No. 191 of 2016 Local Law No. 192 of 2016 Local Law No. 193 of 2016	Local Law No. 185 of 2016
Local Law No. 188 of 2016 Local Law No. 189 of 2016 Local Law No. 190 of 2016 Local Law No. 191 of 2016 Local Law No. 192 of 2016 Local Law No. 193 of 2016	Local Law No. 186 of 2016
Local Law No. 188 of 2016 Local Law No. 189 of 2016 Local Law No. 190 of 2016 Local Law No. 191 of 2016 Local Law No. 192 of 2016 Local Law No. 193 of 2016	Local Law No. 187 of 2016
Local Law No. 189 of 2016 Local Law No. 190 of 2016 Local Law No. 191 of 2016 Local Law No. 192 of 2016 Local Law No. 193 of 2016	Local Law No. 188 of 2016
Local Law No. 190 of 2016 Local Law No. 191 of 2016 Local Law No. 192 of 2016 Local Law No. 193 of 2016	Local Law No. 189 of 2016
Local Law No. 191 of 2016 Local Law No. 192 of 2016 Local Law No. 193 of 2016	Local Law No. 190 of 2016
Local Law No. 192 of 2016 Local Law No. 193 of 2016	
Local Law No. 193 of 2016	Local Law No. 192 of 2016
Local Law No. 194 of 2016	Local Law No. 192 of 2010
Local Law 110, 134 01 2010	Local Law No. 197 of 2016
	Local Law 110, 104 01 2010

New York City Charter, Chapters 46, 49 New York State Election Law Voting Rights Act (42 U.S.C.A. § 1973, et seq.)

(7) Provide a description of the types of individuals and entities likely to be subject to the proposed rule.

Under applicable law, many of the rules issued by the Board apply to all candidates for the offices of Mayor, Public Advocate, Comptroller, Borough President, and City Council member, whether or not they participate in the Campaign Finance Program. Further, the Board is authorized to issue rules to implement the regulation of inauguration and transition donations and expenditures that apply to every candidate elected to each such office.

In addition, certain independent spenders must report information regarding their expenditures, and the sources of their funds, to the Board.

Provide the approximate schedule for adopting the (8)proposed rules.

To be determined.

(9) Agency Contact for Rulemaking:

Hillary Weisman General Counsel for Legal Affairs New York City Campaign Finance Board (212) 409-1800

• a26

FINANCE

■ NOTICE

NOTICE OF RULE MAKING

Pursuant to the power vested in me as Commissioner of Finance by New York City Charter Code Sections 26-045, 26-509 and 26-605 and Sections 1043 and 1504 of the New York City Charter, I hereby promulgate the rule permitting the New York City Department of Finance to require additional information from a lessor of a vehicle when the company that owns the vehicle enrolls or renews their enrollment in the Parking Violations Bureau Car Rental Program.

This rule was published in the proposed form on February 23, 2017. A hearing for public comment was held on March 27, 2017.

S/S_____

Jacques Jiha, Commissioner of Finance

STATEMENT OF BASIS AND PURPOSE

The Department's Car Rental Program is a voluntary program that was established to assist vehicle rental companies manage parking summonses issued to vehicles registered in the program.

Currently, the Car Rental Program allows a lessor to enroll a vehicle with the Department in order to transfer the liability for the fines and penalties incurred from parking summonses to the lessee. Collection and enforcement issues may arise, however, when a vehicle owner leases the vehicle after incurring a large amount of parking summons debt. The lessor should be responsible for payment of this debt. However, because State law prohibits judgment creditors from interfering with the rights of a lessee, enforcements efforts, like towing or booting a vehicle, for example, are not possible.

The Department is expanding the information that it may require from a lessor of a vehicle when the company that owns the vehicle enrolls or renews their enrollment in the Car Rental Program. The additional information collected from lessors will assist the Department in collecting unpaid parking summons judgment debt incurred by lessors enrolled in the Car Rental Program.

Specifically, the Department will add:

• the lessor's legal name and address at which it does business;

• a statement from the lessor indicating whether and how the lessor will inform the vehicle lessee that the lessee received a Notice of Violation (summons), including whether the lessor plans to collect fines and penalties originating from a Notice of Violation from the lessee; and,

• the lessor's bank and credit information.

The Department's authority for this rule is found in Section 237 of the New York State Vehicle and Traffic Law, Section 19-203 of the Administrative Code of the City of New York, and Sections 1043 and 1504 of the New York City Charter.

New material underlined.

[Deleted material is in brackets.].

"Shall" and "must" denote mandatory requirements and may be used interchangeably in the rules of this department, unless otherwise specified or unless the context clearly indicates otherwise.

Amendment to Rule Relating to Parking Violations

Section 1. Paragraph (2) of subdivision (b) of Section 39-11 of Title 19 of the Rules of the City of New York is amended to read as follows:

- (2) A lessor may register a vehicle with the Bureau by filing with the Bureau the following information:
 - (i) Plate number
 - (ii) Plate type
 - (iii) State of registration. Where more than one party meets the definition of the term "Lessor" set forth in § 39-01 of this chapter, then each such party is required to coregister. Such co-registrants may designate one of them for the service of notices given by the Bureau or elect to receive each notice separately[.]
 - (iv) Lessor's legal name and the address at which it does business
 - (v) A statement from the lessor indicating whether and how it will inform the lessee of the lessee incurring a parking violation once the lessor is notified by the Department of the issuance of the parking violation. Such statement should indicate whether the lessor plans to collect parking violation amounts from the lessee

• a26

(vi) Such bank and credit information of the lessor as required by the Bureau.

COMPTROLLER

■ NOTICE

NOTICE OF ADVANCE PAYMENT OF AWARDS PURSUANT TO THE STATUTES IN SUCH cases made and provided, notice is hereby given that the Comptroller of the City of New York, will be ready to pay, at 1 Centre Street, Room 629, New York, NY 10007, on 7/21/2017 to the person or persons legally entitled an amount as certified to the Comptroller by the Corporation Counsel on damage parcels, as follows:

Block	Lot
11514	18
11555	37
11559	23
11532	14
11515	3
11531	12
11516	230
11530	2
11545	1
	$11514 \\ 11555 \\ 11559 \\ 11532 \\ 11515 \\ 11531 \\ 11516 \\ 11530$

Acquired in the proceeding entitled: PITKIN AVENUE CROSS BAY BOULEVARD TO 97^{TH} STREET subject to any liens and encumbrances of record on such property. The amount advanced shall cease to bear interest on the specified date above.

Scott M. Stringer
Comptroller

a24-m5

NOTICE OF ADVANCE PAYMENT OF AWARDS PURSUANT TO THE STATUTES IN SUCH cases made and provided, notice is hereby given that the Comptroller of the City of New York, will be ready to pay, at 1 Centre Street, Room 629, New York, NY 10007, on 7/16/2017 to the person or persons legally entitled an amount as certified to the Comptroller by the Corporation Counsel on damage parcels, as follows:

Damage <u>Parcel No.</u>	Block	Lot
31 41 118 344	$11513 \\ 11513 \\ 11515 \\ 11554$	$45 \\ 33 \\ 24 \\ 11$

Acquired in the proceeding entitled: PITKIN AVENUE CROSS BAY BOULEVARD TO 97^{TH} STREET subject to any liens and encumbrances of record on such property. The amount advanced shall cease to bear interest on the specified date above.

Scott M. Stringer
Comptroller
01 (

a21-m4

NOTICE OF ADVANCE PAYMENT OF AWARDS PURSUANT TO THE STATUTES IN SUCH cases made and provided, notice is hereby given that the Comptroller of the City of New York, will be ready to pay, at 1 Centre Street, Room 629, New York, NY 10007, on 7/17/2017 to the person or persons legally entitled an amount as certified to the Comptroller by the Corporation Counsel on damage parcels, as follows:

Parcel No.	Block	Lot
43 186	$11513 \\ 11530$	30 49
51	11513	22
171 15	$11529 \\ 11512$	$\begin{array}{c} 22 \\ 16 \end{array}$
242	11531	21

373 75 167	11555 11514 11529	65 34 18
19	11512	21
386	11555	35
378	11555	4

Acquired in the proceeding entitled: PITKIN AVENUE CROSS BAY BOULEVARD TO $97^{\rm TH}$ STREET subject to any liens and encumbrances of record on such property. The amount advanced shall cease to bear interest on the specified date above.

Scott M. Stringer Comptroller

a20-m3

NOTICE OF ADVANCE PAYMENT OF AWARDS PURSUANT TO THE STATUTES IN SUCH cases made and provided, notice is hereby given that the Comptroller of the City of New York, will be ready to pay, at 1 Centre Street, Room 629, New York, NY 10007, on 7/16//2017 to the person or persons legally entitled an amount as certified to the Comptroller by the Corporation Counsel on damage parcels, as follows:

Damage <u>Parcel No.</u>	Block	Lot	
152	11519	123	
176	11530	38	
404	11559	15	
288	11533	42	
410	11559	25	
91	11514	17	
81	11514	27	
237	11531	15	
201	11530	14	

Acquired in the proceeding entitled: PITKIN AVENUE CROSS BAY BOULEVARD TO 97TH STREET subject to any liens and encumbrances of record on such property. The amount advanced shall cease to bear interest on the specified date above.

Scott M. Stringer Comptroller

a19-m2

NOTICE OF ADVANCE PAYMENT OF AWARDS PURSUANT TO THE STATUTES IN SUCH cases made and provided, notice is hereby given that the Comptroller of the City of New York, will be ready to pay, at 1 Centre Street, Room 629, New York, NY 10007, on 7/23/2017 to the person or persons legally entitled an amount as certified to the Comptroller by the Corporation Counsel on damage parcels, as follows:

Damage <u>Parcel No.</u>	<u>Block</u>	Lot
98	11515	4
109	11515	37
194	11530	6
12	11512	13
30	11513	46
192	11530	4
405	11559	16
376	11555	1

Acquired in the proceeding entitled: PITKIN AVENUE CROSS BAY BOULEVARD TO $97^{\rm TH}$ STREET subject to any liens and encumbrances of record on such property. The amount advanced shall cease to bear interest on the specified date above.

Scott M. Stringer Comptroller

🕶 a26-m9

ъ

NOTICE OF ADVANCE PAYMENT OF AWARDS PURSUANT TO THE STATUTES IN SUCH cases made and provided, notice is hereby given that the Comptroller of the City of New York, will be ready to pay, at 1 Centre Street, Room 629, New York, NY 10007, on 7/14/2017 to the person or persons legally entitled an amount as certified to the Comptroller by the Corporation Counsel on damage parcels, as follows:

Damage <u>Parcel No.</u>	Block	Lot
124	11516	200
11	11512	12
28	11513	48
20	11512	22
368	11555	59
149	11519	126
170	11529	21
416	11561	18

Acquired in the proceeding entitled: PITKIN AVENUE CROSS BAY BOULEVARD TO 97^{TH} STREET subject to any liens and encumbrances of record on such property. The amount advanced shall cease to bear interest on the specified date above.

Scott M. Stringer Comptroller

a17-28

NOTICE OF ADVANCE PAYMENT OF AWARDS PURSUANT TO THE STATUTES IN SUCH cases made and provided, notice is hereby given that the Comptroller of the City of New York, will be ready to pay, at 1 Centre Street, Room 629, New York, NY 10007, on 7/11/2017 to the person or persons legally entitled an amount as certified to the Comptroller by the Corporation Counsel on damage parcels, as follows:

Damage <u>Parcel No.</u>	Block	Lot
150	11519	125
125	11516	240
163	11529	14
166	11529	17
100	11515	49
80	11514	28
88	11514	20
238	11531	16
27	11513	49
7	11512	8

Acquired in the proceeding entitled: PITKIN AVENUE CROSS BAY BOULEVARD TO 97^{TH} STREET subject to any liens and encumbrances of record on such property. The amount advanced shall cease to bear interest on the specified date above.

Scott M. Stringer Comptroller

a14-27

NOTICE OF ADVANCE PAYMENT OF AWARDS PURSUANT TO THE STATUTES IN SUCH cases made and provided, notice is hereby

given that the Comptroller of the City of New York, will be ready to pay, at 1 Centre Street, Room 629, New York, NY 10007, on 7/22/2017 to the person or persons legally entitled an amount as certified to the Comptroller by the Corporation Counsel on damage parcels, as follows:

Damage <u>Parcel No.</u>	Block	Lot
245	11531	24
55	11513	18
180	11530	43
396	11559	50
60	11513	11
56	11513	17

Acquired in the proceeding entitled: PITKIN AVENUE CROSS BAY BOULEVARD TO 97^{TH} STREET subject to any liens and encumbrances of record on such property. The amount advanced shall cease to bear interest on the specified date above.

Scott M. Stringer Comptroller

a25-m8

THE CITY RECORD

MAYOR'S OFFICE OF CONTRACT SERVICES

■ NOTICE

Notice of Intent to Extend Contract(s) Not Included in FY 2017 Annual Contracting Plan and Schedule

NOTICE IS HEREBY GIVEN that the Mayor will be entering into the following extension(s) of (a) contract(s) not included in the FY 2017 Annual Contracting Plan and Schedule that is published pursuant to New York City Charter § 312(a):

Agency: HPD FMS Contract #: 20171401269

Vendor: Edgemere Consulting Corp. Description of services: Consulting Services for Section 8 Award method of original contract: Renewal of Contract FMS Contract type: Consulting Services End date of original contract: 6/30/2017

Method of renewal/extension the agency intends to utilize: Extension New start date of the proposed renewed/extended contract: 7/1/2017 New end date of the proposed renewed/extended contract: 6/30/2018 Modifications sought to the nature of services performed under the contract: None

Reason(s) the agency intends to renew/extend the contract: To continue with existing services

Personnel in substantially similar titles within agency: None Headcount of personnel in substantially similar titles within agency: 0

CHANGES IN PERSONNEL

ADMIN FOR CHILDREN'S SVCS FOR PERIOD ENDING 04/07/17

			TITLE	K FERIOD ENDIN	G 04/07/17			
NAME			NUM	SALARY	ACTION	PROV	EFF DATE	AGENCY
BARCENE	EILEEN	J	56057	\$53559.0000	RESIGNED	YES	03/12/17	067
BEDNAR	GENAI	R	12627	\$73389.0000	APPOINTED	YES	11/20/16	067
BHANOTE	ANIL	к	82991	\$122358.0000	INCREASE	YES	03/26/17	067
BOURNE	CHRISIDA	С	52367	\$62734.0000	DECREASE	YES	10/30/16	067
BOURNE	CHRISIDA		52366	\$54720.0000	APPOINTED	NO	10/30/16	067
BOYD JR.	JAMES	E	91212	\$42095.0000	RESIGNED	NO	02/20/17	067
BROWN	KATRINA		52369	\$40852.0000	RESIGNED	YES	10/02/05	067
BURNETTE	RENARTA	0	52366	\$54720.0000	APPOINTED	NO	01/22/17	067
CAESAR	JANET	F	52367	\$62734.0000	INCREASE	YES	02/26/17	067
CAESAR	JANET	F	52366	\$54720.0000	APPOINTED	NO	02/26/17	067
CAMPBELL	ADARIA		52366	\$51315.0000	RESIGNED	NO	03/19/17	067
CARRION	GLADYS		94518	\$226366.0000	RETIRED	YES	02/02/17	067
CHAKRAVERTY	DEMURE	А	50960	\$79271.0000	APPOINTED	YES	03/19/17	067
CHEUNG	CARY		12626	\$48227.0000	TRANSFER	NO	04/09/07	067
CHUI	MICHELE		30087	\$66326.0000	APPOINTED	YES	03/19/17	067
COLELLA	JOSEPH		70810	\$45376.0000	RESIGNED	NO	03/22/17	067
CUCCHIARO	ALEXANDR	Е	52367	\$62734.0000	DECREASE	YES	01/22/17	067
DI LORENZO	KIMBERLY	-	30087	\$76275.0000	RESIGNED	YES	03/10/17	067
DOBSON	JUDINE	А	95600	\$89640.0000	INCREASE	YES	03/12/17	067
DOMINGUEZ DAVIL		J	52366	\$47250.0000	RESIGNED	NO	03/28/17	067
EHIMARE	BIDEMI	Е	52367	\$62734.0000	INCREASE	YES	02/26/17	067
EHIMARE	BIDEMI	Е	52366	\$54720.0000	APPOINTED	NO	02/26/17	067
ERAZO	CAMILLE		52366	\$47250.0000	RESIGNED	NO	03/19/17	067
EVEILLARD	MICKELAN		30087	\$85029.0000	INCREASE	YES	03/26/17	067
FAGBEMI	ZACCHEAS	А	52304	\$38996.0000	RETIRED	NO	09/15/15	067
GELDARD	ANGELA		52366	\$47250.0000	RESIGNED	NO	03/19/17	067
GOLDSMITH	ALISON	в	30087	\$76275.0000	RESIGNED	YES	03/29/17	067
GOMDAH	ADAM	Y	52366	\$54720.0000	APPOINTED	NO	03/19/17	067
GONZALEZ	MICHAEL	F	13631	\$81985.0000	APPOINTED	YES	03/26/17	067
GONZALEZ	STEPHANI	Ρ	52366	\$47250.0000	RESIGNED	NO	03/19/17	067
GORDON	SHACORA		5245A	\$39777.0000	RESIGNED	NO	03/19/17	067
HARRIS	JULIE-AN	W	10056	\$82924.0000	INCREASE	YES	01/15/17	067
HARRIS	JULIE-AN	W	52408	\$81930.0000	APPOINTED	NO	01/15/17	067
HAWKINS	JAMES	м	10050	\$93578.0000	RETIRED	YES	06/16/15	067
HAWKINS	JAMES	м	13631	\$62601.0000	RETIRED	NO	06/16/15	067
HOLLEY	TARNESHA		52367	\$80146.0000	INCREASE	YES	02/19/17	067
HOLLEY	TARNESHA		52366	\$54720.0000	APPOINTED	NO	02/19/17	067
HOPKINS	TY	G	10016	\$70000.0000	RESIGNED	YES	01/19/17	067
JAHBATEH	MARTU	F	52366	\$54720.0000	RESIGNED	NO	03/26/17	067
JONES	MARC	D	91212	\$37200.0000	APPOINTED	NO	03/19/17	067
KANE	MICHAEL	s	30087	\$76275.0000	INCREASE	YES	03/26/17	067
KHAN	NOVAID	z	13620	\$43881.0000	APPOINTED	NO	01/08/17	067
KONG	CINTHIA	J	1002A	\$67891.0000	INCREASE	NO	01/08/17	067
KUNG	RAYMOND		12626	\$55913.0000	TRANSFER	NO	01/29/17	067
LIVINGSTON	MISS	F	52366	\$47250.0000	RESIGNED	NO	03/19/17	067
LOREK	GRAZYNA	A	52367	\$80146.0000	INCREASE	YES	01/08/17	067
LOREK	GRAZYNA	A	52366	\$54720.0000	APPOINTED	NO	01/08/17	067
MALARCHER	NICOLE	D	12626	\$58099.0000	RESIGNED	NO	03/18/17	067
MANSWELL	KESHA	А	52366	\$54720.0000	RESIGNED	NO	03/26/17	067
MARTIN	KIMBERLY	A	52366	\$54720.0000	RESIGNED	NO	03/26/17	067
MENEZES	ALEXANDR		30087	\$58716.0000	INCREASE	YES	03/26/17	067

				DMIN FOR CHILD				
				R PERIOD ENDIN	G 04/07/17			
			TITLE					
NAME			NUM	SALARY	ACTION		EFF DATE	AGENCY
MOLINOFF	MORGAN	A	30087	\$67523.0000	INCREASE	YES	03/26/17	067
MOSELEY JONES		С	40562	\$64438.0000	APPOINTED	YES	05/01/16	067
O'CONNOR	JENNIFER	М	52366	\$54720.0000	APPOINTED	NO	03/05/17	067
PAYNE	JACQUELI	R	52367	\$80146.0000	INCREASE	YES	12/25/16	067
PAYNE	JACQUELI	R	52366	\$54720.0000	APPOINTED	NO	12/25/16	067
PIERRE	RACHELLE		52366	\$54720.0000	APPOINTED	NO	01/29/17	067
RIECK	JILL	A	52370	\$75520.0000	APPOINTED	YES	03/26/17	067
RIVERA	VANESSA		52366	\$54720.0000	APPOINTED	NO	12/25/16	067
RODRIGUEZ	ANNA	Ρ	52366	\$54720.0000	APPOINTED	NO	03/19/17	067
ROWLEY	FLOLETTE	J	52369	\$51963.0000	RETIRED	NO	03/17/17	067
SAVCHIK	IRINA		52367	\$62734.0000	INCREASE	YES	03/26/17	067
SAVCHIK	IRINA		52366	\$54720.0000	APPOINTED	NO	03/26/17	067
SCOTT	TAMIKO		52367	\$62734.0000	INCREASE	YES	03/12/17	067
SCOTT	TAMIKO		52366	\$54764.0000	APPOINTED	NO	03/12/17	067
SHAPIRO	JUDITH		30080	\$40264.0000	DECEASED	NO	03/30/17	067
SOLORZANO	VALMORE	J	20246	\$50784.0000	APPOINTED	NO	03/12/17	067
SPRINGER	CHERYL	Е	52366	\$58593.0000	APPOINTED	NO	12/11/16	067
TAYLOR	SOPHONIE		10056	\$85397.0000	INCREASE	YES	03/05/17	067
TAYLOR	SOPHONIE		52416	\$79071.0000	APPOINTED	NO	03/05/17	067
THOMAS	TAMEKKA	N	56058	\$60000.0000	INCREASE	YES	03/19/17	067
THOMPSON	HOPE		52366	\$58572.0000	APPOINTED	NO	10/02/16	067
URIGUEN	NORMA	Ι	10056	\$105000.0000	APPOINTED	YES	03/26/17	067
UZOCHUKWU	ELEAZER	С	52367	\$80146.0000	INCREASE	YES	01/08/17	067
UZOCHUKWU	ELEAZER	С	52366	\$54744.0000	APPOINTED	NO	01/08/17	067
VARUGHESE	GINI	Е	30087	\$66326.0000	INCREASE	YES	03/26/17	067
VEGA-WATLER	PAMELA		52408	\$67980.0000	RESIGNED	YES	03/29/17	067
WILLIAMS	ANGELA	С	10056	\$105490.0000	INCREASE	YES	03/05/17	067
WILLIAMS	LAKEISHA	L	95600	\$89640.0000	INCREASE	YES	03/26/17	067
WOODS	PORTIA		52367	\$62734.0000	INCREASE	YES	02/26/17	067
WOODS	PORTIA		52366	\$54720.0000	APPOINTED	NO	02/26/17	067
WRIGHT	SHERRI	V	52367	\$80146.0000	INCREASE	YES	01/29/17	067
WRIGHT	SHERRI	V	52366	\$54720.0000	APPOINTED	NO	01/29/17	067
YONKO	MANNY		10056	\$82620.0000	APPOINTED	YES	03/19/17	067
ZEIGLER	MELISSA	A	30087	\$85029.0000	INCREASE	YES	02/12/17	067
				- /				

ADMIN FOR CHILDREN'S SVCS

HRA/DEPT OF SOCIAL SERVICES FOR PERIOD ENDING 04/07/17

			TITLE					
NAME			NUM	SALARY	ACTION	PROV	EFF DATE	AGENCY
ADEDAPO	OLAITAN	М	52314	\$45422.0000	DECEASED	NO	03/22/17	069
ALBANESE	DARREN	М	10056	\$100296.0000	RESIGNED	YES	03/19/17	069
ALBERT	DAVID	J	12626	\$57590.0000	APPOINTED	NO	12/11/16	069
AMAZAN	TANYA	I	52314	\$45378.0000	INCREASE	NO	03/19/17	069
AMAZAN	TANYA	I	10104	\$40411.0000	APPOINTED	NO	03/19/17	069
APONTE	ABRAHAM	0	52314	\$55527.0000	PROMOTED	NO	03/19/17	069
AROWOLO	EMILY	A	52316	\$55527.0000	PROMOTED	NO	03/19/17	069
AYE	AUNG	z	56057	\$41036.0000	RESIGNED	YES	03/19/17	069
BAEZ	TABITHA	J	31113	\$54681.0000	INCREASE	NO	03/26/17	069
BEGUM	RAHIMA		52316	\$65080.0000	INCREASE	NO	03/26/17	069
BELLUCCI	LOUIS	J	92005	\$349.1600	RESIGNED	NO	03/15/17	069
BENNETT	JOCELYN		56058	\$65000.0000	APPOINTED	YES	03/26/17	069
BETANCES	DAHIANA	R	52316	\$55527.0000	PROMOTED	NO	03/19/17	069
BOBADILLA	KATHERIN		56057	\$52788.0000	APPOINTED	YES	03/19/17	069
BONICA	WILLERMI		52316	\$55527.0000	PROMOTED	NO	03/19/17	069
BONILLA	GRACE		10026	\$135000.0000	RESIGNED	YES	01/01/15	069
BOODANIAN	BEDROS	L	10026	\$170106.0000	APPOINTED	NO	03/12/17	069
BRAGGS	JOSHUA	м	70810	\$32435.0000	APPOINTED	NO	03/19/17	069
BRITT	DARRELL		13621	\$65806.0000	INCREASE	YES	03/05/17	069
BUSSA	RUTH	Е	51110	\$54745.0000	RESIGNED	YES	01/29/17	069
CABALLERO	MICHAEL	D	13621	\$66162.0000	RETIRED	NO	03/22/17	069
CARRINGTON	WANDA	D	70817	\$58014.0000	INCREASE	NO	03/12/17	069
CHANEY	ROBERT	s	56057	\$52788.0000	APPOINTED	YES	03/19/17	069
CHUNG	STEVEN		56056	\$34840.0000	APPOINTED	YES	03/19/17	069
COXSON	JUNE	L	1002A	\$77796.0000	PROMOTED	NO	02/25/17	069
CROWDER	RHAUMEL	-	10104	\$35140.0000	APPOINTED	NO	03/19/17	069
DEJESUS-ZULLO	SANDY		56057	\$52788.0000	APPOINTED	YES	03/19/17	069
DIAZ	CHERYLL		52316	\$55527.0000	DISMISSED	YES	03/21/17	069
DIAZ	CHERYLL		52314	\$41101.0000	DISMISSED	NO	03/21/17	069
DISOMMA	GEORGEAN		13632	\$105957.0000	RETIRED	NO	03/25/17	069
DOMOND	EVENS		52314	\$39458.0000	RESIGNED	NO	03/22/17	069
ERHUNMWUNSEE	IVIE	А	52316	\$55527.0000	PROMOTED	NO	03/19/17	069
ESTEVEZ	IVETTE	м	10104	\$40411.0000	RESIGNED	NO	03/26/17	069
EUROPE	JASON	ĸ	80609	\$30991.0000	APPOINTED	NO	03/19/17	069
FINER	TATYANA		52311	\$54810.0000	INCREASE	YES	03/19/17	069
FINER	TATYANA		52304	\$44409.0000	APPOINTED	NO	03/19/17	069
FLATTO	SARAH	L	10056	\$70350.0000	RESIGNED	YES	10/30/16	069
FRANCIS	HENISH	-	52316	\$55527.0000	PROMOTED	NO	03/19/17	069
FRANCOIS	BRITTANY	Δ	30087	\$63412.0000	INCREASE	YES	02/12/17	069
GARDENER	ZIVA	s	10124	\$55144.0000	INCREASE	NO	03/19/17	069
GLUKHOVSKAYA	SOFIYA	5	52316	\$55527.0000	PROMOTED	NO	03/19/17	069
GOLLOP	BRUCE		52314	\$39459.0000	RESIGNED	NO	03/23/17	069
GRANETO	DONALD	J	52314	\$21.6000	RESIGNED	YES	03/26/17	069
GRIFFIN	LORA	A	52316	\$55527.0000	PROMOTED	NO	03/19/17	069
GUTIERREZ	ZUNILDA	м	52316	\$55527.0000	PROMOTED	NO	03/19/17	069
HALL	SHEREE	м	52310	\$39459.0000	APPOINTED	NO	03/19/17	069
HARDY	MELANIE		10037	\$76750.0000	INCREASE	YES	03/19/17	069
HARDY	MELANIE		10037	\$61109.0000	APPOINTED	NO	03/26/17	069
HARDI	SHARON		52316	\$55774.0000	RETIRED	NO	03/02/17	069
HEATH	VANVETTE		52316	\$38310.0000	DECREASE	NO	10/26/16	069
HOLDER	ANNIKA	s	52314 10056	\$139050.0000	RESIGNED	NO YES	10/26/16	069
HOUDER	ANDINA	٥	T0030	0000.0000	UTO TO NED	100	TT/04/10	009

NO 03/19/17 072

			FC TITLE	RA/DEPT OF SOCI	IG 04/07/17				STEVENSON TURNER WATERMAN
NAME HURLEY	EDGAR	т	NUM 52316	\$65162.0000	ACTION RETIRED	PROV NO	EFF DATE 03/29/17	AGENCY 069	WINNINGHAM
HUTCHINSON	KEISHA	s	52314	\$39459.0000	APPOINTED	NO	03/19/17	069	
IDARRAGA	MARIA	I	56057	\$52788.0000	APPOINTED	YES	03/19/17	069	
JONES	DONALD	С	10251	\$30580.0000	APPOINTED	NO	03/19/17	069	
JONES JOSEPH	JAMILA ANTONIA	E R	52316 52314	\$55527.0000 \$54720.0000	PROMOTED APPOINTED	NO NO	03/19/17	069 069	NAME
CALMAN	ANNMARIE	R	52514	\$54681.0000	APPOINTED	NO	03/19/17 02/05/17	069	WINNINGHAM ZAYAS
CAR	LAKSHMAN	K	10104	\$19.2337	RESIGNED	YES	03/05/17	069	DATAS
CIRSCHBAUM	MICHAEL	A	56056	\$34840.0000	APPOINTED	YES	03/19/17	069	
(PEHOUNTON	ANDRE		52316	\$55527.0000 \$55527.0000	PROMOTED	NO	03/19/17	069	
CUMAPAYI LAMA	AFOLABI LINDITA		52316 52316	\$55527.0000	PROMOTED PROMOTED	NO NO	03/19/17 03/19/17	069 069	NAME
LAMOUR	CARLOS	W	52314	\$39458.0000	RESIGNED	NO	03/28/17	069	ALTIERY
JEAK	GLORIA	L	12627	\$76005.0000	RETIRED	NO	04/01/17	069	ANDERSON
LANOS	DORIS	Е	10124	\$56326.0000	RETIRED	NO	03/24/17	069	BARKER
JOPEZ JOUIS	ANA PIERRE	R	10104 10104	\$35140.0000 \$40918.0000	APPOINTED RETIRED	NO NO	03/19/17 03/25/17	069 069	BARRETT
JUCIUS	KIMARA	ĸ	56057	\$35683.0000	APPOINTED	YES	03/26/17	069	BECKFORD BELLAHSAOU
IABUS	ANNE	G	56058	\$57916.0000	APPOINTED	YES	03/12/17	069	DARRIEN
IADERA	JOSEPH		10056	\$79425.0000	RETIRED	YES	08/02/16	069	DAVID
IADERA IARGARY	JOSEPH GLORIA	P	52313 10104	\$64627.0000	RETIRED DISMISSED	NO NO	08/02/16	069 069	DEBORD
ICGREGOR	TYRAH	M	10104	\$40411.0000 \$35140.0000	APPOINTED	NO	03/22/17 03/19/17	069	DEGRASSE J
ICMILLAN-GREEN	JOICELYN		40502	\$75554.0000	APPOINTED	NO	01/08/17	069	GETGAVIPAR
IEDAS	BRIAN	A	52316	\$55611.0000	RETIRED	NO	04/01/17	069	
EDINA	ALEXANDE		13615	\$41335.0000	RESIGNED	YES	02/03/17	069	
OORE	WILLIE BETHZAID	М	10124 52314	\$55144.0000 \$45622.0000	INCREASE RETIRED	NO NO	03/19/17 03/21/17	069 069	
ORALES WENS	BETHZAID MARITZA		52314 52304	\$45622.0000 \$38617.0000	RESIGNED	NO NO	03/21/17 03/16/17	069	
WENS	MELVIN	J	80609	\$30235.0000	TERMINATED	NO	03/17/17	069	LAT
EREZ JR	CARLOS	Q	10104	\$40411.0000	DISMISSED	NO	03/27/17	069	
ETERSEN	DAMONIQU	_	10104	\$35140.0000	APPOINTED	NO	03/19/17	069	
HILLIP-JOSEPH	MIRIAM	С м	52316	\$55527.0000 \$56033.0000	PROMOTED	NO	03/19/17	069	
IERRE ONCE	BERNADET STEPHANI	М	40562 56057	\$56033.0000 \$52788.0000	RESIGNED APPOINTED	NO YES	02/17/17 03/19/17	069 069	
RESUME	DAYANA		56058	\$63345.0000	INCREASE	YES	03/19/17	069	
UAMINA	WINSTON	D	10104	\$35140.0000	APPOINTED	NO	03/19/17	069	
ADAOUI	JALEL	в	52316	\$55527.0000	PROMOTED	NO	03/19/17	069	
ICAURTE	JORGE	~	52314	\$45378.0000	RESIGNED	NO	03/01/17	069	CONT
IVERA ODRIGUEZ	JOHN SOLANGE	С	52314 10104	\$39459.0000 \$35140.0000	RESIGNED APPOINTED	NO NO	04/01/17 03/19/17	069 069	
ODRIGUEZ	VLADIMIR		10104	\$35140.0000	RESIGNED	NO	03/12/17	069	
USSELL	LYDIA		10251	\$42996.0000	RETIRED	NO	03/18/17	069	NOTE:
YAN	JULIA	Е	30087	\$76275.0000	INCREASE	YES	03/05/17	069	INTER
AINT JEAN-CELE		_	1002A	\$74597.0000	APPOINTED	NO	01/08/17	069	1
COTT EGREDE	DONALD	J P	10104 56058	\$35140.0000 \$63345.0000	APPOINTED	NO	03/19/17	069	
EIFERTH	JERRICE FIONNUAL	P	56058	\$72000.0000	INCREASE APPOINTED	YES YES	03/19/17 03/19/17	069 069	UNIT , 2
HWEDEL	ANNA	в	1002F	\$82000.0000	APPOINTED	YES	03/19/17	069	10007,
IMMONS	AJENE		10104	\$47081.0000	APPOINTED	NO	03/19/17	069	BUSIN
SMITH	JESSE		52316	\$55527.0000	PROMOTED	NO	03/19/17	069	USERS
			н	RA/DEPT OF SOCI	AL SERVICES				
				OR PERIOD ENDIN					
			TITLE						
AME			NUM	SALARY	ACTION		EFF DATE	AGENCY	
T. PAUL	JODY	L	52316	\$48284.0000	PROMOTED	NO	03/19/17	069	TIPAT
TEVENSON AFUR	STERLING RENAN		80609 13632	\$30991.0000 \$87731.0000	APPOINTED INCREASE	NO YES	03/19/17 03/12/17	069 069	HEAL
HOMAS	NIELANDR	R	52314	\$45378.0000	APPOINTED	NO	03/05/17	069	PUBLIC
RAPPE	PASCAL		56057	\$40194.0000	APPOINTED	YES	03/19/17	069	
RAYLOR	ALYSSA	С	10251	\$35167.0000	DISMISSED	NO	03/23/17	069	
ATTS		A	56057	\$52788.0000	APPOINTED	YES	03/19/17	069	NOTIC
ENGLINSKY HIPPLE	HAROLD FELICIA		52314 10251	\$41101.0000 \$35443.0000	RESIGNED RETIRED	NO NO	11/21/16	069 069	Wednes
HIPPLE IGGINS	YVETTE	J		\$35443.0000 \$19.2337	APPOINTED	YES	03/02/17 03/19/17	069	Room, L
ILSON	BARBARA		10104	\$49284.0000	PROMOTED	NO	03/19/17	069	followin
YNN	KIMBERLY		1002A	\$74597.0000	APPOINTED	NO	01/08/17	069	IN THE
ELLOW-DUKE	EFFIOM		52304	\$44492.0000	RETIRED	NO	03/31/17	069	Health a
HU	CARRIE		10124	\$61004.0000	INCREASE	NO	03/26/17	069	located a
			זת	SPT. OF HOMELES	S SERVICES				support
				OR PERIOD ENDIN					expectar
			TITLE						amount
AME			NUM	SALARY	ACTION		EFF DATE	AGENCY	2016 to
ENNETT	JOCELYN		56057	\$44342.0000	RESIGNED	YES	03/26/17	071	Contrac
OGOLYUBOVA AMBRIDGE	MARGARIT ANGELA	т	12627 56057	\$75591.0000 \$35683.0000	APPOINTED APPOINTED	NO YES	01/08/17 03/19/17	071 071	Discreti
OOPER	JAMAAL	D	56057	\$50362.0000	APPOINTED	YES	03/19/17	071	Policy B
ROCKWELL	BRENDA	·	31113	\$38617.0000	APPOINTED	YES	03/19/17	071	IN THE
CHEVERRIA	JOSHUA	I	70810	\$31482.0000	RESIGNED	YES	03/19/17	071	Health a
LLIS	LINDA	A	56058	\$50362.0000	APPOINTED	YES	03/19/17	071	Nihon, S
IGUEROA	JOSE	M A	56057 91212	\$41036.0000 \$36117.0000	RESIGNED	YES	03/26/17	071	Distribu
OSTER ULMORE	DENNIS EDMONIA	A R	91212 56058	\$36117.0000 \$62834.0000	RESIGNED RESIGNED	NO YES	01/27/17 03/26/17	071 071	System.
ARCIA	EDMONIA M	ĸ	56058	\$35683.0000	APPOINTED	YES	03/26/17	071	The con
EWITT-SIMMONS	C	A	12626	\$74931.0000	APPOINTED	NO	01/08/17	071	from Ju
ILL	MARISA	S	12627	\$75591.0000	APPOINTED	NO	01/08/17	071	1,2020
NOFOMOH	FRANCIS	A	1002A	\$78145.0000	INCREASE	NO	01/08/17	071	Contrac
NOFOMOH	FRANCIS	A	10124	\$76937.0000	APPOINTED	NO	01/08/17	071	pursuan
YLES ENDEZ	CELESTE LOURDES	G A	10095 13632	\$113000.0000 \$54625.0000	APPOINTED RESIGNED	YES YES	03/19/17 01/22/17	071 071	
FLUM	JUSTIN	T	70810	\$31482.0000	RESIGNED	YES	01/22/17 02/19/17	071	A copy o
LANAS	JACQUELI		70810	\$32435.0000	APPOINTED	NO	03/12/17	071	New Yor
	INES	М		\$65657.0000	RETIRED	NO	03/08/17	071	Contrac from Ap
QUINONES RASULOV	FUAD		1002A	\$75646.0000		NO	01/08/17	071	

\$75646.0000 APPOINTED

\$30273.0000 APPOINTED

\$74597.0000 APPOINTED

RASULOV

RISHER

SANCHEZ.

FUAD

ZAQUAN

1002A

M 56056

JOHANNA A 1002A

01/08/17 071

071

YES 03/19/17 071

01/09/17

NO

NO

STEVENSON	MELISSA	С	21744	\$90425.0000	RESIGNED	YES	01/22/17	071
TURNER	GARVIN		56058	\$50362.0000	APPOINTED	YES	03/19/17	071
WATERMAN	ANDREA		70810	\$30260.0000	RESIGNED	NO	02/21/17	071
WINNINGHAM-HYPP	TAMYRA	F	12627	\$75591.0000	INCREASE	NO	03/05/17	071
			DEP	T. OF HOMELES	S SERVICES			
			FOR	PERIOD ENDIN	G 04/07/17			
			TITLE					
NAME			NUM	SALARY	ACTION	PROV	EFF DATE	AGENCY
WINNINGHAM-HYPP	TAMYRA	F	10124	\$49284.0000	APPOINTED	NO	03/05/17	071
ZAYAS	JOSEPH	A	56058	\$50362.0000	APPOINTED	YES	03/19/17	071
				PARTMENT OF C				
			FOR	PERIOD ENDIN	G 04/07/17			
			TITLE					
NAME			NUM	SALARY	ACTION	PROV		AGENCY
ALTIERY	KATIE	Е	06316	\$51285.0000	RESIGNED	YES	03/26/17	072
ANDERSON	SAMUEL		91925	\$385.0000	RETIRED	NO	04/01/17	072
BARKER	SONJA	D	90235	\$40718.0000	RETIRED	YES	03/25/17	072
BARRETT	FRANCES -	S	70410	\$43042.0000	RESIGNED	NO	03/01/17	072
BECKFORD	CHIKERA			\$106890.0000	TERMINATED	NO	03/18/17	072
BELLAHSAOUIA	MOHAMMED		70410	\$43042.0000	RESIGNED	NO	03/24/17	072
DARRIEN	DAKINA		70410	\$60434.0000	RESIGNED	NO	03/02/17	072
DAVID	MELISSA	I	10251	\$42839.0000	RESIGNED	NO	03/19/17	072
DEBORD	CHRISTIN		70410	\$43042.0000	RESIGNED	NO	03/29/17	072
DEGRASSE JR	CALVIN	Ι	56058	\$55000.0000	INCREASE	YES	02/26/17	072

\$43042.0000 RESIGNED

LATE NOTICE

NUTTEDA

CONTRACT AWARD HEARINGS

70410

NOTE: INDIVIDUALS REQUESTING SIGN LANGUAGE INTERPRETERS SHOULD CONTACT THE MAYOR'S OFFICE OF CONTRACT SERVICES, PUBLIC HEARINGS UNIT, 253 BROADWAY, 9TH FLOOR, NEW YORK, N.Y. 10007, (212) 788-7490, NO LATER THAN SEVEN (7) BUSINESS DAYS PRIOR TO THE PUBLIC HEARING. TDD USERS SHOULD CALL VERIZON RELAY SERVICES.

HEALTH AND MENTAL HYGIENE

PUBLIC HEARINGS

NOTICE IS HEREBY GIVEN, that a Public Hearing will be held on Wednesday, May 10, 2017, at 42-09 28th Street, 17th Floor Conference Room, Long Island City, Queens, commencing at 10:00 A.M. on the following:

IN THE MATTER OF a proposed contract between the Department of Health and Mental Hygiene and Community Healthcare Network, Inc., located at 60 Madison Avenue, 5th Floor, New York, NY 10010, to support a range of maternal and child health services that aid expectant mothers and women of childbearing age. The contract amount shall be \$132,239.00. The contract term shall be from July 1, 2016 to June 30, 2017. The EPIN is 81617L0193001. The proposed Contractor has been selected by means of Line Item Appropriations or Discretionary Funds, pursuant to Section 1-02(e) of the Procurement Policy Board Rules.

IN THE MATTER OF a proposed contract between the Department of Health and Mental Hygiene Tecsys Inc., located at 1 Place Alexis Nihon, Suite 800, Montreal, Quebec 432388, to provide support for Distribution Management System and Warehouse Management System. Modify and configure warehouse system, at Kingsland facility. The contract amount shall be \$944,694.84. The contract term shall be from July 1, 2017 to June 30, 2020, with a renewal option term of July 1, 2020 to June 30, 2022. The EPIN is 81617S0010001. The proposed Contractor has been selected by means of a Sole Source Procurement, pursuant to Section 3-05 of the Procurement Policy Board Rules.

A copy of the draft contracts are available for public inspection at the New York City Department of Health and Mental Hygiene, Office of Contracts, 42-09 28th Street, 17th Floor, Long Island City, NY 11101, from April 26, 2017 to May 10, 2017, excluding weekends and holidays, between the hours of 10:00 A.M. and 4:00 P.M. (EST).