

THE CITY RECO

Official Journal of The City of New York

Contract Procurement and Support

THE CITY RECORD U.S.P.S. 0114-660
Printed on paper containing 30% post-concentrations

Price: \$4.00

VOLUME CXLIV NUMBER 73

MONDAY, APRIL 17, 2017

THE CITY RECORD BILL DE BLASIO

Mayor

LISETTE CAMILO

Commissioner, Department of Citywide Administrative Services

ELI BLACHMAN

Editor, The City Record

Published Monday through Friday except legal holidays by the New York City Department of Citywide Administrative Services under Authority of Section 1066 of the New York City Charter.

Subscription \$500 a year, \$4.00 daily (\$5.00 by mail). Periodicals Postage Paid at New York, N.Y. POSTMASTER: Send address changes to THE CITY RECORD, 1 Centre Street, 17th Floor, New York, N.Y. 10007-1602

Editorial Office/Subscription Changes: The City Record, 1 Centre Street, 17th Floor, New York, N.Y. 10007-1602 (212) 386-0055

Visit The New City Record Online (CROL) at www.nyc.gov/cityrecord for a searchable database of all notices published in the City Record.

TABLE OF CONTENTS PUBLIC HEARINGS AND MEETINGS Borough President - Bronx 1914 Borough President - Manhattan..... 1914 City Planning Commission 1915 Board of Education Retirement System. . 1963 Landmarks Preservation Commission... 1964 Office of Management and Budget 1965 Board of Standards and Appeals 1965 PROPERTY DISPOSITION Citywide Administrative Services 1967 Office of Citywide Procurement...... 1967 PROCUREMENT

| contract = contract c |
|--|
| Services |
| Citywide Administrative Services 1969 |
| Office of Citywide Procurement 1969 |
| Design and Construction |
| Contracts |
| Emergency Management |
| Housing Authority 1969 |
| Housing Preservation and Development . 1969 |
| <i>Procurement</i> |
| Human Resources Administration 1970 |
| Contracts |
| Parks and Recreation 1970 |
| Police |
| Contract Administration 1971 |
| CONTRACT AWARD HEARINGS |
| Homeless Services |
| Youth and Community Development 1971 |
| SPECIAL MATERIALS |
| Comptroller |
| Housing Preservation and Development . 1973 |
| Mayor's Office of Contract Services 1974 |
| Changes in Personnel 1974 |
| LATE NOTICE |

Human Resources Administration 1976

PUBLIC HEARINGS AND MEETINGS

See Also: Procurement; Agency Rules

BOARD MEETINGS

■ MEETING

City Planning Commission

Meets in Spector Hall, 22 Reade Street, New York, NY 10007, twice monthly on Wednesday, at 10:00 A.M., unless otherwise ordered by the Commission.

Meets by Charter twice a month in Councilman's Chamber, City Hall,

Manhattan, NY 10007, at 1:30 P.M.

Contract Awards Public Hearing

Meets in Spector Hall, 22 Reade Street, Main Floor, Manhattan, weekly, on Thursday, commencing 10:00 A.M., and other days, times and location as warranted.

Civilian Complaint Review Board

Generally meets at 10:00 A.M. on the second Wednesday of each month at 40 Rector Street, 2nd Floor, New York, NY 10006. Visit http://www. nyc.gov/html/ccrb/html/meeting.html for additional information and scheduling changes.

Design Commission

Meets at City Hall, Third Floor, New York, NY 10007. For meeting schedule, please visit nyc.gov/designcommission or call (212) 788-3071.

Department of Education

Meets in the Hall of the Board for a monthly business meeting on the Third Wednesday, of each month at 6:00 P.M. The Annual Meeting is held on the first Tuesday of July at 10:00 A.M.

Board of Elections

32 Broadway, 7th Floor, New York, NY 10004, on Tuesday, at 1:30 P.M. and at the call of the Commissioner.

Environmental Control Board

Meets at 100 Church Street, 12th Floor, Training Room #143, New York, NY 10007 at 9:15 A.M. once a month at the call of the Chairman. **Board of Health**

Meets at Gotham Center, 42-09 28th Street, Long Island City, NY 11101, at 10:00 A.M., quarterly or at the call of the Chairman. Health Insurance Board

Meets in Room 530, Municipal Building, Manhattan, NY 10007, at the call of the Chairman.

Board of Higher Education

Meets at 535 East 80th Street, Manhattan, NY 10021, at 5:30 P.M., on fourth Monday in January, February, March, April, June, September, October, November and December. Annual meeting held on fourth Monday in May.

Citywide Administrative Services

Division of Citywide Personnel Services will hold hearings as needed in Room 2203, 2 Washington Street, New York, NY 10004.

Commission on Human Rights

Meets on 10th Floor in the Commission's Central Office, 40 Rector Street, New York, NY 10006, on the fourth Wednesday of each month, at 8:00 A.M.

In Rem Foreclosure Release Board

Meets in Spector Hall, 22 Reade Street, Main Floor, Manhattan, Monthly on Tuesdays, commencing 10:00 A.M., and other days, times and location as warranted.

Franchise and Concession Review Committee

Meets in Spector Hall, 22 Reade Street, Main Floor, and other days, times and location as warranted.

Real Property Acquisition and Disposition

Meets in Spector Hall, 22 Reade Street, Main Floor, Manhattan, bi-weekly, on Wednesdays, commencing 10:00 A.M., and other days, times and location as warranted.

Landmarks Preservation Commission

Meets in the Hearing Room, Municipal Building, 9th Floor North, 1 Centre Street in Manhattan on approximately three Tuesday's each month, commencing at 9:30 A.M. unless otherwise noticed by the Commission. For current meeting dates, times and agendas, please visit our website at www.nyc.gov/landmarks.

Employees' Retirement System

Meets in the Boardroom, 22nd Floor, 335 Adams Street, Brooklyn, NY 11201, at 9:30 A.M., on the third Thursday of each month, at the call of the Chairman.

Housing Authority

Board Meetings of the New York City Housing Authority are scheduled for the last Wednesday of each month (except August) at 10:00 A.M. in the Board Room on the 12th Floor of 250 Broadway, New York, NY 10007 (unless otherwise noted). Any changes to the schedule will be posted here and on NYCHA's website at http://www.nyc.gov/html/nycha/html/about/boardmeeting_schedule.shtml to the extent practicable at a reasonable time before the meeting. For additional information, please visit NYCHA's website or contact (212) 306-6088.

Parole Commission

Meets at its office, 100 Centre Street, Manhattan, NY 10013, on Thursday, at 10:30 A.M.

Board of Revision of Awards

Meets in Room 603, Municipal Building, Manhattan, NY 10007, at the call of the Chairman.

Board of Standards and Appeals

Meets at 40 Rector Street, 6th Floor, Hearing Room "E" on Tuesdays at 10:00 A.M. Review Sessions begin at 9:30 A.M. and are customarily held on Mondays preceding a Tuesday public hearing in the BSA conference room on the 9th Floor of 40 Rector Street. For changes in the schedule, or additional information, please call the Application Desk at (212) 513-4670 or consult the bulletin board at the Board's Offices, at 40 Rector Street, 9th Floor.

Tax Commission

Meets in Room 936, Municipal Building, Manhattan, NY 10007, each month at the call of the President. Manhattan, monthly on Wednesdays, commencing 2:30 P.M.

BOROUGH PRESIDENT - BRONX

■ PUBLIC HEARINGS

A PUBLIC HEARING IS BEING CALLED BY the President of The Borough of The Bronx, Honorable Ruben Diaz Jr, on Thursday, April 20, 2017. The hearing will commence at 11:00 A.M., in the office of the Borough President, 851 Grand Concourse, Room 206, Bronx, NY 10451. The following matter will be heard:

CD #2-ULURP APPLICATION NO: C 170087 ZMX-Whitlock Avenue and East 165^{th} Street Rezoning:

IN THE MATTER OF an appplication submitted by the Ader Group LLC, pursuant to Sections 197-c and 201 of the New York City Charter for an amendment to the Zoning Map, Section No. 6c:

- Changing from an M1-1 District to an R8A District property, bounded by East 165th Street, Whitlock Avenue, and a line 100 feet easterly of Longfellow Avenue; and
- Establishing within the proposed R8A District, a C2-4
 District, bounded by East 165th Street, Whitlock Avenue; and
 a line 100 feet easterly of Longfellow Avenue;

Borough of The Bronx, Community District 2, as shown on a diagram (for illustrative purposes only) dated January 30, 2017, and subject to the condition of CEQR Declaration E-413.

Accessibility questions: Samuel M. Goodman: (718) 590-6124, by: Thursday, April 20, 2017, 10:00 A.M.

ði

- Mazzirio

BOROUGH PRESIDENT - MANHATTAN

■ MEETING

The Manhattan Borough Board, will meet Thursday, April 20, 2017, at 8:30 A.M., in the Manhattan Borough President's office, 1 Centre Street, 19th Floor South, New York, NY 10007.



a13-20

BUILDINGS

■ MEETING

The next meeting of the New York City Loft Board, will take place on Thursday, April 20, 2017, at 280 Broadway, $3^{\rm rd}$ Floor Conference Room, New York, NY 10007, at 2:30 P.M.

3 1

a13-20

CITY COUNCIL

■ PUBLIC HEARINGS

NOTICE IS HEREBY GIVEN that the Subcommittee on Zoning and Franchises will hold a public hearing on the following matters in the Council Committee Room, 16th Floor, 250 Broadway, New York City, NY 10007, commencing at 9:30 A.M., on Wednesday, April 19, 2017:

The Council has scheduled the following public hearings on the matters indicated below:

FIVE MILE STONE

MANHATTAN CB - 8 20175241 TCM

Application pursuant to Section 20-226 of the Administrative Code of the City of New York, concerning the petition of Coliemore Inc, d/b/a Five Mile Stone, for the renewal of a revocable consent to continue to maintain and operate an unenclosed sidewalk café, located at 1640 2nd Avenue.

901 MANOR ROAD COMMERCIAL OVERLAY STATEN ISLAND CB - 2 C 160378 ZMR

Application submitted by Clara Fazzino, pursuant to Sections 197-c and 201 of the New York City Charter for an amendment of the Zoning Map, Section Nos. 21b and 27a by establishing within an existing R3-1 District, a C1-1 District, bounded by a line 100 feet easterly of Manor Road, a line midway between Norwalk Avenue and Tillman Street, a line 190 feet easterly of Manor Road, and Tillman Street, Borough of Staten Island, Community District 2, as shown on a diagram (for illustrative purposes only) dated November 14, 2016.

The Subcommittee on Landmarks, Public Siting and Maritime Uses will hold a public hearing on the following matters in the Council Committee Room, 16th Floor, 250 Broadway, New York City, NY 10007, commencing at 11:00 A.M., on Wednesday, April 19, 2017:

PEOPLE'S TRUST COMPANY BUILDING BROOKLYN CB - 2 20175219 HKK (N 170265 HKK)

The proposed designation by the Landmarks Preservation Commission [DL-494/LP-2586] pursuant to Section 3020 of the New York City Charter of the People's Trust Company Building, located at 181 Montague Street aka 181-183 Montague Street (Block 244, Lot 15), as an historic landmark.

NATIONAL TITLE GUARANTY COMPANY BUILDING BROOKLYN CB - 2 20175220 HKK (N 170266 HKK)

The proposed designation by the Landmarks Preservation Commission [DL-494/LP-2587] pursuant to Section 3020 of the New York City Charter of the National Title Guaranty Company Building, located at 185 Montague Street (Block 244, Lot 13), as an historic landmark.

The Subcommittee on Planning, Dispositions and Concessions will hold a public hearing on the following matter in the Council Committee Room, 16th Floor, 250 Broadway, New York City, NY 10007, commencing at 1:00 P.M., on Wednesday, April 19, 2017:

CONCOURSE VILLAGE WEST

a13-19 | BRONX CB - 4

20175318 HAX

Application submitted by the New York City Department of Housing Preservation and Development pursuant to Article XI of the Private Housing Finance Law, Section 577, for the approval of a new real property tax exemption for property, located at Block 2458, Lots 13, 35, and 49, Borough of the Bronx, Community District 4, Council District 17.

Accessibility questions: City Council Land Use Division (212) 482-5154, by: Monday, April 17, 2017, 4:30 P.M.

a13-19

CITY PLANNING COMMISSION

■ PUBLIC HEARINGS

NOTICE IS HEREBY GIVEN that resolutions have been adopted by the City Planning Commission, scheduling public hearings on the following matters to be held at Spector Hall, 22 Reade Street, New York, NY, on Wednesday, April 26, 2017, at 10:00 A.M.

BOROUGH OF QUEENS Nos. 1 & 2 74-04 NORTHERN BOULEVARD REZONING No. 1

C 170162 ZMQ CD 3 IN THE MATTER OF an application submitted by H&M, LLC pursuant to Sections 197-c, and 201 of the New York City Charter for an amendment of the Zoning Map, Section No. 9d, changing from a C8-1 District to a C4-3 District property bounded by Northern Boulevard, 75th Street, a line 100 feet southerly of Northern Boulevard, and 74th Street, as shown on a diagram (for illustrative purposes only) dated January 3, 2017.

N 170163 ZRQ IN THE MATTER OF an application submitted by H&M, LLC, pursuant to Section 201 of the New York City Charter, for an amendment of the Zoning Resolution of the City of New York modifying Appendix F for the purpose of establishing a Mandatory Inclusionary Housing area.

Matter underlined is new, to be added; Matter struck out is to be deleted;

Matter within # # is defined in Section 12-10;
*** indicates where unchanged text appears in the Zoning Resolution.

Inclusionary Housing Designated Areas and Mandatory Inclusionary Housing Areas

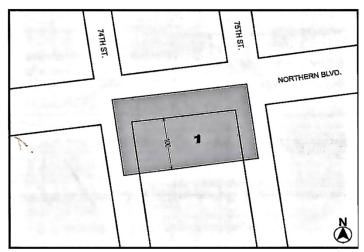
Queens

Queens Community District 3

In the C4-3 District (R6 equivalent) within the area shown on the following Map 1:

Map 1. [date of adoption]

[PROPOSED MAP]



Mandatory Inclusionary Housing Area (MIHA) -

Area 1 - [date of adoption] - MIH ProgramOption 1 and Option 2

Portion of Community District 3, Queens * * *

BOROUGH OF MANHATTAN No. 3 242 WEST 53RD STREET PARKING GARAGE

C 170112 ZMM

CD 5 C 170112 ZM

IN THE MATTER OF an application submitted by Roseland
Development Associates LLC pursuant to Sections 197-c and 201 of
the New York City Charter for the grant of a special permit pursuant to Section 13-45 (Special Permits for Additional Parking Spaces) and Section 13-451 (Additional parking spaces for residential growth) of the Zoning Resolution to allow an attended public parking garage with a maximum capacity of 184 spaces on portions of the ground floor, cellar, and subcellar levels of a proposed mixed-use building on property, located at 242 West 53rd Street (Block 1024, Lots 52 and 7), in C6-5 and C6-7 Districts, within the Special Midtown District (Theater Subdistrict).

Plans for this proposal are on file with the City Planning Commission and may be seen at 120 Broadway, 31st Floor, New York, NY 10271.

No. 4 SECTION 93-122 TEXT AMENDMENT

N 170251 ZRM

IN THE MATTER OF an application submitted by 517 West 35th LLC, pursuant to Section 201 of the New York City Charter, for an amendment of the Zoning Resolution of the City of New York, modifying Article IX, Chapter 3 (Special Hudson Yards District).

Matter <u>underlined</u> is new, to be added; Matter struck out is to be deleted; Matter within # # is defined in Section 12-10;

indicates where unchanged text appears in the Zoning Resolution

ARTICLE IX SPECIAL PURPOSE DISTRICTS

Chapter 3 Special Hudson Yards District

93-10 USE REGULATIONS

93-122

CD 4

Certification for residential use in Subdistricts A, B and E

Within the Large-Scale Plan Subdistrict A, Subareas B1 and B2 of the Farley Corridor Subdistrict B, and the South of Port Authority Subdistrict E, #residential use# shall be permitted only upon certification of the Chairperson of the City Planning Commission that the #zoning lot# on which such #residential use# is located contains the minimum amount of #commercial floor area# required before Hresidential use# is allowed, as specified in Section 93-21 (Floor Area Regulations in the Large-Scale Plan Subdistrict A) or 93-22 (Floor Area Regulations in Subdistricts B, C, D, E and F), as applicable, and that for #zoning lots# in Subareas A2 through A5 of the Large-Scale Plan Subdistrict A, a certification pursuant to Section 93-34 (Distribution of Floor Area in the Large-Scale Plan Subdistrict A) has been made.

However, special regulations shall apply to #zoning lots# with phased development, as follows:

- Except as provided in Paragraph (c) of this Section, for For #zoning lots# with less than 69,000 square feet of #lot area#, the Chairperson shall allow for phased development, upon certification that a plan has been submitted whereby the ratio of #commercial floor area# to #residential floor area#, in buildings in each phase, is no smaller than the ratio of the minimum amount of #commercial floor area# required on the #zoning lot# before #residential use# is allowed, to the maximum #residential floor area# permitted on the #zoning lot# as specified in Section 93-21 or 93-22, as applicable, and;
- For #zoning lots# with at least 69,000 square feet of #lot area#, the Chairperson shall allow for one or more #buildings# containing #residences# to be #developed# or #enlarged# without the minimum amount of #commercial floor area# required before #residential use# is allowed, as specified in Section 93-21 or 93-22, as applicable, upon certification that a plan has been submitted whereby one or more regularly-shaped portions of the #zoning lot# with a minimum area of 50,000 square feet are reserved for future development of not more than two million square feet of #commercial floor area# on each such portion, and that, upon full development of such #zoning lot#, the ratio of #commercial floor area# to #residential floor area# shall be no smaller than the ratio of the minimum amount of #commercial floor area# required on the #zoning lot# before #residential use# is allowed, to the maximum #residential floor area# permitted on the #zoning lot#, as specified in Section 93-21 or 93-22, as applicable;; and
- For #zoning lots# with at least 55,000 square feet but less than 69,000 square feet of #lot area# within Subarea A3 of the Large

Scale Subdistrict A, the Chairperson shall allow for one or more #buildings# containing #residences# to be #developed# or #enlarged# without the minimum amount of #commercial floor area# required before #residential use# is allowed, as specified in Paragraph (a) of Section 93-21, upon certification that a plan has been submitted whereby one or more regularly shaped portions of the #zoning lot# with a minimum area of 35,000 square feet are reserved for future development, and that, upon full development of such #zoning lot#, the ratio of #commercial floor area# to #residential floor area# shall be no smaller than the ratio of the minimum amount of #commercial floor area# required on the #zoning lot# before #residential use# is allowed, to the maximum #residential floor area# permitted on the #zoning lot#, as specified in Section 93-21.

All #developments# or #enlargements# so certified shall be permitted only in accordance with the provisions of this Chapter.

Nos. 5, 6 & 7 GREATER EAST MIDTOWN No. 5

CD 6
C 170187 ZMM
IN THE MATTER OF an application submitted by NYC Department of City Planning pursuant to Section 197-c and 201 of the New York City Charter for the amendment of the Zoning Map, Section No. 8d:

- changing from a C5-2 District to a C5-3 District property, bounded by East 43rd Street, Second Avenue, East Forty-Second Street, and a line 200 feet easterly of the Third Avenue; and
- 2. establishing a Special Midtown District (MiD), bounded by East $43^{\rm rd}$ Street, Second Avenue, East Forty-Second Street, and a line 200 feet easterly of the Third Avenue, as shown on a diagram (for illustrative purposes only) dated January 3, 2017.

No. 6

CD 5, 6, 8
IN 170186 ZRM
IN THE MATTER OF an application submitted by the Department of
City Planning pursuant to Section 201 of the New York City Charter,
for an amendment to Article VIII, Chapter 1 (Special Midtown District)
of the Zoning Resolution of the City of New York, concerning the
establishment of the East Midtown Subdistrict.

Matter <u>underlined</u> is new, to be added; Matter <u>struck out</u> is to be deleted; Matter within # # is defined in Section 12-10 or 81-613; * * * indicates where unchanged text appears in the Zoning Resolution

Table of Contents - Special Midtown District

| GENERAL PURPOSES8 | 1-00 |
|--|---------------------|
| * * * | |
| SPECIAL REGULATIONS FOR THE GRAND CENTRAL SUBDISTRICT8 | 1 -60 |
| General Provisions 8 Special Bulk and Urban Design Requirements 8 Transfer of Development Rights from Landmark Sites 8 | 1-62 |
| SPECIAL REGULATIONS FOR THE EAST MIDTOWN SUBDISTRICT 8 | |
| General Provisions 8 Special Use Provisions Sites Special Floor Area Provisions for the Vanderbilt Corridor | $\frac{1-61}{1-62}$ |
| Special Floor Area Provisions for the Vanderbilt Corridor Subarea | 1-63 |
| Special Floor Area Provisions for Qualifying Sites 8 Special Floor Area Provisions for All Other Sites 8 Special Height and Setback Requirements 8 | 1-65 |
| Special Mandatory District Plan Element Requirements 8 Additional Provisions for Qualifying Sites 8 | 1-67 |

Chapter 1 Special Midtown District

81-00 GENERAL PURPOSES

The "Special Midtown District" established in this Resolution is designed to promote and protect public health, safety and general welfare. These general goals include, among others, the following specific purposes:

- (a) to strengthen the business core of Midtown Manhattan by improving the working and living environments;
- (b) to stabilize development in Midtown Manhattan and provide direction and incentives for further growth where appropriate;
- (c) to control the impact of buildings on the access of light and air to the streets and avenues of Midtown;
- (d) to link future Midtown growth and development to improved

- pedestrian circulation, improved pedestrian access to rapid transit facilities, and avoidance of conflicts with vehicular traffic;
- (e) to preserve the historic architectural character of development along certain streets and avenues and the pedestrian orientation of ground floor uses, and thus safeguard the quality that makes Midtown vital:
- (f) to continue the historic pattern of relatively low building bulk in midblock locations compared to avenue frontages;
- (g) to improve the quality of new development in Midtown by fostering the provision of specified public amenities in appropriate locations;
- (h) to preserve, protect and enhance the character of the Theater Subdistrict as the location of the world's foremost concentration of legitimate theaters and an area of diverse uses of a primarily entertainment and entertainment-related nature;
- to strengthen and enhance the character of the Eighth Avenue Corridor and its relationship with the rest of the Theater Subdistrict and with the Special Clinton District;
- to create and provide a transition between the Theater Subdistrict and the lower-scale Clinton community to the west;
- (k) to preserve, protect and enhance the scale and character of Times Square, the heart of New York City's entertainment district, and the Core of the Theater Subdistrict, which are characterized by a unique combination of building scale, large illuminated signs and entertainment and entertainment-related uses;
- (l) to preserve, protect and enhance the character of Fifth Avenue as the showcase of New York and national retail shopping;
- (m) to preserve the midblock area north of the Museum of Modern Art for its special contribution to the historic continuity, function and ambience of Midtown;
- (n) to protect and strengthen the economic vitality and competitiveness of the <u>East Midtown Grand Central</u> Subdistrict by facilitating the development of exceptional and sustainable buildings within the Vanderbilt Corridor and enabling improvements to the pedestrian and mass transit circulation network;
- to ensure that development within the Vanderbilt Corridor East
 <u>Midtown Subdistrict</u> occurs on sites that meet sound site planning
 criteria and therefore can accommodate additional density as
 appropriate;
- (p) to protect and strengthen the role of landmark buildings as important features of the East Midtown Subdistrict;
- (Q) (p) to protect and enhance the role of Grand Central Terminal as a major transportation hub within the City, to expand and enhance the pedestrian and mass transit circulation network connecting Grand Central Terminal to surrounding development, to minimize pedestrian congestion and to protect the surrounding area's special character;
- (<u>r</u>)(q) to expand the retail, entertainment and commercial character of the area around Pennsylvania Station and to enhance its role as a major transportation hub in the City;
- (s)(r) to provide freedom of architectural design within limits established to assure adequate access of light and air to the street, and thus to encourage more attractive and economic building forms without the need for special development permissions or "negotiated zoning"; and
- (t)(s) to promote the most desirable use of land and building development in accordance with the District Plan for Midtown and thus conserve the value of land and buildings and thereby protect the City's tax revenues.

81-01 Definitions

For purposes of this Chapter, matter in italics is defined in Sections 12-10, 81-261_or-81-271 or Section 81-613 (Definitions).

81-03 District Plan

The regulations of this Chapter are designed to implement the #Special Midtown District# Plan.

The District Plan includes the following four three maps:

- Map 1 Special Midtown District and Subdistricts
- Map 2 Retail and Street Wall Continuity
- Map 3 Subway Station and Rail Mass Transit Facility Improvement Areas
- Map 4 East Midtown Subdistrict and Subareas

The maps are located in Appendix A of this Chapter and are hereby incorporated and made a part of this Resolution. They are incorporated for the purpose of specifying locations where special regulations and requirements set forth in the text of this Chapter apply.

81-04 Subdistricts <u>and Subareas</u>

In order to carry out the purposes and provisions of this Chapter, five special Subdistricts are established within the #Special Midtown District#. In each of these Subdistricts certain special regulations apply which do not apply in the remainder of the #Special Midtown District#. The Subdistricts are outlined on Map 1 (Special Midtown District and Subdistricts) in Appendix A.

The Subdistricts, together with the Sections of this Chapter specially applying to each, are as follows:

| Sections HavingSpecial Application |
|---------------------------------------|
| 81-50 |
| 81-60 |
| 81-70 |
| 81-80 |
| 81-90 |
| |

The Subdistricts are also subject to all other regulations of the #Special Midtown District# and, where applicable pursuant to Section 81-023, the #Special Clinton District# and the underlying districts, except as otherwise specifically provided in the Subdistrict regulations themselves.

Within the East Midtown Subdistrict, certain special regulations apply to Subareas, which do not apply within the remainder of the Subdistrict. Such Subareas are established, as follows:

Grand Central Transit Improvement Zone Subarea

Park Avenue Subarea

Other Transit Improvement Zone Subarea

Southern Subarea

Northern Subarea

Vanderbilt Corridor Subarea

The combination of the Vanderbilt Corridor Subarea, the Grand Central Transit Improvement Zone Subarea and the portions of the Other Transit Improvement Zone Subarea south of East 48th Street, are hereinafter referred to as the Grand Central Core Area.

These Subareas, as well as the boundary of the Grand Central Core Area, are shown on Map 4 (East Midtown Subdistrict and Subareas) in Appendix A of this Chapter.

81-067

Modification of provisions for minimum base height and street wall location in Historic Districts

Within the Special Midtown District, for any #zoning lot# located in a Historic District designated by the Landmarks Preservation Commission, any applicable provisions relating to minimum base height and #street wall# location requirements as modified in Sections 81-43 (Street Wall Continuity Along Designated Streets), 81-671 (Special street wall requirements) 81-621 (Special street wall requirements) pertaining to the East Midtown Grand Central Subdistrict, 81-75 (Special Street Wall and Setback Requirements) pertaining to the Theater Subdistrict, 81-83 (Special Street Wall Requirements) pertaining to the Fifth Avenue Subdistrict, and 81-90 (SPECIAL REGULATIONS FOR PRESERVATION SUBDISTRICT) pertaining to mandatory #street walls# may be modified pursuant to Sections 23-633 (Street wall location and height and setback regulations in certain districts) and 35-24 (Special Street Wall Location and Height and Setback Regulations in Certain Districts).

81-10 USE REGULATIONS

81-11

Modifications of Use Regulations in Subdistricts

The #use# regulations of the underlying districts are modified in the East Midtown Subdistrict in accordance with the provisions of Section 81-62 (Special Use Provisions), inclusive, are modified in the Theater Subdistrict in accordance with the provisions of Sections 81-72 (Use Regulations Modified) and 81-73 (Special Sign and Frontage Regulations)

and are modified in the Fifth Avenue Subdistrict in accordance with the provisions of Section 81-82 (Special Regulations on Permitted and Required Uses).

81-20 BULK REGULATIONS

81-21

Floor Area Ratio Regulations

The #floor area ratio# regulations of the underlying districts are modified in accordance with the provisions of this Section or Section 81-241 (Maximum floor area ratios for a residential building or the residential portion of a mixed building). However, the provisions of this Section, inclusive, shall not apply to #non-residential buildings# or #mixed buildings# in the East Midtown Subdistrict, where the special #floor area# provisions of Sections 81-62, 81-63, or 81-64 shall apply.

81-21

Maximum floor area ratio for non-residential or mixed buildings

- (a) For #non-residential buildings# or #mixed buildings#, the basic maximum #floor area ratios# of the underlying districts shall apply as set forth in this Section.
- (b) In the #Special Midtown District#, the basic maximum #floor area ratio# on any #zoning lot# may be increased by bonuses or other #floor area# allowances only in accordance with the provisions of this Chapter, and the maximum #floor area ratio# with such additional #floor area# allowances shall in no event exceed the amount set forth for each underlying district in the following table:

 $\begin{array}{c} {\rm MAXIMUM\ FLOOr\ AREA\ ALLOWANCES\ FOR\ SPECIFIED} \\ {\rm FEATURES} \end{array}$

AND MAXIMUM FLOOR AREA RATIOS BY DISTRICTS

[REMOVE GRAND CENTRAL SUBDISTRICT FROM CHART. PROVISIONS REPLACED BY THOSE IN SECTION 81-60]

| Means for Achieving | Max | Maximum #Floor Area Ratio# (FAR) | | | | | | | | | |
|--|--|---|--|----------------------|----------------------|-------------|--------------|--|--|--|--|
| Permit- ted FAR Levels on | | ide the G l istrict | Grand Central Subdistrict | | | | | | | | |
| a #Zoning Lot# | C5P | C6-4 C6-5 M1-6 | C5-2.5 C6-4.5 C6-5.5 C6- 6.5 | C6-7T | C5-3 C6-6 C6-7 | C5-2.5 | C5-3 C6-6 | | | | |
| A. Basic | Maxi | mum FAF | ₹ | | | | | | | | |
| | 8.0 | 10.0 | 12.0 | 14.0 | 15.0 | 12.0 | 15.0 | | | | |
| Maximum Incentives) | As-of-l , #Pub | Right #Flo | oor Area# s# (Section | Allowano n 81-23) | es:(Di | strict-wide | | | | | |
| | | $1.0^{1,2}$ | 1.01,3 | | 1.0^{2} | | | | | | |
| Maximum ' | Total I | FAR with | As-of-Rig | ght Incent | ives | • | | | | | |
| | 8.0 | $11.0^{\scriptscriptstyle 1,2,\underline{7.8}}$ | $13.0^{1,3}$ | 14.0 | 16.0 | 12.0 | 15.0 | | | | |
| Maximum (Incentives) | | | | | | | ride | | | | |
| | | $2.0^{1,\underline{6}.7}$ | 2.4^{1} | | 3.0 | 2.4 | 3.0 | | | | |
| Maximum ' | Total I | FAR with | District- | wide and | As-of-F | ght Incen | tives | | | | |
| | 8.0 | 12.0 | 14.4 | 14.0 | 18.0 | 14.4 | 18.0 | | | | |
| F. Maximum Special Permit #Floor Area# Allowances in Penn Center Subdistrict: Mass Transit Facility Improvement (Section 74-634) | | | | | | | | | | | |
| | | 2.0 | | | 3.0 | | | | | | |
| G. Maximum Total FAR with As-of-Right, District-wide and Penn Center Subdistrict Incentives: | | | | | | | | | | | |
| | | 12.0 | | | 18.0 | | | | | | |
| | H. Maximum As-of-Right #Floor Area# Allowances in Theater Subdistrict: | | | | | | | | | | |
| Develo | pmen | t rights (| FAR) of a | "granting | g site" (| Section 81 | -744) | | | | |
| | | 10.0 | 12.0 | 14.0 | 15.0 | | | | | | |

| | Maximum from "gran (Section 81 | ting sites" | | | | | |
|------------------------|---|---------------|-------------------------|-------------|----------------------|----------------------|-------------------|
| | | 2.0 | 2.4 | 2.8 | 3.0 | | |
| | Inclusiona | ry Housing | g (Section | ns 23-90 a | nd 81-22 |) | , |
| | | 2.0^{4} | | | | | |
| I. | Maximum in Theater | | | of-Right # | Floor Ar | ea# Allo | wances |
| | | 12.0 | 14.4 | 16.8 | 18.0 | | |
| J. | Maximum Avenue Co | #Floor Are | ea# Allow ction 81-7 | vances by A | Authoriz | ation in | Eighth |
| | | 2.4 | | | | | |
| K. | Maximum Authorizat | | with As- | of-Right a | ind Thea | ter Subd | istrict |
| | | 14.4 | 14.4 | 16.8 | 18.0 | | |
| L. | Maximum Subdistric | | ermit #Fl | oor Area# | Allowan | ces in Th | eater |
| Reh | abilitation | of "listed tl | heaters" (| Section 8 | 1-745) | 1 | 1 |
| | | 4.4 | 2.4 | 2.8 | 3.0 | | |
| Μ. | Maximum and As-of- | | | eater Sub | district, l | District-v | vide |
| | 8.0 | 14.4 | 14.4 | 16.8 | 18.0 | | |
| N. | Maximum | FAR of Lo | ts Involv | ing Landr | narks: | | |
| | Maximum (Section 74 | | | | oonusabl | e landma | ark |
| | 8.0 | 10.0 | 12.0 | 14.0 | 15.0 | 12.0 | 15.0 |
| | Developme purposes (| | | a landmar | k lot for | transfer | |
| | 8.0 | 10.0 | 13.0^{5} | 14.0 | 16.0 | 12.0 | 15.0 |
| | Maximum from landr | | | | | | AR) |
| | (a)—an "ac | ljacent lot | "(Section | 74-79) | , | | , |
| | 1.6 | 2.0 | 2.4 | No Limit | No Limit | 2.4 | No- Limit |
| | (b) a "rec | eiving lot" | (Section | 81-634) | | | |
| | | | | | | 1.0 | 1.0 |
| | (c) a "rec | eiving lot" | (Section | 81-635) | | 1 | 1 |
| | | | | | | 9.6 | 6.6 |
| | (d) a "rec 81-635) | eiving lot" | located i | n the Van | derbilt C | orridor (| Section |
| | | | | | | | 15.0 |
| θ. | Maximum Central Pu | | | | | | |
| | | | | | | | 15.0 |
| <u>O.</u> I | P. Maximum Rights from Incentives | n Landma | rk #Zoni | ng Lot#, T | heater S | ubdistric | :t |
| | | | | No | No | | No ⁶ - |

Not available for #zoning lots# located wholly within Theater Subdistrict Core

- Not available within the Eighth Avenue Corridor
- Not available within 100 feet of a #wide street# in C5-2.5 Districts
- Applicable only within that portion of the Theater Subdistrict also located within the #Special Clinton District#
- 12.0 in portion of C6-5.5 District within the Theater Subdistrict Core

- Limited to 21.6 FAR on a "receiving lot" pursuant to Section 81-635 in the Grand Central Subdistrict, and limited to 30.0 FAR on a #zoning lot# located within the Vanderbilt Corridor, pursuant to-Sections 81-635 or 81-64 in the Grand Central Subdistrict
- Not available on west side of Eighth Avenue within the Eighth Avenue Corridor
- 12.0 for #zoning lots# with full #block# frontage on Seventh Avenue and frontage on West 34th Street, pursuant to Section 81-542 (Retention of floor area bonus for plazas or other public amenities)

81-212 Special provisions for transfer of development rights from landmark sites

The provisions of Section 74-79 (Transfer of Development Rights from Landmark Sites) shall apply in the #Special Midtown District#, subject to the modification set forth in this Section and Sections 81-254, 81-266 and 81-277 pertaining to special permits for height and setback modifications, Section 81-747 (Transfer of development rights from landmark theaters) and Section 81-85 (Transfer of Development Rights from Landmark Sites).

The provisions of Section 74-79 pertaining to the meaning of the term "adjacent lot" in the case of lots, located in C5-3, C5-5, C6-6, C6-7 or C6-9 Districts are modified to apply in the #Special Midtown District# where the "adjacent lot" is in a C5-3, C6-6, C6-7, C6-5.5, C6-6.5 or C6-7T District.

The provisions of Paragraph (c) of Section 74-792 as applied in the #Special Midtown District# shall be subject to the restrictions set forth in the table in Section 81-211 on the development rights (FAR) of a landmark "granting lot" for transfer purposes.

Wherever there is an inconsistency between any provision in Section 74-79 and the table in Section 81-211, the table in Section 81-211 shall apply.

[EXISTING TEXT MOVED TO SECTION 81-63]

Within the Grand Central Subdistrict, any transfer of development rights from a landmark site may be made pursuant to either Section 74-79, or Section 81-63 (Transfer of Development Rights from Landmark Sites), but not both.

For #developments# or #enlargements# in C5-3, C6-6, C6-7 and C6-7T Districts, the City Planning Commission may also modify or waive the requirements of Section 23-86 (Minimum Distance Between Legally Required Windows and Walls or Lot Lines) and requirements governing the minimum dimensions of a #court#, where:

- the required minimum distance as set forth in Section 23-86 is provided between the #legally required windows# in the #development# or #enlargement# and a wall or #lot line# on an adjacent #zoning lot# occupied by the landmark; and
- such required minimum distance is provided by a light and air easement on the #zoning lot# occupied by the landmark #building or other structure#, and such easement is acceptable to the Department of City Planning and recorded in the County Clerk's office of the county in which such tracts of land are located.

For #developments# or #enlargements#, on #zoning lots# located in C5-3, C6-6, C6-7 and C6-7T Districts and with frontage on #streets# on which curb cuts are restricted, pursuant to Section 81-44, the Commission may also modify or waive the number of loading berths required pursuant to Section 36-62. In granting such special permit, the Commission shall find that:

- a loading berth permitted by Commission authorization, pursuant to Section 81-44, would have an adverse impact on the landmark #building or other structure# that is the subject of the special permit:
- because of existing #buildings# on the #zoning lot#, there is no other feasible location for the required loading berths; and
- the modification or waiver will not create or contribute to serious traffic congestion or unduly inhibit vehicular and pedestrian movement. For #developments# or #enlargements#, on #zoning lots# located in C5-3, C6-6, C6-7 and C6-7T Districts, the Commission may also modify the dimensions and minimum clear height required for pedestrian circulation space, pursuant to Sections 37-50 and 81-45. In granting such special permit, the Commission shall find that the modification will result in a distribution of #bulk# and arrangement of #uses# on the #zoning lot# that relate more harmoniously with the landmark #building or other structure# that is the subject of the special permit.

81-214

Special provisions within the Vanderbilt Corridor in the Grand Central Subdistrict

[EXISTING TEXT MOVED TO SECTION 81-63]

For #developments# or #enlargements# on #zoning lots# located within the Vanderbilt Corridor, as shown on Map 1 (Special Midtown-District and Subdistricts) of Appendix A of this Chapter, additional #floor area# may be permitted by the City Planning Commission-pursuant to Section 81-635 (Transfer of development rights by special-permit) or Section 81-64 (Special Permit for Grand Central Public-Realm Improvement Bonus), or any combination thereof, up to the maximum permitted #floor area# set forth in the table in Section 81-211 (Maximum floor area ratio for non-residential or mixed buildings), respectively. In no event shall the total #floor area ratio# of the #zoning lot# resulting from such proposed #development# or #enlargement# exceed 30.0.

81-23 Floor Area Bonus for Public Plazas

Within the #Special Midtown District#, for each square foot of #public plaza# provided on a #zoning lot#, the basic maximum #floor area# permitted on that #zoning lot# under the provisions of Section 81-211 (Maximum floor area ratio for non-residential or mixed buildings) may be increased by six square feet, provided that in no case shall such bonus #floor area# exceed a #floor area ratio# of 1.0.

This Section shall be applicable in all underlying districts throughout the #Special Midtown District#, except that there shall be no #floor area# bonus for a #public plaza# that is:

- (a) on #zoning lots# in the C5P District within the Preservation Subdistrict;
- (b) within 50 feet of a #street line# of a designated #street# on which retail or #street wall# continuity is required, pursuant to Sections 81-42 (Retail Continuity Along Designated Streets) or 81-43 (Street Wall Continuity Along Designated Streets);
- on a #zoning lot#, any portion of which is within the Theater Subdistrict Core, as defined in Section 81-71 (General Provisions); and
- (d) on #zoning lots#, any portion of which is in the Grand Central Core Area, as shown on Map 4 (East Midtown Subdistrict and Subareas) in Appendix A of this Chapter, or on #qualifying sites#, as defined in Section 81-613, in any other subarea of the East Midtown Subdistrict the Grand Central Subdistrict.

All #public plazas# provided within the #Special Midtown District# shall comply with the requirements for #public plazas# set forth in Section 37-70, inclusive.

A major portion of a #public plaza# may overlap with a sidewalk widening which may be provided to fulfill the minimum pedestrian circulation space requirements set forth in Section 81-45 (Pedestrian Circulation Space), provided that the overlapping portion of the #public plaza# also conforms to the design standards of Section 37-50 (REQUIREMENTS FOR PEDESTRIAN CIRCULATION SPACE) for a sidewalk widening. Such sidewalk widening may be included in the major portion of a #public plaza# for purposes of calculating the proportional restrictions set forth in Section 37-715.

81-24

Floor Area, Lot Coverage and Building Spacing Regulations for Residential Uses

81-241

Maximum floor area ratios for a residential building or the residential portion of a mixed building

81-25

General Provisions Relating to Height and Setback of Buildings

81-253

Special provisions for <u>the East Midtown Grand Central</u>, Theater, Fifth Avenue, Penn Center and Preservation Subdistricts

The provisions of Sections 81-26 (Height and Setback Regulations) and 81-27 (Alternate Height and Setback Regulations) are supplemented and modified by special provisions applying in the Fifth Avenue Subdistrict, as set forth in Sections 81-81 (General Provisions) and 81-83 (Special Street Wall Requirements) or in the Theater Subdistrict as set forth in Sections 81-71 (General Provisions) and 81-75 (Special Street Wall and Setback Requirements) or in the East Midtown Grand-Central Subdistrict as set forth in Sections 81-61 (General Provisions), 81-66 (Special Height and Setback Regulations), inclusive, or Section 81-671 (Special street wall requirements) and 81-622 (Special height and setback requirements).

The provisions of Sections 81-26 and 81-27 are not applicable in the Preservation Subdistrict, where height and setback is regulated by the provisions of Section 81-90 (SPECIAL REGULATIONS FOR PRESERVATION SUBDISTRICT), or in the Penn Center Subdistrict as set forth in Section 81-532 (Special street wall requirements).

81-254 Special permit for height and setback modifications

In the #Special Midtown District#, the City Planning Commission may modify the special height and setback regulations set forth in this Chapter only in accordance with the following provisions:

Section 74-711 (Landmark preservation in all districts) as modified by the provisions of Sections 81-266 or 81-277 (Special permit for height and

setback modifications)

Section 74-79

(Transfer of Development Rights from Landmark Sites) where development rights are transferred from a landmark site to an adjacent lot in a C5-3, C6-6 or C6-7 District, as modified by Section 81-212, and the total #floor area# on the adjacent lot resulting from such transfer exceeds the basic maximum #floor area ratio# by more than 20 percent. In such cases, the granting of a special permit by the Commission for height and setback

modifications shall be in accordance with the provisions of Sections 81-266 or 81-277

Section 81-066 (Special permit modifications of Section 81-254, Section 81-40 and certain Sections of Article

VII, Chapter 7)

Section 81-632 (Special Permit for transfer of development

rights from landmarks to the Vanderbilt

<u>Corridor Subarea)</u>

Section 81-64 81-633 (Special Permit for-Grand Central public

realm improvements Public Realm

Improvement Bonus)

Section 81-685 (Special Permit to modify Qualifying Site

provisions)

Section 81-635 (Transfer of development rights by special

permit).

81-27

Alternative Height and Setback Regulations - Daylight Evaluation

81-271 Definitions

Daylight Evaluation Chart (DEC)

A graphic tool which permits objective measurements of portions of sky blocked by a #building# when it is viewed from a #vantage point#. There are three #daylight evaluation charts# for use with #street# widths of 60 feet, 75 to 80 feet and 100 feet and over, respectively. All #buildings# are drawn on the appropriate #daylight evaluation chart# to evaluate their compliance with the regulations of Section 81-27 (Alternate Height and Setback Regulations). The three #daylight evaluation charts# are presented in Appendix B Appendix A of this Chapter. A fourth chart, also presented in Appendix B, is available for use for #qualifying sites# in the East Midtown Subdistrict, as defined in Section 81-613, with frontage along Park Avenue.

81-41 General Provisions

The provisions of Section 81-40 (MANDATORY DISTRICT PLAN ELEMENTS) specify mandatory planning and urban design features. Requirements which apply generally or with minor specified exceptions throughout the #Special Midtown District# are fully set forth in the provisions of Section 81-40. For requirements which are not generally applicable but tied to specific locations within the District, the locations where these requirements apply are shown on Map 2 (Retail and Street Wall Continuity) or Map 3 (Subway Station and Rail Mass Transit Facility Improvement Areas) in Appendix A of this Chapter.

The provisions of Section 81-40 are all primarily oriented toward the accommodation and well-being of pedestrians. The requirements pertain to a number of elements which are interrelated and complement one another but are set forth in different sections because they can be treated separately. Sections 81-42 (Retail Continuity along Designated Streets), 81-43 (Street Wall Continuity along Designated Streets) and 81-44 (Curb Cut Restrictions) are a group of sections with closely related purposes concerned with amenity and the well-being and safety of pedestrians. Sections 81-45 to 81-48, inclusive, are all concerned primarily with pedestrian traffic circulation. Major #building# entrances are focal points of heavy pedestrian traffic, so that controls on the locations of these entrances, as set forth in Section 81-48, are closely related to the pedestrian circulation space requirements.

Special district plan requirements for the Penn Center Subdistrict

are set forth in Section 81-50 (SPECIAL REGULATIONS FOR THE PENN CENTER SUBDISTRICT), for the <u>East Midtown Grand Central</u> Subdistrict are set forth in Section 81-60 (SPECIAL REGULATIONS FOR THE <u>EAST MIDTOWN GRAND CENTRAL</u> SUBDISTRICT), for the Theater Subdistrict are set forth in Section 81-70 (SPECIAL REGULATIONS FOR THEATER SUBDISTRICT), for the Fifth Avenue Subdistrict are set forth in Section 81-80 (SPECIAL REGULATIONS FOR FIFTH AVENUE SUBDISTRICT) and for the Preservation Subdistrict are set forth in Section 81-90 (SPECIAL REGULATIONS FOR PRESERVATION SUBDISTRICT).

* * *

81-42 Retail Continuity along Designated Streets

For #buildings developed# or #enlarged# after May 13, 1982, where the ground floor level of such #development# or #enlarged# portion of the #building# fronts upon a designated retail #street# (see Appendix A, Map 2), #uses# within #stories# on the ground floor or with a floor level within five feet of #curb level# shall be limited to retail, personal service or amusement #uses# permitted by the underlying zoning district regulations but not including #uses# in Use Groups 6B, 6E, 7C, 7D, 8C, 8D, 9B, 10B, 11 and 12D or automobile showrooms or plumbing, heating or ventilating equipment showrooms. Museums and libraries shall be permitted. A #building's street# frontage shall be allocated exclusively to such #uses#, except for:

* * :

Special #use# regulations apply along designated retail #streets# located within the boundaries of the Penn Center Subdistrict, the <u>East Midtown Subdistrict</u>, the Theater Subdistrict or the Fifth Avenue Subdistrict and #uses# along such designated #streets# shall be subject to the respective subdistrict retail requirements in Sections 81-531, 81-674, 81-72 and 81-82.

Special ground level and entertainment-related #use# regulations apply to #zoning lots# located within the Theater Subdistrict Core, as defined in Section 81-71 (General Provisions), and such #zoning lots# shall meet the ground level and entertainment-related #use# requirements of Section 81-72 (Use Regulations Modified).

* * *

81-60 SPECIAL REGULATIONS FOR THE <u>EAST MIDTOWN</u> GRAND-CENTRAL SUBDISTRICT

81-61 General Provisions

Special regulations are set forth in this Section in order to protect and strengthen the economic vitality and competitiveness of East Midtown by facilitating the development of exceptional modern and sustainable office towers; enabling improvements to the above- and below-grade pedestrian circulation network; protecting and strengthening the role of landmark buildings as important features of East Midtown; protecting and enhancing the role of Grand Central Terminal as a major transportation hub within East Midtown and the city; expanding and enhancing the pedestrian circulation network connecting the Terminal to surrounding development and minimizing pedestrian congestion; and protecting the surrounding area's iconic character. Such regulations establish special provisions governing maximum floor area, sustainability, urban design and streetscape enhancements, the transfer of development rights from landmarks, and the improvement of the surface and subsurface pedestrian circulation network in the East Midtown Subdistrict.

In order to preserve and protect the character of the Grand Central Subdistrict, as well as to expand and enhance the Subdistrict's extensive pedestrian and mass transit circulation network, and to facilitate the development of exceptional and sustainable buildings within the Vanderbilt Corridor, special regulations are set forth in Section 81-60 (SPECIAL REGULATIONS FOR THE GRAND CENTRAL SUBDISTRICT), inclusive, governing urban design and streetscape relationships, the transfer of development rights from landmarks, and the improvement of the pedestrian and mass transit circulation network.

The regulations of Sections 81-60 (SPECIAL REGULATIONS FOR THE EAST MIDTOWN SUBDISTRICT), inclusive, are applicable only in the East Midtown Grand Central Subdistrict, the boundaries of which are shown on Map 1 (Special Midtown District and Subdistricts) and Map 4 (East Midtown Subdistrict and Subareas) in Appendix A of this Chapter. These regulations supplement or modify the provisions of this Chapter applying generally to the #Special Midtown District#, of which this Subdistrict is a part.

As set forth in Section 81-212 (Special provisions for transfer of development rights from landmark sites), transfer of development rights from landmark sites may be allowed pursuant to Section 81-63.

The provisions of Section 81-23 (Floor Area Bonus for Public Plazas) are inapplicable to any #zoning lot#, any portion of which is located

within the Grand Central Subdistrict.

Where the #lot line# of a #zoning lot# coincides with the boundary of the public place located at the southerly prolongation of Vanderbilt Avenue between East 42nd Street and East 43nd Street, such #lot line# shall be considered to be a #street line# for the purposes of applying the #use#, #bulk# and urban design regulations of this Chapter.

81-611 Applicability of regulations Special use provisions

The provisions of Section 81-60, inclusive, shall apply in the East Midtown Subdistrict as follows:

- (a) Section 81-61, inclusive, sets forth general provisions, applicability and definitions for the East Midtown Subdistrict;
- (b) Section 81-62, inclusive, sets forth special use provisions;
- (c) Section 81-63, inclusive, sets forth special #floor area# provisions for the Vanderbilt Corridor Subarea;
- (d) Section 81-64, inclusive, sets forth special #floor area# provisions for #qualifying sites#;
- (e) Section 81-65, inclusive, sets forth special #floor area# provisions for all other #zoning lots#;
- (f) Section 81-66, inclusive, sets forth certain height and setback modifications to the provisions of Sections 81-26 and 81-27;
- (g) Section 81-67, inclusive, sets forth certain modifications to the mandatory district plan elements of Section 81-40, inclusive; and
- (h) Section 81-68, inclusive, sets forth additional provisions pertaining to #qualifying sites#.

[EXISTING TEXT REPLACED BY TEXT IN SECTION 81-621]

- (a) Except as provided in Paragraph (b) of this Section, within the Vanderbilt Corridor, as shown in on Map 1 (Special Midtown District and Subdistricts) in Appendix A of this Chapter, the #development# of a #building# containing a #transient hotel#, as listed in Use Group 5, or the #conversion# or change of #use# within an existing #building# to a #transient hotel#, shall only be allowed by special permit of the City Planning Commission, pursuant to Section 81-65.
- (b) In the event a casualty damages or destroys a #building# within the Vanderbilt Corridor, that was used as a #transient hotel# as of May 27, 2015, to an extent greater than the limits set forth in Section 52-53 (Buildings or Other Structures in All Districts), such #building# may be reconstructed and used as a #transient hotel# without obtaining a special permit, provided the #floor area# of such reconstructed #building# does not exceed the underlying district #floor area ratio# regulations.

81-612 Applicability along district boundaries

In addition to the requirements set forth in Sections 81-25 (General Provisions Relating to Height and Setback of Buildings) and 81-40 (MANDATORY DISTRICT PLAN ELEMENTS), the provisions of Section 81-60, inclusive, shall apply to a #zoning lot# having 50 percent or more of its #lot area# within the East Midtown Subdistrict. For the purposes of Section 81-60, inclusive, all such #zoning lots# shall be deemed to be entirely within the Subdistrict. If any of the provisions of Sections 81-25, 81-40 and 81-60, inclusive, are in conflict, the regulations of Section 81-60, inclusive, shall govern.

In addition, #zoning lots# with #landmark buildings or other structures# with more than 50 percent of their #lot area# in the Special Midtown District which #abut# the East Midtown Subdistrict boundary, may be considered as part of the Subdistrict for the purposes of transferring development rights pursuant to the applicable provisions of Sections 81-642 or 81-653. However, the maximum amount of #floor area# that may be transferred from a #granting lot#, or portion thereof, located outside the Special Midtown District shall be the maximum #floor area ratio# permitted under the applicable underlying zoning district. For #zoning lots# divided by Subarea boundaries, the provisions of Article 7, Chapter 7 shall apply.

81-613 Definitions

Adjacent lot

For the purposes of Section 81-60, inclusive, an "adjacent lot" is:

- (a) a #zoning lot# that is contiguous to the lot occupied by the designated #landmark building or other structure# or one that is across a #street# and opposite to the lot occupied by such designated #landmark building or other structure#, or, in the case of a #corner lot#, one that fronts on the same #street# intersection as the lot occupied by such #landmark building or other structure#; and
- (b) in C5-3 or C6-6 Districts, a lot contiguous to, or across a #street#

and opposite to another lot or series of lots that, except for the intervention of #streets# or #street# intersections, extend to the lot occupied by such designated #landmark building or other structure#. All such lots shall be in the same ownership (fee ownership or ownership as defined under #zoning lot# in Section 12-10 (DEFINITIONS).

Granting lot

For the purposes of Section 81-60, inclusive, a "granting lot" shall mean a #zoning lot# that contains a #landmark building or other structure#. Such granting lot may transfer development rights pursuant to Sections 81-632 (Special Permit for transfer of development rights from landmarks to the Vanderbilt Corridor Subarea), 81-642 (Transfer of development rights from landmarks to qualifying sites), or 81-653 (Special Permit for transfer of development rights from landmarks to non-qualifying sites).

Landmark #building or other structure#

For the purposes of Section 81-60, inclusive, a "landmark #building or other structure#" shall include any structure designated as a landmark by the Landmarks Preservation Commission pursuant to the New York City Charter and Administrative Code, but shall not include those portions of #zoning lots# used for cemetery purposes, statues, monuments or bridges. No transfer of development rights is permitted pursuant to this Section from those portions of #zoning lots# used for cemetery purposes, or any structures within historic districts, statues, monuments or bridges.

Non-qualifying site

For the purposes of Section 81-60, inclusive, a "non-qualifying site" shall refer to a #zoning lot# that does not meet the criteria for a #qualifying site# and is located in a Subarea other than the Vanderbilt Corridor Subarea.

Qualifying Site

For the purposes of Section 81-60, inclusive, a "qualifying site" shall refer to a #zoning lot#:

- (a) that is not located in the Vanderbilt Corridor Subarea;
- (b) that has frontage along a #wide street#;
- (c) where, at the time of #development#, there are no existing #buildings or other structures# to remain along such #wide street# frontage, or a portion thereof;
- (d) where a #building# is #developed# in accordance with the #floor area# provisions of Section 81-64 (Special Floor Area Provisions for Qualifying Sites);
- (e) where a maximum of 20 percent of the #floor area# permitted on such #zoning lot# is allocated to #residential uses#; and
- (f) where such #building# being #developed# complies with the performance requirements of Section 81-681 (Building Performance Requirements for Qualifying Sites).

Public Realm Improvement Fund

For the purposes of Section 81-60, inclusive, the "Public Realm Improvement Fund" (the "Fund") shall be a separate account established for the deposit of contributions made when #developments# on #qualifying sites# in the East Midtown Subdistrict are planned to exceed the basic maximum #floor area ratio# set forth in Section 81-64 (Special Floor Area Provisions for Qualifying Sites) by utilizing the provisions of either Sections 81-642 (Transfer of development rights from landmarks to Qualifying Sites) or Section 81-643 (Special provisions for retaining non-complying floor area). The Fund shall be utilized, at the discretion of the #Public Realm Improvements Governing Group#, to provide funding to implement improvements to the East Midtown Subdistrict, and in its immediate vicinity.

Public Realm Improvement Fund Floor Price

For the purposes of Section 81-60, inclusive, the "Public Realm Improvement Fund Floor Price" ("Floor Price") shall be a value per square foot of transferrable development rights in the East Midtown Subdistrict, which shall provide a basis for establishing a minimum contribution to the #Public Realm Improvement Fund# As of (date of enactment) the "Floor Price" shall be set at \$393.00 per square foot.

When proposing an adjustment to the Floor Price, the Department of City Planning shall undertake a transferrable development rights valuation study conducted by qualified professionals utilizing industry best practices. The City Planning Commission shall, by rule, review and adjust the Floor Price pursuant to the City Administrative Procedures Act not more than once every three years and not less than once every five years. When proposing an adjustment to the Floor Price, the Department of City Planning shall undertake a transferrable development rights valuation study conducted by qualified professionals utilizing industry best practices.

An applicant, upon written request to the City Planning Commission, may request a transferrable development rights valuation study

to determine any recent changes in market conditions within the Subdistrict. The study must be paid for by the applicant and completed within a one-year timeframe. The Department of City Planning shall initiate the study, to be conducted by qualified professionals utilizing industry best practices and the City Planning Commission shall, by rule, review and adjust the Floor Prince pursuant to the City Administrative Procedures Act.

Public Realm Improvement Fund Governing Group

For the purposes of Section 81-60, inclusive, the "Public Realm Improvement Fund Governing Group" (the "Governing Group") shall be established to administer the #Public Realm Improvement Fund#, and shall consist of nine members: five members shall be representatives of City agencies, appointed by and serving at the pleasure of the Mayor; one member shall be a representative of the Office of the Manhattan Borough President; one member shall be a representative of the City Council district encompassing the largest portion of the East Midtown Subdistrict; one member shall be a representative of Manhattan Community Board 5; and one member shall be a representative of Manhattan Community Board 6.

The Governing Group's purpose shall be to bolster and enhance East Midtown's status as a premier central business district with a high-quality public realm, by allocating funds from the #Public Realm Improvement Fund# to implement above-grade or below-grade public realm improvement projects. The Governing Group shall establish and maintain a Public Realm Improvement Concept Plan ("Concept Plan"), for the purpose of creating a list of priority improvements, and shall have the authority to amend such Concept Plan, and associated list of improvements, as necessary. All priority improvements in the Concept Plan shall meet the criteria set forth in Section 81-683 (Criteria for Improvements in the Public Realm Improvement Concept Plan).

The Governing Group shall adopt procedures for the conduct of its activities, which shall be consistent with the goals of the Subdistrict. All meetings of the Governing Group shall be open to the public with advance notice of all meetings and public hearings provided.

Receiving lot

For the purposes of Section 81-60, inclusive, a "receiving lot" shall mean a #zoning lot# to which development rights of a #granting lot# are transferred. Such receiving lot may receive a transfer of development rights pursuant to Sections 81-632 (Special Permit for transfer of development rights from landmarks to the Vanderbilt Corridor Subarea), 81-642 (Transfer of development rights from landmarks to qualifying sites), or 81-653 (Special Permit for transfer of development rights from landmarks to non-qualifying sites).

81-62

Special <u>Use Provisions</u> Bulk and Urban Design Requirements

[EXISTING TEXT REPLACED BY TEXT IN SECTION 81-611]

In addition to the requirements set forth in Sections 81-25 (General Provisions Relating to Height and Setback of Buildings) and 81-40 (MANDATORY DISTRICT PLAN ELEMENTS), the provisions of this Section shall apply to a #zoning lot# having 50 percent or more of its #lot area# within the Grand Central Subdistrict. For the purposes of this Section, all such #zoning lots# shall be deemed to be entirely within the Subdistrict. If any of the provisions of Sections 81-25, 81-40 and 81-62 are in conflict, the regulations of this Section shall govern:

81-621 Special provisions for transient hotels Special street wall requirements

Within the East Midtown Subdistrict, as shown in on Map 1 (Special Midtown District and Subdistricts) in Appendix A of this Chapter, the #development# of a #building# containing a #transient hotel#, as listed in Use Group 5, or the #conversion# or change of #use# within an existing #building# to a #transient hotel#, shall only be allowed by special permit of the City Planning Commission.

However, in the event a casualty damages or destroys a #building# within the East Midtown Subdistrict that was used as a #transient hotel# as of May 27, 2015 in the Vanderbilt Corridor Subarea or [date of enactment] in other Subareas, and the extent of such damage or destruction is greater than the limits set forth in Section 52-53 (Buildings or Other Structures in All Districts), such #building# may be reconstructed and used as a #transient hotel# without obtaining a special permit, provided the #floor area# of such reconstructed #building# does not exceed the applicable basic maximum #floor area ratio# set forth in Section 81-60, inclusive.

In order to permit such a #transient hotel#, the Commission shall find that such #transient hotel# will:

- (a) be appropriate to the needs of businesses in the vicinity of the East Midtown area; and
- (b) provide on-site amenities and services that will support the area's role as an office district. Such business-oriented amenities and services shall be proportionate to the scale of the #transient hotel#

being proposed, and shall include, but shall not be limited to, conference and meeting facilities, and telecommunication services.

The Commission may prescribe additional conditions and safeguards to minimize adverse effects on the character of the surrounding area.

[EXISTING TEXT REPLACED BY SECTION 81-671]

The requirements of Section 81-43 (Street Wall Continuity Along-Designated Streets) shall be applicable within the Subdistrict, except as modified in this Section.

#Buildings# with frontage on Park, Lexington, Madison and Vanderbilt Avenues, or Depew Place, shall have a #street wall# within 10 feet of the #street line# of such #streets#.

On 42nd Street, the #street wall# shall be at the #street line#. The width of the required #street wall# shall be at least 80 percent of the length of the #front lot line#. The minimum height of such #street walls# without any setback shall be 120 feet above #curb level# or the height of the #building#, whichever is less, and the maximum height shall not exceed 150 feet above #curb level#. Where a #zoning lot# is bounded by the intersection of Park, Lexington, Madison and Vanderbilt Avenues, 42nd Street or Depew Place and any other #street#, these #street wall# height regulations shall apply along the full length of the #zoning lot# along the other #street# or to a distance of 125 feet from the intersection, whichever is less.

Beyond 125 feet from the intersection, the maximum height of the #street wall# above #curb level# shall not exceed 120 feet. For such #building#, the provisions of Section 81-262 (Maximum height of front wall at the street line) shall not be applicable.

However, the ten foot setback requirement of Section 81-263, Paragraph (a), shall apply only to those portions of the #building# above this height.

Location of uses in mixed buildings Special height and setback requirements

For #mixed buildings developed# on #qualifying sites#, the provisions of Section 32-422 (Location of floors occupied by commercial uses) are modified to permit the following #uses#, subject to the underlying zoning district regulations, on the same #story# as, or at any #story# above, #residential uses#, provided that no access exists between such #uses# at any level above the ground floor:

open or enclosed observation decks;

open or enclosed publicly-accessible spaces;

 $\frac{eating\ or\ drinking\ establishments,\ as\ listed\ in\ Use\ Groups\ 6C,}{10A\ and\ 12A;}$

bowling alleys, as listed in Use Group 8A and 12A;

theaters, as listed in Use Group 8A; commercial art galleries, as listed in Use Group 8B;

gymnasiums, used exclusively for basketball, handball, paddleball, racketball, squash and tennis, as listed in Use Group 9A;

wedding chapels and banquet halls, as listed in Use Group 9A;

enclosed skating rinks, as listed in Use Group 12A;

swimming pools and gymnasium #uses# which are #accessory# to any other #use# located within the #building#; and

#physical culture or health establishments# permitted pursuant to Section 73-36.

[EXISTING TEXT REPLACED BY SECTION 81-661]

Within the Subdistrict, the provisions of Sections 81-26 (Height and Setback Regulations-Daylight Compensation) or 81-27 (Alternate Height and Setback Regulations-Daylight Evaluation) shall apply to all #buildings# on a #zoning lot#, except that:

- where such #buildings# are governed by Section 81-26, no #compensating recess# shall be required for the #encroachment# of that portion of the #building# below 150 feet above #curb level#;
- where such #buildings# are governed by Section 81-27, the computation of daylight evaluation shall not include any daylight blockage, daylight credit, profile daylight blockage or available daylight for that portion of the #building# below 150 feet above #curb level#. However, the passing score required pursuant to Paragraph (i) of Section 81-274 shall apply.

Building lobby entrance requirements

[EXISTING TEXT REPLACED BY PARAGRAPH (B) OF SECTION 81-674]

For #buildings developed# or #enlarged# on the ground floor after August 26, 1992, #building# lobby entrances shall be required on each #street# frontage of the #zoning lot# where such #street# frontage is greater than 75 feet in length, except that if a #zoning lot# has frontage on more than two #streets#, #building# entrances shall be required only on two #street# frontages. Each required #building# entrance shall lead directly to the #building# lobby. #Buildings developed# from May 13, 1982, to August 25, 1992, shall be subject to the provisions of Section 81-47 (Major Building Entrances).

Required #building# entrances on opposite #street# frontages shall be connected directly to the #building# lobby by providing a through #block# connection in accordance with Paragraph (h) of Section 37-53 (Design Standards for Pedestrian Circulation Spaces), except that such through #block# connection shall be located at least 50 feet from the nearest north/south #wide street#.

Each required #building# entrance shall include a #building# entrance recess area, as defined in Paragraph (b) of Section 37-53, except that for #developments# or #enlargements# with frontage on Madison or Lexington Avenues or 42nd Street, the width of a #building# entrance recess area shall not be greater than 40 feet parallel to the #street line# and there may be only one #building# entrance recess area on each such #street# frontage.

Curb cut restrictions and loading berth requirements

[EXISTING TEXT REPLACED BY SECTION 81-675]

In addition to the provisions of Section 81-44 (Curb Cut Restrictions), for a #through lot#, the required loading berth shall be arranged so as to permit head-in and head-out truck movements to and from the #zoning lot#.

The maximum width of any curb cut (including splays) shall be 15 feet for one-way traffic and 25 feet for two-way traffic. Curb cuts shall not be permitted on 47th Street between Park and Madison Avenues or on 45th Street between Depew Place and Madison Avenue.

Pedestrian circulation space requirements

[EXISTING TEXT REPLACED BY SECTION 81-676]

Any #development# or #enlargement# within the Grand Central Subdistrict shall be subject to the provisions of Sections 81-45 (Pedestrian Circulation Space), 81-46 (Off-street Relocation or Renovation of a Subway Stair) and 81-48 (Off-street Improvement of Access to Rail Mass Transit Facility), except that:

- (a) no arcade shall be allowed within the Subdistrict;
- within the Subdistrict, a sidewalk widening may be provided only for a #building# occupying an Avenue frontage, provided that such sidewalk widening extends for the length of the full #block# front;
- for #developments# or #enlargements# on #zoning lots# located within the Vanderbilt Corridor, as shown on Map 1 (Special Midtown District and Subdistricts) in Appendix A of this Chapter, up to a maximum of 3,000 square feet of on-site improvements to the public realm provided in accordance with a special permit pursuant to Section 81-635 (Transfer of development rights by special permit) or Section 81-64 (Special Permit for Grand Central Public Realm Improvement Bonus) may be applied toward the pedestrian circulation space requirement.

81-626

Retail continuity requirements

[EXISTING TEXT REPLACED BY PARAGRAPH (a) OF SECTION 81-6741

For #developments# or #enlargements# on #zoning lots# located within the Vanderbilt Corridor, as shown on Map 1 (Special Midtown District and Subdistricts) in Appendix A of this Chapter, where a #building# fronts upon a designated retail #street#, as shown on Map 2 (Retail and & Street Wall Continuity), any portion of such #building's# ground floor level frontage along such designated retail #street# allocated to above- or below-grade public realm improvements provided in accordance with a special permit pursuant to Section 81-635 (Transferof development rights by special permit) or Section 81-64 (Special Permit for Grand Central Public Realm Improvement Bonus) shall be excluded from the retail continuity requirements of Section 81-42 (Retail Continuity along Designated Streets).

Special Floor Area Regulations for the Vanderbilt Corridor Subarea Transfer of Development Rights from Landmark Sites

For #non-residential buildings# or #mixed buildings# in the Vanderbilt Corridor Subarea of the East Midtown Subdistrict, as shown on Map
4 (East Midtown Subdistrict and Subareas) in Appendix A of this Chapter, the basic maximum #floor area ratios# of the underlying-#floor area # allowances only in accordance with the provisions of this Chapter, and the maximum #floor area ratio# on any #zoning lot# may be increased by bonuses or other #floor area# allowances only in accordance with the provisions of this Chapter, and the maximum #floor area ratio# with such additional #floor area# allowances shall in no event exceed the amount set forth for each underlying district in the following table:

| | Means for Achieving Permitted FAR Levels on a #Zoning Lot# for #qualifying sites# | Maximum #Floor Area Ratio# (FAR) |
|----------|--|---|
| <u>A</u> | Basic Maximum FAR | <u>15</u> |
| <u>B</u> | Maximum Special Permit #Floor Area# Allowances: (District-wide Incentives), Subway station improvements (Section 74-634) | 3.0 |
| <u>C</u> | Maximum FAR of Lots Involving Landmarks: | |
| | Maximum FAR of a lot containing non-bonusable landmark (Section 74-711 or as-of-right) | <u>15.0</u> |
| | Development rights (FAR) of a landmark lot for transfer purposes (Section 74-79) | <u>15.0</u> |
| | Maximum amount of transferable development rights (FAR) from a landmark #zoning lot# that may be utilized on: | |
| | (a) an #adjacent lot# (Section 74-79) | No Limit |
| | (b) <u>a #receiving lot# (Section 81-632)</u> | <u>15.0</u> |
| E | Maximum #Floor Area# Allowances by Special Permit for Grand Central public realm improvements (Section 81-633) | 15.0 |
| F | Maximum Total FAR of a Lot with Transferred Development Rights from Landmark #Zoning Lot# and District-wide Incentives | No Limit |

Any transfer of development rights from a landmark site may be made pursuant to either Section 74-79 or Section 81-632 (Special Permit for transfer of development rights from landmarks to the Vanderbilt Corridor Subarea), but not both.

Additional #floor area# may be permitted by the City Planning Commission pursuant to Section 81-632 or Section 81-633 (Special Permit for Grand Central public realm improvements), or any combination thereof, up to the maximum permitted #floor area# set forth in the table above, respectively. In no event shall the total #floor area ratio# of the #zoning lot# resulting from such proposed #development# or #enlargement# exceed 30.0.

[EXISTING TEXT REPLACED BY DEFINITIONS IN SECTION 81-613]

For the purposes of the Grand Central Subdistrict:

A "landmark #building or other structure#" shall include any structure designated as a landmark pursuant to the New York City Charter, but shall not include those portions of #zoning lots# used for cemetery purposes, statues, monuments or bridges. No transfer of development rights is permitted pursuant to this Section from those portions of #zoning lots# used for cemetery purposes, or any structures within historic districts, statues, monuments or bridges.

A "granting lot" shall mean a #zoning lot# which contains a landmark #building or other structure#. Such "granting lot" may transfer development rights pursuant to Sections 81-634 or 81-635 provided that 50 percent or more of the "granting lot" is within the boundaries of the Grand Central Subdistrict.

A "receiving lot" shall mean a #zoning lot# to which development rights of a "granting lot" are transferred. Such "receiving lot" may receive a transfer of development rights pursuant to Sections 81-634 or 81-635 provided that 50 percent or more of the "receiving lot" is within the boundaries of the Grand Central Subdistrict and provided that the "receiving lot" occupies frontage on Madison or Lexington Avenues or 42nd Street, if such "receiving lot" is west of Madison Avenue or east of Lexington Avenue.

81-63

Special provisions for transfers of development rights Requirements for application

All applications for transfers of development rights pursuant to the special permit by the City Planning Commission in Section 81-632 (Special Permit for transfer of development rights from landmarks to the Vanderbilt Corridor Subarea) shall additionally comply with the regulations of this Section.

(a) Requirements for applications

In addition to the land use review application requirements, an application filed with the City Planning Commission for certification pursuant to Section 81-634 (Transfer of development

rights by certification) or special permit pursuant to Section 81-632 (Special Permit for transfer of development rights from landmarks to the Vanderbilt Corridor Subarea) Section 81-635-(Transfer of development rights by special permit) shall be made jointly by the owners of the #granting lot# and #receiving lot# "granting lot" and "receiving lot" and shall include:

- (a)(1) site plan and zoning calculations for the #granting lot# and #receiving lot# "granting lot" and "receiving lot";
- (b)(2) a program for the continuing maintenance of the landmark;
- (e)(3) a report from the Landmarks Preservation Commission concerning the continuing maintenance program of the landmark and, for those "receiving" sites in the immediate vicinity of the landmark, a report concerning the harmonious relationship of the #development# or #enlargement# to the landmark;
- (d) (4) for #developments# or #enlargements# pursuant to-Section 81-635, a plan of any required pedestrian network improvement; and
- (\underbrace{e}) any such other information as may be required by the Commission.

A separate application shall be filed for each transfer of development rights to an independent #receiving lot# "receiving lot" pursuant to Section 81-632 81-63 (Special Permit for transfer of development rights from landmarks Transfer of Development Rights from Landmark Sites).

(b) Conditions and limitations

[INSERT THE FOLLOWING EXISTING TEXT FROM SECTION 81-632]

The transfer of development rights from a <u>#granting lot# to a #receiving lot#</u>, <u>"granting lot" to a "receiving lot,"</u> pursuant to <u>Section 81-632</u> <u>Section 81-63</u>, shall be subject to the following conditions and limitations:

- (a)(1) the maximum amount of #floor area# that may be transferred from a #granting lot# "granting lot" shall be the maximum #floor area# allowed by Section 33-12 for #commercial buildings# on such landmark #zoning lot#, as if it were undeveloped, less the total #floor area# of all existing #buildings# on the landmark #zoning lot#;
- (b) (2) for each #receiving lot#, "receiving lot," the #floor area# allowed by the transfer of development rights under Section 81-632 shall be in addition to the maximum #floor area# allowed by the district regulations applicable to the #receiving lot#, "receiving lot," as shown in the table in Section 81-63 (Special Floor Area Provisions for the Vanderbilt Corridor Subarea) Section 81-211; and
- (e)(3) each transfer, once completed, shall irrevocably reduce the amount of #floor area# that may be #developed# or #enlarged# on the #granting lot# "granting lot" by the amount of #floor area# transferred. If the landmark designation is removed, the #landmark #building or other structure# is destroyed or #enlarged#, or the #zoning lot# with the #landmark building or other structure# "landmark lot" is redeveloped, the #granting lot# "granting lot" may only be #developed# or #enlarged# up to the amount of permitted #floor area# as reduced by each transfer.
- (c) Transfer instruments and notice of restrictions

[INSERT THE FOLLOWING EXISTING TEXT FROM SECTION 81-633]

The owners of the #granting lot# "granting lot" and the #receiving lot# "receiving lot" shall submit to the City Planning Commission a copy of the transfer instrument legally sufficient in both form and content to effect such a transfer. Notice of the restrictions upon further #development# or #enlargement# of the #granting lot# "granting lot" and the #receiving lot# "receiving lot" shall be filed by the owners of the respective lots in the Office of the Register of the City of New York (County of New York), a certified copy of which shall be submitted to the City Planning Commission.

Both the instrument of transfer and the notice of restrictions shall specify the total amount of #floor area# transferred and shall specify, by lot and block numbers, the lots from which and the lots to which such transfer is made.

81-632

Special Permit for transfer of development rights from landmarks to the Vanderbilt Corridor Subarea Conditions and limitations

[INSERT THE FOLLOWING EXISTING TEXT FROM 81-635]

Within the <u>Vanderbilt Corridor Subarea</u> Grand Central Subdistrict Core, as shown on <u>Map 4 (East Midtown Subdistrict and Subareas)</u>

Map 1 (Special Midtown District and Subdistricts) in Appendix A of this Chapter, the City Planning Commission may permit the transfer of development rights from a #granting lot# in the Grand Central Core Area, as shown on Map 4 (East Midtown Subdistricts and Subareas) in Appendix A of this Chapter, to a #receiving lot# "granting lot" to a "receiving lot", and, in conjunction with such transfer, the Commission may permit modifications to #bulk# regulations, mandatory plan elements, and provisions regarding #zoning lots# divided by district boundaries, as set forth in Paragraph (a) of this Section, provided that the Commission determines that the #development# or #enlargement# complies with the conditions of Paragraph (b), the findings of Paragraph (c) and the additional requirements of Paragraph (d) of this Section.

- (a) The Commission may permit:
 - (1) a transfer of development rights from a <u>#granting lot# to a</u> <u>#receiving lot# "granting lot" to a "receiving lot" provided that:</u>
 - (i) for #zoning lots# located within the Vanderbilt Corridor, as shown on Map 1 in Appendix A of this Chapter, the resultant #floor area ratio# on the <u>#receiving lot#</u> <u>"receiving lot"</u> does not exceed 30.0; and
 - (ii) for #zoning lots# outside the Vanderbilt Corridor, the resultant #floor area ratio# on the "receiving lot" does not exceed 21.6;
 - (2) modifications of the provisions of Sections 77-02 (Zoning Lots not Existing Prior to Effective Date or Amendment of Resolution), 77-21 (General Provisions), 77-22 (Floor Area Ratio) and 77-25 (Density Requirements) for any #zoning lot#, whether or not it existed on December 15, 1961, or any applicable subsequent amendment thereto, #floor area# or #dwelling units# permitted by the district regulations which allow a greater #floor area ratio# may be located within a district that allows a lesser #floor area ratio#;
 - (3) in the case of an #enlargement# to an existing #building# utilizing the transfer of development rights from a designated landmark, modifications of the provisions of Sections 81-66 (Special Height and Setback Requirements), 81-671 81-621 (Special street wall requirements), 81-672 (Special height and setback requirements), 81-674 (Ground floor use provisions) 81-623 (Building lobby entrance requirements), 81-675 81-624 (Curb cut restrictions and loading berth requirements), 81-676 81-625 (Pedestrian circulation space requirements), and Sections 81-25 (General Provisions Relating to Height and Setback of Buildings), 81-26 (Height and Setback Regulations-Daylight Compensation) and 81-27 (Alternate Height and Setback Regulations-Daylight Evaluation) in order to accommodate existing structures and conditions;
 - (4) for #zoning lots# of more than 40,000 square feet of #lot area# that occupy an entire #block#, modifications of #bulk# regulations, except #floor area ratio# regulations; and
 - (5) for #zoning lots# located within the Vanderbilt Corridor, modifications, whether singly or in any combination, to:
 - (i) the #street wall# regulations of Sections 81-43 (Street Wall Continuity Along Designated Streets), or 81-671 (Special street wall requirements), inclusive:
 - (ii) the height and setback regulations of Sections 81-26
 (Height and Setback Regulations-Daylight
 Compensation), inclusive, 81-27 (Alternative Height and Setback Regulations-Daylight Evaluation), inclusive, or 81-622 (Special height and setback requirements); or
 - (iii) the mandatory district plan elements of Sections 81-42 (Retail Continuity along Designated Streets), 81-44 (Curb Cut Restrictions), 81-45 (Pedestrian Circulation Space), 81-46 (Off-street Relocation or Renovation of a Subway Stair), 81-47 (Major Building Entrances), 81-48 (Off-street Improvement of Access to Rail Mass Transit Facility), 81-674 (Ground floor use provisions) 81-623 (Building lobby entrance requirements), 81-675 81-624 (Curb cut restrictions and loading berth requirements), 81-676 81-625 (Pedestrian circulation space requirements) or 37-50 (REQUIREMENTS FOR PEDESTRIAN CIRCULATION SPACE), inclusive, except that no modifications to the required amount of pedestrian circulation space set forth in Section 37-51 shall be permitted.

(b) Conditions

As a condition for granting a special permit pursuant to this Section, the design of the #development# or #enlargement# shall include a major improvement of the above- or below-grade, pedestrian or mass transit circulation network in the Grand Central Core Area Subdistrict. However, in the case of #developments# or

#enlargements# on #zoning lots# located within the Vanderbilt Corridor, this condition may be waived by the Commission, where appropriate, or may be deemed to have been met by utilization of the provisions of Section 81-634 81-64 (Special Permit for Grand Central Public Realm Improvement Bonus). The improvement shall increase the general accessibility and security of the network, reduce points of pedestrian congestion and improve the general network environment through connections into planned expansions of the network. The improvement may include, but is not limited to, widening, straightening or expansion of the existing pedestrian network, reconfiguration of circulation routes to provide more direct pedestrian connections between the #development# or #enlargement# and Grand Central Terminal, and provision for direct daylight access, retail in new and existing passages, and improvements to air quality, lighting, finishes and signage.

The special permit application to the Commission shall include information and justification sufficient to provide the Commission with a basis for evaluating the benefits to the general public from the proposed improvement. As part of the special permit application, the applicant shall submit schematic or concept plans of the proposed improvement to the Department of City Planning, as well as evidence of such submission to the Metropolitan Transportation Authority (MTA) and any other entities that retain control and responsibility for the area of the proposed improvement. Prior to ULURP certification of the special permit application, the MTA and any other entities that retain control and responsibility for the area of the proposed improvement shall each provide a letter to the Commission containing a conceptual approval of the improvement including a statement of any considerations regarding the construction and operation of the improvement.

(c) Findings

In order to grant a special permit for the transfer of development rights to a <u>#receiving lot#, "receiving lot,"</u> the Commission shall find that:

- a program for the continuing maintenance of the landmark has been established;
- (2) for any proposed improvement required pursuant to this Section:
 - the improvement to the above- or below-grade pedestrian or mass transit circulation network provided by the #development# or #enlargement# increases public accessibility to and from Grand Central Terminal;
 - (ii) the streetscape, the site design and the location of #building# entrances contribute to the overall improvement of pedestrian circulation within the <u>surrounding area Subdistrict</u> and minimize congestion on surrounding #streets#; and
 - (iii) a program is established to identify solutions to problems relating to vehicular and pedestrian circulation problems and the pedestrian environment within the <u>surrounding area Subdistrict;</u>
- (3) where appropriate, for #developments# or #enlargements# on #zoning lots# located within the Vanderbilt Corridor, the design of the #development# or #enlargement# includes provisions for public amenities including, but not limited to, publicly accessible open spaces, and subsurface pedestrian passageways leading to subway or rail mass transit facilities;
- (4) for #developments# or #enlargements# with a proposed #floor area ratio# in excess of 21.6 on #zoning lots# located within the Vanderbitt Corridor, the #building# has met the ground floor level, building design, sustainable design measures and, for #zoning lots# not located on two #wide streets#, the site characteristic considerations set forth in the applicable conditions and findings of Section 81-633 (Special Permit for Grand Central public realm improvements) Section 81-641 (Additional floor area for the provision of public realm improvements):
- (5) where the modification of #bulk# regulations is proposed:
 - (i) any proposed modification of regulations governing #zoning lots# divided by district boundaries or the permitted transfer of #floor area# will not unduly increase the #bulk# of any #development# or #enlargement# on the "receiving lot," density of population or intensity of #use# on any #block# to the detriment of the occupants of #buildings# on the #block# or the surrounding area;
 - (ii) for #enlargements# to existing #buildings#, any proposed modifications of height and setback requirements and the requirements of Section 81-66 81-62 are necessary because of the inherent constraints or conditions of the existing #building#, that the

modifications are limited to the minimum needed, and that the proposal for modifications of height and setback requirements demonstrates to the satisfaction of the Commission that an integrated design is not feasible for the proposed #enlargement# which accommodates the transfer of development rights due to the conditions imposed by the existing #building# or configuration of the site; and

- (iii) for #developments# or #enlargements# on #zoning lots# of more than 40,000 square feet of #lot area# that occupy an entire #block#, any proposed modifications of #bulk# regulations are necessary because of inherent site constraints and that the modifications are limited to the minimum needed; or
- (6) for #developments# or #enlargements# on #zoning lots#-located within the Vanderbilt Corridor, any proposed modifications to #street walls#, height and setback regulations and mandatory plan elements meet the applicable application requirements and findings set forth in Section 81-634 81-642 (Permitted modifications in conjunction with additional floor area).

(d) Additional requirements

Prior to the grant of a special permit, the applicant shall obtain approvals of plans from the MTA and any other entities that retain control and responsibility for the area of the proposed improvement, and, if appropriate, the applicant shall sign a legally enforceable instrument running with the land, setting forth the obligations of the owner and developer, their successors and assigns, to construct and maintain the improvement and shall establish a construction schedule, a program for maintenance and a schedule of hours of public operation and shall provide a performance bond for completion of the improvement.

The written declaration of restrictions and any instrument creating an easement on privately owned property shall be recorded against such private property in the Office of the Register of the City of New York (County of New York) and a certified copy of the instrument shall be submitted to the City Planning Commission.

No temporary certification of occupancy for any #floor area# of the #development# or #enlargement# on a #receiving lot# "receiving lot" shall be granted by the Department of Buildings until all required improvements have been substantially completed as determined by the Chairperson of the City Planning Commission and the area is usable by the public. Prior to the issuance of a permanent certificate of occupancy for the #development# or #enlargement#, all improvements shall be 100 percent complete in accordance with the approved plans and such completion shall have been certified by letter from the Metropolitan Transportation Authority.

The Commission may prescribe appropriate conditions and safeguards to minimize adverse effects on the character of the surrounding area.

[MOVE EXISTING TEXT TO SECTION 81-631 (b)]

81-633

Special Permit for Grand Central public realm improvements Transfer instruments and notice of restrictions

[INSERT THE FOLLOWING EXISTING TEXT FROM 81-641]

For #developments# and #enlargements# on #zoning lots# located within the Vanderbilt Corridor Subarea, as shown on Map 4 (East Midtown Subdistrict and Subareas) Map 1 (Special Midtown District and Subdistricts) in Appendix A of this Chapter, the City Planning Commission may allow, by special permit, #floor area# in excess of the basic maximum #floor area ratio# established in the table in Section 81-63 (Special Floor Area Provisions for the Vanderbilt Corridor Subarea) Section 81-211 (Maximum floor area ratio for non-residential or mixed buildings), up to the maximum #floor area# set forth in the table, in accordance with the provisions of this Section.

All applications for a special permit for additional #floor area# pursuant to this Section shall include on-site or off-site, above-or below-grade improvements to the pedestrian or mass transit circulation network, or a combination thereof, in the Grand Central Core Area, as shown on Map 4 (East Midtown Subdistricts and Subareas) in Appendix A of this Chapter Grand Central Subdistrict. In addition, requirements pertaining to the ground floor level, building design and sustainable design measures are set forth in this Section in order to ensure that any #development# or #enlargement# receiving additional #floor area# constitutes an exceptional addition to the #Special Midtown District#.

In order for the City Planning Commission to approve a special permit application for additional #floor area#, the Commission shall determine that such #development# or #enlargement# complies with the conditions and application requirements of Paragraph (a), the findings

of Paragraph (b) and the additional requirements of Paragraph (c) of this Section.

(a) Conditions and application requirements

All applications for a special permit for additional #floor area# pursuant to this Section shall include the following:

 Above- or below-grade improvements to the pedestrian or mass transit circulation network.

In order to ensure that the proposed #development# or #enlargement# contributes to the improvement of pedestrian and mass transit circulation in the <u>Grand Central Core Area Grand Central Subdistrict</u>, especially in the vicinity of Grand Central Terminal, any #development# or #enlargement# proposed under the provisions of this Section shall include above- or below-grade public realm improvements.

(i) Where a #development# or #enlargement# proposes the inclusion of above-grade public realm improvements, such improvements may consist of on-site or off-site improvements to the pedestrian circulation network, or a combination thereof.

On-site, above-grade public realm improvements shall consist of open or enclosed publicly accessible spaces, of ample size, provided for public use and enjoyment. Such publicly accessible spaces shall include amenities characteristic of #public plazas# or public atriums, as applicable, and include amenities for the comfort and convenience of the public.

Off-site, above-grade public realm improvements shall consist of major improvements to the public right-of-way that support pedestrian circulation in the areas surrounding Grand Central Terminal. Where the area of such improvements is to be established as a pedestrian plaza, such improvements shall be characteristic of best practices in plaza design, as set forth by the Department of Transportation. Where the area of such improvements is along a #street# accommodating both vehicular and pedestrian access, such improvements shall be characteristic of current best practices in #street# design, as set forth by the Department of Transportation, and include improvements to the right-of-way such as pedestrian amenities, or streetscape, sidewalk, crosswalk and median enhancements.

(ii) Where a #development# or #enlargement# proposes the inclusion of below-grade public realm improvements, such improvements shall consist of on-site or off-site enhancements to the below-grade pedestrian and mass transit circulation network. Such improvements shall be characteristic of current best practice in mass-transit network design, and shall include improvements such as on-site or off-site widening, straightening, expanding or otherwise enhancing the existing below-grade pedestrian circulation network, additional vertical circulation, reconfiguring circulation routes to provide more direct pedestrian connections to subway or rail mass transit facilities, or providing daylight access, retail #uses#, or enhancements to noise abatement, air quality, lighting, finishes or rider orientation in new or existing passageways.

Applications shall include information and justification sufficient to provide the Commission with the basis for evaluating the benefits to the general public; determining the appropriate amount of bonus #floor area# to grant; and determining whether the applicable findings set forth in Paragraph (b) of this Section have been met. Such application materials shall also include initial plans for the maintenance of the proposed improvements.

Where the Metropolitan Transportation Authority or any other City or State agency has control and responsibility for the area of a proposed improvement, the applicant shall submit concept plans for the proposed improvement to such agency and the Commission. At the time of certification of the application, any such agency with control and responsibility for the area of the proposed improvement shall each provide a letter to the Commission containing a conceptual approval of the improvement, including a statement of any considerations regarding the construction and operation of the improvement.

(2) Ground floor level

In order to ensure that the proposed #development# or #enlargement# contributes to the improvement of the pedestrian circulation network in the <u>surrounding area</u> Grand Central Subdistrict, especially in the vicinity of Grand Central Terminal, any #development# or #enlargement#

proposed under the provisions of this Section shall provide enhancements to the ground floor level of the #building#, including, but not limited to, sidewalk widenings, streetscape amenities or enhancements to required pedestrian circulation spaces.

Where a #development# or #enlargement# includes #street# frontage along Madison Avenue or a #narrow street# between East 43rd Street and East 47th Street, sidewalk widenings shall be provided as follows:

- (i) where a #development# or #enlargement# is on a #zoning lot# which occupies the entire #block# frontage along Madison Avenue, a sidewalk widening shall be provided along Madison Avenue, to the extent necessary, so that a minimum sidewalk width of 20 feet is achieved, including portions within and beyond the #zoning lot#. However, no sidewalk widening need exceed 10 feet, as measured perpendicular to the #street line#;
- (ii) where a #development# or #enlargement# is on a #zoning lot# that does not occupy the entire #block# frontage along Madison Avenue, a sidewalk widening shall be provided along Madison Avenue where all existing #buildings# on the #block# frontage have provided such a widening. Such required widening shall match the amount of widened sidewalk provided on adjacent #zoning lots#, provided that no sidewalk widening need exceed 10 feet, as measured perpendicular to the #street line#; or
- (iii) where a #development# or #enlargement# with frontage on a #narrow street# between East 43rd Street and East 47th Street is on a #zoning lot# with a #lot width# of 100 feet or more, as measured along the #narrow street line#, a sidewalk widening shall be provided along such #narrow street#, to the extent necessary, so that a minimum sidewalk width of 15 feet is achieved, including portions within and beyond the #zoning lot#. However, no sidewalk widening need exceed 10 feet, as measured perpendicular to the #street line#.

Applications shall contain a ground floor level site plan, and other supporting documents of sufficient scope and detail to enable the Commission to determine the type of proposed #uses# on the ground floor level, the location of proposed #building# entrances, the size and location of proposed circulation spaces, the manner in which such spaces will connect to the overall pedestrian circulation network and the above- or below-grade public realm improvements required pursuant to this Section and any other details necessary for the Commission to determine whether the applicable findings set forth in Paragraph (b) of this Section have been met.

(3) Building design

In order to ensure that the proposed #development# or #enlargement# contributes to its immediate surroundings, with particular emphasis on Grand Central Terminal, any #development# or #enlargement# proposed under the provisions of this Section shall demonstrate particular attention to the building design, including, but not limited to, the proposed #uses#, massing, articulation and relationship to #buildings# in close proximity and within the Midtown Manhattan skyline.

Applications shall contain materials of sufficient scope and detail to enable the Commission to determine the proposed #uses# within the #building#, as well as the proposed #building bulk# and architectural design of the #building#, and to evaluate the proposed #building# in the context of adjacent #buildings# and the Midtown Manhattan skyline. Such materials shall include a description of the proposed #uses# within the #building#; measured elevation drawings, axonometric views, and perspective views showing such proposed #building# within the Midtown Manhattan skyline; and any other materials necessary for the Commission to determine whether the applicable findings set forth in Paragraph (b) of this Section have been met.

For those #receiving lots# "receiving lots" that are contiguous to a lot occupied by Grand Central Terminal or a lot that is across a #street# and opposite the lot occupied by Grand Central Terminal, or, in the case of a #corner lot#, one that fronts on the same #street# intersection as the lot occupied by Grand Central Terminal, applications shall contain a report from the Landmarks Preservation Commission concerning the harmonious relationship of the #development# or #enlargement# to Grand Central Terminal.

(4) Sustainable design measures

In order to foster the development of sustainable #buildings# in the $\underline{\text{Vanderbilt Corridor Subarea}}$

Subdistrict, any #development# or #enlargement# proposed under the provisions of this Section shall include sustainable design measures, including, but not limited to, enhancements to the energy performance, enhanced water efficiency, utilization of sustainable or locally sourced materials and attention to indoor environmental air quality of the #building#.

Applications shall contain materials of sufficient scope and detail to enable the Commission to determine whether the applicable findings in Paragraph (b) of this Section have been met. In addition, any application shall include materials demonstrating the sustainable design measures of the #building#, including its anticipated energy performance, and the degree to which such performance exceeds either the New York City Energy Conservation Code (NYCECC) or the Building Performance Rating method of the applicable version and edition of American Society of Heating, Refrigerating and Air Conditioning Engineers, Inc., Standard 90.1 (ASHRAE 90.1), as referenced within the NYCECC.

(b) Findings

The Commission shall find that:

- (1) for a #development# or #enlargement# not located on two #wide streets#, the amount of additional #floor area# being granted is appropriate based on the extent to which any or all of the following physical factors are present in the #development# or #enlargement#:
 - (i) direct access to subway stations and other rail mass transit facilities:
 - (ii) the size of the #zoning lot#;
 - (iii) the amount of wide #street# frontage; and
 - (iv) adjacency to the open area above Grand Central Terminal;
- (2) for above-grade improvements to the pedestrian circulation network that are located:
 - (i) on-site, the proposed improvements will, to the extent practicable, consist of a prominent space of generous proportions and quality design that is inviting to the public; improve pedestrian circulation and provide suitable amenities for the occupants; front upon a "street" or a pedestrian circulation space in close proximity to and within view of and accessible from an adjoining sidewalk; provide or be surrounded by active "uses"; be surrounded by transparent materials; provide connections to pedestrian circulation spaces in the immediate vicinity; and be designed in a manner that combines the separate elements within such space into a cohesive and harmonious site plan, resulting in a high-quality public space; or
 - (ii) off-site, the proposed improvements to the public right-of-way, to the extent practicable, will consist of significant street and sidewalk designs that improve pedestrian circulation in the surrounding area; provide comfortable places for walking and resting, opportunities for planting and improvements to pedestrian safety; and create a better overall user experience of the abovegrade pedestrian circulation network that supports the surrounding area Grand Central Subdistrict as a high-density business district. Where the area of such improvement is to be established into a pedestrian plaza that will undergo a public design and review process through the Department of Transportation subsequent to the approval of this special permit, the Commission may waive this finding;
- (3) for below-grade improvements to the pedestrian or mass transit circulation network, the proposed improvements will provide:
 - significant and generous connections from the abovegrade pedestrian circulation network and surrounding #streets# to the below-grade pedestrian circulation network;
 - (ii) major improvements to public accessibility in the below-grade pedestrian circulation network between and within subway stations and other rail mass transit facilities in and around Grand Central Terminal through the provision of new connections, or the addition to or reconfiguration of existing connections; or
 - (iii) significant enhancements to the environment of subway stations and other rail mass transit facilities including daylight access, noise abatement, air quality improvement, lighting, finishes, way-finding or rider orientation, where practicable;

- (4) the public benefit derived from the proposed above- or below-grade improvements to the pedestrian or mass transit circulation network merits the amount of additional #floor area# being granted to the proposed #development# or #enlargement# pursuant to this special permit;
- (5) the design of the ground floor level of the #building#:
 - (i) contributes to a lively streetscape through a combination of retail #uses# that enliven the pedestrian experience, ample amounts of transparency and pedestrian connections that facilitate fluid movement between the #building# and adjoining public spaces; and demonstrates consideration for the location of pedestrian circulation space, #building# entrances, and the types of #uses# fronting upon the #street# or adjoining public spaces;
 - (ii) will substantially improve the accessibility of the overall pedestrian circulation network, reduce points of pedestrian congestion and, where applicable, establish more direct and generous pedestrian connections to Grand Central Terminal; and
 - (iii) will be well-integrated with on-site, above or belowgrade improvements required by this Section, where applicable and practicable;
- (6) the design of the proposed #building#:
 - ensures light and air to the surrounding #streets# and public spaces through the use of setbacks, recesses and other forms of articulation, and the tower top produces a distinctive addition to the Midtown Manhattan skyline which is well-integrated with the remainder of the #building#;
 - (ii) demonstrates an integrated and well-designed facade, taking into account factors such as #street wall# articulation and fenestration, that creates a prominent and distinctive #building# which complements the character of the surrounding area, especially Grand Central Terminal; and
 - (iii) involves a program that includes an intensity and mix of #uses# that are harmonious with the type of #uses# in the surrounding area;
- (7) the proposed #development# or #enlargement# comprehensively integrates sustainable measures into the #building# and site design that:
 - (i) meet or exceed best practices in sustainable design; and
 - (ii) will substantially reduce energy usage for the #building#, as compared to comparable #buildings#; and
- (8) in addition:
 - (i) the increase in #floor area# being proposed in the #development# or #enlargement# will not unduly increase the #bulk#, density of population or intensity of #uses# to the detriment of the surrounding area; and
 - (ii) all of the separate elements within the proposed #development# or #enlargement#, including above- or below-grade improvements, the ground floor level, #building# design, and sustainable design measures, are well—integrated and will advance the applicable goals of the #Special Midtown District# described in Section 81-00 (GENERAL PURPOSES).

(c) Additional requirements

Prior to the grant of a special permit pursuant to this Section, and to the extent required by the Metropolitan Transportation Authority (MTA) or any other City or State agencies with control and responsibility for the area in which a proposed improvement is to be located, the applicant shall execute an agreement, setting forth the obligations of the owner, its successors and assigns, to establish a process for design development and a preliminary construction schedule for the proposed improvement; construct the proposed improvement; where applicable, establish a program for maintenance; and, where applicable, establish a schedule of hours of public access for the proposed improvement. Where the MTA, or any other City or State agencies with control and responsibility for the area of a proposed improvement, deems necessary, such executed agreement shall set forth obligations of the applicant to provide a performance bond or other security for completion of the improvement in a form acceptable to the MTA or any other such agencies.

Where the proposed #development# or #enlargement# proposes an off-site improvement located in an area to be acquired by a City or State agency, the applicant may propose a phasing plan to sequence the construction of such off-site improvement. To determine if such phasing plan is reasonable, the Commission

may consult with the City or State agency that intends to acquire the area of the proposed improvement.

Prior to obtaining a foundation permit or building permit from the Department of Buildings, a written declaration of restrictions, in a form acceptable to the Chairperson of the City Planning Commission, setting forth the obligations of the owner to construct, and, where applicable, maintain and provide public access to public improvements provided pursuant to this Section, shall be recorded against such property in the Office of the Register of the City of New York (County of New York). Proof of recordation of the declaration of restrictions shall be submitted in a form acceptable to the Department of City Planning.

Except where a phasing plan is approved by the City Planning Commission, no temporary certificate of occupancy shall be granted by the Department of Buildings for the portion of the #building# utilizing bonus #floor area# granted pursuant to the provisions of Section 81-633 (Special Permit for Grand Central public realm improvements) Section 81-64 (Special Permit for Grand Central Public Realm Improvement Bonus) until the required improvements have been substantially completed, as determined by the Chairperson of the City Planning Commission, acting in consultation with the MTA, or any other City or State agencies with control and responsibility for the area where a proposed improvement is to be located, where applicable, and such improvements are usable by the public. Such portion of the #building# utilizing bonus #floor area# shall be designated by the Commission in drawings included in the declaration of restrictions filed pursuant to this paragraph.

No permanent certificate of occupancy shall be granted by the Department of Buildings for the portion of the #building# utilizing bonus #floor area# until all improvements have been completed in accordance with the approved plans, as determined by the Chairperson, acting in consultation with the MTA, or any other City or State agencies with control and responsibility for the area where a proposed improvement is to be located, where applicable.

The Commission may prescribe appropriate conditions and safeguards to minimize adverse effects on the character of the surrounding area.

[MOVE EXISTING TEXT TO SECTION 81-631 (c)]

81-634

Permitted modifications in conjunction with additional floor area

Transfer of development rights by certification

[INSERT THE FOLLOWING EXISTING TEXT FROM 81-642]

In conjunction with the grant of a special permit pursuant to $\underline{Section~81-633~(Special~Permit~for~Grand~Central~public~realm~improvements)}$ Section 81-641 (Additional floor area for the provision of public-realm improvements), the City Planning Commission may permit modifications to #street walls#, height and setback regulations and mandatory plan elements, as set forth in Paragraph (a) of this Section, provided that the Commission determines that the application requirements set forth in Paragraph (b) and the findings set forth in Paragraph (c) of this Section are met.

- (a) The Commission may modify the following, whether singly or in any combination:
 - (1) the #street wall# regulations of Sections 81-43 (Street Wall Continuity Along Designated Streets) or 81-671 81-621 (Special street wall requirements), inclusive;
 - (2) the height and setback regulations of Sections 81-26 (Height and Setback Regulations-Daylight Compensation), inclusive, 81-27 (Alternative Height and Setback Regulations-Daylight Evaluation), inclusive, or 81-66 81-622 (Special height and setback requirements); or
 - (3) the mandatory district plan elements of Sections 81-42 (Retail Continuity along Designated Streets), 81-44 (Curb Cut Restrictions), 81-45 (Pedestrian Circulation Space), 81-46 (Off-street Relocation or Renovation of a Subway Stair), 81-47 (Major Building Entrances), 81-48 (Off-street Improvement of Access to Rail Mass Transit Facility), 81-674 (Ground floor use provisions) 81-623 (Building lobby entrance requirements), 81-675 81-624 (Curb cut restrictions and loading berth requirements), 81-676 81-625 (Pedestrian circulation space requirements) or 37-50 (REQUIREMENTS FOR PEDESTRIAN CIRCULATION SPACE), inclusive, except that no modifications to the required amount of pedestrian circulation space set forth in Section 37-51 shall be permitted.

(b) Application requirements

Applications for a special permit for modifications pursuant to this Section shall contain materials, of sufficient scope and detail, to enable the Commission to determine the extent of the proposed modifications. In addition, where modifications to #street wall# or height and setback regulations are proposed, any application shall contain the following materials, at a minimum:

- (1) drawings, including but not limited to, plan views and axonometric views, that illustrate how the proposed #building# will not comply with the #street wall# regulations of Section 81-43 (Street Wall Continuity Along Designated Streets), or as such provisions are modified pursuant to Section 81-671 81-621 (Special street wall requirements), as applicable, and that illustrate how the proposed #building# will not comply with the height and setback regulations of Sections 81-26 (Height and Setback Regulations Daylight Compensation) or 81-27 (Alternate Height and Setback Regulations Daylight Evaluation), or as such provisions are modified pursuant to Section 81-66 81-622 (Special height and setback requirements), as applicable;
- (2) where applicable, formulas showing the degree to which such proposed #building# will not comply with the length and height rules of Section 81-26, or as such provisions are modified pursuant to Section 81-66 81-622; and
- (3) where applicable, #daylight evaluation charts# and the resulting daylight evaluation score showing the degree to which such proposed #building# will not comply with the provisions of Section 81-27 or as such provisions are modified pursuant to Section 81-66 81-622.

(c) Findings

The Commission shall find that such proposed modifications:

- (1) to the mandatory district plan elements will result in a better site plan for the proposed #development# or #enlargement# that is harmonious with the mandatory district plan element strategy of the #Special Midtown District#, as set forth in Section 81-41 (General Provisions); and
- (2) to the #street wall# or height and setback regulations will result in an improved distribution of #bulk# on the #zoning lot# that is harmonious with the height and setback goals of the #Special Midtown District# set forth in Section 81-251 (Purpose of height and setback regulations).

The Commission may prescribe appropriate conditions and safeguards to minimize adverse effects on the character of the surrounding area.

[EXISTING TEXT DELETED]

Within the Grand Central Subdistrict, the City Planning Commission may allow by certification:

- (a) a transfer of development rights from a "granting lot" to a "receiving lot" in an amount not to exceed a #floor area ratio# of 1.0 above the basic maximum #floor area ratio# allowed by the applicable district regulations on the "receiving lot," provided that a program for the continuing maintenance of the landmark approved by the Landmarks Preservation Commission has been established; and
- (b) in conjunction with such transfer of development rights, modification of the provisions of Sections 77-02 (Zoning Lots not Existing Prior to Effective Date or Amendment of Resolution), 77-21 (General Provisions), 77-22 (Floor Area Ratio) and 77-25 (Density Requirements), as follows:

For any "receiving lot," whether or not it existed on December 15, 1961, or any applicable subsequent amendment thereto, #floor area# or #dwelling units# permitted by the applicable district regulations which allow a greater #floor area ratio# may be located on a portion of such "receiving lot" within a district which allows a lesser #floor area ratio#, provided that the amount of such #floor area# or #dwelling units# to be located on the side of the district boundary permitting the lesser #floor area ratio# shall not exceed 20 percent of the basic maximum #floor area ratio# or number of #dwelling units# of the district in which such #bulk# is to be located.

81-635

Transfer of development rights by special permit

[EXISTING TEXT MOVED TO SECTION 81-632]

81-64

Special Floor Area Provisions for Qualifying Sites
Special Permit for Grand Central Public Realm Improvement
Bonus

For #non-residential buildings# or #mixed buildings# on #qualifying sites# in the East Midtown Subdistrict, the basic maximum #floor area ratios# of the underlying-districts shall apply as set forth in this Section. Such basic maximum #floor area ratio# on any #zoning lot# may be increased by bonuses or other #floor area# allowances only in accordance with the provisions of this Chapter, and the maximum #floor area ratio# with such additional #floor area# allowances shall in no event exceed the amount set forth for each underlying district in the following table:

MAXIMUM FLOOR AREA RATIOS AND ALLOWANCES FOR QUALIFYING SITES

| | Means for Achieving Permitted FAR Levels on a #Zoning Lot# for #qualifying sites# | Grand C Transit Improve Zone Sul | ment | Park Ave Subarea | | Other Transit Improvement Zone Subarea | | Southern Subarea | | Northern Subarea | |
|----------|---|---|--------------|---------------------|-------------|--|----------------------------|--------------------------------|--------------|--------------------------------|----------------------------|
| | | <u>C5-2.5</u> | <u>C5-3</u> | <u>C5-2.5</u> | <u>C5-3</u> | <u>C5-2.5</u> <u>C6-4.5</u> | <u>C5-3</u> <u>C6-6</u> | <u>C5-2.5</u> <u>C6-4.5</u> | C5-3 C6-6 | <u>C5-2.5</u> <u>C6-4.5</u> | <u>C5-3</u> <u>C6-6</u> |
| A | Basic Maximum FAR | | | | | | | | | | |
| | | 12 | <u>15</u> | 12 | <u>15</u> | 12 | <u>15</u> | <u>12</u> | <u>15</u> | 12 | <u>15</u> |
| <u>B</u> | Minimum #Floor Area# Allo | wances thr | ough identi | fied transit | improvem | ents (Section | on 81-641) i | f exceeding | base max | imum FAR | |
| | | 2.7 | 2.7 | = | = | 2.3 | 2.3 | = | = | Ξ | = |
| <u>C</u> | Maximum #Floor Area# Allo | owances thr | ough ident | ified transit | improvem | ents (Section | on 81-641) | | | | |
| | | 5.4 | 5.4 | = | = | 4.6 | 4.6 | = | = | = | = |
| D | Maximum amount of transf (Section 81-642) | erable deve | lopment rig | ghts (FAR) f | from landm | ark #zonin | g lots# that | may be ut | ilized on a | #qualifying | g site# |
| | | 12.3 | 9.3 | 11 | <u>10</u> | 8.7 | 5.7 | 9.6 | 6.6 | <u>6</u> | 3 |
| E | Maximum as-of-right #Floor | r Area Ratio | o# on #qual | ifying sites | #_ | | | | | | |
| | | 27 | 27 | 23 | <u>25</u> | 23 | <u>23</u> | 21.6 | 21.6 | <u>18</u> | 18 |
| F | Maximum FAR for transit is | mprovemen | t special pe | ermit (Section | on 81-644) | | | | | • | |

| | | <u>3</u> | <u>3</u> | Ξ | = | <u>3</u> | <u>3</u> | Ξ | = | = | = |
|----------|--|-----------|-----------|-----------|-----------|-----------|-----------|----------|------|----------|----------|
| <u>G</u> | G Maximum FAR for public concourse special permit (Section 81-645) | | | | | | | | | | |
| | | <u>3</u> | <u>3</u> | <u>3</u> | <u>3</u> | <u>3</u> | 3 | <u>3</u> | 3 | <u>3</u> | <u>3</u> |
| H | Maximum Total FAR on a #qualifying site# | | | | | | | | | | |
| | | <u>30</u> | <u>30</u> | <u>26</u> | <u>28</u> | <u>26</u> | <u>26</u> | 24.6 | 24.6 | 21 | 21 |

[EXISTING TEXT DELETED]

In order to facilitate the development of exceptional and sustainable #buildings# within the Vanderbilt Corridor as well as improvements to the pedestrian and mass transit circulation network in the vicinity of Grand Central Terminal, for #developments# and #enlargements# on #zoning lots# located within the Vanderbilt Corridor, as shown in on Map 1 (Special Midtown District and Subdistricts) in Appendix A of this Chapter, the City Planning Commission may permit:

- (a) additional #floor area# for the provision of on-site or offsite, aboveor below-grade improvements to the pedestrian or mass transitcirculation network in the Grand Central Subdistrict, in accordance with the provisions of Section 81-641 (Additional floorarea for the provision of public realm improvements); and
- (b) in conjunction with additional #floor area# granted pursuant to Section 81-641, modifications to #street wall# regulations, height and setback regulations and mandatory district plan elements, provided such modifications are in accordance with the provisions of Section 81-642 (Permitted modifications in conjunction with additional floor area);

81-641 Additional floor area for Transit Improvements on Qualifying Sites Additional floor area for the provision of public realminary

All #developments# on #qualifying sites# located within the Grand Central Transit Improvement Zone Subarea, or the Other Transit Improvement Zone Subarea, as shown on Map 4 (East Midtown Subdistrict and Subareas) in Appendix A of this Chapter, that exceed the basic #floor area ratio# set forth in Row A of the table in Section 81-64 (Special Floor Area Provisions for Qualifying Sites) shall comply with the provisions of this Section.

The Chairperson of the City Planning Commission shall allow, by certification, #floor area# on a #qualifying site# to be increased above the applicable basic maximum #floor area ratio# provided that such resulting increase in #floor area ratio# is not less than the minimum specified in Row B of Section 81-64, nor more than the maximum specified in Row C of such table, as applicable, and further provided that a public realm improvement, or a combination of public realm improvements, will be constructed in the Grand Central Transit Improvement Zone Subarea, or the Other Transit Improvement Zone Subarea, in accordance with the provisions of this Section.

- (a) The following requirements shall be completed prior to application for certification by the Chairperson:
 - (1) The applicant shall select a public realm transit improvement project that has been identified on the Priority Improvement List in Section 81-682 (Priority Improvement List for Qualifying Sites) and is commensurate with the minimum #floor area# required, and results in a #floor area ratio# increase not exceeding the maximum #floor area ratio# permitted to be achieved through the provisions of this Section. The process for such selection is also set forth in Section 81-682:
 - (2) The applicant shall submit concept plans for the proposed transit improvement to the Chairperson and any applicable City or State agencies with jurisdiction over and control of the proposed improvement;
 - (3) The applicant shall obtain and provide to the Chairperson a conceptual approval of the improvement from any applicable City or State agencies with jurisdiction over and control of the proposed improvement in letter form, wherein such agencies state that such improvements meet the technical requirements set forth in Section 81-682; and
 - (4) the applicant shall execute agreements and legally enforceable instruments running with the land, setting forth the obligations of the owner and developer, their successors and assigns, to design and construct the improvement in accordance with the requirements of the applicable City or State agencies with jurisdiction over and control of the

proposed improvement. A certified copy of such legal instruments shall be sent to the Chairperson.

- (b) The following items shall be submitted to the Chairperson as part of an application for certification:
 - (1) zoning calculations for the proposed #development# on the #qualifying site# showing the additional #floor area# associated with the completion of such transit improvement; and
 - (2) drawings, including but not limited to plans, sections, elevations, three-dimensional projections or other drawings deemed necessary or relevant by the Chairperson for the transit improvement.

The Chairperson shall allow, by certification, a reduction in, or waiver of the minimum #floor area ratio# required pursuant to Row B of Section 81-64, where there are an insufficient number of available projects on the Priority Improvement List in Section 81-682. The Chairperson shall also allow, by certification, the maximum #floor area ratio# for a #qualifying site# to be increased beyond the limit set forth in Row C in the Table of Section 81-64, where the Metropolitan Transportation Authority requires improvements to the 5th Avenue and East 53rd Street Station to be combined in order to adequately phase improvements and avoid practical difficulties in operating the station.

When an applicant has submitted materials to the Chairperson that satisfy the requirements of paragraphs (a) and (b) of this Section, the Chairperson shall certify to the Department of Buildings that a #development# on a #qualifying site# is in compliance with the provisions of this Section. Such certification shall be a precondition to the issuance of any foundation permit or new building permit by the Department of Buildings allowing a #development# on a #qualifying site# in the Grand Central Transit Improvement Zone Subarea, or the Other Transit Improvement Zone Subarea.

No temporary certificate of occupancy shall be granted by the Department of Buildings for the portion of the #building# identified as utilizing the additional #floor area# granted pursuant to the provisions of this Section until the Chairperson of the City Planning Commission, acting in consultation with the applicable City or State agencies having jurisdiction over and control of the proposed improvement, has certified that the improvements are substantially complete and usable by the public. Such portion of the #building# shall be designated by the applicant in drawings included in the instruments filed pursuant to Paragraph (b) of this Section.

No permanent certificate of occupancy shall be granted by the Department of Buildings for the portion of the #building# utilizing such additional #floor area# until the improvements have finally been completed in accordance with the approved plans and such final completion has been approved by the Chairperson, acting in consultation with the applicable City or State agencies having jurisdiction over and control of the proposed improvement.

[EXISTING TEXT MOVED TO 81-633]

81-642

Transfer of development rights from landmarks to Qualifying Sites

Permitted modifications in conjunction with additional floor area

The Chairperson of the City Planning Commission shall allow, by certification, a transfer of development rights from #zoning lots# occupied by #landmark buildings or other structures# within the East Midtown Subdistrict to a #qualifying site#, provided that the provisions of this Section are met.

- (a) The transfer of development rights shall be subject to the following conditions:
 - (1) For #qualifying sites# in the Grand Central Transit
 Improvement Zone Subarea, or the Other Transit
 Improvement Zone Subarea, as shown on Map 4 (East
 Midtown Subdistrict and Subareas), the applicant shall
 comply with the provisions of Section 81-641 (Additional floor
 area for Transit Improvements) prior to, or in conjunction
 with, meeting the requirements of this Section.

- (2) The maximum amount of #floor area# that may be transferred from a #granting lot# shall be the applicable basic maximum #floor area# set forth in Section 81-64 (Special Floor Area Provisions for Qualifying Sites), less the total #floor area# of all existing #buildings# on the landmark #zoning lot#, and any previously transferred #floor area#. In no event shall a #granting lot# transfer any previously granted bonus #floor area# received for subway station improvements, #publicly accessible open areas# or the provision of district improvements pursuant to the provisions of this Chapter, or any preceding regulations.
- (3) For each #receiving lot#, the increased #floor area# allowed by the transfer of development rights pursuant to this Section shall not exceed the amount resulting in the maximum #floor area ratio# set forth in Row D of the table in Section 81-64.
- (4) Each transfer, once completed, shall irrevocably reduce the amount of #floor area# that may be #developed# or #enlarged# on the #granting lot# by the amount of #floor area# transferred. If the landmark designation is removed from the #landmark building or other structure#, the #landmark building or other structure# is destroyed or #enlarged#, or the #zoning lot# with the #landmark building or structure# is redeveloped, the #granting lot# may only be #developed# or #enlarged# up to the amount of permitted #floor area# as reduced by each transfer.
- (5) The owners of the #granting lot# and the #receiving lot# shall submit to the Chairperson a copy of the transfer instrument legally sufficient in both form and content to effect such a transfer. Notice of the restrictions upon further #development# or #enlargement# of the #granting lot# and the #receiving lot# shall be filed by the owners of the respective lots in the Office of the Register of the City of New York (County of New York), a certified copy of which shall be submitted to the Chairperson.
 - Both the transfer instrument and the notices of restrictions shall specify the total amount of #floor area# transferred and shall specify, by lot and block numbers, the #granting lot# and the #receiving lot# that are a party to such transfer.
- (6) A contribution shall be deposited by the applicant into the #Public Realm Improvement Fund#. Such contribution shall be equal to the greater of:
 - (i) 20 percent of the sales price of the transferred #floor area#; or
 - (ii) an amount equal to 20 percent of the #Public Realm Improvement Fund Floor Price# multiplied by the amount of transferred #floor area#.
- (b) An application filed with the Chairperson for certification pursuant to this Section shall be made jointly by the owners of the #granting lot# and #receiving lot#. The following items shall be submitted to the Chairperson as part of an application for certification:
 - (1) For #qualifying sites# in the Grand Central Transit
 Improvement Zone Subarea, or the Other Transit
 Improvement Zone Subarea, materials that are sufficient to
 demonstrate compliance with the provisions of Section 81-641
 (Additional floor area for transit improvements on qualifying
 sites);
 - (2) site plans and zoning calculations for the #granting lot# and #receiving lot#;
 - (3) materials to demonstrate the establishment of a program for the continuing maintenance of the #landmark building or other structure#;
 - (4) a report from the Landmarks Preservation Commission concerning the continuing maintenance program of the #landmark building or other structure#; and
 - (5) for those #receiving lots# that are contiguous to a lot occupied by Grand Central Terminal or a lot that is across a #street# and opposite the lot occupied by Grand Central Terminal, or, in the case of a #corner lot#, one that fronts on the same #street# intersection as the lot occupied by Grand Central Terminal, a report from the Landmarks Preservation Commission concerning the harmonious relationship of the #development# to Grand Central Terminal.

When an applicant has submitted materials to the Chairperson that satisfy the requirements of paragraphs (a) and (b) of this Section, the Chairperson shall certify to the Department of Buildings that a #development# on a #qualifying site# is in compliance with the provisions of this Section.

The execution and recording of such instruments and the payment of such non-refundable contribution shall be a precondition to the filing for or issuing of any building permit allowing more than the basic

maximum #floor area ratio# for such #development# on a #qualifying site#.

A separate application shall be filed for each transfer of development rights to an independent #receiving lot # pursuant to this Section.

[EXISTING TEXT MOVED TO SECTION 81-634]

1-643

Special provisions for retaining non-complying floor area

A #non-complying commercial building# with #non-complying floor area# constructed prior to December 15, 1961 may be demolished and reconstructed on a #qualifying site# to retain the amount of pre-existing #non-complying floor area# in accordance with the applicable district #bulk# regulations of this Chapter, upon certification by the Chairperson of the City Planning Commission to the Department of Buildings first, that prior to demolition, such #non-complying commercial building# complies with the provisions of Paragraph (a) of this Section, as applicable, and, subsequently, prior to reconstruction, the proposed #development# complies with the applicable provisions of Paragraph (b) of this Section.

(a) A #non-complying commercial building# may be demolished to reconstruct pre-existing #non-complying floor area# pursuant to the provisions of Paragraph (b) of this Section, provided that calculations of the amount of #non-complying floor area# in such existing #non-complying commercial building# to be replaced in such reconstructed #building# shall be submitted to the Chairperson. Such calculations shall be shown on either the #building's# construction documents previously submitted for approval to the Department of Buildings at the time of such #building's# construction, #enlargement#, or subsequent alterations, as applicable; or on an as-built drawing set completed by a licensed architect prior to such #building's# demolition.

For the purpose of calculating the amount of #non-complying floor area# to be retained on #zoning lots# with multiple existing #buildings# at the time of application, the maximum amount of #non-complying floor area# that is able to be reconstructed shall be equivalent to the #floor area# of the #zoning lot# at the time of application, less the total #floor area# of all existing #buildings# to remain.

Certification pursuant to the provisions of Paragraph (a) of this Section shall be a precondition to the issuance of any demolition permit by the Department of Buildings for a #zoning lot# reconstructing #non-complying floor area#. Such certification shall set forth the calculation of the amount of #non-complying floor area# which may be reconstructed pursuant to Paragraph (b) of this Section, as determined by the Chairperson.

- (b) Upon certification pursuant to Paragraph (a) of this Section, a #building# may reconstruct the amount of pre-existing #non-complying floor area# calculated pursuant to such certification, provided that:
 - (1) All requirements for #qualifying sites# set forth in the definition in Section 81-613 (Definitions), inclusive are met;
 - (2) A contribution shall be deposited by the applicant into the #Public Realm Improvement Fund#. Such contribution shall be an amount equal to 20 percent of the #Public Realm Improvement Fund Floor Price# multiplied by the amount of such pre-existing #non-complying floor area#.

The payment of the non-refundable contribution to the #East Midtown District Improvement Fund# pursuant to the provisions of Paragraph (b) of this Section, shall be a precondition to the issuance of any foundation permit or new building permit by the Department of Buildings allowing a #development# on a #qualifying site# or other site.

Any proposed #floor area# in the reconstructed #building# beyond the amount contained in the pre-existing #non-complying building# shall be obtained by utilizing the applicable provisions of Section 81-64 (Special Floor Area Provisions for Qualifying Sites). For the purposes of applying the provisions of such Section, the reconstructed #floor area ratio# shall be considered the basic maximum #floor area ratio#.

<u>81-644</u> Special Permit for Transit Improvements

For #qualifying sites# located in the Grand Central Transit Improvement Zone Subarea, or the Other Transit Improvement Zone Subarea, as shown on Map 4 (East Midtown Subdistrict and Subareas) in Appendix A of this Chapter, the City Planning Commission may permit an increase in the amount of #floor area ratio# permitted on such #zoning lots#, up to the amount specified in Row F of the table in Section 81-64 (Special Floor Area Provisions for Qualifying Sites), as applicable, where subway station improvements are made in accordance with the provisions of Sections 81-292 (Subway station improvements) and Section 74-634 (Subway station improvements in Downtown Brooklyn and in Commercial Districts of 10 FAR and above in Manhattan).

As a pre-condition to applying for such special permit, an applicant shall demonstrate that the maximum as-of-right #floor area ratio# set forth in Row E of the table in Section 81-64 has been achieved prior to, or in conjunction with the special permit application.

81-645 Special Permit for a Public Concourse

For #qualifying sites#, the City Planning Commission may permit an increase in the amount of #floor area ratio# permitted on such #zoning lots#, up to the amount specified in Row G of the table in Section 81-64 (Special Floor Area Provisions for Qualifying Sites), as applicable, where an above-grade public concourse, in the form of an open or enclosed, publicly accessible space for public use and enjoyment, is provided on the #qualifying site#. Such publicly accessible spaces shall include amenities that are characteristic of #public plazas# or public atriums, as applicable, for the comfort and convenience of the public.

As a pre-condition to applying for such special permit, an applicant shall demonstrate that the maximum as-of-right #floor area ratio# set forth in Row E of the table in Section 81-64 has been achieved prior to, or in conjunction with the special permit application.

In order for the City Planning Commission to approve a special permit application for additional #floor area#, the Commission shall determine that such #development# complies with the conditions and application requirements of Paragraph (a), the findings of Paragraph (b) and the additional requirements of Paragraph (c) of this Section.

- (a) Applications shall include information and justification sufficient to provide the Commission with the basis for: evaluating the benefits to the general public; determining the appropriate amount of increased #floor area# to grant; and determining whether the applicable findings set forth in Paragraph (b) of this Section have been met. Such application materials shall also include initial plans for the maintenance of the proposed improvements.
- (b) The Commission shall find that:
 - (1) to the extent practicable, the open or enclosed public concourse will: consist of a prominent space of generous proportions and quality design that is inviting to the public; improve pedestrian circulation and provide suitable amenities for the occupants; front upon a #street# or a pedestrian circulation space in close proximity to and within view of, and accessible from, an adjoining sidewalk; provide or be surrounded by active #uses#; be surrounded by transparent materials; provide connections to pedestrian circulation spaces in the immediate vicinity; and be designed in a manner that combines the separate elements within such space into a cohesive and harmonious site plan, resulting in a high-quality public space; and
 - (2) the public benefit derived from the proposed public concourse merits the amount of additional #floor area# being granted to the proposed #development# pursuant to this special permit;
- (c) Prior to obtaining a foundation permit or building permit from the Department of Buildings, a written declaration of restrictions, in a form acceptable to the Chairperson of the City Planning.

 Commission, setting forth the obligations of the owner to construct, and, where applicable, maintain and provide public access to public improvements provided pursuant to this Section, shall be recorded against such property in the Office of the Register of the City of New York (County of New York). Proof of recordation of the declaration of restrictions shall be submitted in a form acceptable to the Department of City Planning.

No temporary certificate of occupancy shall be granted by the Department of Buildings for the portion of the #building# utilizing increased #floor area# granted pursuant to the provisions of this Section until the required improvements have been substantially completed, as determined by the Chairperson of the City Planning Commission, and such improvements are usable by the public. Such portion of the #building# utilizing increased #floor area# shall be designated by the Commission in drawings included in the declaration of restrictions filed pursuant to this paragraph.

No permanent certificate of occupancy shall be granted by the Department of Buildings for the portion of the #building# utilizing increased #floor area# until all improvements have been completed in accordance with the approved plans, as determined by the Chairperson.

81-65 <u>Special Floor Area Provisions for All Other Sites</u> Special Permit for Transient Hotels

For #non-residential buildings# or #mixed buildings# on #non-qualifying sites# in the East Midtown Subdistrict, the basic maximum #floor area ratios# of the underlying-districts shall apply as set forth in this Section. Such basic maximum #floor area ratio# on any #zoning lot# may be increased by bonuses or other #floor area# allowances only

in accordance with the provisions of this Chapter, and the maximum #floor area ratio# with such additional #floor area# allowances shall in no event exceed the amount set forth for each underlying district in the following table:

| Row | Means for achieving permitted FAR on a #zoning lot# for all | Grand C Core Ar | <u>Central</u> rea | Any other Areas | |
|----------|--|----------------------------|--------------------------------|--------------------|--------------------------------|
| | other sites | <u>C5-3</u> <u>C6-6</u> | <u>C5-2.5</u> <u>C6-4.5</u> | C5-3 C6-6 | <u>C5-2.5</u> <u>C6-4.5</u> |
| <u>A</u> | Basic Maximum FAR | <u>15</u> | <u>12</u> | <u>15</u> | 12 |
| <u>B</u> | Additional FAR for provision of a #public plaza# (Section 81-651) | = | = | 1 | 1 |
| <u>C</u> | Total as-of-right FAR | <u>15</u> | 12 | <u>16</u> | <u>13</u> |
| D | Additional FAR for subway station improvements through special permit (Section 81-652) | 3 | 2.4 | 3 | 2.4 |
| E | Maximum FAR of a #landmark or other structure# for transfer purposes (Section 74-79) | <u>15</u> | 12 | <u>16</u> | 13 |
| F | Maximum amount of transferable development rights from a landmark #zoning lot# that may be utilized on an #adjacent lot# (Section 74-79) | No limit | 2.4 | No limit | 2.4 |
| <u>G</u> | Maximum FAR permitted on an #adjacent lot# | No limit | 14.4 | No limit | 14.4 |

[EXISTING TEXT REPLACED BY TEXT IN SECTION 81-621

Within the Vanderbilt Corridor, as shown on Map 1 (Special Midtown District and Subdistricts) in Appendix A of this Chapter, the City Planning Commission may permit the #development# of a #building#containing a #transient hotel#, as listed in Use Group 5, or may permit the #conversion# or change of #use# within an existing #building# to a #transient hotel#, provided the Commission finds that the proposed #transient hotel# will:

- (a) be appropriate to the needs of businesses in the vicinity of Grand Central Terminal; and
- (b) provide on-site amenities and services that will support the area's role as an office district. Such business-oriented amenities and services shall be proportionate to the scale of the #transient hotel# being proposed, and shall include, but shall not be limited to, conference and meeting facilities, and telecommunication services.

The Commission may prescribe additional conditions and safeguards to minimize adverse effects on the character of the surrounding area.

<u>81-651</u>

Floor area bonus for public plazas

For #non-qualifying sites# in Subareas outside the Grand Central Core Area, as shown on Map 4 (East Midtown Subdistrict and Subareas) in Appendix A of this Chapter, the basic maximum #floor area ratio# permitted on such #zoning lots# shall be increased, up to the amount specified in Row B of the table in Section 81-65 (Special Floor Area Provisions for All Other Sites), where a #public plaza# is provided in accordance with the provisions of Section 81-23 (Floor Area Bonus for Public Plazas).

<u>81-652</u>

Floor area bonus for subway station improvements

For #non-qualifying sites#, the City Planning Commission may permit an increase in the amount of #floor area ratio# permitted on such #zoning lots#, up to the amount specified in Row D of the table in Section 81-65 (Special Floor Area Provisions for All Other Sites), as applicable, where subway station improvements are made in accordance with the provisions of Sections 81-292 (Subway station

improvements) and Section 74-634 (Subway station improvements in Downtown Brooklyn and in Commercial Districts of 10 FAR and above in Manhattan).

81-653

Special Permit for transfer of development rights from landmarks to non-qualifying sites

For #non-qualifying sites#, the City Planning Commission may permit the transfer of development rights from a #granting lot# to a #receiving lot#, pursuant to the provisions of Section 74-79 (Transfer of Development Rights from Landmark Sites), provided that:

- (a) the maximum amount of #floor area# that may be transferred from a #granting lot# shall be the applicable basic maximum #floor area# set forth in Section 81-65 (Special Floor Area Provisions for All Other Sites), less the total #floor area# of all existing #buildings# on the landmark #zoning lot#, and any previously transferred #floor area#. In no event shall a #granting lot# transfer any previously granted bonus #floor area# received for subway station improvements, #publicly accessible open areas# or the provision of district improvements pursuant to the provisions of this Chapter, or any preceding regulations;
- (b) for each #receiving lot#, the increased #floor area# allowed by the transfer of development rights pursuant to this Section shall not exceed the amount resulting in the maximum #floor area ratio# set forth in Row F of the table in Section 81-65; and
- (c) each transfer, once completed, shall irrevocably reduce the amount of #floor area# that may be #developed# or #enlarged# on the #granting lot# by the amount of #floor area# transferred.

81-66 Special Height and Setback Requirements

For #buildings# which are #developed# or #enlarged# within the East Midtown Subdistrict, the applicable height and setback regulations of Sections 81-26 (Height and Setback Regulations –Daylight Compensation), inclusive, and 81-27 (Alternative Height and Setback Regulations – Daylight Evaluation), inclusive, are modified by the provisions of this Section, inclusive.

81-661

Height and setback modifications for buildings in the Grand Central Core Area

[RELOCATED TEXT FROM SECTION 81-622]

Within the Grand Central Core Area, as shown on Map 4 (East Midtown Subdistricts and Subareas) in Appendix A of this Chapter, the provisions of Sections 81-26 (Height and Setback Regulations-Daylight Compensation) or 81-27 (Alternate Height and Setback Regulations-Daylight Evaluation) shall apply to all #buildings# on a #zoning lot#, except that:

- (a) where such #buildings# are governed by Section 81-26, no #compensating recess# shall be required for the #encroachment# of that portion of the #building# below 150 feet above #curb level#; or
- (b) where such #buildings# are governed by Section 81-27, the computation of daylight evaluation shall not include any daylight blockage, daylight credit, profile daylight blockage or available daylight for that portion of the #building# below 150 feet above #curb level#. However, the passing score required pursuant to Paragraph (i) of Section 81-274 shall apply.

81-662 Daylight Compensation modifications for qualifying sites

#Buildings# on #qualifying sites# in the East Midtown Subdistrict using the daylight compensation method of height and setback regulations may modify the provisions of Section 81-26 (Height and Setback Regulations-Daylight Compensation) as follows:

- (a) for the purposes of determining permitted #encroachments# and #compensating recesses# pursuant to Section 81-264 (Encroachments and compensating recesses):
 - (1) no #compensating recess# shall be required where #encroachments#, or portions thereof, are provided on the portion of the #building# below a height of 150 feet, as measured from #curb level#;
 - (2) #compensating recesses# provided for #encroachments#, or portions thereof, above a height of 400 feet, as measured from #curb level#, need not comply with the provisions of Paragraph (c)(1) of Section 81-264. In lieu thereof, for any portion of the #building# located above a height of 400 feet, the amount of #compensating recess# required for any particular level of the #building# shall be equal to the amount of #encroachment# provided at such level. The remaining provisions of Paragraph (c) of Section 81-264 shall continue to apply to such #compensating recess#; and
 - (3) For #buildings# on #qualifying sites# with frontage along Vanderbilt Avenue, a portion of Vanderbilt Avenue may be

considered part of the #zoning lot# for the purposes of determining permitted #encroachments# and #compensating recesses#. Such modified #zoning lot# shall be constructed by shifting the westerly boundary of the #zoning lot# to the westerly #street line# of Vanderbilt Avenue, and by prolonging the #narrow street lines# to such new westerly boundary. The Vanderbilt Avenue portion of such modified #zoning lot# may be considered a #compensating recess# for encroachments along such #building's narrow street frontage zone#, provided that any portion of the #building# fronting along Vanderbilt Avenue above a height of 100 feet, as measured from #curb level#, is setback a minimum 15 feet from the Vanderbilt Avenue #street line#, and further provided that the #street frontage zone# calculation along Park Avenue shall not include Vanderbilt Avenue;

- (b) for the purposes of determining the permitted length of
 #encroachments# pursuant to Section 81-265 (Encroachment
 limitations by length and height rules) the minimum length of
 recess required by Formula 2 in Paragraph (c) shall be modified to
 20 percent of the length of the #front lot line#; and
- (c) for #buildings# on #qualifying sites# with frontage along Park
 Avenue, as an alternative to the setback requirements of Table A,
 B, or C in Paragraph (b) of Section 81-263 (Standard setback
 requirements), the Park Avenue wall of such #building# shall be
 set back behind the applicable #setback line# to the depth of the
 #setback line# required at that particular height, in accordance
 with the applicable requirements of Table D of this Section.

Table D

SETBACK REQUIREMENTS ON STREETS AT LEAST 140 WIDE Depth of #Setback Line# from #Street Line# at Stated Heights above #Curb Level#.

| <u>Height</u> | Depth of #Setback Line# | <u>Height</u> | Depth of #Setback Line# |
|---------------|-------------------------------|------------------|-------------------------------|
| 210 | 0.00 | <u>470</u> | <u>29.75</u> |
| 220 | 1.00 | 480 | 30.50 |
| 230 | 2.50 | 490 | 31.50 |
| 240 | 4.25 | <u>500</u> | 32.00 |
| 250 | <u>5.50</u> | <u>510</u> | 33.00 |
| <u>260</u> | 7.00 | <u>520</u> | <u>33.50</u> |
| <u>270</u> | <u>8.75</u> | <u>530</u> | <u>34.50</u> |
| 280 | 10.00 | <u>540</u> | <u>35.00</u> |
| <u>290</u> | <u>11.25</u> | <u>550</u> | <u>35.50</u> |
| 300 | <u>12.75</u> | <u>560</u> | <u>36.00</u> |
| 310 | 14.25 | <u>570</u> | <u>37.00</u> |
| 320 | <u>15.25</u> | <u>580</u> | <u>37.50</u> |
| <u>330</u> | <u>16.25</u> | <u>590</u> | <u>38.00</u> |
| 340 | <u>17.50</u> | <u>600</u> | <u>38.50</u> |
| <u>350</u> | <u>18.75</u> | <u>610</u> | <u>39.00</u> |
| <u>360</u> | <u>19.75</u> | <u>620</u> | <u>39.75</u> |
| <u>370</u> | 21.00 | <u>630</u> | 40.25 |
| <u>380</u> | 21.75 | <u>640</u> | 41.00 |
| 390 | 23.00 | <u>650</u> | 41.50 |
| 400 | <u>23.75</u> | <u>660</u> | 41.75 |
| 410 | <u>25.00</u> | <u>670</u> | 42.25 |
| 420 | <u>25.75</u> | <u>680</u> | 43.00 |
| 430 | <u>26.75</u> | 690 | 43.50 |
| 440 | <u>27.50</u> | <u>700</u> | 43.75 |
| 450 | 28.50 | 710 | 44.25 |
| 460 | <u>29.25</u> | <u>Above 710</u> | * _ |

*For every 10 feet of height above 710 feet, the depth shall increase by one foot.

81-663 Daylight Evaluation modifications for qualifying sites

#Buildings# on #qualifying sites# in the East Midtown Subdistrict using the daylight evaluation method of height and setback regulations may modify the provisions of Section 81-27 (Alternate Height and Setback Regulations-Daylight Evaluation) as follows:

- (a) for the purposes of calculating the daylight evaluation score pursuant to Section 81-274 (Rules for determining the daylight evaluation score):
 - (1) the computation of daylight evaluation shall not include any daylight blockage or profile daylight blockage for that portion of the #building# above the curved line representing 70 degrees in the applicable Daylight Evaluation Charts, and below a height of 150 feet above #curb level#;
 - (2) the computation of unblocked daylight squares which are below the curved line representing an elevation of 70 degrees, pursuant to Paragraph (c) of Section 81-274, may apply along designated #streets# where #street wall# continuity is required;
 - (3) the profile penalty for #profile encroachment#, set forth in Paragraph (a) of Section 81-274, shall not apply; and
 - (4) the provisions of Paragraph (i) of Section 81-274 shall be modified to require an overall passing score of 66 percent. However for #qualifying sites# with existing #buildings# with #non-complying floor area# to be reconstructed pursuant to the provisions of Section 81-643 (Special provisions for retaining non-complying floor area), the overall passing score of the #zoning lot#, as existing on [date of enactment], may be utilized as the passing score for the proposed #development# on the #qualifying site#;
- (b) for #buildings# on #qualifying sites# with frontage along
 Vanderbilt Avenue, a portion of Vanderbilt Avenue may be
 considered part of the #zoning lot# for the purposes of
 constructing the #daylight evaluation chart# pursuant to Section
 81-272 (Features of the Daylight Evaluation Chart). Such modified
 #zoning lot# shall be constructed by shifting the westerly
 boundary of the #zoning lot# to the westerly #street line# of
 Vanderbilt Avenue, and by prolonging the #narrow street lines# to
 such new westerly boundary. Such modified #zoning lot# may be
 utilized to create a modified pedestrian view along Vanderbilt
 Avenue and intersecting #narrow streets# provided that:
 - (1) any portion of the #building# fronting along Vanderbilt
 Avenue above a height of 100 feet, as measured from #curb
 level#, is setback a minimum 15 feet from the Vanderbilt
 Avenue #street line#;
 - (2) #vantage points# along Vanderbilt Avenue are taken 30 feet
 west of the westerly #street line# instead of the #center line
 of the street#; and
 - (3) #vantage points# along #narrow streets# are taken from the corner of the modified #zoning lot#; and
- (c) for #buildings# with frontage along Park Avenue:
 - (1) for the purposes of establishing #vantage points# along
 Park Avenue to construct a #daylight evaluation chart#
 pursuant to the provisions of Section 81-272 (Features of
 the Daylight Evaluation Chart), the definition of #centerline
 of the street#, as set forth in Section 81-271 (Definitions),
 shall be modified along Park Avenue to be a line 70 feet
 from, and parallel to, the Park Avenue #street line# of the
 #zoning lot#; and
 - (2) for the purpose of plotting #buildings# on the #daylight evaluation chart# pursuant to Section 81-273 (Rules for plotting buildings on the daylight evaluation chart), Chart 4 (Daylight Evaluation Diagram Park Avenue) in Appendix B of this Chapter, shall be utilized in lieu of the chart for #streets# 100 feet or more in width.

81-67 Special Mandatory District Plan Element Requirements

For #buildings# which are #developed# or #enlarged# within the East Midtown Subdistrict, the applicable provisions of Section 81-40 (MANDATORY DISTRICT PLAN ELEMENTS) shall be modified in accordance with the provisions of this Section, inclusive.

81-671 Special street wall requirements

[RELOCATED TEXT FROM SECTION 81-621]

The requirements of Section 81-43 (Street Wall Continuity Along Designated Streets) shall be applicable within the Subdistrict, except as modified in this Section.

#Buildings# with frontage on Park, Lexington, Madison and Vanderbilt Avenues, or Depew Place in the Grand Central Core Area, as shown on Map 4 (East Midtown Subdistrict and Subareas) in Appendix A of this Chapter, shall have a #street wall# within 10 feet of the #street line# of such #streets#.

On 42nd Street, the #street wall# shall be at the #street line#. The width of the required #street wall# shall be at least 80 percent of the length of the #front lot line#. The minimum height of such #street walls# without any setback shall be 120 feet above #curb level# or the height of the #building#, whichever is less, and the maximum height shall not exceed 150 feet above #curb level#. Where a #zoning lot# is bounded by the intersection of Park, Lexington, Madison and Vanderbilt Avenues, 42nd Street or Depew Place and any other #street#, these #street wall# height regulations shall apply along the full length of the #zoning lot# along the other #street# or to a distance of 125 feet from the intersection, whichever is less.

Beyond 125 feet from the intersection, the maximum height of the #street wall# above #curb level# shall not exceed 120 feet. For such #building#, the provisions of Section 81-262 (Maximum height of front wall at the street line) shall not be applicable.

However, the ten foot setback requirement of Section 81-263, Paragraph (a), shall apply only to those portions of the #building# above this height.

81-672 Sidewalk widenings

All sidewalk widenings provided pursuant to the provisions of this Section shall be improved as sidewalks to Department of Transportation standards, shall be at the same level as the adjoining public sidewalks, and shall be accessible to the public at all times. The design provisions set forth in Paragraph (f) of Section 37-53 (Design Standards for Pedestrian Circulations Spaces) shall apply, except as modified in this Section. All sidewalk widenings provided in accordance with the provisions of this Section shall constitute pedestrian circulation space, as required pursuant to Section 81-45 (Pedestrian Circulation Space).

- (a) Mandatory sidewalk widenings along Madison and Lexington
 Avenues
 - #Developments# on #qualifying sites# with frontage along Madison and Lexington Avenues, shall provide mandatory sidewalk widenings as follows:
 - (1) where such #development# is on a #zoning lot# which occupies the entire #block# frontage, a sidewalk widening shall be provided to the extent necessary so that a minimum sidewalk width of 20 feet is achieved, including portions within and beyond the #zoning lot#. However, no sidewalk widening need exceed 10 feet, as measured perpendicular to the #street line#;
 - (2) where such #development# is on a #zoning lot# which does not occupy the entire #block# frontage, a sidewalk widening shall be provided where all existing #buildings# on the #block# frontage have provided such a widening. Such required widening shall match the amount of widened sidewalk provided on adjacent #zoning lots#, provided that no sidewalk widening need exceed 10 feet, as measured perpendicular to the #street line#.
- (b) Permitted sidewalk widenings

Sidewalk widenings may be provided, in accordance with the applicable size and design standards established in Section 37-50 (Pedestrian Circulation Space):

- (1) along #narrow streets# in the Grand Central Subarea, as shown on Map 4, for #developments# and #enlargements# on #zoning lots# with a #lot width# of 100 feet or more, as measured along such #narrow street line#; and
- (2) where a #street wall#, or portions thereof, is permitted to be located beyond the #street line# pursuant to the applicable provisions of Section 81-671 (Special Street Wall Requirements), inclusive.
- (c) Permitted obstructions

In the Grand Central Subarea, as shown on Map 4, awnings and canopies shall be permitted obstructions within a sidewalk widening provided that no structural posts or supports are located within any portion of the sidewalk or such widening.

<u>81-673</u> <u>Mass transit access</u>

For #developments# on #qualifying sites# in the Grand Central Transit Improvement Zone Subarea, or the Other Transit Improvement Zone Subarea, as shown on Map 4 (East Midtown Subdistricts and Subareas) in Appendix A of this Chapter, involving ground level construction shall provide on certain #zoning lots# a transit easement volume on such #zoning lot# for public access between the #street# and the below-grade subway station or rail mass transit facility.

Prior to filing any applications with the Department of Buildings

for an excavation permit, foundation permit, new building permit or alteration permit for a #development# or #enlargement#, the owner of the #zoning lot# shall file an application with the Metropolitan Transportation Authority (MTA) and the Chairperson of the City Planning Commission requesting a certification as to whether or not a transit easement volume is required on the #zoning lot#.

Within 60 days after receipt of such application, the MTA and the Chairperson shall jointly certify whether or not a transit easement volume is required on the #zoning lot#. Failure to certify within the 60-day period will release the owner from any obligation to provide a transit easement volume on such #zoning lot#.

When the MTA and the Chairperson indicate that a transit easement volume is required, the owner shall submit a site plan showing a proposed location and size of the transit easement volume that would provide access between the #street# and the below-grade subway station or rail mass transit facility and be compatible with the proposed #development# or #enlargement# on the #zoning lot# for joint approval and final certification by the MTA and the Chairperson. The MTA and the Chairperson shall comment on such site plan within 45 days after its receipt and may, within such 45 day period or following its expiration, permit the granting of an excavation permit while the location and size of the transit easement volume is being finalized. Upon joint approval of a site plan by the MTA and the Chairperson, copies of such certification shall be forwarded by the City Planning Commission to the Department of Buildings.

Legal instruments creating a transit easement volume shall be executed and recorded in a form acceptable to the City. The execution and recording of such instruments shall be a precondition to the issuance of any foundation permit, new building permit, or alteration permit by the Department of Buildings allowing a #development# or #enlargement#.

If a transit easement volume is required on the #zoning lot#, pursuant to the provisions of this Section, an off-street subway or rail mass transit access improvement may be constructed and maintained by either the owner of the #development# or #enlargement#, or the MTA, as follows:

- (a) where such mass transit access improvement is constructed and maintained by the owner of the #development# or #enlargement#:
 - (1) each square foot of mass transit access may constitute three square feet of pedestrian circulation space required pursuant to Section 81-45 (Pedestrian Circulation Space), not to exceed 3,000 square feet. Such mass transit access shall be measured in accordance with the provisions of Section 81-48 (Off-street Improvement of Access Rail Mass Transit Facility), and shall comply with the following:
 - (i) such mass transit access shall be improved to the standards set forth in Section 81-48 and shall be approved by the MTA;
 - (ii) where the #building's# lobby abuts such mass transit access, in addition to mass transit access to the #street#, such mass transit access shall provide a direct connection to the #building's# lobby which is open during normal business hours; and
 - (iii) such mass transit access shall provide directional #signs# in accordance with the provisions of Section 81-412 (Directions signs). Such #signs# shall be exempt from the maximum #surface area# of non-illuminated signs permitted by Section 32-642 (Non-illuminated signs): and
 - (2) No temporary certificate of occupancy shall be granted by the Department of Buildings for the #building# until the Chairperson of the City Planning Commission, acting in consultation with the MTA, has certified that the improvements are substantially complete and usable by the public.
- (b) where such mass transit access is constructed and maintained by the MTA:
 - (1) where construction of the transit easement volume by the MTA is not contemporaneous with the construction of the #development#:
 - (i) any underground walls constructed along the #front lot line# of a #zoning lot# shall contain a knockout panel, not less than twelve feet wide, below #curb level# down to the bottom of the easement. The actual location and size of such knockout panel shall be determined through consultation with the MTA; and
 - (ii) temporary construction access shall be granted to the MTA on portions of the #zoning lot# outside of the transit easement volume, as necessary, to enable construction within and connection to the transit easement volume; and

(2) in the event that the MTA has approved of obstructions associated with the #development# or #enlargement# within the transit easement volume, such as #building# columns or footings, such construction and maintenance shall exclude any such obstructions within the transit easement volume.

The floor space occupied by any transit easement volume shall not count as #floor area#.

81-674 Ground floor use provisions

(a) Within the Vanderbilt Corridor Subarea

[RELOCATED TEXT FROM SECTION 81-626]

For #developments# or #enlargements# on #zoning lots# located within the Vanderbilt Corridor Subarea, as shown on Map 4 (East Midtown Subdistrict and Subareas) in Appendix A of this Chapter, where a #building# fronts upon a designated retail #street#, as shown on Map 2 (Retail and & Street Wall Continuity), any portion of such #building's# ground floor level frontage along such designated retail #street# allocated to above- or below-grade public realm improvements provided in accordance with a special permit pursuant to Section 81-632 (Special Permit for transfer of development rights from landmarks to the Vanderbilt Corridor Subarea) or Section 81-633 (Special Permit for Grand Central public realm improvements) shall be excluded from the retail continuity requirements of Section 81-42 (Retail Continuity along Designated Streets).

(b) Within the Grand Central Core Area

[RELOCATED TEXT FROM SECTION 81-623]

For #buildings developed# or #enlarged# on the ground floor after August 26, 1992 in the Grand Central Core Area, as shown on Map 4, #building# lobby entrances shall be required on each #street# frontage of the #zoning lot# where such #street# frontage is greater than 75 feet in length, except that if a #zoning lot# has frontage on more than two #streets#, #building# entrances shall be required only on two #streets#, #building# entrances shall lead directly to the #building# lobby. #Buildings developed# from May 13, 1982, to August 25, 1992, shall be subject to the provisions of Section 81-47 (Major Building Entrances).

Required #building# entrances on opposite #street# frontages shall be connected directly to the #building# lobby by providing a through #block# connection in accordance with Paragraph (h) of Section 37-53 (Design Standards for Pedestrian Circulation Spaces), except that such through #block# connection shall be located at least 50 feet from the nearest north/south #wide street#.

Each required #building# entrance shall include a #building# entrance recess area, as defined in Paragraph (b) of Section 37-53, except that for #developments# or #enlargements# with frontage on Madison or Lexington Avenues or 42nd Street, the width of a #building# entrance recess area shall not be greater than 40 feet parallel to the #street line# and there may be only one #building# entrance recess area on each such #street# frontage.

(c) Along #narrow streets# of #qualifying sites# in the Grand Central Core Area

For #developments# on #qualifying sites# in the Grand Central Core Area, as shown on Map 4, a minimum of 50 percent of a #building's# ground floor level #street wall# frontage along a #narrow street# shall be limited to retail, personal service or amusement #uses# permitted by the underlying zoning district regulations, but not including #uses# in Use Groups 6B, 6E, 7C, 7D, 8C, 8D, 9B, 10B, 11 and 12D or automobile showrooms or plumbing, heating or ventilating equipment showrooms. Such ground floor level retail, personal services or amusement #uses# shall comply with the transparency provisions of Section 81-42.

<u>81-675</u> Curb cut restrictions and loading berth requirements

[RELOCATED AND MODIFIED TEXT FROM SECTION 81-624]

For #developments# or #enlargements# within the Grand Central Core Area, as shown on Map 4 (East Midtown Subdistrict and Subareas) in Appendix A of this Chapter, in addition to the provisions of Sections 81-30 (OFF-STREET PARKING AND LOADING REGULATIONS), inclusive, and 81-44 (Curb Cut Restrictions), the following shall apply:

(a) Loading berth provisions

For #through lots#, the required loading berth shall be arranged so as to permit head-in and head-out truck movements to and from the #zoning lot#.

However, the Commissioner of Buildings may waive such head-in and head-out requirements, provided that:

(1) the #zoning lot# has frontage along a #street# where curb

cuts accessing a loading berth are permitted, but there is no access to such #zoning lot# from the #street# due to the presence of:

- (i) a #building# existing on (date of adoption) containing #residences#;
- (ii) a #non-residential building# existing on (date of adoption) that is three or more #stories# in height; or
- (iii) a #building# designated as a landmark or considered a contributing #building# in an Historic District designated by the Landmarks Preservation Commission; or
- 2) there are subsurface conditions, ventilation requirements from below-grade infrastructure or other site planning constraints that would make accommodating such loading berths infeasible.

(a) Curb cut provisions

The maximum width of any curb cut (including splays) shall be 15 feet for one-way traffic and 25 feet for two-way traffic. Curb cuts shall not be permitted on 47th Street between Park and Madison Avenues or on 45th Street between Depew Place and Madison Avenue.

81-676

Pedestrian circulation space requirements

[EXISTING TEXT FROM SECTION 81-625]

Any #development# or #enlargement# within the <u>Grand Central Core Area</u>, as shown on Map 4 (East Midtown Subdistrict and Subareas) in <u>Appendix A of this Chapter, Grand Central Subdistrict shall</u> be subject to the provisions of Sections 81-45 (Pedestrian Circulation Space), 81-46 (Off-street Relocation or Renovation of a Subway Stair) and 81-48 (Off-street Improvement of Access to Rail Mass Transit Facility), except that:

- (a) no arcade shall be allowed within the Subdistrict;
- (b) within the Subdistrict, a sidewalk widening may be provided only for a #building# occupying an Avenue frontage, provided that such sidewalk widening extends for the length of the full #block# front; and
- (c) for #developments# or #enlargements# on #zoning lots# located within the Vanderbilt Corridor Subarea, as shown on Map 4 (East Midtown Subdistrict and Subareas) 1 (Special Midtown District and Subdistricts) in Appendix A of this Chapter, up to a maximum of 3,000 square feet of on-site improvements to the public realm provided in accordance with a special permit pursuant to Section 81-635 (Transfer of development rights by special permit) or Section 81-64 (Special Permit for Grand Central Public Realm Improvement Bonus) may be applied toward the pedestrian circulation space requirement.

81-68

Additional Provisions for Qualifying Sites

<u>81-681</u>

Building Performance Requirements for Qualifying Sites

In order to ensure advancement of goals for the reduction of greenhouse gas emissions, #buildings# on #qualifying sites# shall either:

- (a) utilize a district steam system for the #building's# heating and hot water systems; or
- (b) the core and shell of such #building# shall exceed the standards of the chosen commercial building energy-efficiency compliance path within the 2016 New York City Energy Conservation Code (NYCECC), by three percent.

Compliance with the provisions of this Section shall be demonstrated to the Department of Buildings at the time of issuance of a new building permit for a #development# on a #qualifying site#.

The City Planning Commission may, by rule, modify the standards of this Section, as necessary, to ensure that the environmental standards established herein, meet or exceed the current best practices in reducing greenhouse gas emissions.

81-682

Priority Improvement List for Qualifying Sites

In accordance with the provisions of Section 81-641 (Additional floor area for Transit Improvements), any applicant for a #development# on a #qualifying site# in the Grand Central Transit Improvement Zone Subarea, or the Other Transit Improvement Zone Subarea, shall select a transit improvement, or combination thereof, to be completed in accordance with the provisions of this Section.

(a) Selecting an Improvement

An applicant shall select a transit improvement from the Priority Improvement List in Paragraph (b) of this Section based on the

#floor area# such improvement generates relative to the minimum #floor area# required and maximum #floor area# permitted for completion of such improvement pursuant to Section 81-641, and based on the following geographical and technical considerations:

- (1) First, the applicant shall select a transit improvement in the same Subarea of the East Midtown Subdistrict as the proposed #development# on a #qualifying site#;
- (2) If none of the transit improvements on the Priority
 Improvement List meet the criteria of Paragraph (a)(1) of this
 Section, the applicant shall select a transit improvement on a
 transit route that passes through, and has stations or other
 facilities in the same Subarea of the East Midtown Subdistrict
 as the proposed #development# on a #qualifying site#;
- (3) If none of the transit improvements on the Priority
 Improvement List meet the criteria of paragraphs (a)(1) or (a)(2)
 of this Section, the applicant shall select any remaining improvement on the list.

In addition, applicants shall consult with the applicable City or State agencies with jurisdiction over and control of the proposed improvement to ensure that the selected improvement will meet the operational and long-term planning needs of the station or transit route, including any phasing requirements, and compliance with the Americans with Disabilities Act (ADA).

(b) The Priority Improvement List

The Priority Improvements List (the "Improvements List"), set forth in the tables below, details physical improvements to subway stations and other rail mass transit facilities in, or adjacent to, the East Midtown Subdistrict, that an applicant on a #qualifying site# may complete for additional #floor area#.

Three levels of improvements are available for completion, which, accordingly, generate three different amount of additional #floor area#:

- (1) Type 1 Improvements generate 40,000 square feet of #floor area#, and include new or expanded on-street station entrances, new or expanded on-street station entrances, new or expanded accessible routes for persons with physical disabilities between two levels of a station, and four or less new or reconfigured station stairs.
- (2) Type 2 Improvements generate 80,000 square feet of #floor area#, and include new or expanded station escalators, new or expanded accessible routes for persons with physical disabilities between three or more station levels, new or expanded paid areas of a station, including widened platforms or mezzanine levels, and more than four new or reconfigured station stairs.
- (3) Type 3 Improvements generate 120,000 square feet of #floor area#, and include large-scale renovations that significantly improve the environment of stations, and new connections between two or more stations.

In consultation with the Metropolitan Transportation Authority (MTA), the City Planning Commission may, by rule, modify such Improvements List to reflect new improvements needed in the transit network.

TABLE 1 PRIORITY IMPROVEMENT LIST

TYPE 1 IMPROVEMENTS

| Location | Type of Improvement | <u>Transit Line</u> |
|----------------------------------|---|--|
| Lexington/53rd Street station | Replace escalator and stair connecting downtown Lexington platform to station with widened stair | Lexington Avenue Line/53rd Street Line |
| Lexington/53rd Street station | Provide new street entrance to uptown Lexington platform from 50th Street | Lexington Avenue Line/53rd Street Line |
| Bryant Park station | Provide ADA access between Flushing platform and mezzanine level | Flushing Line/ Sixth Avenue Line |
| Bryant Park station | Provide new street entrance from north side of West 42nd street | Flushing Line/ Sixth Avenue Line |
| Bryant Park station | Provide ADA access between Sixth Avenue northbound platform and mezzanine level | Flushing Line/ Sixth Avenue Line |

| Bryant Park station | Provide ADA access between Sixth Avenue southbound platform and mezzanine level | Flushing Line/ Sixth Avenue Line |
|--|--|--|
| 59th Street station | Provide new street entrance from north side of 60th Street | Lexington Avenue Line/Broadway- 60th Street Line |
| 59th Street station | Provide ADA access between local southbound platform and street level | Lexington Avenue Line/Broadway- 60th Street Line |
| 59th Street station | Provide ADA access between 60th Street line platform and mezzanine level | Lexington Avenue Line/Broadway- 60th Street Line |
| 59th Street station | Provide new platform stair and widen existing stairs between 60th Street line platform and mezzanine level | Lexington Avenue Line/Broadway- 60th Street Line |
| 5th and 53rd Street station | Provide new street entrance on west side of Madison Avenue | 53rd Street Line |
| <u>Grand</u> <u>Central/42nd</u> <u>Street</u> | Widen platform stairs at east end of Flushing platform | Flushing Line |
| Grand Central/42nd Street | Widen stairs between Flushing and Lexington platforms | Flushing Line |

TYPE 2 IMPROVEMENTS

| Location | Type of Improvement | <u>Transit Line</u> | | | | | |
|--|--|--|--|--|--|--|--|
| Lexington/53rd Street station | Provide widened escalator between 53rd street platform and mezzanine | Lexington Avenue Line/53rd Street Line | | | | | |
| 59th Street station | Provide ADA access between northbound platforms and 60th Street line mezzanine | Lexington Avenue Line/Broadway- 60th Street Line | | | | | |
| 59th Street station | Provide ADA access between southbound platforms and 60th Street line mezzanine | Lexington Avenue Line/Broadway- 60th Street Line | | | | | |
| 47th/50th Street station | Provide two platform stairs and widen remaining platform stairs | Sixth Avenue Line | | | | | |
| <u>Fifth and 53rd</u> <u>Street station</u> | Provide new stairs to multiple levels of station | 53rd Street Line | | | | | |
| Fifth and 53rd Street station | Provide ADA access to multiple levels of station | 53rd Street Line | | | | | |
| Fifth and 53rd Street station | Provide escalators to multiple levels of station | 53rd Street Line | | | | | |
| Fifth and 53rd Street station | Provide new mezzanine area | 53rd Street Line | | | | | |
| Fifth and 53rd Street station | Provide new access core between platforms and street level | 53rd Street Line | | | | | |
| <u>Grand</u> <u>Central/42nd</u> <u>Street station</u> | Expand paid area and add new platform stair between Flushing platform and upper mezzanine | Flushing Line | | | | | |

TYPE 3 IMPROVEMENTS

| THE SIMI ROVEMENTS | | | | | |
|--------------------|---|---|--|--|--|
| Location | | Type of Improvement | <u>Transit Line</u> | | |
| | Grand Central/42nd Street station | Renovation of remaining portions of Lexington mezzanine | Flushing Line/ Lexington Avenue Line | | |

81-683

Criteria for Improvements in the Public Realm Improvement Concept Plan The #Public Realm Improvement Fund Governing Group# shall select priority improvements for the Public Realm Improvement Concept Plan (the "Concept Plan") in accordance with the provisions of this Section.

All improvements in the Concept Plan, which may be funded through contributions to the #East Midtown Public Realm Improvement Fund#, shall:

- (a) be within the East Midtown Subdistrict, a location immediately adjacent thereto, or in a subway or rail mass transit facility with significant ridership into and out of the Subdistrict;
- (b) have a sponsoring agency a City or State agency as a project sponsor;
- (c) meet the definition of a capital project under Section 210 of the New York City Charter; and
- (d) consist of either:
 - (1) below-grade public realm improvements, including, but not limited to widening, straightening, expanding or otherwise enhancing the existing below-grade pedestrian circulation network, additional vertical circulation, reconfiguring circulation routes to provide more direct pedestrian connections to subway or rail mass transit facilities, or providing daylight access, or enhancements to noise abatement, air quality, lighting, finishes or rider orientation in new or existing passageways, or improved or new disabled access; or
 - (2) above-grade public realm improvements, including, but not limited to, pedestrian plazas that provide opportunities for passive recreation, or improvements along a street accommodating both vehicular and pedestrian access that may include pedestrian amenities, or streetscape, sidewalk, crosswalk and median enhancements.

81-684 Authorization to allow enlargements on qualifying sites

In conjunction with any application that would allow additional #floor area# permitted beyond the basic maximum #floor area# for a #qualifying site# set forth in Section 81-64 (Special Floor Area Provisions for Qualifying Sites), the City Planning Commission may authorize modifications to the definition of #qualifying site# set forth in Section 81-613, to allow #enlargements# on #qualifying sites#, provided that the Commission finds that such #enlargement# includes significant renovations to the existing #building# that will bring it, to the greatest extent feasible, up to contemporary space standards.

81-685 Special Permit to modify qualifying site provisions

In conjunction with any application that would allow additional #floor area# permitted beyond the basic maximum #floor area# for a #qualifying site# set forth in Section 81-64 (Special Floor Area Provisions for Qualifying Sites), the City Planning Commission may permit modifications to the certain criteria necessary to be considered a #qualifying site#, as well as height and setback regulations and mandatory plan elements, as set forth in Paragraph (a) of this Section, provided that the Commission determines that the application requirements set forth in Paragraph (b) and the findings set forth in Paragraph (c) of this Section are met.

- (a) The Commission may modify the following, whether singly or in any combination:
 - (1) the following #qualifying site# criteria:
 - (i) the requirement for #wide street# frontage, including the requirement that no existing #buildings# will remain on such #wide street# frontage, set forth in paragraphs (b) and (c) of the definition of a #qualifying site# in Section 81-613;
 - (ii) the #building# performance requirements in the Paragraph (f) of the definition of a #qualifying site# and Section 81-681 (Building Performance Requirements for Qualifying Sits); or
 - (iii) the requirement that the additional #floor area# permitted through the provisions of Section 81-64 be achieved exclusively through a #development#;
 - (2) the provisions for #zoning lots# divided by district boundaries set forth in Sections 77-02 Zoning Lots no Existing Prior to Effective Date of Amendment of Resolution), 77-21 (General Provisions) or 77-22 (Floor Area Ratio):
 - (3) the #street wall# regulations of Sections 81-43 (Street Wall Continuity Along Designated Streets) or 81-671 (Special street wall requirements), inclusive;
 - (4) the height and setback regulations of Sections 81-26 (Height

- and Setback Regulations-Daylight Compensation), inclusive, 81-27 (Alternative Height and Setback Regulations-Daylight Evaluation), inclusive, or 81-66 (Special height and
- the mandatory district plan elements of Sections 81-42 (Retail Continuity along Designated Streets), 81-44 (Curb Cut Restrictions), 81-45 (Pedestrian Circulation Space), 81-46 (Off-street Relocation or Renovation of a Subway Stair), 81-47 (Major Building Entrances), 81-48 (Off-street Improvement of Access to Rail Mass Transit Facility), 81-674 (Cround floor upon provisions), 81-675 (Curb et al., 1975), 81-675 (Curb et 81-674 (Ground floor use provisions), 81-675 (Curb cut restrictions and loading berth requirements), 81-676 (Pedestrian circulation space requirements) or 37-50 (REQUIREMENTS FOR PEDESTRIAN CIRCULATION SPAČE), inclusive, except that no modifications to the required amount of pedestrian circulation space set forth in Section 37-51 shall be permitted.

Application requirements

Applications for a special permit for modifications pursuant to this Section shall contain materials, of sufficient scope and detail, to enable the Commission to determine the extent of the proposed modifications. In addition, where modifications to #street wall# or height and setback regulations are proposed, any application shall contain the following materials, at a minimum. minimum:

- drawings, including but not limited to, plan views and axonometric views, that illustrate how the proposed #building# will not comply with the #street wall#. regulations of Section 81-43 (Street Wall Continuity Along Designated Streets), or as such provisions are modified pursuant to Section 81-671 (Special street wall requirements), as applicable, and that illustrate how the proposed #building# will not comply with the height and proposed #building# will not comply with the height and setback regulations of Sections 81-26 (Height and Setback Regulations – Daylight Compensation) or 81-27 (Alternate Height and Setback Regulations - Daylight Evaluation), or as such provisions are modified pursuant to Section 81-66 (Special Height and Setback Requirements), as applicable;
- where applicable, formulas showing the degree to which such proposed #building# will not comply with the length and height rules of Section 81-26, or as such provisions are modified pursuant to Section 81-66; and
- where applicable, #daylight evaluation charts# and the resulting daylight evaluation score showing the degree to which such proposed #building# will not comply with the provisions of Section 81-27 or as such provisions are modified pursuant to Section 81-66.

Findings (c)

The Commission shall find that such proposed modifications:

- to the definition of #qualifying site# are the minimum extent necessary, and are harmonious with the Subdistrict objective to protect and strengthen the economic vitality and competitiveness of East Midtown by facilitating the development of exceptional modern and sustainable office
- to the requirement for #wide street# frontage in the definition of #qualifying ground floor# will not unduly concentrate #bulk# towards the middle of the #block# to the detriment of the surrounding area;
- to the #building# performance requirements in the definition of #qualifying ground floor# and Section 81-681:
 - are necessary due to the presence of existing #buildings# on the site; and
 - will not detract from the incorporation of innovative sustainable design measures;
- to regulations pertaining to #zoning lots# divided by district boundaries will result in better site planning;
- (5) to the mandatory district plan elements:
 - will result in a better site plan for the proposed #development# or #enlargement# that is harmonious with the mandatory district plan element strategy of the #Special Midtown District#, as set forth in Section 81-41 (General Provisions); and
 - any adverse impact on retail continuity is minimized by a site plan that requires pedestrian-oriented #uses# along the boundaries of any open or enclosed public areas within the #zoning lot#;
- (6) to the #street wall# or height and setback regulations:
 - are necessary due to constraints or conditions of the

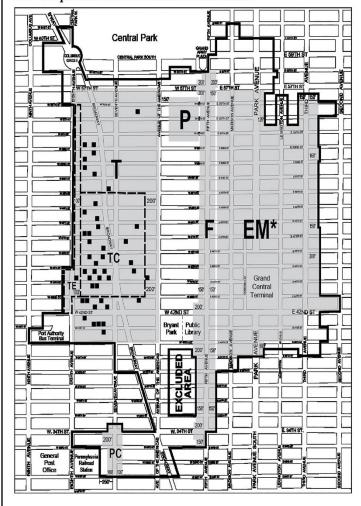
- #development# or #enlargement# and conditions imposed by the configuration of the site;
- will not unduly obstruct the access of light and air to surrounding properties; and
- will result in an improved distribution of #bulk# on the #zoning lot# that is harmonious with the height and setback goals of the #Special Midtown District# set forth in Section 81-251 (Purpose of height and setback regulations); and
- the overall design of the #building# demonstrates an integrated and well-considered façade, taking into account factors such as #street wall# articulation, and fenestration, that creates a prominent and distinctive #building# which complements the character of the surrounding area; and constitutes a distinctive addition to the Midtown Manhattan skyline.

The Commission may prescribe appropriate conditions and safeguards to minimize adverse effects on the character of the surrounding area.

Appendix A Midtown District Plan Maps

Map 1: Special Midtown District and Subdistricts

[REPLACE EXISTING MAP WITH THIS]



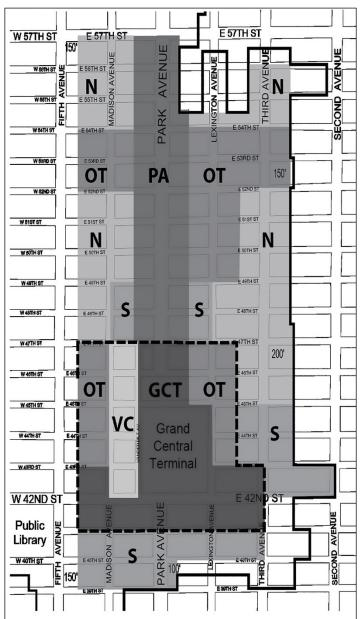
MIDTOWN DISTRICT PLAN

MAP 1 - Special Midtown District and Subdistricts



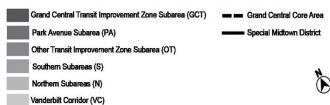
Map 4: East Midtown Subdistrict and Subareas

[NEW MAP TO BE ADDED]



MIDTOWN DISTRICT PLAN

MAP 4 - East Midtown Subdistrict and Subareas



Appendix B

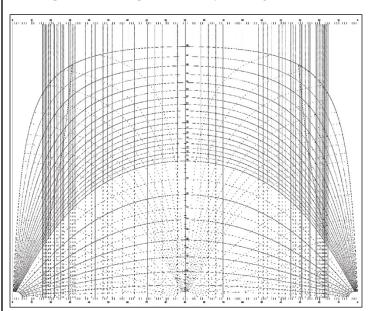
Daylight Evaluation Diagrams

MOVE EXISTING DAYLIGHT EVALUATION CHARTS INTO APPENDIX B

Chart 4. Daylight Evaluation Diagram - Park Avenue

[New Chart]

(A full size, 30" by 36", copy of this chart is available for purchase and inspection at the Department of City Planning's Bookstore.)



Daylight Evaluation Diagram, Park Avenue

No. 7

CD 5, 6, 8

IN 170186(A) ZRM
IN THE MATTER OF an application submitted by the Department of
City Planning pursuant to Section 201 of the New York City Charter,
for an amendment to Article VIII, Chapter 1 (Special Midtown District)
of the Zoning Resolution of the City of New York, concerning the establishment of the East Midtown Subdistrict.

Matter underlined is new, to be added;

Matter struck out is to be deleted;

Matter within # # is defined in Section 12-10 or 81-613;

indicates where unchanged text appears in the Zoning Resolution

ARTICLE VIII SPECIAL PURPOSE DISTRICTS

Chapter 1

Special Midtown District

Table of Contents - Special Midtown District

| GENERAL PURPOSES | 81-00 |
|--|----------------|
| SPECIAL REGULATIONS FOR THE GRAND CENTRAL SUBDISTRICT | 81-60 |
| General Provisions Special Bulk and Urban Design Requirements Transfer of Development Rights from Landmark Sites | 81-62 |
| SPECIAL REGULATIONS FOR THE EAST MIDTOWN SUBDISTRICT | 81-60 |
| General Provisions Special Use Provisions Special Floor Area Provisions for the Vanderbilt Corridor | |
| Subarea Special Floor Area Provisions for Qualifying Sites Special Floor Area Provisions for All Other Sites | 81-64 |
| Special Height and Setback Requirements Special Mandatory District Plan Element Requirements | 81-66 81-67 |
| Additional Provisions for Qualifying Sites | 81-68 |

Appendix A - Midtown District Plan Maps District Maps (1 to 3 4)

Appendix B - Daylight Evaluation Charts (1 to 34)

Chapter 1 Special Midtown District

GENERAL PURPOSES

The "Special Midtown District" established in this Resolution is designed to promote and protect public health, safety and general welfare. These general goals include, among others, the following specific purposes:

to strengthen the business core of Midtown Manhattan by improving the working and living environments;

- (b) to stabilize development in Midtown Manhattan and provide direction and incentives for further growth where appropriate;
- to control the impact of buildings on the access of light and air to (c) the streets and avenues of Midtown;
- to link future Midtown growth and development to improved (d) pedestrian circulation, improved pedestrian access to rapid transit facilities, and avoidance of conflicts with vehicular traffic;
- to preserve the historic architectural character of development along certain streets and avenues and the pedestrian orientation of ground floor uses, and thus safeguard the quality that makes Midtown vital;
- to continue the historic pattern of relatively low building bulk in (f) midblock locations compared to avenue frontages;
- to improve the quality of new development in Midtown by fostering the provision of specified public amenities in appropriate locations;
- to preserve, protect and enhance the character of the Theater Subdistrict as the location of the world's foremost concentration of legitimate theaters and an area of diverse uses of a primarily entertainment and entertainment-related nature;
- to strengthen and enhance the character of the Eighth Avenue Corridor and its relationship with the rest of the Theater Subdistrict and with the Special Clinton District;
- to create and provide a transition between the Theater Subdistrict and the lower-scale Clinton community to the west;
- to preserve, protect and enhance the scale and character of Times (k) Square, the heart of New York City's entertainment district, and the Core of the Theater Subdistrict, which are characterized by a unique combination of building scale, large illuminated signs and entertainment and entertainment-related uses;
- to preserve, protect and enhance the character of Fifth Avenue as the showcase of New York and national retail shopping;
- to preserve the midblock area north of the Museum of Modern Art (m) for its special contribution to the historic continuity, function and ambience of Midtown:
- (n) to protect and strengthen the economic vitality and competitiveness of the East Midtown Grand Central Subdistrict by facilitating the development of its exceptional and sustainable buildings within the Vanderbilt Corridor and enabling improvements to the pedestrian and mass transit circulation network:
- to ensure that development within the Vanderbilt Corridor East (0)Midtown Subdistrict occurs on sites that meet sound site planning criteria and therefore can accommodate additional density as appropriate;
- to protect and strengthen the role of landmark buildings as important features of the East Midtown Subdistrict;
- (q)(p) to protect and enhance the role of Grand Central Terminal as a major transportation hub within the City, to expand and enhance the pedestrian and mass transit circulation network connecting Grand Central Terminal to surrounding development, to minimize pedestrian congestion and to protect the surrounding area's special character;
- (r)(r) to expand the retail, entertainment and commercial character of the area around Pennsylvania Station and to enhance its role as a major transportation hub in the city;
- (s)(r) to provide freedom of architectural design within limits established to assure adequate access of light and air to the street, and thus to encourage more attractive and economic building forms without the need for special development permissions or "negotiated zoning"; and
- to promote the most desirable use of land and building development in accordance with the District Plan for Midtown and thus conserve the value of land and buildings and thereby protect the City's tax revenues.

81-01 **Definitions**

For purposes of this Chapter, matter in italics is defined in Sections 12-10, \$1-261, or \$1-271 or Section \$1-613 (Definitions).

81-02

General Provisions

Applicability of Special Transit Land Use District regulations

Except as otherwise provided in Paragraphs (a), and (b) or (c) of this Section, wherever the #Special Transit Land Use District# includes

- an area which also lies within the #Special Midtown District#, as described in Paragraph (c) designated on the #zoning map# by the letters "MiD - TA", the requirements of the #Special Transit Land Use District#, as set forth in Article IX, Chapter 5, shall apply.
- However, the requirements of Article IX, Chapter 5, shall be waived where the City Planning Commission certifies, in the case of a specific #development# otherwise subject to those requirements, that:
 - the developer has agreed in a writing recorded against the property to implement a plan approved by the City Planning Commission and New York City Transit for off-street relocation of a subway stair entrance, in accordance with the requirements of Section 81-46 (Off-Street Relocation or Renovation of a Subway Stair); or
 - the developer has agreed in a writing recorded against the property to implement a plan approved by the Commission and New York City Transit for the provision of a subway station improvement in accordance with the provisions of Section 74-634 (Subway station improvements in Downtown Brooklyn and in Commercial Districts of 10 FAR and above in Manhattan).
- Where the requirements of Article IX, Chapter 5, are not waived, modifications of the underlying district #bulk# regulations as set forth in this Chapter shall prevail over any inconsistent #bulk# regulations in Article IX, Chapter 5.
- In the East Midtown Subdistrict, the provisions of Paragraph (c) of Section 81-673 (Mass transit access) shall supersede the provisions of Section 95-031 (Selection of transit easement) and 95-052 (Special access facilities for persons with disabilities).
- Within the #Special Midtown District#, the #Special Transit Land Use District# includes the area bounded by a line 100 feet west of Third Avenue, a line midway between East 53rd Street and East 54th Street, a line 160 feet east of Third Avenue (the #Special Midtown District# boundary) and a line midway between East 52nd Street and East 53rd Street.

81-03 District Plan

The regulations of this Chapter are designed to implement the #Special Midtown District# Plan.

The District Plan includes the following four three maps:

- Map 1 Special Midtown District and Subdistricts
- Retail and Street Wall Continuity Map 2
- Subway Station and Rail Mass Transit Facility Мар 3 Improvement Areas
- Map 4 East Midtown Subdistrict and Subareas

The maps are located in Appendix A of this Chapter and are hereby incorporated and made a part of this Resolution. They are incorporated for the purpose of specifying locations where special regulations and requirements set forth in the text of this Chapter apply.

81-04 **Subdistricts and Subareas**

In order to carry out the purposes and provisions of this Chapter, five special Subdistricts are established within the #Special Midtown District#. In each of these Subdistricts certain special regulations apply which do not apply in the remainder of the #Special Midtown District#. The Subdistricts are outlined on Map 1 (Special Midtown District and Subdistricts) in Appendix A of this Chapter.

The Subdistricts, together with the Sections of this Chapter specially applying to each, are as follows:

| Subdistricts | Sections Having Special Application |
|--|--|
| Penn Center Subdistrict | 81-50 |
| East Midtown Grand Central Subdistrict | 81-60 |
| Theater Subdistrict | 81-70 |
| Fifth Avenue Subdistrict | 81-80 |
| Preservation Subdistrict | 81-90 |

The Subdistricts are also subject to all other regulations of the #Special Midtown District# and, where applicable pursuant to Section 81-023, the #Special Clinton District# and the underlying districts, except as otherwise specifically provided in the Subdistrict regulations themselves.

Within the East Midtown Subdistrict, certain special regulations apply to Subareas, which do not apply within the remainder of the Subdistrict. Such Subareas are established, as follows:

Grand Central Transit Improvement Zone Subarea

Northern Subarea

Other Transit Improvement Zone Subarea

Park Avenue Subarea

Southern Subarea

Vanderbilt Corridor Subarea

The entirety of the Vanderbilt Corridor Subarea and the Grand Central Transit Improvement Zone Subarea as well as the portions of the Other Transit Improvement Zone Subarea south of East 48th Street, are hereinafter referred to as the Grand Central Core Area.

These Subareas, as well as the boundary of the Grand Central Core Area, are shown on Map 4 (East Midtown Subdistrict and Subareas) in Appendix A of this Chapter.

0.0=

81-067

Modification of provisions for minimum base height and street wall location in Historic Districts

Within the Special Midtown District, for any #zoning lot# located in a Historic District designated by the Landmarks Preservation Commission, any applicable provisions relating to minimum base height and #street wall# location requirements as modified in Sections 81-43 (Street Wall Continuity Along Designated Streets), 81-621 81-671 (Special street wall requirements) pertaining to the East Midtown Grand Central Subdistrict, 81-75 (Special Street Wall and Setback Requirements) pertaining to the Theater Subdistrict, 81-83 (Special Street Wall Requirements) pertaining to the Fifth Avenue Subdistrict, and 81-90 (SPECIAL REGULATIONS FOR PRESERVATION SUBDISTRICT) pertaining to mandatory #street walls# may be modified pursuant to Sections 23-66 and 35-65 (Height and Setback Regulations for Quality Housing Buildings).

81-10 USE REGULATIONS

81-11

Modifications of Use Regulations in Subdistricts

The #use# regulations of the underlying districts are modified in:

- (a) the East Midtown Subdistrict in accordance with the provisions of Section 81-62 (Special Use Provisions), inclusive;
- (b) the Theater Subdistrict in accordance with the provisions of Sections 81-72 (Use Regulations Modified) and 81-73 (Special Sign and Frontage Regulations); and are modified in
- (c) the Fifth Avenue Subdistrict in accordance with the provisions of Section 81-82 (Special Regulations on Permitted and Required Uses).

81-20 BULK REGULATIONS

81-21

Floor Area Ratio Regulations

The #floor area ratio# regulations of the underlying districts are modified in accordance with the provisions of this Section or Section 81-241 (Maximum floor area ratios for a residential building or the residential portion of a mixed building). However, the provisions of this Section, inclusive, shall not apply to #non-residential buildings# or #mixed buildings# in the East Midtown Subdistrict, where the special #floor area# provisions of Sections 81-62, 81-63, or 81-64 shall apply.

81-211

Maximum floor area ratio for non-residential or mixed buildings

- (a) For #non-residential buildings# or #mixed buildings#, the basic maximum #floor area ratios# of the underlying districts shall apply as set forth in this Section.
- (b) In the #Special Midtown District#, the basic maximum #floor area ratio# on any #zoning lot# may be increased by bonuses or other #floor area# allowances only in accordance with the provisions of this Chapter, and the maximum #floor area ratio# with such additional #floor area# allowances shall in no event exceed the amount set forth for each underlying district in the following

MAXIMUM FLOOR AREA ALLOWANCES FOR SPECIFIED FEATURES AND MAXIMUM FLOOR AREA RATIOS BY DISTRICTS

REMOVE GRAND CENTRAL SUBDISTRICT FROM CHART.

PROVISIONS REPLACED BY THOSE IN SECTION 81-601

| | | S REPI | LACED BY | | | | | # (EAD) |
|--|-----------|---------------------------------------|--|--|---------------------------|----------------------|--------------------|------------------|
| Means for Achieving Permit- ted FAR | | Outside the Grand Central Subdistrict | | | Grand Central Subdistrict | | | |
| Levels o a #Zonir Lot# | | C5P | C6-4 C6-5 M1-6 | C5-2.5 C6-4.5 C6-5.5 C6- 6.5 | C6-7T | C5-3 C6-6 C6-7 | -C5- 2.5 | -C5-3 -C6-6 |
| B. | Ba | sic Ma | ximum FA | R | | | | |
| | | 8.0 | 10.0 | 12.0 | 14.0 | 15.0 | 12.0 | -15.0 |
| В. | | | n As-of-Rig ntives), #I | | | | | strict- |
| | | | $1.0^{1,2}$ | $1.0^{1,3}$ | | 1.0^{2} | | |
| В. | Ma | ximun | n Total FA | R with A | s-of-Rig | ht Incen | tives | |
| | | 8.0 | 11.01,2,78 | 13.01,3 | 14.0 | 16.0 | -12.0 | -15.0 |
| C. | (Di | | n Special I wide Incer '4-634) | | | | | nents |
| | | | $2.0^{1,67}$ | 2.4^{1} | | 3.0 | 2.4 | 3.0 |
| D. | | ximun | n Total FA s | R with I | District-v | vide and | As-of-R | ight |
| | | 8.0 | 12.0 | 14.4 | 14.0 | 18.0 | 14.4 | -18.0 |
| F. | Ce | | n Special I abdistrict: (4-634) | | | | | |
| | | | 2.0 | | | 3.0 | | |
| G. | Ma Per | ximun nn Cen | n Total FA ter Subdis | R with A | s-of-Rig entives: | ht, Distr | ict-wide | and |
| | | | 12.0 | | | 18.0 | | |
| Н. | | ximun bdistri | n As-of-Rig ct: | ght #Floo | or Area# | Allowan | ces in T | 'heater |
| | De | velopm | ent rights | (FAR) of | a "grant | ing site" (| Section | 81-744) |
| | | | 10.0 | 12.0 | 14.0 | 15.0 | | |
| | (FA | AR) from | n amount (m "grantir g site" (Sec | ng sites" | that ma | v be ūtili | ent righ zed on | ts a |
| | | | 2.0 | 2.4 | 2.8 | 3.0 | | |
| | Inc | lusion | ary Housi | ng (Secti | ons 23-9 | 0 and 81 | -22) | |
| | | | 2.0^{4} | | | | | |
| I. | | | n Total FA es in Thea | | | ht #Flooi | r Area# | |
| | | | 12.0 | 14.4 | 16.8 | 18.0 | | |
| J. | | | n #Floor A venue Corn | | | | orizatio | n in |
| | 3.5 | | 2.4 | | | | | |
| K. | | | n Total FA | zations | | | heater | |
| T | 3.5 | | 14.4 | 14.4 | 16.8 | 18.0 | | |
| L. | Th | eater S | n Special I Subdistrict | : | | | | in |
| | Ke | nabilita | ation of "li | I | I | | L-745) | |
| м | 7./ | | Total EA | 2.4 | 2.8 | 3.0 | ot D: | miet |
| М. | wic | de and | n Total FA As-of-Righ | nt Incent | ives | | ct, Dist | rict- |
| | | 8.0 | 14.4 | 14.4 | 16.8 | 18.0 | | |
| N. | Ma | | r FAR of L | | | | S: | |

| | Maximum FAR of a lot containing non-bonusable landmark | | | | | | | |
|---|---|-----|-------------|------------|-------------|-------------------|------------------|-----------------------------|
| | (Section 74-711 or as-of-right) | | | | | | | |
| | | 8.0 | 10.0 | 12.0 | 14.0 | 15.0 | -12.0 | -15.0 |
| | Development rights (FAR) of a landmark lot for transfer purposes (Section $74\text{-}79$) | | | | | | | |
| | | 8.0 | 10.0 | 13.0^{5} | 14.0 | 16.0 | -12.0 | -15.0 |
| | Maximum amount of transferable development rights (FAR) from a landmark #zoning lot# that may be utilized on: an "adjacent lot" (Section 74-79) | | | | | | | |
| | (a) | | an "adjace | ent lot" (| Section ' | 74-79) | | |
| | | 1.6 | 2.0 | 2.4 | No Limit | No Limit | 2.4 | -No Limit |
| | (b) | | a "receivii | ng lot" (S | ection 8 | 1-634) | | |
| | | | | | | | 1.0 | -1.0 |
| | (c) a "receiving lot" (Section 81-635) | | | | | | | |
| - | | | | | | | -9.6 | -6.6 |
| | (d) a "receiving lot" located in the Vanderbilt Corridor (Section 81-635) | | | | | | | Corridor |
| | | | | | | | | -15.0 |
| O. Maximum #Floor Area# Allowances by Special Permit for Grand Central Public Realm Improvement Bonus (Section 81-64) | | | | | | | | |
| | | | | | | | | -15.0 |
| O. P. | O. P. Maximum Total FAR of a Lot with Transferred Development Rights from Landmark #Zoning Lot#, Theater Subdistrict Incentives, District-wide Incentives and As-of- Right Incentives | | | | | | | |
| | | 9.6 | 14.4 | 14.4 | No Limit | No Limit | 21.6 | -No ⁶ - Limit |

- Not available for #zoning lots# located wholly within Theater Subdistrict Core
- Not available within the Eighth Avenue Corridor
- Not available within 100 feet of a #wide street# in C5-2.5 Districts
- ⁴ Applicable only within that portion of the Theater Subdistrict also located within the #Special Clinton District#
- 5 12.0 in portion of C6-5.5 District within the Theater Subdistrict Core
- 6 Limited to 21.6 FAR on a "receiving lot" pursuant to Section 81-635 in the Grand Central Subdistrict, and limited to 30.0 FAR on a #zoning lot# located within the Vanderbilt Corridor, pursuant to Sections 81-635 or 81-64 in the Grand Central Subdistrict
- 67 Not available on west side of Eighth Avenue within the Eighth Avenue Corridor
- 78 12.0 for #zoning lots# with full #block# frontage on Seventh Avenue and frontage on West 34th Street, pursuant to Section 81-542 (Retention of floor area bonus for plazas or other public amenities spaces)

81-212

Special provisions for transfer of development rights from landmark sites

The provisions of Section 74-79 (Transfer of Development Rights from Landmark Sites) shall apply in the #Special Midtown District#, subject to the modification set forth in this Section and Sections 81-254, 81-266 and 81-277 pertaining to special permits for height and setback modifications, Section 81-747 (Transfer of development rights from landmark theaters) and Section 81-85 (Transfer of Development Rights from Landmark Sites).

The provisions of Section 74-79 pertaining to the meaning of the term "adjacent lot" in the case of lots located in C5-3, C5-5, C6-6, C6-7 or C6-9 Districts are modified to apply in the #Special Midtown District# where the "adjacent lot" is in a C5-3, C6-6, C6-7, C6-5.5, C6-6.5 or C6-7T District.

The provisions of Paragraph (c) of Section 74-792 as applied in the #Special Midtown District# shall be subject to the restrictions set forth in the table in Section 81-211 on the development rights (FAR) of a landmark "granting lot" for transfer purposes.

Wherever there is an inconsistency between any provision in Section 74-79 and the table in Section 81-211, the table in Section 81-211 shall apply.

[EXISTING PROVISION MOVED TO SECTION 81-63]

Within the Grand Central Subdistrict, any transfer of development rights from a landmark site may be made pursuant to either Section 74-79, or Section 81-63 (Transfer of Development Rights from Landmark Sites), but not both.

For #developments# or #enlargements# in C5-3, C6-6, C6-7 and C6-7T Districts, the City Planning Commission may also modify or waive the requirements of Section 23-86 (Minimum Distance Between Legally Required Windows and Walls or Lot Lines) and requirements governing the minimum dimensions of a #court#, where:

- (a) the required minimum distance as set forth in Section 23-86 is provided between the #legally required windows# in the #development# or #enlargement# and a wall or #lot line# on an adjacent #zoning lot# occupied by the landmark; and
- (b) such required minimum distance is provided by a light and air easement on the #zoning lot# occupied by the landmark #building or other structure#, and such easement is acceptable to the Department of City Planning and recorded in the County Clerk's office of the county in which such tracts of land are located.

For #developments# or #enlargements#, on #zoning lots# located in C5-3, C6-6, C6-7 and C6-7T Districts and with frontage on #streets# on which curb cuts are restricted, pursuant to Section 81-44, the Commission may also modify or waive the number of loading berths required pursuant to Section 36-62. In granting such special permit, the Commission shall find that:

- a loading berth permitted by Commission authorization, pursuant to Section 81-44, would have an adverse impact on the landmark #building or other structure# that is the subject of the special permit;
- (2) because of existing #buildings# on the #zoning lot#, there is no other feasible location for the required loading berths; and
- (3) the modification or waiver will not create or contribute to serious traffic congestion or unduly inhibit vehicular and pedestrian movement. For #developments# or #enlargements#, on #zoning lots# located in C5-3, C6-6, C6-7 and C6-7T Districts, the Commission may also modify the dimensions and minimum clear height required for pedestrian circulation space, pursuant to Sections 37-50 and 81-45. In granting such special permit, the Commission shall find that the modification will result in a distribution of #bulk# and arrangement of #uses# on the #zoning lot# that relate more harmoniously with the landmark #building or other structure# that is the subject of the special permit.

* *

81-214 Special provisions within the Vanderbilt Corridor in the Grand Central Subdistrict

[EXISTING PROVISION MOVED TO SECTION 81-63]

For #developments# or #enlargements# on #zoning lots# located within the Vanderbilt Corridor, as shown on Map 1 (Special Midtown-District and Subdistricts) of Appendix A of this Chapter, additional #floor area# may be permitted by the City Planning Commission-pursuant to Section 81-635 (Transfer of development rights by special permit) or Section 81-64 (Special Permit for Grand Central Public Realm Improvement Bonus), or any combination thereof, up to the maximum permitted #floor area# set forth in the table in Section 81-211 (Maximum floor area ratio for non-residential or mixed buildings), respectively. In no event shall the total #floor area ratio# of the #zoning lot# resulting from such proposed #development# or #enlargement# exceed 30.0.

81-23 Floor Area Bonus for Public Plazas

Within the #Special Midtown District#, for each square foot of #public plaza# provided on a #zoning lot#, the basic maximum #floor area# permitted on that #zoning lot# under the provisions of Section 81-211 (Maximum floor area ratio for non-residential or mixed buildings) may be increased by six square feet, provided that in no case shall such bonus #floor area# exceed a #floor area ratio# of 1.0.

This Section shall be applicable in all underlying districts throughout the #Special Midtown District#, except that there shall be no #floor area# bonus for a #public plaza# that is:

- (a) on #zoning lots# in the C5P District within the Preservation Subdistrict;
- (b) within 50 feet of a #street line# of a designated #street# on which retail or #street wall# continuity is required, pursuant to Sections 81-42 (Retail Continuity Along Designated Streets) or 81-43 (Street Wall Continuity Along Designated Streets);

- (c) on a #zoning lot#, any portion of which is within the Theater Subdistrict Core, as defined in Section 81-71 (General Provisions);
- on #zoning lots#, any portion of which is in the Grand Central (d) Subdistrict Core Area, as shown on Map 4 (East Midtown Subdistrict and Subareas) in Appendix A of this Chapter, or on #qualifying sites#, as defined in Section 81-613, in any other subarea of the East Midtown Subdistrict.

All #public plazas# provided within the #Special Midtown District# shall comply with the requirements for #public plazas# set forth in Section 37-70, inclusive.

A major portion of a #public plaza# may overlap with a sidewalk widening which may be provided to fulfill the minimum pedestrian circulation space requirements set forth in Section 81-45 (Pedestrian Circulation Space), provided that the overlapping portion of the #public plaza# also conforms to the design standards of Section 37-50 (REQUIREMENTS FOR PEDESTRIAN CIRCULATION SPACE) for a sidewalk widening. Such sidewalk widening may be included in the major portion of a "public plaza" for purposes of calculating the proportional restrictions set forth in Section 37-715.

Floor Area, Lot Coverage and Building Spacing Regulations for Residential Uses

Maximum floor area ratios for a residential building or the residential portion of a mixed building

81-25

General Provisions Relating to Height and Setback of Buildings

81-253

Special provisions for Grand Central the East Midtown, Theater, Fifth Avenue, Penn Center and Preservation Subdistricts

The provisions of Sections 81-26 (Height and Setback Regulations – Daylight Compensation) and 81-27 (Alternate Height and Setback Regulations – Daylight Evaluation) are supplemented and modified by special provisions applying in the Fifth Avenue Subdistrict, as set forth in Sections 81-81 (General Provisions) and 81-83 (Special Street Wall Requirements) or in the Theater Subdistrict as set forth in Sections 81-71 (General Provisions) and 81-75 (Special Street Wall and Setback Requirements) or in the Grand Central East Midtown Subdistrict as set forth in Sections 81-61 (General Provisions), 81-621 (Special street wall requirements) and 81-622 (Special height and setback requirements) 81-66 (Special Height and Setback Regulations), inclusive, or Section 81-671 (Special street wall requirements

The provisions of Sections 81-26 and 81-27 are not applicable in the Preservation Subdistrict, where height and setback is regulated by the provisions of Section 81-90 (SPECIAL REGULATIONS FOR PRESERVATION SUBDISTRICT), or in the Penn Center Subdistrict as set forth in Section 81-532 (Special street wall requirements).

Special permit for height and setback modifications

In the #Special Midtown District#, the City Planning Commission may modify the special height and setback regulations set forth in this Chapter only in accordance with the following provisions:

| Section 74-711 | (Landmark preservation in all districts) as modified by the provisions of Sections 81- 266 or 81-277 (Special permit for height and setback modifications) |
|----------------|---|
| Section 74-79 | (Transfer of Development Rights from Landmark Sites) where development rights are transferred from a landmark site to an adjacent lot in a C5-3, C6-6 or C6-7 District, as modified by Section 81-212, and the total #floor area# on the adjacent lot resulting from such transfer exceeds the basic maximum #floor area ratio# by more than 20 percent. In such cases, the granting of a special permit by the Commission for height and setback |

(Special permit modifications of Section 81-254, Section 81-40 and certain Sections of Article Section 81-066 VII, Chapter 7)

modifications shall be in accordance with the

provisions of Sections 81-266 or 81-277

(Special permit for transfer of development Section 81-632 rights from landmarks to the Vanderbilt Corridor Subarea)

Section 81-64 81-633 (Special Permit permit for Grand Central public realm improvements Public Realm

Improvement Bonus

Section 81-685 (Special permit to modify qualifying site

provisions)

Section 81-635 (Transfer of development rights by special

permit).

81-27

Alternative Alternate Height and Setback Regulations - Daylight **Evaluation**

81-271 **Definitions**

* * *

Daylight Evaluation Chart (DEC)

A graphic tool which permits objective measurements of portions of sky blocked by a #building# when it is viewed from a #vantage point#. There are three #daylight evaluation charts# for use with #street# widths of 60 feet, 75 to 80 feet and 100 feet and over, respectively. All #buildings# are drawn on the appropriate #daylight evaluation chart# to evaluate their compliance with the regulations of Section 81-27 (Alternate Height and Setback Regulations – Daylight Evaluation). The three #daylight evaluation charts# are presented located in Appendix A B of this Chapter. A fourth chart, also located in Appendix B, is available for use for #qualifying sites# in the East Midtown Subdistrict, as defined in Section 81-613, with frontage along Park

81-40 MANDATORY DISTRICT PLAN ELEMENTS

General Provisions

The provisions of Section 81-40 (MANDATORY DISTRICT PLAN ELEMENTS) specify mandatory planning and urban design features. Requirements which apply generally or with minor specified exceptions throughout the #Special Midtown District# are fully set forth in the provisions of Section 81-40. For requirements which are not generally applicable but tied to specific locations within the District, the locations where these requirements apply are shown on Map 2 (Retail and Street Wall Continuity) or Map 3 (Subway Station and Rail Mass Transit Facility Improvement Areas) in Appendix A of this Chapter.

The provisions of Section 81-40 are all primarily oriented toward the accommodation and well-being of pedestrians. The requirements pertain to a number of elements which are interrelated and complement one another but are set forth in different sections because they can be treated separately. Sections 81-42 (Retail Continuity along Designated Streets), 81-43 (Street Wall Continuity along Along Designated Streets) and 81-44 (Curb Cut Restrictions) are a group of sections with closely related purposes concerned with amenity and the well-being and safety of pedestrians. Sections 81-45 to 81-48, inclusive, are all concerned primarily with pedestrian traffic circulation. Major #building# entrances are focal points of heavy pedestrian traffic, so that controls on the locations of these entrances, as set forth in Section 81-48, are closely related to the pedestrian circulation space requirements.

Special district plan requirements for the Penn Center Subdistrict are set forth in Section 81-50 (SPECIAL REGULATIONS FOR THE PENN CENTER SUBDISTRICT), for the Grand Central East Midtown Subdistrict are set forth in Section 81-60 (SPECIAL REGULATIONS FOR THE GRAND CENTRAL EAST MIDTOWN SUBDISTRICT), for the Theater Subdistrict are set forth in Section 81-70 (SPECIAL REGULATIONS FOR THEATER SUBDISTRICT), for the Fifth Avenue Subdistrict are set forth in Section 81-80 (SPECIAL REGULATIONS FOR FIFTH AVENUE SUBDISTRICT) and for the Preservation Subdistrict are set forth in Section 81-90 (SPECIAL REGULATIONS FOR PRESERVATION SUBDISTRICT).

81-412 **Directions** Directional signs

81-42 Retail Continuity along Designated Streets

For #buildings developed# or #enlarged# after May 13, 1982, where the ground floor level of such #development# or #enlarged# portion of the #building# fronts upon a designated retail #street# (see Appendix A, Map 2), #uses# within #stories# on the ground floor or with a floor level within five feet of #curb level# shall be limited to retail, personal service or amusement #uses# permitted by the underlying zoning district regulations but not including #uses# in Use Groups 6B, 6E, 7C, 7D, 8C, 8D, 9B, 10B, 11 and 12D or automobile showrooms or plumbing, heating or ventilating equipment showrooms. Museums and libraries shall be permitted. A #building's street# frontage shall be allocated exclusively to such #uses#, except for:

* * *

Special #use# regulations apply along designated retail #streets# located within the boundaries of the Penn Center Subdistrict, the East Midtown Subdistrict, the Theater Subdistrict or the Fifth Avenue Subdistrict and #uses# along such designated #streets# shall be subject to the respective subdistrict retail requirements in Sections 81-531, 81-674, 81-72 and 81-82.

Special ground level and entertainment-related #use# regulations apply to #zoning lots# located within the Theater Subdistrict Core, as defined in Section 81-71 (General Provisions), and such #zoning lots# shall meet the ground level and entertainment-related #use# requirements of Section 81-72 (Use Regulations Modified).

* * *

81-60 SPECIAL REGULATIONS FOR THE EAST MIDTOWN GRAND CENTRAL SUBDISTRICT

81-61 General Provisions

In order to preserve and protect the character of the Grand Central Subdistrict, as well as to expand and enhance the Subdistrict's extensive pedestrian and mass transit circulation network, and to facilitate the development of exceptional and sustainable buildings within the Vanderbilt Corridor, special regulations are set forthin Section 81-60 (SPECIAL REGULATIONS FOR THE GRAND CENTRAL SUBDISTRICT), inclusive, governing urban design and streetscape relationships, the transfer of development rights from landmarks, and the improvement of the pedestrian and mass transit circulation network.

Special regulations are set forth in this Section to protect and strengthen the economic vitality and competitiveness of East Midtown by facilitating the development of exceptional modern and sustainable office towers; enabling improvements to the above-and below-grade pedestrian circulation network; protecting and strengthening the role of landmark buildings as important features of East Midtown; protecting and enhancing the role of Grand Central Terminal as a major transportation hub within East Midtown and the City; expanding and enhancing the pedestrian circulation network connecting Grand Central Terminal to surrounding development and minimizing pedestrian congestion; and protecting the surrounding area's iconic character. Such regulations establish special provisions governing maximum floor area, sustainability, urban design and streetscape enhancements, the transfer of development rights from landmarks, and the improvement of the surface and subsurface pedestrian circulation network in the East Midtown Subdistrict.

The regulations of Sections 81-60 (SPECIAL REGULATIONS FOR THE EAST MIDTOWN SUBDISTRICT), inclusive, are applicable only in the Grand Central East Midtown Subdistrict, the boundaries of which are shown on Map 1 (Special Midtown District and Subdistricts) and Map 4 (East Midtown Subdistrict and Subareas) in Appendix A of this Chapter. These regulations supplement or modify the provisions of this Chapter applying generally to the #Special Midtown District#, of which this Subdistrict is a part.

As set forth in Section 81-212 (Special provisions for transfer of development rights from landmark sites), transfer of development rights from landmark sites may be allowed pursuant to Section 81-63.

The provisions of Section 81-23 (Floor Area Bonus for Public Plazas) are inapplicable to any #zoning lot#, any portion of which is located within the Grand Central Subdistrict.

Where the #lot line# of a #zoning lot# coincides with the boundary of the public place located at the southerly prolongation of Vanderbilt Avenue between East 42nd Street and East 43nd Street, such #lot line# shall be considered to be a #street line# for the purposes of applying the #use#, #bulk# and urban design regulations of this Chapter.

81-611 Special use provisions Applicability of regulations

[EXISTING PROVISIONS REPLACED BY TEXT IN SECTION 81-621]

- (c) Except as provided in Paragraph (b) of this Section, within the Vanderbilt Corridor, as shown in on Map 1 (Special Midtown District and Subdistricts) in Appendix A of this Chapter, the #development# of a #building# containing a #transient hotel#, as listed in Use Group 5, or the #conversion# or change of #use# within an existing #building# to a #transient hotel#, shall only be allowed by special permit of the City Planning Commission, pursuant to Section 81-65:
- (d) In the event a casualty damages or destroys a #building# within

the Vanderbilt Corridor, that was used as a #transient hotel# as of May 27, 2015, to an extent greater than the limits set forth in Section 52-53 (Buildings or Other Structures in All Districts), such #building# may be reconstructed and used as a #transient hotel# without obtaining a special permit, provided the #floor area# of such reconstructed #building# does not exceed the underlying district #floor area ratio# regulations:

The provisions of Section 81-60, inclusive, shall apply in the East Midtown Subdistrict as follows:

- Section 81-61, inclusive, sets forth general provisions, applicability and definitions for the East Midtown Subdistrict;
- (i) Section 81-62, inclusive, sets forth special use provisions;
- (k) Section 81-63, inclusive, sets forth special #floor area# provisions for the Vanderbilt Corridor Subarea;
- Section 81-64, inclusive, sets forth special #floor area# provisions for #qualifying sites#;
- $\underline{\text{(m)}}$ Section 81-65, inclusive, sets forth special #floor area# provisions for all other #zoning lots#;
- (n) Section 81-66, inclusive, sets forth certain height and setback modifications to the provisions of Sections 81-26 and 81-27;
- (o) Section 81-67, inclusive, sets forth certain modifications to the mandatory district plan elements of Section 81-40, inclusive; and
- (p) Section 81-68, inclusive, sets forth additional provisions pertaining to #qualifying sites#.

81-612 Applicability along district boundaries

For #zoning lots# divided by district boundaries, the underlying provisions shall apply, except as follows.

- (a) For #qualifying sites# divided by district boundaries where both districts have the same maximum #floor area ratio# set forth in Rows E and H of the table in Section 81-64 (Special Floor Area Provisions for Qualifying Sites), the provisions of Section 33-16 (Special
 - Provisions for Zoning Lots Divided by District Boundaries) shall not apply. In lieu thereof, the #floor area# resulting from the provisions of Section 81-64, inclusive, may be located anywhere on the #zoning lot#.
- (b) For #zoning lots# divided by subarea boundaries, the provisions of Article VII, Chapter 7 shall apply.
- (c) For #zoning lots# with #landmark buildings or other structures# where more than 50 percent of the #lot area# is located within the #Special Midtown District#, and which #abut# the East Midtown Subdistrict boundary, such #zoning lot# may be considered as part of the Subdistrict for the purposes of transferring development rights pursuant to the applicable provisions of Sections 81-642 (Transfer of development rights from landmarks to qualifying sites) or 81-653 (Special permit for transfer of development rights from landmarks to non-qualifying sites). However, the maximum amount of #floor area# that may be transferred from a #granting lot#, or portion thereof, located outside the Special Midtown District shall be the maximum #floor area ratio# permitted under the applicable underlying zoning district.

81-613 Definitions

Adjacent lot

For the purposes of Section 81-60, inclusive, an "adjacent lot" is:

- (c) a #zoning lot# that is contiguous to the lot occupied by the designated #landmark building or other structure# or one that is across a #street# and opposite the lot occupied by such designated #landmark building or other structure#, or, in the case of a #corner lot#, one that fronts on the same #street# intersection as the lot occupied by such #landmark building or other structure#; and
- (d) in C5-3 or C6-6 Districts, a #zoning lot# that is contiguous to, or across a #street# and opposite another lot or series of lots that, except for the intervention of #streets# or #street# intersections, extend to the lot occupied by such designated #landmark building or other structure#. All such lots shall be in the same ownership (fee ownership or ownership as defined under #zoning lot# in Section 12-10 (DEFINITIONS)).

Granting lot

For the purposes of Section 81-60, inclusive, a "granting lot" shall mean a #zoning lot# that contains a #landmark building or other structure#. Such #granting lot# may transfer development rights pursuant to Sections 81-632 (Special permit for transfer of development rights from landmarks to the Vanderbilt Corridor Subarea), 81-642 (Transfer of development rights from landmarks to qualifying sites), or 81-653

(Special permit for transfer of development rights from landmarks to non-qualifying sites).

Landmark #building or other structure#

For the purposes of Section 81-60, inclusive, a "landmark #building or other structure" shall include any structure designated as a landmark by the Landmarks Preservation Commission pursuant to the New York City Charter and Administrative Code, but shall not include those portions of #zoning lots# used for cemetery purposes, statues, monuments or bridges. No transfer of development rights is permitted pursuant to this Section from those portions of #zoning lots# used for cemetery purposes, or any structures within historic districts, statues, monuments or bridges.

Non-qualifying site

For the purposes of Section 81-60, inclusive, a "non-qualifying site" shall refer to a #zoning lot# that does not meet the criteria for a #qualifying site# and is located in a subarea other than the Vanderbilt Corridor Subarea.

Public Realm Improvement Fund

For the purposes of Section 81-60, inclusive, the "Public Realm Improvement Fund" (the "Fund") shall be a separate account established for the deposit of contributions made when #developments# on #qualifying sites# in the East Midtown Subdistrict will exceed the basic maximum #floor area ratio# set forth in Section 81-64 (Special Floor Area Provisions for Qualifying Sites) through their utilization of the provisions of either Sections 81-642 (Transfer of development rights from landmarks to qualifying sites) or 81-643 (Special provisions for retaining non-complying floor area). The Fund shall be utilized, at the discretion of the #Public Realm Improvement Fund Governing Group#, to provide funding to implement improvements to the East Midtown Subdistrict, and its immediate vicinity.

Public Realm Improvement Fund Development Rights Valuation

For the purposes of Section 81-60, inclusive, the "Public Realm Improvement Fund Development Rights Valuation" ("Development Rights Valuation") shall be a value per square foot of transferable development rights in the East Midtown Subdistrict, which shall provide a basis for establishing a minimum contribution to the #Public Realm Improvement Fund#. As of [date of enactment] the Development Rights Valuation shall be set at \$393.00 per square foot.

When proposing an adjustment to the Development Rights Valuation, the Department of City Planning shall undertake a transferrable development rights valuation study conducted by qualified professionals utilizing industry best practices. The City Planning Commission shall, by rule, review and adjust the Development Rights Valuation, pursuant to the City Administrative Procedures Act not more than once every three years and not less than once every five years.

An applicant, upon written request to the Commission, may request a transferable development rights valuation study to determine any recent changes in market conditions within the Subdistrict. The study must be paid for by the applicant and completed within a one-year timeframe. The Department of City Planning shall initiate the study, to be conducted by qualified professionals utilizing industry best practices and the Commission shall, by rule, review and adjust the Development Rights Valuation pursuant to the City Administrative Procedures Act.

Public Realm Improvement Fund Governing Group

For the purposes of Section 81-60, inclusive, the "Public Realm Improvement Fund Governing Group" (the "Governing Group") shall be established to administer the #Public Realm Improvement Fund#, and shall consist of nine members: five members shall be representatives of City agencies, appointed by and serving at the pleasure of the Mayor; one member shall be a representative of the Office of the Manhattan Borough President; one member shall be a representative of the New York City Council member representing the City Council district encompassing the largest portion of the East Midtown Subdistrict; one member shall be a representative of Manhattan Community Board 5; and one member shall be a representative of Manhattan Community Board 6.

The Governing Group's purpose shall be to bolster and enhance East Midtown's status as a premier central business district with a high-quality public realm, by allocating funds from the #Public Realm Improvement Fund# to implement above-grade or below-grade public realm improvement projects. The Governing Group shall establish and maintain a Public Realm Improvement Concept Plan ("Concept Plan"), for the purpose of creating a list of priority improvements, and shall have the authority to amend such Concept Plan, and associated list of improvements, as necessary. All priority improvements in the Concept Plan shall meet the criteria set forth in Section 81-683 (Criteria for improvements in the Public Realm Improvement Concept Plan).

The Governing Group shall adopt procedures for the conduct of its activities, which shall be consistent with the goals of the Subdistrict.

All meetings of the Governing Group shall be open to the public with advance notice provided of all meetings and public hearings.

Qualifying site

For the purposes of Section 81-60, inclusive, a "qualifying site" shall refer to a #zoning lot#:

- (g) that is not located in the Vanderbilt Corridor Subarea;
- (h) that has frontage along a #wide street#;
- (i) where, at the time of #development#, either a portion of such #zoning lot's wide street# frontage is clear of #buildings or other structures#, or, the entire #block# frontage along such #wide street# is occupied by #landmark building or other structures#;
- (j) where a #building# is #developed# in accordance with the #floor area# provisions of Section 81-64 (Special Floor Area Provisions for Qualifying Sites);
- (k) where a maximum of 20 percent of the #floor area# permitted on such #zoning lot# is allocated to #residential uses#; and
- (1) where such #building# being #developed# complies with the performance requirements of Section 81-681 (Building energy design requirements for qualifying sites).

Receiving lot

For the purposes of Section 81-60, inclusive, a "receiving lot" shall mean a #zoning lot# to which development rights of a #granting lot# are transferred. Such #receiving lot# may receive a transfer of development rights pursuant to Sections 81-632 (Special permit for transfer of development rights from landmarks to the Vanderbilt Corridor Subarea), 81-642 (Transfer of development rights from landmarks to qualifying sites), or 81-653 (Special permit for transfer of development rights from landmarks to non-qualifying sites).

51-52 Special Bulk and Urban Design Requirements Use Provisions

[EXISTING PROVISIONS REPLACED BY TEXT IN SECTION 81-611]

In addition to the requirements set forth in Sections 81-25 (General Provisions Relating to Height and Setback of Buildings) and 81-40 (MANDATORY DISTRICT PLAN ELEMENTS), the provisions of this Section shall apply to a #zoning lot# having 50 percent or more of its #lot area# within the Grand Central Subdistrict. For the purposes of this Section, all such #zoning lots# shall be deemed to be entirely within the Subdistrict. If any of the provisions of Sections 81-25, 81-40 and 81-62 are in conflict, the regulations of this Section shall govern.

81-621

Special provisions for transient hotels Special street wall requirements

[EXISTING PROVISIONS REPLACED BY TEXT IN SECTION 81-671]

The requirements of Section 81-43 (Street Wall Continuity Along-Designated Streets) shall be applicable within the Subdistrict, except as modified in this Section.

#Buildings# with frontage on Park, Lexington, Madison and Vanderbilt Avenues, or Depew Place, shall have a #street wall# within 10 feet of the #street line# of such #streets#.

On 42nd Street, the #street wall# shall be at the #street line#. The width of the required #street wall# shall be at least 80 percent of the length of the #front lot line#. The minimum height of such #street walls# without any setback shall be 120 feet above #curb level# or the height of the #building#, whichever is less, and the maximum height shall not exceed 150 feet above #curb level#. Where a #zoning lot# is bounded by the intersection of Park, Lexington, Madison and Vanderbilt Avenues, 42nd Street or Depew Place and any other #street#, these #street wall# height regulations shall apply along the full length of the #zoning lot# along the other #street# or to a distance of 125 feet from the intersection, whichever is less.

Beyond 125 feet from the intersection, the maximum height of the #street wall# above #curb level# shall not exceed 120 feet. For such #building#, the provisions of Section 81-262 (Maximum height of front wall at the street line) shall not be applicable.

However, the ten foot setback requirement of Section 81-263, Paragraph (a), shall apply only to those portions of the #building#above this height.

Within the East Midtown Subdistrict, as shown on Map 1 (Special Midtown District and Subdistricts) in Appendix A of this Chapter, the #development# of a #building# containing a #transient hotel#, as listed in Use Group 5, or the #conversion# or change of #use# within an existing #building# to a #transient hotel#, shall only be allowed by special permit of the City Planning Commission.

However, in the event a casualty damages or destroys a #building# within the East Midtown Subdistrict that was used as a #transient hotel# as of May 27, 2015 in the Vanderbilt Corridor Subarea or on [date of enactment] in other Subareas, such #building# may be

reconstructed and used as a #transient hotel# without obtaining a special permit, provided the #floor area# of such reconstructed #building# does not exceed the applicable basic maximum #floor area ratio# set forth in Section 81-60, inclusive.

To permit such a #transient hotel#, the Commission shall find that such #transient hotel# will:

- (c) be appropriate to the needs of businesses in the vicinity of the East Midtown area; and
- (d) provide on-site amenities and services that will support the area's role as an office district. Such business-oriented amenities and services shall be proportionate to the scale of the #transient hotel# being proposed, and shall include, but shall not be limited to, conference and meeting facilities, and telecommunication services.

The Commission may prescribe additional conditions and safeguards to minimize adverse effects on the character of the surrounding area.

81-622

Location of uses in mixed buildings Special height and setback requirements

[EXISTING PROVISIONS REPLACED BY TEXT IN SECTION 81-661]

Within the Subdistrict, the provisions of Sections 81-26 (Height and Setback Regulations-Daylight Compensation) or 81-27 (Alternate Height and Setback Regulations-Daylight Evaluation) shall apply to all #buildings# on a #zoning lot#, except that:

- (c) where such #buildings# are governed by Section 81-26, no #compensating recess# shall be required for the #encroachment# of that portion of the #building# below 150 feet above #curb level#; or
- (d) where such #buildings# are governed by Section 81-27, the computation of daylight evaluation shall not include any daylight blockage, daylight credit, profile daylight blockage or available daylight for that portion of the #building# below 150 feet above #curb level#. However, the passing score required pursuant to Paragraph (i) of Section 81-274 shall apply:

For #mixed buildings developed# on #qualifying sites#, the provisions of Section 32-422 (Location of floors occupied by commercial uses) are modified to permit the following #uses#, subject to the underlying zoning district regulations, on the same #story# as, or at any #story# above, #residential uses#, provided that no access exists between such #uses# at any level above the ground floor:

open or enclosed observation decks;

open or enclosed publicly-accessible spaces;

eating or drinking establishments, as listed in Use Groups 6A, 6C, 10A and 12A;

bowling alleys, as listed in Use Group 8A and 12A;

theaters, as listed in Use Group 8A;

commercial art galleries, as listed in Use Group 6C;

gymnasiums, used exclusively for basketball, handball, paddleball, racketball, squash and tennis, as listed in Use Group 9A;

wedding chapels and banquet halls, as listed in Use Group 9A;

enclosed skating rinks, as listed in Use Group 12A;

swimming pools and gymnasium #uses# which are #accessory# to any other #use# located within the #building#; and

#physical culture or health establishments# permitted pursuant to Section 73-36.

For such #uses#, the provisions of Section 32-41 (Enclosure within Buildings) shall not apply.

81-623

Building lobby entrance requirements

[EXISTING PROVISIONS REPLACED BY TEXT IN PARAGRAPH (b) OF SECTION 81-674]

For #buildings developed# or #enlarged# on the ground floor after August 26, 1992, #building# lobby entrances shall be required on each #street# frontage of the #zoning lot# where such #street# frontage is greater than 75 feet in length, except that if a #zoning lot# has frontage on more than two #streets#, #building# entrances shall be required only on two #street# frontages. Each required #building# entrance shall lead directly to the #building# lobby. #Buildings developed# from May 13, 1982, to August 25, 1992, shall be subject to the provisions of Section 81-47 (Major Building Entrances).

Required #building# entrances on opposite #street# frontages shall be connected directly to the #building# lobby by providing a through #block# connection in accordance with Paragraph (h) of Section 37-53 (Design Standards for Pedestrian Circulation Spaces), except that such through #block# connection shall be located at least 50 feet from the nearest north/south #wide street#.

Each required #building# entrance shall include a #building# entrance recess area, as defined in Paragraph (b) of Section 37-53, except that for #developments# or #enlargements# with frontage on Madison or Lexington Avenues or 42nd Street, the width of a #building# entrance recess area shall not be greater than 40 feet parallel to the #street line# and there may be only one #building# entrance recess area on each such #street# frontage.

81-624

Curb cut restrictions and loading berth requirements

[EXISTING PROVISIONS REPLACED BY TEXT IN SECTION 81-675]

In addition to the provisions of Section 81-44 (Curb Cut Restrictions), for a #through lot#, the required loading berth shall be arranged so as to permit head-in and head-out truck movements to and from the #zoning lot#.

The maximum width of any curb cut (including splays) shall be 15 feet for one-way traffic and 25 feet for two-way traffic. Curb cuts shall not be permitted on 47th Street between Park and Madison Avenues or on 45th Street between Depew Place and Madison Avenue.

81-625

Pedestrian circulation space requirements

[EXISTING PROVISIONS REPLACED BY TEXT IN SECTION 81-676]

Any #development# or #enlargement# within the Grand Central Subdistrict shall be subject to the provisions of Sections 81-45 (Pedestrian Circulation Space), 81-46 (Off-street Relocation or Renovation of a Subway Stair) and 81-48 (Off-street Improvement of Access to Rail Mass Transit Facility), except that:

- (d) no arcade shall be allowed within the Subdistrict;
- (e) within the Subdistrict, a sidewalk widening may be provided onlyfor a #building# occupying an Avenue frontage, provided that such sidewalk widening extends for the length of the full #block# front; and
- (f) for #developments# or #enlargements# on #zoning lots# located within the Vanderbilt Corridor, as shown on Map 1 (Special Midtown District and Subdistricts) in Appendix A of this Chapter, up to a maximum of 3,000 square feet of on-site improvements to the public realm provided in accordance with a special permit pursuant to Section 81-635 (Transfer of development rights by special permit) or Section 81-64 (Special Permit for Grand Central Public Realm Improvement Bonus) may be applied toward the pedestrian circulation space requirement.

81-626

Retail continuity requirements

[EXISTING PROVISIONS REPLACED BY TEXT IN PARAGRPAH (a) OF SECTION 81-674

For #developments# or #enlargements# on #zoning lots# located within the Vanderbilt Corridor, as shown on Map 1 (Special Midtown District and Subdistricts) in Appendix A of this Chapter, where a #building#fronts upon a designated retail #street#, as shown on Map 2 (Retail and & Street Wall Continuity), any portion of such #building*s# groundfloor level frontage along such designated retail #street# allocated to above- or below-grade public realm improvements provided in accordance with a special permit pursuant to Section 81-635 (Transfer of development rights by special permit) or Section 81-64 (Special Permit for Grand Central Public Realm Improvement Bonus) shall be excluded from the retail continuity requirements of Section 81-42 (Retail Continuity along Designated Streets).

81-63

Transfer of Development Rights from Landmark Sites Special Floor Area Provisions for the Vanderbilt Corridor Subarea

[EXISTING PROVISIONS REPLACED BY TEXT IN DEFINITIONS IN SECTION 81-613]

For the purposes of the Grand Central Subdistrict:

A "landmark #building or other structure#" shall include any structure designated as a landmark pursuant to the New York City Charter, but shall not include those portions of #zoning lots# used for cemetery purposes, statues, monuments or bridges. No transfer of development rights is permitted pursuant to this Section from those portions of #zoning lots# used for cemetery purposes, or any structures within historic districts, statues, monuments or bridges.

A "granting lot" shall mean a #zoning lot# which contains a landmark #building or other structure#. Such "granting lot" may transfer development rights pursuant to Sections 81-634 or 81-635 provided that 50 percent or more of the "granting lot" is within the boundaries of the Grand Central Subdistrict.

A "receiving lot" shall mean a #zoning lot# to which development rights of a "granting lot" are transferred. Such "receiving lot" may receive a transfer of development rights pursuant to Sections 81-634 or 81-635 provided that 50 percent or more of the "receiving lot" is within the

boundaries of the Grand Central Subdistrict and provided that the "receiving lot" occupies frontage on Madison or Lexington Avenues or 42nd Street, if such "receiving lot" is west of Madison Avenue or east of Lexington Avenue:

For #non-residential buildings# or #mixed buildings# in the Vanderbilt Corridor Subarea of the East Midtown Subdistrict, as shown on Map 4 (East Midtown Subdistrict and Subareas) in Appendix A of this Chapter, the basic maximum #floor area ratios# of the underlying-districts shall apply as set forth in this Section. Such basic maximum #floor area ratio# on any #zoning lot# may be increased by bonuses or other #floor area# allowances only in accordance with the provisions of this Chapter, and the maximum #floor area ratio# with such additional #floor area# allowances shall in no event exceed the amount set forth for each underlying district in the following table:

| | Means for Achieving Permitted FAR Levels on a #Zoning Lot# in the Vanderbilt Corridor Subarea | Maximum #Floor Area Ratio# (FAR) |
|---|--|-------------------------------------|
| A | Basic Maximum FAR | 15 |
| В | Maximum Special Permit #Floor Area# Allowances: (District-wide Incentives), Subway station improvements (Section 74-634) | 3.0 |
| C | Maximum FAR of Lots Involving Land | dmarks: |
| | Maximum FAR of a lot containing non-bonusable landmark (Section 74-711 or as-of-right) | 15.0 |
| | Development rights (FAR) of a landmark lot for transfer purposes (Section 74-79) | 15.0 |
| | Maximum amount of transferable development rights (FAR) from a landmark #zoning lot# that may be utilized on: | |
| | (c) an #adjacent lot# (Section 74-79) | No Limit |
| | (d) a #receiving lot# (Section 81-632) | 15.0 |
| D | Maximum #Floor Area# Allowances by Special Permit for Grand Central public realm improvements (Section 81-633) | 15.0 |
| Е | Maximum Total FAR of a Lot with Transferred Development Rights on #receiving lots# (Section 81-632) or District-wide Incentives (including Section 81-633) | 30.0 |
| F | Maximum Total FAR of a Lot with Transferred Development Rights on an #adjacent lot#(Section 74-79) or District-wide Incentives (other than Section 81-633) | No Limit |

Any transfer of development rights from a landmark site may be made pursuant to either Section 74-79 or Section 81-632 (Special permit for transfer of development rights from landmarks to the Vanderbilt Corridor Subarea), but not both.

81-631 Requirements for application

Special provisions for transfers of development rights

All applications for transfers of development rights pursuant to the special permit by the City Planning Commission in Section 81-632 (Special permit for transfer of development rights from landmarks to the Vanderbilt Corridor Subarea) shall also comply with the regulations of this Section.

(d) Requirements for applications

In addition to the land use review application requirements, an application filed with the City Planning Commission for certification pursuant to Section 81-634 (Transfer of development rights by certification) or special permit pursuant to Section 81-635 (Transfer of development rights by special permit) Section 81-632 shall be made jointly by the owners of the "granting lot" and "receiving lot" agranting lot" and shall include:

- (a)(1) site plan and zoning calculations for the "granting lot" and "receiving lot" #granting lot# and #receiving lot#;
- (b) (2) a program for the continuing maintenance of the landmark;

- (c)(3) a report from the Landmarks Preservation Commission concerning the continuing maintenance program of the landmark and, for those "receiving" sites in the immediate vicinity of the landmark, a report concerning the harmonious relationship of the #development# or #enlargement# to the landmark;
- (d)(4) for #developments# or #enlargements# pursuant to Section 81-635, a plan of any required pedestrian network improvement; and
- (e)(5) any such other information as may be required by the Commission.

A separate application shall be filed for each transfer of development rights to an independent "receiving lot" #receiving lot# pursuant to Section 81-63 Transfer of Development Rights from Landmark Sites) 81-632.

(e) Conditions and limitations

[INSERT THE FOLLOWING EXISTING TEXT FROM SECTION 81-632]

The transfer of development rights from a "granting lot" to a "receiving lot," #granting lot# to a #receiving lot#, pursuant to Section 81-63 Section 81-632, shall be subject to the following conditions and limitations:

- (a) (1) the maximum amount of #floor area# that may be transferred from a "granting lot" #granting lot# shall be the maximum #floor area# allowed by Section 33-12 for #commercial buildings# on such landmark #zoning lot#, as if it were undeveloped, less the total #floor area# of all existing #buildings# on the landmark #zoning lot#;
- (b) (2) for each "receiving lot," #receiving lot#, the #floor area# allowed by the transfer of development rights under Section 81-632 shall be in addition to the maximum #floor area# allowed by the district regulations applicable to the "receiving lot," #receiving lot#, as shown in Section 81-211 the table in Section 81-63 (Special Floor Area Provisions for the Vanderbilt Corridor Subarea); and
- (e)(3) each transfer, once completed, shall irrevocably reduce the amount of #floor area# that may be #developed# or #enlarged# on the "granting lot" #granting lot# by the amount of #floor area# transferred. If the landmark designation is removed, the #landmark #building or other structure# is destroyed or #enlarged#, or the "landmark lot" #zoning lot# with the #landmark building or other structure# is redeveloped, the "granting lot" #granting lot# may only be #developed# or #enlarged# up to the amount of permitted #floor area# as reduced by each transfer.

(f) Transfer instruments and notice of restrictions

[INSERT THE FOLLOWING EXISTING TEXT FROM SECTION 81-633]

The owners of the "granting lot" #granting lot# and the "receiving lot" #receiving lot shall submit to the City Planning Commission a copy of the transfer instrument legally sufficient in both form and content to effect such a transfer. Notice of the restrictions upon further #development# or #enlargement# of the "granting lot" #granting lot# and the "receiving lot" #receiving lot* shall be filed by the owners of the respective lots in the Office of the Register of the City of New York (County of New York), a certified copy of which shall be submitted to the City Planning Commission.

Both the instrument of transfer and the notice of restrictions shall specify the total amount of #floor area# transferred and shall specify, by lot and block numbers, the lots from which and the lots to which such transfer is made.

81-632

Conditions and limitations Special permit for transfer of development rights from landmarks to the Vanderbilt Corridor Subarea

[INSERT THE FOLLOWING EXISTING TEXT FROM 81-635]

Within the Grand Central Subdistrict Core Vanderbilt Corridor Subarea, as shown on Map 1 (Special Midtown District and Subdistricts) Map 4 (East Midtown Subdistrict and Subareas) in Appendix A of this Chapter, the City Planning Commission may permit the transfer of development rights from a "granting lot" to a "receiving lot" #granting lot# in the Grand Central Core Area, as shown on Map 4, to a #receiving lot#, and, in conjunction with such transfer, the Commission may permit modifications to #bulk# regulations, mandatory plan elements, and provisions regarding #zoning lots# divided by district boundaries, as set forth in Paragraph (a) of this Section, provided that the Commission determines that the #development# or #enlargement# complies with the conditions of Paragraph (b), the findings of Paragraph (c) and the additional requirements of Paragraph (d) of this Section.

- (a) The Commission may permit:
 - (1) a transfer of development rights from a "granting lot" to a "receiving lot" #granting lot# to a #receiving lot# provided that:
 - (i) for #zoning lots# located within the Vanderbilt Corridor, as shown on Map 1 in Appendix A of this Chapter, the resultant #floor area ratio# on the #receiving lot# "receiving lot" does not exceed 30.0; and
 - (ii) for #zoning lots# outside the Vanderbilt Corridor, the resultant #floor area ratio# on the "receiving lot" does not exceed 21.6:
 - (2) modifications of the provisions of Sections 77-02 (Zoning Lots not Existing Prior to Effective Date or Amendment of Resolution), 77-21 (General Provisions), 77-22 (Floor Area Ratio) and 77-25 (Density Requirements) for any #zoning lot#, whether or not it existed on December 15, 1961, or any applicable subsequent amendment thereto, #floor area# or #dwelling units# permitted by the district regulations which allow a greater #floor area ratio# may be located within a district that allows a lesser #floor area ratio#;
 - (3) in the case of an #enlargement# to an existing #building# utilizing the transfer of development rights from a designated landmark, modifications of the provisions of Sections 81-66 (Special Height and Setback Requirements), 81-621 81-671 (Special street wall requirements), 81-622 (Special height and setback requirements), 81-674 (Ground floor use provisions) 81-623 (Building lobby entrance-requirements), 81-624 81-675 (Curb cut restrictions and loading berth requirements), 81-625 81-676 (Pedestrian circulation space requirements), and Sections 81-25 (General Provisions Relating to Height and Setback of Buildings), 81-26 (Height and Setback Regulations Daylight Compensation) and 81-27 (Alternate Height and Setback Regulations Daylight Evaluation) in order to accommodate existing structures and conditions;
 - (4) for #zoning lots# of more than 40,000 square feet of #lot area# that occupy an entire #block#, modifications of #bulk# regulations, except #floor area ratio# regulations; and
 - (5) for #zoning lots# located within the Vanderbilt Corridor, modifications, whether singly or in any combination, to:
 - the #street wall# regulations of Sections 81-43 (Street Wall Continuity Along Designated Streets), inclusive, or 81-621 81-671 (Special street wall requirements), inclusive;
 - (ii) the height and setback regulations of Sections 81-26
 (Height and Setback Regulations Daylight Compensation), inclusive, 81-27 (Alternative Height and Setback Regulations-Daylight Evaluation), inclusive, or 81-622 (Special height and setback requirements); or
 - (iii) the mandatory district plan elements of Sections 81-42 (Retail Continuity along Along Designated Streets), 81-44 (Curb Cut Restrictions), 81-45 (Pedestrian Circulation Space), 81-46 (Off-street Relocation or Renovation of a Subway Stair), 81-47 (Major Building Entrances), 81-48 (Off-street Improvement of Access to Rail Mass Transit Facility), 81-623 (Building lobby-entrance requirements) 81-674 (Ground floor use provisions), 81-624 81-675 (Curb cut restrictions and loading berth requirements), 81-625 81-676 (Pedestrian circulation space requirements) or 37-50 (REQUIREMENTS FOR PEDESTRIAN CIRCULATION SPACE), inclusive, except that no modifications to the required amount of pedestrian circulation space set forth in Section 37-51 shall be permitted.

(b) Conditions

As a condition for granting a special permit pursuant to this Section, the design of the #development# or #enlargement# shall include a major improvement of the above- or below-grade, pedestrian or mass transit circulation network in the Subdistrict Grand Central Core Area. However, in the case of #developments# or #enlargements# on #zoning lots# located within the Vanderbilt Corridor, this condition may be waived by the Commission, where appropriate, or may be deemed to have been met by utilization of the provisions of Section 81-633 81-64 (Special Permit permit for Grand Central Public Realm Improvement Bonus public realm improvements). The improvement shall increase the general accessibility and security of the network, reduce points of pedestrian congestion and improve the general network environment through connections into planned expansions of the network. The improvement may include, but is not limited to, widening, straightening or expansion of the existing pedestrian network, reconfiguration of circulation routes to provide more

direct pedestrian connections between the #development# or #enlargement# and Grand Central Terminal, and provision for direct daylight access, retail in new and existing passages, and improvements to air quality, lighting, finishes and signage.

The special permit application to the Commission shall include information and justification sufficient to provide the Commission with a basis for evaluating the benefits to the general public from the proposed improvement. As part of the special permit application, the applicant shall submit schematic or concept plans of the proposed improvement to the Department of City Planning, as well as evidence of such submission to the Metropolitan Transportation Authority (MTA) and any other entities that retain control and responsibility for the area of the proposed improvement. Prior to ULURP certification of the special permit application, the MTA and any other entities that retain control and responsibility for the area of the proposed improvement shall each provide a letter to the Commission containing a conceptual approval of the improvement including a statement of any considerations regarding the construction and operation of the improvement.

(c) Findings

In order to grant a special permit for the transfer of development rights to a #receiving lot#, *receiving lot," the Commission shall find that:

- (1) a program for the continuing maintenance of the landmark has been established;
- (2) for any proposed improvement required pursuant to this Section:
 - the improvement to the above- or below-grade pedestrian or mass transit circulation network provided by the #development# or #enlargement# increases public accessibility to and from Grand Central Terminal;
 - (ii) the streetscape, the site design and the location of #building# entrances contribute to the overall improvement of pedestrian circulation within the surrounding area Subdistrict and minimize congestion on surrounding #streets#; and
 - (iii) a program is established to identify solutions to problems relating to vehicular and pedestrian circulation problems and the pedestrian environment within the surrounding area Subdistrict;
- (3) where appropriate, for #developments# or #enlargements# on #zoning lots# located within the Vanderbilt Corridor, the design of the #development# or #enlargement# includes provisions for public amenities including, but not limited to, publicly accessible open spaces, and subsurface pedestrian passageways leading to subway or rail mass transit facilities;
- (4) for #developments# or #enlargements# with a proposed #floor area ratio# in excess of 21.6 on #zoning lots# located within the Vanderbilt Corridor, the #building# has met the ground floor level, building design, sustainable design measures and, for #zoning lots# not located on two #wide streets#, the site characteristic considerations set forth in the applicable conditions and findings of Section 81-633 (Special permit for Grand Central public realm improvements) Section 81-641 (Additional floor area for the provision of public realm improvements);
- (5) where the modification of #bulk# regulations is proposed:
 - (i) any proposed modification of regulations governing #zoning lots# divided by district boundaries or the permitted transfer of #floor area# will not unduly increase the #bulk# of any #development# or #enlargement# on the "receiving lot," #receiving lot#, density of population or intensity of #use# on any #block# to the detriment of the occupants of #buildings# on the #block# or the surrounding area;
 - (ii) for #enlargements# to existing #buildings#, any proposed modifications of height and setback requirements and the requirements of Section 81-66 81-62 are necessary because of the inherent constraints or conditions of the existing #building#, that the modifications are limited to the minimum needed, and that the proposal for modifications of height and setback requirements demonstrates to the satisfaction of the Commission that an integrated design is not feasible for the proposed #enlargement# which accommodates the transfer of development rights due to the conditions imposed by the existing #building# or configuration of the site; and
 - (iii) for #developments# or #enlargements# on #zoning lots# of more than 40,000 square feet of #lot area# that occupy an entire #block#, any proposed modifications of #bulk#

regulations are necessary because of inherent site constraints and that the modifications are limited to the minimum needed; or

(6) for #developments# or #enlargements# on #zoning lots# located within the Vanderbilt Corridor, any proposed modifications to #street walls#, height and setback regulations and mandatory plan elements meet the applicable application requirements and findings set forth in Section 81-634 81-642 (Permitted modifications in conjunction with additional floor area).

(d) Additional requirements

Prior to the grant of a special permit, the applicant shall obtain approvals of plans from the MTA and any other entities that retain control and responsibility for the area of the proposed improvement, and, if appropriate, the applicant shall sign a legally enforceable instrument running with the land, setting forth the obligations of the owner and developer, their successors and assigns, to construct and maintain the improvement and shall establish a construction schedule, a program for maintenance and a schedule of hours of public operation and shall provide a performance bond for completion of the improvement.

The written declaration of restrictions and any instrument creating an easement on privately owned property shall be recorded against such private property in the Office of the Register of the City of New York (County of New York) and a certified copy of the instrument shall be submitted to the City Planning Commission.

No temporary certification certificate of occupancy for any #floor area# of the #development# or #enlargement# on a #receiving lot# "receiving lot" shall be granted by the Department of Buildings until all required improvements have been substantially completed as determined by the Chairperson of the City Planning Commission and the area is usable by the public. Prior to the issuance of a permanent certificate of occupancy for the #development# or #enlargement#, all improvements shall be 100 percent complete in accordance with the approved plans and such completion shall have been certified by letter from the Metropolitan Transportation Authority MTA.

The Commission may prescribe appropriate conditions and safeguards to minimize adverse effects on the character of the surrounding area.

[MOVE EXISTING TEXT TO SECTION 81-631 (b)]

81-633

Transfer instruments and notice of restrictions Special permit for Grand Central public realm improvements

[INSERT THE FOLLOWING EXISTING TEXT FROM 81-641]

For #developments# and #enlargements# on #zoning lots# located within the Vanderbilt Corridor Subarea, as shown on Map 1 (Special-Midtown District and Subdistricts) Map 4 (East Midtown Subdistrict and Subareas) in Appendix A of this Chapter, the City Planning Commission may allow, by special permit, #floor area# in excess of the basic maximum #floor area ratio# established in the table in Section 81-211 (Maximum floor area ratio for non-residential ormixed buildings) Section 81-63 (Special Floor Area Provisions for the Vanderbilt Corridor Subarea), up to the maximum #floor area# set forth in the table, in accordance with the provisions of this Section.

All applications for a special permit for additional #floor area# pursuant to this Section shall include on-site or off-site, above-or below-grade improvements to the pedestrian or mass transit circulation network, or a combination thereof, in the Grand Central Subdistrict Grand Central Core Area, as shown on Map 4. In addition, requirements pertaining to the ground floor level, building design and sustainable design measures are set forth in this Section in order to ensure that any #development# or #enlargement# receiving additional #floor area# constitutes an exceptional addition to the #Special Midtown District#.

In order for the City Planning Commission to To approve a special permit application for additional #floor area#, the Commission shall determine that such #development# or #enlargement# complies with the conditions and application requirements of Paragraph (a), the findings of Paragraph (b) and the additional requirements of Paragraph (c) of this Section.

- (a) Conditions and application requirements
 - All applications for a special permit for additional #floor area# pursuant to this Section shall include the following:
 - (1) Above- or below-grade improvements to the pedestrian or mass transit circulation network.

In order to ensure that the proposed #development# or #enlargement# contributes to the improvement of pedestrian and mass transit circulation in the Grand Central Subdistrict

Grand Central Core Area, especially in the vicinity of Grand Central Terminal, any #development# or #enlargement# proposed under the provisions of this Section shall include above- or below-grade public realm improvements.

(i) Where a #development# or #enlargement# proposes the inclusion of above-grade public realm improvements, such improvements may consist of on-site or off-site improvements to the pedestrian circulation network, or a combination thereof.

On-site, above-grade public realm improvements shall consist of open or enclosed publicly accessible spaces, of ample size, provided for public use and enjoyment. Such publicly accessible spaces shall include amenities characteristic of #public plazas# or public atriums, as applicable, and include amenities for the comfort and convenience of the public.

Off-site, above-grade public realm improvements shall consist of major improvements to the public right-of-way that support pedestrian circulation in the areas surrounding Grand Central Terminal. Where the area of such improvements is to be established as a pedestrian plaza, such improvements shall be characteristic of best practices in plaza design, as set forth by the Department of Transportation. Where the area of such improvements is along a #street# accommodating both vehicular and pedestrian access, such improvements shall be characteristic of current best practices in #street# design, as set forth by the Department of Transportation, and include improvements to the right-of-way such as pedestrian amenities, or streetscape, sidewalk, crosswalk and median enhancements.

(ii) Where a #development# or #enlargement# proposes the inclusion of below-grade public realm improvements, such improvements shall consist of on-site or off-site enhancements to the below-grade pedestrian and mass transit circulation network. Such improvements shall be characteristic of current best practice in mass-transit network design, and shall include improvements such as on-site or off-site widening, straightening, expanding or otherwise enhancing the existing below-grade pedestrian circulation network, additional vertical circulation, reconfiguring circulation routes to provide more direct pedestrian connections to subway or rail mass transit facilities, or providing daylight access, retail #uses#, or enhancements to noise abatement, air quality, lighting, finishes or rider orientation in new or existing passageways.

Applications shall include information and justification sufficient to provide the Commission with the basis for evaluating the benefits to the general public; determining the appropriate amount of bonus #floor area# to grant; and determining whether the applicable findings set forth in Paragraph (b) of this Section have been met. Such application materials shall also include initial plans for the maintenance of the proposed improvements.

Where the Metropolitan Transportation Authority or any other City or State agency has control and responsibility for the area of a proposed improvement, the applicant shall submit concept plans for the proposed improvement to such agency and the Commission. At the time of certification of the application, any such agency with control and responsibility for the area of the proposed improvement shall each provide a letter to the Commission containing a conceptual approval of the improvement, including a statement of any considerations regarding the construction and operation of the improvement.

(2) Ground floor level

In order to ensure that the proposed #development# or #enlargement# contributes to the improvement of the pedestrian circulation network in the surrounding area Grand Central Subdistrict, especially in the vicinity of Grand Central Terminal, any #development# or #enlargement# proposed under the provisions of this Section shall provide enhancements to the ground floor level of the #building#, including, but not limited to, sidewalk widenings, streetscape amenities or enhancements to required pedestrian circulation spaces.

Where a #development# or #enlargement# includes #street# frontage along Madison Avenue or a #narrow street# between East 43rd Street and East 47th Street, sidewalk widenings shall be provided as follows:

(i) where a #development# or #enlargement# is on a

#zoning lot# which occupies the entire #block# frontage along Madison Avenue, a sidewalk widening shall be provided along Madison Avenue, to the extent necessary, so that a minimum sidewalk width of 20 feet is achieved, including portions within and beyond the #zoning lot#. However, no sidewalk widening need exceed 10 feet, as measured perpendicular to the #street line#;

- (ii) where a #development# or #enlargement# is on a #zoning lot# that does not occupy the entire #block# frontage along Madison Avenue, a sidewalk widening shall be provided along Madison Avenue where all existing #buildings# on the #block# frontage have provided such a widening. Such required widening shall match the amount of widened sidewalk provided on adjacent #zoning lots#, provided that no sidewalk widening need exceed 10 feet, as measured perpendicular to the #street line#; or
- (iii) where a #development# or #enlargement# with frontage on a #narrow street# between East 43rd Street and East 47th Street is on a #zoning lot# with a #lot width# of 100 feet or more, as measured along the #narrow street line#, a sidewalk widening shall be provided along such #narrow street#, to the extent necessary, so that a minimum sidewalk width of 15 feet is achieved, including portions within and beyond the #zoning lot#. However, no sidewalk widening need exceed 10 feet, as measured perpendicular to the #street line#.

Applications shall contain a ground floor level site plan, and other supporting documents of sufficient scope and detail to enable the Commission to determine the type of proposed #uses# on the ground floor level, the location of proposed #building# entrances, the size and location of proposed circulation spaces, the manner in which such spaces will connect to the overall pedestrian circulation network and the above- or below-grade public realm improvements required pursuant to this Section and any other details necessary for the Commission to determine whether the applicable findings set forth in Paragraph (b) of this Section have been met.

(3) Building design

In order to ensure that the proposed #development# or #enlargement# contributes to its immediate surroundings, with particular emphasis on Grand Central Terminal, any #development# or #enlargement# proposed under the provisions of this Section shall demonstrate particular attention to the building design, including, but not limited to, the proposed #uses#, massing, articulation and relationship to #buildings# in close proximity and within the Midtown Manhattan skyline.

Applications shall contain materials of sufficient scope and detail to enable the Commission to determine the proposed #uses# within the #building#, as well as the proposed #building bulk# and architectural design of the #building#, and to evaluate the proposed #building# in the context of adjacent #buildings# and the Midtown Manhattan skyline. Such materials shall include a description of the proposed #uses# within the #building#; measured elevation drawings, axonometric views, and perspective views showing such proposed #building# within the Midtown Manhattan skyline; and any other materials necessary for the Commission to determine whether the applicable findings set forth in Paragraph (b) of this Section have been met.

For those "receiving lots" #receiving lots# that are contiguous to a lot occupied by Grand Central Terminal or a lot that is across a #street# and opposite the lot occupied by Grand Central Terminal, or, in the case of a #corner lot#, one that fronts on the same #street# intersection as the lot occupied by Grand Central Terminal, applications shall contain a report from the Landmarks Preservation Commission concerning the harmonious relationship of the #development# or #enlargement# to Grand Central Terminal.

(4) Sustainable design measures

In order to foster the development of sustainable #buildings# in the Grand Central Subdistrict Vanderbilt Corridor Subarea, any #development# or #enlargement# proposed under the provisions of this Section shall include sustainable design measures, including, but not limited to, enhancements to the energy performance, enhanced water efficiency, utilization of sustainable or locally sourced materials and attention to indoor environmental air quality of the #building#.

Applications shall contain materials of sufficient scope and detail to enable the Commission to determine whether the applicable findings in Paragraph (b) of this Section have been

met. In addition, any application shall include materials demonstrating the sustainable design measures of the #building#, including its anticipated energy performance, and the degree to which such performance exceeds either the New York City Energy Conservation Code (NYCECC) or the Building Performance Rating method of the applicable version and edition of American Society of Heating, Refrigerating and Air Conditioning Engineers, Inc., Standard 90.1 (ASHRAE 90.1), as referenced within the NYCECC.

(b) Findings

The Commission shall find that:

- (1) for a #development# or #enlargement# not located on two #wide streets#, the amount of additional #floor area# being granted is appropriate based on the extent to which any or all of the following physical factors are present in the #development# or #enlargement#:
 - direct access to subway stations and other rail mass transit facilities;
 - (ii) the size of the #zoning lot#;
 - (iii) the amount of wide #street# frontage; and
 - (iv) adjacency to the open area above Grand Central Terminal;
- (2) for above-grade improvements to the pedestrian circulation network that are located:
 - (i) on-site, the proposed improvements will, to the extent practicable, consist of a prominent space of generous proportions and quality design that is inviting to the public; improve pedestrian circulation and provide suitable amenities for the occupants; front upon a #street# or a pedestrian circulation space in close proximity to and within view of and accessible from an adjoining sidewalk; provide or be surrounded by active #uses#; be surrounded by transparent materials; provide connections to pedestrian circulation spaces in the immediate vicinity; and be designed in a manner that combines the separate elements within such space into a cohesive and harmonious site plan, resulting in a high-quality public space; or
 - (ii) off-site, the proposed improvements to the public right-of-way, to the extent practicable, will consist of significant street and sidewalk designs that improve pedestrian circulation in the surrounding area; provide comfortable places for walking and resting, opportunities for planting and improvements to pedestrian safety; and create a better overall user experience of the abovegrade pedestrian circulation network that supports the Grand Central Subdistrict surrounding area as a high-density business district. Where the area of such improvement is to be established into a pedestrian plaza that will undergo a public design and review process through the Department of Transportation subsequent to the approval of this special permit, the Commission may waive this finding;
- (3) for below-grade improvements to the pedestrian or mass transit circulation network, the proposed improvements will provide:
 - significant and generous connections from the abovegrade pedestrian circulation network and surrounding #streets# to the below-grade pedestrian circulation network:
 - (ii) major improvements to public accessibility in the below-grade pedestrian circulation network between and within subway stations and other rail mass transit facilities in and around Grand Central Terminal through the provision of new connections, or the addition to or reconfiguration of existing connections; or
 - (iii) significant enhancements to the environment of subway stations and other rail mass transit facilities including daylight access, noise abatement, air quality improvement, lighting, finishes, way-finding or rider orientation, where practicable;
- (4) the public benefit derived from the proposed above- or below-grade improvements to the pedestrian or mass transit circulation network merits the amount of additional #floor area# being granted to the proposed #development# or #enlargement# pursuant to this special permit;
- (5) the design of the ground floor level of the #building#:
 - (i) contributes to a lively streetscape through a combination of retail #uses# that enliven the pedestrian experience, ample amounts of transparency and pedestrian

connections that facilitate fluid movement between the #building# and adjoining public spaces; and demonstrates consideration for the location of pedestrian circulation space, #building# entrances, and the types of #uses# fronting upon the #street# or adjoining public spaces;

- will substantially improve the accessibility of the overall pedestrian circulation network, reduce points of pedestrian congestion and, where applicable, establish more direct and generous pedestrian connections to Grand Central Terminal; and
- (iii) will be well-integrated with on-site, above or belowgrade improvements required by this Section, where applicable and practicable;
- (6) the design of the proposed #building#:
 - ensures light and air to the surrounding #streets# and public spaces through the use of setbacks, recesses and other forms of articulation, and the tower top produces a distinctive addition to the Midtown Manhattan skyline which is well-integrated with the remainder of the #building#;
 - (ii) demonstrates an integrated and well-designed facade, taking into account factors such as #street wall# articulation and fenestration, that creates a prominent and distinctive #building# which complements the character of the surrounding area, especially Grand Central Terminal; and
 - (iii) involves a program that includes an intensity and mix of #uses# that are harmonious with the type of #uses# in the surrounding area;
- (7) the proposed #development# or #enlargement# comprehensively integrates sustainable measures into the #building# and site design that:
 - (i) meet or exceed best practices in sustainable design; and
 - (ii) will substantially reduce energy usage for the #building#, as compared to comparable #buildings#; and
- (8) in addition:
 - (i) the increase in #floor area# being proposed in the #development# or #enlargement# will not unduly increase the #bulk#, density of population or intensity of #uses# to the detriment of the surrounding area; and
 - (ii) all of the separate elements within the proposed #development# or #enlargement#, including above- or below-grade improvements, the ground floor level, #building# design, and sustainable design measures, are well-integrated and will advance the applicable goals of the #Special Midtown District# described in Section 81-00 (GENERAL PURPOSES).

(c) Additional requirements

Prior to the grant of a special permit pursuant to this Section, and to the extent required by the Metropolitan Transportation Authority (MTA) or any other City or State agencies with control and responsibility for the area in which a proposed improvement is to be located, the applicant shall execute an agreement, setting forth the obligations of the owner, its successors and assigns, to establish a process for design development and a preliminary construction schedule for the proposed improvement; construct the proposed improvement; where applicable, establish a program for maintenance; and, where applicable, establish a schedule of hours of public access for the proposed improvement. Where the MTA, or any other City or State agencies with control and responsibility for the area of a proposed improvement, deems necessary, such executed agreement shall set forth obligations of the applicant to provide a performance bond or other security for completion of the improvement in a form acceptable to the MTA or any other such agencies.

Where the proposed #development# or #enlargement# proposes an off-site improvement located in an area to be acquired by a City or State agency, the applicant may propose a phasing plan to sequence the construction of such off-site improvement. To determine if such phasing plan is reasonable, the Commission may consult with the City or State agency that intends to acquire the area of the proposed improvement.

Prior to obtaining a foundation permit or building permit from the Department of Buildings, a written declaration of restrictions, in a form acceptable to the Chairperson of the City Planning Commission, setting forth the obligations of the owner to construct, and, where applicable, maintain and provide public access to public improvements provided pursuant to this Section, shall be recorded against such property in the Office of the

Register of the City of New York (County of New York). Proof of recordation of the declaration of restrictions shall be submitted in a form acceptable to the Department of City Planning.

Except where a phasing plan is approved by the City Planning Commission, no temporary certificate of occupancy shall be granted by the Department of Buildings for the portion of the #building# utilizing bonus #floor area# granted pursuant to the provisions of Section 81-64 (Special Permit for Grand Central Public Realm Improvement Bonus) Section 81-633 (Special permit for Grand Central public realm improvements) until the required improvements have been substantially completed, as determined by the Chairperson of the City Planning Commission, acting in consultation with the MTA, or any other City or State agencies with control and responsibility for the area where a proposed improvement is to be located, where applicable, and such improvements are usable by the public. Such portion of the #building# utilizing bonus #floor area# shall be designated by the Commission in drawings included in the declaration of restrictions filed pursuant to this paragraph.

No permanent certificate of occupancy shall be granted by the Department of Buildings for the portion of the #building# utilizing bonus #floor area# until all improvements have been completed in accordance with the approved plans, as determined by the Chairperson, acting in consultation with the MTA, or any other City or State agencies with control and responsibility for the area where a proposed improvement is to be located, where applicable.

The Commission may prescribe appropriate conditions and safeguards to minimize adverse effects on the character of the surrounding area.

[MOVE EXISTING TEXT TO SECTION 81-631 (c)]

81-634

Transfer of development rights by certification
Permitted modifications in conjunction with additional floor
area

[EXISTING TEXT DELETED]

Within the Grand Central Subdistrict, the City Planning Commission may allow by certification:

- (c) a transfer of development rights from a "granting lot" to a "receiving lot" in an amount not to exceed a #floor area ratio# of 1.0 above the basic maximum #floor area ratio# allowed by the applicable district regulations on the "receiving lot," provided that a program for the continuing maintenance of the landmark approved by the Landmarks Preservation Commission has been established; and
- (d) in conjunction with such transfer of development rights, modification of the provisions of Sections 77-02 (Zoning Lots not Existing Prior to Effective Date or Amendment of Resolution), 77-21 (General Provisions), 77-22 (Floor Area Ratio) and 77-25-(Density Requirements), as follows:

For any "receiving lot," whether or not it existed on December 15, 1961, or any applicable subsequent amendment thereto, #floor area# or #dwelling units# permitted by the applicable district regulations which allow a greater #floor area ratio# may be located on a portion of such "receiving lot" within a district which allows a lesser #floor area ratio#, provided that the amount of such #floor area# or #dwelling units# to be located on the side of the district boundary permitting the lesser #floor area ratio# shall not exceed 20 percent of the basic maximum #floor area ratio# or number of #dwelling units# of the district in which such #bulk# is to be located.

[INSERT THE FOLLOWING EXISTING TEXT FROM 81-642]

In conjunction with the grant of a special permit pursuant to Section-81-641 (Additional floor area for the provision of public realmimprovements) Section 81-633 (Special permit for Grand Central public realmimprovements), the City Planning Commission may permit modifications to #street walls#, height and setback regulations and mandatory plan elements, as set forth in Paragraph (a) of this Section, provided that the Commission determines that the application requirements set forth in Paragraph (b) and the findings set forth in Paragraph (c) of this Section are met.

- (a) The Commission may modify the following, whether singly or in any combination:
 - (1) the #street wall# regulations of Sections 81-43 (Street Wall Continuity Along Designated Streets) or 81-621 81-671 (Special street wall requirements), inclusive;
 - (2) the height and setback regulations of Sections 81-26 (Height and Setback Regulations – Daylight Compensation), inclusive, 81-27 (Alternative Alternate Height and Setback Regulations – Daylight Evaluation), inclusive, or 81-622 81-66 (Special height and setback requirements Height and Setback Requirements); or

(3) the mandatory district plan elements of Sections 81-42 (Retail Continuity along-Along Designated Streets), 81-44 (Curb Cut Restrictions), 81-45 (Pedestrian Circulation Space), 81-46 (Off-street Relocation or Renovation of a Subway Stair), 81-47 (Major Building Entrances), 81-48 (Off-street Improvement of Access to Rail Mass Transit Facility), 81-623 (Building lobby entrance requirements) 81-674 (Ground floor use provisions), 81-624 81-675 (Curb cut restrictions and loading berth requirements), 81-625 81-676 (Pedestrian circulation space requirements) or 37-50 (REQUIREMENTS FOR PEDESTRIAN CIRCULATION SPACE), inclusive, except that no modifications to the required amount of pedestrian circulation space set forth in Section 37-51 shall be permitted.

(b) Application requirements

Applications for a special permit for modifications pursuant to this Section shall contain materials, of sufficient scope and detail, to enable the Commission to determine the extent of the proposed modifications. In addition, where modifications to #street wall# or height and setback regulations are proposed, any application shall contain the following materials, at a minimum:

- (1) drawings, including but not limited to, plan views and axonometric views, that illustrate how the proposed #building# will not comply with the #street wall# regulations of Section 81-43 (Street Wall Continuity Along Designated Streets), or as such provisions are modified pursuant to Section 81-621 81-671 (Special street wall requirements), as applicable, and that illustrate how the proposed #building# will not comply with the height and setback regulations of Sections 81-26 (Height and Setback Regulations Daylight Compensation) or 81-27 (Alternate Height and Setback Regulations Daylight Evaluation), or as such provisions are modified pursuant to Section 81-622 81-66 (Special height and setback requirements), as applicable;
- (2) where applicable, formulas showing the degree to which such proposed #building# will not comply with the length and height rules of Section 81-26, or as such provisions are modified pursuant to Section 81-622 81-66; and
- (3) where applicable, #daylight evaluation charts# and the resulting daylight evaluation score showing the degree to which such proposed #building# will not comply with the provisions of Section 81-27 or as such provisions are modified pursuant to Section 81-622 81-66.

(c) Findings

The Commission shall find that such proposed modifications:

- (1) to the mandatory district plan elements will result in a better site plan for the proposed #development# or #enlargement# that is harmonious with the mandatory district plan element strategy of the #Special Midtown District#, as set forth in Section 81-41 (General Provisions); and
- (2) to the #street wall# or height and setback regulations will result in an improved distribution of #bulk# on the #zoning lot# that is harmonious with the height and setback goals of the #Special Midtown District# set forth in Section 81-251 (Purpose of height and setback regulations).

The Commission may prescribe appropriate conditions and safeguards to minimize adverse effects on the character of the surrounding area.

81-635

Transfer of development rights by special permit

[EXISTING TEXT MOVED TO SECTION 81-632]

81-64

Special Permit for Grand Central Public Realm Improvement Bonus

Special Floor Area Provisions for Qualifying Sites

[EXISTING TEXT DELETED]

In order to facilitate the development of exceptional and sustainable #buildings# within the Vanderbilt Corridor as well as improvements to the pedestrian and mass transit circulation network in the vicinity of Grand Central Terminal, for #developments# and #enlargements# on #zoning lots# located within the Vanderbilt Corridor, as shown in on Map 1 (Special Midtown District and Subdistricts) in Appendix A of this Chapter, the City Planning Commission may permit:

- (c) additional #floor area# for the provision of on-site or offsite, aboveor below-grade improvements to the pedestrian or mass transit circulation network in the Grand Central Subdistrict, in accordance with the provisions of Section 81-641 (Additional floorarea for the provision of public realm improvements); and
- (d) in conjunction with additional #floor area# granted pursuant to Section 81-641, modifications to #street wall# regulations, height and setback regulations and mandatory district plan elements,

provided such modifications are in accordance with the provisions of Section 81-642 (Permitted modifications in conjunction with additional floor area).

For #non-residential buildings# or #mixed buildings# on #qualifying sites# in the East Midtown Subdistrict, the basic maximum #floor area ratios# of the underlying-districts shall apply as set forth in this Section. Such basic maximum #floor area ratio# on any #zoning lot# may be increased by bonuses or other #floor area# allowances only in accordance with the provisions of this Chapter, and the maximum #floor area ratio# with such additional #floor area# allowances shall in no event exceed the amount set forth for each underlying district in the following table:

MAXIMUM FLOOR AREA RATIOS AND ALLOWANCES FOR QUALIFYING SITES

| | Means for Achieving Permitted FAR Levels on a #Zoning Lot# for #qualifying sites# | Grand Central Transit Improve Zone Su | ement | Park Aver Suba | ıue | Improv | Fransit vement ubarea | Sout! Suba | | North Subar | |
|---|---|---|-----------|----------------------|---------|--------------------------|-----------------------------|--------------------------|--------------|--------------------------|--------------|
| | | C5- 2.5 | C5-3 | C5- 2.5 | C5-3 | C5- 2.5 C6- 4.5 | C5-3 C6-6 | C5- 2.5 C6- 4.5 | C5-3 C6-6 | C5- 2.5 C6- 4.5 | C5-3 C6-6 |
| A | Basic Maxim | um FAR | | | | | | | | | |
| | | 12 | 15 | 12 | 15 | 12 | 15 | 12 | 15 | 12 | 15 |
| В | Minimum #F 81-641) if exc | | | | | h identif | ied trans | sit imp | rovemer | nts (Sec | tion |
| | | 2.7 | 2.7 | - | - | 2.3 | 2.3 | - | - | - | - |
| С | Maximum #Floor Area# Allowances through identified transit improvements (Section 81-641) | | | | | | | | | | |
| | | 5.4 | 5.4 | - | - | 4.6 | 4.6 | - | - | - | - |
| D | Maximum ar lots# that ma | | | | | | | | landma | rk #zon | ing |
| | | 12.3 | 9.3 | 13 | 10 | 8.7 | 5.7 | 9.6 | 6.6 | 6 | 3 |
| Е | Maximum as | -of-right | #Floor A | rea R | atio# o | n #quali | fying site | es# | | | |
| | | 27 | 27 | 25 | 25 | 23 | 23 | 21.6 | 21.6 | 18 | 18 |
| F | Maximum FA | AR for tra | ınsit imj | prover | nent sp | ecial per | rmit (Sec | tion 81 | 1-644) | | |
| | | 3 | 3 | - | - | 3 | 3 | - | - | - | - |
| G | Maximum F | AR for pu | blic cond | course | specia | l permit | (Section | 81-64 | 5) | | |
| | | 3 | 3 | 3 | 3 | 3 | 3 | 3 | 3 | 3 | 3 |
| Н | Maximum To | tal FAR | on a #qu | alifyii | ng site | # | | | | | |
| | | 30 | 30 | 28 | 28 | 26 | 26 | 24.6 | 24.6 | 21 | 21 |

81-641 Additional floor area for the provision of public realm improvements Additional floor area for Transit Improvements on Qualifying Sites

[EXISTING TEXT MOVED TO 81-633]

All #developments# on #qualifying sites# located within the Grand Central Transit Improvement Zone Subarea, or the Other Transit Improvement Zone Subarea, as shown on Map 4 (East Midtown Subdistrict and Subareas) in Appendix A of this Chapter, that exceed the basic maximum #floor area ratio# set forth in Row A of the table in Section 81-64 (Special Floor Area Provisions for Qualifying Sites) shall comply with the provisions of this Section.

The Chairperson of the City Planning Commission shall allow, by certification, #floor area# on a #qualifying site# to be increased above the applicable basic maximum #floor area ratio# provided that such resulting increase in #floor area ratio# is not less than the minimum specified in Row B of the table in Section 81-64, nor more than the maximum specified in Row C of such table, as applicable, and further provided that a public realm improvement, or a combination of public realm improvements, will be constructed in the Grand Central Transit Improvement Zone Subarea, or the Other Transit Improvement Zone Subarea, in accordance with the provisions of this Section.

- (c) The following requirements shall be completed prior to application for certification by the Chairperson:
 - (5) the applicant shall select a public realm transit improvement project that has been identified on the Priority Improvement List in Section 81-682 (Priority Improvement List for qualifying sites) and is commensurate with the minimum

- #floor area# required, and results in a #floor area ratio# increase not exceeding the maximum #floor area ratio# permitted to be achieved through the provisions of this Section. The process for such selection is also set forth in Section 81-682;
- (6) the applicant shall submit concept plans for the proposed transit improvement to the Chairperson and any applicable City or State agencies with jurisdiction over and control of the proposed improvement;
- (7) the applicant shall obtain and provide to the Chairperson a conceptual approval of the improvement from any applicable City or State agencies with jurisdiction over and control of the proposed improvement in letter form, wherein such agencies state that such improvements meet the technical requirements set forth in Section 81-682; and
- (8) the applicant shall execute agreements and legally enforceable instruments running with the land, setting forth the obligations of the owner and developer, their successors and assigns, to design and construct the improvement in accordance with the requirements of the applicable City or State agencies with jurisdiction over and control of the proposed improvement. A certified copy of such legal instruments shall be sent to the Chairperson.
- (d) The following items shall be submitted to the Chairperson as part of an application for certification:
 - (3) zoning calculations for the proposed #development# on the #qualifying site# showing the additional #floor area# associated with the completion of such transit improvement; and
 - (4) drawings, including but not limited to plans, sections, elevations, three-dimensional projections or other drawings deemed necessary or relevant by the Chairperson for the transit improvement.

The Chairperson shall allow, by certification, a reduction in, or waiver of, the minimum #floor area ratio# required pursuant to Row B of the table in Section 81-64, where there are an insufficient number of available projects on the Priority Improvement List in Section 81-682. The Chairperson shall also allow, by certification, the maximum #floor area ratio# for a #qualifying site# to be increased beyond the limit set forth in Row C of the table in Section 81-64, where the Metropolitan Transportation Authority requires improvements to the Fifth Avenue and East 53rd Street Station to be combined in order to adequately phase improvements and avoid practical difficulties in operating the station.

When an applicant has submitted materials to the Chairperson that satisfy the requirements of paragraphs (a) and (b) of this Section, the Chairperson shall certify to the Department of Buildings that a #development# on a #qualifying site# is in compliance with the provisions of this Section. Such certification shall be a precondition to the issuance of any foundation permit or new building permit by the Department of Buildings allowing a #development# on a #qualifying site# in the Grand Central Transit Improvement Zone Subarea, or the Other Transit Improvement Zone Subarea,.

No temporary certificate of occupancy shall be granted by the Department of Buildings for the portion of the #building# identified as utilizing the additional #floor area# granted pursuant to the provisions of this Section until the Chairperson, acting in consultation with the applicable City or State agencies having jurisdiction over and control of the proposed improvement, has certified that the improvements are substantially complete and usable by the public. Such portion of the #building# shall be designated by the applicant in drawings included in the instruments filed pursuant to Paragraph (b) of this Section.

No permanent certificate of occupancy shall be granted by the Department of Buildings for the portion of the #building# utilizing such additional #floor area# until the improvements have finally been completed in accordance with the approved plans and such final completion has been approved by the Chairperson, acting in consultation with the applicable City or State agencies having jurisdiction over and control of the proposed improvement.

81-642

Permitted modifications in conjunction with additional floor

Transfer of development rights from landmarks to qualifying sites

[EXISTING TEXT MOVED TO SECTION 81-634]

The Chairperson of the City Planning Commission shall allow, by certification, a transfer of development rights from #zoning lots# occupied by #landmark buildings or other structures# within the East Midtown Subdistrict to a #qualifying site#, provided that the provisions of this Section are met.

 ${\color{red} \underline{(a)}}$ The transfer of development rights shall be subject to the following conditions:

- (6) For #qualifying sites# in the Grand Central Transit Improvement Zone Subarea, or the Other Transit Improvement Zone Subarea, as shown on Map 4 (East Midtown Subdistrict and Subareas), the applicant shall comply with the provisions of Section 81-641 (Additional floor area for transit improvements) prior to, or in conjunction with, meeting the requirements of this Section.
- (7) The maximum amount of #floor area# that may be transferred from a #granting lot# shall be the applicable basic maximum #floor area# set forth in Section 81-64 (Special Floor Area Provisions for Qualifying Sites), less the total #floor area# of all existing #buildings# on the landmark #zoning lot#, and any previously transferred #floor area#. In no event shall a #granting lot# transfer any previously granted bonus #floor area# received for subway station improvements, #publicly accessible open areas# or the provision of district improvements pursuant to the provisions of this Chapter, or any preceding regulations.
- (8) For each #receiving lot#, the increased #floor area# allowed by the transfer of development rights pursuant to this Section shall not exceed the amount resulting in the maximum #floor area ratio# set forth in Row D of the table in Section 81-64
- (9) Each transfer, once completed, shall irrevocably reduce the amount of #floor area# that may be #developed# or #enlarged# on the #granting lot# by the amount of #floor area# transferred. If the landmark designation is removed from the #landmark building or other structure#, the #landmark building or other structure# is destroyed or #enlarged#, or the #zoning lot# with the #landmark building or structure# is redeveloped, the #granting lot# may only be #developed# or #enlarged# up to the amount of permitted #floor area# as reduced by each transfer.
- (10) The owners of the #granting lot# and the #receiving lot# shall submit to the Chairperson a copy of the transfer instrument legally sufficient in both form and content to effect such a transfer. Notice of the restrictions upon further #development# or #enlargement# of the #granting lot# and the #receiving lot# shall be filed by the owners of the respective lots in the Office of the Register of the City of New York (County of New York), a certified copy of which shall be submitted to the Chairperson.
 - Both the transfer instrument and the notices of restrictions shall specify the total amount of #floor area# transferred and shall specify, by lot and block numbers, the #granting lot# and the #receiving lot# that are a party to such transfer.
- (7) A contribution shall be deposited by the applicant into the #Public Realm Improvement Fund#. Such contribution shall be equal to the greater of:
 - $\underline{\text{(iii)}}$ 20 percent of the sales price of the transferred #floor area#; or
 - (iv) an amount equal to 20 percent of the #Public Realm Improvement Fund Development Rights Valuation# multiplied by the amount of transferred #floor area#.
- (c) An application filed with the Chairperson for certification pursuant to this Section shall be made jointly by the owners of the #granting lot# and the #receiving lot#. The following items shall be submitted to the Chairperson as part of an application for certification:
 - (6) for #qualifying sites# in the Grand Central Transit Improvement Zone Subarea, or the Other Transit Improvement Zone Subarea, materials that are sufficient to demonstrate compliance with the provisions of Section 81-641 (Additional floor area for transit improvements on qualifying sites);
 - (7) site plans and zoning calculations for the #granting lot# and #receiving lot#;
 - (8) materials to demonstrate the establishment of a program for the continuing maintenance of the #landmark building or other structure#;
 - (9) a report from the Landmarks Preservation Commission concerning the continuing maintenance program of the #landmark building or other structure#; and
 - (10) for those #receiving lots# that are contiguous to a lot occupied by Grand Central Terminal or a lot that is across a #street# and opposite the lot occupied by Grand Central Terminal, or, in the case of a #corner lot#, one that fronts on the same #street# intersection as the lot occupied by Grand Central Terminal, a report from the Landmarks Preservation Commission concerning the harmonious relationship of the #development# to Grand Central Terminal.

When an applicant has submitted materials to the Chairperson that satisfy the requirements of paragraphs (a) and (b) of this Section, the Chairperson shall certify to the Department of Buildings that a #development# on a #qualifying site# is in compliance with the provisions of this Section.

The execution and recording of such instruments and the payment of such non-refundable contribution shall be a precondition to the filing for or issuing of any building permit allowing more than the basic maximum #floor area ratio# for such #development# on a #qualifying site#. Additional provisions are set forth in Section 81-686 for applicants undertaking a sidewalk improvement immediately adjacent to their #qualifying site#.

A separate application shall be filed for each transfer of development rights to an independent #receiving lot# pursuant to this Section.

81-643 Special provisions for retaining non-complying floor area

For #non-complying commercial buildings# existing on December 15, 1961 with #non-complying floor area#, the provisions of Section 54-41 (Permitted Reconstruction) may be modified to allow such #non-complying building# to be demolished or altered, to the extent of 75 percent or more of its total #floor area#, and reconstructed on a #qualifying site# to retain the amount of pre-existing #non-complying floor area# in accordance with the applicable district #bulk# regulations of this Chapter, upon certification by the Chairperson of the City Planning Commission to the Department of Buildings first, that prior to demolition or alteration, the applicant meets the provisions of Paragraph (a) of this Section, as applicable, and, subsequently, prior to reconstruction, the proposed #development# will comply with the applicable provisions of Paragraph (b) of this Section.

(b) Certification to demolish or alter a #non-complying building#

The Chairperson shall certify the amount of #non-complying floor area# existing within a #non-complying building# that may be reconstructed pursuant to the provisions of Paragraph (b) of this Section, based on calculations submitted to the Chairperson. Such calculations shall be based on either the #building's# construction documents previously submitted for approval to the Department of Buildings at the time of such #building's# construction, #enlargement#, or subsequent alterations, as applicable; or on an as-built drawing set completed by a licensed architect.

For the purpose of calculating the amount of #non-complying floor area# to be retained on #zoning lots# with multiple existing #buildings# at the time of application, the maximum amount of #non-complying floor area# that may be reconstructed shall be equivalent to the #floor area# of the #zoning lot# at the time of application, less the total #floor area# of all existing #buildings# to remain.

Certification pursuant to the provisions of Paragraph (a) of this Section shall be a precondition to the issuance of any demolition or alteration permit by the Department of Buildings for a #zoning lot# reconstructing #non-complying floor area#.

(d) Certification to reconstruct #non-complying floor area#

The amount of #non-complying floor area# established pursuant to Paragraph (a) of this Section may be reconstructed, provided that the Chairperson certifies that:

- (3) all requirements for #qualifying sites# set forth in the definition in Section 81-613 (Definitions), inclusive are met; and
- (4) a contribution shall be deposited by the applicant into the #Public Realm Improvement Fund#. Such contribution shall be an amount equal to 20 percent of the #Public Realm Improvement Fund Development Rights Valuation# multiplied by the amount of such pre-existing #non-complying floor area#.

For the purposes of this Chapter, the reconstruction of such #non-complying floor area# shall be considered a #development#.

The payment of the non-refundable contribution to the #Public Realm Improvement Fund# pursuant to the provisions of Paragraph (b) of this Section, shall be a precondition to the issuance of any foundation permit or new building or alteration permit by the Department of Buildings allowing a #development# on a #qualifying site#.

Any proposed #floor area# in the reconstructed #building# beyond the amount contained in the pre-existing #non-complying building# may be obtained by utilizing the applicable provisions of Section 81-64 (Special Floor Area Provisions for Qualifying Sites). For the purposes of applying the provisions of such Section, the reconstructed #floor area ratio# shall be considered the basic maximum #floor area ratio#. However, the maximum #floor area ratios# of Row E and Row H shall continue to apply.

81-644 Special permit for transit improvements

For #qualifying sites# located in the Grand Central Transit Improvement Zone Subarea, or the Other Transit Improvement Zone Subarea, as shown on Map 4 (East Midtown Subdistrict and Subareas) in Appendix A of this Chapter, the City Planning Commission may permit an increase in the amount of #floor area ratio# permitted on such #zoning lots#, up to the amount specified in Row F of the table in Section 81-64 (Special Floor Area Provisions for Qualifying Sites), as applicable, where subway station improvements are made in accordance with the provisions of Sections 81-292 (Subway station improvements) and Section 74-634 (Subway station improvements in Downtown Brooklyn and in Commercial Districts of 10 FAR and above in Manhattan).

As a pre-condition to applying for such special permit, an applicant shall demonstrate that the maximum as-of-right #floor area ratio# for #qualifying sites# set forth in Row E of the table in Section 81-64 has been achieved prior to, or in conjunction with, the special permit application.

81-645 Special permit for a Public Concourse

For #qualifying sites#, the City Planning Commission may permit an increase in the amount of #floor area ratio# permitted on such #zoning lots#, up to the amount specified in Row G of the table in Section 81-64 (Special Floor Area Provisions for Qualifying Sites), as applicable, where an above-grade public concourse, in the form of an open or enclosed, publicly accessible space for public use and enjoyment, is provided on the #qualifying site#. Such publicly accessible spaces shall include amenities that are characteristic of #public plazas# or public atriums, as applicable, for the comfort and convenience of the public.

As a pre-condition to applying for such special permit, an applicant shall demonstrate that the maximum as-of-right #floor area ratio# for #qualifying sites# set forth in Row E of the table in Section 81-64 has been achieved prior to, or in conjunction with, the special permit application.

In order for the City Planning Commission to approve a special permit application for additional #floor area#, the Commission shall determine that such #development# complies with the conditions and application requirements of Paragraph (a), the findings of Paragraph (b) and the additional requirements of Paragraph (c) of this Section.

- (d) Applications shall include information and justification sufficient to provide the Commission with the basis for:
 - (1) evaluating the benefits to the general public;
 - (2) determining the appropriate amount of increased #floor area# to grant; and
 - (3) determining whether the applicable findings set forth in Paragraph (b) of this Section have been met. Such application materials shall also include initial plans for the maintenance of the proposed improvements.
- (e) The Commission shall find that:
 - (3) to the extent practicable, the open or enclosed public concourse will:
 - consist of a prominent space of generous proportions and quality design that is inviting to the public;
 - (ii) improve pedestrian circulation and provide suitable amenities for the occupants;
 - (iii) front upon a #street# or a pedestrian circulation space in close proximity to and within view of, and accessible from, an adjoining sidewalk;
 - (iv) provide or be surrounded by active #uses#;
 - (\underline{v}) be surrounded by transparent materials;
 - (vi) provide connections to pedestrian circulation spaces in the immediate vicinity; and
 - (vii) be designed in a manner that combines the separate elements within such space into a cohesive and harmonious site plan, resulting in a high-quality public space; and
 - (4) the public benefit derived from the proposed public concourse merits the amount of additional #floor area# being granted to the proposed #development# pursuant to this special permit;
- (f) Prior to obtaining a foundation permit or building permit from the Department of Buildings, a written declaration of restrictions, in a form acceptable to the Chairperson of the City Planning Commission, setting forth the obligations of the owner to construct, and, where applicable, maintain and provide public access to public improvements provided pursuant to this Section, shall be recorded against such property in the Office of the Register of the City of New York (County of New York). Proof of recordation of the declaration of restrictions shall be submitted in a form acceptable to the Department of City Planning.

No temporary certificate of occupancy shall be granted by the Department of Buildings for the portion of the #building# utilizing increased #floor area# granted pursuant to the provisions of this Section until the required improvements have been substantially completed, as determined by the Chairperson, and such improvements are usable by the public. Such portion of the #building# utilizing increased #floor area# shall be designated by the Commission in drawings included in the declaration of restrictions filed pursuant to this paragraph.

No permanent certificate of occupancy shall be granted by the Department of Buildings for the portion of the #building# utilizing increased #floor area# until all improvements have been completed in accordance with the approved plans, as determined by the Chairperson.

81-65 Special Permit for Transient Hotels Special Floor Area Provisions for All Other Sites

[EXISTING TEXT REPLACED BY TEXT IN SECTION 81-621

Within the Vanderbilt Corridor, as shown on Map 1 (Special Midtown-District and Subdistricts) in Appendix A of this Chapter, the City-Planning Commission may permit the #development# of a #building#containing a #transient hotel#, as listed in Use Group 5, or may permit the #conversion# or change of #use# within an existing #building# to a #transient hotel#, provided the Commission finds that the proposed #transient hotel# will:

- (a) be appropriate to the needs of businesses in the vicinity of Grand-Central Terminal: and
- (b) provide on-site amenities and services that will support the area's role as an office district. Such business-oriented amenities and services shall be proportionate to the scale of the #transient hotel# being proposed, and shall include, but shall not be limited to, conference and meeting facilities, and telecommunication services.

The Commission may prescribe additional conditions and safeguards to minimize adverse effects on the character of the surrounding area.

For #non-residential buildings# or #mixed buildings# on #non-qualifying sites# in the East Midtown Subdistrict, the basic maximum #floor area ratios# of the underlying-districts shall apply as set forth in this Section. Such basic maximum #floor area ratio# on any #zoning lot# may be increased by bonuses or other #floor area# allowances only in accordance with the provisions of this Chapter, and the maximum #floor area ratio# with such additional #floor area# allowances shall in no event exceed the amount set forth for each underlying district in the following table:

| Row | Means for achieving | | Central Area | Any other Areas | |
|-----|---|--------------|------------------|--------------------|--------------------------|
| | permitted FAR on a #zoning lot# for all other sites | C5-3 C6-6 | C5-2.5 C6-4.5 | C5-3 C6-6 | C5- 2.5 C6- 4.5 |
| A | Basic Maximum FAR | 15 | 12 | 15 | 12 |
| В | Additional FAR for provision of a #public plaza# (Section 81-651) | - | - | 1 | 1 |
| С | Total as-of-right FAR | 15 | 12 | 16 | 13 |
| D | Additional FAR for subway station improvements through special permit (Section 81-652) | 3 | 2.4 | 3 | 2.4 |
| Е | Maximum FAR of a #landmark or other structure# for transfer purposes (Section 74-79) | 15 | 12 | 16 | 13 |
| F | Maximum amount of transferable development rights from a landmark #zoning lot# that may be utilized on an #adjacent lot# (Sections 74-79) | No limit | 2.4 | No limit | 2.4 |

| G | Maximum FAR permitted on an | No limit | 14.4 | No limit | 14.4 |
|---|-----------------------------|-------------|------|-------------|------|
| | #adjacent lot# | | | | |

81-651 Floor area bonus for public plazas

For #non-qualifying sites# in subareas outside the Grand Central Core Area, as shown on Map 4 (East Midtown Subdistrict and Subareas) in Appendix A of this Chapter, the basic maximum #floor area ratio# permitted on such #zoning lots# shall be increased, up to the amount specified in Row B of the table in Section 81-65 (Special Floor Area Provisions for All Other Sites), where a #public plaza# is provided in accordance with the provisions of Section 81-23 (Floor Area Bonus for Public Plazas).

81-652

Floor area bonus for subway station improvements

For #non-qualifying sites#, the City Planning Commission may permit an increase in the amount of #floor area ratio# permitted on such #zoning lots#, up to the amount specified in Row D of the table in Section 81-65 (Special Floor Area Provisions for All Other Sites), as applicable, where subway station improvements are made in accordance with the provisions of Sections 81-292 (Subway station improvements) and Section 74-634 (Subway station improvements in Downtown Brooklyn and in Commercial Districts of 10 FAR and above in Manhattan).

81-65

Special permit for transfer of development rights from landmarks to non-qualifying sites

For #non-qualifying sites#, the City Planning Commission may permit the transfer of development rights from a #granting lot# to a #receiving lot#, pursuant to the provisions of Section 74-79 (Transfer of Development Rights from Landmark Sites), provided that:

- (d) the maximum amount of #floor area# that may be transferred from a #granting lot# shall be the applicable basic maximum #floor area# set forth in Section 81-65 (Special Floor Area Provisions for All Other Sites), less the total #floor area# of all existing #buildings# on the landmark #zoning lot#, and any previously transferred #floor area#. In no event shall a #granting lot# transfer any previously granted bonus #floor area# received for subway station improvements, #publicly accessible open areas# or the provision of district improvements pursuant to the provisions of this Chapter, or any preceding regulations;
- (e) for each #receiving lot#, the increased #floor area# allowed by the transfer of development rights pursuant to this Section shall not exceed the amount resulting in the maximum #floor area ratio# set forth in Row F of the table in Section 81-65; and
- (f) each transfer, once completed, shall irrevocably reduce the amount of #floor area# that may be #developed# or #enlarged# on the #granting lot# by the amount of #floor area# transferred.

81-66 Special Height and Setback Requirements

For #buildings# which are #developed# or #enlarged# within the East Midtown Subdistrict, the applicable height and setback regulations of Sections 81-26 (Height and Setback Regulations – Daylight Compensation), inclusive, and 81-27 (Alternate Height and Setback Regulations – Daylight Evaluation), inclusive, are modified by the provisions of this Section, inclusive.

81-661 Height and setback modifications for buildings in the Grand Central Core Area

[RELOCATED TEXT FROM SECTION 81-622]

For #buildings# on #non-qualifying sites# within the Grand Central Core Area, as shown on Map 4 (East Midtown Subdistricts and Subareas) in Appendix A of this Chapter, the provisions of Sections 81-26 (Height and Setback Regulations – Daylight Compensation), inclusive, or 81-27 (Alternate Height and Setback Regulations – Daylight Evaluation), inclusive, are modified as follows:

- (c) where such #buildings# are governed by Section 81-26, no #compensating recess# shall be required for the #encroachment# of that portion of the #building# below a height of 150 feet, as measured from #curb level#; or
- (d) where such #buildings# are governed by Section 81-27, the computation of daylight evaluation shall not include any daylight blockage, daylight credit, profile daylight blockage or available daylight for that portion of the #building# below 150 feet above #curb level#. However, the passing score required pursuant to Paragraph (i) of Section 81-274 shall apply.

81-662

Daylight compensation modifications for qualifying sites

For #buildings# on #qualifying sites# in the East Midtown Subdistrict using the daylight compensation method of height and setback regulations, the provisions of Section 81-26 (Height and Setback Regulations – Daylight Compensation) are modified as follows:

- (d) for the purposes of determining permitted #encroachments# and #compensating recesses# pursuant to Section 81-264 (Encroachments and compensating recesses):
 - (4) no #compensating recess# shall be required for the #encroachment# of that portion of the #building# below a height of 150 feet, as measured from #curb level#;
 - (5) #compensating recesses# provided for #encroachments#, or portions thereof, above a height of 400 feet, as measured from #curb level#, need not comply with the provisions of Paragraph (c)(1) of Section 81-264. In lieu thereof, for any portion of the #building# located above a height of 400 feet, the amount of #compensating recess# required for any particular level of the #building# shall be equal to the amount of #encroachment# provided at such level. The remaining provisions of Paragraph (c) of Section 81-264 shall continue to apply to such #compensating recess#; and
 - (6) for #buildings# on #qualifying sites# with frontage along Vanderbilt Avenue, a portion of Vanderbilt Avenue may be considered part of the #zoning lot# for the purposes of determining permitted #encroachments# and #compensating recesses#. Such modified #zoning lot# shall be constructed by shifting the westerly boundary of the #zoning lot# to the westerly #street line# of Vanderbilt Avenue, and by prolonging the #narrow street lines# to such new westerly boundary. The Vanderbilt Avenue portion of such modified #zoning lot# may be considered a #compensating recess# for encroachments along such #building's narrow street frontage zone#, provided that any portion of the #building# fronting along Vanderbilt Avenue above a height of 100 feet, as measured from #curb level#, is setback a minimum 15 feet from the Vanderbilt Avenue #street line#, and further provided that the #street frontage zone# calculation along Park Avenue shall not include Vanderbilt Avenue;
- (e) for the purposes of determining the permitted length of #encroachments# pursuant to Section 81-265 (Encroachment limitations by length and height rules) the minimum length of recess required by Formula 2 in Paragraph (c) shall be modified to 20 percent of the length of the #front lot line#; and
- (f) for #buildings# on #qualifying sites# with frontage along Park Avenue, as an alternative to the setback requirements of Table A, B, or C in Paragraph (b) of Section 81-263 (Standard setback requirements), the Park Avenue wall of such #building# shall be set back behind the applicable #setback line# to the depth of the #setback line# required at that particular height, in accordance with the applicable requirements of Table D of this Section.

Table D SETBACK REQUIREMENTS ON #STREETS# AT LEAST 140 FEET WIDE

Depth of #Setback Line# from #Street Line# at Stated Heights above #Curb Level#.

D---41- -£

| Height | Depth of #Setback Line# | Height | Depth of #Setback Line# |
|--------|----------------------------|--------|-------------------------------|
| 210 | 0.00 | 470 | 29.75 |
| 220 | 1.00 | 480 | 30.50 |
| 230 | 2.50 | 490 | 31.50 |
| 240 | 4.25 | 500 | 32.00 |
| 250 | 5.50 | 510 | 33.00 |
| 260 | 7.00 | 520 | 33.50 |
| 270 | 8.75 | 530 | 34.50 |
| 280 | 10.00 | 540 | 35.00 |
| 290 | 11.25 | 550 | 35.50 |
| 300 | 12.75 | 560 | 36.00 |
| 310 | 14.25 | 570 | 37.00 |
| 320 | 15.25 | 580 | 37.50 |
| 330 | 16.25 | 590 | 38.00 |
| 340 | 17.50 | 600 | 38.50 |
| | · | | |

| 350 | 18.75 | 610 | 39.00 |
|-----|-------|-----------|-------|
| 360 | 19.75 | 620 | 39.75 |
| 370 | 21.00 | 630 | 40.25 |
| 380 | 21.75 | 640 | 41.00 |
| 390 | 23.00 | 650 | 41.50 |
| 400 | 23.75 | 660 | 41.75 |
| 410 | 25.00 | 670 | 42.25 |
| 420 | 25.75 | 680 | 43.00 |
| 430 | 26.75 | 690 | 43.50 |
| 440 | 27.50 | 700 | 43.75 |
| 450 | 28.50 | 710 | 44.25 |
| 460 | 29.25 | Above 710 | * |
| | | | |

*For every 10 feet of height above 710 feet, the depth shall increase by one foot.

Daylight evaluation modifications for qualifying sites

For #buildings# on #qualifying sites# in the East Midtown Subdistrict using the daylight evaluation method of height and setback regulations, the provisions of Section 81-27 (Alternate Height and Setback Regulations – Daylight Evaluation) are modified as follows:

- (d) for the purposes of calculating the daylight evaluation score pursuant to Section 81-274 (Rules for determining the daylight evaluation score):
 - (5) the computation of daylight evaluation shall not include any daylight blockage for that portion of the #building# above the curved line representing 70 degrees in the applicable Daylight Evaluation Charts, and below a height of 150 feet, as measured from #curb level#. However, such computation shall include the daylight blockage created by extending the lines representing the outermost edges of the portion of the #building# above a height of 150 feet downwards to such 70 degree line
 - (6) the computation of unblocked daylight squares which are below the curved line representing an elevation of 70 degrees, pursuant to Paragraph (c) of Section 81-274, may apply along designated #streets# where #street wall# continuity is required;
 - (7) the profile penalty for #profile encroachment#, set forth in Paragraph (a) of Section 81-274, shall not apply; and
 - (8) the provisions of Paragraph (i) of Section 81-274 shall be modified to require an overall passing score of 66 percent. However for #qualifying sites# with existing #buildings# with #non-complying floor area# to be reconstructed pursuant to the provisions of Section 81-643 (Special provisions for retaining non-complying floor area), the overall score of the #zoning lot#, as existing on [date of enactment], may be utilized as the passing score for the proposed #development# on the #qualifying site#;
- (b) the reflectivity provisions of Section 81-276 may be utilized to raise both an individual score and the overall score by up to six percentage points;
- (c) for #buildings# on #qualifying sites# with frontage along Vanderbilt Avenue, a portion of Vanderbilt Avenue may be considered part of the #zoning lot# for the purposes of constructing the #daylight evaluation chart# pursuant to Section 81-272 (Features of the Daylight Evaluation Chart). Such modified #zoning lot# shall be constructed by shifting the westerly boundary of the #zoning lot# to the westerly #street line# of Vanderbilt Avenue, and by prolonging the #narrow street lines# to such new westerly boundary. Such modified #zoning lot# may be utilized to create a modified pedestrian view along Vanderbilt Avenue and intersecting #narrow streets# provided that:
 - (1) any portion of the #building# fronting along Vanderbilt Avenue above a height of 100 feet, as measured from #curb level#, is setback a minimum of 15 feet from the Vanderbilt Avenue #street line#;
 - (2) #vantage points# along Vanderbilt Avenue are taken 30 feet west of the westerly #street line# instead of the #center line of the street#; and
 - (3) #vantage points# along #narrow streets# are taken from the corner of the modified #zoning lot#; and

- (d) for #buildings# with frontage along Park Avenue:
 - (3) for the purposes of establishing #vantage points# along Park Avenue to construct a #daylight evaluation chart# pursuant to the provisions of Section 81-272, the definition of #centerline of the street#, as set forth in Section 81-271 (Definitions), shall be modified along Park Avenue to be a line 70 feet from, and parallel to, the Park Avenue #street line# of the #zoning lot#; and
 - (4) for the purpose of plotting #buildings# on the #daylight evaluation chart# pursuant to Section 81-273 (Rules for plotting buildings on the daylight evaluation chart), Chart 4 (Daylight Evaluation Diagram Park Avenue) in Appendix B of this Chapter, shall be utilized in lieu of the chart for #streets# 100 feet or more in width.

81-67 Special Mandatory District Plan Element Requirements

For #buildings# which are #developed# or #enlarged# within the East Midtown Subdistrict, the applicable provisions of Section 81-40 (MANDATORY DISTRICT PLAN ELEMENTS) shall be modified in accordance with the provisions of this Section, inclusive.

81-671 Special street wall requirements

[RELOCATED TEXT FROM SECTION 81-621]

The requirements of Section 81-43 (Street Wall Continuity Along Designated Streets) shall be applicable within the Subdistrict, except as modified in this Section.

#Buildings# with frontage on Park, Lexington, Madison and Vanderbilt Avenues, or Depew Place in the Grand Central Core Area, as shown on Map 4 (East Midtown Subdistrict and Subareas) in Appendix A of this Chapter, shall have a #street wall# within 10 feet of the #street line# of such #streets#.

On 42nd Street, the #street wall# shall be at the #street line#. The width of the required #street wall# shall be at least 80 percent of the length of the #front lot line#. The minimum height of such #street walls# without any setback shall be 120 feet above #curb level# or the height of the #building#, whichever is less, and the maximum height shall not exceed 150 feet above #curb level#. Where a #zoning lot# is bounded by the intersection of Park Avenue, Lexington Avenue, Madison Avenue, Vanderbilt Avenue, 42nd Street or Depew Place and any other #street#, these #street wall# height regulations shall apply along the full length of the #zoning lot# along the other #street# or to a distance of 125 feet from the intersection, whichever is less.

Beyond 125 feet of the intersection, the maximum height of the #street wall# above #curb level# shall not exceed 120 feet. For such #buildings#, the provisions of Section 81-262 (Maximum height of front wall at the street line) shall not be applicable.

However, the ten-foot setback requirement of Paragraph (a) of Section 81-263 shall apply only to those portions of the #building# above 120 feet.

81-672 Sidewalk widenings

All sidewalk widenings provided pursuant to the provisions of this Section shall be improved as sidewalks to Department of Transportation standards, shall be at the same level as the adjoining public sidewalks, and shall be accessible to the public at all times. The design provisions set forth in Paragraph (f) of Section 37-53 (Design Standards for Pedestrian Circulation Spaces) shall apply, except as modified in this Section. All sidewalk widenings provided in accordance with the provisions of this Section shall constitute pedestrian circulation space, as required pursuant to Section 81-45 (Pedestrian Circulation Space).

(b) Mandatory sidewalk widenings along Madison and Lexington

#Developments# or #enlargements# on #qualifying sites# with frontage along Madison and Lexington Avenues, shall provide mandatory sidewalk widenings as follows:

- (3) where such #zoning lot# occupies the entire #block# frontage, a sidewalk widening shall be provided to the extent necessary so that a minimum sidewalk width of 20 feet is achieved, including portions within and beyond the #zoning lot#. However, no sidewalk widening need exceed ten feet, as measured perpendicular to the #street line#;
- (4) where such #zoning lot# does not occupy the entire #block# frontage, a sidewalk widening shall be provided where all existing #buildings# on the #block# frontage have provided such a widening. Such required widening shall match the amount of widened sidewalk provided on adjacent #zoning lots#, provided that no sidewalk widening need exceed ten feet, as measured perpendicular to the #street line#.

(d) Permitted sidewalk widenings

Sidewalk widenings may be provided, in accordance with the applicable size and design standards established in Section 37-50 (REQUIREMENTS FOR PEDESTRIAN CIRCULATION SPACE), inclusive:

- (1) along #narrow streets# in the Grand Central Subarea, as shown on Map 4 (East Midtown Subdistricts and Subareas) in Appendix A of this Chapter, for #developments# or #enlargements# on #zoning lots# with a #lot width# of 100 feet or more, as measured along such #narrow street line#; and
- (2) where a #street wall#, or portions thereof, is permitted to be located beyond the #street line# pursuant to the applicable provisions of Section 81-671 (Special street wall requirements).

(e) Permitted obstructions

In the Grand Central Subarea, as shown on Map 4, awnings and canopies shall be permitted obstructions within a sidewalk widening provided that no structural posts or supports are located within any portion of the sidewalk or such widening.

81-673 Mass transit access

(a) On #qualifying sites#

Where a #zoning lot# contains an easement volume for pedestrian access to a subway station or rail mass transit facility and such #zoning lot# is proposed to be #developed# or #enlarged# in accordance with the provisions for #qualifying sites#, such existing easement volume shall be preserved, or reconfigured in accordance with standards and terms approved by the MTA, as part of such #development# or #enlargement#. Any reconfiguration shall be constructed by the owner of the #development# or #enlargement#.

For such #developments# or #enlargements#, the owner shall submit a site plan showing a proposed location and size of the transit easement volume that would provide access between the #street# and the below-grade subway station or rail mass transit facility and be compatible with the proposed #development# or #enlargement# on the #zoning lot# for joint approval and final certification by the MTA and the Chairperson. The MTA and the Chairperson shall comment on such site plan within 45 days of its receipt and may, within such 45-day period or following its expiration, permit the granting of an excavation permit while the location and size of the transit easement volume is being finalized. Upon joint approval of a site plan by the MTA and the Chairperson, copies of such certification shall be forwarded by the Chairperson to the Department of Buildings.

Legal instruments creating a transit easement volume shall be executed and recorded in a form acceptable to the City. The execution and recording of such instruments shall be a precondition to the issuance of any foundation permit, new building permit, or alteration permit by the Department of Buildings allowing such #development# or #enlargement#.

(c) On #qualifying sites# in the Grand Central Transit Improvement Zone Subarea or the Other Transit Improvement Zone Subarea

For #developments# or #enlargements# involving ground floor level construction on #qualifying sites# in the Grand Central Transit Improvement Zone Subarea, or the Other Transit Improvement Zone Subarea, as shown on Map 4 (East Midtown Subdistricts and Subareas) in Appendix A of this Chapter, in addition to the provisions of Paragraph (a) of this Section, as applicable, a transit easement volume may be required on such #zoning lot# for public access between the #street# and a belowgrade subway station or rail mass transit facility.

Prior to filing any applications with the Department of Buildings for an excavation permit, foundation permit, new building permit or alteration permit for a #development# or #enlargement#, the owner of the #zoning lot# shall file an application with the Metropolitan Transportation Authority (MTA) and the Chairperson of the City Planning Commission requesting a certification as to whether or not a transit easement volume is required on the #zoning lot#.

Within 60 days of receipt of such application, the MTA and the Chairperson shall jointly certify whether or not a transit easement volume is required on the #zoning lot#. Failure to certify within the 60-day period will release the owner from any obligation to provide a transit easement volume on such #zoning lot#.

When the MTA and the Chairperson indicate that a transit easement volume is required, the owner shall submit a site plan showing a proposed location and size of the transit easement volume that would provide access between the #street# and the

below-grade subway station or rail mass transit facility and be compatible with the proposed #development# or #enlargement# on the #zoning lot# for joint approval and final certification by the MTA and the Chairperson. The MTA and the Chairperson shall comment on such site plan within 45 days of its receipt and may, within such 45 day period or following its expiration, permit the granting of an excavation permit while the location and size of the transit easement volume is being finalized. Upon joint approval of a site plan by the MTA and the Chairperson, copies of such certification shall be forwarded by the Chairperson to the Department of Buildings.

Legal instruments creating a transit easement volume shall be executed and recorded in a form acceptable to the City. The execution and recording of such instruments shall be a precondition to the issuance of any foundation permit, new building permit, or alteration permit by the Department of Buildings allowing such #development# or #enlargement#.

If a transit easement volume is required on the #zoning lot#, pursuant to the provisions of this Section, an off-street subway or rail mass transit access improvement may be constructed and maintained by either the owner of the #development# or #enlargement#, or the MTA, as follows:

- (c) where such mass transit access improvement is constructed and maintained by the owner of the #development# or #enlargement#:
 - (2) Such mass transit access shall be improved to the standards set forth in Section 81-48 and shall be approved by the MTA, and shall comply with the following:
 - (i) where the #building's# lobby abuts such mass transit access, in addition to mass transit access to the #street#, such mass transit access shall provide a direct connection to the #building's# lobby which is open during normal business hours; and
 - (ii) such mass transit access shall provide directional #signs# in accordance with the provisions of Section 81-412 (Directional signs). Such #signs# shall be exempt from the maximum #surface area# of non-illuminated signs permitted by Section 32-642 (Non-illuminated signs); and
 - (3) No temporary certificate of occupancy shall be granted by the Department of Buildings for the #building# until the Chairperson of the City Planning Commission, acting in consultation with the MTA, has certified that the improvements are substantially complete and usable by the public.
- (d) where such mass transit access improvement is constructed and maintained by the MTA:
 - (1) where construction of the transit easement volume by the MTA is not contemporaneous with the construction of the #development#:
 - (i) any underground walls constructed along the #front lot line# of a #zoning lot# shall contain a knockout panel, not less than 12 feet wide, below #curb level# down to the bottom of the easement. The actual location and size of such knockout panel shall be determined through consultation with the MTA; and
 - (ii) temporary construction access shall be granted to the MTA on portions of the #zoning lot# outside of the transit easement volume, as necessary, to enable construction within and connection to the transit easement volume; and
 - (2) in the event that the MTA has approved of obstructions associated with the #development# or #enlargement# within the transit easement volume, such as building columns or footings, such construction and maintenance shall exclude any such obstructions within the transit easement volume.

(c) In other locations

For portions of the #Special Midtown District# within the #Special Transit Land Use District#, where, as part of a #development# or #enlargement# involving ground floor level construction, a transit easement volume is required by the MTA to accommodate, whether singly or in any combination, light wells, stairs, ramps, escalators, elevators, passageways, or ancillary facilities required to support the functioning of subway station or rail mass transit facilities, including, but not limited to, emergency egress or ventilation structures, the MTA shall, in consultation with the owner of the #zoning lot# and the City Planning Commission, determine the appropriate type of transit easement and reasonable dimensions for such transit easement volume.

The floor space occupied by any transit easement volume required pursuant to this Section shall not count as #floor area#. Where access improvements are constructed by the owner of the #zoning lot#, each

square foot of mass transit access may constitute three square feet of pedestrian circulation space required pursuant to Section 81-45 (Pedestrian Circulation Space), not to exceed 3,000 square feet.

81-674 Ground floor use provisions

(a) Within the Vanderbilt Corridor Subarea

[RELOCATED TEXT FROM SECTION 81-626]

For #buildings developed# or #enlarged# on the ground floor on #zoning lots# located within the Vanderbilt Corridor Subarea, as shown on Map 4 (East Midtown Subdistrict and Subareas) in Appendix A of this Chapter, where a #building# fronts upon a designated retail #street#, as shown on Map 2 (Retail and Street Wall Continuity), any portion of such #building's# ground floor level frontage along such designated retail #street# allocated to above- or below-grade public realm improvements provided in accordance with a special permit pursuant to Section 81-632 (Special permit for transfer of development rights from landmarks to the Vanderbilt Corridor Subarea) or Section 81-633 (Special permit for Grand Central public realm improvements) shall be excluded from the retail continuity requirements of Section 81-42 (Retail Continuity Along Designated Streets).

(b) Within the Grand Central Core Area

[RELOCATED TEXT FROM SECTION 81-623]

For #buildings developed# or #enlarged# on the ground floor after August 26, 1992 in the Grand Central Core Area, as shown on Map 4, #building# lobby entrances shall be required on each #street# frontage of the #zoning lot# where such #street# frontage is greater than 75 feet in length, except that if a #zoning lot# has frontage on more than two #streets#, #building# entrances shall be required only on two #street# frontages. Each required #building# entrance shall lead directly to the #building# lobby. #Buildings developed# from May 13, 1982, to August 25, 1992, shall be subject to the provisions of Section 81-47 (Major Building Entrances).

Required #building# entrances on opposite #street# frontages shall be connected directly to the #building# lobby by providing a through #block# connection in accordance with Paragraph (h) of Section 37-53 (Design Standards for Pedestrian Circulation Spaces), except that such through #block# connection shall be located at least 50 feet from the nearest north/south #wide street#.

Each required #building# entrance shall include a #building# entrance recess area, as defined in Paragraph (b) of Section 37-53, except that for #developments# or #enlargements# with frontage on Madison Avenue, Lexington Avenue or 42nd Street, the width of a #building# entrance recess area shall not be greater than 40 feet parallel to the #street line# and there may be only one #building# entrance recess area on each such #street# frontage.

(c) Along #narrow streets# of #qualifying sites# in the Grand Central Core Area

For #buildings developed# or #enlarged# on the ground floor on #qualifying sites# in the Grand Central Core Area, as shown on Map 4, a minimum of 50 percent of a #building's# ground floor level #street wall# frontage along a #narrow street# shall be limited to retail, personal service or amusement #uses# permitted by the underlying zoning district regulations, but not including #uses# in Use Groups 6B, 6E, 7C, 7D, 8C, 8D, 9B, 10B, 11 and 12D or automobile showrooms or plumbing, heating or ventilating equipment showrooms. Such ground floor level retail, personal services or amusement #uses# shall comply with the transparency provisions of Section 81-42.

81-675 Curb cut restrictions and loading berth requirements

[RELOCATED AND MODIFIED TEXT FROM SECTION 81-624]

For #developments# or #enlargements# within the Grand Central Core Area, as shown on Map 4 (East Midtown Subdistrict and Subareas) in Appendix A of this Chapter, in addition to the provisions of Sections 81-30 (OFF-STREET PARKING AND OFF-STREET LOADING REGULATIONS), inclusive, and 81-44 (Curb Cut Restrictions), the following shall apply:

(b) Loading berth provisions

For #through lots#, the required loading berth shall be arranged so as to permit head-in and head-out truck movements to and from the #zoning lot#.

However, the Commissioner of Buildings may waive such head-in and head-out requirements, provided that:

(1) the #zoning lot# has frontage along a #street# where curb cuts accessing a loading berth are permitted, but there is no access to such #zoning lot# from the #street# due to the presence of:

- (iv) a #building# existing on (date of adoption) containing #residences#;
- (v) a #non-residential building# existing on (date of adoption) that is three or more #stories# in height; or
- (vi) a #building# designated as a landmark or considered a contributing #building# in an Historic District designated by the Landmarks Preservation Commission; or
- (3) there are subsurface conditions, ventilation requirements from below-grade infrastructure or other site planning constraints that would make accommodating such loading berths infeasible.

(c) Curb cut provisions

The maximum width of any curb cut (including splays) shall be 15 feet for one-way traffic and 25 feet for two-way traffic. Curb cuts shall not be permitted on 47th Street between Park and Madison Avenues or on 45th Street between Depew Place and Madison Avenue.

81-676

Pedestrian circulation space requirements

[EXISTING TEXT FROM SECTION 81-625]

Any #development# or #enlargement# within the Grand Central Core Area, as shown on Map 4 (East Midtown Subdistrict and Subareas) in Appendix A of this Chapter, Grand Central Subdistrict shall be subject to the provisions of Sections 81-45 (Pedestrian Circulation Space), 81-46 (Off-street Relocation or Renovation of a Subway Stair) and 81-48 (Off-street Improvement of Access to Rail Mass Transit Facility), except that:

- (d) no arcade shall be allowed within the Subdistrict;
- (e) within the Subdistrict, a sidewalk widening may be provided only for a #building# occupying an Avenue frontage, provided that such sidewalk widening extends for the length of the full #block# front; and
- (f) for #developments# or #enlargements# on #zoning lots# located within the Vanderbilt Corridor Subarea, as shown on Map 1-4 (Special Midtown District and Subdistricts) in Appendix A of this Chapter, up to a maximum of 3,000 square feet of on-site improvements to the public realm provided in accordance with a special permit pursuant to Section 81-635 (Transfer of development rights by special permit) or Section 81-64 (Special Permit permit for Grand Central Public Realm Improvement Bonus) may be applied toward the pedestrian circulation space requirement.

81-68

Additional Provisions for Qualifying Sites

81-681

Building energy design requirements for qualifying sites

To ensure advancement of goals for the reduction of greenhouse gas emissions, #buildings# on #qualifying sites# shall either:

- (a) utilize a district steam system for the #building's# heating and hot water systems; or
- (b) the core and shell of such #building# shall exceed the standards of the chosen commercial building energy-efficiency compliance path within the 2016 New York City Energy Conservation Code (NYCECC), by three percent.

Compliance with the provisions of this Section shall be demonstrated to the Department of Buildings at the time of issuance of a new building permit for a #development# or #enlargement# on a #qualifying site#.

The City Planning Commission may, by rule, modify the standards of this Section, as necessary, to ensure that the environmental standards established herein, meet or exceed the current best practices in reducing greenhouse gas emissions.

81-682

Priority Improvement List for qualifying sites

In accordance with the provisions of Section 81-641 (Additional floor area for transit improvements), any applicant for a #development# or #enlargement# on a #qualifying site# in the Grand Central Transit Improvement Zone Subarea, or the Other Transit Improvement Zone Subarea, shall select a transit improvement, or combination thereof, to be completed in accordance with the provisions of this Section.

(b) Selecting an Improvement

An applicant shall select a transit improvement from the Priority Improvement List in Paragraph (b) of this Section based on the #floor area# such improvement generates relative to the minimum #floor area# required and maximum #floor area# permitted for completion of such improvement pursuant to Section 81-641, and based on the following geographical and technical considerations:

- (1) First, the applicant shall select a transit improvement in the same Subarea of the East Midtown Subdistrict as the proposed #development# or #enlargement# on a #qualifying site#;
- (2) If none of the transit improvements on the Priority Improvement List meet the criteria of Paragraph (a)(1) of this Section, the applicant shall select a transit improvement on a transit route that passes through, and has stations or other facilities in the same Subarea of the East Midtown Subdistrict as the proposed #development# or #enlargement# on a #qualifying site#;
- (3) If none of the transit improvements on the Priority Improvement List meet the criteria of paragraphs (a)(1) or (a)(2) of this Section, the applicant shall select from any remaining improvement on the list.

In addition, applicants shall consult with the applicable City or State agencies with jurisdiction over and control of the proposed improvement to ensure that the selected improvement will meet the operational and long-term planning needs of the station or transit route, including any phasing requirements, and compliance with the Americans with Disabilities Act (ADA).

(b) The Priority Improvement List

The Priority Improvement List (the "Improvement List"), set forth in the tables below, details physical improvements to subway stations and other rail mass transit facilities in, or adjacent to, the East Midtown Subdistrict, that an applicant on a #qualifying site# may complete to obtain additional #floor area#.

Three levels of improvements are available for completion, which, accordingly, generate three different amount of additional #floor area#:

- (4) Type 1 Improvements generate 40,000 square feet of #floor area#, and include new or expanded on-street station entrances, new or expanded accessible routes for persons with physical disabilities between two levels of a station, and four or fewer new or reconfigured station stairs.
- (5) Type 2 Improvements generate 80,000 square feet of #floor area#, and include new or expanded station escalators, new or expanded accessible routes for persons with physical disabilities between three or more station levels, new or expanded paid areas of a station, including widened platforms or mezzanine levels, and more than four new or reconfigured station stairs.
- (6) Type 3 Improvements generate 120,000 square feet of #floor area#, and include large-scale renovations that significantly improve the environment of stations, and new connections between two or more stations.

In consultation with the Metropolitan Transportation Authority (MTA), the City Planning Commission may, by rule, modify such Improvements List to reflect new improvements needed in the transit network.

TABLE 1 PRIORITY IMPROVEMENT LIST

TYPE 1 IMPROVEMENTS Location Type of Improvement **Transit Line** Lexington Replace escalator Lexington Avenue Avenue/53rd Street and stair connecting Line/53rd Street station downtown Lexington platform to station with widened stair Lexington Provide new street Lexington Avenue Avenue/53rd Street entrance to uptown Line/53rd Street station Lexington platform from Line 50th Street Provide ADA access Flushing Line/6th Avenue Line Bryant Park station between Flushing platform and mezzanine Flushing Line/6th Bryant Park station Provide new street entrance from north side Avenue Line of West 42nd street Bryant Park station Provide ADA access Flushing Line/6th between Sixth Avenue Avenue Line northbound platform and mezzanine level

| Bryant Park station | Provide ADA access between Sixth Avenue southbound platform and mezzanine level | Flushing Line/6th Avenue Line |
|--------------------------------------|--|--|
| 59th Street station | Provide new street entrance from north side of 60th Street | Lexington Avenue Line/Broadway- 60th Street Line |
| 59th Street station | Provide ADA access between local southbound platform and street level | Lexington Avenue Line/Broadway- 60th Street Line |
| 59th Street station | Provide ADA access between 60th Street line platform and mezzanine level | Lexington Avenue Line/Broadway- 60th Street Line |
| 59th Street station | Provide new platform stair and widen existing stairs between 60th Street line platform and mezzanine level | Lexington Avenue Line/Broadway- 60th Street Line |
| Fifth Avenue and 53rd Street station | Provide new street entrance on west side of Madison Avenue | 53rd Street Line |
| Grand Central/42nd Street station | Widen platform stairs at east end of Flushing platform | Flushing Line |
| Grand Central/42nd Street station | Widen stairs between Flushing and Lexington platforms | Flushing Line |

TYPE 2 IMPROVEMENTS

| Location | Type of Improvement | Transit Line |
|--|---|--|
| Lexington Avenue/53rd Street station | Provide widened escalator between 53rd street platform and mezzanine | Lexington Avenue Line/53rd Street Line |
| 59th Street station | Provide ADA access between northbound platforms and 60th Street line mezzanine | Lexington Avenue Line/Broadway- 60th Street Line |
| 59th Street station | Provide ADA access between southbound platforms and 60th Street line mezzanine | Lexington Avenue Line/Broadway- 60th Street Line |
| 47th/50th Street station | Provide two platform stairs and widen remaining platform stairs | 6th Avenue Line |
| Fifth and 53rd Street station | Provide new stairs to multiple levels of station | 53rd Street Line |
| Fifth and 53rd Street station | Provide ADA access to multiple levels of station | 53rd Street Line |
| Fifth and 53rd Street station | Provide escalators to multiple levels of station | 53rd Street Line |
| Fifth and 53rd Street station | Provide new mezzanine area | 53rd Street Line |
| Fifth and 53rd Street station | Provide new access core between platforms and street level | 53rd Street Line |
| Grand Central/42nd Street station | Expand paid area and add new platform stair between Flushing platform and upper mezzanine | Flushing Line |

TYPE 3 IMPROVEMENTS

| Location | Type of Improvement | Transit Line |
|--------------------------------------|---|--|
| Grand Central/42nd Street station | Renovation of remaining portions of Lexington mezzanine | Flushing Line/ Lexington Avenue Line |

81-683 Criteria for improvements in the Public Realm Improvement Concept Plan

The #Public Realm Improvement Fund Governing Group# shall select priority improvements for the Public Realm Improvement Concept Plan (the "Concept Plan") in accordance with the provisions of this Section

All improvements in the Concept Plan, which may be funded through contributions to the #East Midtown Public Realm Improvement Fund#, shall:

- (e) be within the East Midtown Subdistrict, a location immediately adjacent thereto, or in a subway or rail mass transit facility with significant ridership into and out of the Subdistrict;
- (f) have a sponsoring City or State agency as a project sponsor;
- (g) meet the definition of a capital project under Section 210 of the New York City Charter; and
- (h) consist of either:
 - (3) below-grade public realm improvements, including, but not limited to widening, straightening, expanding or otherwise enhancing the existing below-grade pedestrian circulation network, additional vertical circulation, reconfiguring circulation routes to provide more direct pedestrian connections to subway or rail mass transit facilities, improved or new disabled access, or providing daylight access, or enhancements to noise abatement, air quality, lighting, finishes or rider orientation in new or existing passageways; or
 - (4) above-grade public realm improvements, including, but not limited to, pedestrian plazas that provide opportunities for passive recreation, or improvements along a street accommodating both vehicular and pedestrian access that may include pedestrian amenities, or streetscape, sidewalk, crosswalk and median enhancements.

81-684 Authorization to allow enlargements on qualifying sites

In conjunction with any application that would allow additional #floor area# permitted beyond the basic maximum #floor area# for a #qualifying site# set forth in Section 81-64 (Special Floor Area Provisions for Qualifying Sites), the City Planning Commission may authorize modifications to the requirement in the definition of #qualifying site# in Section 81-613 that the additional #floor area# permitted through the provisions of Section 81-64 be achieved exclusively through a #development, and may allow #enlargements# on #qualifying sites#, provided that the Commission finds that such #enlargement# includes significant renovations to the existing #building# that will bring it up to contemporary space standards.

Where the existing #building# includes #non-complying floor area#, a contribution shall be deposited by the applicant into the #Public Realm Improvement Fund#. Such contribution shall be an amount equal to 20 percent of the #Public Realm Improvement Fund Development Rights Valuation# multiplied by the amount of such pre-existing #non-complying floor area#. For the purposes of such calculation, the amount of existing #non-complying floor area# shall not include any bonus #floor area# associated with a #publicly accessible open area# to remain on the #zoning lot#. The payment of the non-refundable contribution to the #Public Realm Improvement Fund#, shall be a precondition to the issuance of any foundation permit or new building permit by the Department of Buildings allowing the #enlargement# on a #qualifying site#.

For such #enlargements# to #buildings# with #non-complying floor area#, the proposed #floor area# beyond the amount contained in the pre-existing #non-complying building# shall be obtained by utilizing the applicable provisions of Section 81-64 (Special Floor Area Provisions for Qualifying Sites). For the purposes of applying the provisions of such Section, the reconstructed #floor area ratio# shall be considered the basic maximum #floor area ratio#. However, the maximum #floor area ratios# of Row E and Row H shall continue to apply.

81-685 Special permit to modify qualifying site provisions

In conjunction with any application that would allow additional #floor area# permitted beyond the basic maximum #floor area# for a #qualifying site# set forth in Section 81-64 (Special Floor Area Provisions for Qualifying Sites), the City Planning Commission may permit modifications to the certain criteria necessary to be considered a #qualifying site#, as well as height and setback regulations and mandatory plan elements, as set forth in Paragraph (a) of this Section, provided that the Commission determines that the application requirements set forth in Paragraph (b) and the findings set forth in Paragraph (c) of this Section are met.

(c) The Commission may modify the following, whether singly or in any combination:

- (6) the following #qualifying site# criteria:
 - (iv) the requirement for #wide street# frontage, including the requirement that no existing #buildings# will remain on such #wide street# frontage, set forth in paragraphs (b) and (c) of the definition of a #qualifying site# in Section 81-613;
 - (v) the #building# performance requirements in the Paragraph (f) of the definition of a #qualifying site# and Section 81-681 (Building energy design requirements for qualifying sites); or
 - (vi) the requirement that the additional #floor area# permitted through the provisions of Section 81-64 be achieved exclusively through a #development#;
- (7) the provisions for #zoning lots# divided by district boundaries set forth in Sections 77-02 (Zoning Lots no Existing Prior to Effective Date or Amendment of Resolution), 77-21 (General Provisions) or 77-22 (Floor Area Ratio), and the provisions of Section 81-612 (Applicability along district boundaries) requiring that #zoning lots# divided by Subarea boundaries utilize the provisions of Article VII, Chapter 7;
- (8) the #street wall# regulations of Sections 81-43 (Street Wall Continuity Along Designated Streets) or 81-671 (Special street wall requirements), inclusive;
- (9) the height and setback regulations of Sections 81-26 (Height and Setback Regulations – Daylight Compensation), inclusive, 81-27 (Alternate Height and Setback Regulations –Daylight Evaluation), inclusive, or 81-66 (Special Height and Setback Requirements); or
- (10) the mandatory district plan elements of Sections 81-42
 (Retail Continuity Along Designated Streets), 81-44 (Curb
 Cut Restrictions), 81-45 (Pedestrian Circulation Space), 81-46
 (Off-street Relocation or Renovation of a Subway Stair),
 81-47 (Major Building Entrances), 81-48 (Off-street
 Improvement of Access to Rail Mass Transit Facility), 81-674
 (Ground floor use provisions), 81-675 (Curb cut restrictions
 and loading berth requirements), 81-676 (Pedestrian
 circulation space requirements) or 37-50 (REQUIREMENTS
 FOR PEDESTRIAN CIRCULATION SPACE), inclusive,
 except that no modifications to the required amount of
 pedestrian circulation space set forth in Section 37-51 shall
 be permitted.

(d) Application requirements

Applications for a special permit for modifications pursuant to this Section shall contain materials, of sufficient scope and detail, to enable the Commission to determine the extent of the proposed modifications. In addition, where modifications to #street wall# or height and setback regulations are proposed, any application shall contain the following materials, at a minimum:

(4) drawings, including but not limited to, plan views and axonometric views, that illustrate how the proposed "building" will not comply with the "street wall" regulations of Section 81-43 (Street Wall Continuity Along Designated Streets), or as such provisions are modified pursuant to Section 81-671 (Special street wall requirements), as applicable, and that illustrate how the proposed "building" will not comply with the height and setback regulations of Sections 81-26 (Height and Setback Regulations – Daylight Compensation) or 81-27 (Alternate Height and Setback Regulations – Daylight Evaluation), or as such provisions are modified pursuant to Section 81-66 (Special Height and Setback Requirements), as applicable;

- (5) where applicable, formulas showing the degree to which such proposed #building# will not comply with the length and height rules of Section 81-26, or as such provisions are modified pursuant to Section 81-66; and
- (6) where applicable, #daylight evaluation charts# and the resulting daylight evaluation score showing the degree to which such proposed #building# will not comply with the provisions of Section 81-27 or as such provisions are modified pursuant to Section 81-66.

(e) Findings

The Commission shall find that such proposed modifications:

- (7) to the definition of #qualifying site# are the minimum extent necessary, and are harmonious with the Subdistrict objective to protect and strengthen the economic vitality and competitiveness of East Midtown by facilitating the development of exceptional modern and sustainable office towers;
- (8) to the requirement for #wide street# frontage in the definition of #qualifying ground floor# will not unduly concentrate #bulk# towards the middle of the #block# to the detriment of the surrounding area;
- (9) to the #building# performance requirements in the definition of #qualifying ground floor# and Section 81-681:
 - (i) are necessary due to the presence of existing #buildings# on the site; and
 - (ii) will not detract from the incorporation of innovative sustainable design measures;
- (10) to regulations pertaining to #zoning lots# divided by district boundaries will result in better site planning;
- (11) to the mandatory district plan elements:
 - (iii) will result in a better site plan for the proposed #development# or #enlargement# that is harmonious with the mandatory district plan element strategy of the #Special Midtown District#, as set forth in Section 81-41 (General Provisions); and
 - (iv) any adverse impact on retail continuity is minimized by a site plan that requires pedestrian-oriented #uses# along the boundaries of any open or enclosed public areas within the #zoning lot#;
- (12) to the #street wall# or height and setback regulations:
 - (v) are necessary due to constraints or conditions of the #development# or #enlargement# and conditions imposed by the configuration of the site;
 - (vi) will not unduly obstruct the access of light and air to surrounding properties; and
 - (vii) will result in an improved distribution of #bulk# on the #zoning lot# that is harmonious with the height and setback goals of the #Special Midtown District# set forth in Section 81-251 (Purpose of height and setback regulations); and
 - (viii) the overall design of the #building# demonstrates an integrated and well-considered facade, taking into account factors such as #street wall# articulation, and fenestration, that creates a prominent and distinctive #building# which complements the character of the surrounding area; and constitutes a distinctive addition to the Midtown Manhattan skyline.

The Commission may prescribe appropriate conditions and safeguards to minimize adverse effects on the character of the surrounding area.

81-686

Contribution in-kind for certain public realm improvements

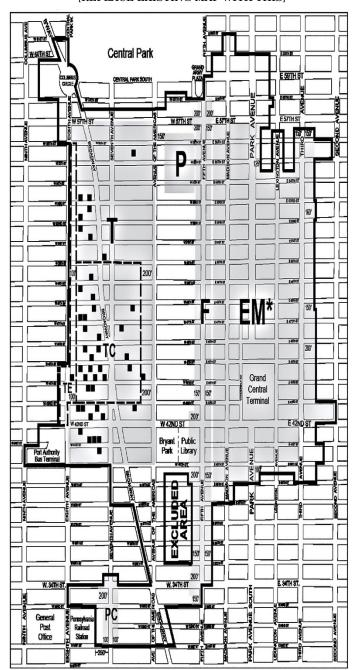
The Chairperson of the City Planning Commission shall allow, by certification, the applicant for a #development# or #enlargement# on a #qualifying site# that is immediately adjacent to a sidewalk improvement identified in the Public Realm Improvement Concept Plan to undertake such improvement, and be deducted the cost of such improvement from their contribution to the #Public Realm Improvement Fund#, provided that the provisions of this Section are met.

- (a) The following requirements shall be completed prior to application for certification by the Chairperson:
 - (1) The applicant shall submit concept plans for the proposed improvement to the Chairperson, the Department of Transportation (DOT), and the #Public Realm Improvement Fund Governing Group# (the "Governing Group");
 - (2) DOT shall provide a letter to the Chairperson and the Governing Group containing a conceptual approval of the improvement including a statement of any considerations regarding the construction and operation of the improvement;
 - (3) Construction documents and cost estimates shall be prepared for such improvements by a professional engineer, and submitted to the Chairperson, the DOT and the Governing Group;
 - (4) Upon review, the DOT and the Governing Group shall either approve such construction documents and costs estimates or detail discrepancies to be resolved by the applicant; and
 - (5) Upon approval of the construction documents and cost estimates by the DOT and Governing Group, the applicant shall execute agreements and legally enforceable instruments running with the land, setting forth the obligations of the owner and developer, their successors and assigns, to design and construct the improvement in accordance with the requirements of the DOT. A certified copy of such legal instruments shall be sent to the Chairperson.
- (b) Upon submittal of all the items in Paragraph (a) of this Section, along with drawings indicating the portion of the #building# utilizing transferred #floor area# pursuant to the provisions of Section 81-642 (Transfer of development rights from landmarks to qualifying sites), the Chairperson shall certify that a #development# or #enlargement# on a #qualifying site# may undertake an improvement to an adjoining sidewalk.
 - The execution and recording of legal instruments in accordance with Paragraph (a) of this Section shall be a precondition to the issuance of any foundation permit or new building permit by the Department of Buildings allowing a #development# or #enlargement# on a #qualifying site# undertaking a contribution in-kind pursuant to this Section.
- (c) Upon certification by the Chairperson, monies equal to such agreed upon cost estimate between the applicant, DOT and the Governing Group shall be deposited into an escrow account or similar fund established by the Governing Group from the #Public Realm Improvement Fund# ("the Improvement Fund").
- (d) No temporary certificate of occupancy shall be granted by the Department of Buildings for the portion of the #building# utilizing transferred #floor area# pursuant to Section 81-642 until the Chairperson of the City Planning Commission, acting in consultation with the DOT and the Governing Group, has certified that the improvements are substantially complete and usable by the public. No permanent certificate of occupancy shall be granted by the Department of Buildings until the improvements have finally been completed in accordance with the approved plans and such final completion has been approved by the Chairperson, the DOT and the Governing Group.
- (e) Upon completion of the sidewalk improvement, the monies secured in the escrow account or other similar fund established by the Governing Group shall be released to the applicant.
- (f) In the event that an applicant utilizing the provisions of this Section has not completed the sidewalk improvements within five years of obtaining a new building permit from the Department of Buildings, the Governing Group shall release the monies in the escrow account or other similar fund back to the Improvement Fund.

Appendix A Midtown District Plan Maps


Map 1: Special Midtown District and Subdistricts

[REPLACE EXISTING MAP WITH THIS]



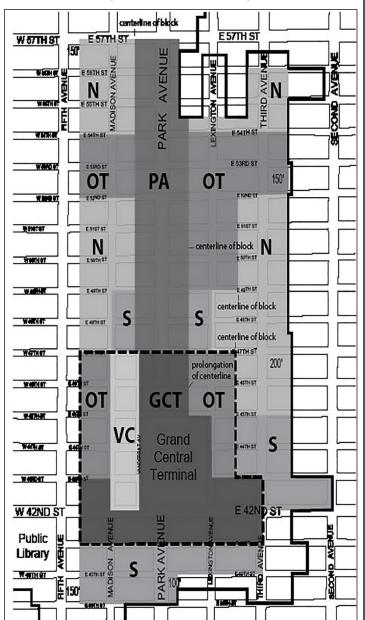
MIDTOWN DISTRICT PLAN

MAP 1 - Special Midtown District and Subdistricts




Map 4: East Midtown Subdistrict and Subareas

[NEW MAP TO BE ADDED]



MIDTOWN DISTRICT PLAN

MAP 4 - East Midtown Subdistrict and Subareas



Appendix B

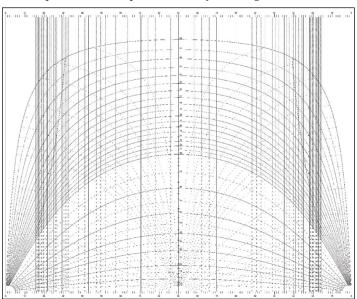
Daylight Evaluation Charts

[MOVE EXISTING DAYLIGHT EVALUATION CHARTS INTO APPENDIX B] $\label{eq:move_exp} % \begin{subarray}{ll} \end{subarray} % \begin{subarray}{ll} \en$

Chart 4. Daylight Evaluation Diagram – Park Avenue

[NEW CHART]

(A full size, 30" by 36", copy of this chart is available for purchase and inspection at the Department of City Planning's Bookstore.)



Daylight Evaluation Diagram, Park Avenue

* * *

NOTICE

On Wednesday, April 26, 2017, at 10:00 A.M., in Spector Hall, at the Department of City Planning located at 22 Reade Street, New York, NY 10007, a Public Hearing is being held by the City Planning Commission in conjunction with the above ULURP hearing to receive comments related to a Draft Environmental Impact Statement (DEIS) concerning an application by the New York City Department of City Planning (DCP). DCP proposes zoning text and zoning map amendments (collectively, the "Proposed Action") within the East Midtown neighborhood of Manhattan Community Districts 5 and 6. The rezoning area is generally bounded by East 57th Street to the north, East 39th Street to the south, a line generally between 150 and 200 feet easterly of Third Avenue and a line 250 feet westerly of Madison Avenue. Known as the Greater East Midtown Rezoning project, the Proposed Action includes a zoning text amendment to establish the East Midtown Subdistrict within an approximately 78-block area of the Special Midtown District. The proposed Subdistrict would supersede the existing Grand Central Subdistrict, and would allow for increased floor area ratios (FARs) between 18.0 and 27.0. The text amendment would also create four new special permits (ZR Sections 81-621, 81-644, 81-645, and 81-685) and one new authorization (ZR Section 81-684) within the Subdistrict. Under the proposed rezoning, an existing C5-2 district (bounded by East 43rd Street to the north, East 42nd Street to the south, Second Avenue to the east, and a line 200 feet easterly of Third Avenue to the west) would be replaced by a C5-3 district, and would be included in the proposed East Midtown Subdistrict. The Special Midtown District would be extended to encompass the proposed C5-3 district. The Proposed Action is intended to reinforce the area's standing as a premiere Central Business District, support the preservation of landmarked buildings, and provide for public realm improvements. The public hearing will also consider a modification to the zoning text amendment (ULURP No. N 170186 (A) ZRM). Written comments on the DEIS are requested and would be received and considered by the Lead Agency until Monday, May 8, 2017.

This hearing is being held pursuant to the State Environmental Quality Review Act (SEQRA) and City Environmental Quality Review (CEQR), CEQR No. 17DCP001M.

YVETTE V. GRUEL, Calendar Officer City Planning Commission 120 Broadway, 31st Floor, New York, NY 10271 Telephone (212) 720-3370



COMMUNITY BOARDS

■ PUBLIC HEARINGS

NOTICE IS HEREBY GIVEN that the following matters have been scheduled for public hearing by Community Board:

BOROLIGH OF BROOKLYN

COMMUNITY BOARD NO. 02 - Wednesday, April 19, 2017, 6:00 P.M., NYU Tandon School of Engineering, Room LC400, Dibner Building, 5 MetroTech Center, Brooklyn, NY.

BSA# 2017-36-BZ

55 Prospect Street, Brooklyn, NY

IN THE MATTER OF an application filed at the Board of Standards and Appeals on behalf of Shadowbox Dumbo LLC, doing business as Shadowbox, for a special permit to allow the operation of a physical culture establishment in a portion of the first floor of the building, located at 55 Prospect Street (Block 63, Lot 1), at the north side of Prospect Street, between Adams and Pearl Streets, in the Borough of Brooklyn.

#C170029 ZMK and N170030 ZRK

50 Nevins Street Rezoning

IN THE MATTER OF applications submitted by Institute for Community Living, pursuant to Sections 197-c and 201 of the New York City Charter for an amendment of the Zoning Map, Section No. 16c, by changing from a C6-1 District to a C6-4 District property, bounded by Schermerhorn Street, Nevins Street, a line midway between Schermerhorn Street and State Street, and a line 100 feet northwesterly of Nevins Street (Block 172, Lot 37), Borough of Brooklyn, Community District 2, and for the amendment of the Zoning Resolution, Appendix F, designating portions of the Special Downtown Brooklyn District in the R6B and C6-4 (R10 equivalent) districts, (Block 172, Lot 37), as a Mandatory Inclusionary Housing Designated Area.

a13-19

NOTICE IS HEREBY GIVEN that the following matters have been scheduled for public hearing by Community Board:

BOROUGH OF BROOKLYN

COMMUNITY BOARD NO. 02 - Thursday, April 20, 2017, 6:00 P.M., Long Island University, Metcalfe Hall, Jonas Board Room, Flatbush and DeKalb Avenues, Brooklyn, NY.

Department of Consumer Affairs Application #2461-2017-ASWC

515 Atlantic Avenue, Brooklyn, NY IN THE MATTER OF an application by Atlantic J LLC, doing business as Jane, for review pursuant to Section 20-226(b) of the New York City Administrative Code, to operate an unenclosed sidewalk café with 11 tables and 25 seats, at 515 Atlantic Avenue, between Third and Fourth Avenues, in the Borough of Brooklyn.

IN THE MATTER OF an application by Boqueria Brooklyn LLC, doing business as Boqueria, for review pursuant to Section 20-226(b) of the New York City Administrative Code, to operate an unenclosed sidewalk café with 19 tables and 38 seats, at 590 Fulton Street, beginning at the shared entrance near Rockwell Place and extending easterly for 46'-10" towards Ashland Place, in the Borough of Brooklyn.

Department of Consumer Affairs application #4510-2017-ASWC

211 DeKalb Avenue, Brooklyn, NY
IN THE MATTER OF an application by Aurora FB, Inc., for review pursuant to Section 20-226(b) of the New York City Administrative Code, to operate an unenclosed sidewalk café with 20 tables and 40 seats, at 211 DeKalb Avenue, on the northeast corner of DeKalb Avenue and Adelphi Street, in the Borough of Brooklyn.

a14-20

NOTICE IS HEREBY GIVEN that the following matters have been scheduled for public hearing by Community Board:

BOROUGH OF MANHATTAN

COMMUNITY BOARD NO. 11 - Tuesday, April 18, 2017, 6:30 P.M., National Black Theatre, 2031 Fifth Avenue, New York City, NY.

#C170269 PCM

DSNY District 11 Garage

IN THE MATTER OF an application submitted by Department of Sanitation, the Department of Housing Preservation and Development, and Department of Citywide Administrative Services, pursuant to Section 197-c of the New York City Charter, for the site selection acquisition of property, located at 207/217 East 127th Street (Block 1792, Lots 5 and part of 28), to facilitate the relocation of Department

of Sanitation, Manhattan 11 District Garage, and Lot Cleaning Unit Headquarters, Borough of Manhattan, Community District 11

a12-18

NOTICE IS HEREBY GIVEN that the following matters have been scheduled for public hearing by Community Board:

BOROUGH OF BROOKLYN

COMMUNITY BOARD NO. 09 - Wednesday April 19, 2017, 7:00 P.M., Ebbets Field M.S. 352, 46 McKeever Place, Brooklyn, NY.

Franklin Avenue Rezoning

IN THE MATTER OF an application submitted by Cornell Realty Management LLC, pursuant to Sections 197-c and 201 of the New York City Charter for an amendment of the Zoning Map, Section No. 16d: eliminating from an existing R6A District a C1-3 District, bounded by a line midway between Carroll Street and President Street, Franklin Avenue, Carroll Street, and a line 100 feet northwesterly of Franklin Avenue; changing from an R6A district to an R8X district, property bounded by a line midway between Carroll Street and President Street, Franklin Avenue, Carroll Street, and a line 300 feet northwesterly of Franklin Avenue; and Crown Street, Franklin Avenue, Montgomery Street, and line 300 feet northwesterly of Franklin Avenue.

Maple Street Open Space and Garden
IN THE MATTER OF an application submitted by the Department of
Parks and Recreation (DPR), and the co-applicant, the Department of
Citywide Administrative Services (DCAS), Project ID P2017K0164
involves the site selection and acquisition by the City of the vacant
parcel, located at 237 Maple Street, Brooklyn (Block 5030, Lot 72), a
midblock lot which site between Rogers Avenue and Nostrand Avenue midblock lot which sits between Rogers Avenue and Nostrand Avenue, which was converted into a passive open and community garden by residents living in the neighborhood. The acquisition and site selection actions will facilitate the continued use by the Department of Parks and Recreation for passive open space and community garden use.

a13-19

BOARD OF EDUCATION RETIREMENT SYSTEM

■ MEETING

The Board of Trustees, of the Board of Education Retirement System, of the City of New York, will be meeting at 5:00 P.M., on April 19, 2017, at Long Island City High School (14-30 Broadway, Queens, NY 11106).

Accessibility questions: Leslie Kearns, (718) 935-4500, lkearns2@bers. nyc.gov, by: Wednesday, April 19, 2017, 1:00 P.M.



a10-19

HOUSING AUTHORITY

■ MEETING

The next Board Meeting of the New York City Housing Authority is scheduled for Wednesday, April 26, 2017, at 10:00 A.M., in the Board Room on the 12th Floor of 250 Broadway, New York, NY (unless otherwise noted). Copies of the Calendar are available on NYCHA's website, or can be picked up at the Office of the Corporate Secretary, at 250 Broadway, $12^{\rm th}$ Floor, New York, NY, no earlier than 24 hours before the upcoming Board Meeting. Copies of the Minutes are also available on NYCHA's website, or can be picked up at the Office of the Corporate Secretary, no earlier than 3:00 P.M., on the Thursday after the Board Meeting.

Any changes to the schedule will be posted here and on NYCHA's website at http://www1.nyc.gov/site/nycha/about/board-calendar.page to the extent practicable at a reasonable time before the meeting.

The meeting is open to the public. Pre-Registration at least 45 minutes before the scheduled Board Meeting is required by all speakers. Comments are limited to the items on the Calendar. Speaking time will be limited to three minutes. The public comment period will conclude upon all speakers being heard, or at the expiration of 30 minutes allotted by law for public comment, whichever occurs first.

Any person requiring a reasonable accommodation in order to participate in the Board Meeting, should contact the Office of the Corporate Secretary by phone at (212) 306-6088, or by email at corporate.secretary@nycha.nyc.gov, no later than five business days before the Board Meeting.

For additional information, please visit NYCHA's website, or contact

Accessibility questions: Office of the Corporate Secretary by phone, at (212) 306-6088 or by email at corporate secretary@nycha.nyc.gov, by: Wednesday, April 19, 2017, 5:00 P.M.



a12-26

LANDMARKS PRESERVATION COMMISSION

■ PUBLIC HEARINGS

NOTICE IS HEREBY GIVEN that pursuant to the provisions of Title 25, Chapter 3 of the Administrative Code of the City of New York (Sections 25-303, 25-307, 25-308, 25-309, 25-313, 25-318, 25-320) on Tuesday, April 25, 2017, a public hearing will be held at 1 Centre Street, 9th Floor, Borough of Manhattan, with respect to the following properties and then followed by a public meeting. The final order and estimated times for each application will be posted on the Landmarks Preservation Commission website the Friday before the hearing. Any person requiring reasonable accommodation in order to participate in the hearing or attend the meeting, should contact the Landmarks Commission no later than five (5) business days before the hearing or

120 Warwick Avenue - Douglaston Historic District LPC-18-6649 - Block 8026 - Lot 25 - Zoning: R1-2 CERTIFICATE OF APPROPRIATENESS

An English Cottage style house designed by Froehlich and Quackenbush, Inc. and built in 1925. Application is to construct an addition.

230 Grosvenor Street - Douglaston Historic District LPC-19-8265 - Block 8033 - Lot 44 - Zoning: R1-2 CERTIFICATE OF APPROPRIATENESS

A Tudor Revival style house designed by Walter I. Halliday and built in 1927. Application is to modify window and door openings and replace

141 Clinton Street - Brooklyn Heights Historic District LPC-19-8047 -Block 268 - Lot 23- Zoning: R6 CERTIFICATE OF APPROPRIATENESS

An Anglo-Italianate style rowhouse built c. 1853. Application is to construct rooftop mechanical enclosures and privacy fences, and install solar panel arrays.

276 Hicks Street - Brooklyn Heights Historic District LPC-19-7411 - Block 260 - Lot 37 - Zoning: R6 CERTIFICATE OF APPROPRIATENESS

A carriage house built in 1903. Application is to construct rooftop and rear yard additions, and replace a door.

435 Clinton Avenue - Clinton Hill Historic District LPC-19-7611 - Block 1961 - Lot 13 - Zoning: R6B CERTIFICATE OF APPROPRIATENESS

A house built c. 1870 and subsequently altered. Application is to construct a rear addition.

281 Cumberland Street - Fort Greene Historic District LPC-18-7617 - Block 2119 - Lot 21 - Zoning: R6B CERTIFICATE OF APPROPRIATENESS An Italianate style rowhouse built c. 1853-1855. Application is to excavate an areaway, install rooftop HVAC equipment, and excavate

and construct a rear yard addition.

116 Lafayette Avenue - Fort Greene Historic District LPC-19-7155 - Block 2118 - Lot 23 - Zoning: R6B CERTIFICATE OF APPROPRIATENESS

An Italianate style rowhouse designed by Robert White and built in 1860. Application is to demolish a dormer window, and install a mansard roof.

4 Verandah Place - Cobble Hill Historic District LPC-19-2487 - Block 301 - Lot 7502 - Zoning: R6 CERTIFICATE OF APPROPRIATENESS

A brick house built c. 1841-47. Application is to construct a rooftop addition.

235 Lincoln Place - Park Slope Historic District LPC-19-7046 - Block 1059 - Lot 50 - Zoning: R7B CERTIFICATE OF APPROPRIATENESS

A Neo-Federal style apartment building designed by Charles Kreymborg and built in 1937. Application is to replace windows.

55 7th Avenue - Park Slope Historic District LPC-18-1560 - Block 1059 - Lot 2 - Zoning: R6A CERTIFICATE OF APPROPRIATENESS

A Second Empire style rowhouse built in 1871-72. Application is to construct a rooftop addition.

92 Park Place - Park Slope Historic District LPC-19-1484 - Block 942 - Lot 12 - Zoning: R6B

CERTIFICATE OF APPROPRIATENESS

A Neo-Grec style rowhouse built in 1881. Application is to construct a rear yard addition.

119 Prospect Place - Prospect Heights Historic District LPC-19-4580 - Block 1150 - Lot 61 - Zoning: R6B, R7A CERTIFICATE OF APPROPRIATENESS

A Neo-Grec style rowhouse designed by Thomas K. Schermerhorn and built c. 1884. Application is to construct a rooftop addition.

80 Maple Street - Prospect Lefferts Gardens Historic District LPC-19-8602 - Block 5031 - Lot 40 - Zoning: R2 CERTIFICATE OF APPROPRIATENESS

A house with Georgian and Spanish Mission Revival style details, designed by Bly & Hamann built in 1924. Application is to install new windows, alter an entrance and step and install a through-the -wall

248 West 71st Street - West End - Collegiate Historic District

LPC-19-6039 - Block 1162 - Lot 54 - Zoning: - 8C CERTIFICATE OF APPROPRIATENESS

A Renaissance Revival style rowhouse with alterations designed by Thom & Wilson and built in 1892. Application is to modify the front façade and areaway and construct rooftop and rear yard additions.

240 Division Avenue - Individual Landmark LPC-19-10185 - Block 2189 - Lot 1 - Zoning: R6 BINDING REPORT

Beaux-Arts style library building designed by Richard A. Walker and built in 1903-05. Application is to install signage.

380 Washington Avenue - Clinton Hill Historic District LPC-19-10188 - Block 1945 - Lot 36 - Zoning: R6B BINDING REPORT

A library building designed by Bonsignore, Brignati, Goldstein & Mazzotta, and built in 1974. Application is to install signage.

361 Lewis Avenue - Bedford-Stuyvesant/Expanded Stuyvesant **Heights Historic District**

LPC-19-10186 - Block 1665 - Lot 1 - Zoning: R6B BINDING REPORT

A Beaux Arts style library building designed by Richard A. Walker of Walker & Morris and built in 1907. Application is to install signage.

790 Bushwick Avenue - Individual Landmark LPC-19-10183 - Block 3241 - Lot 18 - Zoning: R6 BINDING REPORT

A Classical Revival style library building designed by William B. Tubby, and built in 1904-05. Application is to install signage.

431 6th Avenue - Individual Landmark LPC-19-10187 - Block 1006 - Lot 1 Zoning: R6B BINDING REPORT

A Classical style library building designed by Raymond F. Almirall and built in 1906. Application is to install signage.

10 Grand Army Plaza - Individual Landmark LPC-19-10189 - Block 1183 - Lot 2 - Zoning: R6 BINDING REPORT

A Modern Classical style library building with Art Deco detailing designed by Alfred Morton Githens and Francis Keally and built in 1935-41. Application is to install signage.

581 Mother Gaston Boulevard - Individual Landmark LPC-19-10184 - Block 3794 - Lot 18 - Zoning: R6 BINDING REPORT

A Jacobean Revival style library building designed by William B. Tubby and built in 1913-14. Application is to install signage.

895 Madison Avenue - Upper East Side Historic District LPC-19-8480 - Block 1387 - Lot 21 - Zoning: C5-1 CERTIFICATE OF APPROPRIATENESS

A Neo-Renaissance style apartment building designed by W.L. Rouseand L.A. Goldstone and built in 1916. Application is to legalize the installation of awnings and planters without Landmarks Preservation Commission permit(s).

10 East 63rd Street - Upper East Side Historic District LPC-19-8625 - Block 1377 - Lot 64 Zoning: R8B CERTIFICATE OF APPROPRIATENESS

A residence originally built by James E. Ware in 1878-79 and redesigned in the Neo-Classical style by A. Wallace McCrea in 1922. Application is to excavate the rear yard.

1 West 53rd Street - Individual Landmark LPC-19-6869 - Block 1269 - Lot 30 - Zoning: C5-3 CERTIFICATE OF APPROPRIATENESS

A Neo-Gothic style church building designed by Cram, Goodhue & Ferguson and built between 1906-1913. Application is to install signage.

301 Park Avenue - Individual and Interior Landmark LPC-19-09644 - Block 1304 - Lot 7501 - Zoning: C5-3 CERTIFICATE OF APPROPRIATENESS

An Art Deco style hotel skyscraper designed by Schultze & Weaver and built in 1931. Application is to alter portions of the designated interior

301 Park Avenue - Individual and Interior Landmark LPC-19-09647 - Block 1304 - Lot 7501 - Zoning: C5-3 CERTIFICATE OF APPROPRIATENESS

An Art Deco style hotel skyscraper designed by Schultze & Weaver and built in 1931. Application is to alter the facades, create window and door openings, construct rooftop additions, and install marquees and storefronts.

a12-25

OFFICE OF MANAGEMENT AND BUDGET

■ PUBLIC HEARINGS

TO RESIDENTS, BUSINESS OWNERS, GROUPS, COMMUNITY BOARDS AND AGENCIES:

New York City has completed a proposed amendment to its plan for the \$4.214 billion in Federal disaster aid from the Department of Housing and Urban Development (HUD) to help with recovery from Hurricane Sandy.

Overview

The City of New York ("City" or "NYC") is the recipient of \$4.214 billion of Community Development Block Grant - Disaster Recovery (CDBG-DR) funding from the U.S. Department of Housing and Urban Development (HUD) to assist in disaster recovery and rebuilding efforts resulting from Hurricane Sandy. The City's approved CDBG-DR Action Plan details how the City plans to spend the grant on eligible Hurricane Sandy disaster recovery and rebuilding activities.

Any change greater than \$1 million in funding committed to a certain program, the addition or deletion of any program, or change in eligibility criteria or designated beneficiaries of a program constitutes a substantial amendment and such amendment will be available for review by the public and approval by HUD.

The comment period on the proposed CDBG-DR Action Plan Amendment 14 is open. Comments must be received no later than May 14, 2017, at 11:59 P.M. (EST). The proposed CDBG-DR Action Amendment 14 and the public commenting forms are available at http://www.nyc.gov/cdbg. Individuals will be able to read the amendment and the currently approved Action Plan and comment on the amendment in English, Spanish, Russian and Chinese (simplified). The online materials will also be accessible for the visually impaired. Written comments may also be directed by mail to Calvin Johnson, Assistant Director, CDBG-DR, NYC Office of Management and Budget, 255 Greenwich Street, 8th Floor, New York, NY 10007. Public comments may be given in person at the hearing listed below.

The schedule of upcoming public hearings for proposed Amendment 14 is listed below. Hearings are subject to change. Please call 311 or 212-NEW-YORK (212-639-9675) from outside New York City or check http://www.nyc.gov/cdbg for the most updated information.

Thursday, April 27, 2016, at 7:00 P.M. - 8:30 P.M.

Hunts Point Recreation Center 765 Manida Street, Bronx, NY 10474

Paper copies of the Action Plan Amendment 14, including in large print format (18pt. Font size), are available at the following address in both English and the languages listed above:

New York City Office of Management and Budget 255 Greenwich Street, 8th Floor Reception Area New York, NY 10007

At the end of the comment period, all comments shall be reviewed and a City response will be incorporated into the City's Responses to Public Comments document. A summary of the comments and the City's responses will be submitted to HUD for approval in the final CDBG-DR Action Plan Amendment 14. The revised Action Plan Amendment 14 including the public comments and responses will be posted on the City's CDBG-DR website at http://www.nyc.gov/cdbg.

City of New York: Bill de Blasio, Mayor

Dean Fuleihan, Budget Director, NYC

Office of Management and Budget

April 14, 2017 Date:

BOARD OF STANDARDS AND APPEALS

■ PUBLIC HEARINGS

MAY 16, 2017, 10:00 A.M.

NOTICE IS HEREBY GIVEN of a public hearing, Tuesday morning, May 16, 2017, 10:00 A.M., in Spector Hall, 22 Reade Street, New York, NY 10007, on the following matters:

SPECIAL ORDER CALENDAR

183-85-BZ

APPLICANT - Eric Palatnik, P.C., for 206 20th Street LLC, owner. SUBJECT - Application September 27, 2016 - Extension of Term of a previously approved Variance (§72-21) for the operation of a (UG 16) open storage yard for building materials and accessory parking for four cars with an accessory office and showroom building, which expires on November 18, 2016. R6B zoning district. PREMISES AFFECTED – 206/8 20th Street, Block 640, Lot 21, Borough

of Brooklyn.

COMMUNITY BOARD #7BK

1-95-BZ

APPLICANT - Law Office of Fredrick A. Becker, for 117 Seventh Avenue South Properties, LLP, owner TSI Sheridan, LLC dba New York Sports Club, lessee.

SUBJECT - Application February 25, 2016 - Extension of Term for a previously granted special permit (§73-36) for a physical culture establishment (New York Sports Club) which expired on June 13, 2015; Waiver of the Rules. C4-5 zoning district.
PREMISES AFFECTED - 117 Seventh Avenue South, Block 610, Lot

16, Borough of Manhattan.

COMMUNITY BOARD #2M

APPLICANT - Law Office of Fredrick A. Becker, for The Rupert Yorkville Towers Condominium, owner; TSI East 91st Street LLC dba New York Sports Club, lessee.

SUBJECT - Application August 18, 2016 - Extension of Term for a Sobbect - Application August 16, 2016 - Extension of Term for a special permit (§73-36) permitting the operation of a Physical Culture Establishment (*New York Sports Club*) which expired on January 28, 2016; Waiver of the Rules. C2-8 zoning district.

PREMISES AFFECTED - 1635 Third Avenue, Block 1537, Lot 7501,

Borough of Manhattan. COMMUNITY BOARD #8M

MAY 16, 2017, 1:00 P.M.

NOTICE IS HEREBY GIVEN of a public hearing, Tuesday afternoon, May 16, 2017, 1:00 P.M., in Spector Hall, 22 Reade Street, New York, NY 10007, on the following matters:

ZONING CALENDAR

2016-4131-BZ

APPLICANT - Rothkrug Rothkrug & Spector LLP, for Ateret Torah Center, owner.

SUBJECT - Application March 7, 2016 - Special Permit (§73-19) to permit the construction of a school (UG 3) (Yeshiva Ateret Torah) contrary to use regulation on a portion of the lot and a Variance (\$72-21) to permit waivers for height and setback, front yard, street wall height, ridge line and absence of off-street loading facilities. C8-2 and R5 (OP) zoning district.

PREMISES AFFECTED - 901 Quentin Road, Block 6641, Block 38,

Borough of Brooklyn.
COMMUNITY BOARD #15BK

2016-4184-BZ

APPLICANT - Rothkrug Rothkrug & Spector LLP, for MB-REEC Houston Property Owner LLC, owner; Equinox 196 Orchard Street, Inc. lessee

SUBJECT - Application May 11, 2016 - Special Permit (§73-36) to permit a physical culture establishment (*Equinox*) within a new mixed-use building. C6-2A/C4-4A zoning district.

PREMISES AFFECTED - 194 Orchard Street, Block 412, Lot 12,

Borough of Manhattan.
COMMUNITY BOARD #3M

2016-4185-BZ

APPLICANT - Rothkrug Rothkrug & Spector LLP, for 108-18 LLC, owner; Blink 108-14 Roosevelt, Inc., lessee.
SUBJECT - Application May 11, 2016 - Special Permit (§73-36) to

permit a physical culture establishment (*Blink*) within a new commercial building. C2-4/R6B zoning district.

PREMISES AFFECTED - 108-18 Roosevelt Avenue, Block 1996, Lot

11, Borough of Queens. **COMMUNITY BOARD #4Q**

APPLICANT - Jay Goldstein, Esq., for JSM Associates LLC, owner; a14-19 Flywheel Sports Inc., lessee.

SUBJECT - Application August 3, 2016 - Special Permit (§73-36) to permit the legalization of the operation of a physical culture establishment (Flywheel) located within a portion of the cellar of an existing building. C6-3 zoning district. PREMISES AFFECTED - 51 Astor Place, Block 554, Lot 35, Borough of

Manhattan.

COMMUNITY BOARD #3M

2016-4250-BZ

APPLICANT - Transform Fitness Inc., for 133 East 58th Street, LLC,

SUBJECT - Application September 9, 2016 - Special Permit (§73-36) to permit the operation of a physical culture establishment (*Transform* Fitness) an existing building. C5-2) zoning district. PREMISES AFFECTED - 133 East 58th Street, Block 1313, Lot 14,

Borough of Manhattan.

COMMUNITY BOARD #5M

2016-4254-BZ
APPLICANT - Mango & Lacoviello, LLP, for Central Harlem Plaza Commercial Unit, LLC, owner; Infitme LLC, lessee.

SUBJECT - Application September 15, 2016 - Special Permit (§73-36) to permit the legalization of a physical culture establishment (I Love Kickboxing) on a portion of the first floor of an existing building. C4-5X zoning district. PREMISES AFFECTED - 120 Lenox Avenue a/k/a 47 West 116^{th} Street,

Block 1600, Lot 7501, Borough of Manhattan.

COMMUNITY BOARD #10M

Margery Perlmutter, Chair/Commissioner

Accessibility questions: Mireille Milfort, (212) 386-0078, mmilfort@bsa. nyc.gov, by: Friday, May 12, 2017, 4:00 P.M.



a14-17

ADDED CASE MAY 2, 2017, 1:00 P.M.

NOTICE IS HEREBY GIVEN of a public hearing, Tuesday afternoon, May 2, 2017, 1:00 P.M., in Spector Hall, 22 Reade Street, New York, NY 10007, on the following matters:

ZONING CALENDAR

APPLICANT - Sheldon Lobel, P.C., for CA Plaza, LLC, owner. SUBJECT - Application March 10, 2017 - Special Permit (§73-66) to permit the construction of a new building in excess of the height limits established under ZR 61-20. C4-2 & C4-3 zoning district. Waiver of Section §1-05.3 of the Rules of Practice and Procedure to allow filing of a Department of Buildings Objection form more than 30 days after the final determination by the Commissioner of Buildings.
PREMISES AFFECTED - 36-18 Main Street, Block 4971, Lot 15, Borough of Queens

COMMUNITY BOARD #7Q

Margery Perlmutter, Chair/Commissioner

Accessibility questions: Mireille Milfort, (212) 386-0078, mmilfort@bsa. nyc.gov, by: Monday, May 1, 2017, 4:00 P.M.



a14-17

TRANSPORTATION

■ PUBLIC HEARINGS

NOTICE IS HEREBY GIVEN, pursuant to law, that the following proposed revocable consents, have been scheduled for a public hearing by the New York City Department of Transportation. The hearing will be held, at 55 Water Street, 9th Floor, Room 945, commencing at 2:00 P.M., on Wednesday, May 3, 2017. Interested parties can obtain copies of proposed agreements or request sign-language interpreters (with at least seven days prior notice), at 55 Water Street, $9^{\rm th}$ Floor South West, New York, NY 10041, or by calling (212) 839-6550.

IN THE MATTER OF a proposed revocable consent authorizing 7 Sutton Square LLC, to continue to maintain and use a fenced-in area on the north sidewalk of Sutton Square, west of Riverview Terrace, in the Borough of Manhattan. The proposed revocable consent is for a term of ten years from July 1, 2017 to June 30, 2027 and provides among other terms and conditions for compensation payable to the City according to the following schedule: **R.P. #1611**

For the period July 1, 2017 to June 30, 2027 - \$1,899/per annum

the maintenance of a security deposit in the sum of \$10,000 and the insurance shall be in the amount of Two Million Dollars (\$2,000,000) per occurrence, and Two Million Dollars (\$2,000,000) aggregate.

#2 IN THE MATTER OF a proposed revocable consent authorizing Boro Land Surveying, PC, to continue to maintain and use a flagpole on the east sidewalk of Court Street, between Union and President Streets, in the Borough of Brooklyn. The proposed revocable consent is for a term of ten years from July 1, 2017 to June 30, 2027 and provides among other terms and conditions for compensation payable to the City according to the following schedule: R.P. #1614

For the period July 1, 2017 to June 30, 2027 - \$0.00/per annum

the maintenance of a security deposit in the sum of \$2,000 and the insurance shall be in the amount of Two Million Dollars (\$2,000,000)per occurrence, and Two Million Dollars (\$2,000,000) aggregate.

IN THE MATTER OF a proposed revocable consent authorizing Intellifiber Networks LLC, to continue to maintain and use telecommunications fiber optic cables in the existing conduits of Consolidated Edison company of New York, Inc., in the Boroughs of the Bronx and Manhattan. The proposed revocable consent is for a term of ten years from July 1, 2016 to June 30, 2026 and provides among other terms and conditions for compensation payable to the City according to the following schedule: R.P. # 1870

```
For the period July 1, 2016 to June 30, 2017 - $354,730 For the period July 1, 2017 to June 30, 2018 - $362,676 For the period July 1, 2018 to June 30, 2019 - $370,622 For the period July 1, 2019 to June 30, 2020 - $378,568 For the period July 1, 2020 to June 30, 2021 - $386,516 For the period July 1, 2021 to June 30, 2022 - $394,460 For the period July 1, 2022 to June 30, 2022 - $394,460 For the period July 1, 2022 to June 30, 2023 - $402,406 For the period July 1, 2023 to June 30, 2024 - $410,352 For the period July 1, 2024 to June 30, 2025 - $418,298 For the period July 1, 2025 to June 30, 2026 - $426,244
```

the maintenance of a security deposit in the sum of \$50,000 and the insurance shall be the amount of Two Million Dollars (\$2,000,000) per occurrence, and Two Million Dollars (\$2,000,000) aggregate.

IN THE MATTER OF a proposed revocable consent authorizing Sage 12 Holding Ltd., to construct, maintain and use a fenced-in areas and steps on the south sidewalk of East 68th Street, east of Madison Avenue, in the Borough of Manhattan. The proposed revocable consent is for a term of ten years from Date of Approval by the Mayor and provides among other terms and conditions for compensation payable to the City according to the following schedule: **R.P. #2386**

From the Approval Date to the Expiration Date - \$25/per annum

the maintenance of a security deposit in the sum of \$4,500 and the insurance shall be the amount of Two Million Dollars (\$2,000,000) per occurrence, and Two Million Dollars (\$2,000,000) aggregate.

#5 IN THE MATTER OF a proposed revocable consent authorizing Staten Island University Hospital, to continue to maintain and use a conduit under and across Seguine Avenue, north of Melville Street, in the Borough of Staten Island. The proposed revocable consent is for a term of ten years from July 1, 2017 to June 30, 2026 and provides among other terms and conditions for compensation payable to the City according to the following schedule: **R.P. #531**

```
For the period July 1, 2016 to June 30, 2017 - $2,450 For the period July 1, 2017 to June 30, 2018 - $2,505 For the period July 1, 2018 to June 30, 2019 - $2,560 For the period July 1, 2019 to June 30, 2020 - $2,615
For the period July 1, 2020 to June 30, 2021 - $2,670 For the period July 1, 2021 to June 30, 2022 - $2,725 For the period July 1, 2022 to June 30, 2023 - $2,780
For the period July 1, 2023 to June 30, 2024 - $2,835
For the period July 1, 2024 to June 30, 2025 - $2,890
 For the period July 1, 2025 to June 30, 2026 - $2,945
```

the maintenance of a security deposit in the sum of \$3,000 and the insurance shall be the amount of Two Million Dollars (\$2,000,000) per occurrence, and Two Million Dollars (\$2,000,000) aggregate.

#6 IN THE MATTER OF a proposed revocable consent authorizing The Trustees of Columbia University in the City of New York, to install, maintain and use planters on the north sidewalk of West 167th Street, west of Audubon Avenue, on the west sidewalk of Audubon Avenue, between West 167th and 168th Streets, and on the south sidewalk of West 168th Street, west of Audubon Avenue, in the Borough of Manhattan. The proposed revocable consent is for a term of ten years from Date of Approval by the Mayor and provides among other terms and conditions for compensation payable to the City according to the following schedule: **R.P. #2380**

From the Approval Date to the Expiration Date - \$324/per annum

the maintenance of a security deposit in the sum of \$2,000 and the insurance shall be the amount of One Million Dollars (\$1,000,000) per occurrence, and Two Million Dollars (\$2,000,000) aggregate.

#7 IN THE MATTER OF a proposed revocable consent authorizing Yong Im and Young Im, to maintain and use existing retaining wall, together with stair and fence on the top of wall, on the south sidewalk of $43^{\rm rd}$ Avenue, east of $222^{\rm nd}$ Street, in the Borough of Queens. The

proposed revocable consent is for a term of ten years from Date of Approval by the Mayor and provides among other terms and conditions for compensation payable to the City according to the following schedule: **R.P. # 2381**

From the Approval Date by the Mayor to June 30, 2017 - \$10,473/annum

For the period July 1, 2017 to June 30, 2018 - \$10,708 For the period July 1, 2018 to June 30, 2019 - \$10,943 For the period July 1, 2019 to June 30, 2020 - \$11,178 For the period July 1, 2020 to June 30, 2021 - \$11,413 For the period July 1, 2021 to June 30, 2022 - \$11,648 For the period July 1, 2022 to June 30, 2023 - \$11,883 For the period July 1, 2023 to June 30, 2024 - \$12,118 For the period July 1, 2024 to June 30, 2025 - \$12,353 For the period July 1, 2025 to June 30, 2026 - \$12,588 For the period July 1, 2026 to June 30, 2027 - \$12,823

the maintenance of a security deposit in the sum of \$12,900 and the insurance shall be the amount of Two Million Dollars (\$2,000,000\$) per occurrence, and Two Million Dollars (\$2,000,000) aggregate.

IN THE MATTER OF a proposed revocable consent authorizing 50 HYMC Owner LLC, to construct, maintain and use a pedestrian tunnel under and across west $33^{\rm rd}$ Street, east of Hudson Boulevard, in the Borough of Manhattan. The proposed revocable consent is for a term of ten years from the Approval Date by the Mayor and provides among other terms and conditions for compensation payable to the City according to the following schedule: R.P. #2388

From the Approval Date by the Mayor to June 30, 2017 - \$2,768/annum

For the period July 1, 2017 to June 30, 2018 - \$2,848 For the period July 1, 2018 to June 30, 2019 - \$2,910 For the period July 1, 2019 to June 30, 2020 - \$2,973 For the period July 1, 2020 to June 30, 2021 - \$3,035 For the period July 1, 2021 to June 30, 2022 - \$3,098 For the period July 1, 2022 to June 30, 2023 - \$3,160 For the period July 1, 2023 to June 30, 2024 - \$3,222 For the period July 1, 2024 to June 30, 2024 - \$3,222 For the period July 1, 2024 to June 30, 2025 - \$3,384 For the period July 1, 2025 to June 30, 2026 - \$3,347 For the period July 1, 2026 to June 30, 2027 - \$3,410

the maintenance of a security deposit in the sum of \$160,000 and the insurance shall be the amount of Five Million Dollars (\$5,000,000) per occurrence, and Two Million Dollars (\$2,000,000) aggregate.

a13-m3

PROPERTY DISPOSITION

CITYWIDE ADMINISTRATIVE SERVICES

■ SALE

The City of New York in partnership with PropertyRoom.com posts vehicle and heavy machinery auctions online every week at: https://www.propertyroom.com/s/nyc+fleet

All auctions are open to the public and registration is free.

Vehicles can be viewed in person by appointment at: Kenben Industries Ltd., 1908 Shore Parkway, Brooklyn, NY 11214. Phone: (718) 802-0022

o11-m29

OFFICE OF CITYWIDE PROCUREMENT

■ NOTICE

The Department of Citywide Administrative Services, Office of Citywide Procurement is currently selling surplus assets on the internet. Visit http://www.publicsurplus.com/sms/nycdcas.ny/browse/home

To begin bidding, simply click on 'Register' on the home page.

There are no fees to register. Offerings may include but are not limited to: office supplies/equipment, furniture, building supplies, machine tools, HVAC/plumbing/electrical equipment, lab equipment, marine equipment, and more.

Public access to computer workstations and assistance with placing bids is available at the following locations:

- DCAS Central Storehouse, 66-26 Metropolitan Avenue, Middle Village, NY 11379
- DCAS, Office of Citywide Procurement, 1 Centre Street, 18th Floor, New York, NY 10007

j3-d29

POLICE

■ NOTICE

OWNERS ARE WANTED BY THE PROPERTY CLERK DIVISION OF THE NEW YORK CITY POLICE DEPARTMENT

The following listed property is in the custody of the Property Clerk Division without claimants:

Motor vehicles, boats, bicycles, business machines, cameras, calculating machines, electrical and optical property, furniture, furs, handbags, hardware, jewelry, photographic equipment, radios, robes, sound systems, surgical and musical instruments, tools, wearing apparel, communications equipment, computers, and other miscellaneous articles.

Items are recovered, lost, abandoned property obtained from prisoners, emotionally disturbed, intoxicated and deceased persons; and property obtained from persons incapable of caring for themselves.

Inquiries relating to such property should be made in the Borough concerned, at the following office of the Property Clerk.

- FOR MOTOR VEHICLES (All Boroughs):

 Springfield Gardens Auto Pound, 174-20 North Boundary Road, Queens, NY 11430, (718) 553-9555
 - Erie Basin Auto Pound, 700 Columbia Street, Brooklyn, NY 11231, (718) 246-2030

FOR ALL OTHER PROPERTY

- Manhattan 1 Police Plaza, New York, NY 10038, (646) 610-5906
- Brooklyn 84th Precinct, 301 Gold Street, Brooklyn, NY 11201, (718) 875-6675
- Bronx Property Clerk 215 East 161 Street, Bronx, NY 10451, (718) 590-2806
- Queens Property Clerk 47-07 Pearson Place, Long Island City, ŇY 11101, (718) 433-2678
- Staten Island Property Clerk 1 Edgewater Plaza, Staten Island, NY 10301, (718) 876-8484

j3-d29

PROCUREMENT

"Compete To Win" More Contracts!

Thanks to a new City initiative - "Compete To Win" - the NYC Department of Small Business Services offers a new set of FREE services to help create more opportunities for minority and women-owned businesses to compete, connect and grow their business with the City. With NYC Construction Loan, Technical Assistance, NYC Construction Mentorship, Bond Readiness, and NYC Teaming services, the City will be able to help even more small businesses than before.

• Win More Contracts at nyc.gov/competetowin

"The City of New York is committed to achieving excellence in the design and construction of its capital program, and building on the tradition of innovation in architecture and engineering that has contributed to the City's prestige as a global destination. The contracting opportunities for construction/construction services and construction-related services that appear in the individual agency listings below reflect that commitment to excellence.'

HHS ACCELERATOR

To respond to human services Requests for Proposals (RFPs), in

accordance with Section 3-16 of the Procurement Policy Board Rules of the City of New York ("PPB Rules"), vendors must first complete and submit an electronic prequalification application complete and submit an electronic prequalification application using the City's Health and Human Services (HHS) Accelerator System. The HHS Accelerator System is a web-based system maintained by the City of New York for use by its human services Agencies to manage procurement. The process removes redundancy by capturing information about boards, filings, policies, and general service experience centrally. As a result, specific proposals for funding are more focused on program design scope and budget funding are more focused on program design, scope, and budget.

Important information about the new method

- Prequalification applications are required every three years.
- Documents related to annual corporate filings must be submitted on an annual basis to remain eligible to compete.
- Prequalification applications will be reviewed to validate compliance with corporate filings, organizational capacity, and relevant service experience.
- Approved organizations will be eligible to compete and would submit electronic proposals through the system.

The Client and Community Service Catalog, which lists all Prequalification service categories and the NYC Procurement Roadmap, which lists all RFPs to be managed by HHS Accelerator may be viewed at http://www.nyc.gov/html/hhsaccelerator/html/ roadmap/roadmap.shtml. All current and prospective vendors should frequently review information listed on roadmap to take full advantage of upcoming opportunities for funding.

Participating NYC Agencies

HHS Accelerator, led by the Office of the Mayor, is governed by an Executive Steering Committee of Agency Heads who represent the following NYC Agencies:

Administration for Children's Services (ACS) Department for the Aging (DFTA) Department of Consumer Affairs (DCA)

Department of Corrections (DOC)

Department of Health and Mental Hygiene (DOHMH)

Department of Homeless Services (DHS)

Department of Probation (DOP)

Department of Small Business Services (SBS)

Department of Youth and Community Development (DYCD)

Housing and Preservation Department (HPD)

Human Resources Administration (HRA)

Office of the Criminal Justice Coordinator (CJC)

To sign up for training on the new system, and for additional information about HHS Accelerator, including background materials, user guides and video tutorials, please visit www.nyc.gov/hhsaccelerator

AGING

CONTRACT PROCUREMENT AND SUPPORT SERVICES

■ INTENT TO AWARD

Human Services/Client Services

CITYWIDE HOME SHARING PROGRAM - Negotiated Acquisition - Judgment required in evaluating proposals - PIN# 12517N0002 - Due 4-20-17 at 5:00 P.M.

The New York City Department for the Aging (DFTA) intends to contract with one vendor, the New York Foundation for Senior Citizens (NYF), to continue operation of the Home Sharing Program. The Home Sharing Program is a unique service that matches home providers (hosts) and one or more homeseekers (guests) who together will share the home of the provider. One or more of the individuals matched must be at least 60 years of age; the program also offers assistance to individuals aged 55 or older interested in hosting a developmentally disabled adult. The term of the contract will be three years, expected to commence on July 1, 2017, with the possibility of a three-year renewal. The amount of the contract is \$318,998 annually. This is a Citywide service offered free of charge to program participants.

The Home Sharing Program, a nationally recognized alternative housing model, includes two major benefits for participants: it provides financial relief to the homeowner and the guest through shared housing costs, and it facilitates companionship. Guests also find that the cost of rent (or an arrangement in which household chores are completed in lieu of rent), falls below market rate, making living in the City more affordable. Home sharing also reduces the possibility of social isolation and loneliness that seniors living alone tend to encounter. The arrangement often includes some type of agreement that calls for the guest to participate in household chores (e.g., cleaning, vacuuming, pet care), which allows the older adult to

maintain his/her independence as these become more difficult to accomplish without assistance.

Matching home owners and home seekers is a complex, multi-faceted process that requires knowledge, expertise and attention to detail in order to minimize risk and maximize satisfaction. Over the past 20 years, NYF has developed a carefully structured process for screening the host, the guest, and the living environment. Program staff screen candidates for compatibility using some 30 lifestyle measures, and they conduct reference checks and in-person/in-home interviews. Once screened, the staff use the data garnered from the assessment to pair potential matches and conduct match meetings prior to moving forward. Once the match is deemed tenable for both, New York Foundation assists the pair in drafting and signing written agreements on the financial and living arrangements. As no two matches are alike, agreements are highly customized to meet the needs of all the parties involved. Staff are able to use knowledge gained from past agreements (e.g., considerations as to sleep/wake habits) to assist with the agreements of the newly matched pair. Agreements often cover such areas as house rules, payment arrangements, expectations, and maintenance of the living quarters.

The degree of expertise held by the New York Foundation for Senior Citizens is unprecedented in the City. While home sharing is nationally and internationally recognized as a viable affordable housing option that also has social benefits for its participants, NYF is the only organization offering this service Citywide and at no cost to the participants. Over the years, NYF has demonstrated the capability to find, screen, match and provide ongoing support to individuals interested in the Home Sharing Program; it has come to be a trusted source for this unique service.

New York Foundation's Home Sharing program, carried out by professional social workers, provides a high degree of confidence that the match will work out financially and socially over the long term. Because seniors can be vulnerable in various ways, the in-person professional nature of the program is essential to the safety and security of the seniors and their homes. It also offers older adults who are not technologically savvy a way to find housemates in a world primarily driven by the internet.

DFTA does not have the in-house resources to implement the Home Sharing Program, which requires a highly specialized organization, one with professionals who understand both the complexity surrounding matching home providers with home seekers, and the nuances involved matching nome providers with nome seekers, and the nuances involus usuch a pairing. Thus, DFTA is seeking to engage an experienced organization with expertise in this area to carry out the program. Given the experience and history of the New York Foundation for Senior Citizens in developing and operating the Citywide Home Sharing Program, DFTA's current plan is to contract with them to continue to operate this program. Before proceeding with this plan, DFTA is interested in learning whether any other organization with DFTA is interested in learning whether any other organization with the necessary capacity, expertise and experience would like to be considered. Major elements that DFTA will take into account in making a final selection include the following:

- A minimum of five years of experience operating a Home Sharing Program that, as described in detail above, matches vulnerable populations with homeseekers;
- A track record in serving vulnerable populations in a social service capacity Citywide;
- A demonstrable method for minimizing risk and maximizing satisfaction throughout the matching and post-match process, for homeowners and homeseekers;
- A track record of successfully matching homeowners and seekers, as evidenced by data/statistics on the matched participants, satisfaction surveys, follow-up interviews, and/or anecdotal success stories from participants who have been living together for over a year;
- · Established networks for outreach to inform the public about the
- Serve as a resource to program staff when they are helping program participants obtain any additional resources they may need; and
- Ability to tap into other resources within its own organization in order to enhance the program and provide quality driven service.

Any organization interested in this project that can demonstrate that it meets the criteria above may express their interest by emailing Erkan Solak, DFTA Agency Chief Contracting Officer, at ESolak@ aging nyc.gov by no later than 5:00 P.M., on April 20, 2017. All qualified organizations will be required to complete a written application that will be due no later than 5:00 P.M., on May 4, 2017. Expressions of interest will be evaluated, but please be aware that submission of an application does not green to green the consideration. application does not guarantee consideration.

Use the following address unless otherwise specified in notice, to secure, examine or submit bid/proposal documents, vendor prequalification and other forms; specifications/blueprints; other information; and for opening and reading of bids at date and time specified above.

Aging, 2 Lafayette Street, Room 400, New York, NY 10007. Erkan Solak (212) 602-4280; Fax: (212) 442-0994; esolak@aging.nyc.gov

a13-19

CITYWIDE ADMINISTRATIVE SERVICES

OFFICE OF CITYWIDE PROCUREMENT

■ SOLICITATION

Goods

EXAMINATION PAPER BOOKLETS - Competitive Sealed Bids - PIN#8571700281 - Due 5-16-17 at 10:30 A.M.

A copy of the bid can be downloaded from the City Record Online at www.nyc.gov/cityrecord. Enrollment is free. Vendor may also request the bid by contacting Vendor Relations via email at dcasdmssbids@dcas.nyc.gov, by telephone at (212) 386-0044.

Use the following address unless otherwise specified in notice, to secure, examine or submit bid/proposal documents, vendor prequalification and other forms; specifications/blueprints; other information; and for opening and reading of bids at date and time specified above.

Citywide Administrative Services, 1 Centre Street, 18th Floor Bid Room, New York, NY 10007. Ereny Hanna (212) 386-0411; ehanna@dcas.nyc.gov

🕶 a17

GRP: ALLISON TRANSMISSION - Competitive Sealed Bids - PIN#8571700273 - Due 5-15-17 at 10:30 A.M.

- GRP: RED DOT HEATERS Competitive Sealed Bids PIN#8571700275 Due 5-15-17 at 10:30 A.M.
- GRP: CUMMINS DIESEL ENGINE Competitive Sealed Bids PIN#8571700283 Due 5-15-17 at 10:30 A.M.

A copy of these bids can be downloaded from the City Record Online site at www.nyc.gov/cityrecord. Enrollment is free. Vendors may also request the bid by contacting Vendor Relations via email at dcasdmssbids@dcas.nyc.gov, by telephone at (212) 386-0044, or by fax at (212) 669-7603.

Use the following address unless otherwise specified in notice, to secure, examine or submit bid/proposal documents, vendor prequalification and other forms; specifications/blueprints; other information; and for opening and reading of bids at date and time specified above.

Citywide Administrative Services, 1 Centre Street, 18th Floor, New York, NY 10007. Anne-Sherley Almonor (212) 386-0419; aalmonor@dcas.nyc.gov

🕶 a17

DESIGN AND CONSTRUCTION

CONTRACTS

■ SOLICITATION

Construction Related Services

PWDFORT, RENOVATION OF FORT WASHINGTON ARMORY, BOROUGH OF MANHATTAN - Sole Source - Available only from a single source - PIN#8502017PW0003P - Due 4-25-17 at 4:00 P.M.

The Department of Design and Construction intends to enter into a sole source contract with The Armory Foundation for the above project. The contractor must have unique knowledge of the site, and must guarantee the assumption of all costs above the estimated cost of design and construction. Any firm which believes that it is also qualified to provide these services, or would like to provide such services in the future is invited to indicate by letter/email, which must be received no later than April 25, 2017, at 4:00 P.M., to Steven Wong, Program Director, 5th Floor, 30-30 Thomson Avenue, Long Island City, NY 11101. Email:wongs@ddc.nyc.gov

Use the following address unless otherwise specified in notice, to secure, examine or submit bid/proposal documents, vendor prequalification and other forms; specifications/blueprints; other information; and for opening and reading of bids at date and time specified above.

Design and Construction, 30-30 Thomson Avenue, Long Island City, NY 11101. Steven Wong (718) 391-2550; wongs@ddc.nyc.gov

a12-18

■ AWARD

 $Construction \, / \, Construction \, Services$

NEGOTIATED ACQUISITION EXTENSION FOR REQUIREMENTS CONTRACT FOR CONSTRUCTION MANAGEMENT SERVICES - Negotiated Acquisition - Judgment required in evaluating proposals - PIN#8502017VP0033P - AMT: \$4,000,000.00 - TO: Hill International, Inc., One Penn Plaza, Suite 3415, New York, NY 10119.

◆ a17

EMERGENCY MANAGEMENT

■ AWARD

Goods and Services

CITYWIDE ASSET AND LOGISTICS MANAGEMENT SYSTEM (CALMS) NAE - Negotiated Acquisition - Available only from a single source - PIN#01712P0001001N001 - AMT: \$270,000.00 - TO: Ecology and Environment, Inc., 90 Broad Street, Suite 1906, New York, NY 10004.

New York City Emergency Management (NYCEM) is the City's coordinating agency during small and large scale incidents. As a result, NYCEM is seeking the services of Ecology and Environment, Inc. to host and provide the Citywide Asset and Logistics Management System (CALMS), a web-base system in use since 2004, designed to capture information on resources commonly utilized in disaster response and recovery. The information includes, fleet, staffing, demographic, and other resources needed such as mapping capabilities, demographics and linkages to the City's real-time emergency tracking system, all pertinent in responding to and from disasters/emergencies. The selected vendor will provide consultant services (e.g. system/ website design, hosting, maintenance) and will provide enhancements to CALMS.

• a17

HOUSING AUTHORITY

■ SOLICITATION

Construction / Construction Services

UPGRADE OF PLAY AREAS - Competitive Sealed Bids - PIN#GD1605316 - Due 5-8-17 at 11:00 A.M.

Bid documents are available Monday through Friday, 9:00 A.M. to 4:00 P.M., for a \$25.00 fee in the form of a money order or certified check made payable to NYCHA. Documents can also be obtained by registering with I-supplier and downloading documents. Please note that original bid bonds are due at time of bid opening.

Please note that in the event only one bidder has submitted a bid in connection with the contract on or before the original bid submission deadline, the bid submission deadline shall automatically be extended for fourteen (14) calendar days. The foregoing extension does not in any way limit NYCHA's right to extend the bid submission deadline for any other reason.

Use the following address unless otherwise specified in notice, to secure, examine or submit bid/proposal documents, vendor pre-qualification and other forms; specifications/blueprints; other information; and for opening and reading of bids at date and time specified above. Housing Authority, 90 Church Street, New York, NY 10007. Latrena Johnson (212) 306-3223; latrena.johnson@nycha.nyc.gov



≠ a17

HOUSING PRESERVATION AND DEVELOPMENT

PROCUREMENT

■ INTENT TO AWARD

 $Services\ (other\ than\ human\ services)$

ELITE APPLICATION SOFTWARE MAINTENANCE - Sole Source - Available only from a single source - PIN#80617S0005 - Due 4-28-17 at 10:00 A.M.

The NYC Department of Housing Preservation and Development (HPD), intends to enter into sole source negotiations for HPD's existing

Emphasys Elite Application (a proprietary software support system), currently provided by the Emphasys Computer Solutions, Inc. The software is utilized to manage and track HPD's administration of HUD Section 8 Housing Assistance Payments. Firm(s) who believe they can provide the required services, are to contact the Agency, in writing, no later than the date and time specified in this notice.

Use the following address unless otherwise specified in notice, to secure, examine or submit bid/proposal documents, vendor prequalification and other forms; specifications/blueprints; other information; and for opening and reading of bids at date and time

specified above. Housing Preservation & Development, 100 Gold Street, Room 8B06, New York, NY 10038. Gaurav Channan (212) 863-6140;

Fax: (212) 863-5455; channang@hpd.nyc.gov

a12-18

HUMAN RESOURCES ADMINISTRATION

CONTRACTS

■ AWARD

Goods and Services

CONTINUATION OF MICROSOFT PREMIER SUPPORT SERVICES - Intergovernmental Purchase - Available only from a single source - PIN#09617O0011001 - AMT: \$378,160.00 - TO: Microsoft Corporation, 1 Microsoft Way, Redmond, WA 98052-6399.

PARKS AND RECREATION

■ SOLICITATION

Construction Related Services

RESILIENCY PLANNING STUDY FOR EAST HARLEM, BOROUGH OF MANHATTAN - Request for Proposals -PIN#84626P0015 - Due 5-17-17 at $3:\bar{00}$ P.M.

The City of New York is committed to achieving excellence in the design and construction of the capital program and building on the tradition of innovation. As part of this effort, Parks and Recreation is please to announce the following contracting opportunity:

The City of New York Department of Parks and Recreation ("DPR" or the "Agency") is seeking an appropriately qualified Consultant to lead a neighborhood-wide resiliency planning feasibility study for the East Harlem neighborhood in Manhattan. The Agency anticipates awarding one contract as a result of this RFP. The goal of the study is to create a Vision Plan for a Resilient East Harlem, underpinned by comprehensive technical analyses, strong design and planning expertise, a thorough understanding of the community's social resilience, and thoughtful community outreach. The Vision Plan will outline recommendations for feasible projects to increase coastal resiliency in the East Harlem neighborhood, that have multiple benefits to the community and parks system with the goal of reducing risks from the various impacts of climate change, including: sea level rise; increased precipitation; increased temperatures; and coastal storm surge, informed by the direct and indirect adverse impacts from Hurricane Sandy. Successful respondents will both (a) conduct a study of existing conditions and (b) provide a comprehensive design and engineering approach to urban coastal resiliency planning by simultaneously solving for coastal flood risk-reduction, upland drainage impacts, and open space planning. Another key component of this study is to identify opportunities to increase the community's social resilience in the face of climate change. This study will be conducted in close collaboration with the Mayor's Office of Řecovery and Resiliency (ORR).

Copies of the RFP can be obtained at the Agency's website, http://www. nyc.gov/parks, the City Record's website www.nyc.gov/cityrecord, and at the Olmsted Center Annex, Flushing Meadows-Corona Park, Flushing, NY 11368, during the hours of 9:00 A.M. to 4:00 P.M., Monday - Friday, from April 17, 2017 to May 10, 2017.

There will be an MWBE goal for this contract which will be spelled out in the RFP.

A Pre-Proposal Meeting is scheduled for Tuesday, April 25th, at 2:00 P.M., at the Annex Bid Room, Olmsted Center, Flushing Meadows-Corona Park, Flushing, NY 11368.

Use the following address unless otherwise specified in notice, to secure, examine or submit bid/proposal documents, vendor prequalification and other forms; specifications/blueprints; other information; and for opening and reading of bids at date and time specified above.

Parks and Recreation, Olmsted Center Annex, Flushing Meadows –

Corona Park, Flushing, NY 11368. Alvaro Mora (718) 760-6897; Fax: (718) 760-6885; rfpsubmissions@parks.nyc.gov

◆ a17

■ VENDOR LIST

Construction / Construction Services

PREQUALIFIED VENDOR LIST: GENERAL CONSTRUCTION PREGUALIFIED VENDOR LIST: GENERAL CONSTRUCTION NON-COMPLEX GENERAL CONSTRUCTION SITE WORK
ASSOCIATED WITH NEW YORK CITY DEPARTMENT OF
PARKS AND RECREATION ("DPR" AND/OR "PARKS") PARKS
AND PLAYGROUNDS CONSTRUCTION AND
RECONSTRUCTION PROJECTS

DPR is seeking to evaluate and pre-qualify a list of general contractors (a "PQL") exclusively to conduct non-complex general construction site work involving the construction and reconstruction of DPR parks and playgrounds projects not exceeding \$3 million per contract ("General

By establishing contractor's qualification and experience in advance, DPR will have a pool of competent contractors from which it can draw to promptly and effectively reconstruct and construction its parks, playgrounds, beaches, gardens and green-streets. DPR will select contractors from the General Construction PQL for non-complex general construction site work of up to \$3,000,000.00 per contract through the use of a Competitive Sealed Bid solicited from the PQL generated from this RFQ.

The vendors selected for inclusion in the General Construction PQL will be invited to participate in the NYC Construction Mentorship. NYC Construction Mentorship focuses on increasing the use of small NYC contracts, and winning larger contracts with larger values. Firms participating in NYC Construction Mentorship will have the opportunity to take management classes and receive on-the-job training provided by a construction management firm.

DPR will only consider applications for this General Construction PQL from contractors who meet any one of the following criteria:

- The submitting entity must be a Certified Minority/Woman Business Enterprise (M/WBE)*;
- The submitting entity must be a registered joint venture or have a valid legal agreement as a joint venture, with at least one of the entities in the joint venture being a certified M/WBE*;
- The submitting entity must indicate a commitment to sub-contract no less than 50 percent of any awarded job to a certified M/WBE for every work order awarded.

*Firms that are in the process of becoming a New York City-certified M/WBE, may submit a PQL application and submit a M/WBE Acknowledgement Letter, which states the Department of Small Business Services has begun the Certification process.

Application documents may also be obtained on-line at: http://a856-internet.nyc.gov/nycvendoronline/home.asap.; or http:www.nycgovparks.org/opportunities/business.

Use the following address unless otherwise specified in notice, to secure, examine or submit bid/proposal documents, vendor prequalification and other forms; specifications/blueprints; other information; and for opening and reading of bids at date and time specified above.

Parks and Recreation, Olmsted Center, Annex, Flushing Meadows-Corona Park, Flushing, NY 11368. Alicia H. Williams (718) 760-6925; Fax: (718) 760-6885; dmwbe.capital@parks.nyc.gov

j3-d29

■ INTENT TO AWARD

Goods and Services

SEWERAGE PUMPING DISPOSAL - Sole Source - Available only from a single source - PIN#846SP17C000X17 - Due 4-24-17 at 11:00 A.M.

The Department of Parks and Recreation intends to enter into a Sole Source Negotiation, with 2952 Victory Boulevard Pump Corporation, having an office at 10 Jefferson Boulevard, Staten Island, NY, to perform sewerage pumping disposal services, for Willow Brook Park, by means of a connection from the Willow Brook Park sanitary sewer lines, to the Sewerage Pumping Station.

Any firm that would like to express their interest in providing services for similar projects in the future, may do so by phone and joining the City Bidder's list, by filling out the NYC-FMS Vendor Enrollment form at https://a127-pip.nyc.gov/webapp/PRDPCW/SelfService to enroll your organization with the City of New York.

Use the following address unless otherwise specified in notice, to secure, examine or submit bid/proposal documents, vendor prequalification and other forms; specifications/blueprints; other information; and for opening and reading of bids at date and time specified above.

Parks and Recreation, 24 West 61st Street, 3rd Floor, New York, NY 10023. Christopher Miao (212) 830-7983; christopher.miao@parks.nyc.gov

◆ a17-21

POLICE

CONTRACT ADMINISTRATION

■ INTENT TO AWARD

Goods and Services

UPGRADE TO EXISTING VISITOR PASS SYSTEM AT POLICE HEADQUARTERS SECURITY - Sole Source - Available only from a single source - PIN# 0561700001220 - Due 4-27-17 at 2:00 P.M.

The New York City Police Department intends to enter into Sole Source negotiations with Security Identification Systems Corporation (SISCO), located at 3595 Fiscal Court, West Palm Beach, FL 33404, for the provision of the Upgrade of the Existing Visitor Pass System at Police Headquarters Security. Any entity which believes that it can provide the required services, is invited to indicate such interest by email to Administrative Procurement Analyst, Sheanni Gunasekera at Sheanni. Gunasekera@nypd.org, on or before April 27, 2017, 2:00 P.M.

Pursuant to Section 3-05(b) of the NYC Procurement Policy Board Rules, the Agency Chief Contracting Officer in consultation with the NYPD's Headquarters Security, has made a determination that a Sole Source procurement is justified due to the fact that SISCO is the sole provider of the SISCO FAST-PASS Visitor Management Solutions system currently in place at Police Headquarters Security. The SISCO concepts in the designing of this system are the intellectual property of SISCO.

Use the following address unless otherwise specified in notice, to secure, examine or submit bid/proposal documents, vendor pre-qualification and other forms; specifications/blueprints; other information; and for opening and reading of bids at date and time specified above. Police, 90 Church Street, 12th Floor, Suite 1206, New York, NY 10007. Sheanni Gunasekera (646) 610-5221; Fax: (646) 610-5224; sheanni.gunasekera@nypd.org

◆ a17-21

CONTRACT AWARD HEARINGS

NOTE: INDIVIDUALS REQUESTING SIGN LANGUAGE INTERPRETERS SHOULD CONTACT THE MAYOR'S OFFICE OF CONTRACT SERVICES, PUBLIC HEARINGS UNIT, 253 BROADWAY, 9TH FLOOR, NEW YORK, N.Y. 10007, (212) 788-7490, NO LATER THAN SEVEN (7) BUSINESS DAYS PRIOR TO THE PUBLIC HEARING. TDD USERS SHOULD CALL VERIZON RELAY SERVICES.

HOMELESS SERVICES

■ PUBLIC HEARINGS

CORRECTED NOTICE OF PUBLIC HEARING

NOTICE IS HEREBY GIVEN that a Contract Public Hearing, will be held on Thursday, April 20, 2017, in Spector Hall, 22 Reade Street, Main Floor, Borough of Manhattan, commencing at 10:00 A.M., on the following:

IN THE MATTER OF a proposed contract between the Department of Homeless Services of the City of New York and the contractor listed below, to operate a New Stand-Alone Transitional Residence for Homeless Single Adults. The term of this contract will be from January 23, 2017 to June 30, 2021 with an option to renew from July 1, 2021 to June 30, 2025.

Vendor/AddressSite AddressE-PINAmountCore ServicesBergen House07110P0002153\$32,000,000.00Group, Inc.Shelter45 Main Street,1173 BergenSuite 711StreetBrooklyn, NY 11201Brooklyn, NY 11213

The proposed contractor has been selected through the Competitive Sealed Proposal method, pursuant to Section 3-03 (b) (2) of the Procurement Policy Board (PPB) Rules.

A draft copy of the proposed contract is available for public inspection at the Human Resources Administration of the City of New York, Office of Contracts, 150 Greenwich Street, 37th Floor, New York, NY 10007, on business days, from April 14, 2017 to April 20, 2017, between the hours of 10:00 A.M. and 5:00 P.M., excluding Saturdays, Sundays and holidays. If you need to schedule an inspection appointment and/or need additional information, please contact Paul Romain at (929) 221-5555.



a14-20

Contract

YOUTH AND COMMUNITY DEVELOPMENT

■ PUBLIC HEARINGS

NOTICE IS HEREBY GIVEN that a Contract Public Hearing will be held on **April 28**th, **2017**, at 2 Lafayette Street, 14th Floor Hearing Room, Borough of Manhattan, commencing at 10:00 A.M., on the following:

IN THE MATTER OF six (6) proposed contracts between the Department of Youth and Community Development, and the Contractors listed below, for Youth and Community Development Services. The Contractors, PIN numbers and contract amounts are indicated below. For Fiscal Year 2016, the contract term shall be from July 1, 2015 to June 30, 2016, and for Fiscal Year 2017, the contract term shall be from July 1, 2016 to June 30, 2017, with no option to renew.

Contractor PIN Contractor

FY 2016 Contractor

| Name | Numbers | Address | Amount |
|--|---------------------------|--|--------------------|
| One Brooklyn Fund, Inc. | 26016023583N | 209 Joralemon Street, Brooklyn, NY 11201 | \$118,200 |
| FY 2017 | | | |
| Contractor Name | Contractor PIN Numbers | Contractor Address | Contract Amount |
| New York Harbor Foundation, Inc. | 26017032736O | 10 South Street, Slip 7, New York, NY 10004 | \$393,000 |
| Northside Center for Child Development, Inc. | 26017032347O | 1301 5th Avenue New York, NY 10029 | \$115,441 |
| United Way of New York City | 26017068006O | 2 Park Avenue, 2nd Floor, New York NY 10016 | \$181,468 |
| Where to Turn | 26017068076O | 150 Greaves Lane, Suite 312, Staten Island, NY 10308 | \$112,000 |
| Wildcat Service Corporation | 26017068224O | 633 3rd Avenue, 6th Floor, New York, NY 10017-1101 | \$123,611 |

The proposed contractors are being funded by City Council discretionary funds, pursuant to Section 1-02 (e) of the Procurement Policy Board Rules.

A draft copy of the proposed contracts will be available for public inspection, at the Department of Youth and Community Development, Office of the Agency Chief Contracting Officer, at 2 Lafayette Street, 14th Floor, from **April 13, 2017 to April 28, 2017**, excluding holidays and weekends, from 9:00 A.M. to 5:00 P.M.

Anyone who wishes to speak at this public hearing should request to do so in writing. The written request must be received by the Agency within 5 days after publication of this notice. Written requests to speak should be sent to Renise Ferguson, Deputy Agency Chief Contracting Officer, 2 Lafayette Street ,14th Floor, New York, NY 10007, referguson@dycd.nyc.gov If the Department of Youth and Community Development receives no written requests to speak within the prescribed time, the Department reserves the right not to conduct the public hearing.



SPECIAL MATERIALS

COMPTROLLER

■ NOTICE

NOTICE OF ADVANCE PAYMENT OF AWARDS PURSUANT TO THE STATUTES IN SUCH cases made and provided, notice is hereby given that the Comptroller of the City of New York, will be ready to pay, at 1 Centre Street, Room 629, New York, NY 10007, on 7/8/2017 to the person or persons legally entitled an amount as certified to the Comptroller by the Corporation Counsel on damage parcels, as follows:

| Damage <u>Parcel No.</u> | Block | $\underline{\text{Lot}}$ |
|--|---|---|
| 417 231 280 385 140 419, 420 391 375 331 | 11561 11531 11533 11555 11516 11561, 11561 11555 11555 | 19 8 32 34 223 21, 122 38 68 52 |
| 228 | 11531 | 4 |
| | | |

Acquired in the proceeding entitled: PITKIN AVENUE CROSS BAY BOULEVARD TO 97^{1H} STREET subject to any liens and encumbrances of record on such property. The amount advanced shall cease to bear interest on the specified date above.

Scott M. Stringer Comptroller

a11-24

NOTICE OF ADVANCE PAYMENT OF AWARDS PURSUANT TO THE STATUTES IN SUCH cases made and provided, notice is hereby given that the Comptroller of the City of New York, will be ready to pay, at 1 Centre Street, Room 629, New York, NY 10007, on 7/11/2017 to the person or persons legally entitled an amount as certified to the Comptroller by the Corporation Counsel on damage parcels, as follows:

| Damage <u>Parcel No.</u> | Block | Lot |
|-----------------------------|-------|-----|
| 150 | 11519 | 125 |
| 125 | 11516 | 240 |
| 163 | 11529 | 14 |
| 166 | 11529 | 17 |
| 100 | 11515 | 49 |
| 80 | 11514 | 28 |
| 88 | 11514 | 20 |
| 238 | 11531 | 16 |
| 27 | 11513 | 49 |
| 7 | 11512 | 8 |
| | | |

Acquired in the proceeding entitled: PITKIN AVENUE CROSS BAY BOULEVARD TO 97^{TH} STREET subject to any liens and encumbrances of record on such property. The amount advanced shall cease to bear interest on the specified date above.

Scott M. Stringer Comptroller

a14-27

NOTICE OF ADVANCE PAYMENT OF AWARDS PURSUANT TO THE STATUTES IN SUCH cases made and provided, notice is hereby given that the Comptroller of the City of New York, will be ready to pay, at 1 Centre Street, Room 629, New York, NY 10007, on 7/2/2017 to the person or persons legally entitled an amount as certified to the Comptroller by the Corporation Counsel on damage parcels, as follows:

| Damage <u>Parcel No.</u> | Block | Lot |
|-----------------------------|-------|-----|
| 293, 293A & 293B | 11533 | 1 |

| 394 | 11559 | 45 |
|------------------|-------|-----|
| 13 | 11512 | 14 |
| 341 | 11553 | 34 |
| 133, 133A & 133B | 11516 | 231 |
| 132 | 11516 | 233 |
| 304 | 11545 | 10 |
| 387 | 11555 | 36 |
| 6 | 11512 | 7 |
| 370 | 11555 | 62 |

Acquired in the proceeding entitled: PITKIN AVENUE CROSS BAY BOULEVARD TO 97^{TH} STREET subject to any liens and encumbrances of record on such property. The amount advanced shall cease to bear interest on the specified date above.

Scott M. Stringer Comptroller

a5-18

NOTICE OF ADVANCE PAYMENT OF AWARDS PURSUANT TO THE STATUTES IN SUCH cases made and provided, notice is hereby given that the Comptroller of the City of New York, will be ready to pay, at 1 Centre Street, Room 629, New York, NY 10007, on 7/7/2017 to the person or persons legally entitled an amount as certified to the Comptroller by the Corporation Counsel on damage parcels, as follows:

| Damage <u>Parcel No.</u> | Block | Lot |
|-----------------------------|-------|-----|
| 164 | 11529 | 15 |
| 307 | 11546 | 27 |
| 116, 116A & 116B | 11515 | 26 |
| 121 | 11515 | 21 |
| 39 | 11513 | 35 |

Acquired in the proceeding entitled: PITKIN AVENUE CROSS BAY BOULEVARD TO $97^{\rm TH}$ STREET subject to any liens and encumbrances of record on such property. The amount advanced shall cease to bear interest on the specified date above.

Scott M. Stringer Comptroller

a11-24

NOTICE OF ADVANCE PAYMENT OF AWARDS PURSUANT TO THE STATUTES IN SUCH cases made and provided, notice is hereby given that the Comptroller of the City of New York, will be ready to pay, at 1 Centre Street, Room 629, New York, NY 10007, on 7/4/2017 to the person or persons legally entitled an amount as certified to the Comptroller by the Corporation Counsel on damage parcels, as follows:

| Damage <u>Parcel No.</u> | Block | Lot |
|---|--|---|
| 18 36 182 239 302 173 236 352, 352A & 352B | 11512 11513 11530 11531 11544 11529 11531 11554 | 20 39 45 17 6 25 14 24 |
| 177 16 | $11530 \\ 11512$ | 39 17 |
| | | |

Acquired in the proceeding entitled: PITKIN AVENUE CROSS BAY BOULEVARD TO 97^{TH} STREET subject to any liens and encumbrances of record on such property. The amount advanced shall cease to bear interest on the specified date above.

Scott M. Stringer Comptroller

a7-20

NOTICE OF ADVANCE PAYMENT OF AWARDS PURSUANT TO THE STATUTES IN SUCH cases made and provided, notice is hereby given that the Comptroller of the City of New York, will be ready to pay, at 1 Centre Street, Room 629, New York, NY 10007, on 7/3/2017 to the person or persons legally entitled an amount as certified to the Comptroller by the Corporation Counsel on damage parcels, as follows:

| Parcel No. | Block | Lot | |
|------------|--------------|--------|--|
| 225, 225A | 11531, 11531 | 50, 51 | |
| 408 | 11559 | 19 | |
| 383 | 11555 | 31 | |

| 86 | 11514 | 23 |
|----------|--------------|-------|
| 401, 402 | 11559, 11559 | 9, 12 |
| 120 | 11515 | 22 |
| 306 | 11546 | 25 |
| 367 | 11555 | 58 |
| 131 | 11516 | 234 |

Acquired in the proceeding entitled: PITKIN AVENUE CROSS BAY BOULEVARD TO $97^{\rm TH}$ STREET subject to any liens and encumbrances of record on such property. The amount advanced shall cease to bear interest on the specified date above.

Scott M. Stringer Comptroller

a6-19

NOTICE OF ADVANCE PAYMENT OF AWARDS PURSUANT TO THE STATUTES IN SUCH cases made and provided, notice is hereby given that the Comptroller of the City of New York, will be ready to pay, at 1 Centre Street, Room 629, New York, NY 10007, on 7/14/2017 to the person or persons legally entitled an amount as certified to the Comptroller by the Corporation Counsel on damage parcels, as follows:

| Parcel No. | $\underline{\mathrm{Block}}$ | $\underline{\text{Lot}}$ |
|---|--|--|
| 124 11 28 20 368 149 170 416 | 11516 11512 11513 11512 11555 11519 11529 11561 | 200 12 48 22 59 126 21 18 |
| | | |

Acquired in the proceeding entitled: PITKIN AVENUE CROSS BAY BOULEVARD TO $97^{\rm TH}$ STREET subject to any liens and encumbrances of record on such property. The amount advanced shall cease to bear interest on the specified date above.

Scott M. Stringer Comptroller

◆ a17-28

NOTICE OF ADVANCE PAYMENT OF AWARDS PURSUANT TO THE STATUTES IN SUCH cases made and provided, notice is hereby given that the Comptroller of the City of New York, will be ready to pay, at 1 Centre Street, Room 629, New York, NY 10007, on 7/1/2017 to the person or persons legally entitled an amount as certified to the Comptroller by the Corporation Counsel on damage parcels, as follows:

| Damage <u>Parcel No.</u> | $\underline{\mathrm{Block}}$ | Lot |
|-----------------------------|------------------------------|-----|
| 332, 332A & 332B | 11553 | 20 |
| 156 | 11529 | 3 |
| 399 | 11559 | 100 |
| 119 | 11515 | 23 |
| 411 | 11559 | 30 |
| 110, 110A & 110B | 11515 | 36 |
| 219 | 11531 | 44 |
| 95 | 11514 | 10 |
| 403 | 11559 | 13 |
| 96 | 11515 | 1 |
| | | |

Acquired in the proceeding entitled: PITKIN AVENUE CROSS BAY BOULEVARD TO 97^{TH} STREET subject to any liens and encumbrances of record on such property. The amount advanced shall cease to bear interest on the specified date above.

Scott M. Stringer Comptroller

a5-18

NOTICE OF ADVANCE PAYMENT OF AWARDS PURSUANT TO THE STATUTES IN SUCH cases made and provided, notice is hereby given that the Comptroller of the City of New York, will be ready to pay, at 1 Centre Street, Room 629, New York, NY 10007, on 7/9/2017 to the person or persons legally entitled an amount as certified to the Comptroller by the Corporation Counsel on damage parcels, as follows:

| $\underline{\mathrm{Block}}$ | | | |
|------------------------------|-------------------------|--|--|
| 11514 | 25 | | |
| 11513 | 29 | | |
| 11531 | 11 | | |
| 11519 | 130 | | |
| | 11514 11513 11531 | | |

| 395 | 11559 | 48 |
|-----|-------|-----|
| 162 | 11529 | 13 |
| 145 | 11519 | 130 |
| 183 | 11530 | 46 |
| 87 | 11514 | 22 |
| 10 | 11512 | 11 |

Acquired in the proceeding entitled: PITKIN AVENUE CROSS BAY BOULEVARD TO 97^{TH} STREET subject to any liens and encumbrances of record on such property. The amount advanced shall cease to bear interest on the specified date above.

Scott M. Stringer Comptroller

a12-25

HOUSING PRESERVATION AND DEVELOPMENT

■ NOTICE

REQUEST FOR COMMENT REGARDING AN APPLICATION FOR A CERTIFICATION OF NO HARASSMENT

Notice Date: April 10, 2017

To: Occupants, Former Occupants, and Other Interested Parties

| Property: | <u>Address</u> | Application | on # <u>Inquiry</u> <u>Period</u> |
|-------------|------------------|--------------------|--------------------------------------|
| 37 Broome S | Street, Brooklyn | 27/17 | October 4, 2004 to Present |

Authority: Greenpoint-Williamsburg Anti-Harassment Area, Zoning Resolution §§23-013, 93-90

Before the Department of Buildings can issue a permit for the alteration or demolition of a multiple dwelling in certain areas designated in the Zoning Resolution, the owner must obtain a "Certification of No Harassment" from the Department of Housing Preservation and Development ("HPD") stating that there has not been harassment of the building's lawful occupants during a specified time period. Harassment is conduct by an owner that is intended to cause, or does cause, residents to leave or otherwise surrender any of their legal occupancy rights. It can include, but is not limited to, failure to provide essential services (such as heat, water, gas, or electricity), illegally locking out building residents, starting frivolous lawsuits, and using threats or physical force.

The owner of the building identified above has applied for a Certification of No Harassment. If you have any comments or evidence of harassment at this building, please notify HPD at CONH Unit, 100 Gold Street, 6th Floor, New York, NY 10038 by letter postmarked not later than 30 days from the date of this notice or by an in-person statement made within the same period. To schedule an appointment for an in-person statement, please call (212) 863-5277 or (212) 863-8211.

a10-18

REQUEST FOR COMMENT REGARDING AN APPLICATION FOR A CERTIFICATION OF NO HARASSMENT

Notice Date: April 10, 2017

To: Occupants, Former Occupants, and Other Interested Parties

| Property: | Address | Application # | Inquiry Period |
|--------------------------|-----------------------------------|---------------|------------------------------|
| 237 Madison | Avenue, Manhattan | 13/17 | March 24, 2014 to Present |
| 533 West 163 | 2 nd Street, Manhattan | 25/17 | March 1, 2014 to Present |
| 28 East 130 ^t | ^h Street, Manhattan | 28/17 | March 16, 2014 to Present |
| 220 West 13' | 7 th Street, Manhattan | 29/17 | March 16, 2014 to Present |
| 255 West 123 | 3 rd Street, Manhattan | 30/17 | March 16, 2014 to Present |
| 6 Convent A | venue, Manhattan | 31/17 | March 16, 2014 to Present |
| 767 St. Nicho | las Avenue, Manhattan | 34/14 | March 23, 2014 to Present |
| 121 Lewis A | venue, Brooklyn | 26/17 | March 6, 2014 to Present |
| 255 South 3 ^r | d Street, Brooklyn | 35/17 | March 24, 2014 to Present |
| 466 Classon | Avenue, Brooklyn | 37/17 | March 31, 2014 to Present |

Authority: SRO, Administrative Code §27-2093

Before the Department of Buildings can issue a permit for the alteration or demolition of a single room occupancy multiple dwelling, the owner must obtain a "Certification of No Harassment" from the Department of Housing Preservation and Development ("HPD") stating that there has not been harassment of the building's lawful occupants during a specified time period. Harassment is conduct by an owner that is intended to cause, or does cause, residents to leave or otherwise surrender any of their legal occupancy rights. It can include, but is not limited to, failure to provide essential services (such as heat, water, gas, or electricity), illegally locking out building residents, starting frivolous lawsuits, and using threats or physical force.

The owner of the building identified above has applied for a Certification of No Harassment. If you have any comments or evidence of harassment at this building, please notify HPD at CONH Unit, 100 Gold Street, 6th Floor, New York, NY 10038, by letter postmarked not later than 30 days from the date of this notice or by an in-person statement made within the same period. To schedule an appointment for an in-person statement, please call (212) 863-5277 or (212) 863-8211.

MAYOR'S OFFICE OF CONTRACT SERVICES

■ NOTICE

Notice of Intent to Issue New Solicitation(s) Not Included in FY 2017 Annual Contracting Plan and Schedule

NOTICE IS HEREBY GIVEN that the Mayor will be issuing the following solicitation(s) not included in the FY 2017 Annual Contracting Plan and Schedule that is published pursuant to New York City Charter § 312(a):

Agency: Department of Design and Construction Description of services sought: DDC Anywhere - Multiple Awards (Project Management Services, Business Analytics Services, Application Development, Data Migration services, Mobile Application Development Services, Business Process Re-Engineering) Start date of the proposed contract: 6/1/2017 End date of the proposed contract: 5/31/2018 Method of solicitation the agency intends to utilize: RFP Personnel in substantially similar titles within agency: None Headcount of personnel in substantially similar titles within agency: 0

Agency: Department of Design and Construction Description of services sought: Project & Portfolio Management -Multiple Awards (Project Management Services, Business Analytics Services, Application Development, Data Migration services, Mobile Application Development Services, Business Process Re-Engineering) Start date of the proposed contract: 6/1/2017 End date of the proposed contract: 5/31/2018 Method of solicitation the agency intends to utilize: RFP Personnel in substantially similar titles within agency: None Headcount of personnel in substantially similar titles within agency: 0

Agency: Department of Design and Construction Description of services sought: Data Analytics & Reporting - Multiple Awards (Project Management Services, Business Analytics Services, Application Development, Data Migration services, Mobile Application Development Services, Business Process Re-Engineering) Start date of the proposed contract: 6/1/2017 End date of the proposed contract: 5/31/2018 Method of solicitation the agency intends to utilize: RFP Personnel in substantially similar titles within agency: None Headcount of personnel in substantially similar titles within agency: 0

Agency: Department of Design and Construction $Description\ of\ services\ sought: Document\ Management\ Infrastructure$ - Multiple Awards (Project Management Services, Business Analytics Services, Application Development, Data Migration services, Mobile Application Development Services, Business Process Re-Engineering) Start date of the proposed contract: 6/1/2017 End date of the proposed contract: 5/31/2018 Method of solicitation the agency intends to utilize: RFP Personnel in substantially similar titles within agency: None Headcount of personnel in substantially similar titles within agency: 0

Agency: Department of Design and Construction Description of services sought: Operational Systems - Multiple Awards (Project Management Services, Business Analytics Services, Application Development, Data Migration services, Mobile Application Development Services, Business Process Re-Engineering) Start date of the proposed contract: 6/1/2017 End date of the proposed contract: 5/31/2018 Method of solicitation the agency intends to utilize: RFP Personnel in substantially similar titles within agency: None Headcount of personnel in substantially similar titles within agency: 0 Agency: Department of Design and Construction Description of services sought: SharePoint 2016 Upgrade - Multiple Awards (Project Management Services, Business Analytics Services, Application Development, Data Migration services, Mobile Application Development Services, Business Process Re-Engineering) Start date of the proposed contract: 6/1/2017 End date of the proposed contract: 5/31/2018 Method of solicitation the agency intends to utilize: RFP Personnel in substantially similar titles within agency: None Headcount of personnel in substantially similar titles within agency: 0

CHANGES IN PERSONNEL

POLICE DEPARTMENT FOR PERIOD ENDING 03/24/17

| | | | TITLE | | ,, | | | |
|---------------|----------|---|-------|---------------|-----------|------|----------|--------|
| NAME | | | NUM | SALARY | ACTION | PROV | EFF DATE | AGENCY |
| PARMIGIANI | ROLINDA | | 70205 | \$14.0700 | RETIRED | YES | 02/17/17 | 056 |
| PEARSON | SHAVONNE | Ι | 70205 | \$14.0400 | RESIGNED | YES | 03/07/17 | 056 |
| PEREZ | DAVID | N | 60817 | \$31482.0000 | DECREASE | NO | 06/30/16 | 056 |
| PEREZ | JOEL | | 71651 | \$30706.0000 | APPOINTED | NO | 02/21/17 | 056 |
| PERINE | YUSUF | S | 71012 | \$46304.0000 | RESIGNED | NO | 02/28/17 | 056 |
| PHILLIPS | LARON | Α | 71652 | \$47053.0000 | RESIGNED | NO | 03/11/17 | 056 |
| PINEDA | FRANKLIN | ٧ | 7023A | \$118902.0000 | RETIRED | NO | 01/01/17 | 056 |
| POORAN | KAUSHAL | N | 12627 | \$86627.0000 | PROMOTED | NO | 02/25/17 | 056 |
| POUDEL | SURYA | P | 71651 | \$30706.0000 | APPOINTED | NO | 02/21/17 | 056 |
| RAHMAN | ANISHUR | | 71651 | \$30706.0000 | APPOINTED | NO | 02/21/17 | 056 |
| RAHMAN | MD | M | 71651 | \$30706.0000 | APPOINTED | NO | 02/21/17 | 056 |
| RAHMAN | MOHAMMED | M | 71651 | \$30706.0000 | APPOINTED | NO | 02/21/17 | 056 |
| RAMIREZ | JUAN | | 71012 | \$36611.0000 | RESIGNED | NO | 03/03/17 | 056 |
| RAMOS | ASHLEY | F | 71651 | \$30706.0000 | APPOINTED | NO | 02/21/17 | 056 |
| RAMSAWAK | KENNETH | | 71651 | \$38625.0000 | INCREASE | NO | 02/22/17 | 056 |
| RAMSAY-MCCORD | TAMARA | Α | 10144 | \$33875.0000 | RESIGNED | NO | 02/04/17 | 056 |
| RANGASAMI | ANDY | | 71651 | \$30706.0000 | APPOINTED | NO | 02/21/17 | 056 |
| RANGASAMI | STEVEN | | 71651 | \$30706.0000 | APPOINTED | NO | 02/21/17 | 056 |
| RAPOPORT | VLADISLA | | 12627 | \$65347.0000 | APPOINTED | NO | 01/08/17 | 056 |
| RASHED | MOHAMMAD | Α | 71651 | \$38625.0000 | INCREASE | NO | 02/22/17 | 056 |
| RASHEED | FAISAL | | 71651 | \$38625.0000 | INCREASE | NO | 02/22/17 | 056 |
| RASUL | MD | | 71651 | \$38625.0000 | INCREASE | NO | 02/22/17 | 056 |
| RATLIFF | NATAHJA | | 71651 | \$34917.0000 | RESIGNED | NO | 03/04/17 | 056 |
| REGISFORD | DONNELL | D | 71651 | \$30706.0000 | APPOINTED | NO | 02/21/17 | 056 |
| REYNOLDS | PETA-GAY | J | 71012 | \$36611.0000 | APPOINTED | NO | 02/24/17 | 056 |
| RHAMAN | MD | M | 71651 | \$30706.0000 | APPOINTED | NO | 02/21/17 | 056 |
| RICE | SANDRA | D | 10144 | \$41204.0000 | RETIRED | NO | 03/11/17 | 056 |
| RIGAULT | JAMIE | C | 71651 | \$38625.0000 | INCREASE | NO | 02/22/17 | 056 |
| RIVERA | JALIO | | 71651 | \$30706.0000 | APPOINTED | NO | 02/21/17 | 056 |
| RIVERS | TRACY | | 70205 | \$12.1400 | RESIGNED | YES | 03/12/17 | 056 |
| RODRIGUEZ | KELVIS | E | 71022 | \$46404.0000 | APPOINTED | YES | 02/26/17 | 056 |
| RODRIGUEZ | MATTHEW | | 71651 | \$30706.0000 | APPOINTED | NO | 02/21/17 | 056 |
| RODRIGUEZ JR | EMILIO | | 92123 | \$311.2800 | RETIRED | NO | 03/15/17 | 056 |

POLICE DEPARTMENT

| | | | FOR | PERIOD ENDING | G 03/24/17 | | | |
|-----------------|----------|---|-------|---------------|------------|------|----------|-------|
| | | | TITLE | | | | | |
| NAME | | | NUM | SALARY | ACTION | PROV | EFF DATE | AGENC |
| ROMAN | WENDY | | 60817 | \$38828.0000 | DISMISSED | NO | 03/02/17 | 056 |
| ROSA | EMILY | M | 71012 | \$36611.0000 | APPOINTED | NO | 02/24/17 | 056 |
| ROSA-HAMDJA | ROSALYN | | 7021A | \$92184.0000 | RESIGNED | NO | 03/04/17 | 056 |
| ROSARIO | JEANNETT | | 71012 | \$36611.0000 | RESIGNED | NO | 03/05/17 | 056 |
| ROSS | JOANN | | 12627 | \$82472.0000 | PROMOTED | NO | 02/25/17 | 056 |
| SAHA | SANOT | K | 71651 | \$30706.0000 | APPOINTED | NO | 02/21/17 | 056 |
| SAHA | SUBIR | K | 71651 | \$30706.0000 | APPOINTED | NO | 02/21/17 | 056 |
| SALCE | JUDITH | | 71651 | \$30706.0000 | APPOINTED | NO | 02/21/17 | 056 |
| SALOMONE | VINCENT | Α | 92508 | \$32885.0000 | APPOINTED | YES | 01/08/17 | 056 |
| SANTIAGO | KELVIN | | 71012 | \$36611.0000 | APPOINTED | NO | 02/24/17 | 056 |
| SARANTE | JOSE | M | 71651 | \$30706.0000 | APPOINTED | NO | 02/21/17 | 056 |
| SCHIAVONE | CHRISTIN | M | 60817 | \$40909.0000 | APPOINTED | NO | 12/19/16 | 056 |
| SERRANO | JOHN | S | 71651 | \$30706.0000 | APPOINTED | NO | 02/21/17 | 056 |
| SERRETTE | ELEANOR | M | 71012 | \$36611.0000 | RESIGNED | NO | 03/03/17 | 056 |
| SEVERINO | EDYTH | | 71651 | \$30706.0000 | APPOINTED | NO | 02/21/17 | 056 |
| SHAHEB | SK | S | 71651 | \$30706.0000 | APPOINTED | NO | 02/21/17 | 056 |
| SHARMA | DEEPIKA | | 71012 | \$36611.0000 | RESIGNED | NO | 03/03/17 | 056 |
| SHAW | TUWANNA | J | 71012 | \$49726.0000 | RETIRED | NO | 02/24/17 | 056 |
| SHEA | DERMOT | E | 7026N | \$219707.0000 | PROMOTED | NO | 12/21/16 | 056 |
| SHEPPARD | BRICE | J | 70210 | \$57747.0000 | RETIRED | NO | 03/18/17 | 056 |
| SIDDIQUE | MOHAMMAD | S | 71651 | \$30706.0000 | APPOINTED | NO | 02/21/17 | 056 |
| SIDDIQUI | MOHAMMED | | 71651 | \$37198.0000 | RESIGNED | NO | 03/11/17 | 056 |
| SIERRA | CARLOS | R | 7021A | \$92184.0000 | DISMISSED | NO | 03/09/17 | 056 |
| SIMON | JENCIL | E | 71013 | \$55992.0000 | PROMOTED | NO | 02/24/17 | 056 |
| SINGH | SANJESH | | 71651 | \$30706.0000 | APPOINTED | NO | 02/21/17 | 056 |
| SMALL | NICOLE | C | 60817 | \$40909.0000 | RESIGNED | NO | 03/16/17 | 056 |
| SMITH | MICHAEL | G | 70210 | \$78026.0000 | DECEASED | NO | 03/08/17 | 056 |
| SMITHSON | GLADYS | | 10144 | \$39310.0000 | RETIRED | NO | 03/01/17 | 056 |
| SNAITH | ANGELA | М | 10144 | \$39000.0000 | DISMISSED | NO | 03/01/17 | 056 |
| SNYDER | ZACHARY | S | 31170 | \$91881.0000 | INCREASE | YES | 01/27/17 | 056 |
| SOLOMON-DAVEY | VANESSA | R | 60817 | \$31482.0000 | APPOINTED | NO | 03/05/17 | 056 |
| SORKER | PRANESH | C | 71651 | \$30706.0000 | APPOINTED | NO | 02/21/17 | 056 |
| SUERO | DENISE | | 71012 | \$36611.0000 | RESIGNED | NO | 03/13/17 | 056 |
| SULTANA | MST | R | 71651 | \$30706.0000 | APPOINTED | NO | 02/21/17 | 056 |
| SYKES | KIMYETTA | Z | 71012 | \$36611.0000 | APPOINTED | NO | 02/24/17 | 056 |
| TANIM | MOHAMMAD | | 71651 | \$30706.0000 | APPOINTED | NO | 02/21/17 | 056 |
| TAUB | KEVIN | R | 70210 | \$42819.0000 | RESIGNED | NO | 03/16/17 | 056 |
| TAYLOR | LORRAINE | D | 71651 | \$30706.0000 | APPOINTED | NO | 02/21/17 | 056 |
| TAYLOR-CHRYSOST | | D | 71651 | \$30706.0000 | APPOINTED | NO | 02/21/17 | 056 |

| THEBAUD | JEMPS D | 71651 | \$30706.0000 | ADDOTMED | NO | 02/21/17 | 056 | GOULBOURNE | TRAVONE | 53053 | \$34217.0000 | APPOINTED | NO | 03/05/17 | 057 |
|---|---|--|--|--|--|--|--|--|--|---|--|---|--|--|--|
| THEOPHILE | JESSICA | 71012 | \$36611.0000 | APPOINTED | NO | 02/21/17 | 056 | GUCCIONE | RALPH J | 53053 | \$34217.0000 | APPOINTED | NO | 03/05/17 | 057 |
| THOMAS | CHERYL | 60817 | \$40909.0000 | DISMISSED | NO | 02/15/17 | 056 | GUNTHER | MICHAEL P | 53053 | \$34217.0000 | APPOINTED | NO | 03/05/17 | 057 |
| TITTLE | IYOBAMI M | 71651 | \$30706.0000 | APPOINTED | NO | 02/21/17 | 056 | HAJNY | STEVEN J | 53053 | \$34217.0000 | APPOINTED | NO | 03/05/17 | 057 |
| TODARO | THOMAS M | 70210 | \$42819.0000 | RESIGNED | NO | 02/10/17 | 056 | HALLIBURTON | CECILY | 12627 | \$73389.0000 | APPOINTED | YES | 11/20/16 | 057 |
| TORBY TORRES | MATTHEW S JENNY F | 71012 71651 | \$36611.0000 \$40339.0000 | APPOINTED RESIGNED | NO NO | 02/24/17 03/11/17 | 056 056 | HARTMANN HAZEL | JAMES C DEVANTE L | 53053 53053 | \$34217.0000 \$34217.0000 | APPOINTED APPOINTED | NO NO | 03/05/17 03/05/17 | 057 057 |
| TUCKER | TIFFANY A | 60817 | \$40909.0000 | APPOINTED | NO | 12/18/16 | 056 | HERNANDEZ | DAWIL | 53053 | \$34217.0000 | APPOINTED | NO | 03/05/17 | 057 |
| UBILLA | ANA G | 70205 | \$14.0400 | RETIRED | YES | 02/18/17 | 056 | HEWITT | ORLANDO | 53053 | \$34217.0000 | APPOINTED | NO | 03/05/17 | 057 |
| VEGA | JONATHAN | 71651 | \$30706.0000 | APPOINTED | NO | 02/21/17 | 056 | HIGLEY | AUSTIN P | 53053 | \$34217.0000 | APPOINTED | NO | 03/05/17 | 057 |
| VERDI | ROSE E | 12627 | \$95022.0000 | PROMOTED | NO | 02/25/17 | 056 | HULSE | TAHIRAH | 53053 | \$34217.0000 | APPOINTED | NO | 03/05/17 | 057 |
| VILLAR | DIANY M | 71651 | \$30706.0000 | APPOINTED | NO | 02/21/17 | 056 | JENNINGS JOHN | CHAVAY N MAVIS M | 53053 91212 | \$34217.0000 \$37200.0000 | APPOINTED RESIGNED | NO NO | 03/05/17 03/04/17 | 057 057 |
| | | | POLICE DEPA | ртирит | | | | JUAREZ GARCIA | EDUARDO M | 53053 | \$34217.0000 | APPOINTED | NO | 03/04/17 | 057 |
| | | F | OR PERIOD ENDIN | | | | | KIM | KI HYUN | 53053 | \$34217.0000 | APPOINTED | NO | 03/05/17 | 057 |
| | | TITLE | | ,, | | | | KNIGHT | BENJAMIN | 53053 | \$34217.0000 | APPOINTED | NO | 03/05/17 | 057 |
| NAME | | NUM | SALARY | ACTION | PROV | | AGENCY | KO | HELEN | 22425 | \$55170.0000 | APPOINTED | NO | 02/19/17 | 057 |
| VINCENT | JENNIKA | 71651 | \$30706.0000 | APPOINTED | NO | 02/21/17 | 056 | | | | | | | | |
| WALCOTT WALCOTT | ANDERSON A MICHELE N | 7021B 50958 | \$102054.0000 \$71669.0000 | RETIRED APPOINTED | NO YES | 01/01/17 03/12/17 | 056 056 | | | POI | FIRE DEPAI R PERIOD ENDIN | | | | |
| WANG | KIM | 12627 | \$79260.0000 | PROMOTED | NO | 03/12/17 | 056 | | | TITLE | K FERIOD ENDII | IG 03/24/1/ | | | |
| WEISE | PORTIA C | 71012 | \$36611.0000 | APPOINTED | NO | 02/24/17 | 056 | NAME | | NUM | SALARY | ACTION | PROV | EFF DATE | AGENCY |
| WILLACY | ANN-MARI | 71012 | \$36611.0000 | RESIGNED | NO | 03/02/17 | 056 | KOEMM | ROBERT A | 53053 | \$34217.0000 | APPOINTED | NO | 03/05/17 | 057 |
| WILLIAMS | MICHELLE A | 90644 | \$29882.0000 | APPOINTED | YES | 03/05/17 | 056 | KROKOWSKI | MARC | 53053 | \$34217.0000 | APPOINTED | NO | 03/05/17 | 057 |
| WILLIAMS | PAMELA L | 71651 | \$30706.0000 | APPOINTED | NO | 02/21/17 | 056 | LATINO LEBEUF-BONCICH | FRANK S MIRO L | 53053 53053 | \$34217.0000 \$34217.0000 | APPOINTED APPOINTED | NO NO | 03/05/17 03/05/17 | 057 057 |
| WILLIAMS WILLIAMS-BOSWEL | RAYSHON S | 90644 10144 | \$29882.0000 \$33875.0000 | DECREASE APPOINTED | YES NO | 01/09/17 01/22/17 | 056 056 | LEI | ELLEN L | 22425 | \$47974.0000 | APPOINTED | NO | 03/03/17 | 057 |
| WONG | NANCY W | 10001 | \$148387.0000 | INCREASE | YES | 02/24/17 | 056 | LENOX III | GERALD J | 53053 | \$34217.0000 | APPOINTED | NO | 03/05/17 | 057 |
| WORTHY | SHERISSE S | 71651 | \$30706.0000 | APPOINTED | NO | 02/21/17 | 056 | LEO | ALEXA R | 53053 | \$34217.0000 | APPOINTED | NO | 03/05/17 | 057 |
| YAP | TYMIKA A | 71651 | \$30706.0000 | APPOINTED | NO | 02/21/17 | 056 | LICONTI | PAUL J | 53053 | \$34217.0000 | APPOINTED | NO | 03/05/17 | 057 |
| ZAVASKY | DANI-MAR | 53046 | \$170000.0000 | INCREASE | YES | 02/24/17 | 056 | LOUIE | BRANDON S | 53053 | \$34217.0000 | APPOINTED | NO | 03/05/17 | 057 |
| ZAYAS | NICHOLAS B | 71651 | \$30706.0000 | APPOINTED | NO | 02/21/17 | 056 | LYNCH MACAS | DYLAN G WALTER M | 53053 53053 | \$34217.0000 \$34217.0000 | APPOINTED APPOINTED | NO NO | 03/05/17 03/05/17 | 057 057 |
| | | | FIRE DEPAR | TMENT | | | | MACNEIL-LIMA | KIERAN C | 53053 | \$34217.0000 | APPOINTED | NO | 03/05/17 | 057 |
| | | F | OR PERIOD ENDIN | | | | | MALEH | ERIC C | 53053 | \$34217.0000 | APPOINTED | NO | 03/05/17 | 057 |
| | | TITLE | | . , | | | | MANGUAL | STEVEN A | 53053 | \$34217.0000 | APPOINTED | NO | 03/05/17 | 057 |
| NAME | | NUM | SALARY | ACTION | PROV | | AGENCY | MANNO | CHRISTIN | 53053 | \$34217.0000 | APPOINTED | NO | 03/05/17 | 057 |
| AHEARNE | BRIAN J | 53053 | \$34217.0000 | APPOINTED | NO | 03/05/17 | 057 | MARSHALL | ROBERT W SEGAN S | 53053 53053 | \$34217.0000 | APPOINTED | NO NO | 03/05/17 | 057 057 |
| ALEXANDER APONTE | NICHOLAS C FRANCISC J | 53053 53054 | \$34217.0000 \$48127.0000 | APPOINTED RESIGNED | NO NO | 03/05/17 03/15/17 | 057 057 | MARSHALL MARTE | SEGAN S CHRISTIA A | 53053 | \$34217.0000 \$34217.0000 | APPOINTED APPOINTED | NO | 03/05/17 03/05/17 | 057 |
| ARROYO | YADIRA | 53054 | \$51600.0000 | DECEASED | NO | 03/13/17 | 057 | MAURI | HORACIO H | 90733 | \$328.0000 | RETIRED | NO | 03/04/17 | 057 |
| ASCATIGNO | DOREEN A | 53055 | \$70959.0000 | DISMISSED | NO | 03/10/17 | 057 | MAYES | BRANDEN M | 53053 | \$34217.0000 | APPOINTED | NO | 03/05/17 | 057 |
| BACCHUS | MARCUS J | 53053 | \$34217.0000 | APPOINTED | NO | 03/05/17 | 057 | MCCOURT | JOSEPH A | 53053 | \$34217.0000 | APPOINTED | NO | 03/05/17 | 057 |
| BAILEY | NYEELA N | 53053 | \$34217.0000 | APPOINTED | NO | 03/05/17 | 057 | MCKENZIE | MATTHEW A | 53053 | \$34217.0000 | APPOINTED | NO | 03/05/17 | 057 |
| BASKIN | WAYNE | 5305E | \$86265.0000 | RETIRED | NO | 03/07/17 | 057 | MCNALLY MEGHIE | KIM E JAVEL S | 53053 53053 | \$34217.0000 \$34217.0000 | APPOINTED APPOINTED | NO NO | 03/05/17 03/05/17 | 057 057 |
| BENIGNO BETANCOURT | STEVEN J STEFAN L | 53053 53053 | \$34217.0000 \$34217.0000 | APPOINTED APPOINTED | NO NO | 03/05/17 03/05/17 | 057 057 | MEI | HARRY | 53053 | \$34217.0000 | APPOINTED | NO | 03/05/17 | 057 |
| BOSWELL | JESSICA | 53053 | \$34217.0000 | APPOINTED | NO | 03/05/17 | 057 | MENDEZ | JOLISSA G | 53053 | \$34217.0000 | APPOINTED | NO | 03/05/17 | 057 |
| BOURDIER | JAZMIN M | 53053 | \$34217.0000 | APPOINTED | NO | 03/05/17 | 057 | MENDEZ | STEPHANI L | 53053 | \$34217.0000 | APPOINTED | NO | 03/05/17 | 057 |
| BOWLIN | ASHLEY | 53053 | \$34217.0000 | APPOINTED | NO | 03/05/17 | 057 | MILLMAN | MEGAN L | 53053 | \$34217.0000 | APPOINTED | NO | 03/05/17 | 057 |
| BRENKERT | HARRY C | 53053 | \$34217.0000 | APPOINTED | NO | 03/05/17 | 057 | MISSALL MITCHELLE | CASSANDR ANDRE | 56058 53053 | \$50362.0000 \$34217.0000 | APPOINTED APPOINTED | YES NO | 03/05/17 03/05/17 | 057 057 |
| BRIGHT | JOHN JENNIFER M | 53053 53053 | \$34217.0000 \$49116.0000 | APPOINTED DISMISSED | NO NO | 03/05/17 03/10/17 | 057 057 | MOGUEL | ANDREA A | 1002C | \$57210.0000 | PROMOTED | NO | 03/05/17 | 057 |
| BROWER BROWN | PAUL J | 70365 | \$121875.0000 | RETIRED | NO | 12/15/16 | 057 | MONTANEZ | RICHARD L | 70310 | \$85292.0000 | RETIRED | NO | 12/02/16 | 057 |
| BUTCHER | ARNOLDA A | 53053 | \$34217.0000 | APPOINTED | NO | 03/05/17 | 057 | MOSLER | THOMAS W | 53053 | \$34217.0000 | APPOINTED | NO | 03/05/17 | 057 |
| CABA | JOSEPH R | 53053 | \$34217.0000 | APPOINTED | NO | 03/05/17 | 057 | MULLEN | FALLON M | | \$34217.0000 | APPOINTED | NO | 03/05/17 | 057 |
| CABEZAS | JOHN | 53053 | \$34217.0000 | APPOINTED | NO | 03/05/17 | 057 | MURRAY | DANIEL T | 53053 53053 | \$34217.0000 | APPOINTED APPOINTED | NO NO | 03/05/17 03/05/17 | 057 057 |
| CALDWELL CALHOUN | JAHVORN K MAHTIK C | 53053 53053 | \$34217.0000 \$34217.0000 | APPOINTED APPOINTED | NO NO | 03/05/17 03/05/17 | 057 057 | NASEER NEICE | JAFFARAS WILLIAM J | 53053 | \$34217.0000 \$34217.0000 | APPOINTED | NO | 03/05/17 | 057 |
| CASADONA | TAMARA K | 1002C | \$57210.0000 | PROMOTED | NO | 02/26/17 | 057 | NELSON | CHRISTOP D | 70360 | \$88994.0000 | RETIRED | NO | 12/29/16 | 057 |
| CASO | JEREMY R | 53053 | \$34217.0000 | APPOINTED | NO | 03/05/17 | 057 | NELSON | WINIFRED | 1002C | \$31.3100 | PROMOTED | NO | 02/26/17 | 057 |
| CATAPANO | MATTHEW C | 53053 | \$34217.0000 | APPOINTED | NO | 03/05/17 | 057 | NERO | TYRON D | 53053 | \$34217.0000 | APPOINTED | NO | 03/05/17 | 057 |
| CAWLEY | BRIAN M | 53053 | \$34217.0000 | APPOINTED | NO | 03/05/17 | 057 | NICHOLSON | BRIAN D | 53053 | \$35727.0000 | RESIGNED | NO | 03/05/17 | 057 |
| | | | FIRE DEPAR | TMENT | | | | NIXON O'BRIEN | JENNA K ANN T | 20403 71060 | \$54899.0000 \$74710.0000 | APPOINTED INCREASE | YES NO | 03/05/17 03/12/17 | 057 057 |
| | | F | OR PERIOD ENDIN | G 03/24/17 | | | | O'DONNELL | KEVIN A | 53053 | \$34217.0000 | APPOINTED | NO | 03/05/17 | 057 |
| | | TITLE | | | | | | O'KEEFE | ROBERT W | 70365 | \$121875.0000 | RETIRED | NO | 12/20/16 | 057 |
| NAME | | NUM | SALARY | ACTION | | EFF DATE | | OCCHIPINTI | NICHOLAS | 53053 | \$34217.0000 | APPOINTED | NO | 03/05/17 | 057 |
| CHARLES CHEUNG | SUZETTE C SUSAN | 10251 10251 | \$31563.0000 \$37251.0000 | APPOINTED | YES NO | 01/17/17 03/05/17 | 057 057 | ORELAJA | HAKEEM | 53053 | \$34217.0000 | APPOINTED | NO | 03/05/17 | 057 |
| CHIN | CHRISTAB L | | \$34217.0000 | | NO | 03/05/17 | 057 | ORLANDO PACHECO | MICHAEL C MIGUEL A | 53053 53053 | \$34217.0000 \$34217.0000 | APPOINTED APPOINTED | NO NO | 03/05/17 03/05/17 | 057 057 |
| COCCIOLIFFO | NIKKO A | 53053 | \$34217.0000 | APPOINTED | NO | 03/05/17 | 057 | PADGETT | KIERAN M | | \$34217.0000 | APPOINTED | NO | 03/05/17 | 057 |
| COLLINS | DERRONIC C | | \$34217.0000 | | NO | 03/05/17 | 057 | PANGAL | | 53053 | \$34217.0000 | | NO | | 057 |
| CONTRERAS CORSALE | SERGIO | 53053 | \$34217.0000 | | NO NO | 03/05/17 | 057 | | | | | | | | |
| CORSALE | JOSEPH E NICHOLAS R | 53053 53053 | \$34217.0000 \$34217.0000 | APPOINTED APPOINTED | NO NO | 03/05/17 03/15/17 | 057 057 | 1 | | E01 | FIRE DEPAI R PERIOD ENDIN | | | | |
| COSTELLO | CONOR D | 53053 | \$34217.0000 | | NO | 03/05/17 | 057 | | | TITLE | K FERIOD ENDII | IG 03/24/1/ | | | |
| COX | AJA J | 12626 | \$55913.0000 | | YES | 02/06/17 | 057 | NAME | | NUM | SALARY | ACTION | PROV | EFF DATE | AGENCY |
| CRECCO | TOGERNI 3 | 53053 | \$35102.0000 | | NO | 03/05/17 | 057 | PAV | ROBERT M | | \$34217.0000 | APPOINTED | NO | 03/05/17 | 057 |
| | JOSEPH A | | | APPOINTED | NO | 03/05/17 | 057 | PERRO | DYLAN R | 53053 | +04045 0000 | APPOINTED | NO | 03/05/17 | 057 |
| CUBIAS | KATHY A | | \$34217.0000 | | 370 | 02/05/15 | | | | | \$34217.0000 | | | | 057 |
| CUBIAS CUCCURULLO | KATHY A MICHAEL | 53053 | \$34217.0000 | APPOINTED | NO NO | 03/05/17 | 057 057 | PHILBIN | JAMES J | 53053 | \$34217.0000 | APPOINTED | NO | 03/05/17 | |
| CUBIAS CUCCURULLO CURTIS | KATHY A MICHAEL IYANA C | 53053 53053 | \$34217.0000 \$34217.0000 | APPOINTED APPOINTED | NO | 03/05/17 | 057 | PICKERING | JAMES J KEVIN W | 53053 53053 | \$34217.0000 \$34217.0000 | APPOINTED | NO NO | 03/05/17 03/05/17 | 057 057 |
| CUBIAS CUCCURULLO | KATHY A MICHAEL | 53053 53053 | \$34217.0000 | APPOINTED APPOINTED APPOINTED | | | | | JAMES J | 53053 53053 | \$34217.0000 | | NO | 03/05/17 | 057 057 057 |
| CUBIAS CUCCURULLO CURTIS D'AQUILA DE LA CRUZ DEFRANCO | MICHAEL IYANA C GARY A HENRY H DOMINICK S | 53053 53053 53053 53053 53053 | \$34217.0000 \$34217.0000 \$34217.0000 \$34217.0000 \$34217.0000 | APPOINTED APPOINTED APPOINTED APPOINTED APPOINTED | NO NO NO | 03/05/17 03/05/17 03/05/17 03/05/17 | 057 057 057 057 | PICKERING PIERRE | JAMES J KEVIN W KREISHA K | 53053 53053 53053 53053 53053 | \$34217.0000 \$34217.0000 \$34217.0000 \$34217.0000 \$34217.0000 | APPOINTED APPOINTED | NO NO | 03/05/17 03/05/17 03/05/17 03/05/17 03/05/17 | 057 |
| CUBIAS CUCCURULLO CURTIS D'AQUILA DE LA CRUZ DEFRANCO DEMARCO | KATHY A MICHAEL IYANA C GARY A HENRY H DOMINICK S MATTHEW J | 53053 53053 53053 53053 53053 53053 | \$34217.0000 \$34217.0000 \$34217.0000 \$34217.0000 \$34217.0000 \$34217.0000 | APPOINTED APPOINTED APPOINTED APPOINTED APPOINTED APPOINTED | NO NO NO NO | 03/05/17 03/05/17 03/05/17 03/05/17 03/05/17 | 057 057 057 057 057 | PICKERING PIERRE PIZARRO PRESTON PROSPER | JAMES J KEVIN W KREISHA K LUIS CATRESE KAYLAN L | 53053 53053 53053 53053 53053 53053 | \$34217.0000 \$34217.0000 \$34217.0000 \$34217.0000 \$34217.0000 \$34217.0000 | APPOINTED APPOINTED APPOINTED APPOINTED APPOINTED | NO NO NO NO NO | 03/05/17 03/05/17 03/05/17 03/05/17 03/05/17 03/05/17 | 057 057 057 057 |
| CUBIAS CUCCURULLO CURTIS D'AQUILA DE LA CRUZ DEFRANCO DEMARCO DROGON | MATHY A MICHAEL IYANA C GARY A HENRY H DOMINICK S MATTHEW J JONATHAN | 53053 53053 53053 53053 53053 53053 53053 | \$34217.0000 \$34217.0000 \$34217.0000 \$34217.0000 \$34217.0000 \$34217.0000 \$34217.0000 | APPOINTED APPOINTED APPOINTED APPOINTED APPOINTED APPOINTED APPOINTED | NO NO NO NO NO | 03/05/17 03/05/17 03/05/17 03/05/17 03/05/17 03/05/17 | 057 057 057 057 057 057 | PICKERING PIERRE PIZARRO PRESTON PROSPER RAMOS JR | JAMES J KEVIN W KREISHA K LUIS CATRESE KAYLAN L ALEXIR | 53053 53053 53053 53053 53053 53053 53053 | \$34217.0000 \$34217.0000 \$34217.0000 \$34217.0000 \$34217.0000 \$34217.0000 \$34217.0000 | APPOINTED APPOINTED APPOINTED APPOINTED APPOINTED APPOINTED | NO NO NO NO NO NO | 03/05/17 03/05/17 03/05/17 03/05/17 03/05/17 03/05/17 03/05/17 | 057 057 057 057 057 |
| CUBIAS CUCCURULLO CURTIS D'AQUILA DE LA CRUZ DEFRANCO DEMARCO DROGON DUPREE | MATHY A MICHAEL IYANA C GARY A HENRY H DOMINICK S MATTHEW J JONATHAN ROBERT K | 53053 53053 53053 53053 53053 53053 53053 53053 | \$34217.0000 \$34217.0000 \$34217.0000 \$34217.0000 \$34217.0000 \$34217.0000 \$34217.0000 \$34217.0000 | APPOINTED APPOINTED APPOINTED APPOINTED APPOINTED APPOINTED APPOINTED APPOINTED | NO NO NO NO NO NO | 03/05/17 03/05/17 03/05/17 03/05/17 03/05/17 03/05/17 03/05/17 | 057 057 057 057 057 057 057 | PICKERING PIERRE PIZARRO PRESTON PROSPER RAMOS JR REID | JAMES J KEVIN W KREISHA K LUIS CATRESE KAYLAN L ALEXIR KIA S | 53053 53053 53053 53053 53053 53053 53053 10251 | \$34217.0000 \$34217.0000 \$34217.0000 \$34217.0000 \$34217.0000 \$34217.0000 \$34217.0000 \$42839.0000 | APPOINTED APPOINTED APPOINTED APPOINTED APPOINTED APPOINTED APPOINTED | NO NO NO NO NO NO NO | 03/05/17 03/05/17 03/05/17 03/05/17 03/05/17 03/05/17 03/05/17 03/05/17 | 057 057 057 057 057 057 |
| CUBIAS CUCCURULLO CURTIS D'AQUILA DE LA CRUZ DEFRANCO DEMARCO DROGON | MATHY A MICHAEL IYANA C GARY A HENRY H DOMINICK S MATTHEW J JONATHAN | 53053 53053 53053 53053 53053 53053 53053 | \$34217.0000 \$34217.0000 \$34217.0000 \$34217.0000 \$34217.0000 \$34217.0000 \$34217.0000 | APPOINTED APPOINTED APPOINTED APPOINTED APPOINTED APPOINTED APPOINTED APPOINTED APPOINTED | NO NO NO NO NO | 03/05/17 03/05/17 03/05/17 03/05/17 03/05/17 03/05/17 | 057 057 057 057 057 057 | PICKERING PIERRE PIZARRO PRESTON PROSPER RAMOS JR | JAMES J KEVIN W KREISHA K LUIS CATRESE KAYLAN L ALEXIR | 53053 53053 53053 53053 53053 53053 53053 10251 53053 | \$34217.0000 \$34217.0000 \$34217.0000 \$34217.0000 \$34217.0000 \$34217.0000 \$34217.0000 | APPOINTED APPOINTED APPOINTED APPOINTED APPOINTED APPOINTED | NO NO NO NO NO NO | 03/05/17 03/05/17 03/05/17 03/05/17 03/05/17 03/05/17 03/05/17 | 057 057 057 057 057 |
| CUBIAS CUCCURULLO CURTIS D'AQUILA DE LA CRUZ DEFRANCO DEMARCO DROGON DUPREE ECKERT FERRAIOLI FLEMING | KATHY A MICHAEL IYANA C GARY A HENRY A DOMINICK S MATTHEW J JONATHAN ROBERT K RKISTOPH NICHOLAS RYAN A | 53053 53053 53053 53053 53053 53053 53053 53053 53053 53053 | \$34217.0000 \$34217.0000 \$34217.0000 \$34217.0000 \$34217.0000 \$34217.0000 \$34217.0000 \$34217.0000 \$34217.0000 \$34217.0000 | APPOINTED | NO | 03/05/17 03/05/17 03/05/17 03/05/17 03/05/17 03/05/17 03/05/17 03/05/17 03/05/17 | 057 057 057 057 057 057 057 057 057 | PICKERING PIERRE PIZARRO PRESTON PROSPER RAMOS JR REID RIVERA ROBINSON ROBINSON | JAMES J KEVIN W KREISHA K LUIS CATRESE KAYLAN L ALEXIR KIA S JUSTIN A JESSICA A TERRA B | 53053 53053 53053 53053 53053 53053 53053 10251 53053 53053 53053 | \$34217.0000 \$34217.0000 \$34217.0000 \$34217.0000 \$34217.0000 \$34217.0000 \$34217.0000 \$34217.0000 \$34217.0000 \$34217.0000 \$34217.0000 | APPOINTED | NO YES NO NO | 03/05/17 03/05/17 03/05/17 03/05/17 03/05/17 03/05/17 03/05/17 03/05/17 03/05/17 03/05/17 03/05/17 | 057 057 057 057 057 057 057 057 |
| CUBIAS CUCCURULLO CURTIS D'AQUILA DE LA CRUZ DEFRANCO DEMARCO DROGON DUPREE ECKERT FERRAIOLI FLEMING FLYNN | KATHY | 53053 53053 53053 53053 53053 53053 53053 53053 53053 53053 53053 53053 | \$34217.0000 \$34217.0000 \$34217.0000 \$34217.0000 \$34217.0000 \$34217.0000 \$34217.0000 \$34217.0000 \$34217.0000 \$34217.0000 \$34217.0000 | APPOINTED | NO | 03/05/17 03/05/17 03/05/17 03/05/17 03/05/17 03/05/17 03/05/17 03/05/17 03/05/17 03/05/17 03/05/17 | 057 057 057 057 057 057 057 057 057 057 | PICKERING PIERRE PIZARRO PRESTON PROSPER RAMOS JR REID RIVERA ROBINSON ROBINSON ROBINSON-JONES | JAMES J KEVIN W KREISHA K LUIS CATRESE KAYLAN L ALEXIR S JUSTIN A JESSICA A JESRICA B KAITLYN E | 53053 53053 53053 53053 53053 53053 53053 10251 53053 53053 53053 53053 | \$34217.0000 \$34217.0000 \$34217.0000 \$34217.0000 \$34217.0000 \$34217.0000 \$34217.0000 \$34217.0000 \$34217.0000 \$34217.0000 \$34217.0000 \$34217.0000 | APPOINTED | NO N | 03/05/17 03/05/17 03/05/17 03/05/17 03/05/17 03/05/17 03/05/17 03/05/17 03/05/17 03/05/17 03/05/17 | 057 057 057 057 057 057 057 057 057 |
| CUBIAS CUCCURULLO CURTIS D'AQUILA DE LA CRUZ DEFRANCO DEMARCO DEMARCO DROGON DUPREE ECKERT FERRAIOLI FLEMING FLYNN FOMINYKH | KATHY A MICHAEL IYANA C GARY A HENRY H DOMINICK S ANATTHEW JONATHAN ROBERT K RKISTOPH NICHOLAS RYAN A JUSTIN M ARTEM | 53053 53053 53053 53053 53053 53053 53053 53053 53053 53053 53053 53053 | \$34217.0000 \$34217.0000 \$34217.0000 \$34217.0000 \$34217.0000 \$34217.0000 \$34217.0000 \$34217.0000 \$34217.0000 \$34217.0000 \$34217.0000 \$34217.0000 \$34217.0000 | APPOINTED | NO N | 03/05/17 03/05/17 03/05/17 03/05/17 03/05/17 03/05/17 03/05/17 03/05/17 03/05/17 03/05/17 03/05/17 | 057 057 057 057 057 057 057 057 057 057 | PICKERING PIERRE PIZARRO PRESTON PROSPER RAMOS JR REID RIVERA ROBINSON ROBINSON ROBINSON-JONES RODRIGUEZ | JAMES J KEVIN W KREISHA K LUIS CATRESE KAYLAN L ALEXIN KIA S JUSTIN A JESSICA A TERRA E KAITLYIN E BLADIMIR W TERLA E BLADIMIR W TERLA TERLA | 53053 53053 53053 53053 53053 53053 53053 10251 53053 53053 53053 53053 12200 | \$34217.0000 \$34217.0000 \$34217.0000 \$34217.0000 \$34217.0000 \$34217.0000 \$34217.0000 \$34217.0000 \$34217.0000 \$34217.0000 \$34217.0000 \$34217.0000 \$34217.0000 \$34217.0000 | APPOINTED | NO N | 03/05/17 03/05/17 03/05/17 03/05/17 03/05/17 03/05/17 03/05/17 03/05/17 03/05/17 03/05/17 03/05/17 03/05/17 03/05/17 | 057 057 057 057 057 057 057 057 057 057 |
| CUBIAS CUCCURULLO CURTIS D'AQUILA DE LA CRUZ DEFRANCO DEMARCO DEMARCO DROGON DUPREE ECKERT FERRAIOLI FLEMING FLYNN FOMINYH FRACCHIOLLA | KATHY A MICHAEL IYANA C GARY A HENRY H DOMINICK S MATTHEW J JONATHAN ROBERT K KRISTOPH NICHOLAS RYAN A JUSTIN M ANTHONY | 53053 53053 53053 53053 53053 53053 53053 53053 53053 53053 53053 53053 53053 53053 | \$34217.0000 \$34217.0000 \$34217.0000 \$34217.0000 \$34217.0000 \$34217.0000 \$34217.0000 \$34217.0000 \$34217.0000 \$34217.0000 \$34217.0000 \$34217.0000 \$34217.0000 | APPOINTED | NO N | 03/05/17 03/05/17 03/05/17 03/05/17 03/05/17 03/05/17 03/05/17 03/05/17 03/05/17 03/05/17 03/05/17 03/05/17 | 057 057 057 057 057 057 057 057 057 057 | PICKERING PIERRE PIZARRO PRESTON PROSPER RAMOS JR REID RIVERA ROBINSON ROBINSON ROBINSON-JONES RODRIGUEZ RODRIGUEZ | JAMES | 53053 53053 53053 53053 53053 53053 10251 53053 53053 53053 53053 53053 12200 53053 | \$34217.0000 \$34217.0000 \$34217.0000 \$34217.0000 \$34217.0000 \$34217.0000 \$34217.0000 \$34217.0000 \$34217.0000 \$34217.0000 \$34217.0000 \$34217.0000 \$34217.0000 | APPOINTED | NO N | 03/05/17 03/05/17 03/05/17 03/05/17 03/05/17 03/05/17 03/05/17 03/05/17 03/05/17 03/05/17 03/05/17 03/05/17 03/05/17 03/05/17 03/05/17 | 057 057 057 057 057 057 057 057 057 057 |
| CUBIAS CUCCURULLO CURTIS D'AQUILA DE LA CRUZ DEFRANCO DEMARCO DEMARCO DROGON DUPREE ECKERT FERRAIOLI FLEMING FLYNN FOMINYKH | KATHY A MICHAEL IYANA C GARY A HENRY H DOMINICK S ANATTHEW JONATHAN ROBERT K RKISTOPH NICHOLAS RYAN A JUSTIN M ARTEM | 53053 53053 53053 53053 53053 53053 53053 53053 53053 53053 53053 53053 53053 53053 | \$34217.0000 \$34217.0000 \$34217.0000 \$34217.0000 \$34217.0000 \$34217.0000 \$34217.0000 \$34217.0000 \$34217.0000 \$34217.0000 \$34217.0000 \$34217.0000 \$34217.0000 | APPOINTED | NO N | 03/05/17 03/05/17 03/05/17 03/05/17 03/05/17 03/05/17 03/05/17 03/05/17 03/05/17 03/05/17 03/05/17 | 057 057 057 057 057 057 057 057 057 057 | PICKERING PIERRE PIZARRO PRESTON PROSPER RAMOS JR REID RIVERA ROBINSON ROBINSON ROBINSON-JONES RODRIGUEZ | JAMES J KEVIN W KREISHA K LUIS CATRESE KAYLAN L ALEXIN KIA S JUSTIN A JESSICA A TERRA E KAITLYIN E BLADIMIR W TERLA E BLADIMIR W TERLA E BLADIMIR W TERLA E TERLA E TERLA E TERLA TERLA | 53053 53053 53053 53053 53053 53053 53053 10251 53053 53053 53053 53053 12200 | \$34217.0000 \$34217.0000 \$34217.0000 \$34217.0000 \$34217.0000 \$34217.0000 \$34217.0000 \$34217.0000 \$34217.0000 \$34217.0000 \$34217.0000 \$34217.0000 \$34217.0000 \$34217.0000 | APPOINTED | NO N | 03/05/17 03/05/17 03/05/17 03/05/17 03/05/17 03/05/17 03/05/17 03/05/17 03/05/17 03/05/17 03/05/17 03/05/17 03/05/17 | 057 057 057 057 057 057 057 057 057 057 |
| CUBIAS CUCCURULLO CURTIS D'AQUILA DE LA CRUZ DEFRANCO DEMARCO DEMARCO DROGON DUPREE ECKERT FERRAIOLI FLENING FLYNN FOMINYKH FRACCHIOLLA GADISON GALLAGHER GALLO | KATHY A MICHAEL IYANA E GARY A HENRY H DOMINICK S JONATHAN ROBERT K RKISTOPH NICHOLAS RYAN A JUSTIN M ARTEM ANTHONY A ANTHONY C JAMES E CHRISTOP | 53053 53053 53053 53053 53053 53053 53053 53053 53053 53053 53053 53053 53053 53053 53053 53053 | \$34217.0000 \$34217.0000 \$34217.0000 \$34217.0000 \$34217.0000 \$34217.0000 \$34217.0000 \$34217.0000 \$34217.0000 \$34217.0000 \$34217.0000 \$34217.0000 \$34217.0000 \$34217.0000 \$34217.0000 \$34217.0000 \$34217.0000 \$34217.0000 | APPOINTED | NO N | 03/05/17 03/05/17 03/05/17 03/05/17 03/05/17 03/05/17 03/05/17 03/05/17 03/05/17 03/05/17 03/05/17 03/05/17 03/05/17 03/05/17 03/05/17 | 057 057 057 057 057 057 057 057 057 057 | PICKERING PIERRE PIZARRO PRESTON PROSPER RAMOS JR REID RIVERA ROBINSON ROBINSON ROBINSON-JONES RODRIGUEZ RODRIGUEZ ROMAN ROMERO RUIZ | JAMES J KEVIN W KREISHA K LUIS CATRESE KAYLAN L ALEXIR KIA S JUSTIN A TERRA B KAITLYN E BLADIMIR O RAYMOND P DAVID LASON JASON S ALFREDO J | 53053 53053 53053 53053 53053 53053 53053 53053 53053 53053 12200 53053 53053 53053 53053 53053 | \$34217.0000 \$34217.0000 \$34217.0000 \$34217.0000 \$34217.0000 \$34217.0000 \$34217.0000 \$34217.0000 \$34217.0000 \$34217.0000 \$34217.0000 \$34217.0000 \$34217.0000 \$34217.0000 \$34217.0000 | APPOINTED | NO N | 03/05/17 03/05/17 03/05/17 03/05/17 03/05/17 03/05/17 03/05/17 03/05/17 03/05/17 03/05/17 03/05/17 03/05/17 03/05/17 03/05/17 03/05/17 03/05/17 03/05/17 | 057 057 057 057 057 057 057 057 057 057 |
| CUBIAS CUCCURULLO CUCRTIS D'AQUILA DE LA CRUZ DEFRANCO DEMARCO DEMARCO DUPREE ECKERT FERRAIOLI FLEMING FLYNN FOMINYKH FFACCHIOLLA GADISON GALLAGHER GALLO GERAGHTY | RATHY A MICHAEL IYANA C GARY A HENRY H DOMINICK S MATTHEW J JONATHAN K ROBERT K KRISTOPH NICHOLAS I RYAN A JUSTIN M ARTHM ANTHONY A ANTHONY C JAMES E CCHRISTOP S SCOTT | 53053 53053 53053 53053 53053 53053 53053 53053 53053 53053 53053 53053 53053 53053 53053 53053 53053 | \$34217.0000 \$34217.0000 \$34217.0000 \$34217.0000 \$34217.0000 \$34217.0000 \$34217.0000 \$34217.0000 \$34217.0000 \$34217.0000 \$34217.0000 \$34217.0000 \$34217.0000 \$34217.0000 \$34217.0000 \$34217.0000 \$34217.0000 \$34217.0000 | APPOINTED | NO N | 03/05/17 03/05/17 03/05/17 03/05/17 03/05/17 03/05/17 03/05/17 03/05/17 03/05/17 03/05/17 03/05/17 03/05/17 03/05/17 03/05/17 03/05/17 03/05/17 | 057 057 057 057 057 057 057 057 057 057 | PICKERING PIERRE PIZARO PRESTON PROSPER RAMOS JR REID RIVERA ROBINSON ROBINSON ROBINSON-JONES RODRIGUEZ RODRIGUEZ ROMAN ROMERO RUIZ RUIZ | JAMES V KEVIN W KREISHA K LUIS CATRESE KAYLAN A LEXTE KIA S LEXTE CATE CATE | 53053 53053 53053 53053 53053 53053 10251 53053 53053 53053 12200 53053 53053 53053 53053 53053 53053 53053 | \$34217.0000 \$34217.0000 \$34217.0000 \$34217.0000 \$34217.0000 \$34217.0000 \$34217.0000 \$34217.0000 \$34217.0000 \$34217.0000 \$34217.0000 \$34217.0000 \$34217.0000 \$34217.0000 \$34217.0000 \$34217.0000 \$34217.0000 | APPOINTED | NO N | 03/05/17 03/05/17 03/05/17 03/05/17 03/05/17 03/05/17 03/05/17 03/05/17 03/05/17 03/05/17 03/05/17 03/05/17 03/05/17 03/05/17 03/05/17 03/05/17 03/05/17 03/05/17 03/05/17 | 057 057 057 057 057 057 057 057 057 057 |
| CUBIAS CUCCURULLO CUCUTIS D'AQUILA DE LA CRUZ DEFRANCO DEMARCO DROGON DUPREE ECKERT FERRAIOLI FLENING FLYNN FOMINYKH FRACCHIOLLA GADISON GALLAGHER GALLO GERAGHTY GILLESPIE | KATHY A MICHAEL IYANA C GARY A HENRY H DOMINICK S KRISTOPH NICHOLAS RYAN A JUSTIN A JUSTIN A ANTHONY ANTHONY A ANTHONY C JAMES C CHISTOP KEVIN K | 53053 53053 53053 53053 53053 53053 53053 53053 53053 53053 53053 53053 53053 53053 53053 53053 53053 | \$34217.0000 | APPOINTED RESIGNED | NO N | 03/05/17 03/05/17 03/05/17 03/05/17 03/05/17 03/05/17 03/05/17 03/05/17 03/05/17 03/05/17 03/05/17 03/05/17 03/05/17 03/05/17 03/05/17 03/05/17 03/05/17 | 057 057 057 057 057 057 057 057 057 057 | PICKERING PIERRE PIZARO PRESTON PROSPER RAMOS JR REID RIVERA ROBINSON ROBINSON ROBINSON ROBINSON-JONES RODRIGUEZ RODRIGUEZ ROMAN ROMERO RUIZ RUIZ RUSH | JAMES J KEVIN W KREISHA K LUIS CATRESE KAYLAN L ALEXIR B JUSTIN A JESSICA A TERRA B KAITLYN D EBLADIMIR O RAYMOND P DAVID DAVID JASON S ALFREDO J JONATHAN M XAVIER | 53053 53053 53053 53053 53053 53053 53053 10251 53053 53053 53053 53053 53053 53053 53053 53053 53053 53053 | \$34217.0000 \$34217.0000 \$34217.0000 \$34217.0000 \$34217.0000 \$34217.0000 \$34217.0000 \$34217.0000 \$34217.0000 \$34217.0000 \$34217.0000 \$34217.0000 \$34217.0000 \$34217.0000 \$34217.0000 \$34217.0000 \$34217.0000 \$34217.0000 | APPOINTED | NO N | 03/05/17 03/05/17 03/05/17 03/05/17 03/05/17 03/05/17 03/05/17 03/05/17 03/05/17 03/05/17 03/05/17 03/05/17 03/05/17 03/05/17 03/05/17 03/05/17 03/05/17 03/05/17 03/05/17 | 057 057 057 057 057 057 057 057 057 057 |
| CUBIAS CUCCURULLO CUCRTIS D'AQUILA DE LA CRUZ DEFRANCO DEMARCO DEMARCO DROGON DUPREE ECKERT FERRAIOLI FLENING FLYNN FOMINYKH FRACCHIOLLA GADISON GALLAGHER GALLO GERAGHTY GILLESPIE GLINBIZZI | KATHY | 53053 53053 53053 53053 53053 53053 53053 53053 53053 53053 53053 53053 53053 53053 53053 53053 53053 53053 | \$34217.0000 \$34217.0000 \$34217.0000 \$34217.0000 \$34217.0000 \$34217.0000 \$34217.0000 \$34217.0000 \$34217.0000 \$34217.0000 \$34217.0000 \$34217.0000 \$34217.0000 \$34217.0000 \$34217.0000 \$34217.0000 \$34217.0000 \$34217.0000 \$34217.0000 | APPOINTED | NO N | 03/05/17 03/05/17 03/05/17 03/05/17 03/05/17 03/05/17 03/05/17 03/05/17 03/05/17 03/05/17 03/05/17 03/05/17 03/05/17 03/05/17 03/05/17 03/05/17 03/05/17 | 057 057 057 057 057 057 057 057 057 057 | PICKERING PIERRE PIZARRO PRESTON PROSPER RAMOS JR REID RIVERA ROBINSON ROBINSON ROBINSON-JONES RODRIGUEZ RODRIGUEZ ROMAN ROMERO RUIZ RUIZ RUSH SAHAGUN | JAMES J KEVIN W KREISHA K LUIS CATRESE KAYLAN L ALEXIR KIA S JUSTIN B KAILYN E KAHLAN D LAVID JASON S ALFREDO J JONATHAN M XAVIER ANTHONY W | 53053 53053 53053 53053 53053 53053 53053 10251 53053 53053 53053 53053 53053 53053 53053 53053 53053 53053 53053 | \$34217.0000 \$34217.0000 \$34217.0000 \$34217.0000 \$34217.0000 \$34217.0000 \$34217.0000 \$34217.0000 \$34217.0000 \$34217.0000 \$34217.0000 \$34217.0000 \$34217.0000 \$34217.0000 \$34217.0000 \$34217.0000 \$34217.0000 \$34217.0000 \$34217.0000 | APPOINTED | NO N | 03/05/17 | 057 057 057 057 057 057 057 057 057 057 |
| CUBIAS CUCCURULLO CURTIS D'AQUILA DE LA CRUZ DEFRANCO DEMARCO DROGON DUPREE ECKERT FERRAIOLI FLENING FLYNN FOMINYKH FRACCHIOLLA GADISON GALLAGHER GALLO GERAGHTY GILLESPIE | KATHY | 53053 53053 53053 53053 53053 53053 53053 53053 53053 53053 53053 53053 53053 53053 53053 53053 53053 | \$34217.0000 | APPOINTED | NO N | 03/05/17 03/05/17 03/05/17 03/05/17 03/05/17 03/05/17 03/05/17 03/05/17 03/05/17 03/05/17 03/05/17 03/05/17 03/05/17 03/05/17 03/05/17 03/05/17 03/05/17 | 057 057 057 057 057 057 057 057 057 057 | PICKERING PIERRE PIZARO PRESTON PROSPER RAMOS JR REID RIVERA ROBINSON ROBINSON ROBINSON ROBINSON-JONES RODRIGUEZ RODRIGUEZ ROMAN ROMERO RUIZ RUIZ RUSH | JAMES V KEVIN W KREISHA K LUIS CATRESE KAYLAN L KIA S USTIN A KAITLYN E CAYMOND DAVID JASON S LIFREDO J JONATHAN M XAVIER ANTHONY W CRAIG KREIGHT KIATLES KAITLYN CRAIG K KIATLES K K KIATLES K K K K K K K K K | 53053 53053 53053 53053 53053 53053 53053 10251 53053 53053 53053 53053 53053 53053 53053 53053 53053 53053 | \$34217.0000 \$34217.0000 \$34217.0000 \$34217.0000 \$34217.0000 \$34217.0000 \$34217.0000 \$34217.0000 \$34217.0000 \$34217.0000 \$34217.0000 \$34217.0000 \$34217.0000 \$34217.0000 \$34217.0000 \$34217.0000 \$34217.0000 \$34217.0000 | APPOINTED | NO N | 03/05/17 03/05/17 03/05/17 03/05/17 03/05/17 03/05/17 03/05/17 03/05/17 03/05/17 03/05/17 03/05/17 03/05/17 03/05/17 03/05/17 03/05/17 03/05/17 03/05/17 03/05/17 03/05/17 | 057 057 057 057 057 057 057 057 057 057 |

| SPARNROFT | DANIEL | L | 53053 | \$34217.0000 | APPOINTED | NO | 03/05/17 | 057 |
|-----------------|----------|---|-------|--------------|-----------|----|----------|-----|
| ST CLAIR | JEANI | E | 53053 | \$34217.0000 | APPOINTED | NO | 03/05/17 | 057 |
| STEELE-ALLOCCO | JOANNE | | 1002C | \$83906.0000 | PROMOTED | NO | 02/26/17 | 057 |
| STEWART | DORIANO | A | 53053 | \$34217.0000 | APPOINTED | NO | 03/05/17 | 057 |
| STEWART | RENEAH | | 53053 | \$34217.0000 | APPOINTED | NO | 03/05/17 | 057 |
| STRONG | THOMAS | Α | 53053 | \$34217.0000 | APPOINTED | NO | 03/05/17 | 057 |
| STUDSRUD | MAGGIE | | 53053 | \$34217.0000 | APPOINTED | NO | 03/05/17 | 057 |
| THOMAS | JOSHUA | Ι | 53053 | \$34217.0000 | APPOINTED | NO | 03/05/17 | 057 |
| THOMAS | ORLANDO | | 53053 | \$34217.0000 | APPOINTED | NO | 03/05/17 | 057 |
| THORNTON | JOHN | | 53053 | \$34217.0000 | APPOINTED | NO | 03/05/17 | 057 |
| TORRES | GEORGE | ٧ | 53053 | \$34217.0000 | APPOINTED | NO | 03/05/17 | 057 |
| TRUJILLO | ANDREW | E | 53053 | \$34217.0000 | APPOINTED | NO | 03/05/17 | 057 |
| ULYSSE | YVES | F | 53053 | \$34217.0000 | APPOINTED | NO | 03/05/17 | 057 |
| VALLE | IAN | Α | 53053 | \$34217.0000 | APPOINTED | NO | 03/05/17 | 057 |
| VAN FOSSEN | RUSSELL | G | 53053 | \$34217.0000 | APPOINTED | NO | 03/05/17 | 057 |
| VEGA | CHRISTOP | | 53053 | \$34217.0000 | APPOINTED | NO | 03/05/17 | 057 |
| VENANCIO HUERTA | FERNANDO | | 53053 | \$34217.0000 | APPOINTED | NO | 03/05/17 | 057 |
| VERAS | NICHOLAS | М | 53053 | \$34217.0000 | APPOINTED | NO | 03/05/17 | 057 |
| VOGES | KYLE | J | 53053 | \$34217.0000 | APPOINTED | NO | 03/05/17 | 057 |
| WATKINS | KIRA | L | 53053 | \$34217.0000 | APPOINTED | NO | 03/05/17 | 057 |
| WILLIAMS | ALYSSA | M | 53053 | \$34217.0000 | APPOINTED | NO | 03/05/17 | 057 |
| WILLIAMS | MICHELLE | A | 10251 | \$37251.0000 | APPOINTED | NO | 03/05/17 | 057 |
| WUNSCH | MARIA | K | 53053 | \$34217.0000 | APPOINTED | NO | 03/05/17 | 057 |
| YANG | JIN HUAN | | 53053 | \$34217.0000 | APPOINTED | NO | 03/05/17 | 057 |
| YARUSSO | JOHN | J | 70310 | \$85292.0000 | RETIRED | NO | 12/15/16 | 057 |
| YOUNG | TIMOTHY | | 53053 | \$34217.0000 | APPOINTED | NO | 03/05/17 | 057 |
| ZIENKOWICZ | MARTIN | | 53053 | \$34217.0000 | APPOINTED | NO | 03/05/17 | 057 |

NYC DEPT OF VETERANS' SERVICES FOR PERIOD ENDING 03/24/17

| NAME | | | NUM | SALARY | ACTION | PROV | EFF DATE | AGENCY |
|--------|-------|----|-------|--------------|-----------|------|----------|--------|
| THOMAS | TANYA | T. | 56058 | \$55000.0000 | APPOINTED | YES | 03/05/17 | 063 |

ADMIN FOR CHILDREN'S SVCS FOR PERIOD ENDING 03/24/17

| | | | TITLE | | | | | |
|---------------|----------|---|-------|---------------|-----------|------|----------|--------|
| NAME | | | NUM | SALARY | ACTION | PROV | EFF DATE | AGENCY |
| ADAMS JR | RICHARD | Α | 10251 | \$35167.0000 | RESIGNED | NO | 03/13/17 | 067 |
| AGUILAR-FABRE | ANAIS | M | 30086 | \$57945.0000 | RESIGNED | YES | 03/05/17 | 067 |
| ARRINGTON | QUALIYAH | В | 52408 | \$67980.0000 | APPOINTED | YES | 03/06/17 | 067 |
| AYUBA | RALIAT | | 50910 | \$71669.0000 | APPOINTED | YES | 03/05/17 | 067 |
| BARCENE | EILEEN | J | 56057 | \$53559.0000 | RESIGNED | YES | 03/12/17 | 067 |
| BARRANCA | SARAH | В | 12627 | \$73389.0000 | APPOINTED | NO | 09/18/16 | 067 |
| BEDNAR | GENAI | R | 10056 | \$74756.0000 | INCREASE | YES | 03/05/17 | 067 |
| BRISTOL | NICHOLA | | 5245A | \$39777.0000 | APPOINTED | NO | 03/12/17 | 067 |
| BROWN | JEANNIE | S | 52366 | \$54720.0000 | RESIGNED | NO | 03/05/17 | 067 |
| BROWN | SHARITA | N | 52367 | \$62734.0000 | INCREASE | YES | 02/26/17 | 067 |
| BROWN | SHARITA | N | 52366 | \$54720.0000 | APPOINTED | NO | 02/26/17 | 067 |
| BURKE | ROSE | L | 52366 | \$54720.0000 | RESIGNED | NO | 03/12/17 | 067 |
| CAMPBELL | MAYLIN | S | 10056 | \$74725.0000 | INCREASE | YES | 03/05/17 | 067 |
| CAPPIELLO JR | JOHN | F | 30086 | \$57944.0000 | RESIGNED | YES | 03/12/17 | 067 |
| CASTELLI | TERESA | | 52367 | \$62734.0000 | INCREASE | YES | 02/26/17 | 067 |
| CASTELLI | TERESA | | 52366 | \$54720.0000 | APPOINTED | NO | 02/26/17 | 067 |
| CERDA | CRYSTAL | | 52366 | \$47250.0000 | RESIGNED | NO | 03/12/17 | 067 |
| CHEN | FAN | | 12626 | \$55913.0000 | APPOINTED | NO | 12/11/16 | 067 |
| CORDERO | VIDIA | | 10056 | \$131123.0000 | INCREASE | YES | 03/05/17 | 067 |
| DESROSIERS | PEGGY | | 10010 | \$94900.0000 | INCREASE | YES | 03/05/17 | 067 |
| DESROSIERS | TERRI | | 52295 | \$43116.0000 | APPOINTED | NO | 05/22/16 | 067 |
| DRUSES | ANNE | H | 52366 | \$53126.0000 | RESIGNED | NO | 05/18/16 | 067 |
| DUFFY | TERESA | М | 1002E | \$125364.0000 | INCREASE | NO | 03/05/17 | 067 |
| EASON | TANIKA | M | 56058 | \$50362.0000 | APPOINTED | YES | 03/15/17 | 067 |
| EL-SAIEH | NADIA | | 52367 | \$80146.0000 | APPOINTED | NO | 01/29/17 | 067 |
| ELLIOTT | DENISE | F | 70810 | \$34666.0000 | APPOINTED | NO | 10/02/16 | 067 |
| ESPINOSA | MONICA | | 52366 | \$51315.0000 | RESIGNED | NO | 03/12/17 | 067 |
| ESTRADA | DEAN | R | 10056 | \$74595.0000 | INCREASE | YES | 03/05/17 | 067 |
| ESTRADA | MELISSA | | 52366 | \$54720.0000 | RESIGNED | NO | 03/05/17 | 067 |
| FAIRLEY | KENYA | М | 10056 | \$110854.0000 | RESIGNED | YES | 11/20/16 | 067 |
| FRASER | NATALIE | L | 52366 | \$51315.0000 | RESIGNED | NO | 02/14/17 | 067 |
| GALARZA | SONIA | | 10056 | \$93167.0000 | INCREASE | YES | 01/22/17 | 067 |
| GLENN | SHAWN | R | 56057 | \$44000.0000 | APPOINTED | YES | 02/26/17 | 067 |
| GORDON | SHACORA | Т | 5245A | \$39777.0000 | APPOINTED | NO | 03/12/17 | 067 |
| GRIFFIN | STEVEN | | 5245A | \$39777.0000 | APPOINTED | NO | 03/12/17 | 067 |
| HALILU | SAKINA | | 52367 | \$62734.0000 | INCREASE | YES | 02/12/17 | 067 |
| HALILU | SAKINA | | 52366 | \$54720.0000 | APPOINTED | NO | 02/12/17 | 067 |
| HANSELL | DAVID | Α | 94518 | \$226366.0000 | APPOINTED | YES | 03/05/17 | 067 |
| HARRIS | TAMARA | | 95600 | \$89640.0000 | INCREASE | YES | 01/22/17 | 067 |
| | | | | | | | | |

ADMIN FOR CHILDREN'S SVCS

FOR PERIOD ENDING 03/24/17

| | | | TITLE | | | | | |
|----------------|----------|---|-------|---------------|------------|------|----------|--------|
| NAME | | | NUM | SALARY | ACTION | PROV | EFF DATE | AGENCY |
| HASSEN | SHERENE | Ι | 10010 | \$93012.0000 | INCREASE | YES | 03/05/17 | 067 |
| JARMAN | WILLIAM | В | 30087 | \$88808.0000 | RESIGNED | YES | 03/14/17 | 067 |
| JEW | ROBERT | S | 12626 | \$55913.0000 | APPOINTED | NO | 12/11/16 | 067 |
| JIN | DAYU | | 5245A | \$39777.0000 | APPOINTED | NO | 03/12/17 | 067 |
| JOSEPH | DALE | P | 95670 | \$127518.0000 | INCREASE | YES | 02/19/17 | 067 |
| KING | SEAN | E | 21744 | \$75145.0000 | TERMINATED | YES | 03/05/17 | 067 |
| KIOKO | MARIA | M | 10056 | \$77147.0000 | RESIGNED | YES | 11/30/16 | 067 |
| KOW | DAVID | | 12749 | \$41139.0000 | RESIGNED | NO | 02/19/17 | 067 |
| KUNG | RAYMOND | | 12626 | \$55913.0000 | APPOINTED | NO | 12/11/16 | 067 |
| LABARRIE | JULIETTE | | 10251 | \$38003.0000 | RESIGNED | NO | 03/05/17 | 067 |
| LAWANI | RISICATU | | 5245A | \$39777.0000 | APPOINTED | NO | 03/12/17 | 067 |
| LAYNE | TIMOTHY | Α | 70810 | \$34666.0000 | APPOINTED | NO | 10/02/16 | 067 |
| MALARCHER | NICOLE | D | 12626 | \$58099.0000 | RESIGNED | NO | 03/18/17 | 067 |
| MALIKOVA | ALEXANDR | Α | 12627 | \$63817.0000 | APPOINTED | NO | 09/18/16 | 067 |
| MARO | DAVID | M | 12627 | \$75591.0000 | RESIGNED | NO | 02/26/17 | 067 |
| MCCOY-WILLIAMS | BONNIE | S | 52408 | \$88385.0000 | INCREASE | YES | 02/26/17 | 067 |
| MIRANDA | ANGELA | | 10124 | \$49284.0000 | APPOINTED | NO | 10/30/16 | 067 |
| MUI | PATRICK | | 10251 | \$43039.0000 | APPOINTED | YES | 10/02/16 | 067 |
| NALLS | JEREMIAH | L | 52366 | \$54720.0000 | RESIGNED | NO | 03/12/17 | 067 |
| NIGRO | CONSTANC | | 06771 | \$62192.0000 | RESIGNED | YES | 03/03/17 | 067 |

| NOVIKOV | ROMAN | | 52366 | \$54720.0000 | RESIGNED | NO | 03/05/17 | 067 |
|------------|----------|---|-------|---------------|-----------|-----|----------|-----|
| OLORUNTOBA | ABDUL | | 52367 | \$62817.0000 | RETIRED | NO | 03/05/17 | 067 |
| OMOREGIE | ITOHAN | Α | 10056 | \$103349.0000 | INCREASE | YES | 10/23/16 | 067 |
| PEACOCK | ADEYINKA | M | 5245A | \$39777.0000 | APPOINTED | NO | 03/12/17 | 067 |
| PRESSA | JASMINE | | 30087 | \$58716.0000 | INCREASE | YES | 03/12/17 | 067 |
| QUINN JR | JAMES | С | 30087 | \$76275.0000 | INCREASE | YES | 03/12/17 | 067 |
| QUINONES | TAINA | J | 52366 | \$47250.0000 | RESIGNED | YES | 03/03/17 | 067 |
| RANDON | SIASHA | D | 52366 | \$54720.0000 | RESIGNED | NO | 03/05/17 | 067 |
| RODRIGUEZ | RACHEL | | 52366 | \$51315.0000 | RESIGNED | NO | 03/12/17 | 067 |
| RODULFO | SHAVON | E | 56058 | \$57916.0000 | APPOINTED | YES | 02/12/17 | 067 |
| ROJAS | JUSTIN | L | 70810 | \$32435.0000 | RESIGNED | NO | 03/06/17 | 067 |
| ROSADO | JOANNA | I | 52295 | \$38617.0000 | RESIGNED | NO | 03/02/17 | 067 |
| ROSENTHAL | ALANA | | 30087 | \$66326.0000 | INCREASE | YES | 02/05/17 | 067 |
| RUIZ | KEVIN | J | 30087 | \$58716.0000 | INCREASE | YES | 03/12/17 | 067 |
| SANCHEZ | ALYSSA | M | 52408 | \$67980.0000 | APPOINTED | YES | 03/12/17 | 067 |
| SARANIERO | FRANCESC | | 52366 | \$54720.0000 | RESIGNED | NO | 03/05/17 | 067 |
| | | | | | | | | |

LATE NOTICE

HUMAN RESOURCES ADMINISTRATION

■ INTENT TO AWARD

Human Services/Client Services

SHELTER SERVICES FOR HOMELESS FAMILIES AT ABYSSINIAN HOUSE - Negotiated Acquisition - Other -PIN#07117N0006001 - Due 4-22-17 - at 2:00 P.M.

For Informational purposes only

The Department of Homeless Services (DHS) intends to enter into a Negotiated Acquisition (NA) with the following vendor: SOBRO

Term: 2/1/201616 - 6/30/2017 Amount: \$2,416,412.00

This is a Negotiated Acquisition contract with SOBRO as the assigned provider for the provision of services for Homeless Families, at Abyssinian House-Tier II, at 139-43 West 138th Street, New York, NY. The contract is needed to provide continued services, as the new provider has taken over February 1, 2016. The original provider and owner of the building engaged SOBRO to take over operations of the site. Organizations that believe they are qualified to provide these services, or are interested in similar future procurements, may express their interest by filing with the New York City Vendor Enrollment Center at (212) 857-1680, or via email at vendor enrollment @cityhall. nyc.gov. For Human Services contracts, go to http://www.nyc.gov/html/ hhsaccelerator/htm/roadmap/roadmap.shtml.

Use the following address unless otherwise specified in notice, to secure, examine or submit bid/proposal documents, vendor prequalification and other forms; specifications/blueprints; other information; and for opening and reading of bids at date and time specified above.

Human Resources Administration, 150 Greenwich Street, 37th Floor, New York, NY 10007. Paul Romain (929) 221-5555; Fax: (929) 221-0757; romainp@hra.nyc.gov

≠ a17-21

TEACHER'S RETIREMENT SYSTEM

■ SOLICITATION

Services (other than human services)

MANAGE SECURITY SERVICE PROVIDER (MSSP) -

Competitive Sealed Proposals - Specifications cannot be made sufficiently definite - PIN#RFP-751- Due 5-10-17 at 5:00 P.M.

Use the following address unless otherwise specified in notice, to secure, examine or submit bid/proposal documents, vendor prequalification and other forms; specifications/blueprints; other information; and for opening and reading of bids at date and time specified above.

Teacher's Retirement System, 55 Water Street, 17th Floor, New York, NY

10041. TRS Procurement Unit (212) 510-3525; Fax: (212) 612-5650; procurement@trs.nyc.ny.us