THE CITY RECO Official Journal of The City of New York THE CITY RECORD U.S.P.S.0114-660 Printed on paper containing 30% post-consumer material

VOLUME CXLI NUMBER 69

THURSDAY, APRIL 10, 2014

Price: \$4.00

TABLE OF CONTENTS

PUBLIC HEARINGS AND MEETINGS
Borough President - Manhattan
City Planning Commission1225
City University1226
Citywide Administrative Services1226
Community Boards1226
Comptroller
Transportation

COURT NOTICES

Supreme Court
<i>Kings County</i>
<i>Queens County</i>
See Court Notice Maps 1244 - 1252

PROPERTY DISPOSITION

Citywide Administrative Services1232
Office of Citywide Purchasing
Police
Taxi and Limousine Commission1232
PROCUREMENT
Administration for Children's Services 1233
City University
City University
Citywide Administrative Services1234

Financial Information Services Agency 1235
Health and Hospitals Corporation1235
Metroplus Health Plan
Health and Mental Hygiene
Agency Chief Contracting Officer 1235
Housing Authority
Purchasing
Supply Management
Human Resources Administration1236
Agency Chief Contracting Officer 1236
Contract Management
Parks and Recreation1236
Capital Projects
Revenue and Concessions
Sanitation
Agency Chief Contracting Officer 1236
School Construction Authority
Contract Administration
Triborough Bridge and Tunnel Authority. 1237
AGENCY RULES
Buildings
SPECIAL MATERIALS
City Planning
Comptroller
Cultural Affairs

Office of Management And Budget 1239

LATE NOTICES

Board Of Standards And Appeals 1240

Housing Preservation And Development .1239

THE CITY RECORD **BILL DE BLASIO** Mayor

STACEY CUMBERBATCH

Commissioner, Department of Citywide Administrative Services

> ELI BLACHMAN Editor, The City Record

Published Monday through Friday, except legal holidays by the Department of Citywide Administrative Services of the City of New York under Authority of Section 1066 of the New York City Charter.

Subscription-\$500 a year; daily, \$4.00 a copy (\$5.00 by mail). Periodicals Postage Paid at New York, N.Y. POSTMASTER: Send address changes to THE CITY RECORD, 1 Centre Street, 17th Floor, New York, N.Y. 10007-1602

Editorial Office, 1 Centre Street, 17th Floor, New York NY 10007-1602 (212) 386-0055

Subscription Changes/Information, 1 Centre Street, 17th Floor, New York N.Y. $10007\text{-}1602,\ (212)\ 386\text{-}0055$

The City of New York Home Page provides Internet access via the world wide web to THE DAILY CITY RECORD http://www.nyc.gov/cityrecord

PUBLIC HEARINGS AND MEETINGS

See Also: Procurement; Agency Rules

BOROUGH PRESIDENT - MANHATTAN

MEETING

The Manhattan Borough Board will meet Thursday, April 17, 2014, at 8:30 A.M. at the Safe Horizon Manhattan Child Advocacy Center, 1753 Park Ave., 2nd Floor. The meeting will include a vote on a resolution

supporting Int. No. 1183, a Local Law to amend the administrative code of the City of New York, in relation to after-hours work authorization.

• a10-17

CITY PLANNING COMMISSION

PUBLIC HEARINGS

NOTICE IS HEREBY GIVEN that resolutions have been adopted by the City Planning Commission scheduling public hearings on the following matters to be held in Spector Hall, 22 Reade Street, New York, NY, on Wednesday, April 23, 2014 at 10:00 A.M.

> BOROUGH OF STATEN ISLAND No. 1 ALBOURNE AVENUE DEMAPPING

CD 3 C 090248 MMR IN THE MATTER OF an application submitted by Frank Sarcona and the New York City Department of Environmental Protection pursuant to Sections 197-c and 199 of the New York City Charter for an amendment to the City Map involving:

- the elimination of a portion of Albourne Avenue between Maguire Avenue and Minturn Avenue; and
- the adjustment of grades necessitated thereby;

including authorization for any acquisition or disposition of real property related thereto, in accordance with Map No. 4216 dated December 10, 2008 and signed by the Borough President.

> BOROUGH OF QUEENS No. 2 **BOARD OF ELECTION OFFICE SPACE**

CD 6

1226

N 140292 PXQ

IN THE MATTER OF a Notice of Intent to acquire office space submitted by the Department of Citywide Administrative Services, pursuant to Section 195 of the New York City Charter for use of property located at 118-35 Queens Boulevard (Block 2270, Lot 41) (Board of Election offices).

No. 3 118-35 QUEENS BOULEVARD DCAS OFFICE SPACE

N 140293 PXQ

CD 6 IN THE MATTER OF a Notice of Intent to acquire office space submitted by the Department of Citywide Administrative Services, pursuant to Section 195 of the New York City Charter for use of property located at 118-35 Queens Boulevard (Block 2270, Lot 41) (Department of Citywide Administrative Services offices).

YVETTE V. GRUEL, Calendar Officer City Planning Commission 22 Reade Street, Room 2E New York, New York 10007 Telephone (212) 720-3370

• a10-23

CITY UNIVERSITY

PUBLIC HEARINGS

Board of Trustees

The Annual Queens Borough Hearing will take place on Monday, April 28, 2014 at 5:00 P.M., Queens Borough Hall, Room 213, at 120-55 Queens Boulevard, Kew Gardens, N.Y. 11424.

• a10

CITYWIDE ADMINISTRATIVE SERVICES

PUBLIC HEARINGS

NOTICE IS HEREBY GIVEN THAT A REAL PROPERTY ACQUISITIONS AND DISPOSITIONS PUBLIC HEARING, in accordance with Section 824 of the New York City Charter, will be held on Wednesday April 23, 2014 at 10:00 A.M., 22 Reade Street, 2nd floor conference room, Borough of Manhattan.

IN THE MATTER OF an amendment for the City of New York, as tenant, of approximately 86,841 rentable square feet of office space in the building located at 80 Maiden Lane (Block 42, Lot 31), in the Borough of Manhattan, for the Department of Investigation to use as its headquarters. The lease amendment will provide for the leasing of an additional 7,693 square feet of office space on part of the 14th floor.

The proposed amendment shall provide tenancy on part of the 14th floor for a period from July 1, 2014 until July 31, 2025, at an annual base rental of \$345,644.00 per annum from July 1, 2014 until June 30, 2019 and \$396,747 per annum from July 1, 2019 until July 31, 2025.

The Landlord will paint the 14th floor premises and clean the carpet at its sole cost and expense.

Tenant may terminate on 6 months period notice effective on June 30, 2016 and again on June 30, 2022. If the tenant terminates on June 30, 2016, the tenant will owe the landlord \$60,996.

IN THE MATTER OF a lease for The City of New York, as Tenant, of approximately 11,707 rentable square feet of space on part of the second (2nd) floor in a building located at 135 Canal Street (Block 527, Lots 1, 5 & 8), in the Borough of Staten Island, for the Department of Health and Mental Hygiene to use as offices, or for such other use as the Commissioner of the Department of Citywide Administrative Services may determine.

The proposed use was approved by the City Planning Commission pursuant to NYC Charter Section 195 on December 18, 2013 (CPC Applic. No N 140186 PXR Public Hearing Cal No 14).

The proposed lease shall be for a period of fifteen (15) years, two months from substantial completion of work, at an annual rent of \$263,407.50 (\$22.50 per square foot), for the first five (5) years, \$289,748.25 (\$24.75 per square foot) for the next five (5) years, and \$319,015.75 (\$27.25 per square foot) for the last five (5) years, payable in equal monthly installments at the end of each month.

The lease may be terminated by the Tenant in whole or in part on the second (2nd) anniversary of the commencement date provided Tenant gives the Landlord one hundred eighty (180) days prior written notice. In the event that the lease is terminated by the Tenant, the Tenant

shall pay to the Landlord the unamortized portion over ten (10) years of Landlord's contribution to the cost for the Tenant Work and the Tenant's Representatives' commission.

The Tenant shall have the right to renew the lease for a period of five (5) years at an annual rent of 95% of Fair Market Value.

Further information, including public inspection of the proposed lease may be obtained at One Centre Street, Room 2000 North, New York, N.Y. 10007. To schedule an inspection, please contact Chris Fleming at (212) 386-0315.

Individuals requesting Sign Language Interpreters should contact the Mayor's Office of Contract Services, Public Hearings Unit, 253 Broadway, 2nd Floor, New York, N.Y. 10007, (212) 788-7490, no later than SEVEN (7) BUSINESS DAYS PRIOR TO THE PUBLIC HEARING. TDD users should call VERIZON relay services.

• a10

COMMUNITY BOARDS

PUBLIC HEARINGS

PUBLIC NOTICE IS HEREBY GIVEN that the following matters have been scheduled for public hearing by Community Board:

BOROUGH OF BROOKLYN

COMMUNITY BOARD NO. 02 - Wednesday, April 16, 2014 at 6:00 P.M., NYU Polytechnic School of Engineering, Dibner Building, 5 MetroTech Center (off of the Commons), Brooklyn, NY

BSA# 46-14-BZ 252-260 Atlantic Avenue

IN THE MATTER OF an application filed at the Board of Standards and Appeals for a special permit to allow the operation of a physical culture establishment in portions of the cellar and ground floor of a commercial building under construction at 252-260 Atlantic Avenue. Community Board 2 is holding this hearing to provide the public the opportunity to comment on this proposed application.

a10-16

PUBLIC NOTICE IS HEREBY GIVEN that the following matters have been scheduled for public hearing by Community Board: BOROUGH OF BROOKLYN

COMMUNITY BOARD NO. 11 - Thursday, April 10, 2014 at 7:30 P.M., Bensonhurst Center for Rehabilitation and Healthcare, 1740 84th Street, Queens NY

BSA# 921-57-BZ 6602 New Utrecht Avenue **IN THE MATTER OF** the applicant is seeking to extend the term of the variance for ten (10) years.

BSA# 30-14-BZ 6101 16th Avenue IN THE MATTER OF the applicant is seeking a proposed enlargement to an existing school building.

a4-1	0
------	---

COMPTROLLER

PUBLIC HEARINGS

NOTICE IS HEREBY GIVEN that a Public Hearing will be held in the Municipal Building, One Centre Street, Room 2500 North on April 18, 2014 at 10:00 A.M. on the matter of a proposed contract between the Office of the Comptroller and the Bank of New York Mellon, 1 Wall Street, New York, NY 10286 for the provision of Fiscal Agent, Tender Agent and Escrow Agent Services. The term of the contract will be for four (4) years and will end on March 31, 2018 with options to renew. The amount of the contract is \$1,400,000. PIN 01514ACCT003

The proposed contractor was selected pursuant to a competitive sealed process in accordance with Section 3-03 of the PPB Rules.

A copy of the contract, or excerpts thereof, can be seen at the Office of the Comptroller, One Centre Street, Room 2500 North, NY, NY 10007, during business hours Monday through Friday excluding holidays, up until the date and time of the hearing.

Written notices to testify should be sent to Ms. Maria Nicola Castiglione, One Centre Street, Room 2500 North, New York, NY 10007 or via email to accountrfps@comptroller.nyc.gov.

TRANSPORTATION

PUBLIC HEARINGS

NOTICE IS HEREBY GIVEN, pursuant to law, that the following proposed revocable consents, have been scheduled for a public hearing by the New York City Department of Transportation. The hearing will be held at 55 Water Street, 9th Floor, Room 945 commencing at 2:00 P.M. on Wednesday, April 23, 2014. Interested parties can obtain copies of proposed agreements or request sign-language interpreters (with at least seven days prior notice) at 55 Water Street, 9th Floor SW, New York, NY 10041, or by calling (212) 839-6550.

#1 IN THE MATTER OF a proposed revocable consent authorizing Amherst Cortland Condominium to construct, maintain and use a ramp on the south sidewalk of West 110th Street, west of Broadway, in the Borough of Manhattan. The proposed revocable consent is for a term of ten years from the date of Approval by the Mayor to June 30, 2024 and provides among other terms and conditions for compensation payable to the City according to the following schedule:

From the Approval Date to June 30, 2024 - \$25/per annum

the maintenance of a security deposit in the sum of \$7,500 and the insurance shall be in the amount of One Million Dollars (\$1,000,000) per occurrence, and Two Million Dollars (\$2,000,000) aggregate.

#2 IN THE MATTER OF a proposed revocable consent authorizing B. B. D. & B., Inc. to construct, maintain and use a fenced-in area on the north sidewalk of East 72^{nd} Street, between Second Avenue and Third Avenue, in the Borough of Manhattan. The proposed revocable consent is for a term of ten years from the date of Approval by the Mayor to June 30, 2024 and provides among other terms and conditions for compensation payable to the City according to the following schedule:

From the Approval Date to June 30, 2024 - \$124/per annum

the maintenance of a security deposit in the sum of \$3,000 and the insurance shall be in the amount of One Million Dollars (\$1,000,000) per occurrence, and Two Million Dollars (\$2,000,000) aggregate

#3 IN THE MATTER OF a proposed revocable consent authorizing CSC Trust LLC to construct, maintain and use steps and fencedin planted areas on the south sidewalk of East 61st Street, between Lexington Avenue and Third Avenue, in the Borough of Manhattan. The proposed revocable consent is for a term of ten years from the date of Approval by the Mayor to June 30, 2024 and provides among other terms and conditions for compensation payable to the City according to the following schedule:

From the date of Approval by the Mayor to June 30, 2014 - \$656/annum

For the period July 1, 2014 to June 30, 2015 - \$671
For the period July 1, 2015 to June 30, 2016 - \$686
For the period July 1, 2016 to June 30, 2017 - \$701
For the period July 1, 2017 to June 30, 2018 - \$716
For the period July 1, 2018 to June 30, 2019 - \$731
For the period July 1, 2019 to June 30, 2020 - \$746
For the period July 1, 2020 to June 30, 2021 - \$761
For the period July 1, 2021 to June 30, 2022 - \$776
For the period July 1, 2022 to June 30, 2023 - \$791
For the period July 1, 2023 to June 30, 2024 - \$806

the maintenance of a security deposit in the sum of \$5,000 and the insurance shall be the amount of One Million Dollars (1,000,000) per occurrence, and two Million Dollars (\$2,000,000) aggregate.

#4 IN THE MATTER OF a proposed revocable consent authorizing Downtown Brooklyn Partnership, Inc. to continue to maintain and use an entrance detail together with steps on the south sidewalk of Hanson Place, west of South Portland Avenue, in the Borough of Brooklyn. The proposed revocable consent is for a term of ten years from July 1, 2014 to June 30, 2024 and provides among other terms and conditions for compensation payable to the City according to the following schedule:

For the period July 1, 2014 to June 30, 2015 - \$430 For the period July 1, 2015 to June 30, 2016 - \$442 For the period July 1, 2016 to June 30, 2017 - \$454 For the period July 1, 2017 to June 30, 2018 - \$466 For the period July 1, 2018 to June 30, 2020 - \$470 For the period July 1, 2019 to June 30, 2020 - \$490 For the period July 1, 2020 to June 30, 2021 - \$502 For the period July 1, 2021 to June 30, 2022 - \$514 For the period July 1, 2022 to June 30, 2023 - \$526 For the period July 1, 2023 to June 30, 2024 - \$538

the maintenance of a security deposit in the sum of 4,000 and the insurance shall be the amount of One Million Dollars (1,000,000) per occurrence, and Two Million Dollars (2,000,000) aggregate.

#5 IN THE MATTER OF a proposed revocable consent authorizing The Jamaica Hospital to continue to maintain and use two (2) conduits

under, across and along 135th Street and 89th Avenue, in the Borough of Queens. The proposed revocable consent is for a term of ten years from July 1, 2014 to June 30, 2024 and provides among other terms and conditions for compensation payable to the City according to the following schedule:

For the period July 1, 2014 to June 30, 2015 - \$10,467
For the period July 1, 2015 to June 30, 2016 - \$10,765
For the period July 1, 2016 to June 30, 2017 - \$11,063
For the period July 1, 2017 to June 30, 2018 - \$11,361
For the period July 1, 2018 to June 30, 2019 - \$11,659
For the period July 1, 2019 to June 30, 2020 - \$11,957
For the period July 1, 2020 to June 30, 2021 - \$12,255
For the period July 1, 2021 to June 30, 2022 - \$12,553
For the period July 1, 2022 to June 30, 2023 - \$12,851
For the period July 1, 2023 to June 30, 2024 - \$13,149

the maintenance of a security deposit in the sum of \$13,200 and the insurance shall be the amount of One Million Dollars (\$1,000,000) per occurrence, and Two Million Dollars (\$2,000,000) aggregate.

#6 IN THE MATTER OF a proposed revocable consent authorizing Michael Man-Ho Au to continue to maintain and use an electrical snowmelting system under the south sidewalk of East 64th Street, between Lexington Avenue and Third Avenue, in the Borough of Manhattan. The proposed revocable consent is for a term of ten years from July 1, 2014 to June 30, 2024 and provides among other terms and conditions for compensation payable to the City according to the following schedule:

For the period July 1, 2014 to June 30, 2015 - \$1,505
For the period July 1, 2015 to June 30, 2016 - \$1,548
For the period July 1, 2016 to June 30, 2017 - \$1,591
For the period July 1, 2017 to June 30, 2018 - \$1,634
For the period July 1, 2018 to June 30, 2019 - \$1,677
For the period July 1, 2019 to June 30, 2020 - \$1,720
For the period July 1, 2020 to June 30, 2021 - \$1,763
For the period July 1, 2021 to June 30, 2022 - \$1,806
For the period July 1, 2022 to June 30, 2023 - \$1,849
For the period July 1, 2023 to June 30, 2024 - \$1,892

the maintenance of a security deposit in the sum of \$7,000 and the insurance shall be the amount of One Million Dollars (\$1,000,000) per occurrence, and Two Million Dollars (\$2,000,000) aggregate.

#7 IN THE MATTER OF a proposed revocable consent authorizing Tennfort Corporation to continue to maintain and use planted areas on the east sidewalk of Fifth Avenue, north of East 85th Street, in the Borough of Manhattan. The proposed revocable consent is for a term of ten years from July 1, 2014 to June 30, 2024 and provides among other terms and conditions for compensation payable to the City according to the following schedule:

For the period from July 1, 2014 to June 30, 2024 - \$1,709/per annum.

the maintenance of a security deposit in the sum of \$3,000 and the insurance shall be the amount of One Million Dollars (\$1,000,000) per occurrence, and Two Million Dollars (\$2,000,000) aggregate.

#8 IN THE MATTER OF a proposed revocable consent authorizing Timothy Greatorex & Deborah Greatorex to construct, maintain and use a stoop and a fenced-in area on the north sidewalk of East 51st Street, between Second Avenue and First Avenue, in the Borough of Manhattan. The proposed revocable consent is for a term of ten years from the date of Approval by the Mayor to June 30, 2024 and provides among other terms and conditions for compensation payable to the City according to the following schedule:

From the date of Approval by the Mayor to June 30, 2014 - \$761/annum For the period July 1, 2014 to June 30, 2015 - \$780

For the period July 1, 2014 to June 30, $2015 - 3780$
For the period July 1, 2015 to June 30, 2016 - \$799
For the period July 1, 2016 to June 30, 2017 - \$818
For the period July 1, 2017 to June 30, 2018 - \$837
For the period July 1, 2018 to June 30, 2019 - \$856
For the period July 1, 2019 to June 30, 2020 - \$875
For the period July 1, 2020 to June 30, 2021 - \$894
For the period July 1, 2021 to June 30, 2022 - \$913
For the period July 1, 2022 to June 30, 2023 - \$932
For the period July 1, 2023 to June 30, 2024 - \$951

the maintenance of a security deposit in the sum of \$5,000 and the insurance shall be the amount of One Million Dollars (\$1,000,000) per occurrence, and Two Million Dollars (\$2,000,000) aggregate

#9 IN THE MATTER OF a proposed revocable consent authorizing The Union Theological Seminary in the City of New York to continue to maintain and use a tunnel under and across Claremont Avenue north of West 120th Street, in the Borough of Manhattan. The proposed revocable consent is for a term of ten years from July 1, 2014 to June 30, 2024 provides among other terms and conditions for compensation payable to the City according to the following schedule:

For the period July 1, 2014 to June 30, 2015 - \$7,406 For the period July 1, 2015 to June 30, 2016 - \$7,617 For the period July 1, 2015 to June 30, 2017 - \$7,828

a3-23

COURT NOTICES

SUPREME COURT

KINGS COUNTY

NOTICE

KINGS COUNTY IA PART 89 NOTICE OF PETITION INDEX NUMBER 4703/14

IN THE MATTER OF the Application of the CITY OF NEW YORK relative to Acquiring Title in Fee Simple to Real Property for the

GRAVESEND BRANCH LIBRARY at 303 Avenue X,

Located within the area generally bounded by Avenue X on the south, West $1^{\rm st}$ Street on the east, Southgate Court on the north, and Stryker Street on the west, in the Borough of Brooklyn, City and State of New York.

PLEASE TAKE NOTICE that the Corporation Counsel of the City of New York intends to make application to the Supreme Court of the State of New York, Kings County, IA Part 89, for certain relief. The application will be made at the following time and place: At 360 Adams Street, in the Borough of Brooklyn, City and State of New York, on April 24, 2014 at 2:30 P.M., or as soon thereafter as counsel can be heard.

The application is for an order:

- 1) authorizing the City to file an acquisition map in the Office of the City Register;
- 2) directing that upon the filing of said map, title to the property sought to be acquired shall vest in the City;
- 3) providing that just compensation therefor be ascertained and determined by the Supreme Court without a jury; and
- 4) providing that notices of claim must be served and filed within one calendar year from the date of service of the Notice of Acquisition for this proceeding.

The City of New York, in this proceeding, intends to acquire title in fee simple absolute to certain real property where not heretofore acquired for the same purpose, for the continued operation of the Gravesend Branch Public Library in the Borough of Brooklyn, City and State of New York.

The description of the real property to be acquired is as follows:

Beginning at a point on the northerly line of the said Avenue X, said point being distant 110.00 feet westerly from the intersection of the northerly line of the said Avenue X with the westerly line of the said West 1^{st} Street;

Running thence westwardly and along the northerly line of the said Avenue X, for 70.00 feet to a point;

Thence, northwardly, forming an interior angle of $90^{\circ}00'00''$ with the previous course and parallel with the westerly line of the said West 1st Street, for 100.00 feet to a point;

Thence, eastwardly, forming an interior angle of $90^{\circ}00'00$ " with the previous course and parallel with the northerly line of the said Avenue X, for 35.00 feet to a point;

Thence, northwardly, forming an interior angle of $270^{\circ}00'00$ " with the previous course and parallel with the westerly line of the said West 1st Street, for 100.00 feet to a point on the southerly line of the said Southgate Court;

Thence, eastwardly, forming an interior angle of $90^{\circ}00'00$ " with the previous course and along the southerly line of the said Southgate Court, for 25.00 feet to a point;

Thence, southwardly, forming an interior angle of $90^{\circ}00'00"$ with the previous course and parallel with the westerly line of the said West 1st Street, for 100.00 feet to a point;

Thence, eastwardly, forming an interior angle of $270^{\circ}00'00$ " with the previous course and parallel with the northerly line of the said Avenue X, for 10.00 feet to a point;

Thence, southwardly, forming an interior angle of $90^\circ00'00"$ with the previous course and parallel with the westerly line of the said West $1^{\rm st}$ Street, for 100.00 feet back to the point of beginning.

The real property to be acquired is located between Avenue X (80 feet wide) and Southgate Court (50 feet wide) and between West 1st Street (60 feet wide) and Stryker Street (60 feet wide), in which all streets mentioned are as laid out on the "City Map" of the City of New York, Borough of Brooklyn.

The property consists of tax lot 96 and is bounded by tax lots 79, 82, 94 and 99 in the Brooklyn tax block 7174 as shown on the "Tax Map" of the City of New York, Borough of Brooklyn, as said "Tax Map" existed on June 21, 2013. The property comprises an area of approximately 9,500 square feet, or 0.21809 acres.

Surveys, maps or plans of the property to be acquired are on file in the office of the Corporation Counsel of the City of New York, 100 Church Street, New York, New York 10007.

PLEASE TAKE FURTHER NOTICE THAT, pursuant to EDPL § 402(B)(4), any party seeking to oppose the acquisition must interpose a verified answer, which must contain specific denial of each material allegation of the petition controverted by the opponent, or any statement of new matter deemed by the opponent to be a defense to the proceeding. Pursuant to CPLR 403, said answer must be served upon the office of the Corporation Counsel at least seven (7) days before the date that the petition is noticed to be heard.

Dated: New York, New York, March 27, 2014.

ZACHARY W. CARTER Corporation Counsel of the City of New York Attorney for the Condemnor 100 Church Street New York, New York 10007 Tel. (212) 356-2170

SEE MAP ON BACK PAGES

a3-16

QUEENS COUNTY

■ NOTICE

QUEENS COUNTY IA PART 13 NOTICE OF PETITION INDEX NUMBER 2334/14

IN THE MATTER OF the Application of the CITY OF NEW YORK Relative to Acquiring Title in Fee Simple to Property located in the Ozone Park area of Queens, including All or Parts of PITKIN AVENUE from Crossbay Boulevard to 97th Street; from Hawtree Street to dead end east of Hawtree Street; Hawtree Street from Pitkin Avenue to Linden Boulevard; 94th Street from Albert Road to 149th Avenue; from 149th Avenue to Linden Boulevard; 95th Street from Albert Road to 149th Avenue; From 149th Avenue to Linden Boulevard; 96th Street from 149th Avenue to Linden Boulevard; 96th Place from 149th Place to Linden Boulevard; 96th Place from Albert Road to Hawtree Street; Eckford Avenue from Centreville Street to Hawtree Street; Huron Street from Albert Road to Eckford Avenue; Raleigh Street from Albert Road to Eckford Avenue and Tahoe Street from Albert Road to Eckford Avenue, in the Borough of Queens, City and State of New York.

PLEASE TAKE NOTICE that the City of New York intends to make application to the Supreme Court of the State of New York, Queens County, IA Part 13, for certain relief.

The application will be made at the following time and place: At 88-11 Sutphin Blvd, Jamaica, New York, in the Borough of Queens, City and State of New York, on April 23, 2014 at 9:30 A.M., or as soon thereafter as counsel can be heard.

The application is for an order:

- 1) authorizing the City to file an acquisition map in the Office of the City Register;
- 2) directing that upon the filing of said map, title to the property

- sought to be acquired shall vest in the City; providing that just compensation therefore be ascertained and 3) determined by the Supreme Court without a jury; and
- providing that notices of claim must be served and filed within 4) one calendar year from the date of service of the Notice of Acquisition for this proceeding.
- The City of New York, in this proceeding, intends to acquire title in fee simple absolute to certain real property where not heretofore acquired for the same purpose, for the reconstruction of roadways, sidewalks, and curbs, the installation of new storm and sanitary sewers, and the upgrading of existing water mains, in the Borough of Queens City and State of New York.
- 6) The description of the real property to be acquired is as follows:

SITE A PITKIN AVENUE (FROM CROSS BAY BOULEVARD TO 97th

94th STREET (FROM 149th AVENUE TO LINDEN BOULEVARD) 95th STREET (FROM 149th AVENUE TO LINDEN BOULEVARD) 96th STREET (FROM 149th AVENUE TO LINDEN BOULEVARD) 96th PLACE (FROM 149th AVENUE TO LINDEN BOULEVARD)

Beginning at a point at the intersection of the easterly line of Cross Bay Boulevard (150 feet wide) with the northerly line of Pitkin Avenue (70 feet wide) as said streets are shown on Final Section No.124, Alteration Map Nos. 3527, 3570, 3886, 4270, 4966 and on Damage and Acquisition Map No. 5859, dated April 4, 2013.

No. 1 Running thence easterly along the northerly line of Pitkin Avenue for 198.99 feet to a point on the westerly line of 94th (60 feet wide);

No. 2 Running thence northerly along the westerly line of 94th Street and deflecting to the left 90 degrees 00 minutes 00.0 seconds from the last mentioned course, for 495.47 feet to a point on the southerly line of Linden Boulevard (80 feet wide);

No. 3 Running thence easterly along the southerly line of Linden Boulevard and deflecting to the right 90 degrees 00 minutes 00.0 seconds from the last mentioned course, for 60.00 feet to a point on the easterly line of 94th Street;

No. 4 Running thence southerly along the easterly line of 94th Street and deflecting to the right 90 degrees 00 minutes 00.0 seconds from the last mentioned course, for 495.47 feet to a point on the northerly line of Pitkin Avenue;

No. 5 Running thence easterly along the northerly line of Pitkin Avenue and deflecting to the left 90 degrees 00 minutes 00.0 seconds from the last mentioned course, for 200.00 feet to a point on the westerly line of 95th Street (60 feet wide);

No. 6 Running thence northerly along the westerly line of 95th Street and deflecting to the left 90 degrees 00 minutes 00.0 seconds from the last mentioned course, for 495.47 feet to a point on the southerly line of Linden Boulevard;

No. 7 Running thence easterly along the southerly line of Linden Boulevard and deflecting to the right 90 degrees 01 minutes 32.1 seconds from the last mentioned course, for 60.00 feet to a point on the easterly line of 95th Street;

No. 8 Running thence southerly along the easterly line of 95th Street and deflecting to the right 89 degrees 58 minutes 27.9 seconds from the last mentioned course, for 495.44 feet to a point on the northerly line of Pitkin Avenue;

No. 9 Running thence easterly along the northerly line of Pitkin Avenue and deflecting to the left 90 degrees 00 minutes 00.0 seconds from the last mentioned course, for 200.00 feet to a point on the westerly line of 96th Street (60 feet wide);

No. 10 Running thence northerly along the westerly line of 96th Street and deflecting to the left 90 degrees 00 minutes 00.0 seconds from the last mentioned course, for 475.93 feet to a point on the southerly line of Linden Boulevard;

No. 11 Running thence easterly along the southerly line of Linden Boulevard which is an arc of a circle with radius 1116.68 feet curving to the right which tangent deflects to the right 100 degrees 44 minutes 05.9 seconds from the last mentioned course at the said point, for 61.42 feet to a point on the easterly line of 96th Street;

No. 12 Running thence southerly along the easterly line of 96th Street and deflecting to the right 76 degrees 06 minutes 49.1 seconds from the tangent to the last mentioned course at the said point, for 462.83 feet to a point on the northerly line of Pitkin Avenue;

No. 13 Running thence easterly along the northerly line of Pitkin Avenue and deflecting to the left 90 degrees 00 minutes 00.0 seconds from the last mentioned course, for 199.93 feet to a point on the westerly line of 96th Place (60 feet wide);

No. 14 Running thence northerly along the westerly line of 96th Place and deflecting to the left 97 degrees 38 minutes 30.5 seconds from the last mentioned course, for 420.40 feet to a point on the

southerly line of Linden Boulevard;

No. 15 Running thence easterly along the southerly line of Linden Boulevard which is an arc of a circle with radius 252.10 feet curving to the left which tangent deflects to the right 119 degrees 17 minutes 43.4 seconds from the last mentioned course at the said point, for 64.86 feet to a point on the easterly line of $96^{\rm th}$ Place;

No. 16 Running thence southerly along the easterly line of 96th Place and deflecting to the right 75 degrees 26 minutes 41.9 seconds from the tangent to the last mentioned course at the said point, for 404.30 feet to a point on the northerly line of Pitkin Avenue;

No. 17 Running thence easterly along the northerly line of Pitkin Avenue and deflecting to the left 82 degrees 21 minutes 29.5 seconds from the last mentioned course, for 200.08 feet to a point on the westerly line of 97th Street (60 feet wide);

No. 18 Running thence southerly across the bed of Pitkin Avenue and deflecting to the right 90 degrees 26 minutes 47.4 seconds from the last mentioned course, for 70.00 feet to a point on the southerly line of Pitkin Avenue:

No. 19 Running thence westerly along the southerly line of Pitkin Avenue and deflecting to the right 89 degrees 33 minutes 12.6 seconds from the last mentioned course, for 200.00 feet to a point on the easterly line of 96th Place;

No. 20 Running thence southerly along the easterly line of 96th Place and deflecting to the left 90 degrees 00 minutes 00.0 seconds from the last mentioned course, for 495.47 feet to a point on the northerly line of 149th Avenue (80 feet wide);

No. 21 Running thence westerly along the northerly line of 149th Street and deflecting to the right 90 degrees 00 minutes 00.0 seconds from the last mentioned course, for 60.00 feet to a point on the westerly line of 96th Place:

No. 22 Running thence northerly along the westerly line of 96th place and deflecting to the right 90 degrees 00 minutes 00.0 seconds from the last mentioned course, for 495.47 feet to a point on the southerly line of Pitkin Avenue;

No. 23 Running thence westerly along the southerly line of Pitkin Avenue and deflecting to the left 90 degrees 00 minutes 00.0 seconds from the last mentioned course, for 200.00 feet to a point on the easterly line of 96th Street;

No. 24 Running thence southerly along the easterly line of 96th Street and deflecting to the left 90 degrees 00 minutes 00.0 seconds from the last mentioned course, for 495.47 feet to a point on the southerly line of 149th Avenue;

No. 25 Running thence westerly along the northerly line of 149th Avenue and deflecting to the right 90 degrees 00 minutes 00.0 seconds from the last mentioned course, for 60.00 feet to a point on the westerly line of 96th Street;

No. 26 Running thence northerly along the westerly line of 96th Street and deflecting to the right 90 degrees 00 minutes 00.0 seconds from the last mentioned course, for 495.47 feet to a point on the southerly line of Pitkin Avenue;

No. 27 Running thence westerly along the southerly line of Pitkin Avenue and deflecting to the left 90 degrees 00 minutes 00.0 seconds from the last mentioned course, for 200.00 feet to a point on the easterly line of 95th Street;

No. 28 Running thence southerly along the easterly line of 95th Street and deflecting to the left 90 degrees 00 minutes 00.0 seconds from the last mentioned course, for 495.47 feet to a point on the southerly line of 149th Avenue;

No. 29 Running thence westerly along the northerly line of 149th Avenue and deflecting to the right 90 degrees 00 minutes 00.0 seconds from the last mentioned course, for 60.00 feet to a point on the westerly line of 95th Street;

No. 30 Running thence northerly along the westerly line of 95th Street and deflecting to the right 90 degrees 00 minutes 00.0 seconds from the last mentioned course, for 495.47 feet to a point on the southerly line of Pitkin Avenue;

No. 31 Running thence westerly along the southerly line of Pitkin Avenue and deflecting to the left 90 degrees 00 minutes 00.0 seconds from the last mentioned course, for 200.00 feet to a point on the easterly line of 94th Street;

No. 32 Running thence southerly along the easterly line of 94th Street and deflecting to the left 90 degrees 00 minutes 00.0 seconds from the last mentioned course, for 495.47 feet to a point on the southerly line of 149th Avenue;

No. 33 Running thence westerly along the northerly line of 149th Avenue and deflecting to the right 90 degrees 00 minutes 00.0 seconds from the last mentioned course, for 60.00 feet to a point on the westerly line of 94th Street;

No. 34 Running thence northerly along the westerly line of 94th Street and deflecting to the right 90 degrees 00 minutes 00.0 seconds from the last mentioned course, for 495.47 feet to a point on the southerly line of Pitkin Avenue

No. 35 Running thence we sterly along the southerly line of Pitkin Avenue and deflecting to the left $90~{\rm degrees}~00~{\rm minutes}~00.0~{\rm seconds}$ from the last mentioned course, for 200.00 feet to a point on the easterly line of Cross Bay Boulevard;

No. 36 Running thence northerly along the easterly line of Cross Bay Boulevard and deflecting to the right 90 degrees 49 minutes 47.7 seconds from the last mentioned course, for 70.01 feet back to the point of beginning.

SITE B HAWTREE STREET (FROM PITKIN AVENUE TO LINDEN BOULEVARD)

Beginning at a point at the intersection of the southerly line of Linden Boulevard (80 feet wide) with the westerly line of Hawtree Street (70 feet wide) as said streets are shown on Final Section No.124, Alteration Map Nos. 3527, 3570, 3886, 4270, 4966 and on Damage and Map No. 5859, dated April 4, 2013.

No.1 Running thence easterly along the southerly line of Linden Boulevard, for 70.00 feet to a point on the easterly line of Hawtree Street;

No.2 Running thence southerly along the easterly line of Hawtree Street and deflecting to the right 89 degrees 59 minutes 09.0 seconds from the last mentioned course, for 291.97 feet to a point;

No.3 Running thence southwesterly across the bed of Hawtree Street and deflecting to the right 37 degrees 08 minutes 12.3 seconds from the last mentioned course, for 115.95 feet to a point at the intersection of the westerly line of Hawtree Street with the northwesterly line of Centreville Street (varied width):

No.4 Running thence northerly along the westerly line of Hawtree Street and deflecting to the right 142 degrees 51 minutes 47.7 seconds from the last mentioned course cross the bed of the 135th Road (60 feet wide), for 384.43 feet back to the point of beginning.

SITE C PITKIN AVENUE (FROM HAWTREE STREET TO DEAD END EAST OF HAWTREE STREET)

Beginning at a point on the northerly line of Pitkin Avenue (70 feet wide), the said point being distant 101.40 feet from the intersection of the northerly line of Pitkin Avenue with the easterly line of Hawtree Street (70 feet wide) measured along the northerly line of Pitkin Avenue as said streets are shown on Final Section No.124, Alteration Map Nos. 3527, 3570, 3886, 4270, 4966 and on Damage and Map No. 5859, dated April 4, 2013.

No.1 Running thence easterly along the northerly line of Pitkin Avenue, for 60.84 feet to a point;

No.2 Running thence southerly across the bed of Pitkin Avenue and deflecting to the right 80 degrees 28 minutes 45.5 seconds from the last mentioned course, for 70.98 feet to a point on the southerly line of Pitkin Avenue;

No.3 Running thence westerly along the southerly line of Pitkin Avenue and deflecting to the right 99 degrees 31 minutes 14.5 seconds from the last mentioned course, for 60.84 feet to a point;

No.4 Running thence northerly across the bed of Pitkin Avenue and deflecting to the right 80 degrees 28 minutes 45.5 seconds from the last mentioned course, for 70.98 feet back to the point of beginning.

SITE D

94th STREET (FROM ALBERT ROAD TO 149th AVENUE)

Beginning at a point at the intersection of the southerly line of 149th Avenue (80 feet wide) with the westerly line of 94th Street (60 feet wide) as said streets are shown on Final Section No.124, Alteration Map Nos. 3527, 3570, 3886, 4270, 4966 and on Damage and Map No. 5859, dated April 4, 2013.

No. 1 Running thence easterly along the southerly line of 149th Avenue, for 60.00 feet to a point the easterly line of 94th Street;

No. 2 Running thence southerly along the easterly line of 94th Street and deflecting to the right 90 degrees 00 minutes 00.0 seconds from the last mentioned course, for 97.54 feet to a point on the northerly line of Albert Road (60 feet wide)

No. 3 Running thence westerly along the northerly line of Albert Road and deflecting to the right 114 degrees 41 minutes 09.3 seconds from the last mentioned course, for 66.04 feet to a point on the westerly line of 94th Street;

No. 4 Running thence northerly along the westerly line of 94th Street and deflecting to the right 65 degrees 18 minutes 50.7 seconds from the last mentioned course, for 69.96 feet back to the point of beginning.

SITE E 95th STREET (FROM ALBERT ROAD TO 149th AVENUE)

Beginning at a point at the intersection of the southerly line of 149th Avenue (80 feet wide) with the westerly line of 95th Street (60 feet wide) as said streets are shown on Final Section No.124, Alteration Map Nos. 3527, 3570, 3886, 4270, 4966 and on Damage and Map No. 5859, dated April 4, 2013.

No. 1 Running thence easterly along the southerly line of 149th Avenue, for 60.00 feet to a point the easterly line of 95th Street;

No. 2 Running thence southerly along the easterly line of 95th Street and deflecting to the right 90 degrees 00 minutes 00.0 seconds from the last mentioned course, for 217.04 feet to a point on the northerly line of Albert Road (60 feet wide)

No. 3 Running thence westerly along the northerly line of Albert Road and deflecting to the right 114 degrees 41 minutes 09.3 seconds from the last mentioned course, for 66.04 feet to a point on the westerly line of 95th Street:

No. 4 Running thence northerly along the westerly line of 95th Street and deflecting to the right 65 degrees 18 minutes 50.7 seconds from the last mentioned course, for 189.47 feet back to the point of beginning.

SITE F ECKFORD AVENUE (FROM CENTREVILLE STREET TO HAWTREE STREET) IOE STREET (FROM AL REPUBBLIC TO TO TO TO TO

TAHOE STREET (FROM ALBERT ROAD TO ECKFORD AVENUE) RALEIGH STREET (FROM ALBERT ROAD TO ECKFORD AVENUE) HURON STREET (FROM ALBERT ROAD TO ECKFORD AVENUE)

Beginning at a point at the intersection of the easterly of Centreville street (60 feet wide) with the northerly line of Eckford Avenue (50 feet wide) as said streets are shown on Final Section No.124, Alteration Map Nos. 3527, 3570, 3886, 4270, 4966 and on Damage and Map No. 5859, dated April 4, 2013.

No.1 Running thence easterly along the northerly line of Eckford Avenue, for 710.82 feet to a point on the westerly line of Huron Street (60 feet wide):

No.2 Running thence northerly along the westerly line of Huron street and deflecting to the left 93 degrees 44 minutes 13.0 seconds from the last mentioned course, for 29.66 feet to a point on the southwesterly line of Hawtree Street (70 feet wide);

No.3 Running thence southeasterly along the southwesterly line of Hawtree Street and deflecting to the right 146 degrees 25 minutes 49.0 seconds from the last mentioned course, for 108.51 feet to a point;

No.4 Running thence southerly along the easterly line of Huron Street and deflecting to the right 33 degrees 34 minutes 11.0 seconds from the last mentioned course, for 613.52 feet on the northeasterly line of Albert Road (60 feet wide);

No.5 Running thence northwesterly along the northeasterly line of Albert Road and deflecting to the right 122 degrees 52 minutes 45.6seconds from the last mentioned course, for 71.44 feet to a point on the westerly line of Huron Street;

No.6 Running thence northerly along the westerly line of Huron Street and deflecting to the right 57 degrees 07 minutes 14.4 seconds from the last mentioned course, for 585.38 feet on the southerly line of Eckford Avenue:

No.7 Running thence westerly along the southerly line of Eckford Avenue and deflecting to the left 86 degrees 15 minutes 47.0 seconds from the last mentioned course, for 214.09 feet to a point on the easterly line of Raleigh Street (50 feet wide);

No.8 Running thence southerly along the easterly line of Raleigh Street and deflecting to the left 90 degrees 00 minutes 00.0 seconds from the last mentioned course, for 443.49 feet on the northeasterly line of Albert Road;

No.9 Running thence northwesterly along the northeasterly line of Albert Road and deflecting to the right 111 degrees 10 minutes 19.8 seconds from the last mentioned course, for 53.62 feet to a point on the westerly line of Raleigh Street;

No.10 Running thence northerly along the westerly line of Raleigh Street and deflecting to the right 68 degrees 49 minutes 40.2 seconds from the last mentioned course, for 424.13 feet on the southerly line of Eckford Avenue;

No.11 Running thence westerly along the southerly line of Eckford Avenue and deflecting to the left 90 degrees 00 minutes 00.0 seconds from the last mentioned course, for 200.00 feet to a point on the easterly line of Tahoe Street (50 feet wide);

No.12 Running thence southerly along the easterly line of Tahoe Street and deflecting to the left 90 degrees 00 minutes 00.0 seconds from the last mentioned course, for 346.66 feet on the northeasterly line of Albert Road;

No.13 Running thence northwesterly along the northeasterly line of Albert Road and deflecting to the right 99 degrees 38 minutes 54.8 seconds from the last mentioned course, for 50.72 feet to a point on the westerly line of Tahoe Street;

No.14 Running thence northerly along the westerly line of Tahoe Street and deflecting to the right 80 degrees 21 minutes 05.2 seconds from the last mentioned course, for 338.16 feet on the southerly line of Eckford Avenue;

No.15 Running thence westerly along the southerly line of Eckford Avenue and deflecting to the left 90 degrees 00 minutes 00.0 seconds from the last mentioned course, for 200.00 feet to a point on the easterly line of Centreville Street;

No. 16 Running thence northerly along the easterly line of Centreville Street and deflecting to the right 90 degrees 00 minutes 00.0 seconds from the last mentioned course, for 50.00 feet back to the point of beginning.

SITE G 99th PLACE (FROM ALBERT ROAD TO HAWTREE STREET)

Beginning at a point at the intersection of the westerly line of 99th Place (60 feet wide) with the southwesterly line of Hawtree Street (70 feet wide) as said streets are shown on Final Section No.124, Alteration Map Nos. 3527, 3570, 3886, 4270, 4966 and on Damage and Map No. 5859, dated April 4, 2013.

No. 1 Running thence southeasterly along the southwesterly line of Hawtree Street, for 108.51 feet to a point the easterly line of 99th Place;

No. 2 Running thence southerly along the easterly line of 99th Place and deflecting to the right 33 degrees 34 minutes 11.0 seconds from the last mentioned course, for 389.81 feet to a point on the northeasterly line of Albert Road (60 feet wide)

No. 3 Running thence northwesterly along the northeasterly line of Albert Road and deflecting to the right 122 degrees 52 minutes 42.8 seconds from the last mentioned course, for 71.44 feet to a point on the westerly line of 99th Street;

No. 4 Running thence northerly along the westerly line of 99th Place and deflecting to the right 57 degrees 07 minutes 14.4 seconds from the last mentioned course, for 441.43 feet back to the point of beginning.

The areas to be acquired are shown as Pitkin Avenue, 94th Street, 95th Street, 96th Street, 96th Place, Hawtree Street, Eckford Avenue, Huron Street, Tahoe Street, Raleigh Street, and 99th Place as shown on Final Section No.124, Alteration Map Nos. 3527, 3570, 3886, 4270, 4966 and on Damage and Map No. 5859, dated April 4, 2013.

The properties affected by this proceeding are located in Pitkin Avenue, 96th Street and Eckford Avenue in Queens Tax Blocks 11519 & 11536, 11531, 11552 and 11555 respectively, as shown on the Tax Map of the City of New York for the Borough and County of Queens as said Tax Map existed on April 4, 2013.

Damage Parcel 155 Block 11519 part of tax Lot 151

Beginning at the point of intersection of the northerly line of Pitkin Avenue (70 feet wide) and the westerly line of tax lot 151 in Queens tax block 11519, said point being distant 101.40 feet easterly from the intersection of the said northerly line of Pitkin Avenue with the easterly line of Hawtree Street (70 feet wide) measured along the said northerly line of Pitkin Avenue;

- 1. Running thence eastwardly across the tax lot 155 in Queens tax block 11519 and along the said northerly line of Pitkin Avenue, for 60.84 feet to a point on the easterly line of the said tax lot 151 in Queens tax block 11519;
- 2. Thence southwardly, along the said easterly line of tax lot 151 in Queens tax block 11519, through the bed of the said Pitkin Avenue, for 35.49 feet to a point on the center line of the said Pitkin Avenue:
- Thence westwardly, along the said center line of Pitkin Avenue, through the bed of the said Pitkin Avenue, for 60.84 feet to a point the westerly line of tax lot 151 in Queens tax block 11519:
- point the westerly line of tax lot 151 in Queens tax block 11519;
 Thence northwardly, along the said westerly line of tax lot 151 in Queens tax block 11519, through the bed of Pitkin Avenue, for 35.49 feet back to the point of beginning.

This damage parcel consists of part of the tax lot 151 in Queens tax block 11519 as shown on the "tax map" of the City of New York, Borough of Queens, and comprises an area of 2129 square feet or 0.04888 acres.

Damage Parcel 246 Block 11531 part of tax Lot 28

Beginning at the point formed by the intersection of the northerly line of 149^{th} Avenue (80 feet wide) and the westerly line of 96^{th} Street (60 feet wide);

1. Running thence northwardly and across tax lot $28\ {\rm in}\ {\rm Queens}$

tax block 11531 and along the said westerly line of 96th Street, for 63.46 feet to a point on the northeasterly line of the said tax lot 28 in Queens tax block 11531;

- 2. Thence southeastwardly, along the said northeasterly line of tax lot 28 in Queens tax block 11531, through the bed of the said 96th Street, for 35.94 feet to a point on the center line of the said 96th Street;
- 3. Thence southwardly, along the said center line of the said 96th Street, through the bed of the said 96th Street, for 43.68 feet to a point on the easterly prolongation of the said northerly line of 149th Avenue;
- Thence westwardly, along the said easterly prolongation of the said northerly line of 149th Avenue, for 30.00 feet back to the point of beginning.
 This damage parcel consists of part of the tax lot 28 in Queens

This damage parcel consists of part of the tax lot 28 in Queens tax block 11531 as shown on the "tax map" of the City of New York, Borough of Queens, and comprises an area of 1607 square feet or 0.03689 acres.

Damage Parcel 301 Block 11536 part of tax Lot 1

Beginning at the point of intersection of the southerly line of Pitkin Avenue (70 feet wide) and the westerly line of tax lot 1 in Queens tax block 11536, said point being distant 101.40 feet easterly from the intersection of the said southerly line of Pitkin Avenue with the easterly line of Hawtree Street (70 feet wide) measured along the said southerly line of Pitkin Avenue;

- 1. Running thence eastwardly across tax lot 1 in Queens tax block 11536 and along the said southerly line of Pitkin Avenue, for 60.84 feet to a point on the easterly line of the said tax lot 1 in Queens tax block 11536;
- 2. Thence northwardly, along the said easterly line of tax lot 1 in Queens tax block 11519, through the bed of the said Pitkin Avenue, for 35.49 feet to a point on the center line of the said Pitkin Avenue;
- 3. Thence westwardly, along the said center line of the said Pitkin Avenue, through the bed of the said Pitkin Avenue, for 60.84 feet to a point the westerly line of tax lot 1 in Queens tax block 11536;
- 4. Thence southwardly, along the said westerly line of tax lot 1 in Queens tax block 11536, through the bed of Pitkin Avenue, for 35.49 feet back to the point of beginning.

This damage parcel consists of part of the tax lot 151 in Queens tax block 11519 as shown on the "tax map" of the City of New York, Borough of Queens, and comprises an area of 2129 square feet or 0.04888 acres.

Damage Parcel 330 Block 11552 part of tax Lot 95

Beginning at the point formed by the intersection of the westerly line of Huron Street (60 feet wide) and the northerly line of line of Eckford Avenue (50 feet wide);

- 1. Running thence southwardly and along the southerly prolongation of the said westerly line of Huron Street and through the bed of the said Eckford Avenue, for 25.05 feet to a point on the center line of the said Eckford Avenue;
- 2. Thence westwardly, along the said center line of the said Eckford Avenue and through the bed of Eckford Avenue, for 19.13 feet to a point on the westerly line of the said tax lot 95 in queens tax block 11552;
- 3. Thence northwardly, along the said westerly line of tax lot 95 in Queens tax block 11552 and through the bed of Eckford Avenue, for 15.10 feet to an angle point;
- There northwardly, along the said westerly line of the said tax lot 95 in Queens tax block 11552 and through the bed of Eckford Avenue, for 10.55 feet to a point on the said northerly line of Eckford Avenue;
- 5. Thence eastwardly, along the said northerly line of Eckford Avenue and across the said tax lot 95 in Queens tax block 11552, for 11.79 feet back to the point of beginning.

This damage parcel consists of part of the tax lot 95 in Queens tax block 11552 as shown on the "tax map" of the City of New York, Borough of Queens, and comprises an area of 382 square feet or 0.00877 acres.

Damage Parcel 381 Block 11555 part of tax Lot 16

Beginning at the point formed by the intersection of the westerly line of Huron Street (60 feet wide) and the southerly line of line of Eckford Avenue (50 feet wide);

- 1. Running thence westwardly and along the said southerly line of Eckford Avenue and across tax lot 16 in Queens tax block 11555, for 27.12 feet to a point on the westerly line of the said tax lot 16 in Queens tax block 11555;
- 2. Thence northwardly, along the said westerly line of tax lot 16 in Queens tax block 11555 and through the bed of the said Eckford Avenue, for 25.80 feet to a point on the center line of the said Eckford Avenue;

- 3. Thence eastwardly, along the said center line of the said Eckford Avenue and through the bed of Eckford Avenue, for 19.13 feet to a point on the northerly prolongation of the said westerly line of Huron Street;
- 4. Thence southwardly, along the northerly prolongation of the said westerly line of Huron Street, for 25.05 feet back to the point of beginning.

This damage parcel consists of part of the tax lot 16 in Queens tax block 11555 as shown on the "tax map" of the City of New York, Borough of Queens, and comprises an area of 578 square feet or 0.01327 acres.

The above described property shall be acquired subject to encroachments, so long as said encroachments shall stand, as delineated on the Damage and Acquisition Map, Number 5859, dated August 4, 2008. Any interests of the Metropolitan Transportation Authority are excluded from this acquisition.

Surveys, maps or plans of the property to be acquired are on file in the office of the Corporation Counsel City of New York, 100 Church Street, New York, New York 10007.

PLEASE TAKE FURTHER NOTICE THAT, pursuant to EDPL § 402(B)(4), any party seeking to oppose the acquisition must interpose a verified answer, which must contain specific denial of each material allegation of the petition controverted by the opponent, or any statement of new matter deemed by the opponent to be a defense to the proceeding. Pursuant to CPLR 403, said answer must be served upon the office of the Corporation Counsel at least seven (7) days before the date that the petition is noticed to be heard.

Dated: New York, New York, February 11, 2014.

ZACHARY W. CARTER Corporation Counsel of the City of New York Attorney for the Condemnor 100 Church Street New York, New York 10007 Tel. (212) 356-2140

SEE MAPS ON BACK PAGES

a2-15

PROPERTY DISPOSITION

CITYWIDE ADMINISTRATIVE SERVICES

OFFICE OF CITYWIDE PURCHASING

■ NOTICE

The Department of Citywide Administrative Services, Office of Citywide Purchasing is currently selling surplus assets on the internet. Visit http://www.publicsurplus.com/sms/nycdcas.ny/browse/home.

To begin bidding, simply click on 'Register' on the home page.

There are no fees to register. Offerings may include but are not limited to: office supplies/equipment, furniture, building supplies, machine tools, HVAC/plumbing/electrical equipment, lab equipment, marine

equipment, and more.

Public access to computer workstations and assistance with placing bids is available at the following locations:

- DCAS Central Storehouse, 66-26 Metropolitan Avenue, Middle Village, NY 11379
- DCAS, Office of Citywide Purchasing, 1 Centre Street, 18th Floor, New York, NY 10007

j2-d31

POLICE

■ NOTICE

OWNERS ARE WANTED BY THE PROPERTY CLERK DIVISION OF THE NEW YORK CITY POLICE DEPARTMENT The following listed property is in the custody, of the Property Clerk Division without claimants. Recovered, lost, abandoned property, obtained from prisoners, emotionally disturbed, intoxicated and deceased persons; and property obtained from persons incapable of caring for themselves.

Motor vehicles, boats, bicycles, business machines, cameras, calculating machines, electrical and optical property, furniture, furs, handbags, hardware, jewelry, photographic equipment, radios, robes, sound systems, surgical and musical instruments, tools, wearing apparel, communications equipment, computers, and other miscellaneous articles. **INOUIRIES**

Inquiries relating to such property should be made in the Borough concerned, at the following office of the Property Clerk.

FOR MOTOR VEHICLES (All Boroughs):

- Springfield Gardens Auto Pound, 174-20 North Boundary Road, Queens, NY 11430, (718) 553-9555
- Erie Basin Auto Pound, 700 Columbia Street, Brooklyn, NY 11231, (718) 246-2030

FOR ALL OTHER PROPERTY

- Manhattan 1 Police Plaza, New York, NY 10038, (646) 610-5906
- Brooklyn 84th Precinct, 301 Gold Street, Brooklyn, NY 11201, (718) 875-6675
- Bronx Property Clerk 215 East 161 Street, Bronx, NY 10451, (718) 590-2806
- Queens Property Clerk 47-07 Pearson Place, Long Island City, NY 11101, (718) 433-2678
- Staten Island Property Clerk 1 Edgewater Plaza, Staten Island, NY 10301, (718) 876-8484

j2-d31

TAXI AND LIMOUSINE COMMISSION

■ NOTICE

NOTICE REGARDING SALE OF TAXICAB MEDALLIONS

NOTICE IS GIVEN THAT, as previously noticed, the New York City Taxi and Limousine Commission has held an auction of new taxicab licenses ("medallions"). Specifically, in a sealed bid auction for which the opening was held on March 25, 2014, the New York City Taxi and Limousine Commission sold 32 new taxicab medallions restricted for use with vehicles accessible to passengers using wheelchairs, which medallions were sold as minifleet medallions in lots of two medallions (the "minifleet accessible medallions").

Sealed bids for the minifleet accessible medallions were collected from 9:00 A.M. until 12:00 noon daily, on March 19, 20, 21 and 24, 2014 , at the New York City Taxi and Limousine Commission, 19th Floor, 33 Beaver Street, New York, NY 10004.

As previously noticed, the sealed bids for the minifleet accessible medallions were opened on March 25, 2014, commencing at 11:00 A.M. at the Tribeca Performing Arts Center, Borough of Manhattan Community College, 199 Chambers Street, New York, NY 10007.

As provided in Chapter 65 of the Rules of the Taxi and Limousine Commission, the tentative winning bidders of the auction of the minifleet accessible medallions were announced at the sale. The tentative winning bids are:

Minifleet Accessible Medallions:

Bidder Name	Bid Amount	Bid Number
Gurpreet Kaur	\$2,420,500.00	CM-039
Evgeny Freidman	\$2,400,000.00	CM-025
Mihail Giovanis	\$2,400,000.00	CM-044
Mihail Giovanis	\$2,400,000.00	CM-046
Jatinder Kaur	\$2,400,000.00	CM-052
Ahmed Shaban	\$2,351,000.00	CM-024
Mihail Giovanis	\$2,350,001.00	CM-037
Mihail Giovanis	\$2,350,001.00	CM-041
Mihail Giovanis	\$2,350,001.00	CM-043
Judith Burekhovich	\$2,325,000.00	CM-033

THURSDAY, APRIL 10, 2014

Mohammad Amin	\$2,308,000.00	CM-060
Luisa Perez Pimentel	\$2,292,995.00	CM-051
Iason Ventouratos	\$2,251,501.00	CM-045
Sukhwinder Kaur	\$2,250,000.00	CM-055
Kuldip Singh	\$2,211,000.00	CM-057
Eleonora Shapiro	\$2,200,113.00	CM-036

• a10

THE CITY RECORD

PROCUREMENT

"Compete To Win" More Contracts!

Thanks to a new City initiative - "Compete To Win" - the NYC Department of Small Business Services offers a new set of FREE services to help create more opportunities for minority and women-owned businesses to compete, connect and grow their business with the City. With NYC Construction Loan, Technical Assistance, NYC Construction Mentorship, Bond Readiness, and NYC Teaming services, the City will be able to help even more small businesses than before.

• Win More Contracts at nyc.gov/competetowin

"The City of New York is committed to achieving excellence in the design and construction of its capital program, and building on the tradition of innovation in architecture and engineering that has contributed to the City's prestige as a global destination. The contracting opportunities for construction/construction services and construction-related services that appear in the individual agency listings below reflect that commitment to excellence."

HHS ACCELERATOR

To respond to human services Requests for Proposals (RFPs) released Fall 2013 and later, vendors must first complete and submit an electronic prequalification application using the City's Health and Human Services (HHS) Accelerator System. The HHS Accelerator System is a web-based system maintained by the City of New York for use by its human services Agencies to manage procurement. To establish this, the City of New York is using the innovative procurement method, as permitted and in accordance with Section 3-12 of the Procurement Policy Board Rules of the City of New York ("PPB Rules"). The new process will remove redundancy by capturing information about boards, filings, policies, and general service experience centrally. As a result, specific proposals for funding will be more focused on program design, scope, and budget.

Important information about the new method:

- Prequalification applications are required every three years.
- Documents related to annual corporate filings must be submitted on an annual basis to remain eligible to compete.
- Prequalification applications will be reviewed to validate compliance with corporate filings, organizational capacity, and relevant service experience.
- Approved organizations will be eligible to compete and would submit electronic proposals through the system.

RFPs to be managed by HHS Accelerator are listed on the NYC Procurement Roadmap located at http://www.nyc.gov/html/ hhsaccelerator/html/roadmap/roadmap.shtml. All current and prospective vendors should frequently review information listed on roadmap to take full advantage of upcoming opportunities for funding.

Participating NYC Agencies

HHS Accelerator, led by the Deputy Mayor for Health and Human Services, is governed by an Executive Steering Committee of Agency Heads who represent the following NYC Client and Community- based Services Agencies: Administration for Children's Services (ACS) Department for the Aging (DFTA) Department of Corrections (DOC) Department of Health and Mental Hygiene (DOHMH) Department of Homeless Services (DHS) Department of Probation (DOP) Department of Small Business Services (SBS) Department of Youth and Community Development (DYCD) Housing and Preservation Department (HPD) Human Resources Administration (HRA) Office of the Criminal Justice Coordinator (CJC) To sign up for training on the new system, and for additional

To sign up for training on the new system, and for additional information about HHS Accelerator, including background materials, user guides and video tutorials, please visit www.nyc.gov/hhsaccelerator.

ADMINISTRATION FOR CHILDREN'S SERVICES

AWARD

Human Services / Client Services

ALTERNATIVE TO DETENTION - Required/Authorized Source -PIN#06813R0001001 - AMT: \$191,111.00 - TO: Fund For The City Of New York, 121 Avenue of The Americas, New York, NY 10013.

Pursuant to PPB rule 1-02(d)(2)

• a10

1233

■ INTENT TO AWARD

Services (other than human services)

DRUG SCREENING SERVICES - Negotiated Acquisition - PIN#06809B0016CNVN002 - Due 4-17-14 at 4:00 P.M.

In accordance with Section 3-04(b)(2)(iii) of the Procurement Policy Board Rules, ACS intends to use the Negotiated Acquisition process to extend the above subject contract's term to ensure continuity of mandated services. The term of the contract is projected to be from 2/1/2014 to 1/31/2015.

Suppliers may express interest in future procurements by contacting Hazel Harber at ACS Administrative Contracts Unit, 150 William Street, 9th Floor-9K5, New York NY 10038; hazel.harber@dfa.state. ny.us; or by calling (212) 676-8811 between the hours of 10:00 A.M. and 4:00 P.M.

Use the following address unless otherwise specified in notice, to secure, examine or submit bid/proposal documents, vendor prequalification and other forms; specifications/blueprints; other information; and for opening and reading of bids at date and time specified above.

Administration for Children's Services, 150 William Street, 9th Floor, New York, NY 10038. Hazel Harber (212) 676-8811; Fax: (212) 341-9830; hazel.harber@dfa.state.ny.us

🕶 a10

CITY UNIVERSITY

■ SOLICITATION

Goods and Services

PURCHASE USED COMPUTER EQUIPMENT - Other - PIN# UCO562 - Due 5-8-14 at 3:00 P.M.

CUNY is requesting sealed bids from qualified electronic recycling firms in response to an Invitation for Bids ("IFB") for the sale of used items of computer equipment. Documentation must include a letter verifying your ability to legally purchase this equipment and such documentation must be received by no later than the date set forth below. No subcontracting allowed. Communication with respect to this procurement initiated by or on behalf of an interested vendor through others may constitute an "impermissible contact" under state law, and could result in disqualification of that vendor.

Use the following address unless otherwise specified in notice, to secure, examine or submit bid/proposal documents, vendor prequalification and other forms; specifications/blueprints; other information; and for opening and reading of bids at date and time specified above.

City University, 230 West 41st Street, 5th Floor, New York, NY 10036. Joanne Belle-Gill (212) 397-5642; joanne.gill@cuny.edu

CITYWIDE ADMINISTRATIVE SERVICES

OFFICE OF CITYWIDE PURCHASING

SOLICITATION

Goods

SHELF STABLE FRUITS, VEG., FISH, DESSERTS - DOC -Competitive Sealed Bids - PIN#8571400349 - Due 4-25-14 at 10:00 A.M.

A copy of the bid can be downloaded from the City Record Online site at http://a856-internet.nyc.gov/nycvendoronline/home.asp. Enrollment is free. Vendors may also request the bid by contacting Vendor Relations via email at dcasdmssbids@dcas.nyc.gov, by telephone at 212-669-8610 or by fax at 212-669-7603.

Use the following address unless otherwise specified in notice, to secure, examine or submit bid/proposal documents, vendor prequalification and other forms; specifications/blueprints; other information; and for opening and reading of bids at date and time specified above.

Čitywide Administrative Services, 1 Centre Street, 18th Floor, New York, NY 10007. Edith Fezzuoglio (212) 669-8589; Fax: (212) 313-3164; efezzuo@dcas.nyc.gov

• a10

Services (other than human services)

PUBLIC SURPLUS ONLINE AUCTION - Other - PIN#0000000000 - Due 12-31-14

Use the following address unless otherwise specified in notice, to secure, examine or submit bid/proposal documents, vendor prequalification and other forms; specifications/blueprints; other information; and for opening and reading of bids at date and time specified above.

Ĉitywide Administrative Services, 66-26 Metropolitan Avenue, Queens Village, NY 11379. Donald Lepore (718) 417-2152; Fax: (212) 313-3135; dlepore@dcas.nyc.gov

f25-d31

VENDOR LIST

Goods

EQUIPMENT FOR DEPARTMENT OF SANITATION

CORRECTION: In accordance with PPB Rules, Section 2.05(c)(3), an acceptable brands list will be established for the following equipment for the Department of Sanitation:

A. Collection Truck Bodies B. Collection Truck Cab Chassis

C. Major Component Parts (Engine, Transmission, etc.)

Applications for consideration of equipment products for inclusion on the acceptable brands list are available from. Mr. Edward Andersen, Procurement Analyst, Department of Citywide Administrative Services, Office of Citywide Procurement, 1 Centre Street, 18th Floor, New York, NY 10007. (212) 669-8509

j2-d31

DESIGN AND CONSTRUCTION

CONTRACTS

SOLICITATION

Construction / Construction Services

CONSTRUCTION OF COMBINED SEWERS AND **APPURTENANCES IN: 74TH STREET BETWEEN JUNIPER** BOULEVARD SOUTH AND JUNIPER VALLEY ROAD, ETC.-BOROUGH OF QUEENS - Competitive Sealed Bids -PIN#85014B0127 - Due 5-6-14 at 11:00 A.M.

PROJECT NO.:SEQ002693/DDC PIN:8502014SE0014C. Bid Document Deposit-\$35.00 per set-Company Check or Money Order Only-No Cash Accepted-Late Bids Will Not Be Accepted. Experience Requirements. Apprenticeship Participation Requirements Apply To This Contract. Bid documents are available at: http://www.nyc.gov/buildnyc

VENDOR SOURCE ID:86194

This bid solicitation includes M/WBE Participation Goal(s). For the MWBE goals, please visit our website at www.nyc.gov/buildnyc see "Bid Opportunities". To find out more about M/WBE certification visit www.nyc.gov/getcertified or call the DSBS certification helpline at (212) 513-6311.

Use the following address unless otherwise specified in notice, to secure, examine or submit bid/proposal documents, vendor prequalification and other forms; specifications/blueprints; other information; and for opening and reading of bids at date and time specified above.

Design and Construction, 30-30 Thomson Avenue. Emmanuel Charles (718) 391-2200; Fax: (718) 391-2615; charlesem@ddc.nyc.gov

• a10

GRINDING EXISTING ASPHALTIC CONCRETE WEARING COURSE IN PREPARATION OF RESURFACING THEREON BY OTHERS AT DESIGNATED LOCATIONS AS REQUIRED - CITYWIDE - Competitive Sealed Bids - PIN#85014B0105 - Due 5-6-14 at 11:00 A.M.

PROJECT NO .: HW2CR15CW/DDC PIN:8502014HW0024C. Bid Document Deposit-\$35.00 per set-Company Check or Money Order Only-No Cash Accepted-Late Bids Will Not Be Accepted. Experience Requirements. Apprenticeship Participation Requirements Apply To This Contract

The deposit must be made in the form of a company check, certified check or money order, no cash accepted. Refunds will be made only for contract documents that are returned with a receipt and in the original condition. Each bid submitted must be accompanied by a certified check for not less than 10 percent of the amount of the bid or a bid bond for not less than 10 percent of the amount of the bid.

This contract is subject to the Federal Transit Administration (FTA) Third Party requirements. In addition to compliance with the FTA requirements, the Contractor shall also be required to comply with all City requirements as depicted in the Information for Bidders and Standard Construction Contract herein, Third Party Requirements, Standard Clauses for all New York State Contracts, and Exhibits which are hereby made a part of the original contract documents. Wherever a conflict may exist, the FTA Regulations shall take precedence.

Disadvantaged Business Enterprises (DBE) will be afforded full opportunity to submit bids and the City of New York hereby notifies all bidders that it will affirmatively insure that any contract entered into pursuant to this advertisement will be awarded to the lowest responsible bidder without discrimination on the basis of race, color, sex, sexual orientation, national origin, age or place of residence. Prospective bidder's attention is directed to the following requirements of FTA Contract clauses, Standard clauses, exhibits and Appendices: Volume 1 Page A-2 thru A-6 and Volume 3 Addendum No. 2 (in it's entirety) of the contract documents. The time of submission of forms for DBE participation are to be submitted as per Volume 1 Pages A-2 thru A-6 of the contract documents.

Non-compliance of submission of the requested documents, the stipulations of Appendix B or submittal of bids in which any of the prices for lump sum or unit items are significantly unbalanced to the potential detriment of the Department may be cause for a determination of non-responsiveness and the rejection of the bid. The award of this contract is subject to the approval of the New York City Department of Design and Construction and the New York State Department of Transportation. DBE Goal: 5 percent

Agency Contact Person - Lorraine Holley (718) 391-2601 NOTE: Bid Documents are available for downloading at: http://www.nyc.gov/buildnyc

VENDOR SOURCE ID:86192 This project is subject to DBE GOALS

Use the following address unless otherwise specified in notice, to secure, examine or submit bid/proposal documents, vendor prequalification and other forms; specifications/blueprints; other information; and for opening and reading of bids at date and time specified above.

Design and Construction, 30-30 Thomson Avenue, First Floor, Long Island City, NY 11101. Emmanuel Charles (718) 391-2200; Fax: (718) 391-2615; charlesm@ddc.nyc.gov

🕶 a10

PROFESSIONAL CONTRACTS

AWARD

Construction / Construction Services

RESIDENT ENGINEERING INSPECTION SERVICES FOR THE REPLACEMENT OF COMBINED SEWER IN CALAMUS AVENUE, BOROUGH OF QUEENS - Competitive Sealed Proposals - Judgment required in evaluating proposals - PIN#8502013SE0018P - AMT: \$4,249,258.00 - TO: HAKS Engineers, Architects and Land Surveyors, P.C., 40 Wall Street, 11th Floor, New York, NY 10005.

FINANCIAL INFORMATION SERVICES AGENCY

■ INTENT TO AWARD

Services (other than human services)

BUSINESS RECOVERY AND CONTINUITY SERVICES -

Negotiated Acquisition - PIN#127FY1500003 - Due 4-15-14 at 1:00 P.M.

Pursuant to Section 3-04(b)(2)(iii) of the Procurement Policy Board Rules (PPB) the Financial Information Services Agency (FISA) intends to extend its current contract with International Business Machines Corporation (IBM) for Business Recovery Services. The term of this contract shall be from 7/1/14 - 6/30/16.

Use the following address unless otherwise specified in notice, to secure, examine or submit bid/proposal documents, vendor prequalification and other forms; specifications/blueprints; other information; and for opening and reading of bids at date and time specified above.

Financial Information Services Agency, 450 West 33rd Street, 4th Floor, New York, NY 10001. Patrick Jao (212) 857-1540; pjao@fisa.nyc.gov

a8-14

HEALTH AND HOSPITALS CORPORATION

The New York City Health and Hospitals Corporation is regularly soliciting bids for supplies and equipment at its Central Purchasing Offices, 346 Broadway, New York City, Room 516, for its Hospitals and Diagnostic and Treatment Centers. All interested parties are welcome to review the bids that are posted in Room 516 weekdays between 9:00 A.M. and 4:30 P.M. For information regarding bids and the bidding process, please call (212) 442-4018.

j2-d31

METROPLUS HEALTH PLAN

■ SOLICITATION

Services (other than human services)

ADMINISTRATION OF BEHAVIORAL HEALTH SERVICES - Request for Proposals - PIN#100912R107 - Due 5-1-14 at 4:00 P.M.

Use the following address unless otherwise specified in notice, to secure, examine or submit bid/proposal documents, vendor prequalification and other forms; specifications/blueprints; other information; and for opening and reading of bids at date and time specified above.

Health and Hospitals Corporation, 160 Water Street, 3rd Floor, New York, NY 10038. Kathleen Nolan (212) 908-8730; Fax: (212) 908-8620; nolank@nychhc.org

🖝 a10

HEALTH AND MENTAL HYGIENE

AGENCY CHIEF CONTRACTING OFFICER

■ SOLICITATION

Services (other than human services)

SPAY AND NEUTER SERVICES IN NEW YORK CITY - Negotiated Acquisition - PIN#14AA010800R0X00 - Due 5-9-14 at 2:00 P.M.

The DOHMH is soliciting applications for the provision of free or lowcost spay and neuter services of dogs and cats to eligible pet owners Citywide. Services are required in all five boroughs of New York City. Vendors interested in providing these services are invited to apply. The Negotiated Acquisition solicitation document will be available to access on-line at http://www.nyc.gov/health/contracting or for pick-up at the address listed above, between the hours of 10:00 A.M. to 4:00 P.M. on weekdays only. Questions may be submitted via e-mail to na@health.nyc.gov. Questions due date is April 22, 2014.

Use the following address unless otherwise specified in notice, to secure, examine or submit bid/proposal documents, vendor prequalification and other forms; specifications/blueprints; other information; and for opening and reading of bids at date and time specified above.

Health and Mental Hygiene, 42-09 28th Street- 17th Floor, CN30A, New York, NY 11101. Jeannette Soto-Pacheco (347) 396-6639; Fax: (347) 396-6758; na@health.nyc.gov

a7-11

HOUSING AUTHORITY

■ SOLICITATION

Construction / Construction Services

EXTERIOR RESTORATION AND ROOFING REPLACEMENT AT RICHMOND TERRACE AND WEST BRIGHTON - Competitive Sealed Bids - PIN#BW1319354 - Due 5-8-14 at 11:00 A.M.

Bid documents are available through i-supplier portal http://www.nyc.gov/html/nycha/html/business/sellingtonycha.shtml, you can also pick up bid documents in person at 90 Church Street 11th floor, New York, NY, Monday through Friday, 9:00 A.M. to 4:00 P.M., for a \$25.00 fee in the form of a money order or certified check made payable to NYCHA

A pre-bid conference is scheduled for THE FOLLOWING BELOW DATE and TIMES: April 24, 2014

10:00 A.M. at 121 Jersey Street, S.I., NY 10301 1:00 P.M. at 210 Broadway, S.I., NY 10310

Although attendance is not mandatory, it is strongly recommended that you attend. NYCHA staff will be available to address all inquiries relevant to this contract.

Use the following address unless otherwise specified in notice, to secure, examine or submit bid/proposal documents, vendor prequalification and other forms; specifications/blueprints; other information; and for opening and reading of bids at date and time specified above.

Housing Authority, 90 Church Street, New York, NY 10007. Vaughn Banks (212) 306-6727; Fax: (212) 306-5152; vaughn.banks@nycha.nyc.gov

• a10

PURCHASING

SOLICITATION

Goods

INSECTICIDES, TEMPRID SC AND INVINCIO ESSENTRIA IC3 - Competitive Sealed Bids - RFQ # 60739 RS - Due 4-24-14 at 10:40 A.M.

Interested firms may obtain a copy and submit it on NYCHA's website: Doing Business with NYCHA. http://www.nyc.gov/html/nycha/html/ business/goods_materials.shtml; Vendors are instructed to access the "Register Here" link for "New Vendors"; if you have supplied goods or services to NYCHA in the past and you have your log-in credential, click the "Log into iSupplier" link under "Existing Vendor". If you do not have your log-in credentials, click the "Request a Log-in ID" using the under "Existing Vendor". Upon access, reference applicable RFQ number per solicitation.

Vendors electing to submit a non-electronic bid (paper document) will be subject to a \$25 non-refundable fee; payable to NYCHA by USPS-Money Order/Certified Check only for each set of RFQ documents requested. Remit payment to NYCHA Finance Department, 90 Church Street, 6th Floor; obtain receipt and present it to 6th Floor/Supply Management Procurement Group. A bid package will be generated at time of request.

Use the following address unless otherwise specified in notice, to secure, examine or submit bid/proposal documents, vendor prequalification and other forms; specifications/blueprints; other information; and for opening and reading of bids at date and time specified above.

Housing Authority, 90 Church Street, 6th Floor, New York, NY 10007 -Bid documents available via Internet ONLY: http://www.nyc.gov/html/ nycha/html/business/goods_materials.shtml. Robin Smith (212) 306-4702; robin.smith@nycha.nyc.gov

🕶 a10

SUPPLY MANAGEMENT

SOLICITATION

Goods and Services

SMD SEWER RODDING-VARIOUS BROOKLYN - Competitive Sealed Bids - PIN#60900 - Due 4-29-14 at 10:00 A.M.

No Bid Security is required. Two (2) years contract.

Please ensure that bid response includes documentation as required and attached/included in electronic bid proposal submittal. Failure to comply will result in your bid being deemed non-responsive.

Interested firms may obtain a copy and submit it on NYCHA's website: Doing Business With NYCHA. Http://www.nyc.gov/nycha.Vendors are instructed to access the "Doing Business With NYCHA" link; then "Selling Goods and Services to NYCHA" link; and "Getting Started, Register/ Log-In Here" Link for/with log-in credentials. Upon access, reference applicable RFQ number per solicitation.

Vendors electing to submit a non-electronic bid (paper document) will be subject to a \$25 non-refundable fee; payable to NYCHA by USPS-Money Order/ Certified Check only for each set of RFQ documents requested. Remit payment to NYCHA Finance Department, 90 Church Street, 6th Floor; obtain receipt and present it to 6th Floor/ Supply Management Department Procurement Group. A bid package will be generated at time of request.

Use the following address unless otherwise specified in notice, to secure, examine or submit bid/proposal documents, vendor prequalification and other forms; specifications/blueprints; other information; and for opening and reading of bids at date and time specified above.

Housing Authority, 90 Church Street, 6th Floor, New York, NY 10007. Erneste Pierre-Louis (212) 306-3609; Fax: (212) 306-5109; erneste.pierre-louis@nycha.nyc.gov

🖝 a10

HUMAN RESOURCES ADMINISTRATION

AGENCY CHIEF CONTRACTING OFFICER

■ INTENT TO AWARD

Human Services / Client Services

PROVIDE MEDICAL REVIEW AND ASSESSMENT SERVICES TO HOME CARE CLIENTS - Negotiated Acquisition -PIN#06907X0026CNVN004 - Due 4-11-14 at 2:00 P.M.

For Informational Purposes Only

HRA intends to enter into a Negotiated Acquisition Extension (NAE)with New York County Health Service Review Organization (NYCHSRO)in the amount of \$491,646.00, PIN#:14EHEHC00801.

This Negotiated Acquisition Extension (NAE) will allow HRA to continue to conduct mandated medical review and assessment services to Medicaid home care clients while HRA completes a competitive sealed proposal.

Use the following address unless otherwise specified in notice, to secure, examine or submit bid/proposal documents, vendor prequalification and other forms; specifications/blueprints; other information; and for opening and reading of bids at date and time specified above.

Human Resources Administration, 180 Water Street, 14th Floor, New York, NY 10038. Barbara Beirne (929) 221-6348; beirneb@hra.nyc.gov

• a10

CONTRACT MANAGEMENT

AWARD

Services (other than human services)

IT CONSULTING SERVICES FOR THE UNIX AND IMAGING INFRASTRUCTURE PROJECT - Intergovernmental Purchase - Judgment required in evaluating proposals - PIN#09614G0019001 -AMT: \$1,120,641.60 - TO: International Business Machines Corp., 590 Madison Avenue, 16th Floor, Drop 6518, New York, NY 10020. The contract term shall be from 1/1/14 to 12/31/16.

🕶 a10

PARKS AND RECREATION

CAPITAL PROJECTS

VENDOR LIST

Construction / Construction Services

PREQUALIFIED VENDOR LIST: GENERAL CONSTRUCTION - NON-COMPLEX GENERAL CONSTRUCTION SITE WORK ASSOCIATED WITH NEW YORK CITY DEPARTMENT OF PARKS AND RECREATION ("DPR" AND/OR "PARKS") PARKS AND PLAYGROUNDS CONSTRUCTION AND RECONSTRUCTION PROJECTS DPR is seeking to evaluate and pre-qualify a list of general contractors (a"PQL") exclusively to conduct non-complex general construction site work involving the construction and reconstruction of DPR parks and playgrounds projects not exceeding \$3 million per contract ("General Construction").

By establishing contractor's qualifications and experience in advance, DPR will have a pool of competent contractors from which it can draw to promptly and effectively reconstruct and construction its parks, playgrounds, beaches, gardens and green-streets. DPR will select contractors from the General Construction PQL for non-complex general construction reconstruction site work of up to \$3,000,000 per contract, through the use of a Competitive Sealed Bid solicited from the PQL generated from this RFQ.

The vendors selected for inclusion in the General Construction PQL will be invited to participate in the NYC Construction Mentorship. NYC Construction Mentorship focuses on increasing the use of small NYC contractors by making them more competitive in their pursuit of NYC contracts, and winning larger contracts with larger values. Firms participating in NYC Construction Mentorship will have the opportunity to take management classes and receive on-the-job training provided by a construction management firm.

DPR will only consider applications for this General Construction PQL from contractors who meet any one of the following criteria:

- 1) The submitting entity must be a Certified Minority/Woman Business enterprise (M/WBE)*;
- 2) The submitting entity must be a registered joint venture or have a valid legal agreement as a joint venture, with at least one of the entities in the venture being a certified M/WBE*;
- 3) The submitting entity must indicate a commitment to sub-contract no less than 50 percent of any awarded job to a certified M/WBE for every work order awarded.

*Firms that are in the process of becoming a New York City-certified M/WBE may submit a PQL application and submit a M/WBE Acknowledgement Letter, which states the Department of Small Business Services has begun the Certification process.

Application documents may also be obtained on-line at: http://a856-internet.nyc.gov/nycvendoronline/home.asp.; or http:www.nycgovparks.org/opportunities/business

Use the following address unless otherwise specified in notice, to secure, examine or submit bid/proposal documents, vendor prequalification and other forms; specifications/blueprints; other information; and for opening and reading of bids at date and time specified above.

Parks and Recreation, Olmsted Center, Room 60, Flushing Meadows-Corona Park, Flushing, NY 11368. Charlette Hamamgian (718) 760-6789; Fax: (718) 760-6781; charlette.hamamgian@parks.nyc.gov

f10-d31

REVENUE AND CONCESSIONS

AWARD

Services (other than human services)

OPERATION OF A PROCESSING CART - Competitive Sealed Bids - PIN# Q217-C

Solicitation No.: CWB2014B. Permit No.: Q217-C The City of New York Department of Parks and Recreation ("Parks") has awarded a concession to Mohammad Nasir Mashriqi for the operation of one (1) processing cart for the sale of food items at Lt. Frank McConnell Park, in the borough of Queens, NY. The concession, which was solicited by a Request for Bids, will operate pursuant to a license agreement for a five (5) year term. Compensation to the City is as follows: in each operating year of the permit, permittee shall pay the City a minimum annual fee (Year 1: \$1,000.00; Year 2: \$1,050.00; Year 3: \$1,105.00; Year 4: \$1,160.00; Year 5: \$1,220.00).

• a10

SANITATION

AGENCY CHIEF CONTRACTING OFFICER

SOLICITATION

Construction / Construction Services

ROOF RECONSTRUCTION AT QUEENS 8/1/12 GARAGE FACILITY - Competitive Sealed Bids - PIN#82714RR00007 - Due 5-20-14 at 11:00 A.M.

Bid Estimate-\$1,800,000. There is a \$100.00 refundable fee for this bid document, certified check or money order, please make payable to "Comptroller, City of New York".

#VISD 86217

Optional Pre-Bid Conference April 24th, 2014 at 10:30 A.M., at 44 Beaver Street, 12th floor Conference Room, New York, NY 10004. Last day for questions is 05/01/14 at 3:00 P.M., please contact Frank Mitchell at 212-437-4542, or e-mail at fmitchell@dsny.nyc.gov. In accordance with Schedule A of the bid document, if your bid is over \$1,000,000, you must submit a certified check or money order equal to 5 percent of the Bid amount or Bid Bond with Penal sum equal to 10 percent of the Bid amount. "This Procurement is subject to Local Law 1 of 2013". This Procurement is Subject to a Project Labor Agreement (PLA)

Use the following address unless otherwise specified in notice, to secure, examine or submit bid/proposal documents, vendor prequalification and other forms; specifications/blueprints; other information; and for opening and reading of bids at date and time specified above.

Sanitation, 44 Beaver Street New York, NY 10004 Room 203. Frank Mitchell (212) 437-5057; Fax: (212) 514-6808; fmitchell@dsny.nyc.gov

• a10

SCHOOL CONSTRUCTION AUTHORITY

■ SOLICITATION

Construction / Construction Services

INTERIOR/EXTERIOR RENOVATIONS - Competitive Sealed Bids - PIN#SCA14-025046-1 - Due 4-28-14 at 3:00 P.M.

PS 199 annex at St. Raphael(Queens). Project Range: \$9,230,000 to \$9,725,000. non-refundable Bid Document Charge: \$100, major credit cards, certified check or money order. Make payable to, New York City School Construction Authority. Bidders MUST be Pre-Qualified by the SCA.

Limited List, Bids will only be accepted from the following Construction Managers/Prime General Contractors (See attached list): Adam's European Contracting Inc.; Citnalta Construction Corp.; Iannelli Construction Co., Inc.; National Environmental Safety Co.; Padilla Construction Services, Inc.; Positive Electrical Associates, Inc.; Technico Construction Services, Inc.; Whitestone Construction Corp.

The following are list of Firms Approved for Architectural /Engineering Services on PS 199 annex at St. Raphael (Queens).

Anderson Larocca Anderson; Botswick Purcell Architects, P.C.; John Ciardullo Associates, P.C.; Kenny and Khan, Inc.; Medhat Salam, Architect (DBA Medhat Salam Associates); MDSzerbaty plus Associates Architect LLC; PKSB Architects, P.C.; SBLM Architects, P.C.

Use the following address unless otherwise specified in notice, to secure, examine or submit bid/proposal documents, vendor prequalification and other forms; specifications/blueprints; other information; and for opening and reading of bids at date and time specified above.

Śchool Construction Authority, 30-30 Thomson Avenue, Long Island City, NY 11101. Edison Aguilar (718) 472-8641; Fax: (718) 472-8290; eaguilar@nycsca.org

🖝 a10

CONTRACT ADMINISTRATION

■ SOLICITATION

Goods and Services

PAPER AND TONER - Competitive Sealed Bids - PIN#SCA-1405P - Due 4-30-14 at 11:30 A.M.

Use the following address unless otherwise specified in notice, to secure, examine or submit bid/proposal documents, vendor prequalification and other forms; specifications/blueprints; other information; and for opening and reading of bids at date and time specified above.

Śchool Construction Authority, 30-30 Thomson Avenue, Long Island City, NY 11101. Rookmin Singh (718) 752-5843; rsingh@nycsca.org

🕶 a10

TRIBOROUGH BRIDGE AND TUNNEL AUTHORITY

■ SOLICITATION

Services (other than human services)

MAINTENANCE AND REPAIR OF THE ELECTRONIC TOLL REGISTRY SYSTEM - Competitive Sealed Proposals - Judgment required in evaluating proposals - PIN#14OPS2924000 - Due 5-7-14 at 3:30 P.M.

A pre-proposal conference is scheduled for 04/18/14 at 9:30 A.M., please make reservations by contacting Jeffrey Friedman, Contract Manager at (646) 252-7059 no later than noon the preceding work day.

Use the following address unless otherwise specified in notice, to secure, examine or submit bid/proposal documents, vendor prequalification and other forms; specifications/blueprints; other information; and for opening and reading of bids at date and time specified above.

specified above. Triborough Bridge and Tunnel Authority, 2 Broadway, New York, NY 10004. Victoria Warren (646) 252-7092; Fax: (646) 252-7077; vwarren@mtabt.org

• a10

AGENCY RULES

BUILDINGS

■ NOTICE

<u>Notice of Public Hearing and Opportunity to Comment on</u> <u>Proposed Rules</u>

What are we proposing? The Department of Buildings (DOB) is proposing an amendment to 1 RCNY 105-01 regarding requirements for the approval of a property tax abatement application for the installation of a green roof.

When and where is the Hearing? DOB will hold a public hearing on the proposed rule. The public hearing will take place at 10 A.M. on 5/14/14. The hearing will be in the 3rd floor conference room at 280 Broadway.

How do I comment on the proposed rules? Anyone can comment on the proposed rules by:

- Website. You can submit comments to the DOB through the NYC rules Web site at http://rules.cityofnewyork.us.
- **Email.** You can email written comments to dobrules@buildings.nyc.gov.
- Mail. You can mail written comments to the New York City Department of Buildings, Office of the General Counsel, 280 Broadway, 7th floor, New York, NY 10007.
- Fax. You can fax written comments to the New York City Department of Buildings, Office of the General Counsel, at 212-566-3843.
- By Speaking at the Hearing. Anyone who wants to comment on the proposed rule at the public hearing must sign up to speak. You can sign up before the hearing by calling 212-393-2085. You can also sign up in the hearing room before the hearing begins on 5/14/14. You can speak for up to three minutes.

Is there a deadline to submit written comments? Yes, you must submit written comments by 5/14/14.

Do you need assistance to participate in the Hearing? You must tell the Office of the General Counsel if you need a reasonable accommodation of a disability at the Hearing. You must tell us if you need a sign language interpreter. You can tell us by mail or email at the addresses given above. You may also tell us by telephone at 212-393-2085. You must tell us by 5/7/14.

Can I review the comments made on the proposed rules? You can review the comments made online on the proposed rules by going to the website at http://rules.cityofnewyork.us/. A few days after the hearing, a transcript of the hearing and copies of the written comments will be available to the public at the Office of the General Counsel.

What authorizes DOB to make this rule? Sections 643 and 1043(a) of the City Charter and Title 4-B of Article 4 of the Real Property Tax Law of New York State authorize DOB to make this proposed rule. DOB did not include this proposed rule amendment in its regulatory agenda for this Fiscal Year, as it was not anticipated when the agenda was drafted. The need for this proposed rule amendment came about due to an unforeseen change to the state law.

Where can I find the DOB's rules? The DOB's rules are in Title 1 of

the Rules of the City of New York. They can also be found on the DOB's website, here: http://www.nyc.gov/html/dob/html/codes_and_reference_materials/rules.shtml.

What rules govern the rulemaking process? DOB must meet the requirements of Section 1043 of the City Charter when creating or changing rules. This notice is made according to the requirements of Section 1043(b) of the City Charter.

Statement of Basis and Purpose

Originating from input from applicants and other parties affected by the existing laws and rules relating to property tax abatements for the installation of green roofs, with the assistance of the New York City Department of Environmental Protection (DEP), New York State has amended Title 4-B of Article 4 of the NYS Real Property Tax Law.

Therefore, in conjunction with DEP, the Department of Buildings is proposing to amend this rule in order to coincide with relevant amendments made to the revised state law.

Such proposed amendment to the rule will expand the definition of "vegetation layer" to include "native plant species, and/or agricultural plant species". This amendment would allow rooftop farms to qualify for the abatement, as they provide similar stormwater management benefits as other green roofs, while bringing the added benefit of providing local produce to New York City residents.

New material is underlined.

Section 1. Paragraph (7) of Subdivision (c) of Section 105-01 of Subchapter E of Chapter 100 of Title 1 of the Rules of the City of New York is amended to read as follows:

(7) Vegetation layer. The layer of a green roof required by Title 4-B § 499-aaa(10)(g) that, in accordance with generally accepted horticultural practice and as certified by an architect, engineer, New York State licensed and registered landscape architect or a horticulturist with a degree or certificate from an accredited training institute, consists of live plants such as sedum or equally drought resistant and hardy plant species, <u>native plant</u> <u>species</u>, <u>and/or agricultural plant species</u> spaced in such a manner that such plants will cover at least eighty (80) percent of such layer by the end of the compliance period.

NEW YORK CITY LAW DEPARTMENT

DIVISION OF LEGAL COUNSEL 100 CHURCH STREET NEW YORK, NY 10007 212-356-4028

CERTIFICATION PURSUANT TO CHARTER §1043(d)

RULE TITLE: Green Roof Rule Amendment **REFERENCE NUMBER:** 2013 RG 100 **RULEMAKING AGENCY:** Department of Buildings

I certify that this office has reviewed the above-referenced proposed rule as required by section 1043(d) of the New York City Charter, and that the above-referenced proposed rule:

- (i) $\;$ is drafted so as to accomplish the purpose of the authorizing provisions of law;
- (ii) is not in conflict with other applicable rules;
- (iii) to the extent practicable and appropriate, is narrowly drawn to achieve its stated purpose; and
- (iv) to the extent practicable and appropriate, contains a statement of basis and purpose that provides a clear explanation of the rule and the requirements imposed by the rule.

/s/ STEVEN GOULDEN Acting Corporation Counsel

March 26, 2014 Date

NEW YORK CITY MAYOR'S OFFICE OF OPERATIONS 253 BROADWAY, 10th FLOOR NEW YORK, NY 10007 212-788-1400 CEPTIEIC ATION/ANALYSIS

CERTIFICATION/ANALYSIS PURSUANT TO CHARTER SECTION 1043(d)

RULE TITLE: Green Roof Rule Amendment **REFERENCE NUMBER:** DOB-47

RULEMAKING AGENCY: Department of Buildings

I certify that this office has analyzed the proposed rule referenced above as required by Section 1043(d) of the New York City Charter, and that the proposed rule referenced above:

(i) Is understandable and written in plain language for the

discrete regulated community or communities;

- (ii) Minimizes compliance costs for the discrete regulated community or communities consistent with achieving the stated purpose of the rule; and
- (iii) Does not provide a cure period because it does not establish a violation, modification of a violation, or modification of the penalties associated with a violation.

<u>/s/ [Sabrina Fong]</u> Mayor's Office of Operations <u>3/26/2014</u> Date

• a10

SPECIAL MATERIALS

CITY PLANNING

■ NOTICE

A PUBLIC HEARING on the formulation of the *Proposed 2015 Consolidated Plan: the Five-Year Strategic Plan (2015 - 2019)* for US-HUD Formula Entitlement Funds will be held on Friday, April 11, 2014 beginning at 2:30 P.M. at the Department of City Planning located at 22 Reade Street, Spector Hall, Manhattan.

The Consolidated Plan defines the use of federal entitlement funds for housing, homeless assistance, supportive housing services and community development programs and is required by the United States Department of Housing and Urban Development (HUD). It consolidates the statutory requirements of the Cranston-Gonzalez Housing Act's Comprehensive Housing Affordability Strategy, and the City's application for the four HUD Office of Community Planning and Development entitlement programs: Community Development Block Grant (CDBG), HOME Investment Partnership, Emergency Solutions Grant (ESG), and Housing Opportunities for Persons with AIDS (HOPWA). The report will define the use of these federal funds for Consolidated Plan Program Years 2015 - 2019.

THE PUBLIC HEARING has been scheduled to obtain comments on the formulation of the document and on the City's use of federal funds to address housing, services for the homeless, supportive housing service and community development needs, and the development of proposed activities. Another purpose of this session is to answer and discuss questions concerning the *Proposed 2015 Consolidated Plan: One Year Action Plan.* In addition, at this forum, agency representatives will receive comments on the City's performance of Consolidated Plan activities in 2013.

For more information contact: Charles V. Sorrentino, New York City Consolidated Plan Coordinator, Department of City Planning, 22 Reade Street 4N, New York, NY 10007, (212) 720-3337.

a8-11

COMPTROLLER

■ NOTICE

Notice of Redemption

\$1,795,000

General Obligation Bonds of The City of New York

Dated: May 1, 1967

Due: May 1, in the years 2015, 2016 and 2017

NOTICE IS HEREBY GIVEN by The City of New York (the "City"), that the aforesaid bonds (the "Bonds") are called for redemption and shall be redeemed at the principal amount thereof.

<u>Maturity Date</u>	Principal <u>Amount</u>	Interest <u>Rate</u>	CUSIP No.
May 1, 2015	\$570,000	4.750%	649658AB7
May 1, 2016	\$600,000	4.750%	649658AD3

May 1, 2017 \$625,000 4.750% 649659AB5

The Bonds will come due and will be redeemed and paid on May 1, 2014 at the principal amount thereof plus any interest accrued and unpaid thereon, upon presentation thereof to The Bank of New York Mellon,¹ the City's fiscal agent.

Bonds shall be presented for payment to The Bank of New York Mellon, if by hand: The Bank of New York Mellon, 101 Barclay Street, Main Lobby, Corporate Trust Window, New York, NY 10007; if by mail: The Bank of New York Mellon, Worldwide Securities Processing, P.O. Box 2320, Dallas, TX 75201-2320; if by overnight delivery: The Bank of New York Mellon, Worldwide Securities Processing, 2001 Bryan Street, 9th Floor, Dallas, TX 75201.

From and after May 1, 2014, interest will cease to accrue upon or in respect of the Bonds.

The foregoing actions have been taken pursuant to Section 53.00 of the Local Finance Law of the State of New York and other applicable provisions of law.

THE CITY OF NEW YORK

Dated: April 1, 2014 Under Federal law, a paying agent may be obligated to withhold 28% of the gross redemption proceeds of any payment to individuals who have failed to furnish the paying agent with a valid Taxpayer Identification Number. Holders of the above-described bonds who wish to avoid the imposition of this tax should submit certified Taxpayer Identification Numbers on Form W-9 when presenting their bonds for collection.

🕶 a10

1 The name and address of the fiscal agent are subject to change at the written direction of the City.

CULTURAL AFFAIRS

■ NOTICE

THE WILDLIFE CONSERVATION SOCIETY Request for Qualifications

The Wildlife Conservation Society (WCS) is seeking qualified firms to provide full Architectural and Engineering services for the post-Sandy restoration of the New York Aquarium (NYA). A mandatory site visit will take place at 10:00 A.M. on April 17, 2014. Qualifications are due by 5:00 P.M. on April 25, 2014. Small and minority businesses and women's business enterprises are encouraged to apply.

The RFQ is available online at: ftp://ftp.wcs.org, User name: publicftp Password: Gorilla# Click on Public folder Open the NYA RFQ - Restoration of the New York Aquarium folder

If you have technical problems accessing the documents online, email

us at smasi@wcs.org for assistance. Your email should include your firm name, email address, contact person and telephone number.

• a10-15

HOUSING PRESERVATION AND DEVELOPMENT

■ NOTICE

Affordable Housing Development Opportunity in the East New York Neighborhood of Brooklyn

The New York City Department of Housing Preservation and Development (HPD) is inviting developers to submit proposals for a new construction project in the East New York section of Brooklyn.

The Request for Proposals (RFP) will be available starting April 7, 2014 on HPD's website (www.nyc.gov/hpd). Respondents can download the RFP at no charge and must register online to receive any updates or additional communications regarding the RFP.

A pre-submission conference will be held at HPD, 100 Gold Street, 1R, New York, NY on April 23, 2014 at 10:00 A.M. Interested organizations are strongly encouraged to attend the conference. If you are planning on attending the conference, please RSVP at the email address below. People with disabilities requiring special accommodations to attend the pre-submission conference should contact Arielle Goldberg at the email address below.

All proposals are due in hand no later than 4:00 P.M. on July 11, 2014. Detailed instructions are provided in the RFP.

All communications must be IN WRITING to: Arielle Goldberg NYC Department of Housing Preservation and Development Division of Planning, Marketing and Sustainability 100 Gold Street, Room 9G-5 New York, NY 10038

Livonia2RFP@hpd.nyc.gov

a8-23

REQUEST FOR COMMENT REGARDING AN APPLICATION FOR A CERTIFICATION OF NO HARASSMENT

Notice Date: April 11, 2014 To: Occupants, Former Occupants, and Other Interested Parties

Property: <u>Address</u>	Application #	Inquiry Period
615 Jefferson Avenue, Brooklyn	29/14	March 3, 2011 to Present
64A Clifton Place, Brooklyn	30/14	March 4, 2011 to Present
1082 Dean Street, Brooklyn	33/14	March 5, 2011 to Present
107 St. James Place, Brooklyn	35/14	March 20, 2011 to Present
221 Macon Street, Brooklyn	40/14	March 24, 2011 to Present
13 West 127 th Street, Manhattan	34/14	March 5, 2011 to Present
690 Lexington Avenue, Manhattar a/k/a 130 East 57th Street	n 35/14	March 14, 2011 to Present
564 West 183 rd Street, Manhattan	39/14	March 21, 2011 to Present

Authority: SRO, Administrative Code §27-2093

Before the Department of Buildings can issue a permit for the alteration or demolition of a single room occupancy multiple dwelling, the owner must obtain a "Certification of No Harassment" from the Department of Housing Preservation and Development ("HPD") stating that there has not been harassment of the building's lawful occupants during a specified time period. Harassment is conduct by an owner that is intended to cause, or does cause, residents to leave or otherwise surrender any of their legal occupancy rights. It can include, but is not limited to, failure to provide essential services (such as heat, water, gas, or electricity), illegally locking out building residents, starting frivolous lawsuits, and using threats or physical force. The owner of the building identified above has applied for a

The owner of the building identified above has applied for a Certification of No Harassment. If you have any comments or evidence of harassment at this building, please notify HPD at CONH Unit, 100 Gold Street, 6th Floor, New York, NY 10038 by letter postmarked not later than 30 days from the date of this notice or by an in-person statement made within the same period. To schedule an appointment for an in-person statement, please call (212) 863-5277 or (212) 863-8211.

• a10-18

OFFICE OF MANAGEMENT AND BUDGET

■ NOTICE

COMMUNITY DEVELOPMENT BLOCK GRANT PROGRAM (CD)

FINAL NOTICE AND PUBLIC EXPLANATION OF A PROPOSED ACTIVITY IN A 100-YEAR FLOODPLAIN

To: All Interested Agencies, Groups and Individuals

This is to give notice that the City of New York has conducted an evaluation as required by Executive Order 11988 in accordance with HUD regulations at 24 CFR 55.20 Subpart C: Procedures for Making Determinations on Floodplain Management. This evaluation is made to determine the potential effect that its activity in the floodplain will have on the human environment. This notice is <u>not</u> related to the Community Development Block Grant Disaster Recovery Program.

Bronx River Project

The Bronx River Alliance (Alliance) works in harmonious partnership with the New York City Department of Parks & Recreation (Parks

Dept.) to protect, improve and restore the Bronx River corridor so that it can be a healthy ecological, recreational, educational and economic resource for the communities through which the river flows. In addition to their efforts to inform and educate the public about the river, the Alliance and the Parks Dept. have already made substantial progress in cleaning and improving the river and its environs. The physical improvements have been primarily made through the availability of other funding sources. The Program's CD allocation (\$190,000 in CD 40/2014) covers the Bronx River Conservation Manager position and two crew leader positions who assist in clean-

up activities as well as in riverbank stabilization, removing invasive plants from natural areas, planting of native trees and shrubs, and installing rainwater harvesting systems.

The target area is the length of the Bronx River from the Westchester County border on the north to the river's mouth at the East River on the south. Thus, there is no alternative location for the program's activities.

The Alliance and the Parks Dept. make every effort to restore the river to its original conditions. Water quality is monitored, polluting sources are identified and remediated to the extent possible, and vacant industrial sites are being reclaimed and converted for public use. The activities being undertaken are coordinated with many partners such as other city agencies, state agencies, nonprofit organizations, local community groups, schools and individuals. The project's activities will result in positive impacts on the floodplain.

The alternative of no action is unacceptable. Unfortunately, for decades, and continuing as late as the 1970's and early 1980's, it was a lack of funding and inaction that allowed the river to become polluted and it and its banks filled with debris. It was the initial efforts of Bronx River Restoration and now the Alliance that have greatly restored the river and have allowed the public to once again enjoy it as a recreational destination.

This activity will have no significant impact on the environment for the following reasons: The CD-funded activities remove blighting and polluting influences from the river and help restore it to its original conditions

There are three primary purposes for this notice. First, people who may be affected by activities in floodplains and those who have an interest in the protection of the natural environment should be given an opportunity to express their concerns and provide information about these areas. Second, an adequate public notice program can be an important public educational tool. The dissemination of information about floodplains can facilitate and enhance Federal efforts to reduce the risks associated with the occupancy and modification of these special areas. Third, as a matter of fairness, when the Federal government determines it will participate in actions taking place in floodplains, it must inform those who may be put at greater or continued risk.

Additional information is available and can be obtained at the Office of Management and Budget, Community Development Unit, 255 Greenwich Street, 8th Floor, New York, New York 10007 between 10:00 A.M. and 5:00 P.M. Monday through Friday. Please call (212) 788-6177 to make an appointment to view the file. All interested persons, groups and agencies are invited to submit comments regarding the proposed use of federal funds to support a project in a floodplain. Such comments should be received at the Community Development Unit on or before April 11, 2014. All such comments so received will be considered.

City of New York: Bill de Blasio, Mayor Office of Management and Budget, Dean Fuleihan, Director. Date: April 4, 2014.

a4-10

LATE NOTICES

BOARD OF STANDARDS AND APPEALS

PUBLIC HEARINGS

ADDED CASE APRIL 29, 2014, 10:00 A.M.

NOTICE IS HEREBY GIVEN of a public hearing, Tuesday morning, April 29, 2014, 10:00 A.M., in <u>Spector Hall, 22 Reade Street</u>, New York,

BZ CALENDAR

142-92-BZ APPLICANT - Kramer Levin Naftalis & Frankel LLP, for New York Methodist Hospital, owner.

SUBJECT - Application March 20, 2014 - Amendment of a previously approved special permit (§73-48) for a community facility (New York Methodist Hospital). The application seeks to amend the approved plans to accommodate required accessory parking in a new ambulatory care facility. R6, C1-3/R6B & R7B zoning districts.

PREMISES AFFECTED - 473-541 6th Street aka 502-522 8th Avenue, 480-496 & 542-548 5th Street & 249-267 7th Avenue, Block 1084, Lot 36, 164, 1001/1002, Borough of Brooklyn. CÓMMUNITY BÓARD #6BK

Jeff Mulligan, Executive Director

a10-11

FIRE DEPARTMENT

■ NOTICE

Notice of Adoption of Final Rule

Amendment of Fire Department Rules *Notice of Violation, Certification of Correction and Stipulation Procedures," and 3 RCNY \$109-02, entitled "Consolidation of Administrative Code Provisions For Enforcement Purposes'

NOTICE IS HEREBY GIVEN PURSUANT TO THE AUTHORITY VESTED in the Fire Commissioner of the City of New York pursuant to Section 489 of the New York City Charter and Section 102 of the New York City Fire Code, and in accordance with the requirements of Section 1043 of the New York City Charter, that the New York City Fire Department has adopted amendments to Fire Department rules 3 RCNY \$109-01, entitled "Notice of Violation, Certification of Correction and Stipulation Procedures", and 3 RCNY 109-02, entitled "Consolidation of Administrative Code Provisions For Enforcement Purposes.'

The public hearing was held on March 14, 2014. The amendments to the rules shall take effect on April 10, 2014.

The Notice of Adoption, final amended rule and the Statement of Basis and Purpose of Final Rule, will be available on the Fire Department's website (www.nyc.gov/fdny) and NYCRULES (www.nyc.gov/NYCRULES).

Statement of Basis and Purpose of Final Rule

The Fire Department has amended two Fire Department rules, 3 RCNY §109-01, entitled "Notice of Violation, Certification of Correction and Stipulation Procedures", and 3 RCNY 109-02, entitled "Consolidation of Administrative Code Provisions For Enforcement Purposes.'

The amendments to 3 RCNY §109-01 have been made to reflect the current unit within the Fire Department to which certificates of correction of violations should be directed.

The amendments to 3 RCNY §109-02 have been made as a result of the enactment of Local Law No. 148 of 2013, which amended the New York City Fire Code, effective March 30, 2014.

The amendments to Section 109-02 incorporated the new or amended Fire Code section numbers into the rule and deleted the section numbers that have been repealed or renumbered. In addition, the violation categories set forth in Section 109-02 have been amended as follows:

- Violation Category 5 has been amended to limit its application to recordkeeping violations, with posting of permits moved to Violation Category 6 ("Signs, Postings, Notices and Instructions"):
- · Violation Category 8 has been amended to include storage of combustible material;
- Violation Category 9 has been amended to include rooftop access; and
- Violation Category 30 has been amended to include emergency preparedness for all buildings and occupancies subject to emergency preparedness requirements, not just office buildings, hotels and motels, and to include the preparation of an emergency preparedness plan (formerly referenced in Violation Category 19).

The final rule includes one change from the proposed rule, which

was published on February 12, 2014. Section 109-02(b) has been amended to conform the terminology of Violation Category 24 to that of the Notice of Violation form that has been in use since May 2012. With the approval of the Environmental Control Board, the heading of Violation Category 24 was revised at that time from "Racks and Shelf Storage" to "Storage of Hazardous/Combustible Materials," which more clearly indicated the regulated materials to which the section applied. This final rule amends the heading of Violation Category 24 to "Storage of Hazardous Materials and Commodities" (combustible materials having already been incorporated by the rule into Violation Category 8) and makes one other conforming text change.

The Fire Department's authority for this rule is found in Sections 489 and 1043 of the New York City Charter and Section 102 of the New York City Fire Code.

Terms used in the final rule that are defined in the Fire Code or elsewhere in the Fire Department's rules are indicated by *italics*.

New material is <u>underlined</u>. Material that has been deleted is in [brackets].

"Shall" and "must" denote mandatory requirements and may be used interchangeably in the rules of this department, unless otherwise specified or unless the context clearly indicates otherwise.

1. Subdivision (c) of 109-01 of Title 3 of the Rules of the City of New York is amended as follows:

§ 109-01 Notice of Violation, Certification of Correction and Stipulation Procedures

(c) Certification of Correction of Violations

* *

(3) The signed and notarized certificate of correction shall be directed to:

Administrative Enforcement Unit Bureau of [Fire Prevention] Legal Affairs New York City Fire Department 9 MetroTech Center Brooklyn, NY 11201-3857

(4) The certificate of correction must be received by the <u>Administrative</u> Enforcement Unit of the Bureau of [Fire Prevention] <u>Legal Affairs</u> no later than the close of business on the 35th calendar day from the date of offense set forth on the notice of violation. Both the date of offense and the date for certification of correction are indicated on the face of the violation.

* * *

 $2. \,$ Section 109-02 of Title 3 of the Rules of the City of New York is amended as follows:

\$ 109-02 Consolidation of Administrative Code Provisions For Enforcement Purposes

- (a) Scope. This section establishes violation categories for the purpose of enforcing the provisions of the New York City Fire Code (FC) (Title 29 of the Administrative Code); Title 15 of the Administrative Code (Fire Prevention and Control); the New York City Construction Codes (Title 28 of the Administrative Code); the *rules* promulgated by the Department and codified in Title 3 of the Rules of the City of New York (3 RCNY); and/or other laws, [*rule*] <u>*rules*</u> and regulations enforced by the Department. These violation categories will be cited by Department personnel in connection with the issuance of notices of violations returnable before the New York City Environmental Control Board, in lieu of citation to a particular code or *rule* section.
- (b) Violation Categories. The following violation categories are established for the aforementioned enforcement purposes:

Violation Category 1: Portable Fire Extinguishers and Fire Hoses

Failure to provide and/or maintain required portable fire extinguishers, fire hoses or other

portable fire extinguishing devices, in violation of FC 303.5; [304.4;] 307.4; 307.5; [308.6;] 309.4; 309.7; 315.3; [316.5;] $\underline{317.5}$; $\underline{319.6}$; 603.3; 609.6; 901.4; [904.11;] 906.1; 906.2; $\underline{906.3}$; 1105.2[,]; 1105.3[,]; 1105.4[,]; 1105.5[,]; 1105.6[,]; 1107.7; 1110.6; 1208.4; 1407.3; 1415.1; 1417.3; 1418.1; $\underline{1504.4}$; 1504.5; [1504.6;] 1505.5; $\underline{1506.4}$; [1507.10] $\underline{1510.1}$; 1908.8; 1909.5; 2003.5; 2106.3; 2205.5;

2208.7; 2210.6; 2211.6; 2306.10; 2404.12; 2404.13; 2508.2; 2604.2; 2707.9; 2903.6; 2906.6; 3309.9; 3403.2; 3404.3; 3405.4; 3406.2; 3406.4; 3406.8; 3506.5; and 3808.2; Administrative Code section 28-103.1; and/or such other Fire Code, Administrative Code, or *rule* sections as provide therefor.

Violation Category 2: Combustible Waste Containers

Failure to provide a required container for *combustible waste* and/ or store *combustible waste* in a required container, in violation of FC 304.3; 310.6; 1404.2; 1503.4; <u>1509.3</u>; [1511.8] <u>2204.1</u>; 2210.5; 2211.2; 2903.1; and 4204.1; and/or such other Fire Code, Administrative Code, or *rule* sections as provide therefor.

Violation Category 3: Permits

Failure to obtain, renew or otherwise possess a *Department permit* required for any material, operation or *facility* regulated by the Fire Code, in violation of FC105.6; and/or such other Fire Code, Administrative Code, or *rule* sections as provide therefor.

Violation Category 4: Unlawful Quantity or Location of Regulated Material

Manufacturing, storing, *handling*, using, transporting, selling or possessing *hazardous materials*, combustible materials, or other materials regulated by the Fire Code in an amount in excess of the quantity authorized by *Department permit* and/or the quantity or location restrictions for such materials set forth in the Fire Code or the *rules*, in violation of FC <u>105.1</u>; 303.7; 309.1; <u>313.3</u>; <u>315.5</u>; 1206.2; 1206.3; <u>1406.3</u>; <u>1406.4</u>; <u>1406.5</u>; 2210.2; 2306; 2307; 2308; [2904; 2905]; 2703.1; 2703.11; 2706.6; <u>2806.2</u>; 2806.3; <u>2806.4</u>; <u>2806.5</u>; <u>2904</u>; <u>2905</u>; 3404.3; 3404.4; 3405.3; <u>3504.1</u>; 3504.2; [3507.3]; <u>3508.3</u>; 3805.3; 3809.12; and 4204.1; and/or such other Fire Code, Administrative Code, or *rule* sections as provide therefor.

Violation Category 5: [Posting of Permits and] Recordkeeping

Failure to [post a *permit* and/or] maintain and/or produce <u>required</u> recordkeeping, including records of inspections, tests, servicing, fire watch, emergency preparedness drills and other operations and maintenance, in violation of FC 105.3; 107.2; 107.7; <u>311.5;</u> [316.5;] <u>317.5; 401.3; 6.1 (incorporating by reference former FC 405.5); 401.4; 401.5; 401.7; 401.8; [405.5;] 604.3; 606.1; 606.14; 609.7; 901.6; 901.7; <u>901.9; 904.11; 906.2; 907.20; 909.1; 909.2; 910.2; 1106.5; 1201.4; 1205.4; 1408.1; [2201.9;] <u>2201.10; 2204.3; 2204.4; 2206.2; 2208.1; 2208.2; [2208.7]; 2209.1; 2210.3; 2603.5; 2604.3; 2707.5; 3008.8; 3303.2; and 3307.16; and/or such other Fire Code or *rule* sections as provide therefor.</u></u></u>

Violation Category 6: Signs, Postings, Notices and Instructions

Failure to provide and/or maintain required signs, postings, notices, and/or instructions, in violation of FC 105.3; 310.3; 310.5; 316.2; 401.2; 401.3.6.1 (incorporating by reference former FC <u>408.8; 408.9; 408.11; 408.14); 401.6; 405.5; 406.2;</u> [408.8; 408.9; $\begin{array}{c} 408.11; \ 408.14;] \ \underline{410.4}; \ 501.4; \ \underline{503.2}; \ [503.3; \ 503.7;] \ 504.4; \ 505.2; \\ \underline{505.5}; \ [507.2;] \ 510.1; \ 605.3; \ 606.7; \ [606.9;] \ 607.2; \ [608.6;] \ \underline{608.6}; \\ \end{array}$ <u>609.3;</u> [609.8;] 703.2; <u>903.5;</u> 904.3; 904.8; 904.10; 904.11; <u>906.6;</u> 907.19; 912.4; 1027.7; 1103.2; 1105.7; 1106.3; 1204.2; 1205.1; 1404.1; 1405.4; 1406.2; 1409.1; 1418.1; 1503.2; [1506.9;] 1507.4; 1510.6; 1607.1; 1703.3; 2107.1; 2204.1; 2204.2; [2204.3;] $\overline{2205.4}$; $\begin{matrix} [2206.12;] & 2208.1; & 2206.8; & \underline{2209.1}; & 2210.5; & 2210.6; & \underline{2211.8}; & 2305.3; \\ 2404.6; & 2603.6; & 2609.3; & 2609.5; & 2703.5; & 2703.6; & 2703.7; & 2703.11; \end{matrix}$ 2704.3; 2906.5; 2906.6; 3003.2; 3008.8; 3304.6; 3307.3; 3307.13; 3403.5; 3404.2; 3404.3; 3405.4; 3406.2; 3406.4; 3406.8; 3503.1; 3705.3; 3807.2; 3903.3; 4003.3; 4006.2; 4006.6 and 4303.3; Administrative Code sections 28-103.1 and 15-127(c)(3); and/or such other Fire Code, Administrative Code, or *rule* sections as provide therefor.

Violation Category 7: Labels and Markings

Failure to provide and/or maintain a required and/or approved label, or other marking, in violation of FC 112.3; 309.1; 313.5; 504.4; 505.1; 505.3; 505.4; 510.4; 512.4; 603.6; 605.7; [606.9;] 609.3; 803.1; 803.2; [803.5;] 1403.1; 1406.2; 1606.1; 2107.2; 2206.7; 2208.2; 2211.5; 2211.8; 2404.2; 2703.5; 2703.7; 2803.2; 3003.2; 3203.4; [3203.4;] 3403.5; 3404.2; 3404.3; 3405.4; 3406.4; and 3704.2; [and 4106.1;] <u>Administrative Code section 28-103.1;</u> and/ or such other Fire Code, Administrative Code, or *rule* sections as provide therefor.

Violation Category 8: <u>Storage</u>, Accumulation and Removal of Combustible <u>Material and</u> Waste

^{* * *}

[Failure] Storage of combustible material, failure to timely remove combustible waste from the premises, and/or allowing the accumulation of combustible waste and/or vegetation upon a premises, in violation of FC 304.1; 304.2; 307.5; 311.3; <u>311.5;</u> 315; [316.5;] <u>317.5; 318.3; 319.3;</u> [408.1;] 606.10; <u>1027.3;</u> 1027.4; 1103.3; 1106.4; 1205.1; 1404.2; 1405.3; 1605.1; 2210.5; 2404.5; 2503.3; 2604.1; [2604.1] 2604.3; 2609.4; 2703.12; 2704.11; 2705.3; 2903.1; 3003.5; [3203.6;] <u>3204.3;</u> 3304.7; 3404.4; 3406.2; 3504.2; 3604.3; 3807.3; 4203.2; and 4204.1; <u>Administrative Code Section 28-103.1;</u> and/or such other Fire Code, Administrative Code, or *rule* sections as provide therefor.

Violation Category 9: Rooftop Access and Means of Egress

Failure to provide <u>required rooftop access to, or</u> required means of egress from, any premises or part thereof, free from obstructions or impediments, including <u>unobstructed passage across the building</u> <u>parapet, unobstructed landing areas, and unobstructed clear</u> <u>paths, and overcrowding</u> by reason of the presence of persons in locations that obstruct or impede egress, and/or failure to maintain <u>rooftop access or means of egress</u>, in violation of FC 315.2; <u>504</u>; 801.6; 1001.2; 1027; [1207.2] <u>1411.1</u>; 1411.2; [1504.1;] <u>1504.3</u>; 2404.4; 2404.18; 2804.3; 3003.3; 3404.3; 3406.4; 3506.3; 3809.4; and 4203.3; Administrative Code section 28-103.1; and/ or such other Fire Code, Administrative Code, or *rule* sections as provide therefor.

Violation Category 10: Overcrowding

Failure to limit the number of persons in a *premises* or any part thereof, in violation of FC 107.6; <u>202</u>; 403.2; and 1027.3; Administrative Code section 28-103.1; and/or such other Fire Code, Administrative Code, or *rule* sections as provide therefor.

Violation Category 11: General Maintenance

Failure to maintain devices, equipment, systems, *facilities* or *premises*, or part thereof, in good working order (except as otherwise provided in Violation Categories 6[,] and 7[, 12, 13, 14, 15, 16 and 20]), in clean condition, or in compliance with other general maintenance or housekeeping requirements, in violation of FC <u>107.1</u>; 304.1; <u>609</u>; [904.11;] <u>1027.6</u>; 1303.2; 1405.3; [2205.7;] 2211.2; and 3304.8; <u>Administrative Code section 28-103.1</u>; and/ or such other Fire Code, Administrative Code, or *rule* sections as provide therefor.

Violation Category 12: Fire Protection Systems

Failure to provide and/or maintain fire protection systems, including sprinkler systems and other fire extinguishing systems, standpipe systems, fire pumps, fire alarm systems, and/ or other devices, and equipment associated with fire protection systems, or to prevent unnecessary alarms and unwarranted alarms, in violation of FC 901.6; 901.7; 901.9; 903.5; 903.6; 904.5; 904.6; 904.7; 904.8; 904.9; 904.10; 904.12; 904.13; 905.12; 907.20; 908.10; 909.1; 909.2; 910.2; [910.5;] 912.6; 913.5; 914.2; and 3406.4; Administrative Code section 28-103.1; and/or such other Fire Code, Administrative Code, or rule sections as provide therefor.

Violation Category 13: Flame-Resistant Materials

Failure to provide and/or maintain *flame-resistant materials*, in violation of FC 306.3; 805; 2404.2; and 2706.11; Administrative Code section 28-103.1; and/or such other Fire Code, Administrative Code, or *rule* sections as provide therefor.

Violation Category 14: Fire-Rated Doors and Windows

Failure to provide, protect and/or maintain a required door or window, including fire-rated doors, self-closing doors, access doors, or fire-rated glass, in violation of FC 703.2; 703.4; <u>2306.6</u>; 2604.1; and 2804.6; Administrative Code section 28-103.1; and/or such other Fire Code, Administrative Code, or *rule* sections as provide therefor.

Violation Category 15: Fire-Rated Construction

Failure to provide and/or maintain required fire-rated construction, including walls and other partitions, in violation of FC [304.4;] 311.2; 311.5; 315.2; 703.1; 1404.8; 1803.14; 2306.3; 2604.1; 2706.6; 2904; and 3006.2; Administrative Code section 28-103.1; and/or such other Fire Code, Administrative Code, or *rule* sections as provide therefor.

Violation Category 16: Ventilation

Failure to provide and/or maintain required and/or approved natural or mechanical ventilation, including required devices, equipment or systems, in violation of FC 309.1; 309.3; [608.5;] 608.6; 609; 904.11; 1204.2; 1205.2; 1205.3; 1405.2; [1504.1;] 1504.2; 1504.3; 1504.4; 1504.5; [1505.2;] 1505.3; 1505.4; 1506.3; [1506.10;] 1507.3; [1507.4;] 1509.2; [1510.3;] 1510.5; [1511.5;] 1803.14; 2005.5; 2211.4; 2211.7; 3006.2; 3007.2; 3008.5; 3404; 3405; 3406; 3506.3; and 3803.2; Administrative Code section 28-103.1; and/ or such other Fire Code, Administrative Code, or *rule* sections as

provide therefor.

Violation Category 17: Certificates of Fitness and Certificates of Qualification

Failure to obtain and/or produce a *certificate of fitness* and/or *certificate of qualification* for the supervision and/or operation of materials, operations and/or *facilities*, in violation of FC 303.4; 306.2; 307.6; 313.5; [316.3;] 317.3; 401.3; 401.3; 401.3; 6.1 (incorporating by reference former FC 401.6; 401.7; 403.1; 401.4; 401.5; [401.6; 401.7;] 403.1; 404.3; 405.3; 405.4; 407.2; 407.3; 601.4; 603.1; 606.1; 609.4; 801.7; 901.6; 901.7; 905.1; 914.3; 1110.6; 1201.4; 1403.6; 1404.5; 1406.2; 1408.1; 1418.1; 1501.4; 1701.4; 2201.7; 2201.8; 2211.1; 2404.20; 2603.4; 2604.2; 2706.4; 2707.7; 2801.3; 2906.4; 2506.4; 3501.4; 3501.4; 3101.4; 3201.4; 3301.5; 3401.6; 3406.2; 3406.4; 3501.4; 3510.3; 3601.4; 3101.5; a801.5; 3901.5; 4001.4; 4101.5; 4201.5; 4301.5; and 4401.5; Administrative Code section 28-103.1; and/or such other Fire Code, Administrative Code, or*rule*sections as provide therefor.

Violation Category 18: Certificates of Approval, Certificates of License and Company Certificates

Failure to obtain and/or produce a *certificate of approval*, *certificate of license* or company certificate, in violation of FC 801.8; 901.4; 901.6; 1025.5; <u>1501.5;</u> [1504.1;] 1701.4; [2201.8;] <u>2201.9; 2601.7;</u> 3301.5; [and] 3401.8; <u>and 3507.3;</u> and/or such other Fire Code, Administrative Code, or *rule* sections as provide therefor.

Violation Category 19: Affidavits, Design and Installation Documents and Other Documentation

Failure to prepare, produce, file with the *Department* and/ or submit for Department approval affidavits, applications, certifications, *design and installation documents* and/or other required documentation, in violation of FC 105.2; 105.3; 105.4; [404.2;] <u>407.4;</u> [606.1; 2206.2;] <u>2703.4;</u> and 3406.4; Administrative Code section 28-103.1; and/or such other Fire Code, Administrative Code, or *rule* sections as provide therefor.

Violation Category 20: Inspection and Testing

Failure to conduct a required initial or periodic inspection or test of any device, equipment, system, *facility* or *premises*, in violation of FC <u>105.4</u>; [401.8;] 508.4; 508.5; <u>511.2</u>; 604.4; 606.6; 903.5; 903.6; 904.1; 904.11; 905.12; 912.6; 913.5; 1106.19; 1107.6; 2206.9; 3403.6; 3404.2; and 3406.4; Administrative Code section 28-103.1; and/or such other Fire Code, Administrative Code, or *rule* sections as provide therefor.

Violation Category 21: Portable Containers

Failure to provide or use a required *container*, in violation of FC <u>2204.1</u>; [2204.4;] <u>2210.3</u>; 3003.1; 3203.1; 3404.3; [and] <u>3405.2</u>; and 3406.2; and/or such other Fire Code, Administrative Code, or *rule* sections as provide therefor.

Violation Category 22: Stationary Tanks

Failure to provide a required *stationary tank* storage system, including aboveground or underground flammable or combustible liquid storage tank systems, and devices and equipment associated with such systems, in violation of FC 1207.3; 2009.2; 2206.2; and 3404; Administrative Code section 28-103.1; and/or such other Fire Code, Administrative

Code, or *rule* sections as provide therefor.

Violation Category 23: Storage Facilities

Failure to provide a required storage facility, including storage cabinets, enclosures, rooms or vaults, in violation of FC <u>609.2</u>; [904.11] <u>1406.3</u>; <u>1406.4</u>; 2703.8; <u>2706.8</u>; <u>2904</u>; 3003.5; <u>3104</u>; <u>3404.3</u>; <u>3504</u>; <u>3604</u>; <u>3703</u>; <u>3809</u>; <u>3904</u>; <u>4004</u>; <u>4104</u>; <u>4204</u>; <u>4304</u>; and <u>4404</u>; and/or such other Fire Code, Administrative Code, or *rule* sections as provide therefor.

Violation Category 24: [Racks and Shelf] Storage <u>of</u> <u>Hazardous Materials and Commodities</u>

Failure to provide required racks and shelf storage, and/or failure to store *hazardous materials*, *commodities* or other goods [thereupon] in an approved manner, in violation of FC 2307; 2308; and 3404.3; and/or such other Fire Code, Administrative Code, or *rule* sections as provide therefor.

Violation Category 25: Electrical Hazards

Failure to provide and/or maintain required electrical devices and/or equipment (except as otherwise provided in Violation Category 27 for electrical lighting hazards), and/or allow electrical hazards to exist, in any *facility* or *premises*, in violation of FC 603.1; 604.1; 605; 606.15; 804.3; [804.4;] 904.3; 1106.3; 1106.5; 1204.2; 1404.7; 1503.2; [1504.1;] <u>1504.4; 1504.5;</u> [1504.7;] <u>1505.7</u>; [1505.10; 1506.2;] <u>1506.4</u>; [1507.3;] <u>1510.3</u>; [1510.5;] 1604.2; 1703.2; 2004; 2005.6; 2201.5; <u>2204.1</u>; [2204.7; 2208.1; 2208.8; <u>2209.2</u>; 2211.3; 2211.8; 2606; 2703.8; 2704.7; 2705.1;

3003.6; 3008.5; <u>3203.6</u>; [3203.7;] 3403.1; 3405.3; 3406.5; 3406.8; 3504.2; 3704.2; <u>3809.14</u>; [3809.15;] 3904.1; and 3904.2; and/or such other Fire Code, Administrative Code, or *rule* sections as provide therefor.

Violation Category 26: Heating and Refrigerating Equipment and Systems

Failure to provide and/or maintain required heating and/or *refrigerating systems* and/or devices and equipment associated with such equipment or systems, in violation of FC <u>313.6; 315.2;</u> [315.2.3;] 603.5; <u>605.10;</u> 606.5; 606.8; 606.9; 606.11; 606.12;

908.6; <u>1204.2</u>; [1204.2.2;] 1303.1; 1403.5 1503.2; <u>1504.3</u>; [1504.7] 2005.6; 2201.6; 2210.2; 2404.15; 3304.6; 3405.3; 3406.4; and 4204.4; Administrative Code section 28-103.1; and/or such other Fire Code, Administrative Code, or *rule* sections as provide therefor.

Violation Category 27: Electrical Lighting Hazards

Failure to provide and/or maintain required lighting devices or equipment and/or protection therefor, in violation of FC 605.2; 605.9; 605.11; 1504.3; [1504.5;] 1604.4; 2404.9; 2705.1; <u>3203.10;</u> [3203.11;] and 4203.4; <u>Administrative Code section 28-103.1;</u> and/ or such other Fire Code, Administrative Code, or *rule* sections as provide therefor.

Violation Category 28: Open Fires, Open Flames and Sparks

Causing or allowing an *open fire*, *open flame* or sparking device or equipment to be built, kindled, lit, maintained, operated or used,



and/or failure to provide protection therefor, in violation of FC 307.1; <u>307.5</u>; <u>307.6</u>; 308; 309.1; 309.5; 309.6; [316.2;] <u>317.2</u>; <u>319.3</u>; 804.3; [904.11;] 1104.6; 1106.10; 1303.1; 1404.3; 1503.2; 1606.2; 1703.2; 2003.6; 2005.6; <u>2204.1</u>; [2204.7;] <u>2208.1</u>; [2208.7;] 2210.5; 2504.1; 2604; 2605.5; 2703.7; 2904.6; 3304.7; and 3309.11; and/ or such other Fire Code, Administrative Code, or *rule* sections as provide therefor.

Violation Category 29: Designated Handling and Use Rooms or Areas

Failure to provide a required room or area for *handling* and/or use of materials, operations or other activity regulated by the Fire Code, in violation of FC 310.2; [1504.1; 1504.1; 1504.1;] <u>1504.2;</u> <u>1504.5;</u> 2601.3; 2705; 3105.1; 3405.3; [3405.3;] 3505.1; 3605.1; 3703; 3905.1; 4005.1; 4105.1; 4204.1; 4305.1; and 4405.1; and/ or such other Fire Code, Administrative Code, or *rule* sections as provide therefor.

Violation Category 30: [Fire Safety in Office Buildings, Hotels and Motels] <u>Emergency Planning and Preparedness</u>

Failure to comply with [the fire safety requirements for *office buildings*, hotels and/or motels] <u>emergency planning and preparedness requirements (except as otherwise provided in Violation Categories 5, 6 and 17)</u>, in violation of FC [401.8 and 404] <u>Chapter 4, including 401.3.6.1 (incorporating by reference former FC 404)</u>; and/or such other Fire Code, Administrative Code, or *rule* sections as provide therefor.

109-01 and 109-02 (4/8/14)

FIRE DEPARTMENT 9 METROTECH CENTER BROOKLYN, N.Y. 11201-3857

STATEMENT OF SUBSTANTIAL NEED FOR EARLY IMPLEMENTATION

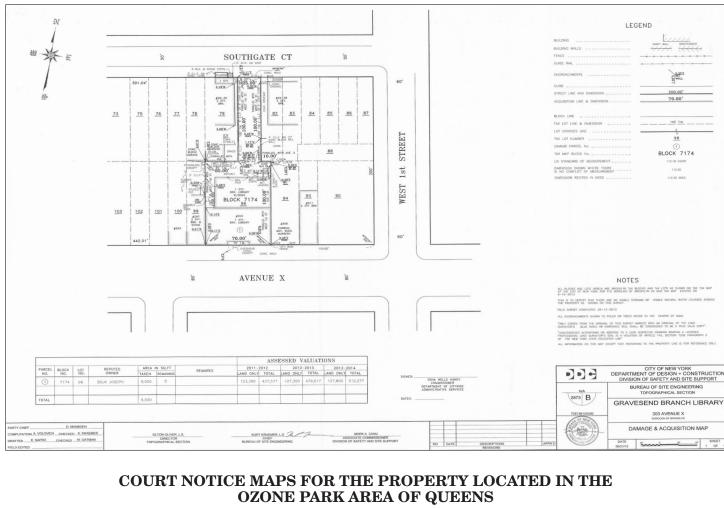
In accordance with Section 1043(f)(1) of the New York City Charter, the Fire Department has determined that there is a substantial need to have the rule amending Sections 109-01 and 109-02 of Title 3 of the Rules of the City of New York take effect on April 9, 2014, and to waive the requirement that thirty days elapse prior to the effective date of the rule, and the Mayor has approved the earlier implementation of this rule. There is a substantial need for the implementation of this rule on April 9, 2014, to enable the Fire Department to timely enforce, through the issuance of notice of violations returnable before the New York City Environmental Control Board, the provisions of the amended New York City Fire Code (enacted by Local Law No. 148 of 2013, effective March 30, 2014). Section 109-02 serves to provide notice to the public of the Fire Code sections consolidated into the violation categories cited by the Fire Department on such notices of violations.

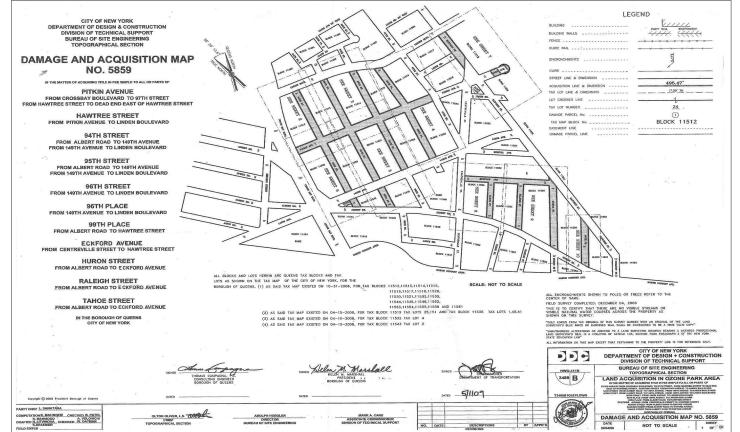
Bill de Blasio Mayor

Schol Acasen


Salvatore J/Cassano Fire Commissioner

Date

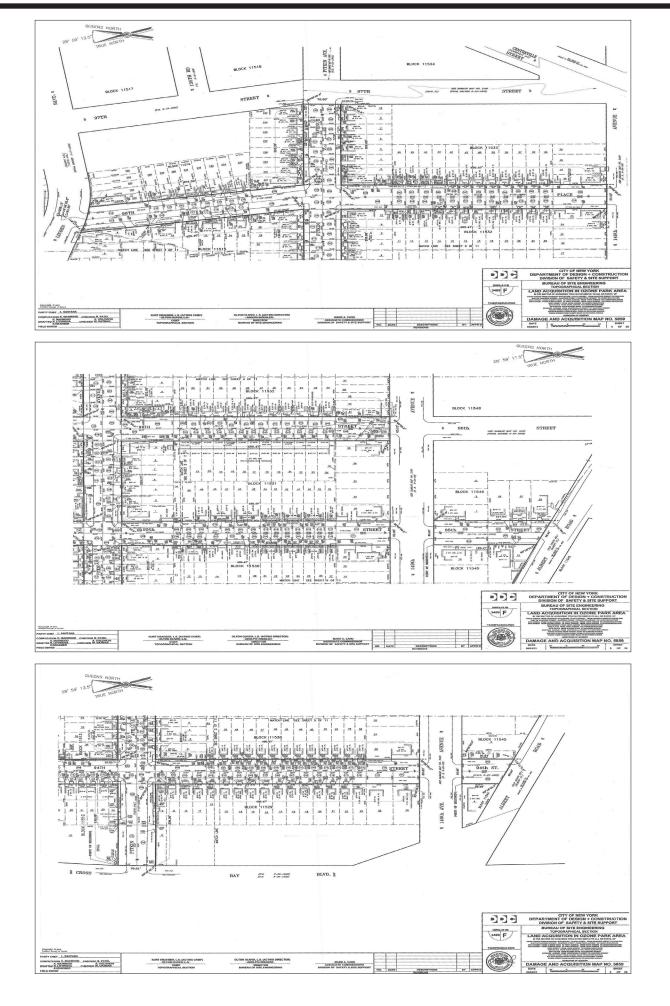


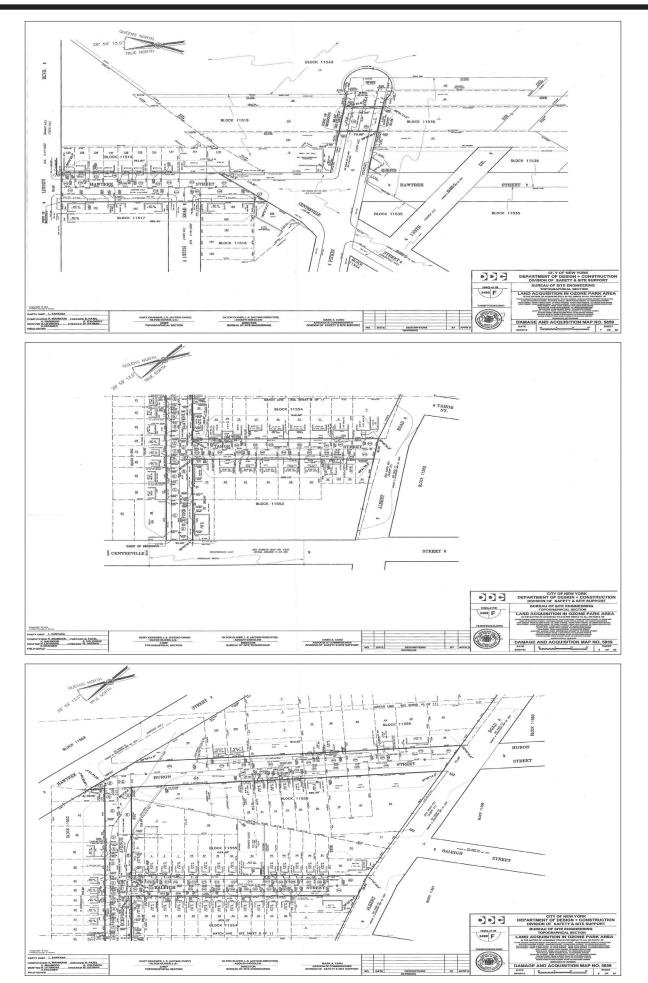



COURT NOTICE MAP FOR GRAVESEND BRANCH LIBRARY



1245







PARCEL NO.	ADJACENT BLOCK NO.	ADJACENT TO LOT NO.	REPUTED OWNER OF ADJACENT LOT *	TAKEN	IN SO.FT REMAINING	REMARKS	REMARKS	
	11514	19	LAPPAS, DOMINICK J. DODKERY, CLIFTON	780	N/A N/A	800 OF 96% STREET C.C.O. 3-17-1930	This part of the rt set is being taken subject to the encreachment of the steps on tax lot 10 in tax block 11514, as long as such encreachmer is shall stand	
		18	PARCH K. MOLLER FENCIALE THESE	780	N/A N/A	800 OF 86th STRETT C.C.O. 3-17-1520 RDD OF 96th STRETT C.C.O. 3-17-1520		NOTE: SOLE OF THE ROOPERTY BENG THANKI IN BUNK TAKEN HUBBERT TO THE EXCOLORIMENT OF DEPEND STRUCTURE STRUCTURES, HORPOVENTIEST AND ADMINISTRALISES STRUCTURE OF MUNITURE PARCELLS TO BE ACOUNTED AND MATLY UPON THE LANES AND PREDICTS AND ADMINIST PARCELLS AND AS SUCH DOCUMENTIES SHALL STANK, OSE THE CLARKE TO DETERMINE WHICH OF TAKE ME SHALL TO THE ROMOLINE THE SHALL STANK, OSE THE CLARKE TO DETERMINE WHICH OF TAKE ME SHALL TO THE ROMOLINE THE SHALL STANK, OSE THE CLARKE TO DETERMINE WHICH OF TAKE STRUCTURE TO RECENCE
(1)		15	HANDSMAN, RUTH	900	N/A	860 OF 96% STREET C.C.O. 3-17-1930		SHALL STANG. SEE THE CHART TO DETERMINE WHICH LOTS ARE BEING TAKEN SUBJECT TO ENGRACHMENT
3		14	JOHN HARTNEY POLLARI-DE NICOLA, J	909 920	8/A 8/A	800 OF 98% STREET C.C.O. 3-17-1930 800 OF 96% STREET C.C.O. 3-17-1930	This port of this should be taken to be a start of the should be the encroachment of the shape on tax list 14 in tax block 11654, as long as audio memoricalments that all band is band to the encroachment of the shape on tax list 12 in tax block 11654, as long as audio this part of this share it and the share shape to the encroachment of the shape on tax list 12 in tax block 11654, as long as audio memoricalments that share it and	
(95)	11514	10	KONG, KIN SANG	2,788	N/A	C.C.O. 3-17-1930 460 CF 66% STREET C.C.O. 3-17-1930	encreachments shall stand This part of this showl is being taken subject to the encreachment of the ganage on tax lot 10 in tax block 11014, as long as such instructorhemets abilit stand	
(97) (97)	11515	3	NEZZO VENCENT J	1,392	N/A	BED OF BETH STROET C.C.O. 3-17-1930 BED OF BETH STREET		
30		4	31 0 GUAN	500	N/A N/A	800 of 901H STROOT C.C.O. 3-17-1930 800 of 901H STROOT C.C.O. 3-17-1930		
(9)		50	CASTILLO, ROBERTO	600	N/A	BCD OF Sets STREET C.C.G. 3-17-1830		
8		49	LI MD GN	600	N/A N/A	EED OF 16th STREET C.C.O. 3-17-1930		
		45	FOCARINO ORAZIO	1,200	N/A	8ED OF 96% SISKET C.C.O. 3-17-1939 BED OF 96% SISKET C.C.O. 3-17-1939		
(103)	8	45	NORMA PADCUALDO	600	N/A	850 OF 9555 STREET C.C.O. 3-17-1930		
		44	PASSOUNLINE, NORMA	600 600	N/A N/A	865 OF 944h STREET C.C.O. 3-17-1930		
3		43	SOLLECITO, FRANK .	900	N/A N/A	855 OF 95% STREET 6.0.0. 3-17-1930 850 OF 95% STREET 0.0.0. 3-17-1930		
(107)		35	CONSTANCE NAME	900	N/A	BLD OF MIN STREET C.C.O. 3-17-1930	This part of the abeat is being taken subject to the encroachement of the steps on tax lot 41 in tax block 11515, as long as such encroachements shall alond	
(08)		33	JOHN HLUB	500 500	N/A N/A	800 0F 90% STREET G.G.O. 3=17=1930		
3		34	PHUP COMPOSIO	3,000	N/A	800 of 96m 318000 0.0.0. 3-17-1930 800 of 96m 51900 0.0.0. 3-17-1930	This put of the steels being latent subject to the encoacciment of the steps on tax lot 56 in tax Mock 11516, as long as such	
(199)		34	PHUP COMPOSITO	1,650	R/A	850 OF PITKIN AVENUE (C.C.O. 4-10-1929) & 955N STREET (C.C.O. 3-17-1930)		
11		34	PHUP COMPOSITO	1.221	N/A N/A	900 OF PREM AVENUE C.C.O 4-10-1929 MED OF PREM AVENUE C.C.O. 4-10-1928		
(12)		32	PONCE, JUAN	875	N/A	C.C.O. 4-10-1929 BED OF PITCH AVENUE C.C.O. 4-10-1929		
(13)		30	ROBERT MUNCINI	875	N/A	860 OF PHICH AVENUE C.C.O. 4-10-1929		
(14)		29	KARMULAN, WORWED AFTAR PEREZ, MAN	875	N/A N/A	BED OF FITCH AVERUE C.C.O. 4-10-1923 BED OF FITCH AVERUE C.C.O. 4-10-1923		
(10)		26	FALCONE JULIA	1,155	N/A	C.C.O. 4-10-1923 000 OF PIDON AVCHUC C.C.O. 4-10-1929		
		26	FALCONE JULIA	1,392	8/A	BED OF 95% PLACE (C.C.O. 4-22-1930) & PEECH ANDRUE (C.C.O. 4-10-1929)		
(11)		26	PALCONE JUEM	3,027	N/A N/A	800 OF 998h PLACE C.C.0. 4-22-1930 800 OF 931H PLACE C.C.0. 4-22-1930		
(11)		24	MCOLINER, MARK	595	N/A	C.C.O. 4-22-1930 MID OF 94TH FLACE C.C.O. 4-22-1930		
		23	CARDONICLL, MARIA CRISTINA	696 757	N/A N/A	800 OF 967H PLACE 0.0.0. 4-22-1930		
		22	JOSE A & ANA Y ESCOBAR	257 508	N/A N/A	800 0F 98TH PLACE C.C.0. 4-32-1930 800 0F 98TH PLACE C.C.0. 4-32-1830		
(22)		19	LOHAMPSO, JOSEPH	1,894	N/A	800 OF 957H FLACE C.C.O. 4-82-1930		
(1) (1)	11515	8	6 MODICA	3,651	N/A N/A	800 OF 94TH FLACE C.C.O. 4-82-1930 800 OF 9452-1930 C.C.O. 4-52-1930		
(134)	-	240	HORPHURHE, RONSON	780	N/A	C.C.G. 4-22-1900 BED OF SETH FLACE C.C.G. 4-32-1900		
(28)		239	HARIEZA NUNEZ	705	N/A	803 0/ 967H PLACE C.C.O. 4-22-1930		
(1) (2) (3)		238	MARIEZA NUMEZ ZOLANDA GUZDEA	705	N/A N/A	800 07 9404 FLACE C.C.O. 4-22-1030 800 07 9404 FLACE C.C.O. 4-22-1030	This part of the stead is being laken subject to the encer-chrenet of the steps on tax is 237 in tax block 11594, as long as such encodedments that there	
2		235	SOLAND, JANNETTE	705	8/A	C.C.O. 4-22-1930 DED OF SHTM FLACE C.C.O. 4-22-1920	encréachmants shall stime	DEPARTMENT OF DESIGN + CONSTRUCT
(39)		235	SCALOGNA, JOSEPH	705	N/A N/A	800 OF SETH FLACE C.C.D. 4-22-1830		DIVISION OF SAFETY & SITE SUPPORT
(3)		234	PRES, CARLOS A JORENEZ, KIN M	705 760	N/A	8ED 0F 56TH FUACE C.C.O. 4-22-1930 BED OF 56TH FUACE C.C.O. 4-22-1930		TOPOGRAPHICAL SECTION
(333)		231	LUONGO, CASMINE	3,027	N/A	BED OF SETH PLACE C.C.D. 4-22-1530		IN THE MATTER OF ACQUIRING TITLE IN FEE SIMPLE TO ALL OR PARTS OF PITCH AND/OF PICK COOSEAN FOLLEWARD TO OTH STREET, FROM AND/OF TO DATA
	11516	231	LEUDISCO, CARMINE	917	N/A	8ED OF FITION AXEMUE (C.C.O. 4-10-1929) & 95TH FLACE (C.C.O. 4-22-1930)		Note: * The reputed over may or may not have interval in the disregit panel.
d Queens						Contraction of the second state of the second		CONTROL AND CONTROL OF ACTION AND A ADDRESS AND A ADDR
L SANTANA			KURT KRAEMER	L.S. (ACTING	CHIEF)	OLTON OLIVER L & (ACTING DIRECT)	0)	
L SANTANA N.K. MAHROOD MAHROOD ITVINOVA DALMED	CHECKED B. P/ A. VOI CHECKED W. OA	TEL OVICH/ IMAN	KURT KRAEMER, -OLTON O CI TOPOGRAP			OLTON OLIVER, L.S. (ACTING DIRECTO -ADOL/PHHOEGLER- DIRECTOR BUREAU OF STOT PROSMETRING	ASSOCIATE COMMISSIONER	DAMAGE AND ACQUISITION MAP NO. 58
L SANTANA	CHECKED B. P/ A. VOI CHECKED W. OA	TEL OVICH/ IMAN		L.S. (ACTING LIVER; L.S HIEF HICAL SECTIO		OLTON OLIVER, L.S. (ACTING DIRECT -AODLINH-HOEGLER- DIRECTOR BUREAU OF SITE ENGINEERING	R) MARK A. CANU ASSOCIATE COMMISSIONER DIVISION OF SAFETY & SITE SUPPORT NO. DATE DESC REVISION	CREPTIONS BY APPRID
L SANTANA N.K. MAHROOD MAHROOD ITVINOVA DALMED	CHECKED B. P/ A. VOI CHECKED W. OA	TEL OVICH/ IMAN				OLTON OLIVER, L.S. (ACTING DIRECTO -ADD/RH HOGGAER- DIRECTOR BUREAU OF SITE ENGINEERING	ASSOCIATE COMMISSIONER DIVISION OF SAFETY & SITE SUPPORT NO. DATE DESC	DAMAGE AND ACQUISITION MAP NO. 58
L SANTANA N.K. MAHNOOD ITVINOVA RAEMER	_CHECKED B. PJ A. VOI CHECKED W. OA	ADJACENT	CI TOPOGRAPI REPUTED OWNER	HIEF HICAL SECTIO	N IN SQ.FT	OLTON GURG LE JOTNE DURECT -ADDARH HORGER DIRECTOR BUREAU OF SITE ENGINEERING	ASSOCIATE COMMISSIONER DIVISION OF SAFETY & SITE SUPPORT NO. DATE DESC	DAMAGE AND ACQUISITION MAP NO. 58
L SANTANA N K. MAHNOOD IAHMOOD ITVINOVA RAEMER PARCEL NO.	ADVACENT	ADDAGENT TO LOT NO. 233	CI TOPOGRAPI	HIEF HICAL SECTIO	N	DIRECTOR BUREAU OF STEE ENGINEERING	ASSOCIATE COMMISSIONER DOVISION OF SAFETY & SITE SUPPORT HO. DATE REVISIO	DAMAGE AND ACQUISITION MAP NO. 58
L SANTANA N.K. MAHNOOD ITVINOVA RAEMER	BLOCK NO.	ADJACENT TO LOT NO.	CI TOPOGRAPI REPUTED OWNER OF ADJACENT LOT*	HIEF HICAL SECTIO	IN SQUFT REMAINING	DIRECTOR BUREAU OF SITE ENGINEERING REMARKS	ASSOCIATE COMBISSIONER DIVISION OF SAFETY & SITE SUPPORT HO. DATE DESCI	DAMAGE AND ACQUISITION MAP NO. 52 Office Brit And CQUISITION MAP NO. 52 DAMAGE AND ACQUISITION MAP NO. 52 UNIT OFFICE AND ACQUISITION MAP NO. 52 STREED FOR THE PROTECT FOR THE STREET AND A STREET
L SANTANA N. K. MAHNGOOD FAHROOD RAEMER PARCEL NO. (33) (33) (33) (33) (33) (33)	BLOCK NO.	ADDACENT TO LOT NO. 233 239 229	CT TOPOGRAP REPUTED CONNER OF ADJACENT LOT* UUSICO, COMINE SECTOR VHICH TR6, LINES W	HIEF HICAL SECTIO AREA TAKEN 700 651 551	N IN 3Q.FT REMAINING H/A H/A	EURECT OK EURECH OF SITE ENGINEERING REMARKS EC. + 15-15-151 EC. + 15-151 EC. + 15-15	ASSOCIATE COMBISSIONER DIVISION OF SAFETY & SITE SUPPORT HD. DATE DESC REVISIO	DAMAGE AND ACQUISITION MAP NO. 58
L SANTANA N. K. MAHNGOOD TAHNOOD TAHNOOD TAHNOOD TAHNER PARCEL NO. (3) (3) (3) (3) (3) (3) (3) (3) (3) (3)	BLOCK NO.	ADDACENT TO LOT NO. 233 239 229 228	CI TOPOGRAPI REPUTED OWNER OF ADJACENT LOT * USEGO, COMING SCATEL VIECHT	AREA AREA TAKEN 700 651	IN SQIFT REMAINING M/A H/A	EXAMPLE EVENTS EVEN	ASSOCIATE COMMISSIONING ASSOCIATE COMMISSIONING DESCRIPTION REMAINS REMAINS	DAMAGE AND ACQUISITION MAP NO. 58
L SAHTANA N.S. MANHOOD INTENNOVA REALERS PARCEL NG. (1) (1) (1) (1) (1) (1) (1) (1) (1) (1)	BLOCK NO.	ADDACENT TO LOT NO. 233 239 229	CT TOPOGRAP REPUTED OWNER OF ADJACENT LOT* UUSICO, CANNE SCATOR VHICH TAN, JUNES W SEARCH ADM	AREA TAKEN 700 651 651 851	N IN SQ.FT REMAINING 19/3	BUELU 9 B		DAMAGE AND ACQUISITION MAP NO. 58
L SAHTANA N.K. MANHROOD ANNOVA N. M. MANHROOD ANNOVA NAVABAL N. B. B. B. B. B. B. B. B. B. B. B. B. B.	ADDACENI BLOCK NO. 11516	ADDALLENT TO LOT NO. 233 236 228 228 228 228 228 228 228 228 228 22	СС ТОРОСКАЯ ПЕРИТЕ СОВЕТ ОГ АЛАССКИ ГОГ + USERS, GABRIC 1004, JUNE W 1004, JUNE	AREA AREA TAKEN 700 451 451 451 451 451 451 451 451	N REMAINING 14/2 14/2 14/2 14/2 14/2 14/2 14/2 14/2 14/2 14/2	EXECUTOR EVENTS EVEN		DAMAGE AND ACQUISITION MAP NO. 58
L SAHTANA N.K. MANROOD ANNEODE NAMBOOD NOMINA NAMBER NO. (a) (b) (b) (c) (c) (c) (c) (c) (c) (c) (c) (c) (c	ADDALENI BLOCK NO. 11516	ADDALLENT TO LOT NO. 233 239 228 228 228 228 228	PEPUTED CONSER OF ADJACENT LOT * UDDID, CAMPA SAUSA CENT LOT * UDDID, CAMPAC SAUSE ADJAN SIGUE COMMAD, SUDIC BAREAR A HEREICR	AREA AREA TAKEN 700 451 451 451 451 451 451 451 451 451 451	N IN SQ.FT REMAINING 19/3	DESCRIPTION BULKELU GY ATTE CONSISTENTING		DAMAGE AND ACQUISITION MAP NO. 55
L SAHTANA N.K. MANHROOD ANNOVA N. M. MANHROOD ANNOVA NAVABAL N. B. B. B. B. B. B. B. B. B. B. B. B. B.	ADDACENI BLOCK NO. 11516	A00AUERT 70 LOT NO. 235 225 228 228 228 228 228 228 228 228 22	REPUTEO ONNER OF ADAGENT LOF* UNING, GAMMA CATLORY UNING, GAMMA SOUTH VIELD UNING, SAMIC SOUTH VIELD SOUTH VIELD S	AREA AREA TAKEN 700 451 451 451 451 451 451 451 451	N REMAINING 1974 1974 1974 1974 1974 1974 1974	EXECUTOR EVENTS EVEN		DANAGE AND ACQUISITION MAP NO. 55
L BARTANA N. MANHOOD ANALOSO NACHAR N. M. MANHOOD NACHAR N. M.	ADAGENT BUCK NO. 11916 1014 11916 11917 11937	ADDACERNI TO LOT NO. 233 236 228 228 228 225 225 225 224 225 225 225 224 233 237 137	REPUTED OWNERS OF ADACEST TO TO TO TO TO TO TO TO TO TO TO TO T	AREA TAKEN 770 451 551 451 551 1,169 1,650 3,509	N N/SQ.FT PEMAINNG N/A N/A N/A N/A N/A N/A N/A	DESCRIPTION BULIEDU GY GTE CONCERDING 2000 PULIEDU GY GY GTE CONCERDING 2000 PULIEDU GY		DANAGE AND ACQUISITION MAP NO. 55
L BARTANA L BARTANA N MANIPOOD PARCEL NO NO DATA	ADAKCENT BLOCK NO. 11518 11516 11517 11518	ADDALESNI TO LOT NO. 233 239 239 239 239 238 235 235 235 235 235 235 235 235 235 235	TEPPOERA TEPPOERA TERMINE OWNER OF ADJACENT LOF USERS, CASHING LOG, JANES W MILLA BARK MILLA BA	AREA INCAL SECTION AREA TAKEN 700 451 551 551 551 551 551 1,550 1,550 3,550	N N SQ.PF REMANDING N/A N/A N/A N/A N/A N/A N/A N/A	EQUARY DEFICITION EQUARY EVENTS		DANAGE AND ACQUISITION MAP NO. 55
L BARTANA N. MANHOOD ANALOSO NACHAR N. M. MANHOOD NACHAR N. M.	ADAGENT BUCK NO. 11916 1014 11916 11917 11937	AKJACERI TO 233 236 238 228 228 233 244 233 137 138 149	REPUTED CONSER OF ADAGEST TO SCOTTO, GARNE SCOTTO, GARNE SCOTTO, GARNE SCOTTO, CONTO SCOTTO, CONTO,	AREE TAKEN 770 451 551 451 551 1,169 1,000 3,500 1,000	N N 50.FT REMANENCIA N/A N/A N/A N/A N/A N/A N/A N/	BREATING BREATING BREATING BREATING BREATING		DANAGE AND ACQUISITION MAP NO. 55
L BARTANA K. MANHOOD ANALYSON NALESEEE	AD300-CAT BLOCK ND. 1584 	2005/CC01 70 L07 P02 233 239 239 235 235 235 235 234 235 235 235 235 235 235 235 235 235 235	REFUTED COMMERT OF ADJACETY THE COMMERT OF ADJACETY THE COMMENT Social States & Social States	AREA TAIGEN 74/6EN 451 451 451 451 451 451 451 451 451 451	N N SOLFT REMARKING N/A N/A N/A N/A N/A N/A N/A N/A	ENDADO DECTOR ENDADO END		DANAGE AND ACQUISITION MAP NO. 55
L BARTANA A SUBJOCIÓN A SUBJOC	ADDALENT BLOCK NOL 11576 11576 11576 11577 11597 11597 11597 11597	ADDECEMT TO LOT NO. 239 239 239 239 239 235 235 234 233 333 137 139 149 140 140 140 152 139		AREE TAKEN 70 451 551 551 551 551 551 551 551 551 551	N NI SOJET REMANCING N/A N/A N/A N/A N/A N/A N/A N/A	BREATING BREATING BREATING BREATING BREATING		DANAGE AND ACQUISITION MAP NO. 55
	ADDALENT BLOCK NOL 11576 11576 11576 11577 11597 11597 11597 11597	2005/CC01 70 L07 P02 233 239 239 235 235 235 235 234 235 235 235 235 235 235 235 235 235 235	REFUTED COMMERT OF ADJACETY THE COMMERT OF ADJACETY THE COMMENT Social States & Social States	AREA TAIGEN 74/6EN 451 451 451 451 451 451 451 451 451 451	N NO SOPY PERANARISG N/A N/A N/A N/A N/A N/A N/A N/A	ENDADO DECTOR ENDADO END		DANAGE AND ACQUISITION MAP NO. 55
	ADDALENT BLOCK NOL 11576 11576 11576 11577 11597 11597 11597 11597	ADDALEENT TO LOTING. 233 239 234 234 235 234 235 235 234 235 235 235 235 235 235 235 235 235 235	resrutes owner, or Audicinet, Colff comes, count, or Audicinet, Colff comes, count, or Audicinet, Status scorer trends scorer	ARE2 TAKEN 770 451 551 551 551 1,60 1,60 2,500 1,600 2,500 1,600 2,500 1,600 2,500 1,600 2,500 1,600 2,500 1,600 2,500 2	N N SOFT PERMAN PANNON NA NA NA NA NA NA NA NA NA N	BREATING		DANAGE AND ACQUISITION MAP NO. 55
	ADDALENT BLOCK NOL 11576 11576 11576 11577 11597 11597 11597 11597	AGACCENT 70 L07 RAS 239 238 238 238 238 238 238 238 238 238 238	REFUTE OWNER 00000,0000	AB22 AB22 700 451 551 551 550 1,000	N NS-SAFT REALEMENTS NSA NSA NSA NSA NSA NSA NSA NS	EULE LI G' MIT CONDUCTION E		DANAGE AND ACQUISITION MAP NO. 55
	ADDALENT BLOCK NOL 11576 11576 11576 11577 11597 11597 11597 11597	ADDALEENT TO LOTING. 233 239 234 234 235 234 235 235 234 235 235 235 235 235 235 235 235 235 235	resrutes owner, or Audicinet, Colff comes, count, or Audicinet, Colff comes, count, or Audicinet, Status scorer trends scorer	ARE2 TAKEN 770 451 551 551 551 1,60 1,60 2,500 1,600 2,500 1,600 2,500 1,600 2,500 1,600 2,500 1,600 2,500 1,600 2,500 2	N N SOFT PERMAN PANNON NA NA NA NA NA NA NA NA NA N	BREATING		DANAGE AND ACQUISITION MAP NO. 55
	ADDECK BOCK NO. 1000	200705041 107905 203 203 203 203 203 203 203 203 203 203	REFUTED CONSERT	AREAS 4 SCHOOL S	N NO SOLFT PREAMONG N/A N/A N/A N/A N/A N/A N/A N/A	EULE / G' ATT CONDUCTION DULLE / G' ATT CONDUCTION EULE / G'	ARECOMPC CONSISTENT Inc. DESC. Inclusion of EXECTS and Dependent Inclusion of EXECTS and Dependent Inclusion of EXECTS and Dependent Inclusion of EXECTS and Dependent Inclusion of ExeCTS and Dependent Inclusion of ExeCTS and Dependent	DANAGE AND ACQUISITION MAP NO. 55
	AUXION CARE BOLOCKY NOL 10285 10285 10285 10295 102	2000-0004 2000-000-000-000-000-000-000-0000-0	restruction consistent or AnAlconstruction or AnAlconstruction construction constructio	AREAL SECTION 74055 74055 74055 74055 74055 7405 7405	N SOLFT PERMANNING N/A N/A N/A N/A N/A N/A N/A N/A	BREATING		DANAGE AND ACQUISITION MAP NO. 55
	ADDECK BOCK NO. 1000	200705041 107905 203 203 203 203 203 203 203 203 203 203	REFUTED CONSERT	AREAS 4 SCHOOL S	N NO SOLFT PREAMONG N/A N/A N/A N/A N/A N/A N/A N/A	EULE / G' ATT CONDUCTION DULLE / G' ATT CONDUCTION EULE / G'	ARECORD Description ARECORD Image: Constraint of Arecord Image: Constraint of Arecord Image: Constraint of Arecord Image: Constraint of Arecord Image: Constraint of Arecord	DANAGE AND ACQUISITION MAP NO. 55
	AUXION CARE BOLOCKY NOL 10285 10285 10285 10295 102	2000 100780 201 201 202 202 202 202 202 202 202 20	REPUTE OWNER 0700000000 080000 080000 080000 080000 080000 080000 080000 080000 080000 080000000000 0800000000000000000 0800000000000000000000000000000000000	AREAL SECTION 7.665 7.665 7.665 7.665 7.665 7.665 7.665 7.665 7.655 7.555 7.555 7.555 7.555 7.555 7.555 7.555 7.555 7.555 7.555 7.555 7.555 7.555 7.555 7.555 7.555 7.5557 7.5557 7.5557 7.5557 7.55577 7.55577 7.55577 7.555777 7.5557777 7.55577777777	N NS SAFF INFANOIG N/A N/A N/A N/A N/A N/A N/A N/A	BREATING BREATING BREATING BREATING BREATING B	AND CONTROL CONSISTENCY Description Image: An index of all CY and Control	DANAGE AND ACQUISITION MAP NO. 55
	AUXION CARE BOLOCKY NOL 10285 10285 10285 10295 102	ADDE-33 70 70 80 80 80 80 80 80 80 80 80 80 80 80 80	REFUTE OWNER 00000,0000 15000,0000	ARE2 TARM	N NS SQ.FT PRESERVISION NS A NS	BREATING		DAMAGE AND ACQUISITION MAP NO. 55
	AUXION CARE BOLOCKY NOL 10285 10285 10285 10295 102	ADDEAD 1007083 2007083 200 200 200 200 200 200 200 20	response of the second se	A62,2 A62,4 Constant and a second and a seco	N NS SAFF INFANOIG N/A N/A N/A N/A N/A N/A N/A N/A	BREATING	AND CONTROL CONSISTENCY Description Image: An index of all CY and Control	DAMAGE AND ACQUISITION MAP NO. 55
	AUXION CARE BOLOCKY NOL 10285 10285 10285 10295 102	2000-001 70 70 201 201 201 201 201 201 201 201 201 20	restruction consists restruction consists restruction consists construction constructio	Acceleration A	N SUBJEF FEEMANESS N/A N/A N/A N/A N/A N/A N/A N/A	BREATING		DAMAGE AND ACQUISITION MAP NO. 55
	AUXION CARE BOLOCKY NOL 10285 10285 10285 10295 100	ADDRAM 150 100 100 200 200 200 <td>resrutes owner, or Addicate Con- consection</td> <td>A02 Total Tot</td> <td>N 2027 PREAMONG N/A N/A N/A N/A N/A N/A N/A N/A</td> <td>BREATING BREATING BREATING BREATING BREATING SUBJECT OF ART CONNECTIONS SUBJECT OF ART CONNECTIONS SUBJECT OF ART CONNECTIONS SUBJECT OF ART CONNECTION SUBJECT OF ART CONN</td> <td></td> <td>DAMAGE AND ACQUISITION MAP NO. 55</td>	resrutes owner, or Addicate Con- consection	A02 Total Tot	N 2027 PREAMONG N/A N/A N/A N/A N/A N/A N/A N/A	BREATING BREATING BREATING BREATING BREATING SUBJECT OF ART CONNECTIONS SUBJECT OF ART CONNECTIONS SUBJECT OF ART CONNECTIONS SUBJECT OF ART CONNECTION SUBJECT OF ART CONN		DAMAGE AND ACQUISITION MAP NO. 55
	AUXION CARE BOLOCKY NOL 10285 10285 10285 10295 100	2000-001 70 70 201 201 201 201 201 201 201 201 201 20	restruction consists restruction consists restruction consists construction constructio	Acceleration A	N SUBJEF FEEMANESS N/A N/A N/A N/A N/A N/A N/A N/A	BREATING BREATING BREATING BREATING BREATING		DAMAGE AND ACQUISITION MAP NO. 55
	AUXION CARE BOLOCKY NOL 10285 10285 10285 10295 100	ADD-331 707 20	REPUTED COMMENT INTERPUTED COMMENT GUIDES, GUIDES SECON VERSION VERSION VERSION VERSION VERSION VERSION VERSION VERSION VERSION VERSION VERSION VERSION VERSION SECON VERSION VERSION VERSI	AP2 TACK T	N N N N N N N N N N N N N N N N N N N	BREATING BREATING BREATING BREATING BREATING B	ANSOLUTION Description ANSOLUTION Image: Consequence of the consequence	DAMAGE AND ACQUISITION MAP NO. 55
	AUXION CARE BOLOCKY NOL 10285 10285 10285 10295 100	ADDR-301 TO TOTROL 201 201 201 202 203 203 203 203 203 203 203 203 204 205 205 206 207 208 209 201 202 203 204 205 206 207 208 209 200 201 202 203 204 205 205 206 207 208 209 209 209 201 202 203 204 205 205 205 205 205	restruction consent restruction consent c	Acception	N SUBJEF FEEMANESS N/A N/A N/A N/A N/A N/A N/A N/A	BREATING		DAMAGE AND ACQUISITION MAP NO. 55
	AUXION CARE BOLOCKY NOL 10285 10285 10285 10295 100	AUROROT TO TO TO AUROROT TO	resrutes owner, or Audiosystem or Audiosystem sorten conserve conserve sorten conserve conserve sorten conserve sorten conserve		N N N N N N N N N N N N N N N N N N N	BREATING BREATING BREATING BREATING BREATING BREATING BR		DAMAGE AND ACQUISITION MAP NO. 55
	AUXION CARE BOLOCKY NOL 10285 10285 10285 10295 100	ADDR-301 TO TOTROL 201 201 201 202 203 203 203 203 203 203 203 203 204 205 205 206 207 208 209 201 202 203 204 205 206 207 208 209 200 201 202 203 204 205 205 206 207 208 209 209 209 201 202 203 204 205 205 205 205 205	restruction consent restruction consent c	Acception	N N N N N N N N N N N N N N N N N N N	BREATING		DANAGE AND ACQUISITION MAP NO. 55
	AUXION CARE BOLOCKY NOL 10285 10285 10285 10295 100	Paragenerity 200 <	REPUTED COMMENT OF ADACONT LOP COMMON COMMENT SECTION FORMING COMPONING SECTION FORMING COMPONING COMPONING SECTION FORMING SECTION FORMING COMPONING SECTION FORMING	A A	NI SAFF INSAMONG N/A N/A N/A N/A </td <td>BREATING BREATING BREATING BREATING BREATING</td> <td></td> <td>DANAGE AND ACQUISITION MAP NO. 55</td>	BREATING BREATING BREATING BREATING BREATING		DANAGE AND ACQUISITION MAP NO. 55
	AUXION CARE BOLOCKY NOL 10285 10285 10285 10295 100		restruction consists restruction consists restruction consists restruction consists restruction consists restruction consists restruction res		N SUBJEF FEEMANESS N/A N/A N/A N/A N/A N/A N/A N/A	BALLEY OF ALL OF A		DANAGE AND ACQUISITION MAP NO. 55
	AUXION CARE BOLOCKY NOL 10285 10285 10285 10295 100	Paragenerity 200 <	REPUTED COMMENT OF ADACONT LOP COMMON COMMENT SECTION FORMING COMPONING SECTION FORMING COMPONING COMPONING SECTION FORMING SECTION FORMING COMPONING SECTION FORMING	A A	NI SAFF INSAMONG N/A N/A N/A N/A </td <td>BREATING BREATING BREATING BREATING BREATING SUBJECT OF ART CONNECTIONS SUBJECT OF ART CONNECTION SUBJECT OF ART CO</td> <td></td> <td>DAMAGE AND ACQUISITION MAP NO. 55</td>	BREATING BREATING BREATING BREATING BREATING SUBJECT OF ART CONNECTIONS SUBJECT OF ART CONNECTION SUBJECT OF ART CO		DAMAGE AND ACQUISITION MAP NO. 55
	AUXION CARE BOLOCKY NOL 10285 10285 10285 10295 100		resultation resultation control		N N N N N N N N N N N N N N N N N N N	DESCRIPTION DESCRIP		
	PLOCE NO. NO. NO. 1134 Image: State S	Parameter Parameter <td< td=""><td>INFORMATION INFORMATION SAMAR AND AND AND AND AND AND AND AND AND AND</td><td>A A</td><td>NI SAFF INSAMING N/A N/A N/A N/A<!--</td--><td>BREATING BREATING BREATING BREATING BREATING SUBJECT SUBJECT</td><td>ARECOMMENDED AND AND AND AND AND AND AND AND AND AN</td><td>DATAGE AND CAUSISTION MAPPING. SE Service Image: Service Cause of the control of the contro</td></td></td<>	INFORMATION INFORMATION SAMAR AND	A A	NI SAFF INSAMING N/A N/A N/A N/A </td <td>BREATING BREATING BREATING BREATING BREATING SUBJECT SUBJECT</td> <td>ARECOMMENDED AND AND AND AND AND AND AND AND AND AN</td> <td>DATAGE AND CAUSISTION MAPPING. SE Service Image: Service Cause of the control of the contro</td>	BREATING BREATING BREATING BREATING BREATING SUBJECT	ARECOMMENDED AND AND AND AND AND AND AND AND AND AN	DATAGE AND CAUSISTION MAPPING. SE Service Image: Service Cause of the control of the contro
	ADDICAN BLOCK NO. 11216 12216 12216 12216 12217 12216 12217 12217 12217 12227 12237 12337 123577 123577 123577 123577 123577 123577 125		restruction consistent restruction consistent construction constructin construction construction		N	DESCRIPTION DESCRIP		
	PLOCE NO. NO. NO. 1134 Image: State S	Parameter Parameter <td< td=""><td>restructes oneses restructes oneses restructes oneses orden of the oneses orden o</td><td>A A</td><td>N SUBJEF FEEMAREIG 1904 19</td><td>BREATING BREATING BREATING BREATING BREATING SUBJECT SUBJECT</td><td></td><td>DAMAGE AND ACQUISTION MAP NO. 52 OPPING In . Incomparing the second s</td></td<>	restructes oneses restructes oneses restructes oneses orden of the oneses orden o	A A	N SUBJEF FEEMAREIG 1904 19	BREATING BREATING BREATING BREATING BREATING SUBJECT		DAMAGE AND ACQUISTION MAP NO. 52 OPPING In . Incomparing the second s
	BLOCK NO.	2000000000000000000000000000000000000	restruction consistent restruction consistent construction consistent construction construction constructin construction construction construction construct	Image: second	NIL PERAMENSIG NIXA	BULLET OF CENTER BULLET OF CENTER BULLET OF CENTER BULLET OF CENTER BULLET OF CENTER BULLET OF CENTER BULLET OF CENTER BULLET BULET BUL		
	PLOCE NO. NO. NO. 1134 Image: State S	Particular 200 <td>REPUTED COMMENT INTERPUTED COMMENT GUIDER, GUIDER SCOTT PESSION SCOTT PESSION<!--</td--><td>A82 1.400<td>NI SAFF INSAMING NIA NIA NIA NIA<!--</td--><td>BULLET OF CONTENTS BULLET OF CONTENTS BULLET OF CONTENTS BULLET OF CONTENTS SUBJECTION SUBJECTION</td><td></td><td></td></td></td></td>	REPUTED COMMENT INTERPUTED COMMENT GUIDER, GUIDER SCOTT PESSION SCOTT PESSION </td <td>A82 1.400<td>NI SAFF INSAMING NIA NIA NIA NIA<!--</td--><td>BULLET OF CONTENTS BULLET OF CONTENTS BULLET OF CONTENTS BULLET OF CONTENTS SUBJECTION SUBJECTION</td><td></td><td></td></td></td>	A82 1.400 <td>NI SAFF INSAMING NIA NIA NIA NIA<!--</td--><td>BULLET OF CONTENTS BULLET OF CONTENTS BULLET OF CONTENTS BULLET OF CONTENTS SUBJECTION SUBJECTION</td><td></td><td></td></td>	NI SAFF INSAMING NIA NIA NIA NIA </td <td>BULLET OF CONTENTS BULLET OF CONTENTS BULLET OF CONTENTS BULLET OF CONTENTS SUBJECTION SUBJECTION</td> <td></td> <td></td>	BULLET OF CONTENTS BULLET OF CONTENTS BULLET OF CONTENTS BULLET OF CONTENTS SUBJECTION		
	BLOCK BLOCK NO. ISIN	//// 100 200	restruction consistent restruction consistent construction consistent construction construction constructin construction construction construction construct	AB2 TAD2 TAD2 <	NI SAFF INDUMING N/A N/A N/A N/A </td <td>BULLET OF CENTER BULLET OF CENTER BULLET OF CENTER BULLET OF CENTER BULLET OF CENTER BULLET OF CENTER BULLET OF CENTER BULLET BULET BUL</td> <td></td> <td></td>	BULLET OF CENTER BULLET OF CENTER BULLET OF CENTER BULLET OF CENTER BULLET OF CENTER BULLET OF CENTER BULLET OF CENTER BULLET BULET BUL		

PARCEL	ADJACENT BLOCK NO	ADJACENT TO LOT NO.	REPUTED OWNER	AREA	REMAINING	REMARKS	REMARKS			
(23)	NO. 11531	51	PINDOR, ROBERT	501	N/A	8ED OF 95TH STREET C.C.O. 4-20-1929				
	-	1						STRUCTURES, IMPROV ACQUINED AND PARE	PROPERTY BEING TAKEN IS BI VEMENTS AND APPURTENANCES LY UPON THE LANDS AND PRE-	DING TAKEN SUBJECT TO THE ENCROACHMENT OF CERTAIN S STANDING OR MAINTAINED PARTLY UPON THE PARCELS TO E MISTS ADJOINING THE SAME, AS LONG AS SUCH ENCROACHMENT DI LOTS ARE BEING TAKEN SUBJECT TO ENCROACHMENT
200			ROBERT PINDOR	2,864	N/A	BED OF 95% STREET C.C.O. 4-20-1929		SHALL STAND. SEE T	THE CHART TO DETERMINE WHIC	TH LOTS ARE BEING TAKEN SUBJECT TO ENCROACHMENT
		1	ROBERT PINDOR	1,050	N/A	BED OF 95% STREET (C.C.O. 4-20-1928) & FIRON AVENUE (C.C.O. 4-10-1928)				
236			ROBERT PINDOR	1,400	N/A	8ED OF PITKIN AVENUE C.C.O. 4-10-1929				
(227)		3	THERESA ASARO	875	N/A	860 OF PIDEN AVENUE C.C.O. 4-10-1929				
(228)		4	95-10 PITKIN AVENUE LLC	875	N/A	BED OF FIDON AVENUE C.C.O. 4-10-1929				
(229)		6	JOSE & BALON	675	N/A	800 OF PITCH AVENUE C.C.O. 4-10-1929				
(230)		7	HAQUE, SYED A	875	N/A	DED OF FIDON AVENUE C.C.O. 4-10-1929	This part of the sheet is being laken subject to the encroachment of the steps on tax lot 7 in tax block 11531, as long as such encroachment when their steps			
(23)		8	GREULO RUTH	875	N/A	C.C.O. 4-10-1929 BED OF PIDEN AVENUE C.C.O. 4-10-1929				
(m)		,	SALVATORE SAFEIOTI	2.864	N/A	C.C.O. 4-10-1929 BED OF 96TH STREET C.C.O. 3-17-1930				
(11)		,	SALVATORE SAFTIOTI	1.050						
~					N/A	BED OF PITION AVENUE (C.C.O. 4-10-1929) & 96TH STREET (C.C.O. 3-17-1930)				
(232)			SALVATORE SAFTIOTI	1,225	N/A	BED OF 965H STREET C.C.G. 3-17-1930				
(13)			NEGRON, GLORIA	935	8/A	BED OF 96TH STREET C.C.O. 3-17-1930				
(24)		12	JUDY CROWDINGRS	640	N/A	BED OF SOTH STREET C.C.O. 3-17-1930				
(235)		13	WODEWITT, GARRETT	640	N/A	BED OF 963H STREET C.C.O. 3-17-1930				
(234)		54	DAABUSZ RUSZCZYK	640	N/A	BED OF 96TH STREET C.C.O. 3-17-1930				
(237)		15	HUZIOR, JANKE	640	N/A	MED OF 16TH SIREET C.C.O. 3-17-1930				
(230)		16	ZUMERTA KOLENOVIC	640	N/A	8ED OF 96TH STREET C.C.O. 3-17-1930				
(239)	-	17	PATTI, JOSEPH	640	N/A	8ED OF 96TH STREET C.C.O. 3-17-1930				
(240)		18	WILLS, BCBI	540	N/A	C.C.O. 3-17-1930 BED OF 94TH STREET C.C.O. 3-17-1930				
(241)		19	J CAMARDA	640	N/A	C.C.O. 3-17-1930 BED OF 963H STREET C.C.O. 3-17-1930				
(242)		21			N/A					
(243)		22	SPITALDII JOSCHI	640	N/A	8ED OF 967H STREET C.C.O. 3-17-1930				
		-	SPITALERI FRANK R	640		860 GF 963H STREET C.C.O. 3-17-1930				
244		23	SISALMA, EDWIN M	640	N/A	8ED OF 96TH STREET C.C.O. 3-17-1930				
245		24	FANELU JAME C	935	N/A	BED OF 9619 STREET C.C.O. 3-17-1939	******			
e450		26	DCAS	90	N/A	BED OF 96TH STREET C.C.O. 8-17-1930				
(HI)	11531	28	PATINO, JOSE JESUS	1,393	N/A	BED OF 96TH STREET C.C.O. 3-17-1930				
(247)	11532	31	HERNANDEZ-PADILLA, CAROLINE	1,014	N/A	BED OF 94TH STREET NO TITLE				
(478)		31	HERMANDEZ-PADILLA, CAROLINE	1,987	N/A	800 OF 96TH STREET C.C.O. 3-17-1930				
(248)		42	RALPH, ANNE	750	N/A	BED OF 96TH STREET C.C.O. 3-17-1930				
(245)		43	JAROSLAN BORAWSKI	750	N/A	0ED OF 96TH STREET C.C.O. 3-17-1930				
(250)		44	DILONE, XIOMARA	750	N/A	8ED OF 96TH STREET C.C.O. 3-17-1930				
(251)		45	CICHOCK, LINDA WARK	750	N/A	8ED OF 96TH STREET C.C.O. 3-17-1930				
(252)		45	FEINWARZ, JOSE	750	N/A	C.C.O. 3-17-1930 BED OF 96TH STREET C.C.O. 3-17-1930				
(253)			THOMAS FRANCIS MENECUS	750	N/A	0.0.0. 3-17-1930 860 OF 96TH SINCET 0.0.0. 3-17-1930				
(254)		45	GELORINANO TROMAS J	750	N/A	C.C.O. 3-17-1930 DED OF 96TH STREET C.C.O. 3-17-1930				
~		49			N/A					
255			THOMAS COSTIGUIOLA	750		RED OF SETN STREET C.C.O. 3-17-1930				
(256)		50	ANTHONY PROCE	750	N/A	BED OF 96TH STREET C.C.O. 3-17-1930				
(257)		51	GLEASON, MARIE	750	N/A	BED OF SGTH STREET C.C.O. 3-17-1930				
(258)		52	CONTI SALVTORE	750	N/A	8ED OF 967H STREET C.C.O. 3-17-1930				
(259)		53	LOUIS LASSALLE	750	N/A	BED OF 965H STREET C.C.O. 3-17-1930				
(eeon		3	LEONEN BINAY, RENELVIN B	1,609	N/A	BFD OF 56TH STREET C 0.0. 3-17-1930				
600		2	TONOLETE, LIONEL H	1,255	N/A	BED OF SETH STREET C.C.O. 3-17-1930				CITY OF NEW YORK DEPARTMENT OF DESIGN + CO
600		2	TONOLETE, LIONEL H	1,050	N/A	BED OF SOTH STREET (C.C.O. 3-17-1930) & PITION AVENUE (C.C.O. 4-10-1928)			999	DEPARTMENT OF DESIGN + CO DIVISION OF SAFETY & SITE
(000)		2	TONOLETE, LONEL H	910	N/A	& PITION AVENUE (C.C.O. 4-10-1929) BED OF PITION AVENUE C.C.O. 4-10-1929			1000 1110	BUREAU OF SITE ENGINEER
(240)		4	9604 PITKIN HOLDING CORP	840	N/A	C.C.O. 4-10-1929 DED OF PITKIN ANYING C.C.O. 4-10-1929			1489 F	TOPOGRAPHICAL SECTION
(261)		5	KHAN SHERMATOVA, EMILY	875	N/A	C.C.0. 4-10-1929 BED OF PIEKIN ANENUE C.C.0. 4-10-1929			3405 F	LAND ACQUISITION IN OZONE IN THE MATTER OF ACQUIRING TITLE IN FEE SIMPLE TO ALL
(242)	11532	6	MCCORMEX JOIN J	875	N/A					PITKIN AVENUE FROM CROSSEAV BOALEVARD. TO STILL STREET, FROM HANT EAST OF HANTINE STREET, HANTINE STREET, FROM PITKI AVENUE OTHER TREET FROM ALMENT FROM TO SOME AVENUE TO THE TREET FROM ALMENT FROM TO SOME AVENUE
242	11532		ACCOUNTS FORM 1	8/3	~^	BED OF PITKIN ANTINE C.C.O. 4-10-1929		Note: * The reputed owner may or may not have interest in the damage parcel	T3489F16G6043.DWG	SITH STREET FROM ALBERT ROAD TO SHEEK AVENUE, FROM SHEEK AVENUE BITH STREET FROM SHEEK FROM SHEEK AVENUE TO LANDEN BOULT
SANTANA						er men her i her annar er annar er er annar			A CONTRACT	LAND ACQUISTING MENU PROCESSING THE MERCENT TO AN IN THE MATTER OF ACQUINES THE MERCENT TO AN INTERNATIONAL ACCOUNTS AND AND AND AND AND AND AND AND AND AND AND AND AND AND AND AND AND
MAHMOOD	CHECKED B. PA	TEL	KURT KRAEMER, L.S.	ACTING CHI	EF)	OLTON OLIVER, L.S. (ACTING DIRECTOR) -ADOLPH HOEGLER-			18 ATT 19	RALESH STREET FROM ALBERT ROAD TO ECHTORS AN TANKE STREET FROM ALBERT ROAD TO ECHTORS AN DODUGH OF QUEENS
INOVA C	A. VOL	OVICH/ MAN	CHIEF			DIRECTOR	ASSOCIATE COMMISSIONER DIVISION OF SAFETY & SITE SUPPORT		1 stranger	DAMAGE AND ACQUISITION MA
MER			TOPOGRAPHICA	L SECTION		BUREAU OF SITE ENGINEERING	DIVISION OF SAFETY & SITE SUPPORT NO. DATE DESCRIPTIONS	BY APPR'D	and the second second	DATE

PARCEL	ADJACENT BLOCK	ADJACENT	REPUTED OWNER		IN SQ.FT	REMARKS	REMARKS	
NO.	NO.	LOT NO.	OF ADJACENT LOT*	TAKEN	REMAINING			
(180)	11530	45	ESPINAL, FRANCESCO	735	Bi/A	BED OF 94th STREET C.C.O. 2-27-1128		
(10)		44	WILLIAM P. MANRINS	703	N/A	800 OF 0.01 STREET C.C.O. 2-27-1929		NOTE: SCHE OF THE PROPERTY BEING TAKEN IS BEING TAKEN SUBJECT TO THE ENCROACHMENT OF CERTAIN S
(02)		45	EMILY LAUNENZAND	705	8/A	800 07 940h STREST C.C.O. 2-27-1928		NOTES SUME OF THE PROPERTY BRING TAKEN IS BRING TAKEN SUBJECT TO THE ENDROWMENT OF CERTANS STRUCTURES, INFORMATION AND APPLICATIONAL STATIONAL OF MAINTAINED PARTY UPON THE SAREGLES TO ACQUIRED AND PARTY UPON THE LANDS AND PREMISIS ADJOINTO THE SAME, AS LONG DEROMONERT SHALL STAND. SEE THE COMPT TO DETERMINE WHICH LOTS ARE BIND TAKEN SUBJECT TO EXECONDERING STAND. SEE THE SAME TAKEN AND A STATISTICS AND A STATISTICS AND A STATISTICS AND A STATISTICS AND A STATISTICS STATISTICS AND A SEE THE SAME THE ADDRESS ADJOINT OF SAME, SALE AS STATISTICS SHALL STAND. SEE THE SAME TO A STATISTICS AND A STATISTICS AND A STATISTICS AND A STATISTICS AND A STATISTICS SHALL STAND. SEE THE SAME THE ADDRESS ADJOINT AND A STATISTICS AND A STATISTICS AND A STATISTICS AND A STATISTICS SHALL STAND. SEE THE SAME AND A STATISTICS AND A STATISTICS AND A STATISTICS AND A STATISTICS AND A STATISTICS SHALL STAND. SEE THE SAME AND A STATISTICS AND A STATISTICS AND A STATISTICS AND A STATISTICS AND A STATISTICS STATISTICS AND A STATISTICS AND
(163)		45	SOLLECITO, JOSEPH	705	BL/A	800 OF 94th STREET C.C.O. 2-27-1928		
(184)		a	GLENN FABRIZIO	745	N/A	810 OF 54th STREET C.C.O. 2-27-1929		
(188)		45	GAYLORD LUCY	705	N/A	800 OF 94h STREET C.C.O. 2-27-1925	***************************************	
(185)		49	G J FELICIO	705	N/A	803 07 94h SIRUT C.C.O. 2-27-1529		Care and the second
(107)		51	DI LORDIZO, FORTUNASA	765	N/A	860 OF 940 STREET C.C.O. 2-37-1929	******	
(135)		52	ANTHONY PERDICIPIZZI	705	N/A	800 OF 94h 3TRCT C.C.O. 2-27-1925		
(194)		1	POPT AND T	2,864	8/8	BED OF PAIN STREET C.C.O. 2-27-1929	This part of the street is being taken subject to the encreachment of the gauge on fax lot 1 in tim block 11530, as long as such encreachments shall stored	
(19)		1	PEDEZ JUAN C	1,050	N/A	C.C.O. 2-27-1929 BED OF 94TH STREET (C.C.O. 2-27-1923) & PTERN ANDRE (C.C.O. 4-10-1929)		
(33)		1	PEREZ JUNA F	630	N/A	& PTICH ANDRE (C.C.C. 4-10-1929) BED OF PTICH ANDRE C.C.O. 4-10-1929		
		2	SANTINGO WALESKA	218	N/A	0.0.0. 4-10-1929 BED OF PTIXIS AVENUE 0.0.0. 4-10-1929		
())		3	BARADATIWICZ, DANUTA	718	N/A N/A	0.0.0. 4-10-1929 BCD OF PTICE AVENUE 0.0.0. 4-10-1929		
())		-		718	N/A	C.C.O. 4-10-1929 BED OF PTICE AVDATE C.O.O. 4-10-1929		
(19)		.4	CONTR, ANGELA	-				
(193)		5	8 PROCE	717	N/A	EED OF PTICK AVENUE G.C.O. 4-10-1929		
(194)		6	SCIEVITELLA, MANCES	933	N/A	EED OF HTIGH AVENUE C.C.O. 4-10-1929		
(18)		7	L EVANCELISTA	933	N/A	DED OF PITTON AVENUE C.C.O. 4-10-1929		
(196)			J MARTINI	933	N/A	BED OF PITION AVDAUE C.C.D. 4-10-1929		
197		10	HENNELLY, GRIN ANNE	700	R/A	86D OF PITION AVENUE C.C.D. 4-19-1929		
		10	NERVIELLY, ERM ANDLE	1,050	N/A	800 OF PTERN AVERUE (0.0.0. 4-10-1929) & 9588 STREET (0.0.0. 4-10-1929)		· · · · · · · · · · · · · · · · · · ·
		10	HONELLY, ENN AND	2,884	N/A	800 OF 85TH STREET C.C.O. 4-20-1928	This part of the street is being taken subject to the encreastments of the building steps and garage on tax lot 10 in tax block 11530, as long as such encreachments shall stand	
(158)		11	ULY COCA M.	585	N/A	BED OF SSTH STREET C.C.D. 4-20-1923	This part of the stread is being taken subject to the encroactment of the slops on tax lot 11 is tax block 19530, as long as such encroactments shall stand	
(12)		12	ACCARDE JR PETER	555	N/A	800 OF SSTH STREET G.C.O. 4-22-1923	This part of the street is being token subject to the encreachment of the steps on tex lot 12 in tex block 11530, as long as such encreachments shall stand	
		13	OCASHO, ENIO M	595	N/A	800 OF 951H STREET C.C.O. 4-20-1928	This part of the street is being taken subject to the encroachment of the steps on tex lot 13 in tex block 11550, as long as such encroachments chall stand	
(0)		14	GAEGWIND ROBERT J	1,200	N/A	SCO OF 95TH STREET CC-0 A-20-1920	This part of the spreet is being taken subject to the encroachment of the staps on tex lot 14 in tax block 11530, as long as such encroachments shall stand	
(111)		36	BOHAN ANTOINETTE	1,299	N/A	800 OF 95TH STREET C.C.O. 4-20-1929		
(03)		20	CARVADIE, MIDEEL X	600	N/A	800 OF 9304 STREET C.C.O. 4-20-1929	This part of the steart is being taken subject to the encreachment of the stears on tax lot 20 in tax block 11520, no long as such encreachments shall stand	
(284)	1	25	cuuluuto, science	600	N/A	BED OF 957H STREET G.C.D. 4-20-1929		
(200)		22	CHAN, NICHOLAS	660	N/A	0.0.0. 4-20-1929 BED OF 35H6 SINCET 0.0.0. 4-20-1929		-
		23	ADSE 0000000	600	N/A	C.C.O. 4-20-1929 BED OF 857H STREET C.C.O. 4-20-1929		
206		23	PLOSE BOUCHDO		N/A N/A			
80		24	PODOSS, MCHELE	600	N/A	BED OF 951H SINGET C.C.O. 4-20-1929		
239			0.000.0000.0000	600		600 OF 937H STREET C.C.O. 4-20-1920 MCD OF 937H SIDEFT		
100		25	M TRUTHAND	600	8/4	00 of 9504 SINCET C.C.O. 4-20-1929		
(210)		27	THOMAS MEYER	600	N/X	8CD OF 93TH STREET C.C.O. 4-20-1929		a
211	11536	28	QUARTO ANNA	3,000	B/A	BLD OF 951H STREET C.C.O. 4-20-1129		
212	11651	36	ANTHONY PICANO	8,000	N/A	86D CF 651H STREET C.C.O. 4-20-1929		
(213)		38	JOHN A. GALLO	600	N/2	BED OF 957H STREAT C.C.O. 4-20-1929		
214		39	LAWRENCE VARANO	600	N/A	860 OF 957H STREET C.C.O. 4-20-1929		
(215)		40	TAVARCE - GULLEN, SOL	600	N/A	8ED OF 951H STREET C.C.O. 4-20-1923		
216		-40	BERAN, BRAINABUTTA	600	N/A	BED OF 951H SIREST C.C.O. 4-20-1925		
217		42	NELSON GONZALEZ	600	N/A	BED OF 955H STRDET C.C.D. 4-20-1929		
(218)		43	NORANO, JORN	600	N/A	BED OF 95TH STREET G.C.D. 4-00-1929		
(19)		44	PERSETTA LUZARETH	600	N/A	C.C.A. 4-20-1929 BED OF 9501 STREET C.C.A. 4-20-1929		
200		45	US BANK NATIONAL	720	N/A	800 OF 95TH STREET		DEPARTMENT OF DESIGN + CC
(221)		44	ASSOCIATION, AS SUC PAROOL, HAROLD	710	N/A	C.C.O. 4-20-1929 BED OF 951H STREET G.C.O. 4-30-1929		Division of SAFETY & SITE
		41	The second second	710	N/A	0.0.0. 4-20-1929 BED OF 95TH STREET C.C.O. 4-30-1928		BUREAU OF SITE ENGINEER
		48	JOSE A. CACENES	-	N/A			2490 E
23			COMANDO LINDA	710		8ED 07 951H STREET C.C.O. 4-20-1929		3489 F LAND ACQUISITION IN OZONE IN THE MATTER OF ACQUISITION FOR SHIPLE TO /
(224)	-	43	SECANE, MANUEL	720	N/A	BED OF 957H STREET C.C.O. 4-20-1929		PITYIN AMINUU PROMI CHONSENAY BOAL INVARIA TO EVITYI STREET, PROB HAN KANTA CHONSENAY BOAL INVARIANTI STREET, MARTINE STREET, PROB HANK AND DOL DATIS STREET, REGIST, AND
225	11531	50	PRIDOR, ROBERT	659	N/A.	800 OF 953H STRUCT C.C.O. 4-20-1929		Note: The repulsed entroit may or only not have takened T3489F15G6043.DWG State answer received not
SANTANA	1 		KURT KRAEMER	LS. (ACTING	CHIEF)	OLTON OLIVER, LS. (ACTING DIRECTO	R)	PARTICIPATION ALLER FOR TO CONTROL TO CONTRO
MOOD	CHECKED B. P A. VC CHECKED W. OV	ATEL DLOVICH/	-01/1014	LIVER, L.S		-ADOLPH HOEGLER-	ASSOCIATE COMMISSIONER DIVISION OF SAFETY & SITE SUPPORT	DAMAGE AND ACQUISITION M
NOVA NOVA	CHECKED W. O/	ALMAN	TOPOGRAI	HICAL SECTION	ON	BUREAU OF SITE ENGINEERING	NO. DATE	DATE DATE
		in a second second second					the price	DESCRIPTIONS BT APPRO

1201

PARCEL NC.	ADJACENT BLOCK NO.	ADJACENT TO LOT NO.	REPUTED OWNER OF ADJACENT LOT		AREA IN SOLFT	REMARKS	REMARKS	
	NO. 11532	10T NO. 7	SICOL CANG	875	N/A.	BED OF PITON ANENUE C.C.D. 4-10-1929		NOTE: SOME OF THE PROPERTY GENE TAKEN IS BOIND TAKEN SUBJECT TO THE ENCIDENCES
(254)		8	STANNISKI, LECKARDO D.	875	N/A	86D OF Pfttak AV(04)E C.C.D. 4-10-1929		AU-MUNILY AND PARTLY UPON THE LANDS AND PREMICES ADJOINTNG THE SAME, AS LONG AS SUCH ENGRACHMENTS SHALL STAND. SEE THE CHART TO DETERMINE WHICH LOTS ARE BEING TAKEN SUBJECT TO DICROACHMENT
265			HODENITT, JOANNE	875	8/A	SED OF PITON AVENUE C.C.D. 4-10-1929		
255		10	ARISAS, HANETTE	875	N/A	BED OF PHION AVENUE 0.0.0, 4-10-1929		
(m)		10	ABDAS, NANETTE	1,050	8/A 8/A	BED OF FITEM ANDREE (C.C.O. 4-10-1929) & DEM FLACE (C.C.O. 4-32-1930) DED OF DETH FLACE 0.0.0. 4-22-1930		
		10	PIONEGRO, ANDMARE	750	8/4	0.0.0. 4-22-1930 BED OF SHITH PLACE 0.0.0. 4-22-1930		
208		12	D'AMERIOSIO JAMES	750	N/A	BED OF 963H PLACE C.C.D. 4-22-1930		
		13	MANUEL & ROSA	750	8/A	800 OF 967H PLACE C.C.O. 4-22-1930		
(20) (21)		14	ROBLES JR. RAFAEL	750	R/A N/A	8ED OF 36TH FLACE G.G.O. 4-22-1930 BED OF 36TH FLACE G.G.O. 4-22-1930		
(m) (m)		15	D'AMATO JOANN	750	N/A N/A	C.C.O. 4-22-1930 BED OF SGTH PLACE C.C.O. 4-22-1930		
273		17	RIOS CLION M	750	8/A	BED OF SETH PLACE C.C.O. 4-22-1930		
(74)		18	LOFEZ, FLORDEMAND	750	N/A	BED OF 36TH PLACE C.C.D. 4-22-1920		
	+	19	AREUZZINO ANTHONY BICCARDELLI BRUND	750	N/A N/A	8ED OF 963N FLACE C.C.O. 4-22-1930 8ED OF 963H FLACE	***************************************	
(78) (77)		20	MANT NADCEM A	750	N/A N/A	8ED OF 9ETH FLOC C.C.O. 4-22-1930 BED OF 9ETH FLOC C.C.O. 4-22-1930		
278		22	KATZ LIVING TRUST	750	N/A	C.C.O. 4-22-1930 BED OF SEEN FLACE C.C.O. 4-22-1930		
279)	11532	23	FLAMO ADAMES JR.	8,090	N/A	8ED OF 96TH PLACE C.C.O. 4-22-1930		*
200	11533	32	HYCHA, JASON	3,000	8/4	BED OF SETH FLACE C.C.D. 4-221-1939 BED OF SETH FLACE		
(32) (32)	+	35	GUZMAN, KIRA MENDEZ, ALBORTO	750	N/A	8ED OF 9ETH PLACE C.C.O. 4-221-1930 8ED OF 9ETH PLACE C.C.O. 4-221-1930		
283		37	DEFENDENI, ALEX	750	N/A	800 OF 96TH PLACE C.C.O. 4-221-1930		
284		38	PETER H SELL	750	N/A	SED OF 96TH PLACE C.C.O. 4-221-1930		
25		39	LEXANDRY CRUZ	750	N/A N/A	800 OF 96TH PLACE C.C.O. 4-221-1930 800 OF 96TH PLACE	1 	
288		40	VAZOUEZ, HECTOR	750	N/A	900 OF 96TH PLACE C.C.O. 4-221-1930 800 OF 96TH PLACE C.C.O. 4-271-1930		
250		42	DELLICURTI JOSEPH	750	N/A	C.C.O. 4-221-1930 BED OF 96TH FLACE C.C.O. 4-221-1930		
289		43	GLASS, BICHARD W	750	N/A	800 OF 96TH PLACE C.C.O. 4-22-1930		
		44	GUSTER VICTORIA M	750	N/A N/A	860 OF 967H PLACE C.C.O. 4-22-1930 860 OF 967H PLACE		
(21)		45	SWINEY, PATRICIA	750	N/A	8ED OF 94EN FLACE C.C.O. 4-22-1930 8ED OF 94EN FLACE C.C.O. 4-22-1930		
	1-1-	i.	JABLONSKI DUZBIETA	2,854	N/A	C.C.0. 4-22-1930 860 OF 967H PLACE C.C.0. 4-22-1930		
-		1	JABLONSKI ELZDIETA	1,050	N/A	SED OF PITCH AVENUE (C.C.O. 4-10-1929) & 96TH PLACE (C.C.O. 4-22-1930)		
		1	JABLONSIS DLZBIETA	875	N/X	BED OF PITXIN AVENUE C.C.O. 4-10-1929		
3	+	2	PEREZ, CELESTE PETITIKIMAE, CHARMANE	910	8/A N/A	810 OF PRIMA AVENUE C.C.O. 4-10-1923 BED OF PRIMA AVENUE C.C.O. 4-10-1963		
(38)		5	COLON, ELVIN	875	N/A N/A	C.C.D. 4-10-1923 BED OF PIREN AVENUE C.C.D. 4-10-1923		
207		6	OF GAETAND, MICHELLE	875	N/A	6.0.0. 4-10-1929 BED OF PITCH ANDRE C.C.O. 4-10-1929		
		7	SCUDERI ANOELO R	875	N/A	BED OF PITRIN AVENUE C.C.O. 4-10-1529		
		9	ROBERTO & ESPERANZA MAR	1DNS 875 845	N/A N/A	BED OF PITCH AVENUE C.C.O. 4-10-1929 BED OF PITCH AVENUE		DEPARTMENT OF DESIGN + CONST DEVISION OF SAFETY OF STREEL
(00) (00)	11533	6	CICCHETTI, FREDOY	2,506	N/A N/A	BED OF PHTON AVENUE C.C.O. 4-10-1928 BED OF 94TH STREET C.C.O. 2-27-1928		PUBEALLOF STEE ENGINEEDING
(503)	11545	1	WAXEFIELD ARTHRIP &	2,719	N/A	8ED OF 941H STREET C.C.O. 2-27-1929		3489 F
804	11545	10	RAYMOND O'SHEA	3,000	N/A	8ED OF 95TH STREET C.C.G. 11-04-1992		The main of t
305	11545	12	BRUND, JOSEPH F	2,091	8/4	8ED OF 958H SIBCET C.C.O. 11-04-1992	Note 1	The reputed over Totactific Totact State Transmission of the state of the
K. MAHMOOD HIMOOD VIMOVA AEMER	D_CHECKED B.J A.W CHECKED W.O	ADJACENT	KURT KRAEMER, L -0.1709-017 CHE TOPOGRAPHI TOPOGRAPHI	IF CAL SECTION	IN SQ.FT	OLTON OLIVER, L.S. (ACTNO DRECTOR) -ADGENTIORGELER- DRECTOR BUREAU OF SITE ENGNEERING BUREAU OF SITE ENGNEERING	MARC & CARE	THIS OF THE PARTY HAVE NO TO ECHYOR AVENUE BORDUCH OF QUEENS
1	CHECKED B. A. Vi CHECKED W. O		CHII TOPOGRAPHI	IF CAL SECTION		DIRECTION BUREAU OF SITE ENGINEERING REMARKS REMARKS	NMIR A CANE	
ARCEL NO. (69) (60)	ADJACENT BLOCK NO.	ADJACENT TO LOT NO. 25 27	CHIER TOPOGRAPHI REPUTED OWNER OF ADJACENT LOT * MANTZA ASIAS KASIK, UK J	AREA TAKEN 1.200	IN SQ.FT REMAINING N/A N/A	REMAND REMAND REMAND REAL OF STEE ENGINEERING REAL OF STEE	MANY A. SAMP	
ARCEL NO. (500) (500)	ADJACENT BLOCK NO.	ADJACENT TO LOT NO. 25	CHER TOPOGRAPHI REPUTED OWNER OF ADJACENT LOT • MANTZA ARKS KARK, UN J BOLMEY, PEXMAND	AREA 504 1,200	IN SQ.FT REMAINING 8/A 11/A N/A	REMARKS		
ARCEL NO. (00) (00) (00) (00)	ADJACENT BLOCK NO.	ADJACENT TO LOT NO. 25 27	CHIER TOPOGRAPHI REPUTED OWNER OF ADJACENT LOT * MANTZA ASIAS KASIK, UK J	AREA TAKEN 1.200	IN SQ.FT REMAINING N/A N/A	REMAND REMAND REMAND REAL OF STEE ENGINEERING REAL OF STEE	INNEY & CANTO ASSECUTIO CONSERVICIONER DOBUDIO OF SAFETY & SITE SUPPORT INO DAXIE REMARKS	
ARCEL NO. (00) (00) (00) (00) (00) (00) (00) (00	ADJACENT BLOCK NO. 11546	ADJACENT TO LOTNO. 25 27 29 1 1 92 63	CHER TOPOGRAPHI REPUTED OWNER OF ADJACENT LOT* MANTZA ARMS KARM, UN J BELIKRY, PERMANARD PALMA BELIKRY, PERMANARD	AREA 504 1.200 3.000	H SQ.FT REMAINING N/A N/A N/A N/A N/A	CORRECTOR CONTENT DECORPTION EVENTS EV	ENANCE CANTO ASSOCIATION COMMISSIONER DOBUIDO OF MATEY'S SITE SUPPORT IN DATE OF DESCRIPTIONS IN	
ARCEL NO. (00) (00) (00) (00) (00) (00) (00) (00	ADJACENT BLOCK NO. 11546	ADJACENT TO LOT NO. 25 27 28 1 52 65 65 67	REPUTED OWER REPUTED OWER OF ADAACENT LOT- MAINTZ, AMA KAINA, UN J BOART, FEMALINE BOART, FEMALINE INGER, REPU REAL PLAN	EF CAL SECTION AREA TAKEN 1.100 1.000 2.590 1.000	H SQ FT REMAINING K/A K/A K/A K/A K/A K/A	CONTROL OF A	NUMP A. SLAND ASSECUTE CONSERVICE DEVELOS OF ANYTY'S SITE SUPPORT Image: Constraint of the Image: Constrai	
ARCEL NO. (09) (09) (09) (09) (09) (09) (09) (09)	ADJACENT BLOCK NO. 11546	ADJACENT TO LOTNO. 25 27 29 1 1 92 63	REPUTED OWNER OF ADJACENT LOT - MANTZA ARMS KURK, UN J BOLANO, FISMANAD PALAI SELLATON TORIBO, SE2AR TORIBO, SE2AR	AREA AREA TAKEN 1.200 1.200 2.500 1.000	H SQ.FT REMAINING N/A N/A N/A N/A N/A	CONSCIONT DESCRIPTION	ENANCE CANTO ASSOCIATION COMMISSIONER DOBUIDO OF MATEY'S SITE SUPPORT IN DATE OF DESCRIPTIONS IN	
ARCEL NO. (00) (00) (00) (00) (00) (00) (00) (00	ADJACENT BLOCK NO. 11546	ADJACENT TO LOT NO. 25 27 28 1 52 63 67 67 99	CONTROLOGIAN	FCAL SECTION AREA TAKEN 1.100 1.200 2.500 1.000 1.000 667	H S2,PT RFMANNIG %/A %/A %/A %/A %/A %/A %/A %/A	CONTROL OF A		
ARCEL NO. (30) (30) (31) (31) (31) (31) (31) (31) (31) (31	ADJACENT BLOCK NO. 11546	ADJACENT TO LOT NO. 25 27 38 49 40 49 49 71 71 72 73	REPUTED OWNER OF ADACENT LOT OF ADACENT LOT SUBJECT ANNOLUCION SUBJECT ANNOLUCION SUBJECT ANNOLUCION TADAS ESLANDES CALA TELES ANNOLUCION ESLANDES CALA TELES ANNOLUCION ESLANDES CALA TELES ANNOLUCION ESLANDES SUBJECTA LETTER ANNOLUCION SUBJECTA ANNOLUCIO	ЕГ САL SECTION АREA ТАКЕМ 1.200 1.200 1.200 2.560 1.000 467 667 1.000	8K SQ.PT RPMMNING %/A %/A %/A %/A %/A %/A %/A %/A %/A	CONTROLOGY DURADUA OF STIE EXCHEDING EMANDES ELEMANES	INDEX.6.2.0007 CONSISTING OF ANYTY'S SITE SUPPORT Image: Constraint of the consthe constraint of the constraint of the constraint of th	
ARCEL NO. (3) (3) (3) (3) (3) (3) (3) (3) (3) (3)	ADJACENT BLOCK NO. 11546	ADJACENT TO LOT NO. 25 27 27 29 29 29 40 40 40 40 71 72 29 27 23 29 29 29 29 29 29 29 29 29 29 29 29 29	COPPORT C	AREA AREA TAKEN 1.200 1.200 2.500 1.000 667 667 1.000 759	88 SQ.PT PPMMN800 16/A 16/A 16/A 16/A 16/A 16/A 16/A 16/A 16/A 16/A 16/A 16/A	Control of Street Stores Control Street Of Street Stores Control Store Stores Stores Store Stores Store Stores Stores Stores	EMANY & CANY ASSOCIATION CONSISTING IN A CONTRACT ON THE DEPARTMENT DEPARTMENT OF ANYETY & SITE REPORT. TO DATE OF ANY THE DA	
ARCEL NO. NO. SO SO SO SO SO SO SO SO SO SO SO SO SO	ADJACENT BLOCK NO. 11546	ADJACENT TO LOT NO. 25 27 38 49 40 49 49 71 71 72 73	REPUTED OWNER OF ADACENT LOT OF ADACENT LOT SUBJECT ANNOLUCION SUBJECT ANNOLUCION SUBJECT ANNOLUCION TADAS ESLANDES CALA TELES ANNOLUCION ESLANDES CALA TELES ANNOLUCION ESLANDES CALA TELES ANNOLUCION ESLANDES SUBJECTA LETTER ANNOLUCION SUBJECTA ANNOLUCIO	ЕГ САL SECTION АREA ТАКЕМ 1.200 1.200 1.200 2.560 1.000 467 667 1.000	8K SQ.PT RPMMNING %/A %/A %/A %/A %/A %/A %/A %/A %/A	CONTROL OF A	ASSOCIATE CONSERVATION ASSOCIATE CONSERVATION ASSOCIATE CONS	
ARCEL NO. (3) (3) (3) (3) (3) (3) (3) (3) (3) (3)	ADJACENT BLOCK NO. 11546	ADJACENT TO LOT NO. 25 27 39 1 1 52 65 67 67 69 71 72 73 75 75 76	CONTROL OF CONTROL ON CONTRO	AREA AREA TAKEN 104 1.000 1.000 2.560 1.000 467 467 467 1.000 739 739	81 SGJFT REMANING 16/4 16/4 16/4 16/4 16/4 16/4 16/4 16/4	Control of Street Stores Control Street Of Street Stores Control Store Stores Stores Store Stores Store Stores Stores Stores	NUME Description ASSECUTE CONSERVOUR Image: Conservour	
ARCEL NO. (1) (1) (1) (1) (1) (1) (1) (1)	ADJACENT BLOCK NO. 11546	ADJACEDN 10 15 25 27 37 42 45 45 45 45 45 45 45 45 45 45	CONTROLOGY	FAL SECTION TAKEN 104 1.000 1.000 2.560 1.000 2.560 4.000 739 739 739 667 667 667 560 660 600	H BOJT PEMANING K/A K/A K/A K/A K/A K/A K/A K/A K/A K/A	Control of Section Excellence Excellence		
ARCEL NO. (1) (1) (1) (1) (1) (1) (1) (1) (1) (1)	ADJACENT BLOCK NO. 11546	ADJACENT 10 10 25 27 27 27 27 27 27 40 40 40 40 40 40 40 40 40 40 40 40 40	Conception C	F AL SECTION AREA AREA AREA AREA AREA AREA AREA ARE	H SOJF PRUNNING WA WA WA WA WA WA WA WA WA WA WA WA WA	Distriction Buildong of Shift Electric District Buildong of Shift Electrin	ASSOCIATE CONSERVATION ASSOCIATE CONSER	
ARCEL NO. (1) (1) (1) (1) (1) (1) (1) (1) (1) (1)	ADJACENT BLOCK NO. 11546	ADJACEDN 10 15 25 27 37 42 45 45 45 45 45 45 45 45 45 45	CONTROLOGY	FAL SECTION TAKEN 104 1.000 1.000 2.560 1.000 2.560 4.000 739 739 739 667 667 667 560 660 600	H BOJT PEMANING K/A K/A K/A K/A K/A K/A K/A K/A K/A K/A	Control of Sections EVERADOS EVERSION EV		
ARCEL NO. (1) (1) (1) (1) (1) (1) (1) (1) (1) (1)	ADJACENT BLOCK NO. 11546	ADJAGENT LOT NO. 25 27 27 32 40 40 40 40 40 40 40 71 72 73 75 75 75 75 75 75 75 75 75 75 75 75 75	CONTROLOGIC CONTROLOGIC CONTROLOGIC CONTROLOGIC CONTROLOGIC CONTROLOGIC CONTROL CONTROL CONTROL CONTROL CONTROL CONTROL CONTROL CONTROL CONTROL CONTROL CONTROL CONTROL CONTROL CONTROL CONTROL	TAXEN TAXEN 1.0000 1.00000 1.0000 1.0000 1.0000 1.0000 1.00000 1.0000 1.0000 1.00000 1.00000 1.00000 1.00000 1.00000 1.00000 1.000000 1.00000 1.0000000 1.00000000	NI 50,JT REMAINING N/A N/A N/A N/A N/A N/A N/A N/A N/A N/A	Distriction Buildong of Shift Electric District Buildong of Shift Electrin		
	ADJACENT BLOCK NO. 11546	ADJACENT 107 HO 25 27 37 37 40 40 40 40 40 40 40 40 40 40 40 40 40	CONTROLOGY CONTROLOGY CONTROLOGY	AREAA SECTION AND AND AND AND AND AND AND AND AND AN	81 SGAT REMANNING 50/2	Control of Art 10 Control		
	ADJACENT BLOCK NO. 11546	ADJAACENT 107800. 25 37 37 38 45 45 45 45 45 45 45 45 33 78 78 78 78 78 78 78 78 78 78 78 78 78	REPUTED OWNERY ORACOMILON REPUTED OWNERY ORACOMILON REPUTED OWNERY REPUTED OWNERY REPUTED OWNERY REPUTED OWNERY REPUTED OWNERY REPUTED OWNERY REPUTED OWNERY REPUTED OWNERY REPUTED OWNERY	ANECA SECTION ANECA SECTION AN	88 SG.PT RFMANNING 8/A 8/A 8/A 8/A 8/A 8/A 8/A 8/A	Control of Section Control of Sectio		
	ADJACENT BLOCK NO. 11546	ADJACENT 107 HO 25 27 37 37 40 40 40 40 40 40 40 40 40 40 40 40 40	CONTROLOGY CONTROLOGY CONTROLOGY	AREAA SECTION AND AND AND AND AND AND AND AND AND AN	81 SGAT REMANNING 50/2	Control of STEE Elementation El		
	ADJACENT BLOCK NO. 11546	ADJACENT LOT NO. 25 35 37 39 43 43 45 45 45 45 45 45 45 45 45 45 45 45 45	CONTRACT	ABEAN ABEAN	81 BG/FT REFMANING 10/A 10/	Control of Section Control of Sectio		
	CHECKED 8, G C	ADJACENT LOT NO. 25 25 35 35 40 43 40 40 40 40 40 40 40 40 40 40 40 40 40		A SECONO A SECO	81 BGJFT REMANDIO 10/2	Control of Second		
	CHECKED 8, G C	ADJACCENT 10 THO. 32 35 37 37 37 37 40 40 40 70 72 73 73 73 73 73 73 73 73 74 73 75 75 75 75 75 75 75 75 75 75		A BECOME A BEA A BEA	81 SGJPT REMANING SVA SVA SVA SVA SVA SVA SVA SVA	Control of Section 2014 Control of Sectin 2014 Control of Sectin 2014 Control of Sectin 2014		
	CHECKED 8, G C	ADJACENT LOT NO. 25 25 35 35 40 43 40 40 40 40 40 40 40 40 40 40 40 40 40		A SECONO A SECO	81 BGJFT REMANDIO 10/2	Control of Second		
	CHECKED 8, G C	ADJACENT DOTION 25 25 39 10 40 40 40 40 70 40 40 70 40 40 70 70 40 70 70 70 70 70 70 70 70 70 70 70 70 70		ANDELACIÓN TACELA TACELA 1200	81.802F FREMANDE 50/A	Control of Section 2014 Control of Sectin 2014 Control of Sectin 2014 Control of Sectin 2014		BY APPED
	CHECKED 8, G C	ADDACANT DOTION 25 25 35 35 35 45 45 45 45 45 75 75 75 75 75 75 75 75 75 75 75 75 75			81 BG/FT FREMOMING 10/A 10/	Control of Section Section 2015 Section 2015		
	CHECKED 8, G C	ADJACEDY LOY MO. 1207 MO. 25 25 27 38 40 40 40 40 40 70 70 70 70 70 70 70 70 70 70 70 70 70		ANDELANCE TACKER TACKER TACKER Land Lan	H BG/FT	Control of Article Section Control of Article Sectin Control of Article Sectin Control of Article Sectin		
	CHECKED 8, G C	ADDACANT DOTION 25 25 35 35 35 45 45 45 45 45 75 75 75 75 75 75 75 75 75 75 75 75 75			81 BG/FT FREMOMING 10/A 10/	Control of Section Section 2015 Section 2015		
	CHECKED 8, G C	ADJACASH DOTION 25 27 27 28 28 28 29 29 29 20 20 20 20 20 20 20 20 20 20		AINELACIÓN AI	81 SG.PT FIFUNDATION FIGURAT	Control of the second sec		
	CHECKED 8, G C	ADJACASH IDTRO. 28 27 28 29 39 1 40 62 77 78 79 71 72 73 74 75 78 79 78 79 78 79 78 79		AINELACIONAL TAGENAL TAGENAL TAGENAL Lass <	81 BOJF PREMANDES 50/A	Comparing and a second se		
	CHECKED 8, G C	ADDACENT LOTIKO 25 25 25 35 35 45 45 45 45 45 45 45 45 45 4		ADDECALOR TACKEA TACKEA TACKEA Laborator Laborato	BI BGJYT FREMANDIG K/A K/A K/A K/A K/A K/A K/A K/A	The second of the second		
	CHECKED 8, G C	ADJACASH IDTRO. 28 27 28 29 39 1 40 62 77 78 79 71 72 73 74 75 78 79 78 79 78 79 78 79		AINELACIONAL TAGENAL TAGENAL TAGENAL Lass <	81 BGJT REMONICE 10/2	Comparing and a second se		
		ADAACCON ICT RO. 25 27 28 28 29 29 29 29 20 20 20 20 20 20 20 20 20 20		ABELANCE TAGENA TAGENA TAGENA 1.00	BI SGJPT	Comparing and a comparine		
	CHECKED 8, 4 CHECKED 8, 4 CHECK	ADAACACMT IDTRO. 25 27 28 29		ABELANCE ADELANCE ADELANCE <t< td=""><td>BI SGJT PERMANNING SK/A SK/</td><td>Control of Article Control of Article Control</td><td></td><td></td></t<>	BI SGJT PERMANNING SK/A SK/	Control of Article Control		
	CHECKED 8, 4 CHECKED 8, 4 CHECK	ADDACENT LOTIKO. 28 27 28 29 1 63 64 77 78 79 71 72 73 74 75 76 77 78 79 78 79 78 79 78 79		TACEL TACEL TACEL TACEL TACEL Labo	BI BGJT INFORMED V/A V/A <	Distriction Biological of STE Elementations Biological of STE Elementations Biological of STE Elementations Biological of STE Elementations Biological of Stelestical Of Stelestic		
	CHECKED 8, 4 CHECKED 8, 4 CHECK	ADAACACMT IDTRO. 25 27 28 29		ABELANCE ADELANCE ADELANCE <t< td=""><td>BI SGJT PERMANNING SK/A SK/</td><td>Control of Article Control of Article Control</td><td></td><td></td></t<>	BI SGJT PERMANNING SK/A SK/	Control of Article Control		
	CHECKED 8, 4 CHECKED 8, 4 CHECK	AUAACCENT IDTEAL 25 25 27 28 6 67 70 71 72 73 74 75 75 76 77 78 79 79 70		ABECAL TAGEA TAGEA TAGEA Lass	BI BG.PT	Comparing and a second se		
	CHECKED 8, 4 CHECKED 8, 4 CHECK	ADACCONT IDTRO. 28 29 29 29 29 29 29 29 29 29 29 29 29 29 29 20 21 22 23 24 25 26 27 28 29 20 20 21 22 23 24 25 26 27 28 29 29 29 29 29 29 29 29 29 29 29 29 29 29 29 29		A DECENSION A DEC	BI BGJT SPURADES S/2 S/2 <	Control of Article Control of Control Con		
	CHECKED &	ADJACACENT LOTINO. 25 27 28 29 30 40 40 77 78 79 70 71 72 73 74 75 78 79 78 79 70 70 71 72 73 74 75 75 76 77 78 79 79 70 71 72 73 74 75 75 76 77 78 79 79 79 79 79 79 79 70		Aute Autor Au	BI BOJT PREMANDIG V/A	Description Biological of STE Elementations Bio		
	CHECKED 8, 4 CHECKED 8, 4 CHECK	ADACCONT IDTRO. 28 29 29 29 29 29 29 29 29 29 29 29 29 29 29 20 21 22 23 24 25 26 27 28 29 20 20 21 22 23 24 25 26 27 28 29 29 29 29 29 29 29 29 29 29 29 29 29 29 29 29		A DECENSION A DEC	BI BGJT SPURADES S/2 S/2 <	Control of Article Control of Control Con		

TOTO: SOME OF THE ROOTETT BOINT TANK IS BRIND LAND SUBLOT TO THE DECEMBENCE OF CETALS STORTED STRUCTURES, MEMORYLDIST, AND MERICELANCE, STRUCTURE STRUCTURES, MENTALSTRUCTURES, MENTALSTRUCTURES, MENTALSTRUCTURES, ACOULTED AND MARTIX UPON THE LANDS AND PRODUCES ADDINANCE THE SAMEL, SAL DONE AS SUCH DECEMBENTES SHALL STANKE SEE THE GOART TO DECEMBEN WHEN LOTS AND ENDONES. SAL DONE AS SUCH DECEMBENTES SHALL STANKE SEE THE GOART TO DECEMBEN WHEN LOTS AND ENDONES.

NO,	BLOCK	TO	REPUTED OWNER OF ADJACENT LOT*			REMARKS	REMARKS	
	NO.	LOT NO.		TAKEN	REMAINING R/A	NO. OF TANK STREET		
9	11554	25	DURSO, PRIMELA	750	a second de la company	860 OF TANDE STREET C.C.G. 5-22-1935		NOTE: SOME OF THE PROPERTY BEING TAKEN IS BEING TAKEN SUBJECT TO THE STOOGASHIEUT OF CETAM STRUCTURES, INVERTIGATION APPORTUNCES STANMOD OF MANATIME PARTY UPON THE SAME, AS TAKEN THE ACCOUNTD AND PARTY UPON THE LANGS AND PREMESS ACCOUNTS THE SAME, AS A DRIVE AS EACH DETEMD SHALL STAND, SEE THE CHART TO OFTENHIE WARD FOR TAKEN SUBJECT TO TREMONISMENT
9		23	DURSO, PANDLA	625	N/A	660 OF TANKE STREET (0.0.0. 5-22-1935) a ECHTORD AVENUE (0.0.0. 5-22-1935)		ACOUNED AND FARTLY UPON THE LANDS AND PREMEES ADJOINING THE SAME, AS LONG AS SUCH ENGROAT SHALL STAND, SEE THE CHART TO DETERMINE WHICH LOTS ARE BEING TAKEN SUBJECT TO ENGROACHMENT
610		23	DUISO, PAMELA	2,500	N/A	BED OF ECCTORD ANDRUE C.C.O. 5-22-1935	******	
		24	ROCHARD J AMONOSO	2,500	N/A	8CD OF COURSE ANDRE C.C.O. 5-22-1935	This part of the steet is being taken subject to the encroachment of the steps on tax lot 24 in tax block 11254, as long as see encroachments shall stand	dh
9		24	RICHARD J ANDROSO	625	N/A	BED OF ECHTORD AVERUE (C.C.O. 5-22-1935) & RALENCH STREET (C.C.O. 5-22-1935)		
(352)		24	ROCHARD J AMOROSO	925	N/A	860 OF RALIGN STREET 0.0.0. 5-22-1935		
(353)		26	WECEK, DOMINIKA	625	N/A	800 CF RALDON STREET C.C.O. 3-22-1935		
(354)		27	ROY STELZER	425	N/A	860 07 RALEIGH STREET C.C.G. 5-22-1935		
		20	BARATA BABLE A	425	N/A	900 OF RALDON STREET		
(354)		29	WELLAM P WALSH	645	N/A	BED OF BALCON STREET C.C.O. 6-22-1935		
387 1		30	COSTANTINO MONTERO	625	R/A	800 OF BALECH STREET C.C.O. 5-22-1935		-
		32	PHUP LAURDIZAND	625	N/A	BED OF RALCON STREET C.C.O. 5-22-1935		
(11)		33	ARLENE MONORZ	125	N/A	BCD OF BALEKH STREET		-
(10)		34	DECASORI NICHARD A	445	N/A	0.0.0. 5-22-1935 800 OF BALINON STREET 0.0.0. 5-22-1935		-
(1)		35	CLASSIE ANTHONY	625	N/A	C.C.O. 5-22-1935 BCD OF RALEON STREET C.C.O. 5-22-1935	and a second	
		35	ANGENTO ANTENELLA		N/A	C.C.O. 5-22-1935 BCD OF ANLOON STREET C.C.O. 5-22-1935		-
		37	CARNEN DOWN	625	N/A N/A			-
80				425		RED OF RALEGH STREET C.C.O. 5-22-1833 RED OF RALEGH STREET		-
344	1154	-	KEVIN CORCORAN	3,524	N/A	BED OF BALDON STREET C.C.O. 5-22-1935		
345	11555	55	ANNA LA BRUNA	1,716	N/A	800 OF RALDON STREET C.C.G. 5-22-1835		
	1	57	SCHWARTZ MARTIN	600	N/A	820 OF PALDEH STREET 0.0.0. 5-22-1935		
347		56	BONAMERA, DEDAA	600	N/A	NED OF PALDON STREET C.C.O. 5-22-1935		
363		50	SUMREZ ANGEL	600	N/A	800 OF RALDON STREET C.C.O. 5-22-1935		
		60	THOMAS MCCURDY	600	N/A	BED OF PALIDEN STREET C.C.O. 5-22-1935		
(14)		62	HUGHES, JOHN CHRISTIAN	600	N/A	800 OF RALDON STREET 0.0.0. 5-22-1935		
(37)		65	TRANCHINA, ANTHONY	1.250	N/A	BED OF RALEICH STREET C.C.O. 5-22-1935		
(m)		64	OUARHO, KICHALL	625	N/A	BED OF RALEICH STREET C.C.O. 5-22-1935		
(333)		63	ROMALD CORNECTIO	625	N/A	BED OF RALEGH STREET C.C.G. 5-92-1935		
(\$74)		17	TOMINS RAYMOND J	625	N/A	BED OF ANLEKIN STREET C.C.O. 5-22-1935		
(875)		68	WECKX, HENRY P	625	N/A	NED OF MALEDIN STREET C.C.O. 5-22-1935		-
(379)		1	COSTICUOLA, STEPHEN	625	N/A	DED OF RALDON STREET 0.0.0. 5-22-1935		
1		3	LOWIS DOMMA M	625	8/A	000 of Ballook STREET- 0.0.0. 5-22-1935	This port of the street is being taken subject to the encreachment of the stops on tax lot 3 in tax block 11555, as long as such encreachments shall stend	5 · · · · · · · · · · · · · · · · · · ·
(978)		1.	STASID JOSEPH	615	N/A	600 07 RALTON STREET 0.0.0. 5-22-1835	Antrodesides and deno	
(1)		5	ESCOBAR, FRANCISCO	625	N/A	600 OF AMARK STREET C.C.O. 5-22-1835		-
			ESCOBAR, FRANCISCO	423	N/A	C.C.0. 5-22-1805 BED OF ECKYORD STREET C.C.O. 5-12-1935		-
6		5	ESCOBAR, PRANCISCO	2,522	N/A	C.C.O. 5-22-1935 SED OF COURSES STREET C.C.O. 10-55-1990		-
		7		10000	R/A			
		16	THE NEW YORK PACING	2,254	N/A	BED OF ECKYOID AVENUE C.C.O. 10-DE-1980		
		16	THE NEW YORK BACHD ASSOCIATION INC	6,971	N/A N/A	BLD OF HURDH STRUTT C.C.O. 5-22-1935		-
(m)			THE NEW YORK RACIND ASSOCIATION INC	6,210	19,00	800 0F HUBON STREET 0.0.0. 5-22-1935		_
382		28	CORDRAY PATRICE C	720	N/A	605 OF MURCH STREET C.C.O. 3-22-1035		-
(10)		31	BLANEORO, JOANNE	720	N/A	RID OF HURCH STREET C.C.O. 5-22-1935	This part of the street is being taken subject to the encreachment of the steps on tax lot 31 in tex block 11555, as long as such encreachments shall stand	
9		31	MICHAEL CONNINCS	720	N/A	BCD OF HURCH STREET C.C.O. 5-22-1935	This part of the stoot is being taken subject to the encreachment of the steps on tax ket 32 in tax block 11555, as long as such encreachments shall stand	
		54	MICHAEL CASTIGLICHE	720	N/A	855 OF HUNCH STREET C.C.O. 5-22-1935		
999)		35	ADAM J. PIGHATAOD, TRUSTEE	729	N/A	BED OF HEREN STREET C.C.O. 5-22-1935	This part of the sloted is being taken subject to the encreachment of the sleps on tax lot 35 in tax block 11555, as long as such encreachments shall alared	
(307)		36	PIGHETARD, ADAM J	1,200	N/A	8C0 OF HURCH STREET C.C.O. 5-22-1935		
		30	THE NEW YORK RACING ASSOCIATION INC	1,200	N/A	800 OF HURON STREET C.C.O. 5-22-1835		
		40	THE NEW YORK PACING ADDOCIATION INC	1,200	N/A.	860 OF HURDH STREET C.C.O. 5-22-1935		CITY OF NEW YO
(340)	11555	42	SETA, GHEOROHE	4,433	N/A	810 OF HURDH STREET 0.0.0. 5-22-1935		DEPARTMENT OF DESIGN + C
(39)	11550	38	ALBERT HURCH INC	1,415	N/A	BED OF HURON STREET C.C.O. 5-22-1935		Division of shield di
(312)		40	DEBARTOLO, JEFFREY	1,600	N/A	C.C.O. 5-22-1935 BED OF MURON STREET C.C.O. 5-22-1935		HWQ-411B BUREAU OF SITE ENGINE TOPOGRAPHICAL SECTION
(593)		-44	P DE BARTOLO	1,200	N/A	C.C.O. 5-22-1925 9ED OF HURON STREET C.C.O. 5-22-1935		3489 E
(394)		45	SITA, CHEORONE	1,800	N/A	C.C.O. 5-22-1935 BED OF HURON STREET C.C.O. 5-22-1935		IN THE MATTER OF ACQUIRING TITLE IN FEE SIMPLE T
	11559	48	VINCENT CONTE	1,800	N/A	0.0.0. 5-22-1935 8ED OF HURON STREET C.C.O. 5-22-1935		Extra control of the second of
395	11509		1	1,200		0.0.0. 5-22-1935		Note: * The reputed owner rev or may not here belowed in the descent provided to the second to the second the second to the second term second to the second to the second to the second to the second term second to the second to the second to the second to the second to the second term second to the second to the second term second to the second to the second to the second to the second to the second term second to the second term second to the second term second to the second term second term second to the second term
SANTANA		T						ECOLORD ANALY FROM CENTRONAL CONCENT ON A CONTROL OF CONCENT ON A CONTROL OF CONCENT OF CONTROL OF
MAHNOOD	CHECKED B.	PATEL	KURT KRAEM	ER, L.S. (ACTI	NG CHIEF)	OLTON OLIVER, L.S. (ACTING -ADOLPH HOEGLER	DIRECTOR)	ALEXAN INVESTIGATION ALEXAND TO CONTRACT TANKS INVESTIGATION ALEXANDED TO CONTRACT BOROLICAL OF CONTRACT ALEXANDED TO CONTRACT BOROLICAL OF CONTRACT ALEXANDED TO CONTRACT
MOOD INOVA	CHECKED W.	VOLOVICH/	-01.10	CHIFF		-ADOLPH HOEGLER	MARK A. CANU ASSOCIATE COMMISSIONER	DAMAGE AND ACQUISITION

PARCEL BLOCK		ADJACENT	REPUTED OWNER	AREA	IN SQ.FT		a contraction of the second seco					
NO.	NO.	LOT NO.	OF ADJACENT LOT *	TAKEN	REMAIN*->	REMARKS	REMARKS					
356	11509	50	JOHN JOSEPH MELE, TRUSTER, THE THERE	1,200	N/A	BED OF HURON STREET C.C.O. 5-22-1935	This part of the steept is being taken subject to the encroachments of the building and steps on tex lot 50 in tex block 11550, and such encroachments shall alread					
997		1	SHA, GHEORGHE	3,000	N/A	BED OF MARCH STREET G.C.O. 5-22-1935						
338		200	MASSURIDIS, GEORGEOS	1.200	N/A	BED OF HURON STREET C.C.O. 5-22-1935	This part of the street is being taken subject to the encreachment of the steps on tax kil 200 in tax block 11599, as long as such encreachments shall stand					
(399)		100	JOE GRECH	1,200	N/A	BED OF HURON STREET C.C.O. 8-22-1935	This part of the street is being taken subject to the encreachesent of the steps on tax lot 100 in tax block 11559, as long as such encreachesets shall stand					
(00)		60	GREATER NY ASSN INC	4,778	N/A	BED OF HURON STREET C.C.O. 5-22-1935						
(0)			RAMSUNDAR, SILVIGN	75	N/A	800 OF 99TH PLACE C.C.O. 5-22-1935						
		12	RAMIUNGAR, SELVION	336	N/A	860 OF 99TH PLACE C.C.O. 5-22-1935						
		15	STEVE JOHN BODSE	5,167	N/A	800 OF 99TH PLACE C.C.O. 5-22-1933						
(69)		15		600	8/A	868 OF 99TH PLACE C.C.O. 5-22-1935						
(03)		16	WARA, JOSE	600	N/A	BED OF SSTN PLACE C.C.D. 5-22-1835						
406		17	KAREN FIZZICHILLO	600	N/A	BED OF 89TH PLACE C.C.O. 5-22-1935						
407		10	CHASE JOSEPHENE	600	N/A	BED OF 99TH PLACE C.C.O. 5-22-1935						
408		19	PERSAUD, SIRRIGSSCON	2.400	N/A	BED OF BETH PLACE C.C.O. 5-22-1935						
		23	SING, BICKRAM	1,200	N/A	BED OF 983H PLACE C.C.O. 5-22-1935						
(410)		25	MOMANED SADIK	1,200	N/A	800 OF 99TH PLACE 0.0.0. 5-22-1935						
(11)	11559	30	NY FINEST MANAGEMENT INC	4,075	N/A	BED OF SOTH PLACE C.C.D. 5-22-1535						
412	11561	9	TUFANO, SALVATORE	1,657	N/A	8ED OF 99TH PLACE C.C.D. 5-22-1935						
(13)		12	JAIKISSOON, DODDAT	1,800	N/A	BED OF 99TH PLACE 0.0.0. 5-22-1935						
414		15	KESTRER WILLIAM A II	900	8/6	BED OF 99TH PLACE C.C.O. 5-22-1935						
(415)		17	SCHEFFERINE, GEORGE	600	N/A	BED OF 99TH PLACE C.C.O. 5-22-1935						
(416)		18.	JULIO GARZON	600	N/A	SED OF SOTH PLACE C.C.O. 5-22-1935	•••••••••••••••••••••••••••••••••••••••					
(417)		19	SANCHEZ, ANGEL	600	N/A	8ED 07 99TH PLACE C.C.O. 5-22-1835						
418		20	JOSE BATISTA	690	N/A	960 0F 99TH PLACE C.C.O. 5-22-1935	••••••					
(19)		21	BAIOR, WOJCIECH	600	N/A	SED OF 99TH PLACE C.C.O. 5-22-1935						
(420)		122	BAJOR, WOJCIECH	390	N/A :	860 0F 00TH PLACE C.C.O. 5-22-1935						
(421)	11561	22	GREATER NY ASSN INC	4,425	N/A	BED OF 90TH PLACE C.C.O. 5-22-1935						
TOTAL			Trans and the	494,043								

TOTAL Mole: * The reputed over may or may not have interest in the damage porcel

									ASS	ESSED VA	LUATK	ONS		
PARCEL BLOCK	BLOCK	LOT	REPUTED	AREA IN SQ.FT		REMARKS	REMARKS	2009 - 2010		2010 - 2011		2011 - 2012		
NO.	NO.	NO.	OWNER	TAKEN	REMAINING	REMARKS		LAND ONLY	TOTAL	LAND ONLY	TOTAL	LAND ONLY	TOTAL	1.1
(159)	11519	P/0 151	CNY/NYCTA	2,129	18,139	BED OF PITKIN AVENUE	This part of the select is being taken subject to the encrystation of the softward constrain abutenist wall as has all \$11 in his block (1518) and once, entroine support for evolved rational on long at such contractions and share.	-	-	-			-	PRORATED A.Y
(245)	11531	P/0 28	PATINO, JOSE JESUS	1,607	4.000	BED OF SHID STREET	svojadievrii skal deni	17.773	30.415	19,092	32.080	4,061	9,406	PRORATED A.
		2.0.00	Total and the second			100 Jo. 500 500 50		0.000.020	10.001124	1 10000		16,961	32,820	ACTUAL A.V.
(301)	11536	P/0 1	CNY/NYCEA	2,129	17,965	BED OF PITKEN AVENUE	This part of the street is being taken subject to the excession excession of the same, releases support for excellent subpad as successful to tak			-		-	-	PRORATED A.
~			and a second sec			the st conjection and a	block 11226 as king as such uncreadurents shell stood					-		ACTUAL A.V
(330)	11552	P/0 85	VARDAS, HAYDER	382	272	BED OF ECKFORD AVENUE		57	57	57		35	35	PRORATED A.
0		10.0 000						57	57	57	57	60	60	ACTUAL A.V.
(381)	11555	P/0 16	THE NEW YORK RACING ASSOCIATION INC	570	12,653	BED OF SCREDED AVENUE		10,030	10.030	10,630	10,630	457	467	PRORATED A.V
0			ASSOCIATION INC	-				, september 1		10,000	10,000	10,713	10,713	ACTUAL A.V.
TOTAL				6.825								5,363	9,908	PRORATED A.V
		in the second se				and the second second second second						27.734	43,593	ACTUAL A.V.

						CITY OF NEW YORK DEPARTMENT OF DESIGN + CONSTRUCTION DIVISION OF SAFETY & SITE SUPPORT
Catyright & pro-					1489-4118 3489 F	BUREAU OF SITE ENGINEERING TOPOGRAPHICAL SECTION HAND ACQUISITION IN OZONE PARK AREA WITH BATTLE O ACQUISITION IN A PRE BART ON ALL OF PARK ARE AND ALL OF ALL OF ALL OF ALL OF ALL OF ALL OF MARKET AND ALL OF ALL OF ALL OF ALL OF ALL OF MARKET AND ALL OF
Printed Stange of Course PARTY CHEF L. SANTANA COMPARTANCE K. MANINGOD _CHECKED B. PATEL K. MANINGOD A. VOLOVICH DRAYED B. LUTKEON. CHECKED W. DATMAN PREJ. BEDTED	KURT KRAEMER, L.S. (ACTING CHIEF) -07.70M GEVER, L.S. TOPOGRAPHICAL SECTION	OLTON OLIVER, L.S. (ACTING DIRECTOR) -ADD/BH140004.CR- DIRECTOR BUREAU OF STIE ENGNEERING	MARK & CANU ASSOCIATE COMMISSIONER DAVISION OF SAFETY & SITE SUPPORT	HO. DATE DESCRIPTIONS BY APPRO		environment water and to base output of the source output of the so

Τ